LIBRARY FOREST RESEARCH LABORATORY CANADA DEPARTMENT OF FORESTRY VICTORIA, B.C.



No	ot for Publication	•
enterioren J	OREST RESEARCH	
	LABORATORY	
	APR 22 1956	
	VICTORIA & C	

Canada FRLW

adr

1965

ANNUAL DISTRICT REPORTS FOREST INSECT AND DISEASE SURVEY

MANITOBA-SASKATCHEWAN REGION

INFORMATION REPORT FOREST RESEARCH STATION WINNIPEG, MANITOBA

DEPARTMENT OF FORESTRY

MARCH, 1966

ANNUAL DISTRICT REPORTS

FOREST INSECT AND DISEASE SURVEY

MAN ITOBA-SASKAT CHEWAN REGION

1965

by

V. Hildahl, A.E. Campbell, K.L. Mortensen, G.N. Still, L.L. McDowall, R.W. Hancox, R.C. Tidsbury, B.B. McLeod, R. Van den Abeele and C.L. Rentz

INFORMATION REPORT

FOREST RESEARCH STATION

WINNIPEG, MANITOBA

DEPARTMENT OF FORESTRY

March 1966

TABLE OF CONTENTS

Subject	Page
1. Summary of Forest Insect and Disease Conditions, Manitoba-Saskatchewan Region	1 2 2 5 10
2. Annual District Report, Southern District of Manitoba	19 20 21 29
3. Annual District Report, Eastern District of Manitoba	34 35 36 43
4. Annual District Report, Southern District of Saskatchewan	48 49 49 63
5. Annual District Report, Western District of Manitoba	71 72 72 80
 6. Annual District Report, Northern District of Manitoba 6.1 Introduction 6.2 Insect Conditions 6.3 Disease Conditions 6.4 Summary of Forest Insect and Disease Conditions, Thompson Smoke Easement Area, Manitoba 	85 86 87 100 106
7. Annual District Report, Hudson Bay District of Saskatchewan	117 118 119 129
 8. Annual District Report, Prince Albert District of Saskatchewan 8.1 Introduction 8.2 Insect Conditions 8.3 Disease Conditions 	135 136 136 147

Subject

9.		al District Repor																						
	Distr	rict of Saskatche	awan	٠	•	•	•	•	•	•	•	•	•	•	•	•	٠	٠	•	•	•		•	156
	9.1	Introduction .	• •	•	•		•	•	•	•		•	•	•		•	÷	•	•	•	•	•	•	157
	9.2	Insect Condition	ns .	•	•	•	•	•		•	•	•	•	•	•	•	•	•	é	•	•	•	•	157
		Disease Conditio																						165
10.	Annua	al District Repo	rt.N	lea	ıdo	W	La	ake	Э															
•		rict of Saskatche												•										174
		Introduction																						175
		Insect Conditio																						175
		Disease Condit																						184
	10.0	Diboube condite			•	•	•	•	•	•	•	•	•	•	•	•	•	•	•	•	•	•	•	104
11.	Annua	al District Repor	st.V	Ves	st-	-ce	ent	rs	1															
-		rict of Saskatche								•	•	•	•	•	•	•								188
		Introduction																						189
		Insect Conditi																						189
		Disease Condit:																						195
	1107	DIBOABO OOMAID	10110		•	•	•	•	•	•	•	•	•	•	•	•	•	•	•	•	•	•	•	1))
Ind	ex to	Insect Species	• •	•	•	•	•	•	•	•	•	•	•	•	•	•	•	•	•	•	•	•	•	199
Ind	ex to	Tree Diseases	• •	•	٠	•	•	•	•	•	•	•	•	•	•	•	•	•	•	•	•	•	•	202

Page

1. SUMMARY OF FOREST INSECT AND DISEASE CONDITIONS,

AND FIELD OPERATIONS OF THE SURVEY

MANITOBA_SASKATCHEWAN REGION

1965

рλ

V. Hildahl

CANADA DEPARTMENT OF FORESTRY FOREST INSECT AND DISEASE SURVEY WINNIPEG, MANITOBA

March 1966

1.1 INTRODUCTION

Field activities of the Forest Insect and Disease Survey were commenced in all forest districts of the Manitoba-Saskatchewan Region by May 10 and were completed by late October. Cool, wet weather prevailed throughout most of the growing season (temperatures ranged from three to five degrees below the long-term average and many areas received above normal precipitation), which led to a greatly reduced number of forest fires, and more widespread and severe frost damage. Despite the adverse weather conditions, the season's objectives of the survey were largely accomplished, and 4,182 insect and 1,772 disease collections were submitted by the Rangers to the Laboratory for processing (Table 1).

Forest insect conditions during the 1965 season were highlighted by the almost total collapse of the forest tent caterpillar outbreak, and by significant increases in populations and areas affected by the spruce and jack-pine budworms. Populations of the larch sawfly remained widespread but defoliation was noticeably lighter, particularly in the northern areas. Infestations of the black-headed budworm, aspen and American leaf beetles, spruce and balsamfir sawflies, spruce spider mite, and fall cankerworm declined, but those of the pine needle scale and gray willow-leaf beetle continued at about the same infestation levels as in 1964. Disease conditions remained relatively unchanged; late spring frosts, hailstorms, and high winds caused notable damage in several localities. Leaf and twig blights of broad-leaved trees were common throughout the Region, and numerous localized infections of <u>Macrophoma</u> gall, <u>Hypoxylon</u> canker and <u>Cytospera</u> canker were detected in poplar stands in the southern sections. The incidence of needle and cone rusts on conifers was generally low despite the cool, wet weather.

1.2 SUMMARY OF FIELD OPERATIONS

1.2.1 DISTRICT ASSIGNMENTS:- Transfers and new appointments necessitated changes in assignments and responsibilities

for some of the field technicians with the Forest Insect and Disease Survey. J.J. Lawrence was transferred to the Disease Section as senior laboratory technician, and his position of sub-regional supervisor was filled by B.B. McLeod. J.W. Arthurs and R.J. Devlin joined the Survey in January and April respectively, and were assigned to laboratory duties with the Insect Section. Thus, the field staff operated with only nine rangers who were assigned subregional and district responsibilities as follows:

SOUTHEASTERN SURVEY DIVISION

SUPERVISOR __ A.E. Campbell

District 00	Southern Manitoba	A.E. Campbell
District Ol	Eastern Manitoba	K.L. Mortensen
District 11	Southern Sa skatchewa n	G.N. Still

CENTRAL SURVEY DIVISION

SUPERVISOR __ L.L. McDowall

District O2	Northern Manitoba	R.W.	Hancox
Di strict O3	Western Manitoba	L.L.	McDowall
District 05	Hudson Bay, Saskatchewan	R.C.	Tidsbu r y

NORTHWESTERN SURVEY DIVISION

SUPERVISOR __ B,B, McLeod

District 06	Prince Albert, Saskatchewan	B.B. McLeod
District 07	Meadow Lake, Saskatchewan	C.L. Rentz
Di strict 08	Northern Saskatchewan	R. Van den Abeele
Di strict 12	West-Central Saskatchewan	Vacant (Surveys jointly
		by B. McLeod and C. Rentz)

1.2.2 FIELD FACILITIES AND EQUIPMENT:- No additions were made to the existing Ranger field accommodations in

1965, and maintenance consisted primarily of interior painting at The Pas, Hudson Bay and Prince Albert cottages. The lawn was levelled and seeded at Hudson Bay, and the water system at Prince Albert was relocated in the storage shed. Furthermore, new manhole cribbing and covers were installed for the septic tanks at Prince Albert.

One new compact station wagon vehicle was purchased as a replacement for the sedan delivery previously in use in the Northern District of Manitoba. The 18' Prospector cance assigned to the Northwestern Survey Division was repaired and the canvas hull replaced with fibre glass.

1.2.3. DETECTION SURVEYS AND SUB_PROJECTS: This year marked the first full year of operation of an inte-

grated Forest Insect and Disease Survey unit at Winnipeg. The main changes in the season's field-work program involved greater emphasis on surveys of major tree diseases, developing new methods of assessing damage caused by diseases, and participating in a co-operative small mammal population survey in forest stands. Larval sampling of the larch sawfly was intensified to determine the establishment and rate of spread of the recently released parasite, <u>Holocremnus</u> sp. nr. <u>nematorum</u>. Forest tent caterpillar egg-band sampling was reduced in all districts excepting Eastern Manitoba due to almost complete collapse of the outbreak, and larval population sampling of the fall cankerworm was discontinued in Southern Saskatchewan. Egg-mass sampling and defoliation estimates of the spruce budworm and population studies of the boxelder twig borer were maintained on the same basis as in 1964. The "minimum" sampling plan initiated in 1963 was continued to ensure systematic and representative coverage of each District during the early, mid and late parts of the season.

In carrying out the detection surveys and special projects the Rangers travelled 157,300 miles by road and 450 miles by boat. In addition,

TABLE 1

Forest Insect and Disease Collections from Principal Host Trees Manitoba and Saskatchewan 1965

	1									190	כי													
	1										•	Tree	e Spe	ecies	3									,
Forest		wS		bS		bF		jР		tL		tA		bPo		wB		mM		wE		Mis	c. To	otals
Districts	I	D	I	D	I	D	I	D	I	Γ) I	D	I	D	I	D	I	D	I	D	I]	DI	D
Southern Man.	32	8	4	5	4	1	49	10	10	-	50	13	10	1	- 5	1	32	3	17	7	133	16	346	6
Eastern Man.	49	7	40	19	2 8	13	88	21	57	3	164	40	22	3	41	7	1	-	4	8	198	24	69 2	14
Western Man.	79	16	2 6	9	7	2	11	2	37	2	84	55	33	9	ย	3	12	2	7	æ	128	25	445	12
Northern Man.	70	10	78	36	2 9	14	31	15	33	-	85	43	39	13	64	11		æ	4		193	79	626	22]
Southern Sask.	44	13	-	-	-	-	-	-	5	_	58	31	6	2	6	-	33	4	31	4	232	87	歫5	14
Hudson B ay, Sask .	71	5	29	14	12	3	2 9	6	40	-	80	15	44	8	23	-	15	-	11	-	103	11	457	6
Prince Albert, Sask.	54	15	16	16	2	4	54	46	60	3	8 2	65	35	52	16	8	•	-	-	-	85	57	404	26
Northern Sask.	47	19	29	2 3	20	4	21	2 6	15	-	49	50	17	21	37	21	-	-	-	-	83	56	318	220
Meadow Lake, Sask.	15	9	12	6	* e o	-	20	7	2 5	-	64	32	18	14	13	-	<u>,</u> 4	1	-		46	15	217	81
West-Central Sask.	15	3	-	-	~	-	æ	•	-	-	39	2 9	5	3	-	-	29	11	20	4	83	21	191	71
Totals	476	105	234	12 8	102	41	3 03	133	282	8	755	373	2 29	126	226	গ	126	21	94	23	1284	391	4111	1400

I = Insect Collections

D = Disease Collections

approximately 205 hours of flying time were utilized for mapping important insect and disease outbreaks, of which 28.5 and 36 hours were provided by the Provincial Forestry Branches of Manitoba and Saskatchewan respectively; their co-operation is hereby gratefully acknowledged.

Aircraft travel is summarized by Province in Table 2, and aerial survey routes are shown on Figure 1. Table 3 indicates the time in days devoted by individual Rangers to Survey sub-projects during the current season.

TABLE 2

P rovince	Туре of Flying	Type of Aircraft	No. of Hours	Approx. Mileage	Approx. area Surveyed (sq.mi.)*
Manitoba	Chartered	Cessna 172 Cessna 180 Beaver	8:30 57:45 5:00	1,025 5,775 550	4,100 23,100 2,200
nametoba	Provincial Forestry Branch	Beaver	28:30	3,140	12,560
Sa skatchewan	Chartered	Cessna 150 Cessna 172 Cessna 180	6:45 16:30 46:15	675 1,980 5,090	2,700 7,920 20,360
Daskauciiowaji	Provincial Forestry Branch	Otter Beaver Super-Cub Helicopter	8:30 19:00 6:30 2:00	1,020 2,090 650 160	4,080 8,360 2,600 640
SHERE SHERE SHERE SHE SHERE	TOTALS	5	205:15	22,155	88,620

Summary of Aircraft Travel Manitoba and Saskatchewan 1965

* Based on observations of approximately 2 miles on each side of flight lines.

1.3 IMPORTANT FOREST INSECTS

1.3.1 SPRUCE BUDWORM, <u>Choristoneura fumiferana</u> (Clem.):- The total area affected by this defoliation of spruce and balsam fir increased notably (Fig. 2). The Namew Lake infestation (along the Manitoba-Saskatchewan border northwest of The Pas) increased in size from 910 square miles in 1964 to about 1500 square miles. It expanded mainly northwestward to include most of the spruce-fir stands in the Wildnest, Mari, McArthur, Mirond and Pelican lakes areas. Furthermore, new

TABLE 3

Technician, Forest			Survey	Sub-Pro	ject by 1	Number	
Research (Ranger)	1	2	3	4	5	6	7
A.E. Campbell	5.0	12.0	5.0	2.0	2.0	Nil	4.0
K.L. Mortensen	8.0	14.0	5.0	8.0	2.0	Nil	4.0
G.N. Still	2.0	1.0	2.0	4.0	8.0	Nil	5.0
L.L. McDowall	3.0	6.0	8.0	Nil	4.0	Nil	3.5
R.W. Hancox	2.5	11.0	17.5	Nil	4.0	Nil	3.5
J. Arthurs	1.0	2.0	7.0-	Nil	Nil	Nil	Nil
R.C. Tidsbury	2.0	5.0	6.0	Nil	1.0	NII	3.5
B.B. McLeod	7.0	12.5	5.0	2.0	14.0	1.0	4.0
R. Van den Abeele	3.0	8.0	3.0	0.5	5.0	Nil	4.0
C.L. Rentz	5.0	10.0	Nil	4.0	10.0	Nil	4.0
R.J. Devlin	Nil	Nil	Nil	Nil	8.0	Nil	Nil
TOTALS	3 8.5	81.5	58.5	20.5	58.0	1.0	35.5

Days Spent on Survey Sub-Projects Manitoba and Saskatchewan 1965

Forest tent caterpillar egg-band sampling. 1.

Larch sawfly studies. 2.

3. Spruce budworm studies.

4. Population sampling of the boxelder twig borer.

- 5. Elm bark beetle sampling.
 6. Pine tube moth studies.
- 7. Small mammal population survey.

localized infestations of moderate to severe intensity occurred over some 68 square miles in the vicinity of Pita Lake, in patches at Kipahigan, Belcher, Manawan, Wintego and Deschambault lakes, and on islands and shorelines of Trade, LaRonge and Besnard lakes.

The old infestations along the Birch River and on Budd's Point in Cumberland Lake continued; in the former location, noticeable defoliation was limited to a few acres in tp. 54, rge. 5, W 2nd mer., and low populations in the latter were offset by relatively severe defoliation covering some five square miles on the east side of the lake. In Manitoba, moderate to severe defoliation persisted in the Dawson Bay area and on Birch Island of Lake Winnipegosis, and at Sisipuk Lake in the Churchill River system. In addition. new patches were recorded on Moose Island and near Sandy Bar Point in Lake Winnipeg, on Rose Island in Swan Lake and along the northeast shore of Pelican Lake.

Light larval populations, causing no detectable defoliation, were noted at scattered locations in southeastern Manitoba, in the Spruce Woods and Duck Mountain Forest reserves, in Riding Mountain National Park, and at Highrock, Granville, Harding and Footprint lakes. In Saskatchewan, similar populations were recorded in the Pasquia and Porcupine hills, Prince Albert National Park, Greenwater Provincial Park, Cypress Hills Provincial Forest, at Buffalo Narrows, and on spruce plantings at Meetoos, Rosthern, Melfort, Resource, Piapot, Swift Current and Moose Jaw.

1.3.2 JACK-PINE BUDWORM, <u>Choristoneura pinus</u> Free.:- Marked increases in populations and the

development of several new infestations of this serious defoliator of jack pine was an important feature of the season (Fig. 3). In Manitoba, the areas of moderate to severe defoliation increased in the Interlake Section north of Cypsumville from about 600 to 1700 square miles, in the Sandilands Forest Reserve between Vassar and Marchand from 25 to 135 square miles, and in the Belair Forest Reserve from 7 to 30 square miles. High populations persisted also in the Rosenburg area in the Interlake Section, and moderate to severe defoliation was recorded for the first time in a 25 square mile area along the Poplar River to west of Weaver Lake, in a few scattered patches near Lake St. Martin, and in plantations of Scots and jack pines near Shilo in the Spruce Woods Forest Reserve.

In Saskatchewan, significant population increases resulted in moderate to severe defoliation of most jack pine stands within about 625 square miles of the Fort a la Corne Provincial Forest and adjacent Indian Reserve, and 235 square miles of the Nisbet Provincial Forest. New infestations of similar intensity affected areas of about 14 square miles in the Canwood Provincial Forest, 16 square miles south of Bittern Creek, 30 square miles near Smeaton and Snowden, 480 square miles along the Hanson Lake Road including the southern parts of the Nipawin Provincial Park, 310 square miles west of Pinehouse Lake, and 4 square miles near Brownell Lake. Elsewhere, light larval populations were recorded in the Porcupine Provincial Forest, at Hudson Bay and Nipawin, and near Candle, Whiteswan, Reindeer, and Chitek lakes; in Scots and jack pine plantations at Caron and Creelman; and on lodgepole pine in the Cypress Hills Provincial Park.

1.3.3 LARCH SAWFLY, <u>Pristiphora erichsonii</u> (Htg.):- The larch sawfly was the most widely distributed forest insect pest in the Region (Fig. 4). However, damage was generally less severe than in 1964, particularly in areas where larval development was retarded by sub-normal temperatures during late May and June. In Manitoba, defoliation of tamarack was moderate to occasionally severe in the Northwest Angle, Sandilands and Agassiz Forest reserves, between East Braintree and Falcon Lake, east of Lake Winnipeg in the Mukutawa, Belanger, and Gunisao river valleys, along the west side of Lake Winnipeg between Riverton and the Dauphin River, and from Swan River north to Westray. Infestations declined notably and defoliation was only light throughout Riding Mountain National Park, and in the vicinity of Tadoule, Nejanilini, Neultin, Egenolf and Brochet lakes.

Defoliation increased from light to severe in tamarack stands along the east slopes of the Pasquia Hills, near Christie and Christopher lakes, and along the Birch and Skunk Creeks, and to moderate in the Duck Mountain and Greenwater Lake Provincial parks, and Porcupine and Carrot River Provincial forests in Saskatchewan. It remained moderate to severe along the Overflowing and Birch rivers, throughout most of the Fort à la Corne and Nisbet Provincial forests and Prince Albert National Park, and near Crutwell and MacDowall. Planted larch again suffered light to moderate defoliation at Indian Head, near Wolseley, and in the Cypress Hills Provincial Forest. 1.3.4 FOREST TENT CATERPILLAR, Malacosoma disstria Hbn.:- The outbreak of this de-

foliation that commenced in 1960 almost completely collapsed in 1965 (Fig. 5). All that remained of the severe infestations that affected most of the major trembling aspen stands in the forested areas of both provinces during the peak years of 1962 and 1963 was a small patch (about 600 acres) in the vicinity of Lake St. George in the Interlake section, and about 640 square miles along the Manitoba-Ontario boundary. The latter extended in a narrow band northward from Shoal Lake to the Manigotagan River and appeared to be a westerly extension of the current outbreak in Ontario. Only low larval populations were recorded elsewhere throughout the old infestation areas of both provinces.

The collapse was probably due to the accumulated effects of parasites, particularly the pupal parasite, <u>Sarcophaga aldrichi</u> Park., which occurred in high numbers in 1963 and 1964, and to the adverse weather conditions that prevailed during and immediately following the larval emergence period.

1.3.5 FALL CANKERWORM, <u>Alsophila pometaria</u> (Harr.):- Populations were generally lower than in recent years but numerous localized infestations still persisted. Although defoliation was most severe on white elm and green ash, the characteristic "shot-holing" of foliage also was conspicuous on Manitoba maple and basswood. Associated with the fall cankerworm in some areas were significantly higher populations of the spring cankerworm, Paleacrita vernata (Peck.).

In Manitoba, light to moderate defoliation occurred in parts of Metropolitan Winnipeg, at scattered points along the Red River between Emerson and Selkirk, in the Beausejour, Carberry and Griswold areas, and in field windbreaks near Lyleton. In Saskatchewan, moderate to severe defoliation was recorded in shelterbelts in the Alameda, Creelman, Halbrite, Indian Head, Southey, Foam Lake, Watson, Keeler, Eyebrow, Stewart Valley, Gull Lake, Duncairn and Frontier areas, and of boulevard plantings in Regina and Moose Jaw.

1.3.6 OTHER NOTEWORTHY INSECTS :-

Insect	Host(s)	Locality	Remarks
Aceria parapopuli (Keifer) (Poplar bud- gall mite)	Poplars, hy- brid Aspen, trem- ling	Southern Saskatchewan	Particularly heavy infestations caused severe damage to trees, particularly in the Swift Current-Kyle-Mortlach area.
Acleris variana (Fern) (Black-headed budworm)	Spruce, black and white Fir, balsam	Manitoba and Saskatchewan	Populations remained widespread but most infestations decreased in intensity; up to 70 per cent defoliation of black spruce on islands in Lac la Ronge.

1.3.6 OTHER NOTEWORTHY INSECTS := (Cont'd)

Insect	Host(s)	Locality	Remarks
Bucculatrix <u>canadensisella</u> Cham. (Birch skeleton- izer)	Birch, white	Manitoba and Saskatchewan	Populations declined notably in old infestations along Churchill River in Manitoba; light elsewhere.
Chrysomela <u>crotchi</u> Brown (Aspen leaf beetle)	Aspen, trembling	Manitoba and Saskatchewan	Occurred commonly as far north as Churchill River, but skel- etonizing noticeably lighter than in 1964.
Gonioctena americana (Schaef.) (American aspen beetle)	Aspen, trembling	Manitoba and Saskatchewan	Common in both provinces; moderate to severe foliage skeletonizing recorded in localized patches.
Hylurgopinus rufipes (Eichh.) (Native elm bark beetle)	Elm, white	Southern sec- tions of Mani- toba and Saskat chewan	Populations occurred as far north as The Pas in Manitoba and west to Outlook and Milden, Saskatchewan.
Neodiprion abietis complex (Balsam-fir sawfly)	Spruce, white and black Fir, balsam	Manitoba and Saskatchewan	Populations declined markedly, but light to moderate infes- tations persisted at widely scattered points (Fig. 6).
Phenacaspis pinifoliae (Fitch (Pine needle scale)		Manitoba and Saskatchewan	Highest populations recorded on spruce planting in southern sections of the provinces; light, scattered infestations on pines.
Pikonema alaskensis (Roh.) (Yellow-headed spruce sawfly)		Manitoba and Saskatchewan	Less abundant than in 1964 but occurred commonly on spruces in both provinces; occasionally caused severe defoliation (Fig. 7)
Oligonychus ununguis (Jac.) (Spruce spider mite)	Spruce, white	Southern sec- tions of Mani- toba and Sas- katchewan	Populations were the lowest in recent years, probably due to the cool, wet weather.

1.4 IMPORTANT FOREST DISEASES

1.4.1 INDUSTRIAL FUME DAMAGE: Damage to forest trees caused by sulphur dioxide fumes emanating from the smelter

plant was again detected in the smoke easement area around Thompson, Manitoba. Light foliage discoloration was noted on white spruce, black spruce, jack pine, trenbling aspen, balsam poplar, white birch, speckled alder and serviceberry at Harding, Wintering, Isbister and Natawahunan lakes, and along the Nelson and Burntwood rivers. Moderate damage to the foliage of trembling aspen and jack pine occurred within a small area a few miles south of Thompson.

1.4.2 FROST INJURY:- Late spring frosts seriously affected the developing foliage of most broad-leaved trees and shrubs in

many parts of the Region. Damage was most severe to trembling aspen with frostkilled foliage occurring over extensive areas of both provinces. The young leaves of bur oak were almost completely destroyed throughout most of the Spruce Woods Forest Reserve. Light damage to Manitoba maple foliage was reported in the Carberry-Sidney area and along the Red River valley, and up to 50 per cent of the current needle growth of white spruce was killed in localized areas of southeastern Manitoba.

1.4.3 STORM DAMAGE:- A severe hailstorm accompanied by near cyclonic winds in late August caused extensive damage in a trembling aspen-white birch stand in the Rabbit Creek-Potato Lake area in northern Saskatchewan. The foliage was stripped from all trees, and about 75 per cent of the stand suffered broken limbs or trunks and many were uprooted within a four-square-mile area.

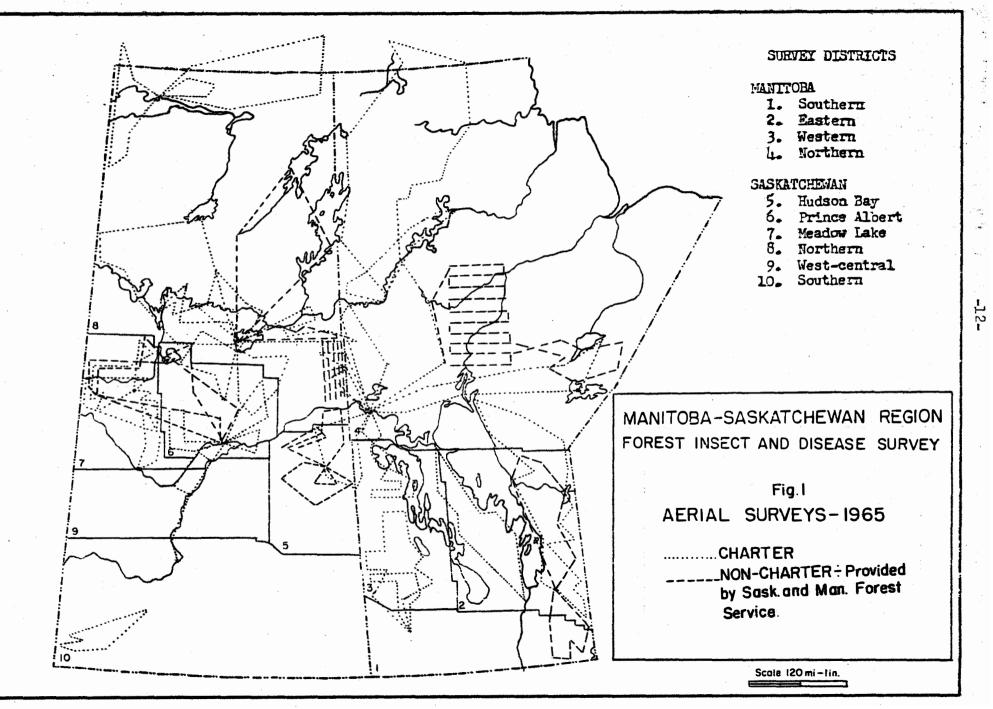
In northern Manitoba, the effects of hailstorms in 1964 were observed at numerous locations extending from Landing Lake southeasterly to Red Sucker Lake; the largest covered approximately 600 square miles and extended from Red Sucker Lake northward around Sharpe Lake to Edmund Lake.

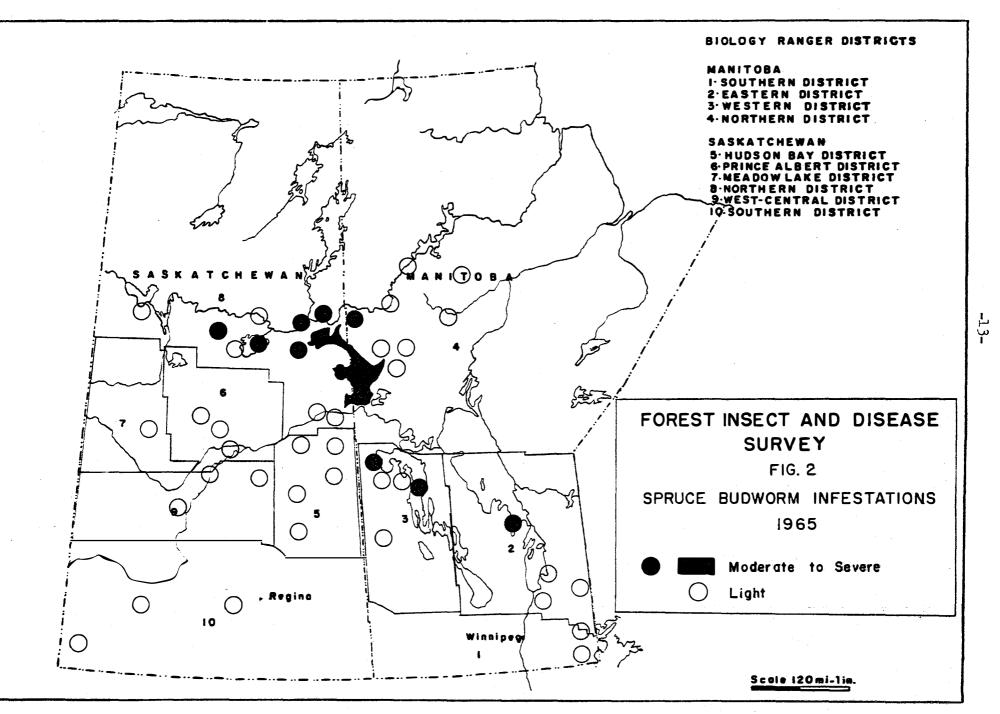
1.4.4 SPRUCE NEEDLE RUST, <u>Chrysomyxa</u> spp.:- Spruce needle rusts were recorded throughout the range of white and black spruce in the Region. <u>C. ledicola</u> Lagerh. was the most widespread and was collected as far north as Uranium City, Saskatchewan and Neultin Lake in Manitoba. Light to moderate infections of <u>C. ledi</u> de Barry were recorded in the Beaver Creek, Pine Dock, Hecla Island, Riverton, Burntwood Lake, Laurie Lake and Lynn Lake areas of Manitoba, and in the Emma Lake, ^Christopher Lake, Mayview and Big Sandy-Twigge lakes areas of Saskatchewan.

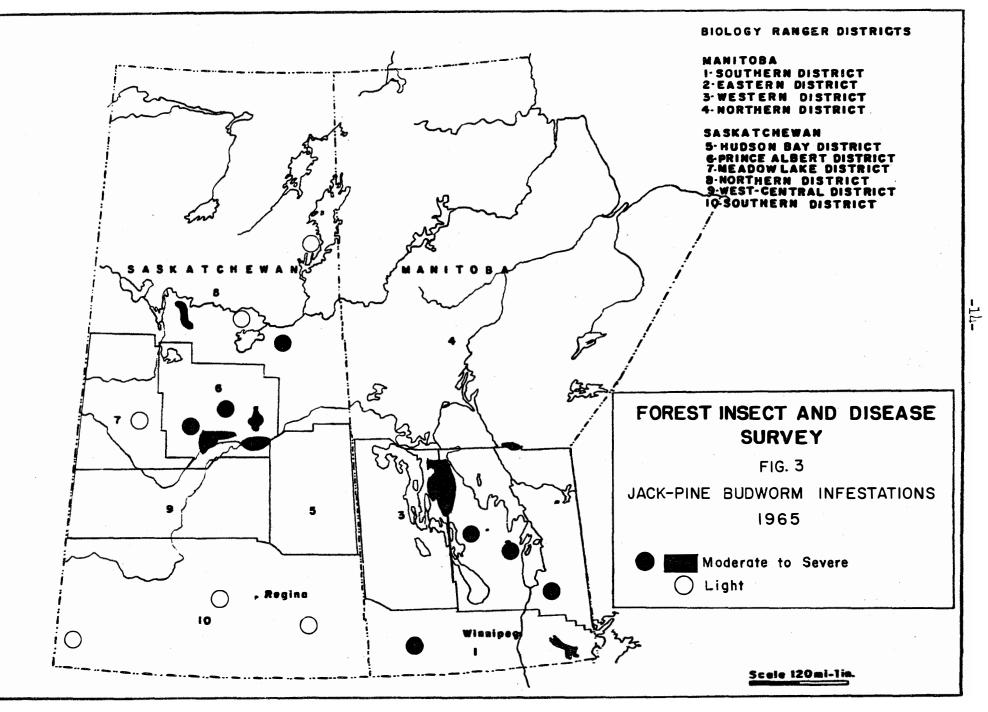
1.4.5 LEAF AND TWIG BLIGHTS OF POPLARS, Pollaccia spp.:- Infections occurred throughout the range of native poplars in both provinces. P. radiosa (Lib.) Bald. & Cif. was common on trembling aspen regeneration from Whitemouth Lake in southeastern Manitoba and the Cypress Hills in southwestern Saskatchewan north to Lake Athabasca. P. elegans Serv. on balsam poplar was most notable at Harding Lake, Thicket Portage, Little Grand Rapids and Buffalo Bay on Lake of the Woods in Manitoba. Similar infections were noted at Skunk Creek, Reindeer Lake, along the La Ronge Highway, and in the Cypress Hills and Nisbet Provincial forests in Saskatchewan.

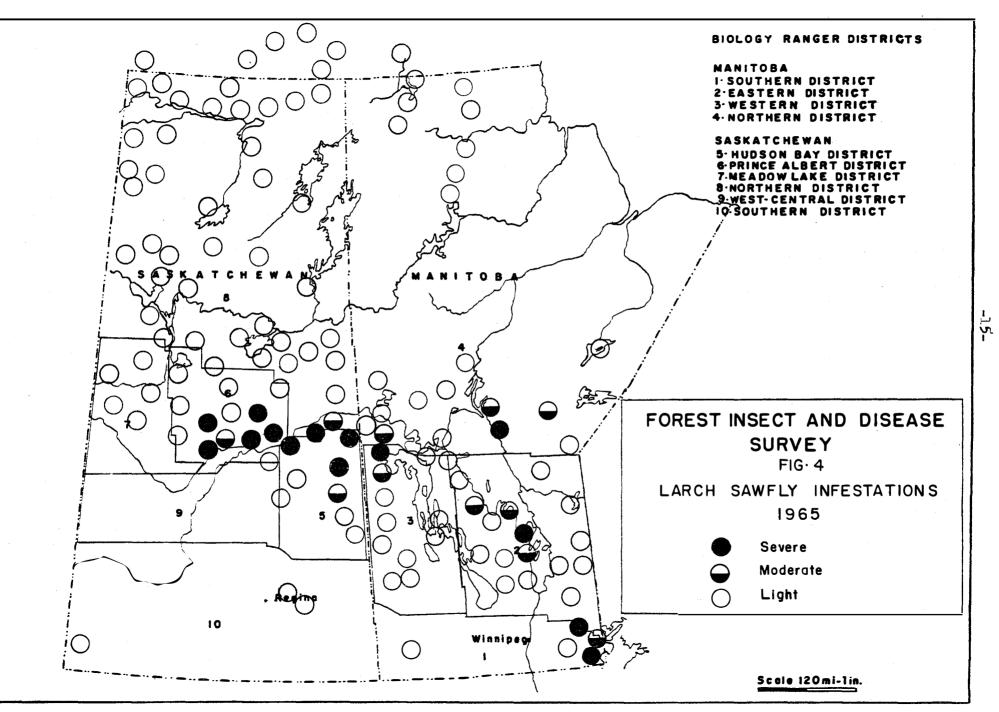
1.4.6 OTHER NOTEWORTHY DISEASES :-

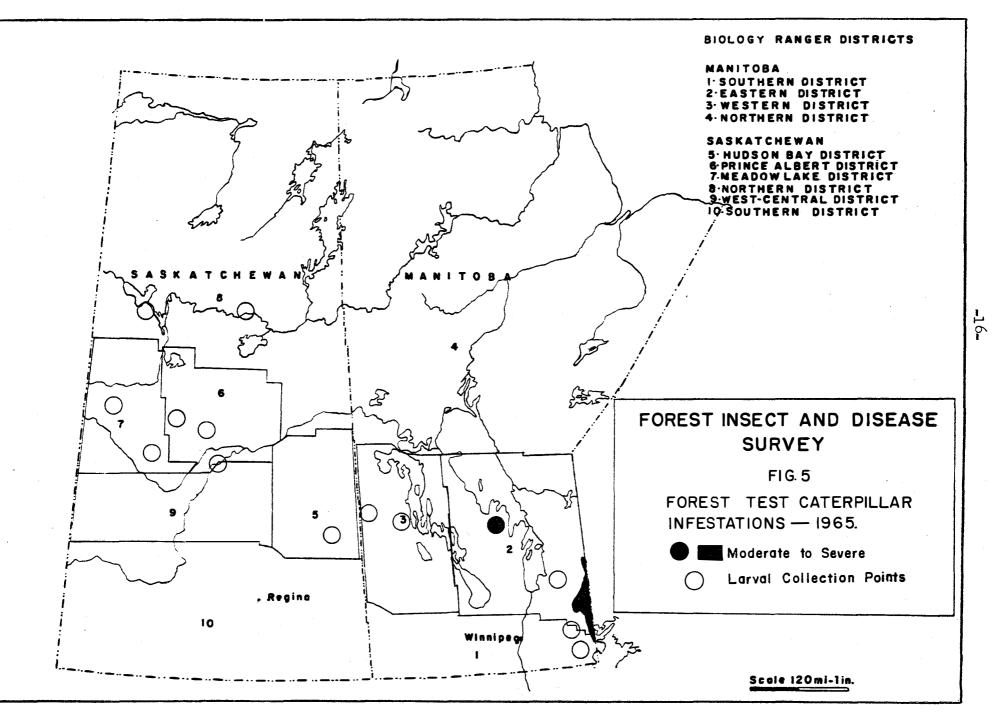
Organism			
and Disease	Host(s)	Locality	Remarks
Ciborinia whetzelii Sear. (Ink spot)	Aspen, trembling	Riding Mountain National Park and Flin Flon, Manitoba; Cypress Hills, Neeb and Buffalo Narrows, Saskatchewan	Infections common at most locations; 30 per cent of foliage damaged in localized patches.
Cronartium comandrae (Commandra blister rust)	Pine, jack	Whitemouth Lake and Dallas Lake, Manitoba; Pierce- land, Sask.	Light infections; alternate stage found on <u>Comandra</u> sp. at Whitemouth Lake.
Hypodermella ampla (J.J.Davis Dearn. (Needle cast)	Pines, jack and lodgepole	East Braintree, Manitoba; Cypress Hills Prov. Forest, Saskatchewan	Heavy infections on individual trees at both locations.
Linospora tetraspora Thompson (Leaf spot)	Poplar, balsam	of Manitoba and Saskatchewan	Particularly common in south- eastern Manitoba, and in Pasquia Hills and Prince Albert National Park in Saskatchewan.
Macrophoma <u>tumefaciens</u> Shear (Macrophoma gall)	Aspen, trembling ^P oplar, balsam	Manitoba and Saskatchewan	Moderate to heavy infection in localized areas; recorded as far north as La Ronge in Saskatchewan.
Marsonina populi (Lib.) Magn. (Leaf spot)	Aspen, trembling	Manitoba and Saskatchewan	Moderate to heavy infection in localized areas; recorded as far north as La Ronge in Saskatchewan.
Melampsora bigelowii Thuem. (^L arch-willow rust)	Willow	Manitoba and Saskatchewan	Widespread but light infections in most areas; severe foliage damage noted at Erinferry, Sashatchewan.
Melampsorella cerastii (Pers.) Schroet. (Yellow witches' broom)	Fir, balsam	Island, God's and Paint lakes, Manitoba	Seventy-five per cent of trees infected at Island lake; only occasional brooms elsewhere.
Peridermium harknessii J.P. Moore (Globose gall rust)	Pines, jack and lodgepole	Manitoba and Saskatchewan	Localized moderate to severe infections of jack pine in numerous localities; moderate damage to lodgepole pine in Cypress Hills, Sask.

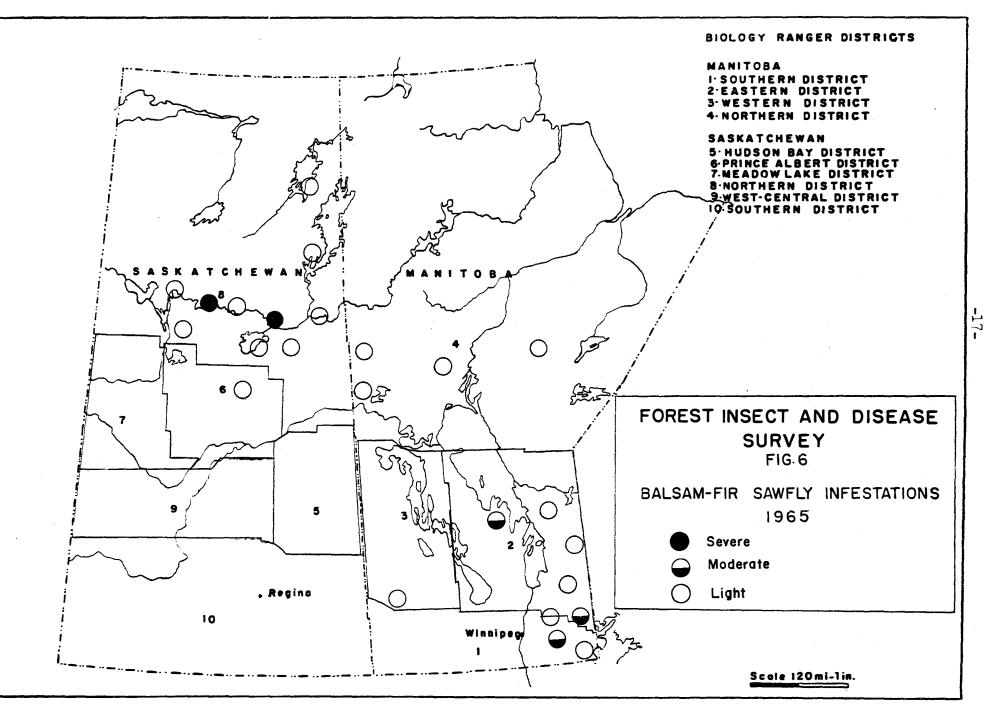


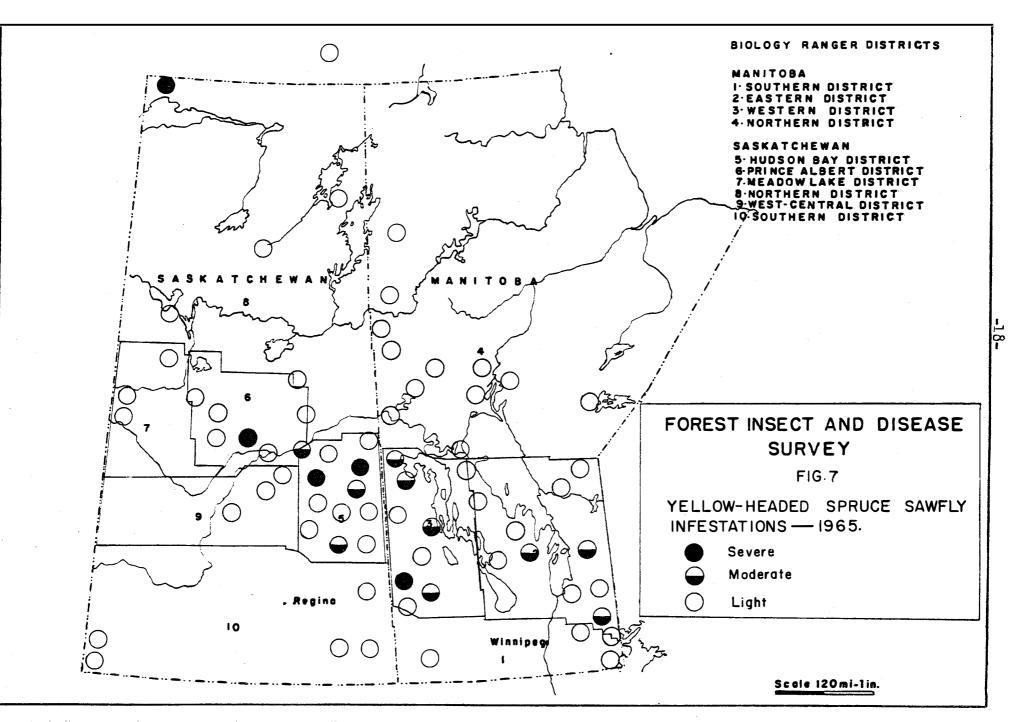












2. ANNUAL DISTRICT REPORT

SOUTHERN DISTRICT AND INTERLAKE SECTION OF MANITOBA

1965

Ъy

A. E. Campbell

CANADA DEPARTMENT OF FORESTRY FOREST INSECT AND DISEASE SURVEY WINNIPEG, MANITOBA

March, 1966

2.1 INTRODUCTION

Field surveys to determine the incidence of insects and diseases on forest, shelterbelt and shade trees were conducted from early May to late October, through the Interlake area of the Eastern District and the western part of the Southern District. Totals of 490 insects and 65 disease collections were submitted to the Winnipeg laboratory. In addition to general sampling and special collections and surveys, the following survey projects were continued: (1) forest tent caterpillar egg band counts to forecast population and infestation trends; (2) boxelder twig borer population counts; (3) <u>Bucosoma gloriola</u> studies re leader and lateral damage to young jack pine in the Sandilands Forest Reserve; (4) larch sawfly cocoon collections using the larval drop-tray method to determine the incidence of parasites and disease; (5) special larval and cocoon collections of the larch sawfly to determine the dispersal of the parasite Holocremnus sp. nr. nematorum from a central release point; (6) sequential sampling of larch sawfly egg populations to determine intensity of infestation; and (7) mistletoe broom counts in jack pine and black spruce stands to determine mortality of host trees.

Approximately 10 hours of chartered flying time were used for aerial reconnaissance of inaccessible areas and mapping infestations of the jack-pine budworm, forest tent caterpillar, and the larch sawfly. The co-operation and assistance received from personnel of the Renewable Resources Branch of the Department of Mines and Natural Resources is gratefully appreciated.

Cool, wet weather prevailed during most of May and June, and late spring frosts caused conspicuous damage to the foliage of most tree species, particularly in the Spruce Woods Forest Reserve. The most significant change in insect conditions was the near collapse of the forest tent caterpillar, and the marked expansion of the jack-pine budworm outbreak from approximately 600 square miles in 1964 to approximately 1700 square miles in the Interlake section. Infestations of the fall cankerworm declined notably and defoliation by the larch sawfly was light except for patches of moderate to severe from Washow Bay north to Pine Dock. Populations of the aspen leaf beetle were widespread with the highest number occurring in small localized areas in the central part of the Interlake. There was no change in the status of important diseases; Hypoxylon canker of trembling aspen occurred commonly in the forested and agricultural areas, and light to moderate needle rust infections were confined to the northern section of the Interlake.

2.2 INSECT CONDITIONS

2.2.1. LARCH SAWFLY, <u>Pristiphora erichsonii</u> (Htg.):- This insect was found on most tamarack examined throughout the District, but it was more abundant on Hecla Island and north of Riverton through Beaver Creek to Pine Dock and west to the Mantago River, and in the vicinity of Annama, Kinawa and Fisher bays of the Interlake (Fig.l).
Although it caused moderate to severe defoliation in localized patches; feeding damage was most conspicuous along the Pine Dock Road. Light feeding was recorded on individual trees along Highway No. 6 from Ashern, Grahamdale, Fairford, Gypsumville, Devils' Lake to Grand Rapids and between Hodgson through Lake St. George to Jackhead, Elsewhere larval populations remained at low levels.

Foliage production, leader and shoot growth was very good in all stands examined. Sequential sampling of egg populations was carried out in plot No. 101 north of Riverton and following are the results:

Location	Plot No.	No. of shoots examined	No. of curled shoots	Infestation rating 1965
Riverton	101	223	4	Light

A total of 1649 cocoons were collected from plot 101 to determine the incidence of parasites and disease. Subsequent dissections of 200 cocoons indicated that effective parasitism of larch sawfly larvae was 12.5 per cent by <u>Bessa harveyi</u> (T.T.) and three per cent by <u>Mesoleius</u> <u>tenthredinis</u> Morley.

2.2.2. JACK PINE BUDWORM, <u>Choristoneura pinus</u> Fr_{ee} :- The previous infestation centered in tp. 38, rge. 12, W.P. mer. in the Interlake expanded and increased in severity. No change was recorded in the Rosenberg infestation, and a small but severe infestation persisted in jack and Scots pine plantations near Shilo in the Spruce Woods Forest Reserve. (Figure 2).

Aerial surveys and periodic ground checks of jack pine stands between Gypsumville and Grand Rapids indicated a marked expansion from approximately 600 to 1700 square miles, within which defoliation was moderate to severe on mature and light to moderate on young trees. Moderate to severe defoliation was also observed from the air on individual trees in small localized stands east and south of Lake St. Martin in tp's. 27 and 28, rge's. 5 and 6, W.P. mer. In the Rosenberg area moderate feeding damage was confined to mature trees through the area, and for the second consecutive year, moderate to severe defoliation was recorded in jack pine and light to moderate in Scots pine plantations covering 200 to 300 acres

-21-

near Shilo in the Spruce Woods Forest Reserve.

Forest fires have occurred at intervals during past years throughout much of the Interlake section and as a result, stands of jack pine are not continuous but generally occur in patches ranging in size from 1 to 300 acres and consisting of one or more age classes.

Observations of natural control factors of budworm populations were made periodically through the infestation, but none were detected. Two special collections of late instar larvae and pupae were made to determine, by rearing, the incidence of parasites and disease, but the results are not available at this writing.

2.2.3. PINE NEEDLE SCALE, <u>Phenacaspis pinifoliae</u> (Fitch):- Light infestations were recorded on jack pine at Hodgson, Gypsumville, Grand Rapids and in the Spruce Woods Forest Reserve. Similar infestations occurred on white spruce at Reston, Killarney, Holl_and, Hnausa, Hecla Island, Mantago Lake, Spruce Woods Forest Reserve, East Kildonan Park in Metropolitan Winnipeg, and on black spruce at Riverton, Fairford, Grand Rapids and Hodgson.

2.2.4. SPRUCE BUDWORM, <u>Choristoneura fumiferana</u> (Clem.):- A small but severe infestation affecting approximately 250 acres of mature and young spruce and balsam fir was detected on Little Moose Island in Lake Winnipeg, Small numbers of larvae were also taken from white spruce and balsam fir at Dallas, Rosenberg, Carberry and in the Spruce Woods Forest Reserve, but defoliation was negligible.

2.2.5. YELLOW-HEADED SPRUCE SAWFLY, <u>Pikonema alaskensis</u> (Roh.):-The heaviest larval concentrations occurred on black spruce between Washow Bay and Hedgson where light to moderate feeding damage was recorded. Light defoliation was also noted at Dallas, Red Rose, Lake St. George, Gypsumville, Grand Rapids and in the Spruce Woods Forest Reserve.

2.2.6. BALSAM FIR SAWFLY, <u>Neodiprion abietis</u> complex:- Populations decreased in all areas except between Dallas, Red Rose and Lake St. George. However, feeding on the old foliage of white spruce and balsam fir in these areas was light.

2.2.7. FOREST TENT CATERPILLAR, <u>Malacosoma disstria</u> Hon.:- The severe infestation between Lake St. George and Lake St.Andrew in the Interlake section all but terminated. The infestation was reduced to approximately 600 acres and is centered at Lake St. George tower site. Feeding damage through the remaining infestation area was moderate to severe, but occurred mostly in localized patches. Elsewhere in the District no collections were made. The decline was prohably due to starvation in the early part of the season caused by retarded foliage development, and to the increased numbers of the parasitic fly <u>Sarcophaga aldrichi</u> Park.

Mass collections of late instar larvag and pupag were made to determine the incidence of parasites and disease.

Egg band surveys were carried out at predetermined sampling points to predict the extent and severity of defoliation in 1966, and the results are shown in the following table.

TABLE I

Forest Tent Caterpillar Egg-band Surveys

Interlake Section of Manitoba - 1965

(Based on the examination of 3 co-dominant trembling aspen trees at each sampling point.)

Location	Av.d.b.h. of trees (inches)	Av. ht. of trees (feet)	Av. Crown depth (feet)	Av. no.of egg bands per tree	Defoliation forcast for 1966.
Riverton	2	21	17	0.0	Nil
Hodgson		26	17	0.0	NII
Red Rose	2 3 7	33	18	0,0	Nil
Lake St. George	7	46	15	0.3	Light
Lake St. George		42	22	0.3	Light
Lake St. George	5 2 9	25	14	0.3	Light
Lake St. Andrew	9	57	15	0.3	Light
Jackhead	2	29	19	0.0	Nil
Hodgson	2	26	15	0.0	NII
Calders Dock	3	25	15	0.0	Nil
Gimli		28	15	0.0	Nil
Stonewall	2 3 3	31	21	0.0	Nil
Ashern	3	32	20	0.0	Nil
Grahamdale	4	33	20	0.0	Nil
Gypsumville		37	24	0.0	Nil
Grand Rapids	ġ	31	19	0.0	Nil
Eriksdale	4 3 3	30	21	0.0	NII
Inwood		29	21	0.0	Nil
Holland	3	32	19	0.0	Nil
Selkirk	3	30	19	0,0	NIL
Charleswood	2 3 3 2	27	17	0.0	Nil

2.2.8. THE FALL CANKERWORM, <u>Alsophila pometaria</u> (Harr.):- Populations of this insect were much lower than in 1964. Although there was no evidence that the cold weather and late spring frosts had any serious effects on foliage growth of white elm, Manitoba maple and green ash, these factors may have retarded early larval development and contributed to the over-all decline of populations.

Generally light defoliation was recorded in shelterbelts in the Lyleton area and along the Red River from Selkirk to Emerson including the park areas of Metropolitan Winnipeg. However, patches of moderate to severe defoliation of white elm and Manitoba maple and light shot hole damage to white ash was conspicuous in localized areas. Light defoliation of Manitoba maple also occurred at Carberry. The spring cankerworm <u>Paleacrita vernata</u> (Peck) occurred in small numbers with the fall cankerworm, but it was not possible to determine the extent of feeding damage that it caused.

2.2.9. BOXELDER TWIG BORER, <u>Protecteras willingana</u> (Kft.):- Light populations and light twig damage was present on most Manitoba maple examined in farm shelterbelts and parks through the District. Population counts were continued at three locations and the results are shown in Table 3.

TABLE 3

Boxelder Twig Borer Population Counts

Southwestern Manitoba - 1965

(Based on examination of four branches 36-inches long from three crown levels of five trees at each sample plot.)

		Av.	Av.	No. of Twigs Examined and Twig Borer Populations by Crown Levels					
Location	Av. ht. (ft.)	crown depth (ft.)	crown width (ft.)		No. of borers	-		No.of	No. of borers
Holland	27.6	25.2	11.6	570	35	792	64	931	113
Sidney	16.6	14.0	6.8	4 78	12	780	32	669	35
Souris	17.6	14.2	8.4	453	23	546	50	712	77

2.2.10. ASPEN LEAF BEETLE, <u>Chrysomela crotchi</u> Brown:- The insect occurred commonly on trembling aspen and occasionally on balsam poplar throughout most of the District, but the highest populations were recorded between Narcisse and Chatfield and west of Gimli, in the Interlake. Feeding damage in these areas ranged from moderate to severe in localized patches. Elsewhere, light leaf skeletonizing on individual trees was observed at Fairford, Warren, Hodgson, Riverton, Fraserwood, Inwood, Woodlands, Ashern and Devil's Lake in the Interlake area. Small numbers of adults and larvae were also taken from trembling aspen throughout agricultural areas in the vicinity of Poplar Point, Brandon, Portage la Prairie, Oak Lake, Souris, Deleau, Glenboro and the Spruce Woods Forest Reserve.

2.2.11. FALL WEBWORM, <u>Hyphantria</u> <u>cunea</u> (Drury):- Populations of this insect remained at about the same level as in 1964. Light to moderate defoliation was confined to individual white birch, willow and dogwood, in the forested areas near Washow Bay, Pine Dock and Lake St. George in the Interlake section and light on Garagana and Manitoba maple shelterbelts at Scarth in the agricultural area of southwestern Manitoba.

2.2.12. ASPEN BLOTCH MINER, <u>Lithocalletis salicifoliella</u> Cham.:-Occurred commonly on young trembling aspen but caused noticeable leaf mining on individual trees throughout the Interlake section. Highest larval concentrations were recorded in the vicinity of Gimli, Stonewall and Camp Morton where damage ranged from light to moderate.

2.2.13. ASPEN WEBWORM, <u>Tetralopha asperatella</u> (Clem.):- This insect was present on most tembling aspen examined during the latter part of the season. Light to moderate webbing of foliage was noted in the vicinity of Stonewall, Teulon, Meleb, Lundar, Oakview, Riverton, and light at Hodgson, Mantago Lake and Hecla Island.

2.2.14. LEAF ROLLERS ON TREMBLING ASPEN, <u>Tortricid</u> spp:- Several species of leaf rollers were recorded throughout the forested and agricultural areas. Light to moderate foliage damage occurred in isolated patches at Warren, Woodlands, Riverton, Gimli, Middlechurch, Lake St. Andrew, Carberry and the Spruce Woods Forest Reserve. The species of leaf rollers occurring in order of abundance were: <u>Sciaphila duplex Wlshm.; Archippus packardianus</u> Fern.; <u>Pandemis</u> <u>canadana Kft.;</u> <u>Choristoneura rosaceana</u> Harr. and <u>Gracillaria</u> <u>negundella</u> Cham.

OTHER NOTEWORTHY INSECTS

Insect	Host(s)	Locality	Remarks
Acleris variana (Fern) (B _{lack-headed} budworm)	Spruce, white	Hodgson, Riverton, and Spruce Woods Forest Reserve	Low populations; no noticeable damage.
<u>Acrobasis betulella</u> Hlst. (Birch tube maker)	Birch, white and willow	Rosenberg, River- ton, Dallas and Gypsumville	Light infestations on scattered trees.
<u>Altica populi</u> Brown (A flea beetle)	Poplar, balsam	Gimli, Stonewall, Komarno, De- loraine, Hartney, Little Moose Island and Turtle Mountain Provincial Park	Light populations; light skeletonizing in localized areas.
<u>Charmes lariciatus</u> (Patch) (A gall aphid)	Spruce, white	Lake St. George, Gypsumville and Spruce Woods Forest Reserve	Light increase in populations; no conspicuous damage.
<u>Corythucha</u> arcuata (Say) (The oak lacebug)	Oak, bur	Woodlands, Morris, Silver Plains, Killarney and St. Jean Baptiste	Light to moderate feeding damage caused curling, whitening, and then browning of foliage.
<u>Croesus</u> <u>latitarsus</u> (Nort.) (Dusky birch sawfly)	Birch, white	Riverton, Camp Morton and Killarney	Light populations; no serious damage.
<u>Gonioctena americana</u> (Schaef.) (American aspen beetle)	Aspen, trembling	Hodgson, Chatfield, and Cländeboye	Populations de- creased; no appreciable defoliation.
<u>Lecanium coryli</u> L. (Lecaniine scale)	Elm, white	Selkirk, Glenboro, Holland, Sidney, Middlechurch and Parks of Metro- politan Winnipeg	Light infestations; no conspicuous damage observed.

2.2.1%

-27-

2.2.15.

OTHER NOTEWORTHY INSECTS (CONT'D)

Insect	Host(s)	Locality	Remarks
<u>Macremphytus varianus</u> (Nort.) (A sawfly)	Dogwood	Inwood, Fraserwood, Rosenberg and Hecla Island	Light to moderate de- foliation in localized areas.
Malacosoma lutescens (N. and D.) (Prairie tent caterpillar)	Chokecherry	Carberry, Melbour- ne and Spruce Woods Forest Reserve	Light populations; no serious damage observed.
Nepytia canosaria (Wlkr.) (False hem- lock lcoper) Nymphalis antiopa (L.) (Mourning-cloak butterfly)	Spruce, white Aspen, trembling and willow	Carberry, Brandon Jct. and Spruce Woods Forest Reserve Lake Francis and Argyle	Increased popula- tions; light defoliation on individual trees. Light defoliation on individual trees.
<u>Oligonychus ununguis</u> (Jacot) (Spruce spider mite)	Spruce, white	Killarney and parks in Metro- politan Winnipeg	Low populations; no serious damage.
<u>Phyllocnistis popu-</u> <u>liella</u> Cham. (Aspen leaf miner)	Aspen, trembling and poplar, balsam	Gimli, Camp Morton, Deleau, Winkler and Warren	Light mining damage to young growth.
Phytophaga rigidae (Osten Sacken) (Willow beaked-gall midge)	Willow	Deloraine, Pipe- stone, Cartwright, St. Laurent, Mantago Lake, Warren and Beaver Creek	Low populations; twigs lightly. infested
<u>Pikonema dimnockii</u> (Cress.) (Green- headed spruce sawfly)	Spruce, white	Lake St. George, Melita, Carberry and Turtle Mountain Provincial	Light defoliation on individual trees. Park
<u>Rhabdophaga</u> <u>stro-</u> <u>biliodes</u> (Walsh) (Willow cone gall midge)	Willow	Pipestone, Cart- wright, Chatfield, Warren and Turtle Mountain Provincial Park	Common in some areas; light in- festation.

-28-

2.2.15.

OTHER NOTEWORTHY INSECTS (CONT'D)

an a na pangang diana ang ang ang ang ang ang ang ang ang		a Anna an Anna a Anna an Anna an	
Insect	Host(s)	Locality	Remarks
<u>Saperda calcarata</u> Say. (Poplar borer)	Poplar, balsam	Beaver Creek	Low populations; light damage.
<u>Saperda concolor</u> Lec. (Poplar gall saperda)	Poplar, balsam and willow	Deloraine, Pipe- stone, Boissevain, Cartwright, Hodgso and Turtle Mountai Provincial Park	
<u>Saperda moesta</u> Lec. (Poplar twig borer)	Poplar, balsam	Little Moose Is- land and Turtle Mountain Provin- cial Park	Low populations; no serious damage.
<u>Saperda</u> <u>tridentata</u> Oliver.(Elm borer)	Maple, Manitoba, elm, white and oak, bur	Otterbourne, Win- nipeg, Killarney, La Riviere and Carberry	Individual trees attacked; light to moderate infestations.
<u>Semiothisa</u> spp. (Loopers)	Pine, jack and tamarack	Grand Rapids, Hodgson, Gyp- sumville and Mantago Lake	Low populations; no serious defoliation observed. <u>S. bicolo- rata</u> Fabr. on jack pine and <u>S. sexma-</u> sursta Pack on tamarack.
<u>Toumeyella numis-</u> <u>maticum (Pettit</u> and McDaniel) (Pine tortoise		Hodgson, Rosen- berg and Red Rose	Light infestations on young trees.
scale)	Pine, jack		

2.3 DISEASE CONDITIONS

2.3.1. MISTLETOE OF JACK PINE, <u>Arceuthobium americanum</u> Nutt.:- Localized patches of light to moderate infections were observed in mature jack pine stands approximately ten miles south of Grand Rapids, and in the vicinity of Devils and Chitek lakes. The infected stands ranged in size from one to fifty acres, and dead trees supporting one or more brooms were common.

2.3.2. EASTERN DWARF MISTLETOE, <u>Arceuthobium pusillum</u> Pk.:- Moderate to severe infections occurred in black spruce stands on Hecla Island, in the northern section of the Interlake, and on white spruce at Devils Lake and the Spruce Woods Forest Reserve.

Heaviest concentrations of mistletoe brooms occurred in black spruce stands covering approximately 1020 acres at the southwest end of Hecla Island and within 250 acres along the Pine Dock road in sec. 19, tp. 28, rge. 5, E.P. mer. Cruise strip counts taken on four and one-half acres at the latter location indicated that about 74 per cent of the trees were infected and five per cent were dead.

Moderate infections on individual white spruce was observed about ten miles north of Glenboro in the Spruce Woods Forest Reserve, and one-half mile south of Devils Lake in the Interlake. No tree mortality was observed, but an occasional dead broom was observed on living trees in both areas.

2.3.3. HYPOXYLON CANKER, <u>Hypoxylon pruinatum</u> (Klotsche) Cke:- This disease occurred in all trembling aspen stands examined. It was most common in the agricultural areas of southwestern Manitoba and in the settled areas of the Interlake section. Damage ranged from light to moderate and occasionally moderate to severe in localized areas. Light to moderate infection was general in areas surrounding Fairford, Clarkleigh, Mantago Lake, Oakview and in the Spruce Woods Forest Reserve. Localized patches of moderate to severe occurred at Woodlands, Fraserwood, Inwood, Sandford and Gimli.

Counts in a sixty-year-old stand west of Gimli covering two acres showed that 40 per cent of the 1202 trees checked were infected and 15 per cent were dead.

-30-

2.3.4.

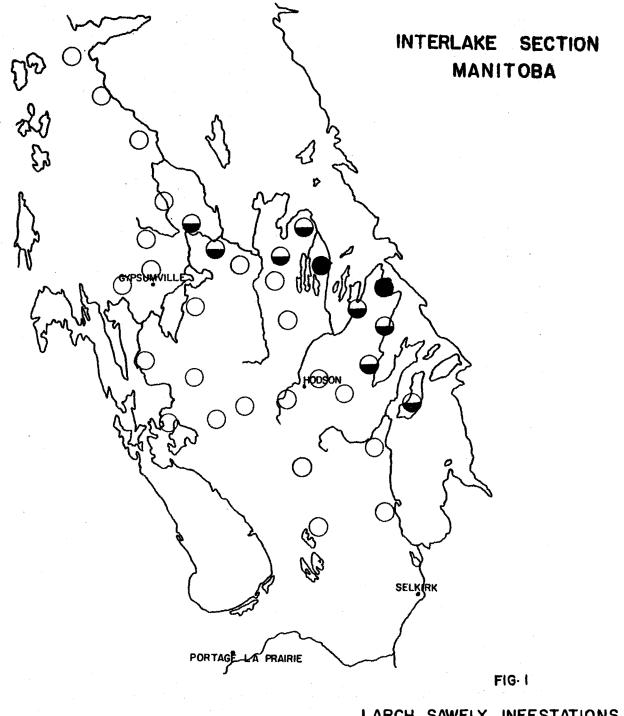
OTHER NOTEWORTHY DISEASES

Organism and Disease	Host(s)	Locality	Remarks
<u>Chrysomyxa</u> <u>ledi</u> de Bary (Needle rust)	Spruce, white and spruce, black	Riverton, Beaver Creek, Gypsum- ville and Hecla Island	Light to moderate in- fection in localized patches.
<u>Cronartium comandrae</u> Peck (Comandra rust of jack pine)	Pine, jack	Red Rose	Light infections in localized patches.
<u>Cytospora chrysos-</u> <u>perma</u> (Pers.) Fr. (Cytospora canker)	Aspen, trembling	Argyle	Light infection.
<u>Discula quercina</u> (We _s td.) Arx. (Leaf spot)	Oak, bur	Winnipeg	One collection; no serious damage. recorded.
Drepanopeziza popu- lorum (Desm.) V. Hohn (Leaf spot)	Aspen, trembling	Souris and Deleau	Very light infection.
<u>Fomes pinicola</u> (Swartz ex Fr.) Cke (Brown cubical rot)	Fir, balsam	Little Moose Island	One collection, light infection.
<u>Hypsizygus tessel-</u> <u>latus</u> (Bull. ex F r.) Sing. (Mushroom)	Maple, Manitoba	Holland	Light infection on individual trees.
<u>Melampsora abiet-</u> <u>capraearum</u> Tub. (Leaf rust)	Willow	Riverton	Very light damage to foliage.
<u>Melampsora bigelowii</u> Thuem. (Larch-willow rust)	Tamaráck and willow	Riverton and Lake Francis	Scattered patches of light infection.
<u>Melampsora medusae</u> Thuem. (Leaf rust)	Aspen, trembling	Fraserwood, Deleau and Souris	Light infection.

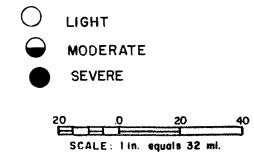
2.3.4.

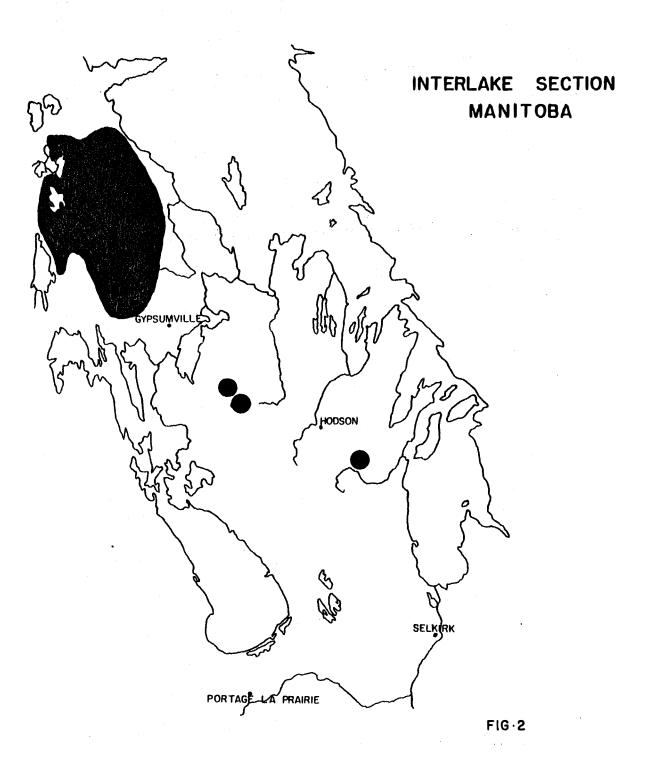
OTHER NOTEWORTHY DISEASES (CONT D)

●rganism and Disease	Host(s)	Locality	Remarks
Nothophacidium abieti- nellum (Dearn.) Reid and Cain (Snow blight)	Fir, balsam	Little Moose Island	Very light damage to the foliage.
<u>Peridermium harknes-</u> <u>sii</u> J.P. Moore (Western gall rust)	Pine, jack	Gypsumville, Grand Rapids, Dallas, Fairford and Easterville	Common in localized areas; no serious damage observed.
<u>Pestalozzina unicolor</u> (Berk. and Curt.) Sacc. (Leaf spot)	Oak, bur	Winnipeg	Light infection.
<u>Pollaccia</u> <u>radiosa</u> (Lib.) Bald. and Cif. (Leaf and twig blight of poplar)	Aspen, trembling	Woodlands, Pop- larfield and Lake Francis	Occurred commonly; light to moderate infection in localized areas,
Puccinia perider- miospora (Ell. and Er.)Arth. (Ash rust)	Ash	Lyleton.	Light infection in one area.
Rhizosphaera pini (Corda) Maubl. (Needle cast)	Fir, balsam	Little Moose Island	Light infection on young trees .
<u>Rhytisma</u> <u>salicinum</u> Pers. ex Fr. (Tar spot)	Willow	Camp Morten and Souris	Light damage to foliage.
Sclerophoma pithyo- phila (C'da) Hohn. (Snow blight)	Pine, Scots	Spruce Woods Forest Reserve	Light infection on foliage.



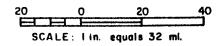
LARCH SAWFLY INFESTATIONS AS DETERMINED BY GROUND AND AERIAL SURVEYS-1965.





JACK PINE BUDWORM INFESTATIONS AS DETERMINED BY GROUND AND AERIAL SURVEYS - 1965.

AREAS OF CONTINUOUS MODERATE TO SEVERE DEFOLIATION.



3. ANNUAL DISTRICT REPORT

EASTERN MANITOBA

1965

by

K. L. Mortensen

CANADA DEPARTMENT OF FORESTRY

FOREST INSECT AND DISEASE SURVEY

WINNIPEG, MANITOBA

March, 1966

3.1 INTRODUCTION

This report covers the area of Eastern Manitoba lying east of the Red River and Lake Winnipeg from the United States border north to Norway House, Gunisao and Elliot lakes.

During the period from mid-May to mid-October totals of 548 insect and 145 disease samples were submitted to the Forest Research Laboratory in Winnipeg. Approximately 20 hours of aerial surveys were conducted to reach inaccessible areas for mapping insect outbreaks. Of this, ten hours were supplied by the Manitoba Government Air Services through the Department of Mines and Natural Resources.

A number of mass collections of insects were made for parasite studies; these included the forest tent caterpillar, prairie tent caterpillar, eastern tent caterpillar, jack-pine budworm, yellow-headed spruce sawfly, larch sawfly and a leaf roller on Manitoba maple.

Strip cruises were carried out to determine the extent and severity of the pine shoot moth in the Sandilands Forest Reserve and of mistletoe brooms on jack pine in the Belair Forest Reserve.

Four major insect infestations occurred in the area surveyed: the forest tent caterpillar continued to completely defoliate aspen throughout much of the southeastern part of the Whiteshell Provincial Park; the jack-pine budworm caused moderate to heavy defoliation of jack pine stands in the Piney-Badger-Sandilands area, in the Belair Forest Reserve north of Stead and between Weaver and Many Bays lakes in the northern part of the District; the larch sawfly was again heavy in tamarack stands throughout the Hadashville - East Braintree - Falcon Lake area; and a number of Manitoba maple shelterbelts in the Ile Des Chene - Niverville area were moderately defoliated by the leaf roller, <u>Archips negundana</u> Dyar. Other insects occurring commonly throughout the District but causing no widespread damage, were: the yellow-headed spruce sawfly, the balsam-fir sawfly, the pine shoot moth, pine sawflies, pine needle scale, fall webworm and eastern and western tent caterpillars.

The most widespread annual diseases were the aspen leaf and twig blight, <u>Pollaccia radiosa</u> (Lib.) Bald. Cif., which was general on aspen reproduction, and the spruce needle rust <u>Chrysomyxa ledicola</u> Lagerh., also general on most young black spruce. The most common perennial diseases were; the globose rust gall, <u>Peridermium harknessii</u> J.P. Moore, which was common throughout most jack pine stands in the Sandilands and Belair Provincial Forests; heavy infections of jack pine mistletoe caused by <u>Arceuthobium americanum</u> Nutt. in the Belair Provincial Forest and black spruce mistletoe, <u>Arceuthobium pusillum</u> Pk. on black spruce in the East Braintree - Hadashville area.

3.2 INSECT CONDITIONS

3.2.1. LARCH SAWFLY, <u>Pristiphora erichsonii</u> (Htg.):- Larch sawfly populations continued to increase throughout the area surveyed (Figure 1). High populations and resultant heavy defoliation occurred in tamarack stands in the Hadashville - Falcon Lake - Whitemouth Lake area. Moderate defoliation occurred in many tamarack swamps throughout the Northwest Angle Forest Reserve extending south along the Reed River. In the Northern District, heavy defoliation was observed near the mouths of the Mukutawa and Belanger rivers, and moderate defoliation in the Bennett Lake - Gunisao Lake area. An increase in populations was noted in most other accessible tamarack stands, but defoliation was generally light.

Sequential sampling of larch sawfly egg populations was continued at four locations, with the following results:

Plot No.	No. of shoots examined	No. of shoots curled	Infestation rating - 1965
109	60	0	light *
102	90	4	light
110	50	0	light
102	50	0	light
	109 102 110	Plot No. shoots examined 109 60 102 90 110 50	Plot No.shoots examinedshoots curled109600102904110500

* light represents from 0-35 per cent defoliation.

i

A total of 114 larvae were dissected from cocoons collected in plot 109 at Pointe du Bois. Effective parasitism of the larch sawfly larvae was 30 per cent by <u>Bessa harveyi</u> (T.T.) and nil by <u>Mesolieus tenthredinis</u> Morley. Approximately four per cent of the larvae contained encapsulated eggs of the <u>M. tenthredinis</u> Morley.

3.2.2. JACK-PINE BUDWORM, <u>Choristoneura pinus</u> Free.:- The jackpine budworm continued to increase and three separate, severe infestations were mapped (Figure 2). The largest, covering approximately 136 square miles, was in the Sandilands Forest Reserve running from Piney to the Marchand Ranger Headquarters. Although this area consists mainly of jack pine, some of the Scots pine plantations were also moderately defoliated. In the Belair Forest Reserve, the infestation boundaries increased encompassing most of the jack pine in the reserve from the hamlet of Stead, north for about 10 miles. In the northern part of the Eastern District, a small but severe infestation involving about 26 square miles, occurred between Weaver and Many Bays lakes.

In addition, larvae were collected at the following points, but no appreciable defoliation was recorded: West Hawk Lake, Hadashville, Sprague, Caddy Lake and Berens River.

3.2.3. BALSAM-FIR SAWFLY, <u>Neodiprion abietis</u> complex: -Populations of the balsam-fir sawfly declined in 1965. Larvae were common throughout the Eastern and Southern Districts, but defoliation was generally very light. Moderate defoliation of occasional branches occurred on a few scattered black spruce trees at East Braintree and Rennie, and on white spruce at White Lake and Spruce Siding.

3.2.4. YELLOW-HEADED SPRUCE SAWFLY, <u>Pikonema alaskensis</u> (Roh.):- Populations remained much the same as in 1964; very light defoliation occurred at many scattered points throughout the region surveyed but serious defoliation was confined to individual white and black spruce along roadsides and around summer cottages. Such instances were noted at White Lake, Rennie, Sasaginnigak Lake, Spruce Siding and East Braintree.

3.2.5. PINE NEEDLE SCALE, <u>Phenacaspis pinifoliae</u> (Fitch):-Very light populations occurred in mature stands of jack pine and white and black spruce at East Braintree, Stead, Victoria Beach, Belair, Pine Falls, Sprague and Eaglenest, Caddy, Falcon and Moose lakes. 3.2.6. SAWFLIES ON JACK PINE, <u>Neodiprion</u> spp.:- The most common species of sawfly attacking pine in the area surveyed was <u>N. virginianus</u> complex. Twenty-two collections were made from 14 different localities. <u>N. nanulus nanulus</u> Schedl. was collected from jack pine at Moose Lake, Garner Lake and Pine Falls; <u>N. maurus</u> Roh. from Betula and Wallace lakes, and <u>N. banksianae</u> Roh. from Big Whiteshell Lake.

3.2.7. WHITE-PINE WEEVIL, <u>Pissodes strobi</u> (Peck): Low populations were widely scattered throughout the jack pine stands in the region surveyed. A light attack occurred on black spruce in the vicinity of Cat Lake, and in a mixed pine plantation at Buchan. In the latter, Scots pine was more commonly attacked than jack pine.

3.2.8. PINE WEBWORM, <u>Tetralopha robustella</u> Zell.:- Low populations were widely scattered throughout the area, but damage was light and generally confined to jack pine regeneration. Attacks on jack pine seedlings caused some concern among Forestry Research workers in the Piney area.

3.2.9. FOREST TENT CATERPILLAR, <u>Malacosma disstria</u> Hbn.:- Severe infestations were confined mainly to the Whiteshell Provincial Park. Heavy defoliation of deciduous trees occurred along the Manitoba-Ontario boundary from Shoal Lake north to Snowshoe Lake, a distance of approximately 65 miles. The western perimeter of the infestation extended through Waugh, West Hawk Lake, Caddy Lake, along the Whiteshell and Winnipeg rivers north to Bird Lake and Snowshoe Lake (Figure 3).

Patches of light to moderate defoliation occurred around the shores of Gem and Garner lakes to the north of the main infestation, and larval collections were made elsewhere at Moose Lake, Hadashville, Whitemouth and Pine Falls.

The infestations reported in 1964 in the Manigotagan, Bear River, Bisset and Aikens, Carroll and Dogskin lakes area collapsed. Similar declines were also noted in the area around Pointe du Bois and west of Bird Lake.

Egg surveys conducted in late fall indicate that moderate defoliation will continue in 1966 in the Falcon-West Hawk-Big Whiteshell lakes area, barring the effects of adverse weather or other factors. A summary of the egg-band counts is shown in Table 1.

-39-

TABLE I

Forest Ten't Caterpillar Egg-Band Survey Records - 1965

Eastern Manitoba

(Based on the examination of three co-dominant trembling aspen at each point.)

West Hawk Lk. West Hawk Lk. West Hawk Lk. White Lake Falcon Lake Falcon Lake Falcon Lake Falcon Lake Falcon Lake Falcon Lake Falcon Lake Falcon Lake Falcon Lake Rennie Otter Falls Seven Sisters Pinawa Pointe du Bois Bird River Bird Lake Bird Lake Davidson Lake East Braintree Darwin Siegs Corner Hadashville Marchand	4.0 4.0 5.2 3.3 4.6 3.3 4.6 3.3 4.0 3.6 3.6 3.6 3.6 3.6 3.6 3.6	28.0 27.6 34.3 35.6 30.0 30.0 30.6 28.3 26.6 29.3 24.3 27.3 35.6 31.6	15.0 12.3 19.0 17.6 15.0 15.0 14.6 16.3 19.6 23.0 16.3 17.0 19.6 22.3	24.6 10.3 20.3 25.6 0.3 11.6 1.3 0.3 0.0 0.3 0.0 0.3 1.0 0.3	Severe Moderate Severe Light Light Moderate Light Light Nil Light Light Light Light
West Hawk Lk. West Hawk Lk. White Lake Falcon Lake Falcon Lake Falcon Lake Falcon Lake Falcon Lake Falcon Lake Falcon Lake Caddy Lake Rennie Otter Falls Seven Sisters Pinawa Pointe du Bois Bird River Bird Lake Bird Lake Davidson Lake East Braintree Darwin Siegs Corner Hadashville	4.0 5.2 3.3 3.3 4.6 3.3 4.6 3.3 4.0 3.6 3.6 4.0 4.3 3.6	27.6 34.3 35.6 30.0 30.0 28.3 26.6 29.3 29.3 24.3 27.3 35.6	12.3 19.0 17.6 15.0 14.6 16.3 19.6 23.0 16.3 17.0 19.6 22.3	10.3 20.3 25.6 0.3 11.6 1.3 0.3 0.0 0.3 0.3 1.0 0.3	Moderate Severe Light Light Moderate Light Light Nil Light Light Light Light
West Hawk Lk. West Hawk Lk. White Lake Falcon Lake Falcon Lake Falcon Lake Falcon Lake Falcon Lake Falcon Lake Falcon Lake Caddy Lake Rennie Otter Falls Seven Sisters Pinawa Pointe du Bois Bird River Bird Lake Davidson Lake East Braintree Darwin Siegs Corner Hadashville	4.0 5.2 3.3 3.3 4.6 3.3 4.6 3.3 4.0 3.6 3.6 4.0 4.3 3.6	27.6 34.3 35.6 30.0 30.0 28.3 26.6 29.3 29.3 24.3 27.3 35.6	12.3 19.0 17.6 15.0 14.6 16.3 19.6 23.0 16.3 17.0 19.6 22.3	10.3 20.3 25.6 0.3 11.6 1.3 0.3 0.0 0.3 0.3 1.0 0.3	Moderate Severe Light Light Moderate Light Light Nil Light Light Light Light
West Hawk Lk. White Lake Falcon Lake Falcon Lake Falcon Lake Falcon Lake Falcon Lake Falcon Lake Falcon Lake Caddy Lake Rennie Otter Falls Seven Sisters Pinawa Pointe du Bois Bird River Bird Lake Bird Lake Davidson Lake East Braintree Darwin Siegs Corner Hadashville	5.0 5.2 3.3 4.6 3.3 4.6 3.3 4.0 3.6 3.6 4.0 4.3 3.6	34.3 35.6 30.0 30.6 28.3 26.6 29.3 29.3 24.3 27.3 35.6	12.3 19.0 17.6 15.0 14.6 16.3 19.6 23.0 16.3 17.0 19.6 22.3	10.3 20.3 25.6 0.3 11.6 1.3 0.3 0.0 0.3 0.3 1.0 0.3	Moderate Severe Light Light Moderate Light Light Nil Light Light Light Light
White Lake Falcon Lake Falcon Lake Falcon Lake Falcon Lake Falcon Lake Falcon Lake Caddy Lake Rennie Otter Falls Seven Sisters Pinawa Pointe du Bois Bird River Bird Lake Bird Lake Davidson Lake East Braintree Darwin Siegs Corner Hadashville	5.0 5.2 3.3 4.6 3.3 4.6 3.3 4.0 3.6 3.6 4.0 4.3 3.6	34.3 35.6 30.0 30.6 28.3 26.6 29.3 29.3 24.3 27.3 35.6	19.0 17.6 15.0 15.0 14.6 16.3 19.6 23.0 16.3 17.0 19.6 22.3	20.3 25.6 0.3 0.3 11.6 1.3 0.3 0.0 0.3 0.3 1.0 0.3	Severe Severe Light Light Moderate Light Light Light Light Light Light
Falcon Lake Falcon Lake Falcon Lake Falcon Lake Falcon Lake Falcon Lake Caddy Lake Rennie Otter Falls Seven Sisters Pinawa Pointe du Bois Bird River Bird Lake Bird Lake Davidson Lake East Braintree Darwin Siegs Corner Hadashville	5.2 3.3 4.6 3.3 4.0 3.6 3.6 3.6 4.0 4.3 3.6	35.6 30.0 30.6 28.3 26.6 29.3 29.3 24.3 27.3 35.6	17.6 15.0 14.6 16.3 19.6 23.0 16.3 17.0 19.6 22.3	25.6 0.3 11.6 1.3 0.3 0.0 0.3 1.0 0.3	Severe Light Light Moderate Light Light Light Light Light Light
Falcon Lake Falcon Lake Falcon Lake Falcon Lake Falcon Lake Caddy Lake Rennie Otter Falls Seven Sisters Pinawa Pointe du Bois Bird River Bird Lake Davidson Lake East Braintree Darwin Siegs Corner Hadashville	3.3 3.3 4.6 3.3 4.3 4.0 3.6 3.6 4.0 4.3 3.6	30.0 30.6 28.3 26.6 29.3 29.3 24.3 27.3 35.6	15.0 15.0 14.6 16.3 19.6 23.0 16.3 17.0 19.6 22.3	0.3 0.3 11.6 1.3 0.3 0.0 0.3 0.3 1.0 0.3	Light Light Moderate Light Light Nil Light Light Light Light
Falcon Lake Falcon Lake Falcon Lake Falcon Lake Caddy Lake Rennie Otter Falls Seven Sisters Pinawa Pointe du Bois Bird River Bird Lake Bird Lake Davidson Lake East Braintree Darwin Siegs Corner Hadashville	3.3 4.6 3.3 4.3 4.0 3.6 3.6 4.0 4.3 3.6	30.0 30.6 28.3 26.6 29.3 29.3 24.3 27.3 35.6	15.0 14.6 16.3 19.6 23.0 16.3 17.0 19.6 22.3	0.3 11.6 1.3 0.3 0.0 0.3 0.3 1.0 0.3	Light M _o derate Light Light Nil Light Light Light Light
Falcon Lake Falcon Lake Falcon Lake Caddy Lake Rennie Otter Falls Seven Sisters Pinawa Pointe du Bois Bird River Bird Lake Bird Lake Davidson Lake East Braintree Darwin Siegs Corner Hadashville	4.6 3.3 4.3 4.0 3.6 3.6 4.0 4.3 3.6	30.6 28.3 26.6 29.3 29.3 24.3 27.3 35.6	14.6 16.3 19.6 23.0 16.3 17.0 19.6 22.3	11.6 1.3 0.3 0.0 0.3 1.0 0.3	Moderate Light Light Nil Light Light Light Light
Falcon Lake Falcon Lake Caddy Lake Rennie Otter Falls Seven Sisters Pinawa Pointe du Bois Bird River Bird Lake Davidson Lake East Braintree Darwin Siegs Corner Hadashville	3.3 4.3 4.0 3.6 3.6 4.0 4.3 3.6	28.3 26.6 29.3 29.3 24.3 27.3 35.6	16.3 19.6 23.0 16.3 17.0 19.6 22.3	1.3 0.3 0.0 0.3 0.3 1.0 0.3	Light Light Nil Light Light Light Light
Falcon Lake Falcon Lake Caddy Lake Rennie Otter Falls Seven Sisters Pinawa Pointe du Bois Bird River Bird Lake Davidson Lake East Braintree Darwin Siegs Corner Hadashville	4.3 4.0 3.6 3.6 4.0 4.3 3.6	26.6 29.3 29.3 24.3 27.3 35.6	19.6 23.0 16.3 17.0 19.6 22.3	0.3 0.0 0.3 0.3 1.0 0.3	Light Nil Light Light Light Light
Falcon Lake Caddy Lake Rennie Otter Falls Seven Sisters Pinawa Pointe du Bois Bird River Bird Lake Bird Lake Davidson Lake East Braintree Darwin Siegs Corner Hadashville	4.0 3.6 3.6 4.0 4.3 3.6	29.3 29.3 24.3 27.3 35.6	23.0 16.3 17.0 19.6 22.3	0.0 0.3 1.0 0.3	Nil Light Light Light Light
Caddy Lake Rennie Otter Falls Seven Sisters Pinawa Pointe du Bois Bird River Bird Lake Bird Lake Davidson Lake East Braintree Darwin Siegs Corner Hadashville	3.6 3.6 4.0 4.3 3.6	29.3 24.3 27.3 35.6	16.3 17.0 19.6 22.3	0.3 0.3 1.0 0.3	Light Light Light Light
Rennie Otter Falls Seven Sisters Pinawa Pointe du Bois Bird River Bird Lake Bird Lake Davidson Lake East Braintree Darwin Siegs Corner Hadashville	3.6 4.0 4.3 3.6	24•3 27•3 35•6	17.0 19.6 22.3	0.3 1.0 0.3	Light Light Light
Otter Falls Seven Sisters Pinawa Pointe du Bois Bird River Bird Lake Bird Lake Davidson Lake East Braintree Darwin Siegs Corner Hadashville	4.0 4.3 3.6	27 . 3 35.6	19.6 22.3	1.0 0.3	Light Light
Seven Sisters Pinawa Pointe du Bois Pointe du Bois Bird River Bird Lake Bird Lake Davidson Lake East Braintree Darwin Siegs Corner Hadashville	4.3 3.6	35.6	22.3	0.3	Light
Pinawa Pointe du Bois Pointe du Bois Bird River Bird Lake Bird Lake Davidson Lake East Braintree Darwin Siegs Corner Hadashville	3.6				
Pointe du Bois Pointe du Bois Bird River Bird Lake Bird Lake Davidson Lake East Braintree Darwin Siegs Corner Hadashville		/200	19.6	·0 • 0	Nil
Pointe du Bois Bird River Bird Lake Bird Lake Davidson Lake East Braintree Darwin Siegs Corner Hadashville		36.3	13.0	2.6	Light
Bird River Bird Lake Bird Lake Davidson Lake East Braintree Darwin Siegs Corner Hadashville	4.6	26.6	14.6	2.3	Light
Bird Lake Bird Lake Davidson Lake East Braintree Darwin Siegs Corner Hadashville	3.0	21.0	16.6	0.0	Nil
Bird Lake Davidson Lake East Braintree Darwin Siegs Corner Hadashville	3.0	21.6	17.0	0.0	Nil
Davidson Lake East Braintree Darwin Siegs Corner Hadashville	7.3	60.6	17.6	3.0	Light
East Braintree D _a rwin Siegs Corner Hadashville	5.0	37.3	17.3	0.0	Nil
D _a rwin Siegs Corner Hadashville	4.0	28.3	17•3	0.0	Nil
Siegs Corner Hadashville	3.6	29.0	1.6.6	0.0	Nil
Hadashville	3.6	29.0	15.6	0.0	Ni l
	3.6	27.0	17.3	0.0	Nil
	200	~~~~	1100	0.0	-1
Ranger Stn.	3.6	23.7	16.0	0.0	Nil
Red Rock Lake	4.0	34.3	16.0	0.6	Light
Big Whiteshell Lk.		26.6	15.0	14.6	Severe
Betula Lake	4.0	29.3	16.6	3.6	Light
Nutimik Lake	3. 6	27.0	16.3	0.3	Light
Manigotagan		26.6	20.0	0.0	Nil
Long Lake	.	27.6	23.0	0.0	Nil
Beresford Lake	3.6 3.3				

3.2.10. ASPEN LEAF BEETLE, <u>Chrysomela crotchi</u> Brown:- Adult populations were low but widespread in Eastern Manitoba. Very light defoliation occurred at Manigotagan and in the Agassiz Forest Reserve, but high larval populations failed to develop. Larvae were collected from trembling aspen at Moose Lake, Eaglenest Lake and Hadashville, but only very light defoliation occurred at these points.

3.2.11. AMERICAN ASPEN BEETLE, <u>Gonioctena americana</u> (Schaeffer):-Populations were general, but low, throughout the region surveyed. Very light defoliation of trembling aspen occurred in the Agassiz Forest Reserve, near East Braintree and at Manigotagan Lake.

3.2.12. GRAY WILLOW LEAF BEETLE, <u>Galerucella decora</u> Say:-Populations of the gray willow leaf beetle declined to very low levels in 1965. Light skeletonizing of willow foliage was noted at East Braintree, Falcon Lake, Pine Falls, Elliot Lake, Aikens Lake and Caddy Lake.

3.2.13. ASPEN BLOTCH MINER, <u>Lithocolletis salicifoliella</u> Chamb.:-Damage by this blotch miner was widespread throughout the District; an apparent increase in abundance over 1964. Trembling aspen reproduction was moderately infested at Betula Lake, Black River, Manigotagan, Wallace Lake, Falcon Lake and Hadashville.

3.2.14. UGLY-NEST CATERPILLAR, <u>Archips cerasivoranus</u> (Fitch):-Patches of moderate to heavy infestation occurred throughout much of the southeastern part of Manitoba. Nests on chokecherry were particularly abundant along the East Braintree-Moose Lake road and the Hadashville - Marchand Ranger Station road. In the Eastern District occasional nests were found in the Milner Ridge and Manigotagan Lake area.

3.2.15. A LEAF ROLLER, <u>Archips negundana</u> Dyar.:- Moderate to heavy defoliation of Manitoba maple trees was recorded in a number of shelterbelts in the Ile Des Chenes - Niverville area. This insect does not commonly cause serious defoliation. A mass collection of larvae was made from a shelterbelt three miles east of Niverville on June 30 and sent to the laboratory for further studies.

2	2		٦.	6
2	~	•	Ť	6.

OTHER NOTEWORTHY INSECTS:-

InsectHost(s)LocalityRemarksAlsophila pometaria (Harr.) (Fall canker- worm)Maple, Mani- toba and elm, whiteBeausejourHeavy defoliat a portion of recreational pAcleris variana (Back-headed budworm) and blackWidely scattered throughout Eastern ManitobaVery low populArge pectoralis (Leach) (Birch saw- fly)Eardley, Aikens, Gunisao and Red Rock lakesOccasional al clumps light) foliated.Argyrotaenia tabu- lana Free. (A pine tube moth)AiderSprague and West Hawk LakeOnly an occasi needle attackeBucculatrix canaden-Weaver LakeWeaver LakeSprague and Meaver LakeSprague and Meaver Lake	
(Harr.) (Fall canker- worm)toba and elm, whitea portion of recreational pAcleris variana (Fern.) Spruce, white (Black-headed budworm) and blackWidely scattered throughout Eastern ManitobaVery low popul castered throughout Eastern ManitobaArge pectoralis (Leach) (Birch saw- fly)Eardley, Aikens, Gunisao and Red Rock lakesOccasional al clumps lightly foliated.Argyrotaenia tabu- lana Free. (A pine tube moth)AlderSprague and West Hawk LakeOnly an occasional needle attacked	
(Black-headed budworm) and blackthroughout Eastern ManitobaArge pectoralis (Leach) (Birch saw- fly)Eardley, Aikens, Gunisao and Red Rock lakesOccasional ald clumps lightly foliated.Argyrotaenia tabu- lana Free. (A pine tube moth)AlderSprague and West Hawk LakeOnly an occasional needle attacked	
(Leach) (Birch saw- fly) Gunisao and Red clumps lightly Rock lakes clumps lightly foliated. Argyrotaenia tabu- lana Free. (A pine Sprague and Only an occas: West Hawk Lake tube moth) Pine, jack West Hawk Lake needle attack	lations.
lanaFree. (A pineSprague andOnly an occas:tube moth)Pine, jackWest Hawk Lakeneedle attack	
Bucculetrix consden_ Weaver Lake	
sisella Cham. (Birch and West Hawk Very light skeletonizer) Birch, white Lake infestation.	
Choristoneura fumi-Spruce, whiteHadashville, Den-Single larvaferana (Clem.) (Spruce Fir, balsamcross, Pine Falls, each collectionbudworm)Moose Lake, BirdRiver and Rennie	
Eucosma gloriolaPointe du Bois,Heinrich (A shootJulius, Pinemoth)Pine, jackFalls, and	
Hadashville Light infesta	tions.
Halisidota maculataModerately hi(Harr.) (SpottedGunisao andbers of larvatussock moth)AlderFamily lakeslight defolia	e; very
Hyphantria cuneaWillow, Alder,Widley scattered(Drury) (Fall web-Maple, Mani-throughout south-Occasional clworm)tobaern half ofmoderately deEastern Manitobafoliated,	
Hylurgopinus rufipes (Eichh.) (Native elmEast Selkirk and Pinawabark beetle)Elm, whiteand Pinawa	l sample:

-42-

3.2.16.

OTHER NOTEWORTHY INSECTS (CONT D)

and the second second

Insect	Host(s)	Locality	Remarks
<u>Malacosoma</u> <u>americanum</u> (F.) (Eastern tent caterpillar)	Rose, Ghoke- cherry	Sandilands and Be- lair Forest reserves	Moderate popula- tions in scattered patches.
<u>Malacosma pluyiale</u> (Dyar) (Western tent caterpillar)	Birch, white ₩illow and Chokecherry	Whiteshell Provin- cial Park and Bird Lake	Low populations.
Petrova albicapitana (Busck) (Pitch nodule maker)	Pine, jack	Scattered through- out Eastern Manitoba	Generally very light infestations.
<u>Pikonema dimmockii</u> (Cress.) (Green- headed spruce sawfly)	Spruce, white and black	Scattered through- out most spruce stands	Populations very low.
Protecteras willingana (Kft.) (Boxelder twig borer)	Maple, Manitoba	Buffalo Bay and Niverville	Generally low populations.
<u>Phyllophaga</u> anxia (Lec.) (White grub)	Sod	Red Rock Lake	Four adults found in seeded lawn.
<u>Semiothisa sexmaculata</u> Pack. (A looper)	Larch, tamarack	Scattered through- out the District	Generally low populations.
<u>Tetralopha</u> <u>asperatella</u> Clem. (A webworm)	Aspen, trembling	Throughout the district	Populations generally low.
<u>Toumevella numismati-</u> <u>cum</u> (P. & M.) (Pine tortoise scale)	Pine, jack and Scots	Widely scattered throughout the District	Heavy on sP orna- mentals in one yard at Steinbach, Manitoba.

3.3 TREE DISEASE CONDITIONS

3.3.1. WESTERN GALL RUST, <u>Periderium harknesii</u> J.P. Moore: - This gall rust was common on jack pine in the Vassar - Piney area, throughout the Belair Provincial Forest, and in the Hadashville, Pointe du Bois, Moose Lake and Caddy Lake areas. In the Morthern District of Manitoba, a very light infection was noted at Elliot Lake. A light infection was found on the alternate host, cow wheat, at Pine Falls.

3.3.2. COMANDRA RUST OF JACK PINE, <u>Cronartium comandrae</u> Peck:-Very light infections occurred on jack pine at Falcon Lake, Pointe du Bois, West Hawk Lake and Rennie. Light infections were also found on the alternate host, pale comandra, in the Sandilands Forest Reserve near Hadashville and Whitemouth Lake.

3.3.3. SPRUCE NEEDLE RUST, <u>Chrysomyxa</u> <u>ledicola</u> Lagerh:- Heavy infections occurred on young black spruce in the Telford - Pointe du Bois - Cat Lake area. Lighter infections were found as far north as Family Lake. Rust was heavy on a number of planted Colorado spruce in a farm yard at River Hills.

3.3.4. LEAF AND TWIG BLIGHT, <u>Pollaccia radiosa</u> (Lib.) Bald. and Cif.:- This blight was common throughout the forested area from Little Grand Rapids in the north to Shoal Lake in the south. Damage was generally light and confined to trembling aspen reproduction. At Eaglenest Lake, up to 30 per cent of aspen reproduction foliage, growing along the shorelines, was affected. Approximately ten per cent of trees in similar locations at Weaver Lake were affected.

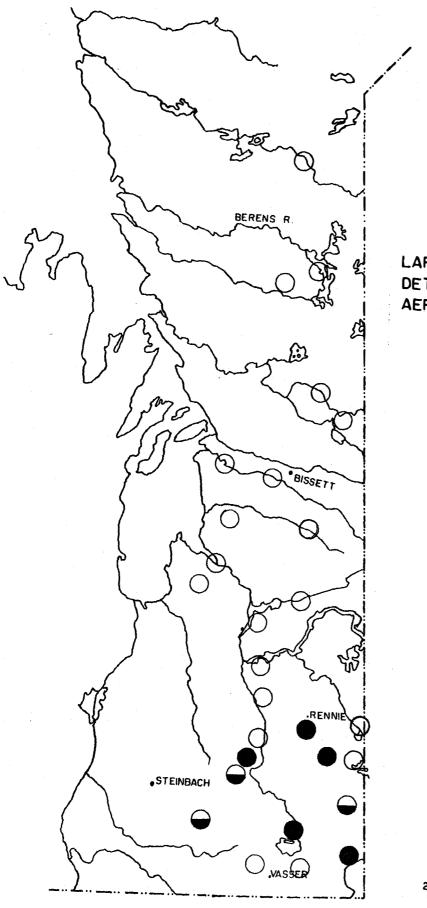
3.3.5. DWARF MISTLETOE, <u>Arceuthobium americanum</u> Nutt.:- Heavy infections were common throughout the Belair Forest Reserve and surrounding jack pine stands. Strip cruises, covering approximately three acres, in some of the heaviest infections showed 54 per cent of the trees supported from one to 16 brooms. Tree mortality averaged six percent, with 95 per cent of the dead trees having brooms. <u>Wallpothiella arceuthobii</u> (Pk.) Sacc., occurred on a number of mistletoe plants examined in the Belair area. Light infections of mistletoe occurred in the Sandilands Forest Reserve from Dawson Cabin to Hadashville.

-43-

-44-

3.3.6. OTHER NOTEWORTHY DISEASES:-

Disease and Organism	Host(s)	Locality	Remarks
<u>Chrysomyxa pirolata</u> Wint. (Cone rust)	Spruce, black	Cat Lake	Very light infection on one tree only.
(Frost Damage)	Larch, Tamarack	Traverse Bay	Moderate in one swamp.
<u>Diplodia</u> <u>tumefaciens</u> (Shear) Zalasky (Macrophoma galls)	Aspen, trembling	Falcon Lake, Eaglenest Lak Garner Lake a Lac du Bonnet	nd
<u>Gymnosporangium</u> <u>clavipes</u> (Cke & Pk) Cke & Pk (Rust)	Serviceberry	Red Rock Lake and Otter Fal	Light infection. ls
<u>Hypoxylon pruinatum</u> (Klotsche) Cke (Hypoxylon canker)	Aspen, trembling	Widely scat- tered through District.	Generally very light. out
<u>Melampsorella</u> <u>caryophyllacearum</u> Schroet. (Yellow witches' broom)	Fir, balsam	Hadashville	Only one tree affected.
Polyporus tomentosus Fr. (White pocket rot		Birds Hill	One fruiting body only found.
<u>Polyporus</u> <u>sulfureus</u> (Bull.) Fries	Ash, green	East Selkirk	Large conk found on one large tree.
Pollaccia elegans Serv. (Leaf and twig blight	Poplar, balsam	Little Grand Rapids and Shoal Lake	Very large infection on one small tree at each location.
<u>Radulum casearium</u> (Morgan) Lloyd (Slash fungus)	Aspen, trembling	Bird, West Hawk, Caddy and Eardley lakes	Occasional fruiting bodies on slash.

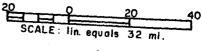


EASTERN MANITOBA

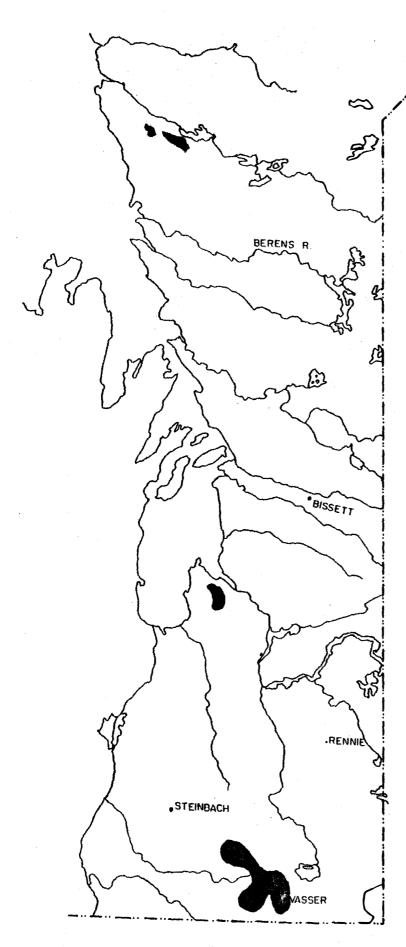
FIG·1

LARCH SAWFLY INFESTATIONS AS DETERMINED BY GROUND AND AERIAL SURVEYS- 1965

> LIGHT MODERATE SEVERE







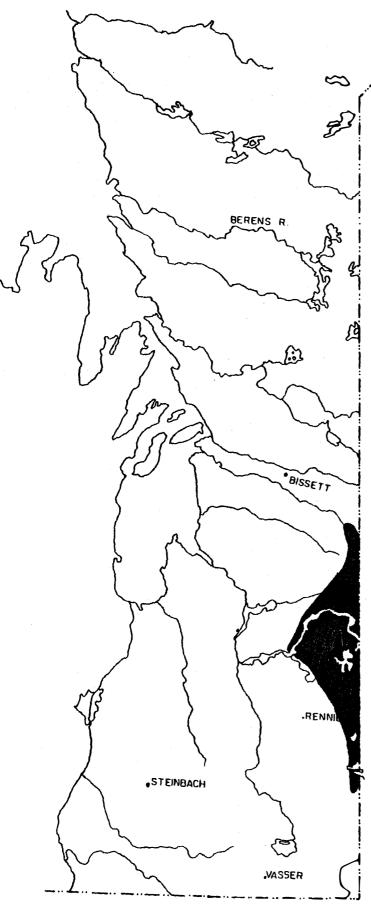
EASTERN MANITOBA

FIG 2

JACK PINE BUDWORM INFESTATIONS AS DETERMINED BY GROUND AND AERIAL SURVEYS - 1965.

> AREAS OF CONTINUOUS MODERATE TO SEVERE DEFOLIATION.



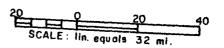


EASTERN MANITOBA

FIG.3

FOREST TENT CATERPILLAR INFESTATIONS AS DETERMINED BY GROUND AND AERIAL SURVEYS-1965.

MODERATE TO SEVERE DEFOLIATION.



4. ANNUAL DISTRICT REPORT

SOUTHERN DISTRICT OF SASKATCHEWAN

1965

by

G. N. Still

CANADA DEPARTMENT OF FORESTRY

FOREST INSECT AND DISEASE SURVEY

WINNIPEG, MANITOBA

March, 1966

4.1 INTRODUCTION

This report deals with forest insect and disease conditions in the Southern District of Saskatchewan. Surveys were carried out from mid-May to mid-October, and 416 insect and 141 disease collections were submitted. In addition to general sampling and special collections, the following survey sub-projects were carried out: egg mass and defoliation surveys of the spruce budworm; larval population sampling of the boxelder twig-borer; and a small mammal survey in the Cypress Hills Provincial Park.

Three hours and 30 minutes of chartered flying were used for aerial reconnaissance of the Cypress Hills Provincial Park. The co-operation and assistance received from personnel of the Saskatchewan Department of Mines and Natural Resources and the Canada Department of Agriculture is gratefully acknowledged.

The fall cankerworm was the most prominent and widespread defoliator, and caused moderate to severe defoliation of farm shelterbelts at numerous locations, and spider mite infestations were common on spruce plantings throughout the District. The aspen leaf beetle was also widespread, but moderate to severe skeletonizing was restricted to one area.

Conspicuous frost damage occurred at numerous locations, particularly to aspen foliage in the Moose Mountain Provincial Park. Relatively heavy infections of <u>Atropellis</u> canker on lodgepole pine were recorded in the Cypress Hills Provincial Park. Poplar twig blight, leaf rusts and tar spot on willow were widely distributed throughout the District. Needle rust infections on white spruce and lodgepole pine ranged from moderate to severe in the Cypress Hills Provincial Park.

4.2 INSECT CONDITIONS

4.2.1. SPRUCE BUDWORM, <u>Choristoneura fumiferana</u> (Clem.):-Populations of this defoliator remained low and caused only light defoliation of scattered individual white spruce trees in the

-49-

Cypress Hills Provincial Park and on planted white spruce in the Moose Jaw, Swift Current and Cardell areas.

Egg mass and defoliation surveys were initiated in 1960 in the West Block of the Cypress Hills Provincial Park. Results of these surveys, as shown in Table 1, indicate that the outbreak commenced to decline in 1961 and has now reached very low levels.

TABLE 1

Results of Egg-mass and Defoliation Surveys in the Cypress Hills Provincial Forest

(Based on examination of two 18" branch tips from the mid-crown of 5 trees at each sample point.)

Years	No. of points sampled	of foliage	Average No. of egg masses per 100 sq.ft. of foliage	Subsequent defolia- tion (per cent) at sample points
1960	4	259	74	74
196 1	17	302	49	38
1962	16	258	26	25
1963	4	71	15	6
1964	4	76	7	1
1965	4	78	1	wet

** Defoliation estimates will be taken in July, 1966.

4.2.2. SPRUCE SPIDER MITE, <u>Oligonychus ununguis</u> (Jac.):- Light to moderate infestations occurred on planted white spruce at the Coffey Ranch south of Carlyle, and on Colorado spruce in park areas of Yorkton and at Elrose. Light infestations were also commonly noted on spruce plantings at Alsask, Wymark, Indian Head, Yorkton, Maryfield, Katepwa Beach, Grenfell, Weyburn, and Mossbank.

4.2.3. JACK-PINE BUDWORM, <u>Choristoneura pinus</u> Free.:- Larvae were recorded on lodgepole pine at three locations. However, populations were low and defoliation was very light. Collections were taken in the Cypress Hills Provincial Park, and in plantations at Creelman and Caron.

4.2.4. SPRUCE PINEAPPLE GALL APHID, <u>Chermes lariciatus</u> (Patch):- The current needle growth of individual trees and occasionaly small patches of white spruce were lightly to moderately infested in the Cypress Hills Provincial Park, and in the City Park at Yorkton. Elsewhere, light infestations occurred at Wolseley, Creelman, in the Moose Mountain Provincial Park, and in the South Fork and Eastend areas.

4.2.5. BLACK-HEADED BUDWORM, <u>Acleris variana</u> (Fern.):-Light populations were recorded on native white spruce in the West Block of the Cypress Hills Provincial Park, and on plantings in the Moose Mountain Provincial Park. In both instances defoliation was negligible.

4.2.6. LARCH SAWFLY, <u>Pristiphora erichsonii</u> (Htg.):- The larch sawfly caused light to moderate defoliation of several Siberian larch at the Department of Natural Resources headquarters in the West Block of the Cypress Hills Provincial Park, and in tamarack plantations on the Indian Head Forest Nursery Station, and at Wolseley.

4.2.7. FALL CANKERWORM, <u>Alsophila pometaria</u> Harr.:- The fall cankerworm was widely distributed and caused light to severe defoliation of Manitoba maple, white elm, Chinese elm, red maple, green ash and some planted poplar species in farm shelterbelts throughout the District (Figure 1). Manitoba maple suffered moderate to severe defoliation seven miles south of Regina, and similar conditions were recorded in farm shelterbelts throughout the area extending from 12 miles south of Carlyle to one mile south of Alameda. Moderate to severe infestations also occurred in the vicinities of Frontier, Antelope, Simmie, Vesper, Duncairn, Webb, Stewart Valley, Waldeck, Caronport, Central Butte, Eyebrow, Keeler, Chamberlain, Southey, Indian Head, Halbrite, Creelman, Markinch and Montmarte. Light to moderate defoliation of white elm was recorded in the City Park at Yorkton.

4.2.8. ASPEN LEAF BEETLE, <u>Chrysomela crotchi</u> Brown:- The heaviest concentrations of this insect occurred between Indian Head and McLean, where moderate to severe skeletonizing of trembling aspen occurred in localized areas (Figure 2). Light to moderate skeletonizing was also recorded in the Wood Mountain Regional Park, Moose Mountain Provincial Park, and in the Kelliher area. Scattered populations were commonly found elsewhere in the District, but skeletonizing was light.

4.2.9. GRAY WILLOW LEAF BEETLE, <u>Galerucella decora</u> Say:-High populations of adults were observed on willow during the early summer in the East Block of the Cypress Hills Provincial Park. However, larval populations were lower than expected in the latter part of the summer, and only light foliage skeletonizing was recorded. Elsewhere, moderate to severe skeletonizing occurred in scattered patches in the vicinity of Kelliher, and light patches at Churchbridge, Indian Head, Elbow, Rosetown, Kindersley, Cardell, Duff, Moose Mountain Provincial Park and on an occasional planted poplar at Craik.

4.2.10. POPLAR BUD GALL MITE, <u>Aceria parapopuli</u> (Kiefer):-Infestations of this gall mite occurred on trembling aspen and a variety of hybrid poplars examined throughout the District, but it was most abundant on cottonwoods and Northwest poplar west of Moose Jaw.

Light to moderate infestations were recorded on individual trees along the South Saskatchewan and Qu'Appelle rivers, and at Shackleton, Maple Creek and Instow. Moderate to severe damage was noted in a nursery at Estevan and in the vicinity of Chaplin. In the latter area, numerous current and old galls were observed on the branches of trees that had been attacked for several years. 4.2.11. UGLY NEST TORTRIX, <u>Archips cerasivoranus</u> (Fitch):-Scattered nests were commonly found on chokecherry throughout the District, and caused light to moderate feeding damage to individual shrubs. Numerous nests were observed in the Besant Provincial Campsite near Caron, at Willowbrook and in the Moose Mountain Provincial Park. Other collection points were at Wapella, Lebret, Wood Mountain, Outlook and Kyle, but only occasional, scattered nests were found.

4.2.12. BOXELDER TWIG-BORER, <u>Proteoteras willingana</u> Kft.:-Light populations of twig borers were common on Manitoba maple shelterbelts throughout the District. Larval counts at seven permanent sample points are shown in Table 2.

TABLE 2.

Boxelder Twig Border Population Counts Southern District of Saskatchewan - 1965

(Based on the examination of four branches 36 inches long from each of the three crown levels of five trees at each sample point.)

1	Tr	ee Data			f Twigs				Borer
		Av.	Av.	LOW	ER	MI	D	UPPE	
	Av. ht.	Crown depth	Crown width	No. of	No. of	No. of	No. of	No. of	No. of
Location	(ft.)	(ft.)	(ft)		borers	-			
Swift Current	22.0	18.6	14.4	568	31	514	13	481	10
Maple Creek	16.6	12.2	12.0	470	8	497	18	545	11
Moose Jaw	15.0	13.0	12.6	73.5	39	8 1 1	31	769	55
Carlyle	18.6	15.2	11.6	600	68	615	52	628	69
Willowbrook	17.8	15.0	13.6	755	45	602	36	618	27
Indian Head	15.6	13.0	16.6	881	34	952	62	936	99
Findlater	19.8	17.0	17.6	684	9	681	5	524	9

PRAIRIE TENT CATERPILLAR, Malacosma lutescens (N. & 4.2.13. D.):- Large numbers of tents were recorded on chokecherry and rose bushes in localized areas in the vicinity of the Besant Provincial Campsite and defoliation ranged from light to severe. Elsewhere throughout the District, only an occasional scattered tent was observed, and light to moderate defoliation was confined to individual shrubs.

NATIVE ELM BARK BEETLE, Hylurgopinus rufipes 4.2.14. (Eichh.): - Heavily infested, scattered individual native white elm were found along the South Saskatchewan River at Outlook, along the Souris River at Estevan, and along the Qu'Appelle River at Lumsden and north of Broadview.

Host(s) Locality Remarks Insect Light scattered in-Birch, water Wood Mountain Acrobasis betu-Regional Park festations. lella Hulst. (Birch tube maker) Throughout the Light larval populations Maple, Mani-Acronicta spp. but no appreciable defo-District. (Dagger moths) toba Ash, Willow, liation. A. americana Harr. on maple and ash Birch, white Poplar in the Assiniboia and Cardell areas: A. dactylina Grt. on willow along the Maple Creek; A. impressa on willow in the Moose Mtn. Provincial Park; A. lepusculina Gn. on poplar in the McLean Prov. Campsite; A. duadrata Grt. on birch in the Round Lake area. <u>Altica alni</u> Willow Broadview Low populations; no (Harris) visible damage. (Flea beetle)

OTHER NOTEWORTHY INSECTS :-4.2.15.

Insect	Host(s)	Locality	Remarks
<u>Archips</u> <u>negundana</u> (Leaf roller)	Maple	Indian Head, Moose Jaw, Mossb ank, Cardell and Ernfold	Light leaf rolling common.
<u>Biston cognataria</u> (Guenee) (Pepper- and-salt moth)	Birch, white Maple, Manitoba Aspen, trembling Willow	Churchbridge, Rocanville, Indian Head, Goodeve and Broadview	Light populations; no visible defoliation.
<u>Buccalatrix</u> <u>canadensisella</u> Chambers (Birch skeletonizer)	Birch, white and water	Wood Mountain Regional Park, Round Lake and Moose Mountain Provincial Park	Very light skeletonizing.
<u>Calligrapha alni</u> Schffr. (Leaf beetle)	Aspen, trembling Villow	Western half of District	Scattered very light defoliation.
<u>Cecidomyia</u> <u>negundinis</u> Gill. (Boxelder gall midg e)	Maple, Manitoba	Throughout District	Light infestations on scattered individual trees.
<u>Chermes cooleyi</u> Gillette (Cooley spruce gall aphid)	Spruce, white	Throughout District	Moderate damage to new growth of individual trees; infestations generally light.
<u>Choristoneura</u> <u>conflictana</u> (Wlk.) (Large aspen tortrix)	Aspen, trembling	Elbow Provincia Forest, Maple Creek and Cypress Hills Provincial Park	Scattered light infestations.

Insect	Host(s)	Locality	Remarks
<u>Chrysomela</u> <u>scripta</u> F. (Cottonwood leaf beetle)	Cottonwood	Along the South Saskatchewan River northwest of Stewart Valley	Light to moderate defoliation of scattered young trees.
<u>Cimbex</u> <u>americana</u> Leach (Elm sawfly)	Elm, white	Assiniboia	Low populations; no appreciable defolia- tion.
<u>Compsolechia</u> <u>niveopulvella</u> (Cham.) (Leaf roller of aspen)	Aspen, trembling	Wood Mountain Regional Park, Broadview, Indian Head, Elbow, and White City	Light leaf rolling.
<u>Corythucha</u> elegans Drake (Lace bug)	Chokecherry Willow	Caron and Scout Lake	High populations caused light to moderate and oc- casional severe leaf discolouration.
<u>Dichelonyx</u> <u>backi</u> (Drake) (Green rose chafer)	Aspen, trembling Birch, water Poplar, balsam Willow	Cypress Hills Provincial Park	Scattered concentra- tions of high populations; no appreciable damage.
<u>Dioryctria</u> sp. (Snout moth)	Spruce, white	Ernfold and West Block Cypress Hills Provincial Park	Moderate to severe infestations of cones on individual patches of trees.
<u>Dioryctria</u> <u>renicullela</u> (Grote) (Spruce coneworm)	Spruce, white	West Block Cypress Hills Provincial Park and Moose Mtn. Provincial Park	Scattered light populations; no appreciable damage.

4.2.15. OTHER NOTEWORTHY INSECTS (CONT'D)

Insect	Host(s)	Locality	Remarks
<u>Epicauta</u> <u>fabricii</u> (LeConte) (Ash- grey blister beetle)	Caragana	Carlyle, Moose Jaw and Assiniboia	Notably high populations.
<u>Eriosoma</u> <u>americanum</u> (Riley) (Woclly elm aphid)	Elm, white	Throughout District	Light infestations common.
Erannis tiliaria (Harris) (Linden looper)	Maple, Manitoba Elm, white	Birsay, Indian Head and Maple Creek	Light populations associated with <u>A. pometaria</u> (Harris)
<u>Epinotia</u> <u>solandriana</u> Linn. (Leaf roller)	Poplar Willow Aspen, trembling	Regina, Goodeve and CypressHills Provincial Park	Light leaf rolling.
Eriophyes fraxinflora (Felt) (A mite)	Ash, green	Wascana Park (Regina), River- hurst and Buffalo Pond Provincial Park	Light to moderate infestations in scattered patches and on individual trees.
<u>Gonioctena</u> <u>americana</u> Schff. (American aspen beetle)	Aspen, trembling	Cypress Hills Provincial Park	Scattered patches of light to moderate defoliation of reproduction.
<u>maculata</u> (Harris)	Willow Maple, Manitoba	Wymark, Blad- worth, Moosomin, Maple Creek, Duff and Broad- view.	Scattered patches of light defoliation; notable numbers of larvae along the Maple Creek.
Homoglaea hircina Morr. (Owlet moth)	Aspen, trembling Cottonwood	McLean Pro- vincial Campsite, Caron and Stewart Valley	Low populations; no noticeable defoliation.

-

14

\$12

4.2.15. OTHER NOTEWORTHY INSECTS (CONT 'D)

Insect	Host(s)	Locality	Remarks
<u>Hyphantria</u> <u>cunea</u> (Drury) (Fall webworm)	Maple, Manitoba Chokecherry Elm, white Ash, green Birch, white	Buffalo Pond Provincial Park and Round Lake	Occasional moderate to severe webbing and defoliation.
<u>Itame</u> <u>loricaria</u> Evers. (A looper)	Willow Aspen, trembling Ash, green	Broadview, Indian Head, Elbow, White City and Regina	Low populations; no appreciable defoliation.
<u>Leptocoris</u> <u>trivittatus</u> (Say) (Boxelder bug)	Maple, Manitoba	Indian Head Forest Nursery Station and Estevan City Park	Extremely high populations observed in the Estevan City Park congregating in large masses on tree trunks, leaves and on the ground. High incidence of eggs.
			Only light populations at Indian Head.
<u>Lepyrus</u> <u>palustris</u> Scop. (A weevil)	Willow Poplar Cottonwood Aspen, trembling	Broadview, Duff, Cypress Hills Provincial Park, Church- bridge, Indian Head and Stewart Valley	
<u>Lithocolletis</u> <u>salicifoliella</u> Cham. (Aspen blotch miner)	Aspen, trembling	McLean Provincia Campsite and Duf	l Scattered patches of f light leaf mining.
<u>Lopidea dakota</u> Knight (Caragana plant bug)	Caragana Maple, Manitoba	Throughout District	Relatively high populations, but little noticeable damage.

4.2.15. OTHER NOTEWORTHY INSECTS (CONT D)

....

Insect	Host(s)	Locality	Remarks
Magdalis armicollis (Say) (Red elm bark weevit)	Elm, white	Hyde	Lightly infested in- dividual trees; some parasitism by <u>Chalci</u> sp. and <u>Braconid</u> sp. noted.
<u>Mordwilkoja</u> <u>vagabunda</u> (Walsh) (Poplar vagabond aphid)	Aspen, trembling Cottonwood	Caron, Duff, Goodeve, McLean Provincial Camp- site, Lemsford Ferry Regional Park and Langen- burg	Light to moderate infestations on individual trees and in occasional small, localized patches.
<u>Nematus unicolor</u> Marl. (S _a wfly)	Birch, white	Moose Mountain Provincial Park	Scattered light defoliation.
<u>Neodiprion</u> <u>virginianus</u> com- plex (A sawfly)	Pine, lodgepole	Cyp re ss Hills Provincial Park	Individual trees lightly defoliated.
Nymphalis antiopa (L.) (Mourning- cloak butterfly)	Cottonwood Willow Elm	Caron, Briercrest, and Clearwater Lake	Small localized patches of light to moderate defoliation of willow at Clear- water Lake. Scattered light defoliation of individual trees elsewhere.
<u>Oberea</u> <u>schaumi</u> Lec. (Long-horned wood borer)	Aspen, trembling	Whitewood	Light infestation.
<u>Operophtera</u> <u>bruceata</u> (Hulst.) (Bruce spanworm)	Aspen, trembling Maple, Manitoba Chokecherry Willow	Throughout District	Light populations common.

Insect	Host(s)	Locality	Remarks
<u>Orsodacne</u> <u>atra</u> Ahr. (Leef beetle)	Aspen, trembling Willow	Duff, Cypress Hills Provincial Park and Moose Mountain Provincial Park	Scattered patches of light defoliation (associated with <u>G</u> . <u>americana</u> (Schffr.) in the Cypress Hill
<u>Orthosia</u> <u>hibisci</u> Gn. (An owlst moth)	Poplar Caragana Willow Ash, green	Caron, Moosomin, and Carlyle	Light populations but no visible damage.
<u>Paleacrita</u> <u>vernata</u> (Peck) (Spring canker- worm)	Elm, white	Swift Current	Associated with \underline{A}_{\circ} , pometaria (Harr.); caused light defoliation.
<u>Pandemis</u> <u>canadana</u> Kft. (A tortricid)	Ash, green Caragana Willow Aspen, trembling	Throughout District	Light leaf rolling.
<u>Pemphigus</u> <u>populi transvers</u> Riley (Poplar petiole gall aph		Val Marie, Brier- crest, Morse, S _{tewa} rt Valley and Eston	Light infestations.
<u>Petrova</u> <u>albicapitana</u> (Busk.) (Pitch nodule maker)	Pine, Scots and lodgepole	Indian Head Forest Nursery Station and Cypress Hills Provincial Park	Lightly infested individual trees; occasional branch mortality.
<u>Phenacaspis</u> <u>pinifoliae</u> (Fitch) (Pine	Spruce, white Pine, Scots and	Throughout District	Individual trees light to moderately infested in the
needle scale)	lodgepole		Mossbank, Indian Head, Wolseley and Yorkton areas; ligh infestations else-

-60-

4.2.15.

.

Insect	Host(s)	Locality	Remarks
<u>Phyllocnistis</u> <u>populiella</u> Cham, (A leaf miner)	Aspen, trembling Poplar, balsam	Maple Creek, White- wood and Cypress Hills Provincial Park	Light leaf mining.
<u>Phytophaga</u> <u>rigidae</u> (Osten Sacken) (Willow beaked-gall midge)	Willow	Throughout District	Scattered patches and individual clumps lightly to moderately in- fested.
<u>Pikonema</u> <u>alaskensis</u> (Roh. (Yellow-headed spruce sawfly)		Throughout District	Light defoliation of individual trees.
<u>Pikonema</u> <u>dimmockii</u> (Cress.) (Green- headed spruce sawfly)	Spruce, white	Moose Mountain and Cypress Hills Provincial parks, South Fork and Eastend	Low populations; no appreciable defoliation.
<u>Rhabdophaga</u> <u>strobiloides</u> (Walsh) (Willow cone gall)	Willow	Carlyle, Duff, Kelliher, Moosomin, Caron, McLean, Indian Head and Whitewood	Individual trees or small patches lightly to moderately in- fested.
<u>Saperda</u> <u>calcarata</u> Say (Poplar borer)	Aspen, trembling	Broadview	Localized heavy infestation.
<u>Saperda</u> <u>concolor</u> Lec. (Long- horned wood borer)	Willow	Caron, Strongfield, Duff, Indian Head, and Whitewood	Occasional clumps moderately to severely infested, but generally light,

4.2.15. OTHER NOTEWORTHY INSECTS (CONT D)

Insect	Host(s)	Locality	Remarks
<u>Saperda</u> <u>tridentata</u> Olivier (Elm borer)	Elm, white	Hyde	Lightly infested individual trees.
<u>Sciaphila</u> <u>duplex</u> Wlshm. (Leaf roller)	Aspen, trembling	Throughout District	Light leaf rollin
<u>Semiothisa</u> spp. (Loopers)	Pine, lodgepole Tamarack Spruce, white	Cypress Hills and Moose Mountain Provincial parks, Indian Head, Wolseley and South Fork	Notable populatio of <u>S</u> . <u>bicolorata</u> Fabr. on lodgepol pine in the Cypre Hills; high popul tions of <u>S</u> . <u>sexmaculata</u> Pack. associated with <u>P</u> <u>erichsonii</u> (Htg.) on tamarack at Wolseley and Indi Head; light popul tions of <u>S</u> . <u>signa</u> <u>dispuncta</u> on whit spruce in South F and in the Moose Mountain Provinci Park.
<u>Taniva</u> <u>albolineana</u> (Kearfott) (Spruce needle miner)	Spruce, colorado	Swift Current and Indian Head	Very light needle mining.
<u>Xvlomvges</u> <u>dolosa</u> Grt. (Owlet moth)	Aspen, trem ling Poplar, balsam	Goodeve, Moosomin, McLean Provincial Campsite and Moose Mountain Provincial Park	Light populations no visible damage

4.3 DISEASE CONDITIONS

4.3.1. ATROPELLIS CANKER OF PINE, <u>Atropellis piniphila</u> (Weir) Lohman and Cash:- Relatively heavy infections of this canker persist in the Park Block of the Cypress Hills Provincial Park. Thirty trees were examined at three separate points, and approximately 57 per cent were infected. Rust galls, caused by <u>Peridermium harknessii</u> J.P. Moore occasionally occurred on the same trees with the canker.

4.3.2. FIRE BLIGHT, <u>Erwinia amylovora</u> Osr.:- Fire-blight caused concern to residents of Indian Head. Numerous crab-apple trees were killed by the disease, and branch and limb mortality was heavy at several locations throughout the town. Crab-apple trees at 14 locations were moderately to severely infected.

4.3.3. GLOBOSE RUST OF PINE, <u>Peridermium harknessii</u> J.P. Moore:- Patches of infection of lodgepole pine by this rust were common in the Cypress Hills Provincial Park. Individual trees were moderately to severely infected, and an occasional dead tree had resulted from heavy infections.

4.3.4. NEEDLE RUST, <u>Chrysomyxa weirii</u> Jacks.:- Patches of moderately infected white spruce occurred in the Cypress Hills Provincial Park. Last year's needle growth was moderately to severely infected on scattered trees, and considerable defoliation was observed.

4.3.5. LEAF AND TWIG BLIGHT OF POPLAR, <u>Pollaccia radiosa</u> (Lib.) Bald. and **Cif.:** This leaf and twig blight occurred commonly on trembling aspen reproduction throughout the District. The most intense infections were recorded in the Moosomin -Moose Mountain Provincial Park area, and in the Cypress Hills Provincial Park.

4.3.6. CYTOSPORA CANKER, <u>Cytospora</u> <u>chrysosperma</u> Pers. ex Fr.:- <u>Cytospora</u> canker is widely distributed throughout the District, in association with drought-weakened trees. The infection was recorded on cottonwoods and Northwest poplar as well as trembling aspen. Random sampling was carried out at three points in the vicinity of Whitewood; of the 30 trees examined, 43 per cent were infected with the disease, and most were dead. 4.3.7. CHERRY SHOT-HOLE, <u>Coccomyces hiemalis</u> Higgins:-Widespread infections occurred along the Qu'Appelle River Valley, particularly in the Round Lake area. Occasional patches of chokecherry were moderately to severely defoliated and light damage was common. Patches of light to moderate damage were recorded near Indian Head and in the Estevan area. Light infections also occurred in the Cypress Hills Provincial Park and in the Wymark area.

4.3.8. WITCHES BROOM, <u>Apiosporina collinsii</u> (Schw.) Hohn:- Moderate to severe brooming of Saskatoon was common in localized areas. Particularly intense patches of the infection occurred at the Moosomin and McLean Provincial campsites. Collections were also taken in the Wood Mountain Regional Park, and in the Pine-Cree Park area, near South Fork.

4.3.9. TAR SPOT OF WILLOW, <u>Rhytisma</u> <u>salicinum</u> Pers. ex Fr.:- Patches of light to moderate infections of this tar spot of willow were observed in the Cypress Hills Provincial Park and light infections were recorded at the McLean Provincial Campsite, in the Wood Mountain Regional Park and along the Maple Creek.

4.3.10. PORCUPINE DAMAGE: - Considerable mortality of Scots pine occurred in the plantation at Mortlach due to severe bark stripping by porcupines. In the Cypress Hills Provincial Park, individual lodgepole pines were killed in the same manner, and light bark stripping was observed at scattered points. The porcupine population is well distributed throughout the District, and dead animals were a common sight along highways and roads.

4.3.11. FROST DAMAGE:- Late spring frosts caused moderate to severe damage to trembling aspen foliage in the southeast portion of the District, particularly throughout the Moose Mountain Provincial Park. Elsewhere, light damage was common on most tree species, but leaf recovery was good. •

Organism and Disease	Host(s)	Locality	Remarks
<u>Asteroma</u> <u>salicis</u> Rob. & Desm. (Leaf blight)	Willow	Cypress Hills Provin- cial Park and Wood Mountain Regional Park	New regional record; light localized infections.
<u>Bifusella</u> <u>crepidiformis</u> (Needle cast)	Spruce, white	Cypress Hills Provincial Park	New regional record; light needle infections.
<u>Ceuthospora</u> <u>phacidoides</u> Grev.	Juniper, ground	Cypress Hills Provincial Park	New regional record.
<u>Chrysomyxa</u> <u>arctostaphyli</u> Diet. (Rust brooms)	Spruce, white	Cypress Hills Provincial Park	Scattered light brooming of individual trees.
<u>Ciborinia</u> <u>whetzelii</u> (Sear.) (Ink spot)	Aspen, trembling	Kelliher and Cypress Hills Provincial Park	Very light leaf infections.
<u>Cytospora</u> <u>horrida</u> Sacc. (Canker)	Birch	Cypress Hills Provincial Park	New regional record.
<u>Dothiorella</u> <u>pyrenophora</u> (Fr.) Sacc. var. <u>Salici</u> Karst. (Dieback)	₩illow <u>s</u>	Cypress Hills Provincial Park	New regional record.
<u>Fomes</u> <u>igniarius</u> (L. ex Fr.) Kickx. (Heart rot of poplar)	Aspen, trembling	Throughout District.	Infections common.
<u>Gloeocoryneum</u> <u>cinereum</u> (Dearn.) Weindlmayr (Needle cast)		Cypress Hills Provincial Park	New regional record.

-

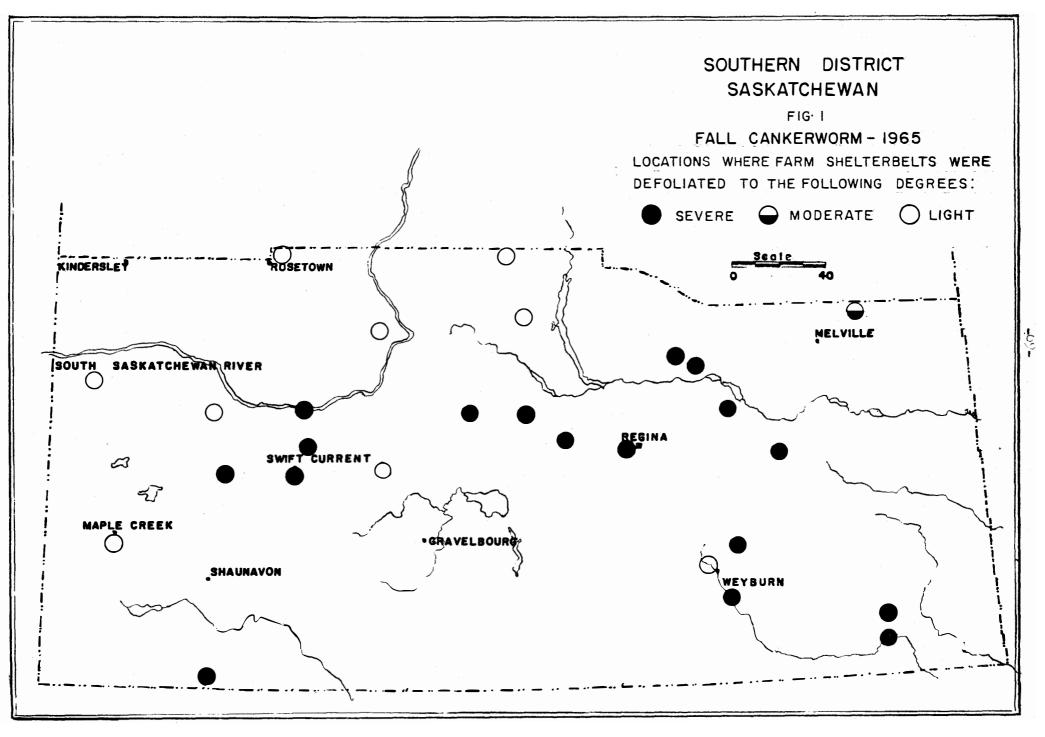
4.3.12. OTHER NOTEWORTHY DISEASES (CONT'D)

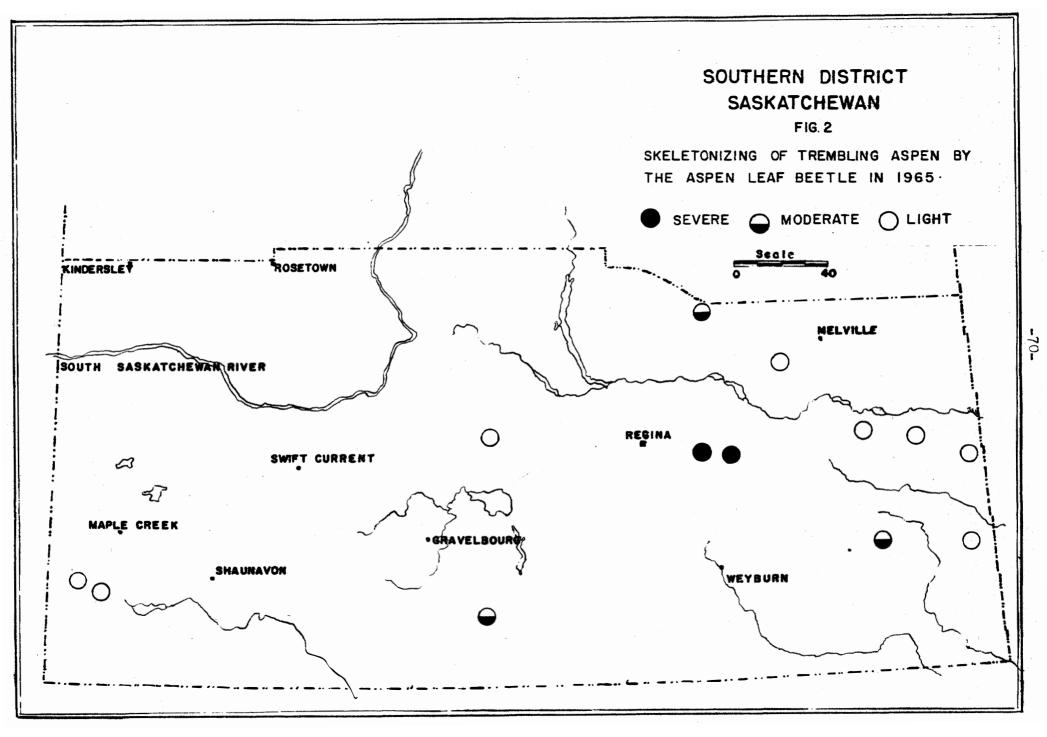
.

Disease and Organism	Host(s)	Locality	Remarks
<u>Godronia seriata</u> (Fries) Birch Seaver (Dieback)	Birch	Cypress Hills Provincial Park	New regional record.
<u>Gymnosporangium</u> sp. (Leaf rust)	Hawthorn Saskatoon	Throughout District.	Patches of light, moderate and severe infections.
<u>Gymnosporangium</u> <u>clavariaforme</u> (Jacq.) D.C. (Leaf rust)	Saskatoon	Stewart Valley	Patches of heavy leaf infections.
<u>Gymnosporangium</u> <u>nidusavis</u> Thaxt. (Leaf rust)	Saskatoon	Outlook Region _a l Park	Patches of severe leaf infections.
<u>Hypodermella</u> <u>ampla</u> (J. J. Davis) Dearn (Needle cast)	Pine, lodgepole	Cypress Hills Provincial Park	Heavy needle in⊸ fections on individual trees.
<u>Hypoxylon</u> pruinatum (Klotsche) Cke. (Hypoxylon canker	Aspen, trembling	Throughout District.	Common; light damage in patches.
<u>Hysterium</u> <u>acuminatum</u> Fries (Leaf spot)	Juniper, ground	Cypress Hills Provincial Park	New regional record
<u>Lophium elatum</u> Grev. (Saprophyte)	Spruce, white Aspen, trembling	Cypress Hills Provincial Park	New regional record
<u>Lophodermium</u> juniperinum (Fr.) deNot (Needle cast)	Juniper, ground	Cypress Hills Provincial Park	New regional record

		1	
Organism and Disease	Host(s)	Locality	Remarks
Lophodermium piceae (Fckl.) V. Hohn (Needle cast)	Spruce, white	Cypress Hills Provincial Park	Light needle infection.
<u>Diplodia</u> <u>tumefaciens</u> (Shear) Zalasky (M _a crophoma gall of poplar)	Aspen, trembling	Wapella	Light to moderate infections.
<u>Melampsora</u> <u>abieti-</u> <u>capraearum</u> Tub. (Leaf rust)	Willow	Wymark and Bladworth	Occasional trees moderately to severely infected; generally light.
<u>Melampsora</u> <u>bigelowii</u> Thuem. (Larch-willow rust)	Willow	Throughout District.	Particularly heavy patches along Maple Creek and at the McLean Provincial Campsite.
<u>Nectria</u> <u>cinnabarina</u> (Tode ex Fr.) Fr. (Canker and dieback)	C _a ragana, Aspen, trembling	Cypress Hills Provincial Park and Scout Lake	Light infections.
<u>Peniophora</u> polygonia (Pers. ex Fr.)Bourd & Galz. (Decay)	Aspen, trembling	Cypress Hills Provincial Park	New regional record.
<u>Phomopsis</u> strobi Syd. (Needle cast)	Pine, lodgepole Spruce, white	South Fork and Cypress Hills Provincial Park	New regional record. Light needle damage common.

Organism and Disease	Host(s)	Remarks	Locality
<u>Phyllosticta</u> <u>viridis</u> Ell. & Kell. (Leaf spot)	Ash, green	Lumsden	Leaves moderately to severely infected on reproduction.
<u>Pleurostromella</u> <u>acerina</u> Petrak (Dieback)	Maple, Manitoba	Cypress Hills Provincial Park	New regional record.
<u>Pollaccia</u> <u>elegans</u> Serv. (Leaf and twig blight of poplar	Poplar, balsam	Cypress Hills Provincial Park	Scattered light infections.
Sclerophoma pithyophila (C ³ da.) Hohn. (Snow blight)	Spruce, white	South Fork	New regional record.
<u>Septoria</u> <u>caraganae</u> (Jacq. Died. (Leaf spot)	Caragana)	Sanctuary	New regional record.
<u>Sporidesmium</u> sp. poss. <u>larvatum</u> (Saprophyte)	Juniper, ground	Cypress Hills Provincial Park	New regional record.
<u>Taphrina pruni</u> (Fckl) Tul. (Plum pocket)	Chokecherry	Goodeve, Indian Head and Wymark	Scattered, localized patches of moderate to severe fruit damage.





5. ANNUAL DISTRICT REPORT

WESTERN DISTRICT OF MANITOBA

1965

by

L. L. McDowall

CANADA DEPARTMENT OF FORESTRY FOREST INSECT AND DISEASE SURVEY WINNIPEG, MANITOBA March 1966

-72-

5.1 INTRODUCTION

Variable weather conditions prevailed in the early part of the 1965 season. Heavy snow and frost during the latter part of May, followed by continued cool wet weather in June retarded foliage development and delayed insect activity.

Field surveys were conducted from mid-May through to mid-October. During this period approximately 12 hours of charter flying time was utilized to cover otherwise inaccessible areas and to determine boundaries of major insect outbreaks and disease infections. Totals of 445 insect and 125 disease samples were submitted to the Winnipeg Laboratory for processing. The co-operation and assistance extended by government personnel and private co-operators during the season is gratefully acknowledged.

Survey sub-projects continued in 1965 were as follows: larch sawfly cocoon collecting to determine parasite dispersal; sequential sampling of larch sawfly eggs to determine defoliation intensity; forest tent caterpillar egg-band survey to forecast population trends; and egg population sampling of the spruce budworm. In addition, several special collections were made for personnel of the Winnipeg and other laboratories and general inquiries dealing with insect and tree disease problems were answered.

The most notable change in insect conditions was the complete collapse of the forest tent caterpillar after several years of severe defoliation. The larch sawfly was again the most widely distributed insect but a sharp decline in populations occurred through the southern sections of the District. A slight increase in populations and distribution of the spruce budworm was noted in the Dawson Bay-Pelican Lake area. A general increase in populations of the yellow-headed spruce sawfly, spruce gall aphid, gray willow-leaf beetle and the fall webworm were recorded.

Disease surveys were intensified in 1965 resulting in new distribution records of common pathogens and the collection of several new fungi. Moderate to severe frost damage to the foliage of deciduous trees was recorded in a number of areas. Needle rusts of spruce were widely distributed through portions of the Riding Mountain National Park, Duck Mountain and Porcupine Forest reserves. Leaf spots and twig and leaf blight of poplars were general throughout the District.

5.2 INSECT CONDITIONS

5.2.1 LARCH SAWFLY, <u>Pristiphora erichsonii</u> Htg.:- Population levels remained essentially the same as in previous years in the northern portion of the ^District but were considerably lower in the southern section (Fig. 1). Sawfly emergence was somewhat retarded and a wide range of instars were present in most stands throughout the feeding period.

Very light defoliation occurred in Riding Mountain National Park and surrounding areas. Sparse foliage production was evident in a number of tamarack swamps, which was attributed to freezing temperatures and heavy snow in the latter part of May and continuing cool weather during June and July. Generally light defoliation was recorded through the Duck Mountain Forest Reserve with the exception of light to moderate feeding occurring on scattered reproduction in the vicinity of Singush Lake. North of Mafeking to the Overflowing River, overall defoliation was moderate with occasional patches of moderate to severe north of the Red Deer River and light to moderate between Baden and Powell. A small stand of tamarack, east of Whitefish Lake in the Porcupine Forest Reserve was moderately defoliated, but elsewhere in the District defoliation ranged from only a trace to light.

Sequential sampling of egg populations was carried out in four permanent plots and infestation ratings, based on the utilization of current shoots for oviposition are shown below:

Location	Number of shoots examined	Number of curled shoots	Infestation Rating 1965
Norgate Road, R.M.N.P. #108	80	3	Light
Central Road, R.M.N.P. #107	60	l	Light
Cowan #111	100	4	Light
Steeprock #104	120	6	Light

A total of 200 larvae were dissected from cocoons collected in plot 108, Riding Mountain National Park. Effective parasitism was 33 per cent by <u>Bessa</u> <u>harveyi</u> (T.T.) and 7 per cent by <u>Mesolieus tenthredinis</u> Morley.

5.2.2 SPRUCE BUDWORM, <u>Choristoneura fumiferana</u> (Clem.):- Several changes in the status of the spruce budworm were noted in 1965. Although an increase in populations and distribution was recorded, infestations were still restricted to localized areas (Fig. 2). In the Dawson Bay area, overall defoliation of white spruce was light with occasional trees along the shoreline showing light to moderate defoliation. This infestation is more or less confined to a two mile area south of the Dawson Bay Fisheries road, with light defoliation of scattered trees south to the Red Deer River.

New areas of light defoliation of both white spruce and balsam fir were recorded on Rose Island in Swan Lake and light to moderate along the northeast shore of Pelican Lake. In the latter area the infestation covered approximately two square miles. Moderate to severe defoliation, covering ten square miles occurred in the northern half of Birch Island. Light to moderate defoliation of scattered white spruce was recorded at the northern tip of Maggie Island. Single larval collections were made at the Overflowing River and in the central portion of the Duck Mountain Forest Reserve. Aerial surveys conducted over Riding Mountain National Park failed to register any defoliation in areas where heavy infestations were reported in previous years.

5.2.3 YELLOW-HEADED SPRUCE SAWFLY, <u>Pikonema alaskensis</u> (Roh.):- Populations of this sawfly increased noticeably and they were more widespread in 1965. In Riding Mountain National Park, defoliation of white spruce ranged from light to moderate in the twonsite of Wasagming, at Rolling River, Katherine, Whitewater, Whirlpool and Ministic lakes. Moderate to heavy defoliation of scattered spruce was recorded from Audy Lake south to the Park boundary. Elsewhere defoliation was light and confined to single open growing trees. Larvae were also collected from black spruce in this area but caused only a trace of defoliation. Relatively high larval populations were present in black spruce stands from Mafeking north to the Overflowing River. However, defoliation, ranging from moderate to heavy occurred in scattered patches and was more or less confined to the uppermost foot of foliage.

Populations were generally light and widely distributed throughout the remainder of the District and defoliation ranged from a trace to light.

5.2.4 BLACK_HEADED BUDWORM, <u>Acleris variana</u> (Fern.):- Low populations of this species occurred on both white and black spruce in Riding Mountain National Park but in all instances defoliation was very light. Larval collections were also made at several scattered locations in the Duck Mountain Forest Reserve and at Swan, Pelican and Armit lakes but only a trace of defoliation was noted.

5.2.5 SPRUCE GALL APHID, <u>Chermes lariciatus</u>, (Patch):- A slight increase in populations and distribution was recorded in 1965. Galls were found commonly throughout the Riding Mountain National Park; moderate to severe damage occurred to a small patch of black spruce at Rolling River and light to moderate on white spruce in the vicinity of Whirlpool and Audy lakes. In addition, light populations were observed at the Overflowing River, Minitonas, Sandy Bay, Rose Island, Pelican and Whitefish lakes.

5.2.6 WHITE-PINE WEEVIL, <u>Pissodes strobi</u> (Peck):- This insect was collected from both jack pine and black spruce. In the Riding Mountain National Park a light to moderate infestation was recorded on open growing black spruce in the vicinity of Whirlpool River. Light leader damage occurred along the Mt. Agassiz Road and at Moon Lake. Infested leaders were common in jack pine plantations south of Birch River along No. 10 Highway. A single collection was made from jack pine regeneration at Cowan.

5.2.7 UGLY-NEST CATERPILLAR, <u>Archips cerasivoranus</u> (Fitch):- Populations were relatively light through most of the District. However, heavy concentrations of nests were recorded on choke cherry at Mile 4 Norgate Road, Katherine and Audy lakes in Riding Mountain National Park, and at Ochre River and McCreary. Very light populations occurred on scattered choke cherry along the central road

in Duck Mountain Forest Reserve.

5.2.8 GRAY WILLOW-LEAF BEETLE, <u>Galerucella decora</u> Say:- High populations of this beetle were prevalent throughout the District and moderate to severe skeletonizing of willow foliage was common in a number of areas. In Riding Mountain National Park, severe skeletonizing was recorded between miles 12 and 17 along the Audy Lake Road, south of Audy Lake to the Park Boundary, at mile 17 on the Norgate Road, and along the north shore of Clear Lake. Elsewhere skeletonizing ranged from light to moderate. Several small patches of aspen south of Audy Lake suffered light to moderate damage to the foliage.

In the agricultural areas, moderate to severe skeletonizing occurred in the vicinity of Norgate, Horod, Crawford Park, Eackham, Sandy Lake, Erickson and Eden. Light populations were recorded through the extreme southeast portion.

Although populations were somewhat lower in the northern section, light to moderate skeletonizing was common in the Duck Mountain and Porcupine Forest reserves, as well as in the Dauphin, Garland, Camperville, Swan River, Birch River, Mafeking and Baden areas.

5.2.9 ASPEN LEAF BEETLE, <u>Chrysomela crotchi</u> Brown:- Although adult beetles were

found commonly throughout the District, a marked decline was recorded in overall larval population. Light skeletonizing of both trembling aspen and balsam poplar occurred in the southern portion of Riding Mountain National Park, and at widely scattered points in the Duck Mountain and Porcupine Forest reserves. Very light populations were noted at Lakeland, Glenella, Clanwilliam, Erickson, and Newdale in the agriculture areas.

5.2.10 AMERICAN ASPEN BEETLE, Gonioctena americana (Schaef.):-

Populations were relatively light and widely distributed in 1965. A small stand of pale type aspen along the Norgate Road and scattered reproduction in the vicinity of Katherine Lake was lightly defoliated. Several small patches of light defoliation were recorded between Childs Lake and the west boundary of the Duck Mountain Forest Reserve and six miles north of Birch River in the Porcupine Forest Reserve. Elsewhere defoliation ranged from a trace to light and was usually confined to single open growing trees.

5.2.11 FALL WEBWORM, <u>Hyphantria cunea</u> (Drury):- Although an increase in populations and

distribution was recorded in 1965, defoliation remained light. In all instances not more than three trees were infested and larvae were collected from both Manitoba maple and balsam poplar. Following is a list of collection points: Gladstone, Neepawa, Woodside, Rossburn, Plumas, Mafeking and north of Birch River in the Porcupine Forest Reserve. Two mass collections were taken for rearing and the recovery of the parasite, <u>Compsilura concinnata Mg</u>.

5.2.12 PRAIRIE TENT CATERPILLAR, Malacosoma lutescens (N. & D.):-

Although this tent maker was widely distributed and collected from both chokecherry and rose, populations were relatively low and caused very little defoliation. It was most prevalent in the agriculture areas of Sandy Lake, Oakburn, Strathclair, Grandview, Glenella and Ochre River.

5.2.13 FOREST TENT CAPTERPILLAR, <u>Malacosoma disstria</u> Hbn.:- A complete collapse of all major infestations in the District occurred in 1965. Heavy snow and freezing temperatures during the latter part of May and continuing cool weather in June was a contributing factor in the termination of the outbreak. Aspen foliage in many areas suffered heavy frost damage. Only three larval collections were made, two in the Porcupine Forest Reserve and a third at Camperville. Defoliation was light at all points and confined to single trees. A note of interest was the exceptionally high populations of the parasitic fly, <u>Sarcophaga aldrichii</u> Park. in the Whitefish Lake area. The rapid build up in populations of this parasite during the past two years was also a contributing factor in the overall decline of the forest tent caterpillar.

Egg-band surveys conducted in the fall to forecast population trends showed that further decreases will occur in 1966. The results are shown in the following table with a comparison of counts in 1964.

Summary of Forest Tent Caterpillar Egg-band Sampling Riding Mountain National Park and Western District of Manitoba 1965

(based on examination of 3 co-dominant trembling aspen at each point)

Location	A v. d.b.h. (ins.)		Av. Crown depth (ft.)		-bands tree	Defoliation forecast for 1966.
Western District Rossburn (4 miles south)	3.3	27.8	19.3	0.0	0.0	Nil
Neepawa (8 miles east)	3.1	20.3	12.0	0.0	0.0	Nil
Dauphin (6 miles west)	3.0	22.5	15.3	0.0	0.0	Nil
Winnipegosis (2 miles south)	3.3	26.0	13.6	0.0	0.0	Nil
Camperville (2 miles west)	3.0	25.3	14.0	հ4.6	0.0	Nil
Whitefish Lake (Porcupine For. Res.)	4.5	30.5	16.3	12.0	0.0	Nil
Birch River (4 miles north)	4.0	28.5	15.5	17.6	0.0	Nil
Riding Mountain Nat. Pk	8					
Wasagaming	5.6	35.5	18.6	0.0	0.0	Nil
Audy Lake Road	4.0	26.3	16.5	0.0	0.0	Nil
North Gate	4.5	28.5	16.3	0.0	0.0	Nil

5.2.14 MOURNING_CLOAK BUTTERFLY, Nymphalis antiopa (Linn.):-

Observations and collection of this species showed that defoliation ranged from light to moderate on individual scattered trees. Trembling aspen along the Norgate Road and in the vicinity of Katherine and Audy lakes in Riding Mountain National Park suffered light to moderate defoliation. Light defoliation of willow was recorded at Dauphin Lake, Swan River, Mafeking and on Rose Island in Swan Lake.

Danar and a state of the state			
Insect	Host(s)	Locality	Remarks
Acrobasis betulella Hlst. (Birch tube maker)	Birch, white	Ethelbert	Localized infestation; light damage.
Alsophila pometaria (Harr) (Fall canker- worm)	Maple,) Manitoba	Amaranth	Very light populations; no defoliation.
Choristoneura conflictana (Large (Wike) (Large tortrix)	Aspen, trem- bling	Audy Lake. (Riding Mtn. Nat. Park)	Single collection; Low populations
Feralia jocosa (Gn.) (Green striped spruce cater- pillar)	Spruce, white Fir, balsam	Riding Mtn. Nat. Park and Duck Mountain For. Reserve	Light scattered popu- lations.
Fenusa dohrnii Tischb. (Alder leaf miner)	Alder	Southern half of District	Populations lower than pre- vious year; defoliation light.
<u>Halisidota</u> <u>maculata</u> (Harr) (Spotted tussock moth)	Aspen, tremblin Poplar, balsam Alder Willow		Found commonly but causing no damage.
Hemicroa crocea Four. (Striped alder sawfly)	Alder	Overflowing River Armit Lake and Swan River	Single larvae per collection point.
<u>Itame</u> <u>loricaria</u> Evers. (A looper)	Willow	Rid iag Mtn. Nat Park and Camperville	. Very light populations; no defoliation.

5.2.15 OTHER NOTEWORTHY INSECTS:-

5.2.15 OTHER NOTEWORTHY INSECTS: - (Cont'd)

Insect	Host(s)	Locality	Remarks
Lambdina fisellaria (Guen.) (Hemlock looper)	Spruce, white Fir, balsam Willow	Rose Island and Whitewater Lake	Low larval populations.
Lepyrus palustris Scop. (A weevil)	Aspen, trem- bling	Overflowing River	One collection; no damage.
Lithocolletis salicifoliella Cham. (Aspen blotch miner)	Aspen, trem- bling	Throughout District	Scattered light infes- tations.
Malacosoma pluviale (Dyar.) (Western tent cater- pillar)	Rose	Riding Mtn. National Park	Single nest at mile 10 along the Norgate Road.
Mordwilkoja vagabunda (Walsh) (Poplar vagabond aphid)	Aspen, trem- bling	Riding Mtn. National Park, Duck Mtn. and Porcupine Forest reserves	Widely distributed; very light damage.
Nematus <u>limbatus</u> (Cress) (Willow sawfly)	Willow	Overflowing River	Light defoliation of several willow clumps.
Neodiprion spp. (Jack pine sawflies)	Pine, jack	Whitefish Lake and Cowan	Single colonies of N. <u>maurus</u> Roh. and N. <u>virginianus</u> complex; trace of defoliation.
Orgyia antiqua (Linn) (Rusty tussock moth)	Willow	Rossburn and Porcupine For. Reserve:	Very light populations; no defoliation.
Pikonema <u>dimmockii</u> (Cress) (Green-headed spruce sawfly)	Spruce, white and black	Throughout District	Common; usually found in association with the yellow-headed spruce sawfly but caused very little defoliation.
Phenacaspis pinifoliae (Fitch) (Pine needle scale)	Spruce, white	Gilbert Plains	Damage light; two trees infested.

5.2.15 OTHER NOTEWORTHY INSECTS: (Cont'd)

Insect	Host(s)	Locality	Remarks
Petrova albicapitana Busk. (Pitch nodule maker)	Spruce, white	Riding Mtn. National Park	Populations low; no damage.
Phytophaga <u>rigidae</u> O.S. (Beaked willow gall)	Willow	Northern por- tion of Dis- trict	Widely scattered in low numbers.
Proteoteras willingana (Kft.) (Boxelder twig borer)	Maple, Manitoba	Ethelbert and Amaranth	Very low populations
Rhabdophaga strobiloides (Walsh) (Willow cone gall)	Willow	Riding Mtn. National Park and parts of Northern por- tion of District	Light gall populations; widely distributed.
Schizura concinna (J.E. Smith) (Red-humped cater- pillar)	Aspen, trem- bling	Riding Mtn. National Park	Single collection; trace of defoliation.
<u>Tetralopha</u> <u>asperatella</u> (Clem.) (A webworm)	Aspen, trem- bling	Roblin area and Duck Mountain Forest Reserve	Light damage occurred in small patches.
Zeiraphera fortunana Kft. (Spruce bud moth)	Spruce, white	Riding Mtn. National Park and Duck Mtn. Forest Reserve	Widely scattered; no visible defoliation.

5.3 DISEASE CONDITIONS

5.3.1 FROST DAMAGE:- Heavy snowfall accompanied by freezing temperatures between May 26 and May 28, followed by

continued cool weather caused widespread injury to the foliage of aspen and, to a lesser degree, other deciduous trees. In most instances damage was patchy and ranged from light to moderate. However, ground and abrial surveys showed that moderate to severe damage occurred through most of the Minnedosa and Birdtail valleys. Patches of light to moderate damage were common throughout the Riding Mountain National Park and light damage occurred along the southern slopes of the Duck Mountain and Porcupine Forest reserves. Light scattered patches occurred in the Winnipegosis, Camperville, Duck Bay area. Refoliation was slow in the affected regions and new leaves which were smaller in size remained pale in color throughout the season. A trace of frost damage was also recorded to the new growth of spruce and larch but did not appear to have any lasting effects.

5.3.2 SPRUCE NEEDLE RUST, <u>Chrysomyxa ledicola</u> Lagerh.:- This rust was collected from black spruce in three areas: Riding Mountain National Park where infection was light at the South Gate, Moon Lake and along the Mt. Agassiz Road; in the Duck Mountain Forest Reserve where light to moderate infections were present on young open growing trees at Singush, Blue and Wellman lakes; and at Whitefish Lake in the Porcupine Forest Reserve.

5.3.3 YELLOW WITCHES: BROOM OF SPRUCE, Chrysomyxa arctostaphyli Diet .:-

Although this disease was widely distributed throughout the western half of the District, conspicuous brooming was observed in only two locations; the first in a small stand of black spruce along the Rolling River Road in Riding Mountain National Park and the second on scattered trees along the east shore of Whitefish Lake in the Porcupine Forest Reserve.

5.3.4 INK SPOT, <u>Ciborinia whetzelii</u> (Seav.) Seav.:- Commonly found throughout Riding Mountain National Park, with the heaviest infection (ranging from moderate to heavy) of aspen occurring between Miles 8 and 9 along the Audy Lake Road. Several other small patches of light damage were recorded between Gilbert Plains and Grandview along Highway No. 5.

5.3.5 LARCH_WILLOW RUST, <u>Melampsora bigelowii</u> Thuem.:- Scattered localized patches of willow were lightly infected in the McKinnon-Scott Creek area and at Whitewater and Audy lakes in the Riding Mountain National Park. Other areas of light infection occurred in the Ochre River, Dauphin, Ashville region and at the Waterken and Overflowing rivers.

5.3.6 TWIG AND LEAF BLIGHT OF ASPEN, Pollacia radiosa (Lib.) Bald. & Cif.:-

Although this pathogen was generally found throughout the District overall damage was light. It was most prevalent in the Riding Mountain National Park, in the southern portion of the Duck Mountain Forest Reserve and in the agriculture areas of Shoal Lake, Newdale, Russell, Birtle and Oakburn. It was usually collected from scattered reproduction aspen.

5.3.7 A LEAF SPOT, Septoria musiva Pk.:- Widespread infections of this pathogen were recorded

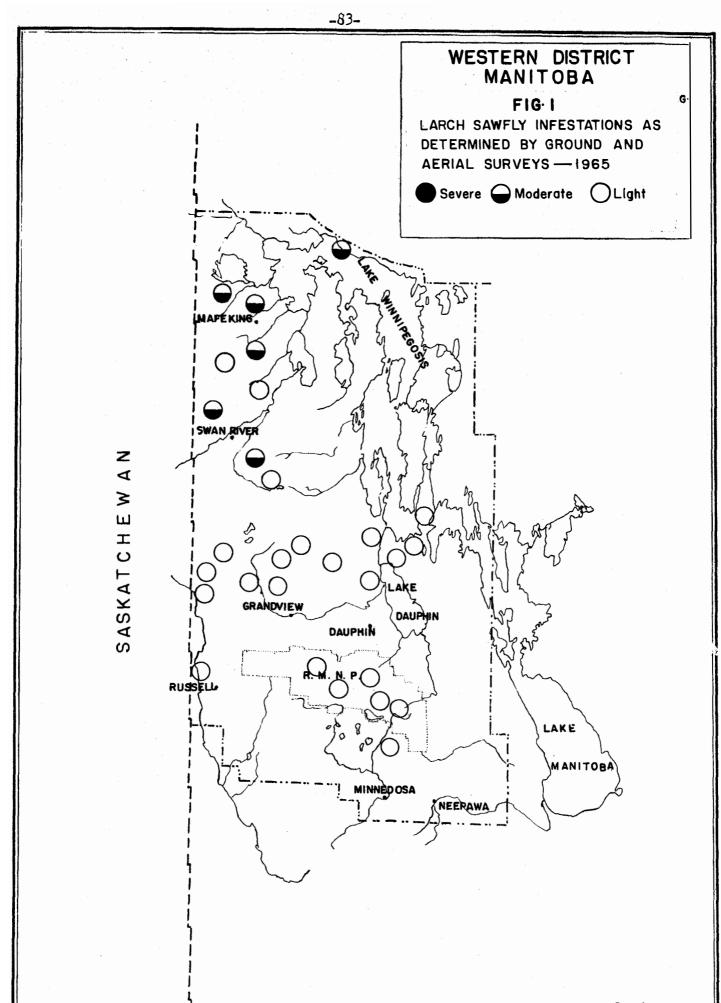
in 1965. Scattered patches of light to moderate damage were common throughout the Riding Mountain National Park, Duck Mountain Forest Reserve and in the Durban-Benito - Bowsman-Birch River section. Continuous moderate to severe leaf spotting occurred from Ashville east to Dauphin, Ochre River and St. Rose. Localized patches of light infection were recorded around Winnipegosis, Meadow Portage, Toutes Aides and south to Methley.

5.3.8 OTHER NOTEWORTHY DISEASES:-

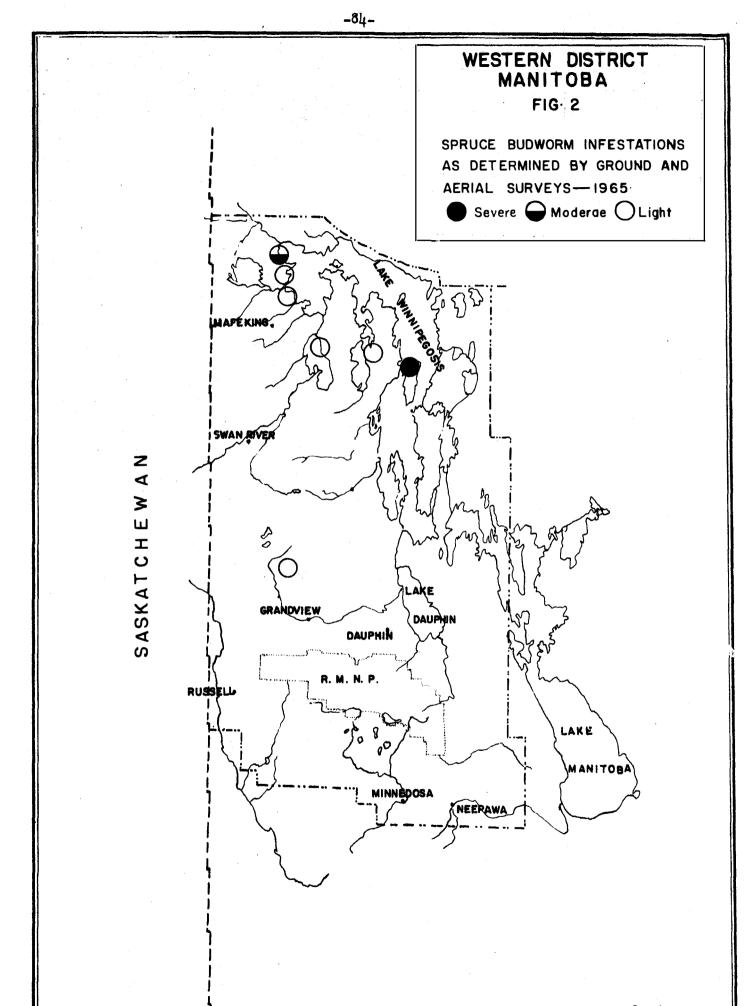
Organism and Disease	Host(s)	Locality	Remarks
Arceuthobium americanum Nutt. (Jack-pine mistletoe)	Pine, jack	Cowan	Occasional broom on scattered trees.
Chrysomyxa weirii Jacks. (Spruce needle rust)	Spruce, white	Riding Mountain National Pa rk	Light infection in a small patch of white spruce located in Forest Research area.
Drepanopeziza populorum (Desm.) V. Höhn (Leaf spot)	Aspen, trembling	Roblin	Scattered light damage from Roblin west to ManSask. boundary.
Fomes igniarius (L. ex F.) Kickx (White trunk rot)	Aspen, trembling	Riding Mountain Nat. Park, Porcupine For. Res. & Swan Lk.	Found commonly through- out these areas.
Fomes pinicola (Swartz). Cke (Cubicle rot)	Spruce, white	Riding Mountain Nat. Park and Duck Mtn. For. Reserve	Collections from widely scattered locations.
Hypoxylon pruinatum (Klotsche) Cke. (Hypoxylon canker)	Aspen, trembling	Camperville, Porcupine and Duck Mtn. For. reserves & Swan River	General throughout the district but most common in these areas.
Melampsora medasae Thuem (Larch aspen rust)	Aspen, trembling	St. Rose, Shev- lin, McCreary and Erickson	Infections light at all locations.

5.3.8 OTHER NOTEWORTHY DISEASES:- (Cont'd)

Organism and Disease	Host(s)	Locality	Remarks
Diplodia tumefaciens (Shear) Zalasky (Macrophoma gall)	bling	tributed	Localized infections; light branch mortality.
Periderium harknessii Moore (Gall rust)	Pine, jack and Scots	Cowan Birch River	Galls collected from single trees.
Phragmidium speciosum (Fr.) Cke. (Leaf rust)		Northern half of District	Heavy infection at Dawson Bay and the Overflowing River near black spruce stands.



Scale



Scale O

35

6. ANNUAL DISTRICT REPORT

NORTHERN DISTRICT OF MANITOBA

1965

by

R. W. Hancox

CANADA DEPARTMENT OF FORESTRY

FOREST INSECT AND DISEASE SURVEY

WINNIPEG, MANITOBA

March, 1966

6.1 INTRODUCTION

Surveys to determine the distribution and intensity of forest insects and diseases were carried out in Northern Manitoba and in the Amisk - Cumberland lakes area of Saskatchewan from May 10 to October 14. During this period 626 insect and 221 disease samples were submitted to the Winnipeg laboratory. Approximately 39 hours of chartered flying time and 18 hours 35 minutes supplied by Manitoba Government Air Service and 3 hours 35 minutes by Saskatchewan Department of Natural Resources were utilized for surveys and general mapping in inaccessible areas. The co-operation of the personnel of the Renewable Resources Branch of the Manitoba Department of Mines and Natural Resources, the Manitoba Government Air Service and the Department of Natural Resources of Saskatchewan in carrying out this work is gratefully acknowledged.

Cool, wet weather accompanied by heavy frosts prevailed throughout May and early June. Temperatures remained cool during July, but were near normal during the remainder of the season. The adverse spring weather retarded foliage growth and insect development by about two weeks, and probably contributed to the termination of the forest tent caterpillar outbreaks in Northern Manitoba. These conditions also retarded larval development of the spruce budworm, but had little or no effect on populations. The spruce budworm infestation at Namew Lake extended northward to Kisseynew Lake, covering an additional 36 square miles in Manitoba and north and west to the Mari - Wildnest lakes area of Saskatchewan. There was a marked decrease in larch sawfly populations in the northern section of the District.

Disease conditions remained unchanged. Yellow witches brooms on black spruce were common throughout the District.

Special and mass collections of insects were made for research projects at the Winnipeg and other laboratories. Subprojects and special sampling methods were continued as follows: (1) egg population sampling of spruce budworm; (2) strip cruises for the appraisal of tree mortality caused by the spruce budworm; (3) larch sawfly cocoon collections to determine the parasite complex; (4) sequential sampling of larch sawfly egg populations; (5) forest tent caterpillar egg band survey to forecast infestation levels in 1966; and (6) a small mammal survey was carried out at three locations. The sixth annual survey of the Thompson-Smoke-Easement area was carried out, and the results are shown in the appropriate section of this report.

6.2 INSECT CONDITIONS

SPRUCE BUDWORM, Choristoneura fumiferana (Clem.):-6.2.1. High populations of the spruce budworm persisted throughout the Namew Lake infestation. In 1965, it covered an area of 951 square miles, with some 886 square miles of moderate to severe and 65 square miles of light defoliation of balsam fir and white spruce (Figure 2). There was a northward extension from the Embury Lake area to Kisseynew Lake, covering an area of 36 square miles in Manitoba. This extension also occurred westward into Saskatchewan, to the Mari - Wildnest lakes area. There was no notable change in the western boundary; the infestation decreased from moderate to light defoliation over 25 square miles west of Rocky Lake, increased from light to moderate in an 8square mile area east of Rocky Lake, extending southward to Root Lake, almost terminated in a 6-square mile area south of Egg Lake to Atik, and expanded to include 5 square miles west of Pothier Lake. In the area from Simonhouse Lake east to Iskwasum Lake, infestation intensity decreased from moderate to light and patches (about one square mile) of moderate defoliation were noted north of Iskwasum Lake along the Grassy River, along the southeast shore of Third Cranberry Lake (about 5 square miles), and in a 2-square mile area along the south and east shires of Second Cranberry Lake.

Elsewhere, moderate to severe defoliation of spruce and balsam fir was recorded on islands in Sisipuk Lake on the Churchill River, and light to moderate defoliation occurred over some 1000 acres of mature white spruce near Sandy Bar Point on Playgreen Lake, 15 miles west of Norway House.

Generally low populations, with defoliation ranging from a trace to 10 per cent of the current foliage, was recorded at Reed, Elbow, Granville, Highrock, Chisel and Harding lakes, and at Nelson House. Mortality of spruce and balsam fir was noted in patches up to 15 acres, along the north shore of Rocky Lake, between Egg and Goose lakes, at Sturgeon Landing, between Goose and Athapapuskow lakes, around Athapapuskow Lake at South Bay, West Arm, North Arm and Sourdough Bay area, at Schist Lake, Mystic Lake, at the north ends of Saskoba and Maraiche Takes, along the east side of Amisk Lake from Denare Beach to Meridian Creek, and along the west side of Missi Island. Some light mortality was also observed along the north shore of Simonhouse Lake.

Egg sampling was again carried out at 12 sample plots, the results of which are not yet available.

Relatively high egg populations were noted throughout the area during the latter part of the season, indicating that the infestation will continue at the moderate to severe level in 1966.

6.2.2. LARCH SAWFLY, <u>Pristiphora erichsonii</u> (Htg.):- Aerial surveys revealed a marked decrease in population of the larch sawfly in the northern section of the District (Figure 1). On August 18, 1965, larvae were noted just hatching in the Chipewyan - Tadoule lakes area, along the Wolverine River to NejaniliniLake, in the Neultin, Windy lakes area, and south to Lac Brochet. As a result only light defoliation was detected, and very few curled shoots were observed.

Low larval populations occurred throughout the southern section, except at The Bog, where up to 60 per cent defoliation was recorded. Defoliation, ranging from a trace to light, was noted at Radio Range, Westray, Prospector, Reed - Chisel, Herblet, Ospwagan, Cormorant and Gods lakes, and west of Dunlop.

6.2.3. BLACK-HEADED BUDWORM, <u>Acleris variana</u> (Fern.):- This budworm was found commonly in most spruce and balsam fir stands throughout the District. However, populations remained low and feeding damage ranged from only a trace to a maximum of 10 per cent. The highest populations were recorded at Paint, Wekusko, Wintering and Big Sand lakes. 6.2.4. BALSAM-FIR SAWFLY, <u>Neodiprion abietis</u> complex:- Populations of this sawfly were at very low levels throughout northern Manitoba. The highest populations were noted at Rocky Lake, where up to 20 per cent defoliation was recorded in a small localized patch of white spruce. A trace of defoliation occurred on white spruce at Elbow Lake and Thicket Portage, and on black spruce at Oxford Lake.

6.2.5. YELLOW-HEADED SPRUCE SAWFLY, <u>Pikonema alaskensis</u> (Roh.):-Populations remained low and defoliation was light and generally confined to a few twigs per branch in widely scattered spruce stands. White spruce was lightly defoliated at Nelson House, Harding, Isbister, Wintering, Sipiwesk, Island, Reed, Chisel, Wekusko, Morton and Cormorant lakes, Grand Rapids, Westray and the Radio Range near The Pas. Black spruce was lightly defoliated at Natawahanan, Ospwagan, Wintering, Cauchon, Sipiwesk, Island, Eyrie, Russel and Morton lakes.

6.2.6. GREEN-HEADED SPRUCE SAWFLY, <u>Pikonema dimmockii</u> (Cresson):- This sawfly was common in spruce stands throughout the District. It was most abundant on white spruce at Cauchon Lake, where 20 per cent defoliation was recorded on 50 per cent of the trees. A trace to light defoliation occurred on white spruce at Cranberry, Portage, Wintering, Witchai, Isbister, Ospwagan, Duck, Island, Reed, Chisel and Wekusko lakes, at Thicket Portage and Radio Range, and on black spruce at Wintering, Cauchon, Reed, Herblet, Eyrie, Laurie, Burntwood and Lynn lakes, and at Radio Range, Thompson, Wabowden, Sawbill Bay and Grand Rapids.

6.2.7. SPRUCE PINEAPPLE GALL APHID, <u>Chermes lariciatus</u> (Patch):-Light to moderate populations of this gall-forming aphid were observed at widely scattered points. Moderate populations occurred on white spruce at Iskwasum, Elbow, Harding and Duck lakes and on black spruce along the Nelson and Burntwood rivers and at Sipiwesk Lake. Low populations were noted on white spruce at Reed, Wintering, Wekusko, Chisel and Simonhouse lakes, at Thicket Portage, Radio Range and Grand Rapids, and on black spruce at Ospwagan, Wintering, Egg and Herblet lakes. 6.2.8. SAWFLIES ON JACK PINE, <u>Neodiprion</u> spp:- Populations were very low and widespread, thus caused no serious defoliation. The species occurring in order of abundance were: <u>N. virginian</u> complex, <u>N. maurus</u> Roh., and <u>N. manulus manulus</u> Schedl.

<u>N. virginianus</u> complex occurred in jack pine stands at Westray and Sisipuk Lake on the Churchill River. Defoliation ranged from a trace to light at Westray and two trees were 20 per cent defoliated at Sisipuk Lake. <u>N. maurus</u> caused light defoliation on an occasional tree at Amisk Lake, and <u>N. nanulus</u> <u>nanulus</u> caused a trace of defoliation on occasional branches near Easterville.

6.2.9. FOREST TENT CATERPILLAR, <u>Malacosoma disstria</u> (Hbn.):-The forest tent caterpillar infestation in the Northern District of Manitoba completely terminated in 1965. Only one larval collection was made near The Pas airport, and no defoliation was recorded. Although several egg bands were collected in the Channing - Big Island Lake area, most were unhatched and no living larvae were observed. On May 13, several colonies of newly hatched larvae were observed in The Pas, but following a snow storm May 18 and several days of killing frost, no forest tent caterpillar larvae were present. This adverse weather may have been an important factor in the decline of this insect.

Egg-band surveys were carried out at 9 widely scattered points, and results were negative in all cases, as indicated in the following table:-

TABLE 1

.

Forest Tent Caterpillar Egg-Band Survey Records - 1965

Northern District of Manitoba

(Based on the examination of 3 co-dominant trembling aspen at each point.)

Location	Av. dbh (ins.)	Av. ht. (ft.)	Av. crown depth (ft.)	Av. no. of egg bands per tree	Defoliation forecast 1966
Amisk Lake, Sask.	2.5	28	22	0	Nil
Channing, Man.	3.0	29	23	0	Nil
Radio Range, The Pas air- port.	2.5	28	14	0	Nil
Cranberry Portage.	2.5	28	21	0	Nil
Big Island Lake.	3.0	25	19	0	Nil
Wanless.	2.5	30	20	0	Nil
ManSask. boundary - Carrot River					
Valley.	2.5	30	20	0	Nil
Westray.	3.0	23	17	0	Nil
Reed Lake.	4.0	32	15	0	Nil

6.2.10. ASPEN LEAF BEETLE, <u>Chrysomela crotchi</u>, Brown:- Populations of this beetle were generally lower in 1965. Relatively high numbers occurred at Radio Range and near Cranberry Portage, where up to 30 per cent defoliation was recorded on young aspen up to 2-1/2 inches d.b.h. Defoliation, ranging from a trace to light, occurred at Big Island, Simonhouse, Reed, Elbow, Amisk, Egg, Granville and Burntwood lakes, and at Channing, Westray, near Grand Rapids, and Easterville.

6.2.11. THE BIRCH LEAF SKELETONIZER, <u>Buccalatrix canadensisella</u> Cham.:- Aerial surveys revealed moderate skeletonizing of birch along the Churchill River from Granville to Southern Indian lakes, and on several islands in Highrock Lake. Birch foliage was 30 per cent skeletonized at Granville, Molson and Island lakes, and a trace to light skeletonizing occurred at Sipiwesk, Duck, Cotton, Red Sucker, Laurie, Russel, Highrock, Morton and Kiskitto lakes.

6.2.12. GRAY WILLOW LEAF BEETLE, <u>Galerucella decora</u> (Say):-Relatively high populations of adults occurred throughout most of the District during the early part of the season, but resultant larval populations were low. Moderate skeletonizing of willow foliage occurred in a small area at Radio Range, and a trace to light was recorded at Westray, in the Carrot River Valley west of The Pas, at Root, Island, Amisk, Goose, Elbow, Wekusko and Gods lakes, near Cranberry Portage, Atik, Snow Lake, Wabcwden and Grand Rapids.

6.2.13. ASPEN BLOTCH MINER, <u>Lithocolletis salicifoliella</u> Cham.:-Lower populations of this blotch miner were evident in 1965. Light infestations damaged 20 per cent of the aspen foliage at Reed and Chisel lakes, and 10 per cent at Simonhouse Lake. A trace of foliage damage was also observed at Radio Range, Cranberry Portage, Amisk Lake, along the Nelson River, at Westray and near Grand Rapids and Easterville.

6.2.14. STRIPED ALDER SAWFLY, <u>Hemichroa crocea</u> (Fourcroy):-This sawfly caused up to 40 per cent defoliation of alder clumps along lake shores of Neultin Lake, 30 per cent at Cormorant Lake, and up to 20 per cent at Granville, Eyrie, Lac Brochet, Highrock and Kiskitto lakes. Very light defoliation occurred at other widely scattered points throughout the District. 6.2.15. A WILLOW SAWFLY, <u>Nematus limbatus</u> Cress : - Defoliation of willow ranging from 10 to 30 per cent was recorded in The Pas -Prospector area, at Chisel, Wekusko, Simonhouse, Sisipuk, and Granville lakes, in the Snow Lake - Wekusko area, near Westray, and at The Bog.

6.2.16. OTHER NOTEWORTHY INSECTS :-

Insect	Host(s)	Locality	Remarks
<u>Aceria parapopuli</u> (Keifer) (Poplar bud gall mite)	Aspen, trembling	Big Island, Pat- rick lakes, Nelson River	Light damage at collection points.
Adoxus obscurus (Linn.) (Western grape rootworm)	•	North Star Road, Simonhouse Lake, Chisel, Wekusko lakes area	Low populations; very light feeding.
<u>Altica ambeins</u> <u>alni</u> (Harr.) (Alder flea beetle)	Alder	Egg Lake area	Low populations of adults; light defoliation.
<u>Altica populi</u> Brown. (Poplar flea beetle)	Alder Roplar balsam	Sisipuk Lake, Westray	A trace to light defoliation.
<u>Anoplonyx cana-</u> <u>densis</u> Hgtn. (A sawfly)	Tamarack	Windy and Gods lakes	Very low popula- tions; no conspicuous damage.
Anoplonyx luteipes (Cress.) (A sawfly)	Tamarack	Radio Range, Chisel, Reed, Herblet lakes, Wabowden area	Low populations; no noticeable de- foliation.
<u>Aphid</u> sp. (A plant louse)	Alder Fir, balsam	Throughout the District	Common on alder foliage; light on balsam fir at Cran- berry Portage.

6.2.16. OTHER NOTEWORTHY INSECTS (CONT'D)

and the second second

Insect	Host(s)	Locality	Remarks
Archips <u>cerasi-</u> <u>voranus</u> (Fitch) (Ugly-nest caterpillar)	Cher ry, Çhok e	Rocky Lake, Radio Range	Localized infesta- tions; light to moderate feeding damage.
Arge <u>clevicornis</u> Fab. (The sawfly)	Alder, Willow Birch, white,	•	Low populations; a trace of defoliation.
<u>Arge pectoralis</u> Leach. (Birch sawfly)	Alder	Burntwood and Cormorant lakes	Localized infesta- tion; 20 to 30 per cent defoliation o some clumps.
<u>Argyrotaenia</u> <u>oc-</u> <u>cultana</u> Free. (A leaf roller)	Fir, bals <i>a</i> n	Morton Lake	Very low popula∞ tions.
Badebecia urti- cana Hbn. (A leaf roller)	Aspen, trembling	Root Lake	Light damage to leaves on occasion trees.
Campaea perlata Gn. (The fringed looper)	Willow, Aspen, trembling	Westray, Atik, Sisipuk and God's lakes	Lowpopulations; light feeding damage.
<u>Cecidomyia</u> <u>balsa-</u> <u>micola</u> Lintner. (Balsam gall midge)	Fir, balsem	Egg Lake	Needles lightly infested.
<u>Chermes cooleyi</u> Gill. (Cooley spruce gall aphid)	Spruce, white	Nelson House, Cormorant Lake	Light damage to needles.
Choristoneura conflictana (Wlk.) (Large aspen tortrix)	Aspen, trembling	Sisipuk Lake	20 per cent of aspen foliage damaged in small area.

6.2.16. OTHER NOTEWORTHY INSECTS:-

n to the second second	a ta a a a a a a a a a a a a a a a a a		
Insect	Host(s)	Locality	Remarks
<u>Choristoneura</u> <u>pinus</u> Free. (Jack-pine bud- worm)	Pine, jack	Grand Rapids	Occasional larvae; a trace of de- foliation.
<u>Chrysomela knabi</u> Brown. (A leaf beetle)	Poplar, balsam	Oxford Lake	Very low popula- tions; no visible damage.
<u>Cicadellid</u> sp. (A leaf hopper)	Aspen, tremb- ling, Ålder, Willow, Bop- lar, balsam, Birch, white	Th r oughout the District	Moderately high populations at most sample points.
<u>Crocsus lati-</u> <u>tarsus</u> Norton. (Dusky birch sawfly)	Birch, white	Russel Lake	light defoliation on occasional trees.
Dimorphoptoryx pinguis (Nort.) (A sawfly)	Birch, white	Witchai, Isbis- ter, Sisipuk, Chisel, Simon- house lakes	Low pop ulations; defoliation ranging from a trace to 10 per cent.
<u>Dioryctria</u> <u>reni-</u> <u>culella</u> (Grote) (Spruce coneworm)	Spruce, black and white	Throughout the forested area	Low populations, except at Amisk Lake where moderate popu- lations were recorded.
Ectoedemia popu- lella Busch (Ribbed petiole gall)	Aspen, trembling	Oxford Lake	Light damage in a localized area.
<u>Epinotia soland-</u> <u>riana</u> Linn. (A leaf roller)	Aspen, trembling	Sisipuk and Granville lakes	Low population; light damage to the foliage.

••

in the second second

Insect	Host(s)	Locality	Remarks
<u>Eriophyes</u> sp. (A mite)	Aspen, tremb- ling, Birch, white, Alder, Willow, Bop- lar, balsam	Throughout the district	Common; damage ranged up to 60 per cent.
<u>Eupithecia</u> <u>fil-</u> <u>mata</u> Pears. (A looper)	Spruce, white spruce, black	At widely scattered points	No visible de- foliation; low populations.
<u>Eupithecia</u> <u>luteata</u> Pack. (A looper)	Spruce, white, Spruce, black, Tamarack	Widely scattered sample points	Low population; no noticeable defoliation.
<u>Fenusa dohrnii</u> Tischbein (European alder leaf miner)	Alder	Egg, Chisel, Sisipuk, Gran- ville, Southern Indian, Highrock lakes. Westray and Pine Island	Damage ranged from a trace at Westray to 60 per cent of foliage at Chisel Lake.
Gonioctena ameri- cana (Schaeffer) (American aspen beetle)	Aspen, trembling	The Pas and Cranberry Por- tage	Defeliation ranging up to 20 per cent.
<u>Gr_acillarid</u> sp. (A blotch miner)	Willow, Birch, white, Alder	Reed, Paint lakes, Wabowden	80 per cent of foliage damaged on 50 per cent of willow clumps near Wabowden. Light at other points.
<u>Griselda radicana</u> Wlshm. (A leaf roller)	Spruce, white, Fir, balsam	Wintering and Sisipuk lakes	Very low popula- tions; no noticeable defoliation.
<u>Halisidota macula</u> <u>ta</u> (Harris) (Spotted tussock moth)	- Alder, Willow, Aspen, tremb- ling, Poplar, balsem	Simonhouse, Kis- kitto, Gods lakes and West- ray	A trace to light defoliation.

6.2.16. OTHER NOTEWORTHY INSECTS (CONT D)

	• .		1		

Insect	Host(s)	Locality	Remarks
<u>Hylurgopinus</u> <u>rufipes</u> Eichhoff. (Native elm bark beetle)	Elm	5 mi. west of The Pas	First record of elm bark beetle in northern Manitoba.
Lithophane amanda Sm. (An owlet moth		Wintering, Cross, Cotton lakes	Very low popula- tions.
<u>Malacosoma plu-</u> <u>viale (Dyar)</u> (Western tent caterpillar)	Birch, white, Alder, Willow, Ash, mountain	Amisk and Cross lakes	Up to 40 per cent defoliation of white birch at Amisk Lake; 10 per cent at Cross Lake.
Meroptera pravel- la Grt. (A pyralid moth)	Aspen, trembling	Highrock Lake	Low populations.
<u>Mordwilkoja</u> <u>vagabunda</u> Walsh. (Poplar vagabond aphid)	Aspen, trembling	Aspen groves throughout the District	Low populations; damage ranged up to 20 per cent.
<u>Nematus populi</u> (Marl) (A saw- fly)	Aspen, trembling	Cranberry Por- tage	Localized infesta- tion; 10 per cent defoliation.
<u>Operophtera</u> <u>bru-</u> <u>ceata</u> (Hulst) (Bruce spanworm)	Aspen, trembling, Willow	Westray and Radio Range	No conspicuous de- foliation.
<u>Orgyia antiqua</u> (L.) (Rusty tus- sock moth)	Willow, Poplar, bal- sam, Alder, Birch, white	points	Very low popula- tions; no evidence of feeding damage.
<u>Orsodaone atra</u> Ahr. (A leaf beetle)		Paint, Sisipuk, lakes and North St _a r Road	Low adult popula- tions; a trace of defoliation.

6.2.16.	OTHER	NOTEWORTHY	INSECTS	(CONTID)
			, ,	
		× .		

Insect	Host (s)	Locality	Remarks
<u>Pandemis canada</u> - <u>na Kft. (A leaf</u> roller)	Aspen, trembling, Willow	R oot and S isipuk lakes	Very low numbers.
<u>Pemphigus populi</u> <u>transversus</u> Riley (Poplar petiole gall aphid)	Poplar, balsem, Aspen, trembling	Highrock, Sisi- puk, Wintering, Harding, Reed and Oxford lakes	Severe on balsam pop- lar at Highrock Lake; light at all other sample points.
<u>Petrova albica-</u> <u>pitana</u> Busck. (Pitch nodule maker)	Pine, jack	Radio Range, Simonhouse and Chisel l _a kes	Low populations; very light damage.
<u>Phratora ameri-</u> <u>cana canadensis</u> Brown. (A leaf beetle)	Aspen, trembling, Birch, white	Reed and Natawa- hunan lakes	Low adult popula- tions; a trace of defoliation.
Phyllocolpa sp. (A sawfly)	Poplar, balsam,		
(***********	Aspen, trembling, Willow	Throughout the District	Widespread light to moderate damage to foliage.
Phytophaga rigi- dae (Osten Sacken) (Willow cone gall midge)	Willow	Widely scattered points	Moderate on several clumps at Radio Range and Herblet Lake; light at all other points.
<u>Pissodes</u> <u>strobi</u> (Peck) (White- pine weevil)	Pine, jack	Root lake and Radio Range	Low adult populations.
<u>Pristiphora sis-</u> <u>kiyouensis</u> Marl. (A sawfly)	Birch, white	Chisel and Gods lakes	Infestation light in both areas.
<u>Rhabdophaga</u> <u>stro-</u> <u>biloides</u> (Walsh) (Beaked willow gall)	Willow	Throughout the District.	Generally distribu- ted; damage light.

-

6.2.16 OTHER NOTEWORTHY INSECTS (CONT D)

and the second second

i

Insect	Host(s)	Locality	Remarks
<u>Sciaphila</u> <u>duplex</u> Wlshm. (A leaf roller)	Aspen, trembling	Cranberry Por- tage, Wekusko and Sisipuk lakes	Light feeding at all collection points.
<u>Semiothisa sexma-</u> <u>culata</u> Pack. (Green larch looper)	Tamarack	Tamarack stands throughout the District	Common in most tama- rack stands; highest populations at Gods Lake.
<u>Syneta pilosa</u> Brown. (A leaf	Spruce, black,		
beetle)	Spruce, white, B ir, balsam	Throughout the forested area	Low adult popula- tions; no conspicuous damage.
<u>Tetralopha</u> <u>aspera-</u> <u>tella</u> Clem. (Aspen webworm)		Reed and High- rock lakes	Very low populations; a trace of feeding damage.
<u>Toumeyella numis-</u> <u>maticum</u> (P. & McD. (Pine tortoise scale)) Pine, jack	Sawbill Bay	Light infestation.
<u>Trichiocampus</u> <u>irregularis</u> (Dyar) (A sawfly)	Willow	Eyrie, Big Sand, Neultin and Chatwin lakes; Lac Brochet.	30 to 40 per cent de- foliation at Neultin and Chatwin lakes; light at all other points sampled.
<u>Trichiosoma</u> <u>tri-</u> <u>angulum</u> Kby. (A sawfly)	Poplar, bal- sam, Aspen, trembling, `irch, white		Very light in- festations.
<u>Zale duplicata</u> <u>largera</u> Sm. (An cwlet moth)	Pine, jack	Patrick Lake	Low adult popula- tions.
Zeiraphera <u>for-</u> <u>tunana</u> Kft. (spruce bud moth)	Spruce, white	The Pas Airport, Reed and Wekusko lakes	Populations very low; trace of damage.

6.3. TREE DISEASE CONDITIONS

6.3.1. A RUST BROOM, <u>Chrysomyxa arctostaphyli</u>, Diet.:- Rust brooms caused by this pathogen were common on black spruce, with the highest incidence of brooming occurring in the south and central sections of the District. Brooms were noted in the Bog -Westray area, near Prospector, at Reed and Chisel lakes, from Wekusko to Wabowden, throughout the Thompson Smoke Easement area, at Oxford, Northern Indian and Neultin lakes, and at Lac Brochet. Infections varied from 1 to 3 brooms on 10 to 20 per cent of the trees. The heaviest infection was recorded on black spruce at Cross Lake, and near Lac Brochet. Six brooms were observed on a large mature white spruce on Pine Island in Cumberland Lake.

SPRUCE NEEDLE RUSTS, Chrysomyxa spp.:- The spruce 6.3.2. needle rusts, C. ledi, de Barry and C. ledicola, Lagerh., were widely scattered throughout the District. C. ledi was recorded on white spruce at Granville Lake and on black spruce at Chisel, Chatwin, Lynn and Burntwood lakes. Infections were generally light with only an occasional needle per branch attacked. C. ledicola was most common, and was found in black spruce stands at Paint, Neultin, Chatwin, Lynn, Laurie, Russel, Highrock and Kiskitto lakes. The most severe infection occurred at Chisel Lake, where up to 75 per cent of the new needles were infected. Elsewhere, infection ranged from a trace to 20 per cent. Light infections also occurred on white spruce at Chisel Lake. C. ledicola was found on the alternate host, Ledum sp., at Natawahuhan, Harding and Chipewyan lakes and at Windy Lake in the N. W.T.

6.3.3. A GLOBOSE RUST GALL, <u>Peridermium harknessii</u> J.P. Moore:- Light to moderate infections of this rust gall were recorded in jack pine stands at Radio Range, west of Reed Lake, near Wekusko and Wabowden and at Sisipuk and Russel lakes. Old rust galls were numerous at Wabowden and no new galls were found at Sisipuk Lake, where previously recorded.

6.3.4. INK SPOT OF ASPEN, <u>Ciborina bifrons</u> (Sear) Sear:-Trembling aspen up to 3 inches dbh were infected by this ink spot from The Pas area to Flin Flon and from Simonhouse Lake to Chisel and Herblet lakes. Infections, ranging up to 10 per cent of the foliage, were recorded at Radio Range, Cranberry Portage, Neso, Simonhouse, Chisel and Herblet lakes. At Egg Lake, the foliage on aspen from 3 to 5 inches dbh was 20 per cent infected, and up to 50 per cent on 1 to 3 inch dbh trees. 6.3.5. A LEAF AND TWIG BLIGHT, Pollaccia radiosa (Lib.) Bald. and Cif.: - This blight was common on young trembling aspen throughout the southern section of the Region. Moderate to severe damage occurred near Cranberry Portage and Thompson, at Sisipuk, Ospwagan, Cauchon, Chisel, Egg and Gods lakes. Light to moderate infections were noted near Goose, Reed, Herblet, and Highrock lakes, Radio Range and at Westray.

6.3.6. A LEAF AND TWIG BLIGHT, <u>Pollaccia elegans</u> Serv.:-Balsam poplar was infected by this blight at widely scattered points. The most conspicuous damage was recorded at Cranberry Portage where the foliage on 1/2-inch dbh trees was 60 per cent infected. Young balsam poplar at Harding Lake showed 40 per cent infection, while 20 per cent of the foliage was infected at Neso Lake, Thicket Portage, and Westray.

6.3.7. LARCH-WILLOW RUST, <u>Melampsora bigelowii</u> Thuem:- Light infections of this rust on willow **Were** widespread throughout the District. Collections were taken at Reed, Chisel, Herblet, Paint and God's lakes, Radio Range, Bakers Narrows, Prospector and Westray.

6.3.8. TAR SPOT, <u>Rhytisma salicinum</u> (Pers.) Fr.:- Moderate to severe infection of willow was recorded at Windy Lake in the N.W.T., and Neultin Lake in the northern section of the District. Light to moderate attacks occurred at Herblet, Sisipuk, Granville, Southern Indian, Chatwin, Highrock and God's lakes, Lac Brochet and Wekusko.

6.3.9. POWDERY MILDEW, <u>Uncinula salicis</u> (Dc. ex Mer.) Wint.:-Moderate to severe infections of this disease were noted on willow at Southern Indian and Highrock lakes. Light infection occurred at Burntwood and Kiskitto lakes. Balsam poplar was also lightly infected at Kiskitto Lake.

6.3.10. MACROPHOMA GALLS, <u>Diplodia tumefaciens</u> (Shear) Zalasky: A light infection was recorded near the mouth of the Overflowing River, where galls were found on 4 out of 10 trembling aspen and 3 out of 10 balsam poplar.

6.3.11. FUME DAMAGE: - Sulphur dioxide fumes caused discolouration of foliage on several tree species in patches within a radius of 6 miles around the smelters at Flin Flon and Thompson. At Flin Flon the most conspicuous browning occurred south and west of the smelter, and at Thompson in an arc from the southwest to the southeast. Discoloration of foliage was most conspicuous on white birch, trembling aspen, and willow; damage ranging up to 80 per cent on aspen, 70 per cent on willow, and 60 per cent on white birch between 2 and d-1/2 miles south of Thompson. Balsam poplar, jack pine, spruce, pincherry, Saskatoon and laborador tea also showed a trace of damage within small scattered patches.

6.3.12. HAIL AND WIND DAMAGE :- Aerial surveys in northern Manitoba indicated that severe hail storms in 1964 caused lesions resulting in branch mortality on jack pine and spruce. Conspicuous orange-coloured flagging on jack pine was noted. However, needles had dropped off the dead spruce branches and damage was not particularly noticeable from the air. Patches of hail damage, ranging in size from 10 to 40 square miles, were detected at the northeast end of Landing Lake, north west of Oxford Lake, from Knee Lake to Gods Lake, between Edmund and Sharpe lakes, and in the Joint, Laidlaw, Windy lakes area. High winds (from 65 to 80 m.p.h.) accompanied by hail stones from 1/2 to 1 inch in diameter were reported at Island Lake in late July, 1964, at at the east end of God's Lake in September 1964. On August 4, 1965, high winds blew down scattered aspen and spruce in a narrow strip along the south side of Reed Lake.

6.3.13 FROST DAMAGE :- Below average temperatures during May and early June resulted in light frost damage to foliage of several decidious trees. Aspen, willow and alder were lightly damaged by frost in patches throughout the southern section of the District. This damage caused irregular leafing of aspen with many clones having leaves much smaller and lighter in colour than normal. 6.3.14. OTHER NOTEWORTHY DISEASES: -

N

Disease and Organism	Host(s)	Locality	Remarks
Arceuthobium americanum Nutt. (Jack-pine mistletoe)	Pine, jack	Southern section of the District	No new occurrences recorded.
Arceuthobium pusillum Peck. (Dwarf mistletoe of black spruce)		Southern section of the District	No change in occur- rence or distribution.
<u>Diatrype disci-</u> <u>formis</u> (Hoffm. ex Fr.) (A die- back)	Alder	Mol <i>s</i> on Lake	Occasional dead branches noted.
<u>Diatrypella</u> <u>faracea</u> (Fr.) Nits. (A dieback)	Ålder	Big Sand Lake	Occasional branches infected on one clump.
Drepanopeziza populorum (Desm.) V Hohn (A leaf spot)	Aspen, trembling	Westray	20 per cent of foliage in 80 per cent of trees in- fected over a small area.
Favolus alveolari (Dc. ex Fr.) Quel (A decay)		Granville Lake	Light on an occasional clump.
<u>Gymnosporangium</u> <u>nidus-avis</u> Thaxt. (A rust)	Sa ska toon	Radio Range and Reed Lake	30 per cent of leaves and fruit attacked at Radio Range; 10 per cent at Reed Lake.
<u>Hysterium</u> <u>acuminatum</u> Fries. (A needle cast)	Juniper	Radio Range	50 per cent of one clump infected.

6.3.14.	OTHER	NOTEWORTHY	DISEASES	(CONT D)

Disease Organism	Host(s)	Locality	Remarks
Lophodermium fili- forme Darker. (A needle cast)	Spruce, black	Northern Indian Lake	20 per cent of the needles on 70 per cent of trees in- fected in lower crown.
<u>Lophodermium</u> <u>pinastri</u> (Schrad. ex Fr.) Chev. (A needle rust)	Pine, jack	Sawbill Bay	Light infection on one tree.
<u>Melampsora abieti-</u> <u>capraearum</u> Tub. (A rust)	Willow	Amisk Lake	30 per cent of foliage on 30 per cent of willow clumps infected.
<u>Melampsora</u> <u>medusae</u> Thum, (Larch-aspen rust)	Aspen, trembling	Egg and Chisel lakes	Light infection on scattered trees.
<u>Melampsora carya-</u> <u>phyllacearum</u> Schroet. (Yellow witches broom on balsam fir)	Fir, balsam	Wintering Lake	Very light infection on single trees.
<u>Myxofusiccceum</u> <u>alni</u> Jaap. (A dieback)	Alder	Chisel Lake	One clump only at- tacked.
A needle cast on balsam fir	Fir, balsam	Sipiwesk Lake	30 per cent of foliage on 50 per cent of trees infected.
A needle cast on white spruce	Spruce, white	Harding Lake	10 per cent of foliage on one tree infected.

-104-

6.3.14. OTHER NOTEWORTHY DISEASES (CONT'D)

Disease and Organism	Host(s)	Locality	Remarks
A needle cast on black spruce	Spruce, black	Natawahinan, God's and Edmund lakes	Light at Natawahunan and God's lakes; 70 per cent of foliage attacked on 10 per cent of trees at Edmund Lake.
<u>Sarcotrochila</u> <u>bal</u> <u>sameae</u> (Davis) Korf. (Snow blight)	Fir, balsam	Island Lake	lst Manitoba record; infection light.
<u>Schizophyllum com-</u> <u>mune</u> Fr. (A decay)	Fir, balsam	Egg Lake	One tree infected; white feathery conks on stem.
<u>Septoria musiva</u> Pk. (A leaf spot)	Poplar, balsam	Radio Range, Pro- spector and Kiskitto Lake	Light infection.
<u>Stereum hirsatum</u> (Willd ex Fr.) S. F. Gray (A decay)	Birch, white	Åmisk Lake	Found on one small dead tree.
Stereum purpureum Lloyd. (A decay)	Aspen, trembling	Reed Lake	Found on wind thrown tree.
<u>Tympanis</u> <u>alnea</u> (Persoon) Fries (A dieback)	Alder	Granville and Big Sand lakes	Light infection on an occasional alder clum

6.4 SUMMARY OF FOREST INSECT AND TREE DISEASE CONDITIONS IN THE THOMPSON SMOKE EASEMENT AREA - 1965

This is the sixth annual survey report of forest insect and tree disease conditions in the smoke easement and adjacent areas held by the International Nickel Company around Thompson. A total of 18 hours and 35 minutes flying time was provided by the Manitoba Government Air Service. The survey was carried out from July 5 to 9, along 10 predetermined flight lines running east and west at about 12 mile intervals from between Harding and Assean lakes in the north to Cross and Walker lakes in the south. A total of 118 insect and 51 disease samples were collected in the vicinity of 10 sulphur dioxide testing stations and at 8 other sample points. The north-easterly portion of the Easement Area was not sampled due to large areas of burn.

Weather conditions during the survey were generally poor with numerous rain squalls. Water levels were high on most lakes. Insect activity was light and development was about two weeks later than usual at all sample points. Gall insects were common on deciduous trees, attacking both leaves and stems. A crystalline-like patch on the foliage of white birch and speckled alder caused by a sucking insect, possibly a mite, was common at many locations. Leaf hoppers were numerous on birch and alder. The spruce pineapple gall aphid was common on white and black spruce and damage ranged from moderate to severe at some locations.

Extensive hail damage, particularly to jack pine, was noted over a large area at the northeast end of Landing Lake. Yellow witches' broom on black spruce was common throughout the area surveyed with about one in seven trees attacked with from one to six brooms. Light sulphur dioxide fume damage was recorded at seven locations. Forest insects and diseases collected during this survey are listed in Tables 2 and 3.

TABLE 2

FOREST INSECT CONDITIONS SMOKE EASEMENT AREA, THOMPSON, MANITOBA 1965

Insect	Host(s)	Location and Sampling Station No.	Remarks
Aceria parapopuli (Keifer) (Poplar bud-gall mite)	Aspen, trembling	Nelson River Patrick Lake	A trace to light damage.
Acleris variana (Fern.) (Black-headed budworm)	Spruce, white and black	S02#16 (Nel son House) S02 #15 (Harding Lake) S02 #19 (Wintering Lake(S)) S02 #12 (Witchai Lake) S02 # 9 (Isbister Lake) S02 # 9 (Isbister Lake) S02 # 17 (Ospwagan Lake) S02 # 18 (Paint Lake) S02 # 5 (Wintering Lake) Duck Lake, Cross Lake, Nel son River Cauchon Lake, Fatrick. Cotton Lakes.	with defoliation to 10 per cent: low populations and no visible damage at other collection points.

Insect	Host(s)	Location and Sampling Station No.	Rema rks
Amauronematus sp. (A sawfly)	Willow Aspen, trem- bling	SO ₂ #16(Nelson House) SO ₂ #12 (Witchai Lake) SO ₂ # 9 (Isbister Lake) SO ₂ # 5 (Wintering Lake) Duck, Patrick and Cotton lakes.	High populations at SO ₂ #16, #12, #5, and at Duck Lake; a trace of defoliation recorded at all points.
Aphid spp. (A plant louse)	Alder	SO, #15 (Harding Lake) Nefson River, Cotton Lake	A white woolly aphid causing damage to 20 per cent of foliage at Nelson River; light at other points.
Arge <u>clavicornis</u> Fab. (A sawfly)	Alder	Sipiwesk Lake (S)	Low population, a trace of feeding damage.
Buccalatrix canadensisella Cham. (Birch leaf skel- etonizer)	Birch, white Alder	Sipiwesk, Duck and Cotton lakes	Low adult populations at all collection points.
Cecidomyid sp. (A gall midge)	Spruce, black	SO2 #10 (Burntwood River)	Needles infested, a trace of damage.
Chermes lariciatus (Patch) (Spruce pineapple gall aphid)	and black	S0, #15 (Harding Lake) S02 #10 (Burntwood River) S02 #19 (Wintering Lake) S02 #17 (Ospwagan Lake) S02 # 5 (Wintering Lake) Nelson River, Sipiwesk Lake and Duck Lake	Damage was 50 per cent at SO, #15, Nel- son River and Sipiwesk; 30 per cent at Duck Lake; 10 per cent at SO ₂ #10, #5; trace at SO ₂ #17.
Choristoneura fumiferana (Clem.) (Spruce budworm)	Spruce, white	SO ₂ #15 (^H arding Lake)	20 per cent defol- iation;a few trees attacked.
Chrysomelid sp. (A leaf beetle)	Birch, white Alder	SO ₂ #9 (Isbister Lake) Cotton Lake	10 per cent defol- iation on white birch at SO ₂ #9 and on alder at Cotton Lake.
Chrysomela crotchi Brown (Aspen leaf beetle)	Birch, white	Cotton Lake	Larval feeding dam- age to foliage 10 per cent on 80 per cent of trees.

F			
Insect	Host(s)	Location and Sampling Station No.	Rema rks
<u>Cicadellid</u> sp. (A leaf hopper)	Birch, white Alder Willow Poplar, balsam	SO ₂ #15 (Harding Lake)	Light to moderate populations; highest numbers along Burnt- wood River. Damage a trace to 10 per cent.
Cynipid sp. (A gall midge)	Aspen, trem- bling Rose	S0 ₂ #15 (^H arding Lake) S0 ₂ # 8 (Natawahunan Lake) S0 ₂ # 9 (Isbister Lake) Nelson River, Patrick and Sipiwesk lakes	10 per cent of aspen damaged at SO ₂ #9 and to wild rose along the Nelson River; light at other points.
Dimorphopteryx pinguis (Nort.) (A sawfly)	Birch, white	SO ₂ #9 (Isbister Lake) SO ₂ #12 (Witchai Lake) Sipiwesk Lake	Low populations; a trace of feeding damage.
Dioryctria reniculella (Grote) (Spruce cone worm)	Spruce, white and black	SO ₂ #12 (Witchai Lake) Cross Lake	Very low populations; no visible damage.
Eriophyes sp. (A mite)	Birch, white Alder Willow Cherry, choke Aspen, trem- bling Cherry, pin	<pre>S02 #16 (Nelson House) S02 #15 (Harding Lake) S02 #19 (Wintering Lake (S)) S02 #12 (Witchai Lake) S02 # 8 (Natawahunan Lake) S02 # 9 (Isbister Lake) S02 # 5 (Wintering Lake(N) Sipiwesk, Duck and Cross lakes</pre>	
Eupithecia filimata (Pears.) (A looper)	Spruce, white and black Fir, balsam	SO2 #18 (Paint Lake) Sipiwesk, Cross and Cotton lakes, Thicket Portage	Very low populations; no visible damage.
Eupithecia luteata (A looper)	Spruce, black	SO ₂ #19 (Wintering Lake (S)) Landing Lake	Very low populations; no visible damage.
Gracillarid sp. (A blotch miner)	Birch, white	SO ₂ #18 (Paint Lake)	Up to 10 per cent of foliage damaged or 80 per cent of the trees.
Griselda radicana Wlshm. (A leaf roller)	Fir, balsam Spruce	SO ₂ #19 (Wintering Lake (S)) Sipiwosk Lake	Very low populations; no visible damage

Insect	Host(s)	Location and Sampling Station No.	Rema rks
Hylobius pinicola (Couper) (The root collar weevil)	Spruce, black	Cross ^L ake	One adult only.
Idiocerus Lachrymalis Fitch. (A leaf hopper)	Aspen, trembling	Nel son River and Prudhomme Lake	Low populations.
Idiocerus populi L. (A leaf hopper)	Aspen, trembling	Sipiwesk Lake	Low populations.
Lithocolletis salicifoliella Cham. (Aspen blotch miner)	Aspen, trembling	Nelson River and Prudhomme Lake	Leaves infested; damage a trace.
Lithophane <u>amanda</u> Sm. (An owlet moth)	Birch, white Alder	SO ₂ #5 (Wintering Lake (N)) Cross and Cotton lakes	Very low populations; damage nil.
Macremphytus sp. (A sawfly)	Dogwood	SO ₂ #8 (Natawahunan Lake)	20 per cent defol- iation.
Malacosoma pluviale (Dyar) (Western tent caterpillar)	Birch, white Willow Ash, mountain	Cross Lake	10 per cent defol- iation on white birch and mountain ash; wandering larvae on willow.
Neodiprion abietis complex (Balsam-fir saw- fly)	Spruce, white	Thicket Portage	Low populations; no visible damage.
Orgyia antiqua(L) (Rusty tussock moth)	Willow Alder Birch, white Aspen, trem- bling	Cauchon, Duck and Cross lakes	Very low populations.
Orsodacne atra Ahr. (A leaf beetle)	Aspen, trembling	SO ₂ #18 (Paint Lake)	Damage nil.
Parorgyia plagiata (Wik.) (Gray spruce tussock moth)	Fir, balsam	Sipiwesk Lake (S)	One larvae; damage nïl.

1		1	i
Insect	Host(s)	Location and Sampling Station No.	Remarks
Pemphigus populi- transversus Riley (Poplar petiole gall)	Aspen, trembling Poplar, balsam	SO ₂ #15 (Harding Lake) SO ₂ #19 (Wintering Lake (S))	Light on bPo at SO ₂ #15; 50 per cent damage on 50 per cent of aspen trees at SO ₂ #19.
Phratora americana canadensis Brown (A leaf beetle)	Birch, white	SO ₂ #8 (Natawahunan Lake)	One adult only.
Phyllocolpa sp. (A sawfly)	Poplar, bal- sam Aspen, trem- bling Willow	<pre>S02 #16 (Nelson House) S02 #15 (Harding Lake) S02 #19 (Wintering Lake (S)) S02 #9 (Isbister Lake) S02 #17 (Ospwagan Lake) S02 #18 (Paint Lake) Thicket Portage, Nelson River, Sipiwesk and Duck Lakes</pre>	Damage ranged from 50 per cent at Sipiwesk to 10 per cent at Duck Lake and SO ₂ #17; other points light.
Phyllocnistis populiella Cham. (A blotch miner)	Poplar, balsam	SO ₂ #15 (Harding Lake)	A trace of damage.
Pikonema alaskensis (Roh.) (Yellow-headed spruce sawfly)	Spruce, white and black	S02 #16 (Nelson House) S02 #15 (Harding Lake) S02 #8 (Natawahunan Lake) S02 #9 (Isbister Lake) S02 #17 (Ospwagan Lake) S02 #5 (Wintering Lake (N)) Cauchon and Sipiwesk lakes	Defoliation ranging from a trace to 10 per cent was recorded at all collection points.
Pikonema <u>dimmockij</u> (Cress.) (Green-headed spruce sawfly)	Spruce, white and black	So #19 Wintering Lake (S)) SO ₂ #12 (Witchai Lake) SO ₂ #9 (Isbister Lake) SO ₂ #17 (Ospwagan Lake) SO ₂ #5 (Wintering Lake (N)) Cauchon and Duck lakes	25 per cent defol- iation occurred at Cauchon Lake; a trace at all other points sampled.
<u>Plagodis</u> alcoolaria (Gn.) (A looper)	Birch, white Willow	Sipiwesk and Cotton lakes	Low populations; no visible damage.
Pristiphora sp. (A sawfly)	Willow	SO $\frac{49}{2}$ (Isbister Lake)	Very low populations; no visible damage.

	1		{
Insect	Host(s)	Location and Sampling Station No.	Remarks
Rhabdophaga strobiloides (Walsh) (Beaked willow gall)	Willow	SO ₂ #9 (^I sbister Lake)	A trace of damage.
Syneta pilosa (Brown) (A leaf beetle)	Sp uce, black Fi , balsam	SO ₂ #16 (Nel son House) SO ₂ #19 (Wintering Lake (S)) SO ₂ #9 (Isbister Lake)	Very low populations at all points.
Tenthredinid sp. (A sawfly)	Poplar, balsam Birch, white Willow Aspen, trem- bling Alder Spruce, white Fir, balsam	S02 #16 (Nelson House) S02 #15 (Harding Lake) S02 #10 (Burntwood River) S02 #12 (Witchai Lake) S02 #17 (Ospwagan Lake) S02 # 5 (Wintering Lake (N)) Nelson River, Cauchon, Pat- rick, Sipiwesk, Duck and Cotton lakes.	Light damage recorded at all collection points.
Tortricid sp. (A leaf roller)	Aspen, trem- bling Willow Birch, white	<pre>S02 #15 (Harding Lake) S02 #12 (Witchai Lake) S02 #9 (Isbister Lake) S02 #17 (Ospwagan Lake) Cross Lake</pre>	Light damage to foliage at all collection points.
Trichiosoma triangulum Kby. (A sawfly)	Aspen, trem- bling Birch, white	SO ₂ #9 (Isbister Lake) Duck Lake	One larva collected at each point; no visible damage.
Zale duplicata largera Sm. (An owlet moth)	Pine, jack	Patrick Lake	Two larvae only; damage nil.

TABLE 3

TREE DISEASE CONDITIONS SMOKE EASEMENT AREA, THOMPSON, MANITOBA 1965

Disease or Organism	Host(s)	Location and Sampling Station No.	Remarks
Chrysomyxa ledicola (Peck) Lagerh. (A rust)		SO ₂ #8 (Natawahunan Lake)	Light damage at Station SO ₂ #8 and 10 per cent of leaves infected at SO ₂ #15.

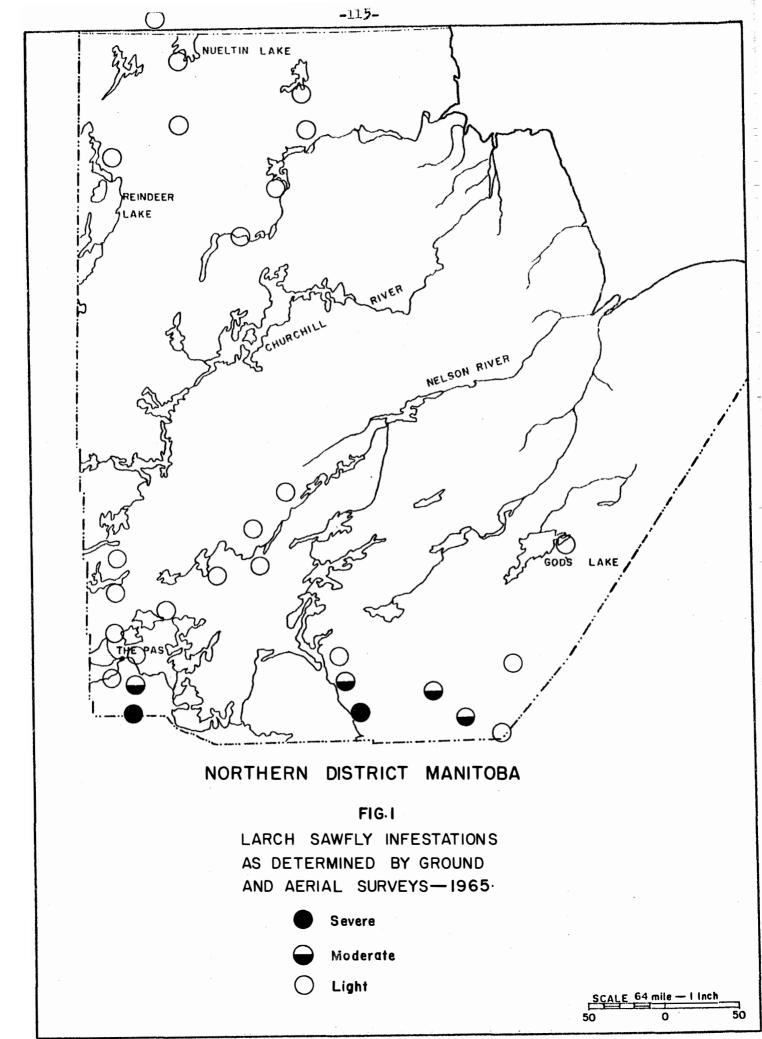
Disease or Organism	Host(s)	Location and Sampling Station No.	Remarks
Chrysomyxa arctostaphyli Diet. (A rust brown)	Spruce, black	SO ₂ #8 (Natawahunan Lake) SO ₂ #9 (Isbister Lake)	3 per cent of trees attacked at SO ₂ #8 and 10 per cent at SO ₂ #9; common throughout the area.
Fomes fomentarius (L. ex Fr.) Kickx (A slash fungus)	Birch, white	SO ₂ #15 (Harding Lake) SO ₂ #12 (Witchai Lake)	Common on slash and standing dead trees.
Fomes igniarius L. ex Fr.) Kickx (A slash fungus)	Aspen, trembling	SO ₂ #17 (Ospwagan Lake)	Common
Fomes subroseus (Weir) Overh. (A slash fungus)	Spruce, black	SO ₂ #12 (Witchai Lake)	Common
Gymnosporangium sp. (A rust)	Ash, mountain	Cross Lake (N)	20 per cent of foliage attacked.
Melampsorella caryophyllacearum Schroet. (Yellow witches' broom)	Fir, balsam	SO2 #19 (Wintering Lake (S))	Light infection.
Needle casts	Fir, balsam Spruce, white and black	Sipiwesk Lake (S) S02 #15(Harding Lake) S02 #8 (Natawahunan Lake)	30 per cent of needles on 50 per cent of the balsam fir attacked at Sipiwesk Lake; 10 per cent of foliage on one white spruce at SO ₂ #15; light on black spruce at SO ₂ #8 possibly in con- junction with fume damage.
A needle spot	Juniper	SO ₂ #15 (Harding Lake)	A trace of damage.
Pollaccia elegans Serv. (A leaf and twig blight)	Poplar, balsam	SO, #15 (Harding Lake) Thicket Portage	40 per cent of fol- iage on 20 per cent of trees infected at SO ₂ #15; light infection at Thicket Portage.

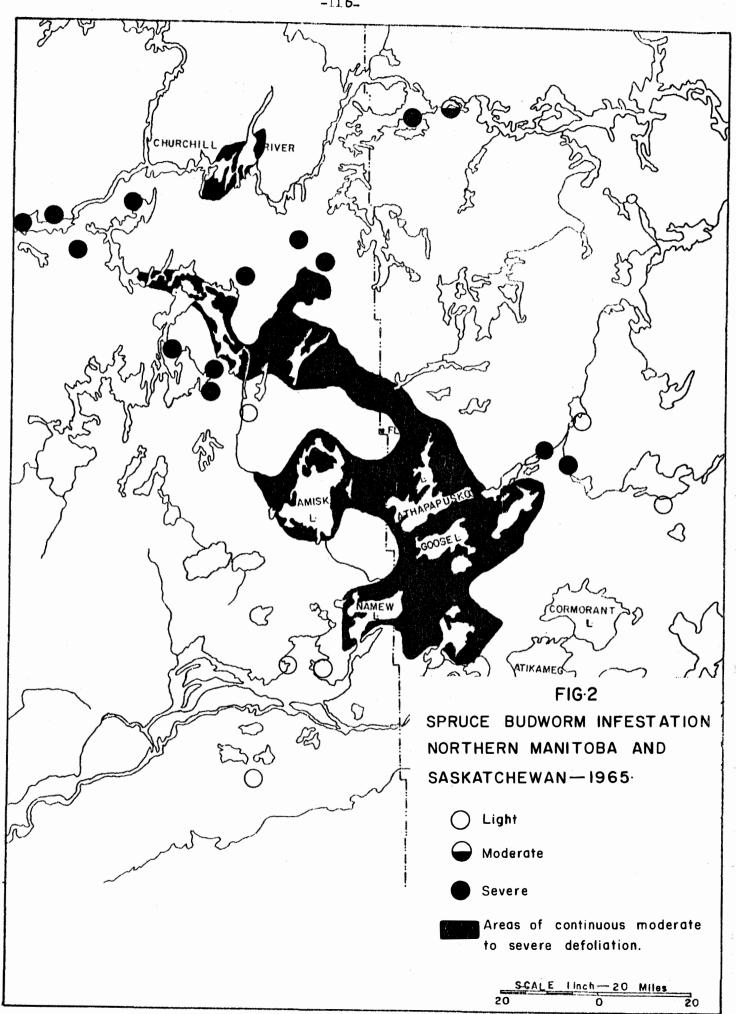
Disease or Organism	Host(s)	Location and Sampling Station No.	Remarks
Pollaccia radiosa (Lib.) Bald.&Cif. (A leaf and twig blight)	Aspen, trembling	SO ₂ #17 (Ospwagan Lake) Cauchon Lake	80 per cent of foliage on 10 per cent of trees in- fected at SO ₂ #17; 70 per cent on 40 per cent of trees at Cauchon Lake.
Polyporus spp. (Slash fungii)	Aspen, trem- bling Birch, white Spruce, black	S0 ₂ #10 (Burntwood River) S0 ₂ #9 (Isbister Lake) S0 ₂ #17 (Ospwagan Lake)	<u>P. lirsutus</u> common on trembling aspen at SO2 #17; <u>P.</u> <u>betulinus</u> common on white birch at SO ₂ #9; and <u>P.</u> <u>abietinus</u> common on black spruce at SO ₂ #10.
Redding of balsam fir	Fir, balsam	SO2 #19 (Wintering Lake)	Redding of balsam fir common around the south end of Wintering Lake.
Hail damage	Pine, jack Spruce, black	Landing Lake	30 per cent of jack pine branches showed damage on 90 per cent of trees, and 20 per cent of black spruce branches were dam- aged on 80 per cent of trees over sev- eral sq. miles at northeast end of Landing Lake.
Possible SO ₂ fume damage	Spruce, black	SO ₂ #10 (Burntwood River) SO ₂ #8 (Natawahunan Lake)	10 per cent of old needles (3-5 years) attacked on 10 per cent of trees at SO ₂ #10; light damage at SO ₂ #8.
	Alder	SO ₂ #8 (Natawahunan Lake)	10 per cent of foli- age damaged on 50 per cent of trees.
	Birch, white	SO ₂ #9 (Isbister Lake) SO ₂ #10 (Burntwood River) Nelson River	Damage less than 10 per cent on a few trees at SO ₂ #9 and on one tree at SO ₂ #10. Damage very light on Nelson River

-114-

Disease or Organism	Host(s)	Location and Sampling Station No.	Remarks
Possible SO ₂ fume damage	Amelanchier	SO ₂ #19 (Wintering Lake (S))	Damage to 10 per cent of foliage on 30 per cent of trees.
(Cont'd)	Poplar, balsam	SO ₂ #15 (^H arding Lake)	Damage to 10 per cent of foliage on 30 per cent of the trees.
	Spruce, white	SO ₂ #15 (Harding Lake)	Damage to 10 per cent of the needles on 50 per cent of the trees.
	Pine, jack Aspen, trembling	Thompson	So fume damage for $2\frac{1}{2}$ to 3 miles immediately south of smelter (about one mile in width).

.





-116-

7. ANNUAL DISTRICT REPORT

HUDSON BAY DISTRICT OF SASKATCHEWAN

1965

by

R. C. Tidsbury

CANADA DEPARTMENT OF FORESTRY FOREST INSECT AND DISEASE SURVEY WINNIPEG, MANITOBA

March, 1966

.

7.1. INTRODUCTION

Cool, wet weather during the early part of the season caused retarded foliage development and frost damage throughout the District. Near-normal temperatures prevailed during July and August, but the fall season was again cool and wet. Field work commenced on May 17 and terminated on October 15. Totals of 457 insect and 62 disease collections were submitted to the Winnipeg laboratory. In addition to general collecting, survey sub-projects included: (a) forest tent caterpillar egg-band surveys to forecast infestation intensity in 1966; (b) collecting larch sawfly cocoons for disease and parasite studies; (c) small mammal population survey; and (d) special collections of insect and disease material for personnel of the Winnipeg and other laboratories. Aerial surveys supplied by the Saskatchewan Department of Natural Resources involved approximately six and one-half hours by fixed-wing aircraft, and two hours by helicopter. In addition, approximately three hours and ten minutes of charter flying time was used on aerial surveys. The assistance and co-operation received from Provincial Forestry personnel throughout the season is gratefully acknowledged.

Notable changes were recorded in the distribution of two forest insects; the forest tent caterpillar and aspen leaf beetle. Populations of the former in particular, collapsed throughout the District. There was also a significant decrease in populations of the aspen leaf beetle and the prairie tent caterpillar. The spruce budworm infestation along the Birch River and at Budd's Point on Cumberland Lake decreased to light, and no defoliation was recorded at Belanger Lake. Infestations of the yellow-headed spruce sawfly and larch sawfly remained about the same, but there was a slight decrease in populations of the gray willow-leaf beetle and the American aspen beetle.

Perennial forest diseases remained relatively unchanged. However, there was a very marked increase in annual diseases, such as leaf spots and needle rusts. This condition was probably due to above normal rainfall.

-1 18-

7.2. INSECT CONDITIONS

7.2.1. LARCH SAWFLY, <u>Pristiphora erichsonii</u> (Htg.):-Populations of this sawfly remained at the same levels as the previous year, except in the Erwood area where a slight increase in populations was recorded (Figure 1). Ground surveys indicated moderate to severe defoliation in a small area six miles south of Erwood in the Porcupine Provincial Forest. Localized patches of moderate defoliation were recorded in the Otosquen - Ceba area in the Pasquia Hills and in the Ruby Lake, Mistatim, Bjorkdale, Crooked River, Reserve, Usherville and Hudson Bay areas. Light defoliation was recorded near Chemong in the Pasquia Hills, in the Mile 13 fire tower area off the Fir River Road, throughout the Carrot River and Porcupine Provincial forests, in the Nipawin, Endeavour and Norquay areas, and in the Greenwater and Duck Mountain Provincial Parks.

Aerial surveys indicated moderate to severe defoliation extending from the eastern slopes of the Pasquia Hills to the Manitoba boundary, in the Elm and Wapisew lakes area, in the Birch River area south of Cut Beaver and Wapisew lakes, along the Carrot River in tp. 51, rge. 8, W. 2nd mer. northeast of Carrot River, and in the Whitefish Lake area of the Porcupine Provincial Forest.

Sequential sampling of larch sawfly egg populations was continued in two permanent tamarack plots, and the results are shown in the following table:

Plot No.	Location	No. of shoots examined	No. of shoots curled	Infestation rating - 1965
101	Armit	90	4	light
102	Peepaw Lake	80	l	light

A total of 795 cocoons were collected at the Armit plot. Subsequent examinations of the cocoons at the laboratory indicated that 26 per cent were destroyed by small mammals; 2 by fall emergence of the parasitic fly, <u>Bessa harveyi</u> (T.T.); and 7 by diseases. Larval dissection indicated that 53 and 1 per cent were parasitized by <u>Bessa harveyi</u> (T.T.) and <u>Mesoleius tenthredinis</u> Morely respectively. (Cage No. 2 was damaged by an animal.)

7.2.2. SPRUCE BUDWORM, <u>Choristoneura fumiferana</u> (Clem.):- Populations remained unchanged throughout the District, except in the Birch River and Belanger Lake areas where light defoliation was recorded in the former and no defoliation in the latter area. A few larvae were collected at Mile 70 on Highway No. 109 in the Carrot River Provincial Forest, on shelterbelts near Foam Lake, in the Greenwater Provincial Park, and in the Erwood-Armit area of the Porcupine Provincial Forest. Defoliation in these areas was negligible to very light. A small patch of light defoliation was recorded at Budd's Point on Cumberland Lake. Ground checks in the Birch River area indicated normal foliage and shoot growth on spruce. Preliminary results of spruce budworm egg counts taken from white spruce at Pine Island on Cumberland Lake indicated that very low populations will continue in 1966.

7.2.3. YELLOW-HEADED SPRUCE SAWFLY, <u>Pikonema alaskensis</u> (Roh.):- This sawfly caused moderate to severe defoliation of occasional white spruce trees in shelterbelts and ornamental plantings in the Ruby Lake, Nipawin, Whitefox, Bjorkdale, Peesane, Hudson Bay and Rama areas (Figure 2). Also, severe defoliation of two black spruce reproduction was recorded at Bankside Lake in the Pasquia Hills. Light defoliation was recorded on white and black spruce at Arborfield, Chelan, Reserve, Insinger, Pelly, Kamsack and throughout Greenwater and Duck Mountain Provincial parks. Very light populations were recorded at scattered points throughout the remainder of the District.

7.2.4. FOREST TENT CATERPILLAR, <u>Malacosoma disstria</u> Hbn. 2- Populations of this serious defoliator of trembling aspen collapsed completely throughout the previous infestation areas. Aerial surveys and ground checks indicated no defoliation, and the only larval collection was from balsam poplar in the Good Spirit Provincial Park. The collapse was attributed to a combination of factors, including an abnormally wet, late spring accompanied by killing frosts which caused retarded foliage development, and to relatively high parasitism in areas where severe defoliation has persisted for several years.

Egg-band surveys were carried out at six locations to predict severity of infestations in 1966. The results, as tabulated in Table 1, indicate that populations will be practically nil.

TABLE 1.

Summary of Forest Tent Caterpillar Egg Band Sampling - 1965 Hudson Bay District of Saskatchewan.

(Based on the examination of 3 co-dominant trembling aspen at each sample point.)

Location	Av. d.b.h. (ins.)	Av. ht. (ft.)	Av. Crown depth (f	Av.No.of egg-bands t.) per tree	D efoliation forecast 1966	
Greenwater Provincial Park	3	29	15	0.0	Nil	
Manitoba- Saskatchewan border at Hwy.109	3	27	13	0•0	Nil	
Duck Mountain Provincial Park (Madge Lake)	3	30	20	0.0	Nil	
Good Spirit Provincial Park	3	30	22	0.0	Nil	
Parr Hill (Porcupine Provincial Forest)	3	32	14	0.0	Nil	
Saginas Lake (Porcupine Provincial Forest)	6	54	18	0•0	Nil	

7.2.5. ASPEN LEAF BEETLE, <u>Chrysomela crotchi</u> Brown:- Populations of this leaf beetle decreased considerably. Moderate to severe defoliation of scattered single trembling aspen reproduction occurred in Good Spirit Provincial Park, along the Fir River road, and at the junction of the McBride Lake and Little Swan River roads. Very light defoliation of a few single trees was recorded in the Springside, Willowbrook, Yorkton, Wroxton areas and throughout the forested area of the District.

7.2.6. AMERICAN ASPEN BEETLE, <u>Gonioctena americana</u> (Schaeffer):-Populations of this leaf beetle decreased slightly, but were again found commonly in association with the aspen leaf beetle, <u>C</u>. <u>crotchi</u>. Moderate defoliation of a few trembling aspen reproduction was recorded in the Carrot River Provincial Forest and near Chemong in the Pasquia Hills. Light defoliation was observed in the Crooked River, Mistatim areas, along the Fir River road and in the McBride-Peepaw lakes areas of the Porcupine Provincial Forest.

7.2.7. GRAY WILLOW-LEAF BEETLE, <u>Galerucella decora</u> (Say):- A slight decrease in larval populations of this beetle occurred throughout the District, particularly in the agricultural area. Moderate to severe skeletonizing was recorded in the provincial forests and parks, in the Helldiver and Culdesac lakes area, along the Sipanok Channel south of the Birch River, along the Carrot River east of Carrot River, and in the Prairie River, Pasquia Hills, Leaf Lake, Veillardville, Hudson Bay, Carrot River, Crooked River, Nipawin and Whitefox fire tower areas. Elsewhere only light skeletonizing was recorded.

7.2.8. PRAIRIE TENT CATERPILLAR, <u>Malacosoma lutescens</u> (N.& D.):-A marked decline in populations of this species occurred throughout the agricultural areas. Light defoliation of chokecherry, the preferred host, wild rose and serviceberry was recorded at Carrot River, Canora, Mikedo, in agricultural areas adjacant to the Good Spirit Provincial Park and the Porcupine Provincial Forest. The highest number of nests was observed in the Canora-Mikado area.

7.2.9. OTHER NOTEWORTHY INSECTS:-

Insect Species	Host(s)	Locality	Remarks
Acleris variana Fern. (Black-headed budworm)	Spruce, white and black	P _a squia Hills, Birch River, Porcupine and Carrot River Pro- vincial forests, Duck Mountain Provincial Park, Hudson Bay, Wadena and Foam Lake	the Birch River area; elsewhere light

7.2.9. OTHER NOTEWORTHY INSECTS (CONT D)

Insect Species	Host(s)	Locality	Remarks
Acronicta dactylina Grt. (à dagger moth)	Alder, Willow, Birch, white	Hudson Bay,	Very light popula- tions; no defoliation.
<u>Acronicta</u> <u>fragilis</u> Gn. (A dagger moth)	Birch, white	Duck Mountain and Greenwater Provincial parks and Porcupine Provincial Forest	Very light popula- tions; no defoliation.
Acronicta grisea Wlk. (A dagger moth)	Alder Willow Birch, white	Porcupine Provincial Forest, Veillard- ville and Hudson Bay	Very light defoliation in the Porcupine Provin- cial Forest; no defoliation elsewhere,
Acronicta innotata Gn. (A dagger moth)	Birch, white	Duck Mountain Provincial Park and the Porcupine Provincial Forest	Very light populations; no defoliation.
<u>Alsophila pometaria</u> (Harr.) (Fall cankerworm)	Maple, Manitoba	Foam Lake	Severe infestation in one shelterbelt
<u>Altica populi</u> Brown (Poplar flea beetle	Poplar, balsam)	Duck Mountain and Good Spirit Provincial parks and Porcupine Provincial Forest	Very light populations; a trace of skeletonizing.

7.2.9. OTHER NOTEWORTHY INSECTS (CONT'D)

the second s

Insect Species	Host(s)	Locality	Remarks
Anoplonyx canadensis Hgtn. (A sawfly)	Tamarack	Throughout the District	Common but caused no noticeable defoliation.
<u>Anoplonyx luteipes</u> (Cr _{ess.}) (A sawfly)	Tamarack	Throughout the District.	Common but caused no noti ge able defoliation.
Aphrophora signoreti Fitch (A spittle bug)	Caragana Fir, balsam Spruce, white and black Birch, white	Pasquia Hills, Hudson Bay and the Porcupine Provincial Forest	Low populations; no damage.
Archips cerasivoranus (Fitch) (Ugly-nest caterpillar)	Rose, wild Chokecherry, eastern	Pasquia Hills, Ruby Láke, Whitefox, Greenwater and Good Spirit Provincial parks and Porcupine Provincial Forest	Damage confined to nests.
Arge clavicornis (Fabricius) (Willow sawfly)	Birch, white Willow	Pasquia Hills and the Porcupine Provincial Forest	Very light defoliation on scattered single trees.
Arge pectoralis (Leach) (Birch sawfly)	Alder, Birch, white	Fir River road and the Forcupine Provincial Forest	Light defoliation confined to one or two branches on single trees.
<u>Buccalatrix</u> <u>canadensisella</u> Chambers (Birch skeletonizer)	Birch, white	Porcupine Provincial Forest and the Duck Mountain Provincial Park	Very light skeletonizing.

.

7.2.9. OTHER NOTEWORTHY INSECTS (CONT'D)

Insect			
Species	Host(s)	Locality	Remarks
<u>Campaea perlata</u> Gn. (Fringed looper)	Willow Aspen, trembling Poplar, balsam Birch, white	Pasquia Hills, Porcupine Provincial Forest, Veillard- ville and Kamsack	Low populations; no defoliation.
<u>Chermes</u> <u>lariciatus</u> (Patch) (Pineapple gall aphid)	Spruce, white	Porcupine Provincial Forest, Pasquia Hills, Hudson Bay, Birch River, Veil- lardville, Nipawin, Carrot River Provincial Forest, Canora, Pelly, Duck Mountain and Good Spirit Provincial parks	Moderate damage in the Duck Mountain Provincial Park as the Carrot River Provincial Forest elsewhere light damage.
<u>Choristoneura</u> <u>conflictana</u> (Wlk.) (Large aspen tortrix)	Aspen, trembling	Pelly	Light damage to a small patch of reproduction.
<u>Choristoneura pinus</u> Freeman (Jack-pine budworm)	Pine, jack	Whitefox fire tower area, Nipawin, Hudson Bay, Parr Hill Lake (Porcupine Provincial Forest)	
<u>Cimbex</u> <u>americana</u> Leach (Elm sawfly)	Willow	Porcupine Provincial Forest	Very light popu- lations in the Armit-Erwood area
<u>Dioryctria</u> <u>reniculella</u> (Grate) (Spruce coneworm)	Spruce, white	Foam Lake	Very light popu- lations in a sing shelterbelt.
<u>Eriosoma americanum</u> Riley (Woollyelm aphid)	Elm, white	Along the Carrot River north of the Pasquia Hills,at Carrot River and Kamsack	Light damage on scattered individual trees.

-

7.2.9. OTHER NOTEWORTHY INSECTS (CONT D)

i ÷

Insect Species	Host(s)	Locality	Remarks
<u>Fenusa dohrnii</u> Tischb. (European alder leaf miner)	Alder	Porcupine Provincial Forest, Veillard- ville, Greenwater and Duck Mountain Provincial parks	Moderate damage in the Porcupine Provincial Forest; light damage elsewhere.
Hemichroa crocea (Fourc.) Striped alder saw- fly)	Alder	Porcupine Provincial Forest	Light to moderate damage on single branches.
<u>Itame loricaria</u> Evers. (A looper)	Aspen, trembling	Porcupine Provincial Forest, Lady Lake, Hudson Bay and Swan Plain	Very light populations; no damage.
Lambdina fiscellaria fiscellaria (Guen.) (Hemlock looper)	Poplar, balsam Fir, balsam	Porcupine Provincial Forest and Duck Mountain Provincial Park	Very light populations; no damage.
Lithocolletis salicifoliella Chamb. (Aspen blotch miner)	Aspen, trembling Poplar, balsam	Throughout the District	Light damage on trembling aspen in the Porcupine Provincial Forest and Pasquia Hills; elsewhere very light damage.
<u>Lopidea dakota</u> Knight (Caragana plant bug)	Alder, Caragana	Hudson Bay, Carrot River, Carrot River Provincial Forest and Wadena	Moderate popula- tions at Hudson Bay; light popu- lations elsewhere.
<u>Mordwilkoja</u> <u>vagabunda</u> Walsh (Poplar vagabond aphid)	Aspen, trembling	Pasquia Hills, Porcupine Provincial Forest and C _a nora	Light damage.

.

,

-126-

7.2.9. OTHER NOTEWORTHY INSECTS (CONT 'D)

Insect		. .	
Species	Host(s)	Locality	Remarks
<u>Vematus</u> (Cress.) (Willow sawfly)	Wi llow	Fir River road and the Porcupine Provincial Forest	Severe defoliation of individual branches on a few trees in the Porcupine Provin- cial Forest;light defoliation elsewhere.
<u>Neodiprion</u> <u>abietis</u> complex (Balsam-fir sawfly		Pasquia Hills, Fir River road and the Porcupine Provincial Forest	Very light popu- lations; a trace of defoliation in the Porcupine Provincial Forest
<u>Neodiprion</u> virgini anus (Red-headed jack pine sawfly)	Pine, jack	Pasquia Hills	Very light defoliation,
<u>Nepytia canosaria</u> Wlk. (False hemlock loo	Fir, balsam	Pasquia Hills and the Porcupine Provincial Forest	Very light popu- lations; no noticeable damage
<u>Nymphalis antiopa</u> (L.) (Mourning- cloak butterfly)	Willow Aspen, trembling	Duck Mountain Provincial Park and the Porcupine Provincial Forest	Severe defoliation of single branche
<u>Orsodacne</u> atra Ahr. (A leaf beetle)	Aspen, trembling Poplar, balsam Chokecherry, eastern	Throughout the District	Light feeding at Mistatim and in t Porcupine Provincial Forest
<u>Petrova</u> <u>albicapitana</u> (Busck.) (Pitch nodule maker)	Pine, Jack	Armit, Hudson Bay and the Fir River road.	Light infestation

7.2.9. OTHER NOTEWORTHY INSECTS (CONT'D)

Insect Species	Host(s)	Locality	Remarks
<u>Phenacaspis</u> <u>pinifoliae</u> (Fitch) (Pine needle scale)	Spruce, white and black	Armit and Foam Lake	Severe in a shelter- belt at Foam Lake; light infestation on black spruce at Armit
<u>Phratora americana</u> <u>canadensis</u> Brown (A leaf beetle)	Poplar, balsam Aspen, trembling	Veillardville, Mistatim and the Porcupine Provincial Forest	Light populations of adults; no noticeable de- foliation.
<u>Phyllocnistis</u> <u>populiella</u> Cham. (Aspen leaf miner)	Aspen, trembling	Greenwater Provincial Park and Wroxton	Light infestation on reproduction.
Phytophaga rigidae (0.S.) (Cone willow gall fly)	Willow	Duck Mountain Provincial Park, Porcupine Provincial Forest and Margo	Light to moderate infestations.
Pikonema <u>dimmockii</u> (Cress.) (Green- headed spruce sawfl;	Spruce, white and black y)	Throughout the forested area of the District	Very light population feeding in conjunction with the yellow-header spruce sawfly.
<u>Rhabdophaga</u> <u>strobiloides</u> (Walsh (Beaked willow gall		Porcupine and Carrot River Provincial forests Greenbush and Marg	•
<u>Semiothisa</u> <u>bicolorata</u> Fahr. (A geometrid)	Pine, jack	Pasquia Hills, Hudson Bay, Fir River road and the Porcupine Provincial Forest	Very light larval populations; no defoliation.
<u>Semiothisa</u> <u>sexmaculata</u> Pack (Green larch looper	Tamarack)	Throughout the District	Moderate populations at Erwood, Madge Lake and in the Porcupine Provincial Forest; elsewhere light populations.

٩.,

المحاجية المنابي فنجه المحاد بمحف بالمراجي الربي الافرار

Insect Species	Host(s)	Locality	Remarks
<u>Tetralopha</u> <u>asperatella</u> (Clem (A webworm on aspen)	Aspen, .) trembling Poplar, balsam	Pasquia Hills, Porcupine and Carrot River Provincial forest Duck Mountain and Greenwater Provin cial parks, Wroxt Springside and Archerwill	E
<u>Toumeyella</u> <u>numismaticum</u> (P. & M.) (Pine tortoise sc	Pine, jack ale)	Hudson Bay and th Whitefox fire tower area	e Light damage.

7.3 DISEASE CONDITIONS

7.3.1. NEEDLE RUST, <u>Chrysomyxa ledicola</u> Lagerh. 8- A moderate infection of this rust was found on a small stand of young scattered black spruce in the Greenwater Lake Provincial Park. Light infections on small black spruce were recorded near Madge Lake, Erwood, Chelan and in the Carrot River Provincial Forest. Also, a few small black spruce trees were very lightly infected in the Armit and Crooked River areas.

7.3.2. OTHER NOTEWORTHY DISEASES:-

Organism and Disease	Host(s)	Locality	Remarks
Apiosporina ccllingii (Sch Hoehn. (Apiosp witches ¹ broom	orina	Duck Mountain Provincial Park and Greenbush.	Intensity light along the west side of the Duck Mountain Pro- vincial Park. Moderat infection on one tree in the Greenbush area No range extensions noted.

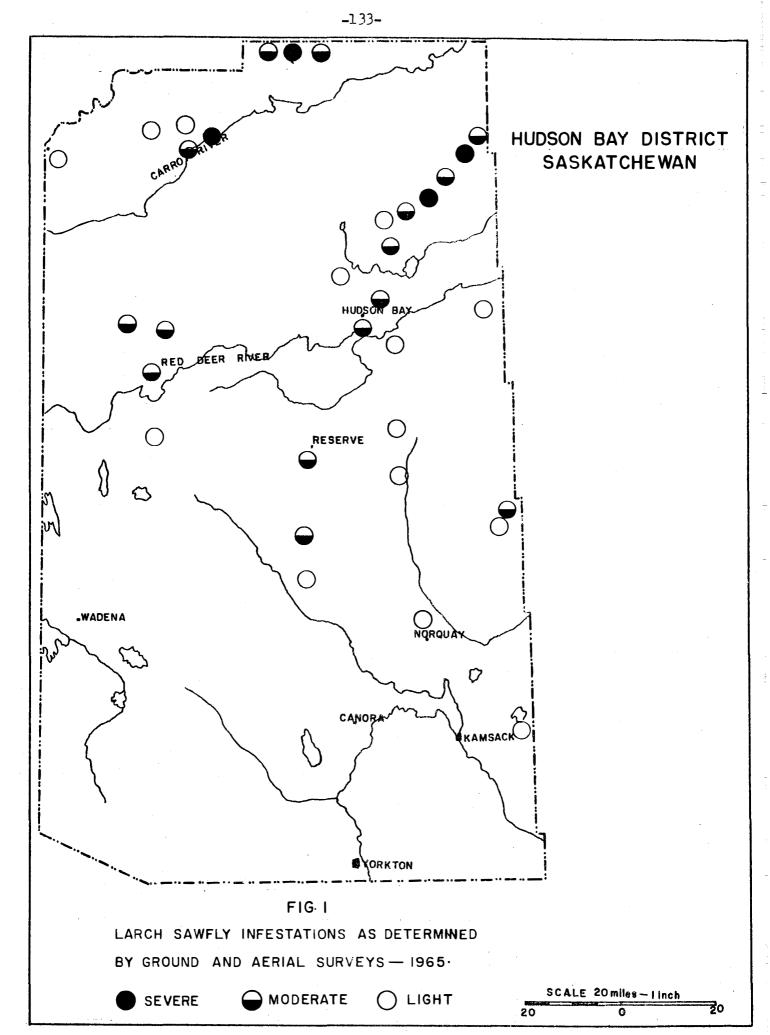
7.3.2. OTHER NOTEWORTHY DISEASES (CONT'D):-

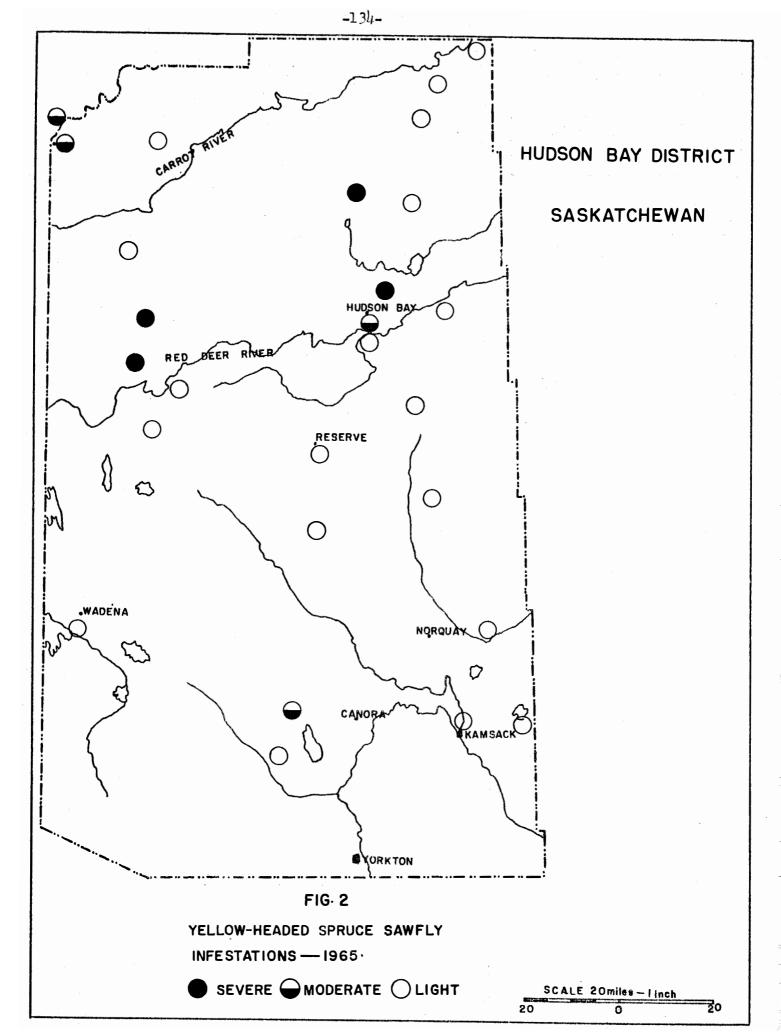
Organism nd Disease	Host(s)	Locality	Remarks
Arceuthobium americanum Nutt. (Jack pine mistletoe)	Pine, jack	Whitefox area	A few trees severely infected in an old burned-over area. No range extensions not
<u>rceuthobium</u> ousillum_Pk. (Dwarf mistletoe)	Spruce, white and black	Hudson Bay and Pasquia Hills	Light infection on a few white spruce eas of Hudson Bay, and o a few black spruce north of the Waskwei River in the Pasquia Hills.
<u>Cenangium</u> <u>furfuraceum</u> (Roth. Sacc. (Small brown fruiting body)	Alder)	Hud son Bay	Severe infection; common on dead and dying bushes.
<u>Chrysomyxa</u> arctostaphyli Diet. (A rust broom)	Spruce, black	Pasquia Hills and along the Fir River road	Previously recorded light infections 14 and 22 miles north of Hudson Bay, with 1 per cent crown affected; light in- fections on a few trees along the Fir River road.
<u>Chrysomyxa ledi</u> le Bary (Needle rust)	Spruce, black	l6 miles north of Veillardville	A small area of ligh infections on young trees.
<u>Cronartium</u> <u>comandrae</u> Peck (Comandra rust of jack pine)	Pine, jack	Carrot River Provincial Forest	This rust was found in association with <u>Peridermium</u> harkness J.P. Moore, on two trees. There was no evidence of branch mortality or dis- colouration.

7.3.2. OTHER NOTEWORTHY DISEASES (CONT'D):-

Organism nd Disease	Host(s)	Locality	Remarks
<u>Diplodia</u> tumefaciens (Shear.) Zalasky (Macrophoma galls)	Aspen, trembling	Peepaw Lake and Hudson Bay area	In the Hudson Bay area two trees infected, 5 per cent of the branch with small galls; in t Peepaw Lake area, 2 pe cent of the branches o one tree were infected No branch mortality in both areas.
Dr epanopeziza populorum (Desm.) v. Hohn. (Leaf spot)	Aspen, trembling	Wroxton and 10 miles south of Somme	Several small trees severely infected sout of Somme; light in- fection recorded on a few small trees near Wroxton.
Linospora tetraspora G.E. Thompson (Leaf blight)	Poplar, balsam	Carrot River Provincial Forest and in the Greenwater Provincial Park	Light to moderate infection on several small trees through- out both collection areas.
<u>Melampsora</u> <u>bigelowii</u> Thuem. (Larch-willow rust	Willow)	Duck Mountain and Greenwater Provincial parks Porcupine and Carrot River Provincial forests and near Chelan	Very light infection confined to a few leav , in the Madge Lake and Chelan areas; light infection confined to a few bushes elsewhere
<u>Peridermium</u> <u>harknessii</u> J.P. Moore (Globose gall rust)	Pine, jack	Fir River fire tower area, 20 miles northeast of Whitefox, Carrot River Provincial Forest and the Hudson Bay area	A slight extension of light gall infection i all areas.

Organism and Disease	Host(s)	Locality	Remarks
Pollaccia radiosa (Lib.) Bald. & Cif. (Twig and leaf blight)	Aspen, trembling	Saginas Lake area (Porcupine Provincial Forest)	Light infection on upper crown of a fer scattered saplings.
Polyporus adustus Willd. ex Fr. (A decay)	Spruce, white	Car agana area	Specimens infecting exposed root surface of one stump.
<u>Puccinia caricis</u> - <u>shepherdiae</u> J.J. Davis (Sedge rust)	Low buffalo berry	Parr Hill Lake (Porcupine Provincial Forest)	Light to moderate infection in a large spruce-jack pine stand.
<u>Ramularia rosea</u> (Fuckl.) Sacc. (Leaf spot)	Willow	Madge Lake area (Duck Mountain Provincial Park)	Very light infection on a few leaves.
<u>Septoria musiva</u> Pk. (Leaf spot)	Poplar, balsam	Duck Mountain and Greenwater Lake Provincial parks and the Porcupine and Carrot River Provincial forests	Light to moderate infections.
<u>Taphrina pruni</u> Tulasne (Plum pocket disease)	Plum	Danhorry and Hudson Bay areas	Severe infection on one tree in the Hudson Bay area; moderate to severe infection on several trees in the Danberry area.





8. ANNUAL DISTRICT REPORT

PRINCE ALBERT DISTRICT OF SASKATCHEWAN

1965

by

B. B. McLeod

CANADA DEPARTMENT OF FORESTRY FOREST INSECT AND DISEASE SURVEY WINNIPEG, MANITOBA

March, 1966

-

8.1 INTRODUCTION

Field surveys were carried out from early May to late October. In addition to road surveys, 23 hours of aerial reconnaissance were required to map several important forest pests. Totals of 404 insect and 266 tree disease samples were taken in the District. The co-operation and assistance received from the personnel of the Saskatchewan Department of Natural Resources is gratefully acknowledged.

Survey sub-projects carried out this year were: (1) sequential sampling of the larch sawfly egg populations; (2) special sampling of the forest tent caterpillar egg populations; (3) sampling for Saperda borers in poplar; (4) populations studies of small mammals; (5) biological control attempts against the larch sawfly in the Crutwell area. Mass collections of jack-pine budworm, yellow-headed spruce sawfly, aspen leaf beetle and prairie tent caterpillar were collected for parasite study. Special collections were also made of black knot of cherry, lodgepole terminal weevil infested jack pine leaders, and insect produced galls of willows and poplars for personnel of the Winnipeg and other laboratories.

Several important changes occurred in the status of some major insect species. The forest tent caterpillar outbreak completely collapsed and the jack-pine budworm infestations continued to increase in size and intensity. The larch sawfly remained much the same as in the previous year, and the pine tube moth remained at endemic population levels. A more intensive tree disease survey was conducted in the District with particular emphasis on jack-pine mistletoe, <u>Hypoxylon</u> canker, <u>Diplodia</u> galls, and <u>Pollaccia</u> blights.

8.2 INSECT CONDITIONS

8.2.1. LARCH SAWFLY, <u>Pristiphora erichsonii</u> (Htg.):- Moderate to severe defoliation was again prevalent in the southern areas of the District, while light infestations continued in the west, north and eastern sections.

Tamarack bogs throughout the Fort a la Corne Provincial Forest were severely defoliated, and patchy moderate to severe defoliation occurred in the Nisbet and PinesProvincial Forest reserves. Similar conditions also existed along the east and southeast sections of Prince Albert National Park and in a small bog on the south shore of White Gull Lake.

Light defoliation of tamarack occurred along No. 2 highway between Prince Albert National Park and Molanosa, along the Hanson Lake road north to township 65, range 15, W 2nd mer., along No. 55 highway in the Canwood-Erinferry and Big Riger areas, throughout the Canwood Provincial Forest, and from Shellbrook west to Mont Nebo along No. 3 highway. Aerial surveys of the northeast section of the District revealed little or no defoliation in the East Trout, Meeyomoot, Little Bear and Big Sandy lakes area. This same condition prevailed throughout the north and western sections of Prince Albert National Park and that portion of the District lying north of the Park and west of Montreal Lake including the Sled, Doré, Clark, La Plonge, Emmeline and Swan lake areas.

Sequential sampling of egg populations was again carried out in four permanent plots and the infestation ratings, based on the utilization of current shoots for oviposition, are summarized in Table 1.

Location and Plot Number	Number of	Number of	Infestation
	shoots	curled	rating for
	examined	shoots	1965
Crutwell # 102	80	26	Severe
Red Rock Block # 114	110	5	Light
Erinferry # 112	120	6	Light
Mayview # 111	210	28	Moderate

TABLE 1

The introduced parasite, <u>Holocremnus</u> sp. nr. <u>nematorum</u> was again released in the Crutwell bog, but its successful establishment has not been confirmed to date. Mass collections of mature larvae were made in the Red Rock block and Mayview areas and reared in special cages to the cocoon stage.

A total of 1,842 cocoons were collected from the Mayview and Red Rock plots. Subsequent examination showed 3 per cent were diseased, 0.5 per cent destroyed by the fall emergence of the parasite <u>Bessa harveyi</u> (T.T.), and 0.1 per cent by the parasite <u>Tritneptis klugii</u> (Ratz.). Dissection of 400 cocoons showed effective parasitism of 2.5 per cent by <u>Mesoleius tenthredinis</u> Morley and 12 per cent by <u>B</u>, <u>harveyi</u> (T.T.).

8.2.2. JACK-PINE BUDWORM, <u>Choristoneura pinus</u> Free.:- The jack-pine budworm outbreak continued to increase in size and intensity in 1965. The infestation covered all of the Nisbet Provincial Forest, the Canwood Provincial Forest, and the Pines Provincial Forest lying north of township 45. The infestation also expanded in the Fort a la Corne Provincial Forest to include all jack pine stands on both sides of the Saskatchewan River and in the Fort a la Corne and north end of the Cumberland Indian reserves. The pine plantations in the Elk House area suffered light to moderate defoliation. A large stand of jack pine along the Hanson Lake road between townships 53 and 59, ranges 16 to 20, W 2nd mer., and encompassing most of the Nipawin Provincial Park was moderate to severely defoliated. A small infestation of some 16 square miles in townships 54 and 55, range 26, W 2nd mer. just south of Bittern Lake, and small, scattered patches of moderate to severe defoliations were mapped south of Candle Lake (tp.53-54, rge.22, W 2nd mer.), southeast of Birchbark Lake (tp. 52, rge. 22, W 2nd mer.) and just north along the C.P.R. right-of-way between the towns of Shipman and Snowden (tp.52, rge.19-20, W 2nd mer.). In all the above mentioned areas, except the Canwood Provincial Forest, defoliation ranged up to 100 per cent of the new foliage and as much as 50 per cent of the old foliage was destroyed on individual and small groups of trees.

Several collections of <u>G</u>. <u>pinus</u> were taken throughout Prince Albert National Park and in the Piprell-Sandy lakes area, but defoliation was very light. Mass collections of late instar larvae and pupae were made from three locations in the Nisbet and Fort a la Corne Provincial forests for parasite recovery; the results of these collections are summarized below.

Location	Type of collection	No. of specimens	• •	arasitism by: <u>Hymenoptera</u> sp.
Crutwell	Larval	137	0.7	0.0
Red Rock Block	Larval	214	1.3	2.3
Fort a la Corne P.F.	Larval	152	0.9	0.6
Crutwell	Pupal	195	14.8	11.3
Red Rock Block	Pupal	201	7.9	21.4
Fort a la Corne P.F.	Pupal	181	6.6	11.5

8.2.3. SPRUCE BUDWORM, <u>Choristoneura fumiferana</u> (Clem.):- Although populations of this insect remained at low levels, collections were taken from numerous points throughout the District. The highest numbers were encountered along Poplar Creek in the Fort a la Corne Provincial Forest, but damage to white spruce was light. Other samples were taken from the following areas, but damage was negligible; Fort a la Corne Provincial Forest, Nisbet Provincial Forest, Prince Albert National Park, Emma Lake, Choiceland and Candle Lake.

8.2.4. YELLOW-HEADED SPRUCE SAWFLY, <u>Pikonema alaskensis</u> (Roh.):- This sawfly was widely scattered throughout the Prince Albert District, but damage was light except in one area. White spruce plantings (up to 10' high) in the Marchant Grove area (sec.21 and 31, tp. 50, rge. 3, W 3rd mer.) were severely defoliated. Mass collections of available larvae were taken from several old parasite release points as well as at Marchant Grove, and reared to determine if the introduced parasite Drino bohemica has become established.

Location	No. of specimens	Percentage pa <u>Diptera</u> sp.	arasitism by: <u>Hymenoptera</u> sp.
Shady Lake P.A.N.P.	79	0.0	0.0
Christopher Lake	93	4.3	0.0
Marchant Grove	165	5•4	0.0

8.2.5. FOREST TENT CATERPILLAR, <u>Malacosoma disstria</u> Hbn.:- The forest tent caterpillar outbreak collapsed in 1965 and only individual larvae or single colonies were collected from a few widely scattered points. Egg band surveys were conducted in September and October, and the results indicate endemic population levels in 1966. The results of this survey are summarized in Table 2.

TABLE 2

FOREST TENT CATERPILLAR EGG BAND SURVEY

Location	Av. d.b.h. (ins.)	Av. ht. (ft.)	Av. crown depth (ft.)	Av. no of egg- bands	Defoliation forecast for 1966
Waskesiu P.A.N.P.	3.0	26.6	15.0	0	Nil
Waskesiu P.A.N.P.	6.0	40.0	16.6	0	Nil
Shady Lake P.A.N.P.	3.0	26.3	13.3	0	Nil
Halkett Lake P.A.N.P.	3.3	24.0	14.3	0	Nil
Birch Creek	5.0	36.0	14.6	0	Nil
Bodmin Tower	6.3	46.0	20.0	0	Nil
Big River (18 mi.north)	5.6	35.6	25.0	0	Nil
Sled Lake	5.3	48.3	9.6	0	Nil
Doré Lake	6.6	60.0	11.6	0	Nil
Sharps Lake	4.0	28.3	10.3	0	Nil
Erinferry	3.0	23.3	12.0	0	Nil
Mont Nebo	3.0	25.6	15.6	0	Nil
Paddockwood	3.0	25.6	14.0	0	Nil
Nipawin Provincial Park	3.3	30.0	15.6	0	Nil

PRINCE ALBERT DISTRICT OF SASKATCHEWAN - 1965

8.2.6. ASPEN LEAF BEETLE, <u>Chrysomela crotchi</u> Brown:- This leaf beetle caused patchy moderate to severe skeletonizing of the foliage of reproduction trembling aspen in the western portion of the Fort a la Corne Provincial Forest and light to moderate damage throughout the Pines and Nisbet Provincial forests. Low populations and light damage were recorded along the Hanson Lake road and in Nipawin Provincial Park, the Big River-Sled Lake area, and in the Prince Albert National Park.

A predatious fly, tentatively identified as <u>Surphus</u> sp., caused up to 50 per cent predation to <u>C</u>. <u>crotchi</u> egg masses in the Fort a la Corne and Nisbet Provincial forests, thereby asserting some natural control of this beetle in these areas.

8.2.7. THE GREY-WILLOW LEAF BEETLE, <u>Galerucella decora</u> (Say):- This leaf skeletonizer was found commonly throughout the southern portions of the District. Severe damage to willow foliage occurred in the Pines and northwestern sections of the Fort a la Corne Provincial forests, and in the Red Rock Block of the Nisbet Provincial Forest. Patchy, light to moderate skeletonizing occurred in the remaining areas of the Nisbet and Fort a la Corne Provincial forests, and also along the south and east boundaries of the Prince Albert National Park.

8.2.8. PRAIRIE TENT CATERPILLAR, <u>Malacosoma lutescens</u> (N. & D.):- This tent-maker was recorded throughout the southemportions of the District in 1965, where infestations on chokecherry, rosebush and other miscellaneous shurbs were generally light except in three areas. Moderate concentrations of tents were observed in the Ordale (tp.49, rge.5, W 3rd mer.), Pines Provincial Forest (tp.45, rge.1, W 3rd mer.), and in the Nisbet Provincial Forest (tp.49, rge. 26, W 2nd mer.) areas.

Mass collections of mature larvae were taken from Christie Lake (sec. 22, tp.49, rge.26, W 2nd mer.) and collections of egg patches from Ordale and MacDowall (sec.27, tp.45, rge.1, W 3rd mer.). This material is being reared to determine the parasite complex of this species.

8.2.9. OTHER NOTEWORTHY INSECTS:~

Insect species	Host(s)	L _o cality	Remarks
<u>Aceria parapopuli</u> (Keifer) (Poplar bud gall mite)	Aspen, trembling	Nisbet Provincial Forest, Erinferry and Nipawin Provincial Park	Common in these localîties but damage recorded as light.
<u>Acleris variana</u> Fernald (Black-headed budworm)	Spruce, white and black	Throughout District	Low populations scattered through all spruce stands.
<u>Acronicta</u> <u>dactylina</u> Grt (A dagger moth)	.Willow	Ordale	Single collections; no attributable defoliation.

-141-

8.2.9. OTH	R NOTEWORTHY	INSECTS	(CONT : D) : -
------------	--------------	---------	----------------

Insect species	Host(s)	Locality	Remarks
<u>Adalia frigida</u> Gn. (A lady beetle)	Caragana, Maple, Manitoba Spruce, white Pine, jack Willow	Nisbet Provincial Forest, Fort a la Corne Provincial Forest, Pines Provincial Forest, Skunk Creek and Smeaton	Adults common on many hosts; no damage.
Agrilus criddlei Frost (The wood borer)	Willow	Throughout District	Low populations causing some mortality to individual willow canes.
<u>Altica populi</u> Brown (A flea beetle)	Poplar, balsam Aspen, trembling	Big River, Mont Nebo and Prince Albert National Park	Light skeletonizing of foliage on re- production trees.
Amorbia humerosana (Clem.) (A leaf roller)	Spruce, white	Nisbet Provincial Forest	Very low populations.
<u>Anomogyna elimata</u> Gn. (Camelian caterpillar)	Pine, jack	White Gull Creek and Piprell Lake	Very low populations no attributable damage.
<u>Anoplonyx luteipes</u> Cress. (A sawfly)	Tamarack	All tamarack bogs in District	Larvae collected in all tL samples; no defoliation.
Aphid spp.	all tree species	Throughout District	Generally low popu- lations; little or no damage.
Archippus albertus (McD.) (A leaf roller)	Spruce, white	Nipawin Provincial Park	Single collection; no damage.
<u>Archips</u> <u>cerasivoranus</u> (Fitch) (Ugly-nest caterpillar	Cherry, choke)	Nisbet Provincial Forest, Fort a la Corne Provincial Forest and Erinferry	Light infestations of open growing or road side shrubs.

-142-

8.2.9. OTHER NOTEWORTHY INSECTS (CONT'D):-

.

Insect species	Host(s)	Locality	R _{emarks}
<u>Campaea</u> <u>perlata</u> Gn. (Fringed looper)	Poplar, balsam	Erinferry	Single collection no defoliation.
<u>Chermes cooleyii</u> Gillette (Cooley spruce gall aphid)	Spruce, white	Big River and Smeaton	Single tree severation of the
<u>Chermes lariciatus</u> Patch (The gall aphid)	Spruce, white and black	Throughout District	Severe on some re- production in Erinferry area; 1 in remainder of District.
<u>Choristoneura</u> <u>conflictana</u> (Wlk.) (Large aspen tortrix)	Aspen, trembling	Mont Nebo	Single collection; no defoliation.
<u>Chrysomela knabi</u> Brown (A leaf beetle)	Alder	Skunk Creek	Light damage to alder thickets.
Cynipid spp. (A gall fly)	Aspen, trembling Rose	Big Sandy Lake, Polwarth, Fort a la Corne Provincial Forest	Infestations light in all areas.
<u>Dendroctonus valens</u> Lec. (Red turpentine beetle	Pine, jack)	Fort a la Corne Provincial Forest	Recently cut jack pine infested.
<u>Dichelonyx</u> <u>backi</u> Kby. (Green rose chafer)	Aspen, trembling	Big River	Adults only; in- festation very lig
Dimorphopteryx pinguis (Nort.) (A sawfly)	Birch, white	Nisbet Provincial Forest	Low populations; light damage.
Epicnaptera americana (Harr.) (The lappet moth)	Willow	Fort a la Corne Provincial Forest	Single collection attributable defoliation.
<u>Eupithecia</u> <u>luteata</u> Pack. (A loope r)	Tamarack	Crutwell	Single collection containing 2 larv
<u>Gluphisia</u> <u>septentrionalis</u> Wlkr. (A prominent)	Poplar, balsam	Mont Nebo	Single collection very light feeding damage.

-143-

8.2.9. OTHER NOTEWORTHY INSECTS (CONT D):-

Insect species	Host(s)	Locality	Remarks
<u>Gonioctena</u> <u>americana</u> (Schaeff.) (American aspen beetle)	Aspen, trembling	Throughout District	Low populations and light damage in all areas; highest populations in the Fort a la Corne Provincial Forest.
<u>Herculia thymetusalis</u> Wlk. (Spruce needle worm)	Spruce, white	Prince Albert	Single collection; larvae infesting cones.
<u>Hypagyrtis piniata</u> Pack. (A looper)	Spruce, white	Prince Albert National Park	Low populations; no defoliation.
<u>Ichthyura</u> <u>albosigma</u> Fitch. (A preminent)	Aspen, trembling	Erinferry	Single collection; populations very light.
Janus abbreviatus (Say) (Willow shoot sawfly)	Willow	Paddockwood	Scattered, low populations in new willow growth.
Lambdina fiscellaria fiscellaria (Gn.) (Hemlock looper)	P ine, jack	Skunk Creek	Single collection; populations very low.
<u>Lepyrus palustris</u> Scop. (A weevil)	Willow, Poplar, balsam Aspen, trembling	Throughout District	Adults only in col- lections; no damage observed.
<u>Lithocolletis</u> <u>salicifoliella</u> Cham. (Aspen blotch miner)	Aspen, trembling	Fort a la Corne and N <u>i</u> sbet Provincial Forests	Low populations; very light damage.
Lithophane thaxeri Grt. (Owlet moth)	Tamarack	Nisbet Provincial Forest	Very low popula- tions; no defoliation.
<u>Lopidea dakota</u> Knight (Caragana plant bug)	Caragana	MacDowall and Ordale	Adults common in caragana plantings but no noticeable defoliation observed.

-144-

8.2.9. OTHER NOTEWORTHY INSECTS (CONT'D):-

Insect species	Host(s)	Locality	Remarks
Mordwilkoja vagabunda (Walsh) (Poplar vagabond aphid)	- /	Throughout District	Severe infestations on reproduction in Big River area; light elsewhere in District.
<u>Mulsantina hudsonia</u> C sy. (A lady b eet le)	Spruce, white and black	Mont Nebo and Prince Albert National Park	Low populations of adults.
<u>Neodiprion</u> <u>abietis</u> complex (Balsam-fir sawfly)	Spruce, white	Prince Albert National Park and Nisbet Provincial Forest	Low populations; very light damage.
<u>Neodiprion nanulus</u> nanulus Schedl. (Red-pine sawfly)	Pine, jack	Prince Albert National Park	Single collection; trace of feeding on one tree.
Neodiprion virginianus complex (Red-headed jack-pine sawfly)	Pine, jack	Nisbet Provincial Forest	Low populations; very light damage.
<u>Nycteola frigidana</u> Wlk. (A webworm)	Willow	Skunk Creek	Single collection; no defoliation.
<u>Nycteola cinereana</u> N. & D. (A webworm)	Poplar, balsam	Erinferry	Very light damage to foliage of small trees.
<u>Oberea schaumi</u> Lec. (A poplar twig borer)	Aspen, trembling	Throughout District	Common on open growing regeneration
Palthis angulalis Hbn. (Spruce harlequin)	Poplar, balsam	Mont Nebo	Single collection.
Pandemis canadana Kft. (A tortricid moth)	Poplar, balsam Aspen, trembling	Fort a la Corne Provincial Forest and Prince Albert National Park	Low populations; very light damage.
<u>Parorygia plagiata</u> Wlk. (Grey spruce	Spruce, white and black	Jay-Jay Lake, Prince Albert	Low populations; no attributable
tussock moth)		National Park and Skunk Creek	defoliation.

4

1......

-145-

8.2.9. OTHER NOTEWORTHY INSECTS (CONT'D):-

Insect species	Host(s)	Locality	Remarks
Petrova albicapitana (Busck.) (Pitch nodule maker)	Pine, jack	Fort a la Corne Provincial Forest, Hanson Lake road	Low populations on reproduction and sapling size trees
Physokermes piceae Schr. (Spruce bud scale)	Spruce, white	Candle Lake	No attributable damage.
Phyllocolpa sp. A sawfly)	Poplar, balsam Aspen, trembling	Throughout District	Light damage by th leaf curling sawfl in all areas.
Phytophaga <u>rigidae</u> (O.S.) (Willow beaked- gall fly)	Willow	Throughout District	Lower populations; very light damage.
Pikonema <u>dimmockij</u> (Cress.) (Green-headed spruce sawfly)	Spruce, white	Nisbet Provincial Forest and Mont Nebo	Very low populations.
Pissodes <u>strobi</u> (Peck) White-pine weevil)	Spruce, white and black	Nisbet Provincial Forest and Erinferry	Common on repro- duction bS in the Grutwell area.
<u>Pleroneura</u> <u>borealis</u> Selt. (Balsam shoot- poring sawfly)	Fir, balsam	Big River	Light infestations 26 miles north of Big River.
Protitame virginalis Hlst. (A looper)	Aspen, trembling	Pines Provincial Forest and Mont Nebo	Populations re- mained at very low levels.
Protobormia porcellari indicataria Wlk. (Dotted-line looper)	<u>a</u> Tamarack	Fort a la Corne Provincial Forest	Single collection; no defoliation.
Pseudexentera improban pregonana Wishm. (A leaf roller)	<u>a</u> Aspen, trembling	Mont Nebo	Single collection; no defoliation.
<u>Rhabdophaga</u> strobiloides (Walsh) (Willow cone gall midg	Willow (e)	Throughout District	Lower population levels; light damage.
<u>Rheumaptera hastata</u> Linn. (A looper)	Birch, white	Nisbet Provincial Forest	Low populations; r attributable defoliation observed.

8.2.9. OTHER NOTEWORTHY INSECTS (CONT'D):-

Insect species	Host(s)	L _o cality	R _e marks
<u>Saperda</u> <u>calcarata</u> Say (The poplar borer)	Aspen, trembling	Throughout District	Common throughout District; popula-
(1.00 popial 00100)			tions and damage highest in the south.
<u>Saperda</u> <u>concolor</u> Lec. (Poplar-gall saperda)	Willow	Throughout District	Common in open growing willow thickets; some mortality to individual canes.
Saperda moesta Lec.	Poplar, balsam	Throughout District	Mainly on open growing repro-
(Poplar twig borer)			duction; some mortality to stems and branches.
<u>Saperda</u> sp. (Poplar root saperda)	Poplar, balsam Aspen, trembling	Throughout District	Species attacking roots of host tree growing on poor sites; common in all areas.
<u>Semiothisa</u> <u>sexmaculata</u> Pack. (Green larch looper)	Tamarack	Nisbet P rovincial Forest	Low populations.
<u>Semiothisa signaria</u> <u>dispuncta</u> Wlk. (A looper)	Spruce, white	Pines Provincial Forest, Nipawin Provincial Park and Skunk Creek	Populations re- mained at a low level; no defoliation recorded.
<u>Sýneta pilosa</u> Brown (A leaf beetle)	All conifers	Throughout District	Adults only col- lected; no feeding damage observed.
<u>Tetralopha asperatella</u> (Clem.) (A webworm)	Poplar, balsam Aspen, trembling	Nisbet Provincial Forest	Low populations; very light damage.
<u>Toumeyella</u> <u>numismaticum</u> (P. & McD.) (Pine tortoise scale)	Pine, jack	Fort a la Corne Provincial Forest and Mont Nebo	Very light infestations on regeneration.

-147-

8.3 TREE DISEASE CONDITIONS

8.3.1. MISTLETOE OF JACK PINE, <u>Arceuthobium americanum</u> Nutt.:-Although <u>A</u>. <u>americanum</u> has been observed in many areas of the District, some pockets of infected jack pine have not been previously recorded. During the 1965 field season, a special effort was made to locate as many of these unrecorded infections as possible. The results are summarized below:

Location	Remarks
Hanson Lake road:	
Smeaton, $1/2$ mile north of town	Small pocket of lightly broomed jack pine.
Mile 24-25	Small pocket of severely infected pine; branch and tree mortality present.
White Gull Creek crossing	Severe infection on south side of White Gull Creek.
Mile 33-34 Mile 40-43	Severe infection with tree mortality. Severe infection with tree mortality.
Fishing Lakes turn off	Severe infection approximately one mile wide.
Baldy Lake	Small pockets of infected jack pine on west side of Hanson Lake road.
Mile 79-81 Piprell Lake turn off	Small pockets of light infection. Small pockets of moderately infected
	pine for 2 miles west of Hanson Lake road.
Prince Albert National Park and No. 2 Highway north:	
Southeast corner of Prince Albert National Park	Small area of pole size jack pine moderately infected. Only known in- fection in P.A.N.P. to date.
Mile 54-55 (Molanosa) Mile 6 3-65	Scattered mature pine infected. Infection on overtopping pole size
	jack pine, light infection on regeneration.
Junction of M _o ntreal River and Varley Creek (tp.64, rge.24, W 2nd mer.)	Small patch of severe brooming with branch and tree mortality.
W 2nd mer.) Clark Lake (tp.63, rge.8, W 3rd mer.)	Small patches of severe brooming.
Montreal River Dan Nipawin Provincial Park	Small patches of severe brooming. Severe brooming and mortality along Tower ridge (Narrows Hills Tower).
Dore Lake (north shore)	Large areas of mistletoe infested jack pine, partially cut over.

Location	Remarks
Bittern Lake (tp.55-56, rge.25-26 W 2nd mer.)	Small patches of infected trees growing on sand ridges in area.
Canwood Provincial Forest	Small patches of severe brooming with branch and tree mortality.
Nisbet Provincial Forest	Scattered pockets of severe infection throughout reserve; very heavy in the Steep Creek block.
Fort a la Corne Provincial Forest	Scattered patches of severe brooming with tree mortality on both sides of Saskatchewan River.
East Trout Lake (Tp.61, rge.22)	Pockets of severe brooming along Bow River in Township 61.

Three of the above infections were classed as "outbreak areas", that is, areas larger than 1/4 section in which 30 per cent or more of the trees were infected. Ten trees were selected in two or more points within each of the outbreak areas by using the 2 tree bearing method and the infection data recorded. The results of these surveys are recorded in Table 3.

TABLE 3

1965

Summary of 3 Outbreak Area Reports of Arceuthobium americanum Nutt.

Prince Albert District of Saskatchewan

		1905						
Estimated % of jP in			Ag	е	Hei	ght	% in-	% mor-
stand	Dom.	Supp.	Dom,	Supp.	Dom.	Supp.	fected	tality
95 %	60 %	40 %	49	30	40	20	90	40
95%	85 %	15%	48	29	31	18	50	20
95 %	75%	25%	53	37	40	25	90	13
	% of jP in stand 95% 95%	% of jP in <u>in s</u> stand Dom. 95% 60% 95% 85%	% of jP in <u>in stand *</u> <u>stand</u> <u>Dom. Supp.</u> 95% 60% 40% 95% 85% 15%	% of jP in <u>in stand * Ag</u> <u>stand Dom. Supp. Dom.</u> 95% 60% 40% 49 95% 85% 15% 48	% of jP in stand in stand * Age 95% 60% 40% 49 30 95% 85% 15% 48 29	% of jP in in stand * Age Hei stand Dom. Supp. Dom. Supp. Dom. 95% 60% 40% 49 30 40 95% 85% 15% 48 29 31	% of jP in stand in stand * Age Height 90m. 90m. Supp. Dom. Supp. 95% 60% 40% 49 30 40 20 95% 85% 15% 48 29 31 18	% of jP in stand in stand * Dom. Age Supp. Height % in- Dom. 95% 60% 40% 49 30 40 20 90 95% 60% 40% 49 30 40 20 90 95% 85% 15% 48 29 31 18 50

* Data in these columns refer only to jack pine in each particular stand.

8.3.2. WHITE POCKET ROT, <u>Polyporus tomentosus</u> Fr. and <u>P. tomentosus</u> var. <u>circinatus</u>:- Collections of <u>P. tomentosus</u> and <u>P. tomentosus</u> var. <u>circinatus</u> were taken from the roots of mature white spruce in a spruceaspen stand 23 miles north of Big River. The infection was recorded as light in the area. White spruce along the east boundary of Prince Albert National Park were examined for sporophores, but were negative.

8.3.3. MACROPHOMA GALL ON POPLARS, <u>Diplodia tumefaciens</u> (Shear) Zalasky:- A small patch of severely infected trembling aspen was recorded in the Pines Provincial Forest, about 9 miles south of the Village of MacDowall (tp.44, rge.l, W 3rd mer.). Approximately 15 per cent of the infected trees were dead. The accompanying table lists the collections and degree of infections for the District in 1965.

Location	No. of trees examined	No. of trees infected
Pines Provincial Forest	42	42
Big River	5	1
Big River	5	3
Candle Lake	6	3
Christopher Lake	17	6
Birch Creek (Montreal Lake)	3	1

8.3.4. HYPOXYLON CANKER, <u>Hypoxylon pruinatum</u> (Klotsche) Cke.:- This canker of aspen is found throughout the District, but is collected more readily from aspen bluffs and woodlots in the southern part. The following lists the collection points and degree of infection.

Location	No. of trees examined	No. of trees infected
Trappers Lake, P.A.N.P.	50	2
Waskesiu, P.A.N.P.	20	3
Mayview, P.A.N.P.	10	2
Crutwell	20	1
Big River	13	7
Love	20	6
Erinferry	23	3
Christie [®] Lake	20	3

-149-

8.3.5. A BARK FUNGUS, <u>Caliciopsis</u> <u>calicioides</u> (Ellis & Ev.) Fitzp.:-This fungus was collected from the heavy bark of living and occasionaly dead mature balsam poplar. Collections were made from many points in the District, and are listed below with the degree of infection.

Location	No, of trees sampled	No, of trees infected
Big Sandy Lake (Hanson Lake road)	5	5
Smeaton	3	2
Emma Lake	5	5
Skunk Creek	6	5
Montreal Lake	20	11
MacDowall	32	1
Marchant Grove	10	3
Wroxton	3	2
Ordale	15	3
Fort a la Corne Provincial Forest	12	10
Nisbet Provincial Forest	5	1
Big River (23 miles north)	25	25
Sled Lake	9	9
Doré Lake	9	7
Nipawin Provincial Park	3	1
Mont Nebo	15	1

8.3.6. OTHER NOTEWORTHY DISEASES:-

Disease and Organism	Host(s)	Locality	Remarks
<u>Alternaria</u> sp. (Circular leaf spot)	Poplar, northwest	Melfort	Infection light on planted saplings.
<u>Apiosporina</u> <u>collinsii</u> (Schw.) Hoehn (Witches' broom)	Saskatoon	Nisbet Provin- cial Forest, Mont Nebo and Big River	Small patches of heavy infection.
<u>Ceratocystis</u> <u>fimbriata</u> (Ell. & Halst Davidson (Target canker)	Aspen, trembling	Prince Albert National Park	Light infection in the Waskesiu area.

8.3.6. OTHER NOTEWORTHY DISEASES (CONT'D):-

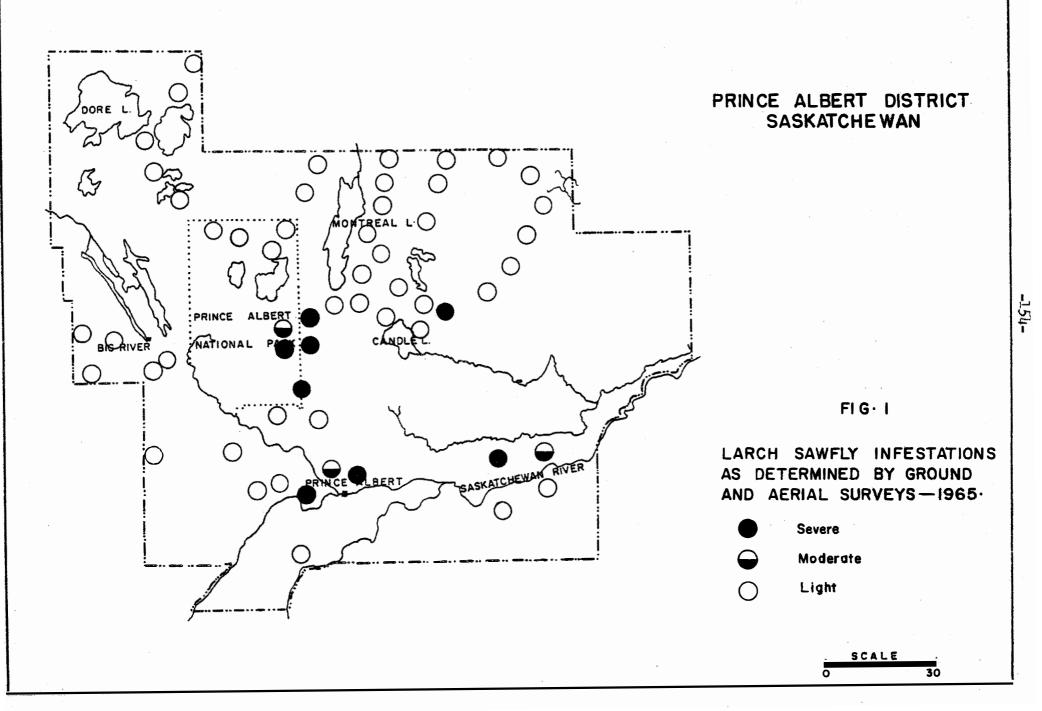
		an ta an - da a ga da da da da da da anga a ga a g	
Disease and Drganism	Host(s)	Locality	Remarks
<u>Chrysomyxa</u> arctostaphyli Diet. (Witches' broom)	Spruce, black	Fort a la Corne Provincial Forest, Nisbet Provincial Forest and Prince Albert National Park	Light infections i all black spruce bogs sampled; infection heavier the northern parts of the District.
<u>Chrysomyxa ledi</u> de Bary (Needle rust)	Spruce, white and black	Montreal Lake and Prince Albert National Park	Very light infections.
<u>Chrysomyxa ledicola</u> Lagerh. (Needle rust)	Spruce, white and black	Nisbet Provincial Forest, Erinferry and M _O ntreal Lake	Light to moderate infections on reproduction bS in the Erinferry area
<u>Chrysomyxa pirolata</u> Wint. (Spruce cone rust)	Spruce, white	Pri nce Albert National Park	Light infection in the Shady Lake are
<u>Coccomyces hiemalis</u> Higgins (Cherry shot hole)	Cherry, choke and pin	Throughout District	Moderate infection in all areas where recorded.
<u>Cronartium</u> <u>comandrae</u> Peck. (Comandra blister rust	Pine, jack	Nisbet Provincial Forest, Erinferry and Big River	Light infections in all jack pine star noticeably heavier in Big River.
<u>Cryptochaeta rufa</u> (Fr. Karst. (Slash fungus)		Throughout District	Found on dead stem and branches.
<u>Cryptosporiopsis</u> <u>cornina</u> (Peck.) Petrak & Sydow (Dieback)	Dogwood	Big Riv er	Common in most Dogwood thickets.
<u>Fomes igniarius</u> (L. e: Fr.) Gill. (White trunk rot)	x Aspen, trembling	Throughout District	May be found in al stands, bluffs and woodlots.
Frost, Damage	Aspen, trembling Fir, balsam	g Nisbet Provincial Forest and Candle Lake	Approximately 20 per cent mortality to new shoots of 1 in Candle Lake ar
<u>Melampsorella</u> <u>caryophyllacearum</u> Schroet. (Witches' broom)	Fir, balsam	Mirasty Lake	Rust brooms common in this area.

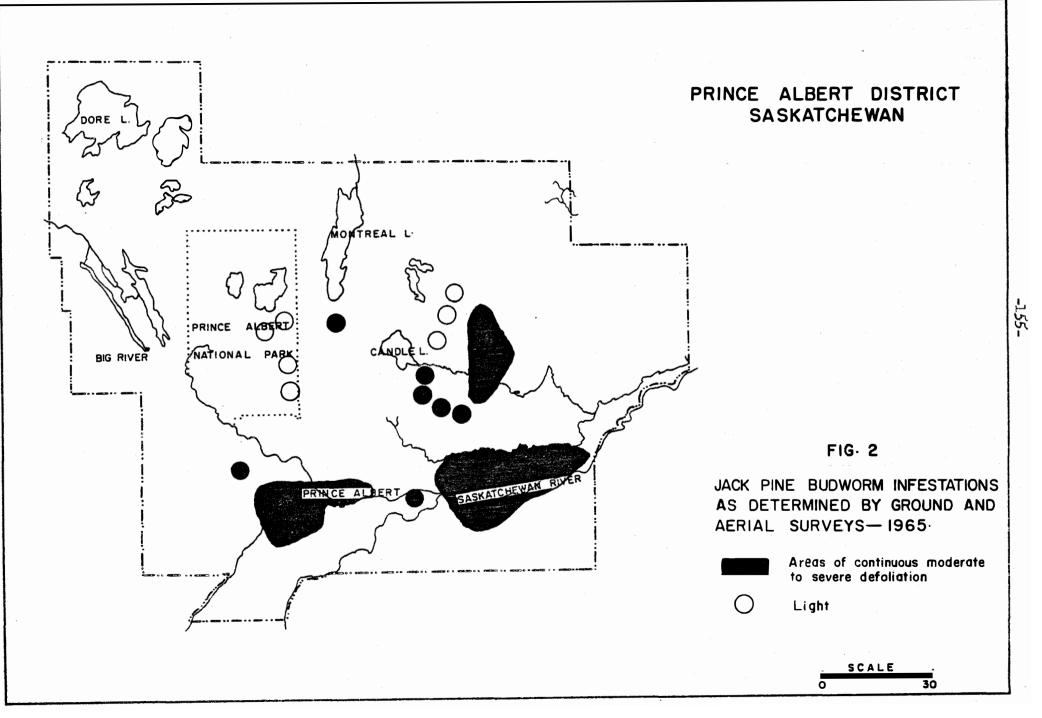
8.3.6. OTHER NOTEWORTHY DISEASES (CONT'D):-

Disease and Organism	Host(s)	Locality	Remarks
<u>Melampsora medusae</u> Thum. (Larch-aspen rust)	Aspen, trembling	Skunk Creek, Pines Provincial Forest and Fort a la Corne Provincial Forest	Infections generally light.
<u>Melampsora bigelowii</u> Thum. (Larch-willow rust)	Willow	Nisbet Provincial Forest, Pines Provincial Forest, Fort a la Corne Provincial Forest, Erinferry and Paddockwood	Scattered severe infections.
Peridermium stalactiforme Arth. and Kern. (Stalactiforme rust)	Pine, jack	Candle Lake	Common in this area.
Peridermium harknessii J.P. Moore (Western gall rust)	Pine, jack	Throughout District	This gall rust was found in all jack pine stands examined.
Pollaccia <u>elegans</u> Serv (Poplar shoot blight)	. Poplar, balsam	Nisbet Provincial Forest, Fort a la Corne Provincial Forest, and Montreal Lake area	Infection light on reproduction trees.
Pollaccia radiosa (Lib Bald, & Cif. (Aspen shoot blight)	.)Aspen, trembling	Throughout District	Common on reproductio in all areas.
Puccinia caricis var. grossulariata Arth. (A rust)	Gooseberry	Nisbet Provincial Forest	Light infection in Crutwell area.
Ramularia rosea (Fckl.) Sacc. (Leaf spot)	Willow	Nisbet Provincial Forest	Light infection of shaded willow foliage.
<u>Rhytisma</u> <u>salicinum</u> Pers. ex Fr. (Tar spot)	Willow	Throughout District	Light in all areas.

8.3.6. OTHER NOTEWORTHY DISEASES (CONT'D):--

Disease or Organism	Host(s)	Locality	Remarks
<u>Septoria musiva</u> Pk (Leaf spot)	Poplar, balsam	Throughout District	Severe infections to foliage of repro- duction trees in the Waskesiu, Montreal Lake and Erinferry areas.
<u>Uncinula salicis</u> (DC. ex Merat) Wint. (Powdery mildew)	Willow, Aspen, trembling Poplar, balsam	Prince Albert National Park, Montreal Lake and Nisbet Provincial Forest	Heavy infection on shaded bPo foliage in Skunk Creek area. Light in other areas
<u>Valsa nivea</u> (Hoffm.) Fr. (Dieback)	Aspen, trembling	Fort a la Corne Provincial Forest	Die⇔back common in this area.
<u>Valsa kunzei</u> Fr. var. <u>piceae</u> Waterman (Weeping canker)	Spruce, white	Montreal Lake	Single collection.





9. ANNUAL DISTRICT REPORT

NORTHERN DISTRICT OF SASKATCHEWAN

the state of the state

1965

by

R. D. Van Den Abeele

CANADA DEPARTMENT OF FORESTRY FOREST INSECT AND DISEASE SURVEY WINNIPEG, MANITOBA

March, 1966

9.1 INTRODUCTION

Forest insect and disease surveys were carried out from May 12 to October 20. Mapping of insect outbreaks, general sampling, and reconnaissance of inaccessible areas were carried out using 33 hours of chartered flying and 19 hours with aircraft provided by the Department of Natural Resources. Totals of 318 insect and 220 disease collections were submitted to the Winnipeg laboratory. Survey sub-projects carried out were: (1) sequential sampling of larch sawfly egg populations; (2) special sampling of forest tent caterpillar egg populations; and (3) small mammal population studies. Mass collections of the balsam fir sawfly, western tent caterpillar and spruce budworm were made for parasite studies. A more intensive disease survey was carried out with special emphasis on the distribution of jackpine mistletoe, yellow witches' broom of spruce and the leaf and twig blights of trembling aspen and balsam poplar.

I gratefully acknowledge the co-operation extended by personnel of the Saskatchewan Department of Natural Resources in supplying transportation, facilities and information in connection with the carrying out of these surveys.

9.2 INSECT CONDITIONS

9.2.1. LARCH SAWFLY, <u>Pristiphora erichsonii</u> (Htg.):- This sawfly was recorded in most tamarack stands surveyed throughout the District, and along the Saskatchewan - N.W.T. boundary (Figure 1). Light defoliation occurred along the Churchill River system from Lac la Loche-Wasekamio lakes area eastward to the Amisk-Cumberland lakes area, and throughout the Reindeer, Wollaston and Cree lakes area. Light to moderate defoliation of scattered tamarack reproduction was recorded in the Uranium City-Fredette Lake area and light defoliation in the remaining sections of the northern part of the province. However, ground checks in several areas showed that oviposition in the new shoots was heavy with a successful hatch, but heavy larval mortality apparently occurred during the early feeding stages. These conditions were observed in an area extending from the Tazin River (just south of Hill Island Lake) east through Wigness, Wholdaia, Snowbird, Latimer and Kasba lakes.

Sequential sampling of larch sawfly egg populations was again carried out in permanent plot 101, (sec.1, tp.68, rge.23, W 2nd mer.) south of Lac La Ronge. Light infestations were recorded when only 2 of the 70 new shoots examined had been utilized by the sawflies for oviposition. 9.2.2. SPRUCE BUDWORM, <u>Choristoneura fumiferana</u> (Clem.):- As indicated in Figure 2, moderate to severe defoliation of white spruce, black spruce and balsam fir occurred in a 600 square mile area, running from Wood and Deschambault lakes eastward through the Mirond, Jan, Corneille, Attitti, Wildnest and Mari lakes to join the Namew-Amisk lakes infestation in the vicinity of Flin Flon. In addition, an area of some 70 square miles was heavily infested along the Churchill River in the Pita-Wintego lakes area, and spot infestations (of less than 10 square miles) were recorded at Manawan Lake, along the north-east shore of Sadler La e, at Trade and Keg lakes and on islands in the Lac la Ronge and Be nard lakes. Mass collections of spruce budworm larvae and pupae were made from the extreme western location at Besnard Lake, and reared for parasites. The results are listed below:

Type •f	No. of	% Parasitism	by
Cellection	Specimens	Hymenopterous spp.	Dipterous spp.
Larvae	125	0	5.6
Pupae	94	9.5	4.2

High numbers of egg masses were recorded at Trade, Mirond, Jan, Attitti and Wildnest lakes, indicating that the infestation will continue at about the same levels in 1966.

9.2.3. JACK-PINE BUDWORM, <u>Choristoneura pinus</u> Free.: Populations increased to outbreak levels in two locations (Figure 3). Approximately 300 square miles of jack pine south of the Churchill River and west and south of Pinehouse Lake was heavily infested. Moderate to severe defoliation of the new foliage was mapped throughout the infested areas and considerable back-feeding on the old foliage was observed in the Senyk Lake and Smoothstone River areas. Also, a small stand of jack pine about three miles east of Brownell Lake (tp.69, rg.ll, W 2nd mer.) was moderately defoliated. In addition, a single tree at the junction of the Nemeiben River and Churchill River road was 50 per cent defoliated, and several larvae were taken at Reindeer La e, but no defoliation was observed.

9.2.4. YELLOW-HEADED SPRUCE SAWFLY, <u>Pikonema</u> alaskensis (Reh.):- This sawfly was collected at widely scattered points in the District. Black spruce on an island in Nettell Lake in the northwest corner of the Province was heavily damaged; approximately 100 per cent of the new and 60 per cent of the old foliage was destroyed, particularly on some reproduction and smaller trees. It is believed that this infestation has been active for several years, as about 40 per cent of the trees were dead and 75 per cent of the remainder had dead tops. Elsewhere, collections were taken from white spruce at Latimer Lake in the N.W.T. where damage was light, and low larval populations were recorded at Wollaston, Upper Foster and Wasekamio lakes, in the Lac La Ronge area, at the Ballantyne River along the Hanson Lake Road, and in the Buffalo Narrows area.

9.2.5. BALSAM-FIR SAWFLY, <u>Neodiprion abietis</u> complex:- The outbreak in north-central Saskatchewan continued. Moderate to severe defoliation occurred on white and black spruce, and balsam fir growing on islands in Trade, Otter, Besnard, Sandfly, Nistowiak and Nemeiben lakes. Light defoliation occurred at Drinking and Devil lakes along the Churchill River, and at McIntosh Lake.

9.2.6. BLACK HEADED BUDWORM, <u>Acleris variana</u> (Fernald):- Larvae were collected from many widely scattered points throughout the District. Up to 70 per cent of the new foliage of black spruce was destroyed on several islands in Sandfly Lake and the top three feet of black spruce on islands in Lac La Ronge were heavily infested. Low populations and light defoliation of both white and black spruce was recorded in the Bigstone, Besnard, McIntosh and Nistowiak lakes area, and on black spruce in the Wollaston-Reindeer lake area, and at Wilson Lake northeast of Uranium City.

9.2.7. AMERICAN ASPEN BEFILE, <u>Gonioctena americana</u> (Schff.):- This leaf beetle was widely scattered throughout the District. Moderate damage to foliage of trembling aspen reproduction occurred along the Henson Lake Road in the vicinity of the Ballantyne River. Light damage was recorded at MacKenzie Creek south of La Ronge, along the Montreal River between Bigstone Lake and Lac La Ronge, and along the Churchill River Road north of La Ronge. Elsewhere, beetle populations were low and damage negligible.

9.2.8. A BLOTCH MINER, <u>Gracillard</u> sp.:- A moderate to severe infestation was detected in the Lake Athabasca area. Severe mining of willow foliage occurred in and around Uranium City and west to the Alberta boundary, and northeast to Wilson Lake. On the south side of Lake Athabasca, moderate to severe damage occurred along the Williams River, to Carswell Lake, and along the Douglas River to Brander Lake. Mining was severe in the Mac-Kenzie Creek area south of Lac La Ronge, and light at McLennan Lake and near Buffalo Narrows.

9.2.9. GREY WILLOW-LEAF BEETLE, <u>Galerucella decora</u> Say:- Populations remained at about 1964 levels. Light skeletonization of willow foliage occurred at Lac La Ronge, Bigstone, Potatoe, Knee, Amisk, Deschambault and Wollaston lakes.

9.2.10. ASPEN LEAF BEETLE, <u>Chrysomela crotchi</u> Brown:- A significant decrease in populations of this leaf beetle was observed in the old infestation at Sandfly Lake, where only light skeletonizing occurred on

scattered trembling aspen reproduction. Elsewhere, light skeletonizing occurred at Knee, Nistowiak, La Ronge, Mirond, Besnard and Deschambault lakes. Light damage was also detected on aspen reproduction along the Hanson Lake Road at the Ballantyne River, and along the Montreal River between Lac La Ronge and Bigstone Lake.

9.2.11. FOREST TENT CATERPILLAR, <u>Malacosoma disstria</u> Hbn.:- Surveys revealed the almost total collapse of the forest tent caterpillar outbreak in the District. Collections containing single larvae were taken at Buffalo Narrows and along the Churchill River Road north of Lac La Ronge, but defoliation was negligible. Egg-band counts at & locations in the District indicated continued low population levels in 1966. The results of this survey are summarized in Table 1.

TABLE 1.

Results of Forest Tent Caterpillar Egg-Band Survey

Northern Saskatchewan - 1965

(Based on examination of 3 co-dominant trees at each sampling point.)

Location	Av. d.b.h. (ins.)			Av. no. of egg bands per tree	
Mile 16 Churchill River					
Road	3.6	32.3	11.0	0	Nil
Mile 90 Lac La Ronge					
Highway	7.3	48.3	12.3	0	Nil
Mile 98 Hanson Lake				_	
Road	4•5	36.0	11.3	0	Nil
Mile 134 Hanson Lake Road	3.8	30-0	11.3	0	Nil
Mile 152 Hanson Lake	210	<i>J</i> 00	•/	U	
Road and					
Deschambault Lake	4.2	32.3	10.0	0	Nil
Mile 180 Junction Hanson					
and Jan Lake roads	3.6	29.6	10.6	0	Nil
Mile 190 Hanson Lake Road		20 (° م	0	N º J
and Sturgeon⇔Wier River Mile 62 Junction Buffalo	4.2	29.0	10.0	0	Nil
Narrows and Beauvel					
roads	4. 0	32.0	19.6	0	Nil

Insect	Host(s)	Locality	Remarks
Acrobasis betulella Hulst. (Birch tube maker)	Birch, white	Buffalo Narrows	No serious damag
Archippus packardianus Fern. (A leaf roller)	Spruce, black	Amisk Lake	Light population
doxus obscurus Linn. (Western grape rootworm)	Willow Aspen, trembling Birch, white	Deschambault Lake, Pine Creek, Mac- Kenzie Creek	Low populations.
Altica populi Brown (Flea beetle)	Poplar, balsam	Ballantyne River	Low populations.
<u>Arge clavicornis</u> (Fabricius) (Willow sawfly)	Willow Birch, white	McLennan and Deception lakes, Lac La Loche	Low populations.
<u>Agrilus</u> anxius Gory (Bronze birch borer)	Birch, white	Junction of Jan and Hanson Lake roads	Twigs lightly infested; common in localized are
Aceria parapopuli (Keifer) (Poplar bud gall-mite)	Aspen, trembling	Deschambault Lake	Twigs lightly infested.
<u>Archippus</u> <u>albertus</u> McD. (The leaf roller)	Spruce, black and white	Otter and Wilson lakes	Low populations.
<u>Aegeria</u> prob. <u>tibialis</u> (Harr.) (A clearwing moth)	Aspen, trembling	Martin L _{ake}	High populations in localized patches of willo and aspen reproduction
Anoplonyx luteipes Cress. (A sawfly)	Tamarack	Tazin River and Snowbird Lake in the N.W.T.	Traces of defoliation.
<u>Amoplonyx</u> <u>canadensis</u> Hgtn. (A sawfly)	Tamarack	Jan and Deschambault lakes	Traces of defoliation.

9.2.12. OTHER NOTEWORTHY INSECTS (CONT D):-

Insect	Host(s)	Locality	Remark s
<u>Bucculatrix</u> <u>canadensisella</u> Chambers (Birch skeletonizer)	Birch, white	Isle∽a∝la∝Crosse	Leaves lightly infested.
<u>Campaea perlata</u> G.N. (A looper)	Aspen, trembling Alder	MacKenzie Creek, Pine Creek	Low populations.
<u>Chrysomela knabi</u> Brown (A leaf beetle)	Birch, white Alder	Pine Creek	Low populations.
<u>Chermes lariciatus</u> Patch. (A gall aphid)	Spruce, white and black	Knee, Besnard, Otter and Reindeer lakes, Ballantyne River at Hanson L _a ke Road	Low populations.
<u>Chermes cooleyi</u> Gillette (Cooley spruce gall aphid)	Spruce, white	Lac La Loche	Trace of browning on branch tips.
<u>Dicryctria reniculella</u> (Grote.) (Spruce coneworm)	Spruce, white	Belcher, Trade and Deschambault lakes	Trace of damage.
<u>Eupithecia</u> <u>luteata</u> Packard (A looper)	Spruce, black Tamarack	Wilson, Keller and Jan lakes	Trace of damage.
<u>Feralia jocosa</u> (Gn.) (Green striped spruce caterpillar)	Spruce, black	McIntosh Lake	Defoliation negligible.
<u>Haploa confusa</u> Lyman (A woolly-bear)	Willow	Potatoe Lake	No noticeable damage.
<u>Hylobius pinicola</u> Ccuper (A pine root collar weevil)	Pine, jack Tamarack Spruce, black	Wollaston, Nettel and Deschambault lakes and Tazin River (N.W.T.)	Low adult populations.
<u>Janus abbreviatus</u> (Say) (The willow shoot sawfly		MacKenzie Creek	Moderate damage to several willow thickets.

9.2.12. OTHER NOTEWORTHY INSECTS (CONT'D):-

Insect	Host(s)	Locality	Remarks
Lithophane amanda Sm. (An owlet moth)	Birch, white	Snake Lake and Bigstone Creek	Very low populations
Lexis bicolor Grt. (The smcky moth)	Pine, jack	Waterbury Lake	No noticeable damage
<u>Lithocolletis</u> <u>salicifoliella</u> Cham. (Aspen blotch miner)	Aspen, trembling	Mirond and Martin lakes, Ballantyne River at the Hanson Lake Road	Very light infesta- tions.
<u>Lepyrus palustris</u> Scop. (A weevil)	Willow	Williams River in Lake Athabaska area	Low populations.
<u>Mordwilkoja</u> <u>vagabunda</u> (Walsh) (Poplar vagabond gall aphid)	Aspen, trembling	Sandfly and Mirond lakes, Bigstone Creek	Trace of damage.
<u>Magdalis gentilis</u> Lec. (A weevil)	Pine, jack	Waterbury Lake	Trace of damage.
<u>Malacosoma pluviale</u> (Dyar) (Western tent caterpill	Willow ar)	McIntosh Lake	Infestation in localized areas.
Monochamus scutellatus Say. (White-spotted sawyer)	Birch, white	Waterbury Lake	Low adult populations.
<u>Nematus limbatus</u> (Cress.) (Willow sawfly)	Willow	Isle∝a⇔la∝Crosse	Very light populations.
<u>Nematus unicolor</u> (Marl.) (The sawfly)	Birch, white	Waskamio Lake	Populations low.
<u>Neodiprion virginianus</u> complex (Red-headed jack-pine sawfly)	Pine, jack	Nemeiben River at the Churchill River Road.	Light to moderate defoliation on two trees only.

9.2.12. OTHER NOTEWORTHY INSECTS (CONT'D):--

Insect H	lost(s)	Locality	Remarks
<u>Oberea schaumi</u> Lec. (A poplar twig borer)	Aspen, trembling	Ballantyne River at the Hanson Lake Road	Light damage.
<u>Orsodacne</u> atra Ahr. (An aspen leaf beetle)	Spruce, white Tamarack	Churchill River at Churchill River Road and Descham- bault Lake	Light damage.
<u>Pissodes strobi</u> (Pack) (White-pine weevil)	Spruce, white Pine, jack	Buffalo Narrows and Pine C r eek	Light damage to leaders only.
<u>Prisitphora</u> <u>siskivouensis</u> Marl. ('The sawfly)	Birch, white	Jan Lake	No serious damage.
<u>Petrova albicapitana</u> (Busck) (Pitch nodule maker)	Pine, jack	Deschambault and Cree lakes, Williams River south of Lake Athabaska	Only a few nodules recorded at each location.
<u>Pikonema</u> <u>dimmockii</u> (Cress.) (Green-headed spruce sawfly)	Spruce, white	Lac La Ronge	Low populations.
Phytophaga rigidae 0.5 (The beaked willow gall fly)	5.Willow	Widely scattered throughout all of District.	Low populations; light damage.
<u>Phratora americana</u> <u>canadensis</u> Brown (The leaf beetle)	Willow	Ballantyne River at the Hanson Lake R Oad	No noticeable damage.
Rhabdophaga strobiloides (Walsh) (The willow cone gall midge)	Willow	Widely scattered throughout all the District	Heavy woodpecker predation was noted. Only light damage.
<u>Saperda concolor</u> Lec. (Poplar-gall saperda)	Willow Aspen, trembling	Throughout the District	Light populations except for severe twig infestations at Martin Lake on aspen regeneration.

9.2.12.	OTHER	NOTEWORTHY	INSECTS ((CONT'D)):
---------	-------	------------	-----------	----------	----

Insect	Host(s)	Locality	Remarks
<u>Syneta pilosa</u> Brown (A leaf beetle)	Fir, balsam Tamarack Spruce, white and black	Tazin River (N.W.T.) Bigstone Creek, Devil Lake, Des- chambault Lake and Ballantyne River at the Hanson Lake Road	Low populations.
<u>Saperda moesta</u> Lec. (Poplar-twig borer)	Poplar, balsam	Ballantyne River at Hanson Lake Road, Lac La Ronge and Reindeer River	Heavy woodpecker predation of boren populations noted, Light damage to he trees.
<u>Saperda</u> <u>calcarata</u> Say (The poplar borer)	Aspen, trembling Poplar, white	Deschambault Lake and Mile 10 Churchill River Epad	Light stem damage.
<u>Saperda</u> sp. (A root saperda)	Poplar, balsam	Rabbit and Bigstone Creeks and at Mile 10 Churchill River Road	Light damage to regeneration.
Tetralopha aspera- tella (Clem.) (An aspen webworm)	Aspen, trembling Poplar, balsam	Reindeer River and Nemeiben River at the Churchill River Road	Light populations.
<u>Trichocampus</u> <u>irregularis</u> (Dyar) (The sawfly)	Willow	Wholdaia Lake (N.W.T.)	Light damage.

9.3 DISEASE CONDITIONS

9.3.1. A MISTLETOE OF JACK PINE, <u>Arceuthobium americanum</u> Nutt.:- Patches of infected jack pine were recorded from many locations throughout the District. Aerial surveys north of L_ake Athabaska and along the N.W.T. boundary failed to extend the known northern distribution. Patches of severely broomed jack pine were recorded at the following points: south shore of Lake Athabaska, Williams River, Douglas River, Carswell Lake, Brander Lake, Churchill River at Knee Lake, Pinehouse and Sandy lakes, Pelican Narrows area; at Manawan, Wood, Deschambault, Pelican and Mirond lakes; on islands in Lac La Ronge area, along south and east shores of Wapawekka Lake extending south into the Wapawekka Hills; and along the south shore of

Swan Lake, south shore of Emmeline Lake, and the Montreal River.

9.3.2. YELLOW WITCHES' BROOM OF SPRUCE, <u>Chrysomyxa arctostaphyli</u> Diet.:- Brooming was observed on black spruce in all parts of the District, with the heaviest infections usually occurring in the northern areas. Light infections were recorded along the Tazin River and at Wigness, Snowbird and Wholdaia, Athabasca, Upper Foster, Senyk, Reindeer, La Ronge, Potatoe and Deschambault lakes.

9.3.3. LEAF AND TWIG BLIGHT OF POPLAR, <u>Pollaccia radiosa</u> (Lib.) Bald. & Cif.:- This blight infected reproduction trembling aspen throughout much of the District and southern portions of the District of MacKenzie northwest of Uranium City. The following table lists the collection points with the degree of infection:

	No. of trees	No. of trees
Location	examined	infected
Buffalo Narrows	20	16
Isle a la Grosse	2	1
Wasekamio Lake	20	18
Lac La Loche	15	3
Lac La Plonge	25	3
Upper Foster Lake	5	1
Keller Lake	5 5 5 15	2
McIntosh Lake	5	2
McLennon Lake	15	3 3 1 2 2 3 7
Lac La Ronge	15	7
Devil Lake	15	3
Trade Lake	2	1
Mirond Lake	30	14
Corneille Lake	10	6
Deschambault Lake	25	23
Jan Lake	20	16
Ballantyne River,		
Hanson Lake Road	10	7
Sturgeon Weir River,		
Hanson Lake Road	6	6
Bear River, Hanson Lake Road	10	5
Pine Creek, Lac La Ronge Road	10	5
Nemeiben River, Churchill		
River Road	15	15
Reindeer River (Island)	15	6
Reindeer Lake	15	3
Uranium City	20	5
Tazin River, Northwest		
Territories	5	l

9.3.4. WESTERN GALL RUST, <u>Peridermium harknessii</u> J.P. Moore:- Light infections of this gall rust were noted on jack pine in the following areas: Rabbit and MacKenzie creeks along the La Ronge Highway, at the Ballantyne River on the Hanson Lake Road, and at Otter, Waterbury, Jan and Upper Foster lakes.

9.3.5. A BARK FUNGUS, <u>Caliciopsis calicioides</u> (Ellis and Ev.) Fitzp.:-This fungus, which occurs on the bark of mature balsam poplar, was widely distributed throughout the southern portion of the District. Samples were taken along the Hanson Lake road at Creighton, and at the Ballantyne River and the Sturgeon Weir crossings, and at Lac La Ronge, Bigstone, Otter, Potatoe, Jan, and Wasekamio lakes.

9.3.6. TAR SPOT, <u>Rhytisma salicinum</u> Pers. ex Fr.:- Moderate to severe infections of this tar spot were recorded on willow foliage at Wholdaia Lake in the N.W.T., and at Martin Lake, Uranium City and in the Portage La Loche areas. Light infections occurred along the Nemeiben River, Montreal River, MacKenzie Creek, and in the Wasekamio Lake areas. <u>Rhytisma</u> sp. severily infected the foliage of a <u>Ledum</u> sp. at Wholdaia Lake in the N.W.T.

9.3.7. NEEDLE RUST, <u>Chrysomyxa ledicola</u> Lagerh.: Moderate to severe infections of this needle rust were found on the foliage of white spruce in the Lake Athabasca area, and at Latimer Lake in the N.W.T. The foliage of black spruce was only lightly infected in the same locations. Light infections were also recorded at Brander Lake, Besnard Lake and in the Buffalo Narrows area.

9.3.8. SPRUCE PARTRIDGE DAMAGE: During the winter and early spring, spruce partridge caused light to moderate defoliation to the upper crowns of pole size jack pine along the Lac La Ronge Highway north of mile 65.

9.3.9. STORM DAMAGE: - About 75 per cent of the trees covering 4 square miles in the Potatoe Lake-Rabbit Creek area were heavily damaged by a severe wind and hail storm. Many of the trees were either uprooted or broken off and the hail caused up to 90 per cent defoliation of the remaining stand.

9.3.10. OTHER NOTEWORTHY DISEASES:-

Organism and			
Disease	Host(s)	Locality	Remarks
		a da se ante de la compañía de la c	en an de Namen en ander an Andreas an Argen agûn ûnderen het Argen agûn ûnderen de Samen argen argen argen arg
<u>Apiosporina collinsii</u>	Saskatoon	Jan, Otter and	Small patches of
(Schw.) Hoehn.		Pita lakes	light infection.
(Leaf blight)			

9.3.10. OTHER NOTEWORTHY DISEASES (CONT'D):-

Organism and Disease	Host(s)	Locality	Remarks
<u>Chrysomyxa pirolata</u> Wint. (Cone rust)	Spruce, white	Nistowiak Lake	Light infection.
<u>Cronartium comandrae</u> Pk. (Comandra rust)	Pine, jack	Churchill River Road at the Churchill River	Caused no noticeable damage.
<u>Cytospora</u> <u>chrysosperma</u> (Pers.) Fr. (Cytospora canker)	Aspen, trembling	Deschambault, Mirond and Jan lakes	Light infection but common.
Cytospora suffusa (Fr.) Tul. (Dieback)	Alder	Brander Lake	Light infection found on twigs.
<u>Coccomyces hiemalis</u> Higgins (Cherry shot hole)	Cherry, pin and choke	Lac La Ronge, Deception and Otter lakes, along the Mac- Kenzie Creek.	Common on repro- duction but infection was recorded as light.
<u>Chrysomyxa ledi</u> de Bary (Needle rust)	Spruce, white and black	Lac La L _O che, Lac la Plonge, Wasekamio Lake, Buffalo Narrows	Trees only lightly infected.
Dibotryon morbosum (Schw.) Theiss & Syd. (Black knot of cherry)	Cherry, pin and choke	Lac La Ronge and MacKenzie Creek	Found in localized scattered patches; galls infested with insects.
<u>Daedalea</u> <u>unicolor</u> (Bull.) Fr. (Slash fungus)	Birch, white	MacKenzie Creek	Light infection only.
Drepanopeziza populorum (Desm.) Hohn. (Leaf spot)	Aspen, trembling	Tazin River, N.W.T.	Light infection.
<u>Fomes ignarius</u> (L. ex Fr.) Kickx (White trunk rot)	Aspen, trembling	Deschambault, Sandfly, Pita, Mirond, Wild- nest lakes, Reindeer River	Found on dead stems. Light infections common.

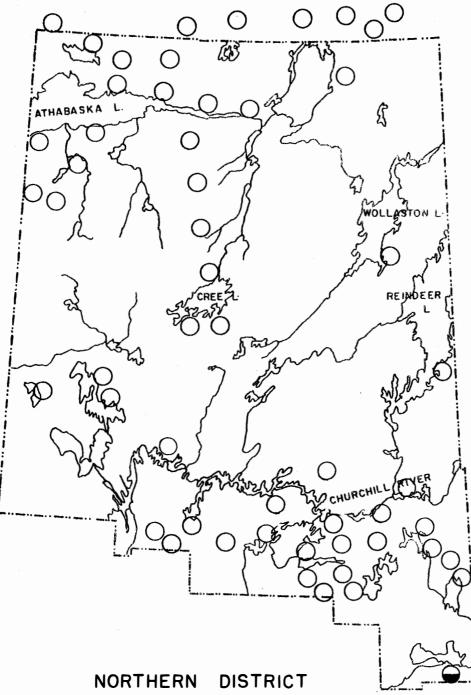
9.3.10. OTHER NOTEWORTHY DISEASES (CONT 'D):-

Organism and Disease	Host(s)	Locality	Remarks
Fomes fomentarius (L. ex Fr.) Kick. (White mottled rot)	Birch, white	Pine Creek, Otter, Upper Foster and McLennon lakes.	Dead white birch stems lightly infected.
<u>Fomes</u> <u>robustus</u> Karst (Slash fungus)	Birch, white	Mile 10, Churchill River Road	Light infection on dead trees only.
Fomes pinicola (Sw. ex Fr.) Cke (Brown cubical rot)	Fir, balsam	Besnard Lake	Light infection recorded.
<u>Hypodermella ampla</u> J.J. Davis) Dearn. (Needle spot)	Pine, jack	Churchill River Road at the Churchill River	Very light damage.
<u>Hypoxylon pruinatum</u> (Klotsche) Cke. (Hypoxylon canker)	Aspen, trembling	Jan Lake	Light; only small numbers of cankers collected.
Lenzites saepiaria (Wulf.) ex Fr. (Brown cubical pocket rot)	Pine, jack	Mile 10 Chur- chill River Road	Light infection on dead trees.
Lophodermium pinastri (Schrad. ex Fr.) Chev. (Needle cast)	Pine, jack	Brander Lake, Tazin River (N.W.T.),and Deception Lake	Light to moderate infection on foliage.
<u>Macrophoma</u> <u>tumefaciens</u> Shear. (Macrophoma gall of poplars)	Aspen, trembling	Lac L <mark>a Ro</mark> nge	Light damage only.
<u>Melampsora bigelowii</u> Thum. (Larch-willow rust)	Willow	Fredette and Jan lakes	Light infections, but common. A para- site occurred on this rust.
<u>Nectria cinnabarina</u> (Tode ex Fr.) Fr. (Coral spot)	Willow	Bigstone Creek at the La Ronge Highway	Light infection.
<u>Polyporus</u> <u>abietinus</u> Dicks. ex Fr. (Pitted saprot)	Spruce, white	Nemeiben River at the Churchill River Road	Found lightly affecting slash.

100

9.3.10. OTHER NOTEWORTHY DISEASES (CONT 'D):

Organism and Disease	Host(s)	Locality	Remarks
Polyporus pargamenus Fr. (White pocket rot)	Aspen, trembling	Knee Lake	Light infection recorded.
<u>Polyporus betulinus</u> (Bull.) Fr. (Slash decay fungus)	Birch, white	McLennon Lake	Light infection on dead mature trees.
<u>Pollaccia</u> elegans Serv.(Shoot blight and leaf spot)	Poplar, balsam	Lac La Ronge and Reindeer River	Light infection; common on regeneration.
<u>Ramularia rosea</u> Fckl. (Leaf spot)	Willow	Bigstone Creek	Light infection.
<u>Septoria betulicola</u> Pk. (Leaf spot)	Birch, white	Wagnes Lake (N.W.T.)	Light infection only.
<u>Septoria alnifolia</u> El & Ev. (Leaf spot)	Alder	Brander Lake	Light to moderate infection.
<u>Septoria musiva</u> Pk. (Leaf spot)	Poplar, balsam	Jan and Waskamio lakes, Pine Creek	Light damage occurr at all points.
Septoria salicicola (Fr.) Sauc. (Leaf spot)	Willow	Martin Lake	Light infection.
<u>Sclerophoma pithyophil</u> (Cda) Hohn. (Needle blight)	<u>la</u> Pine, jack	Brander Lake	Moderate reddening of foliage.
<u>Uncinula salicis</u> (DC. ex Merat) Wint. (Powdery mildew)	Willow	Throughout District	Common, but only light infections.

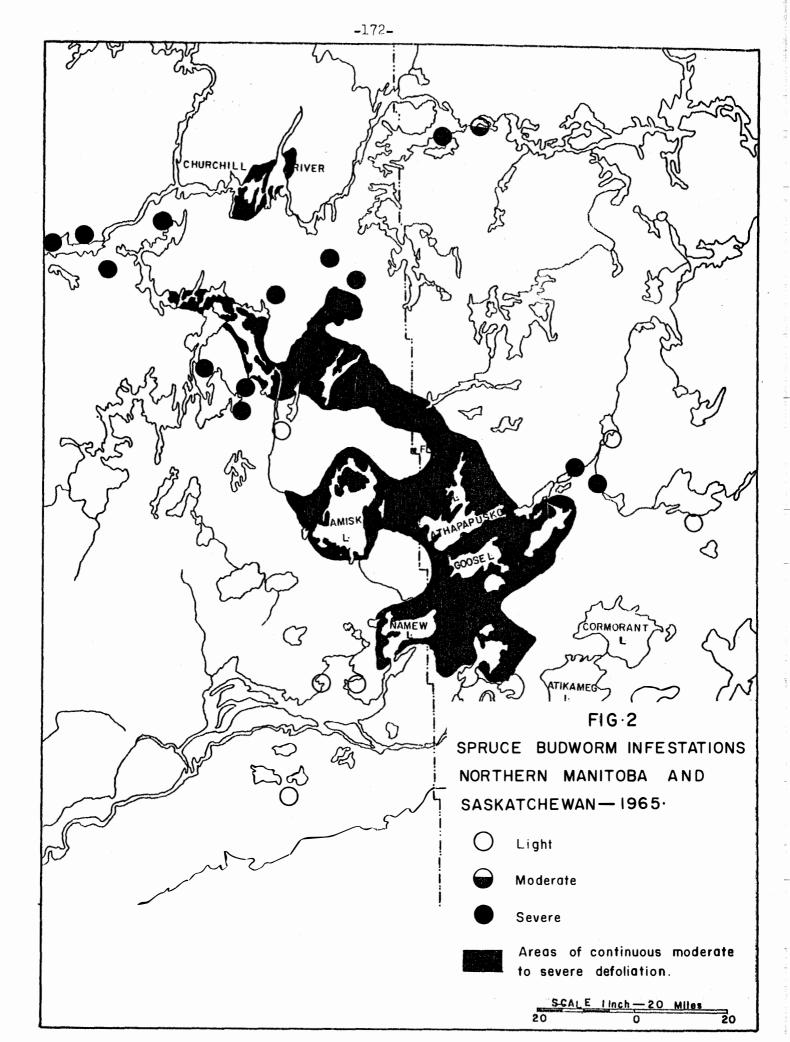


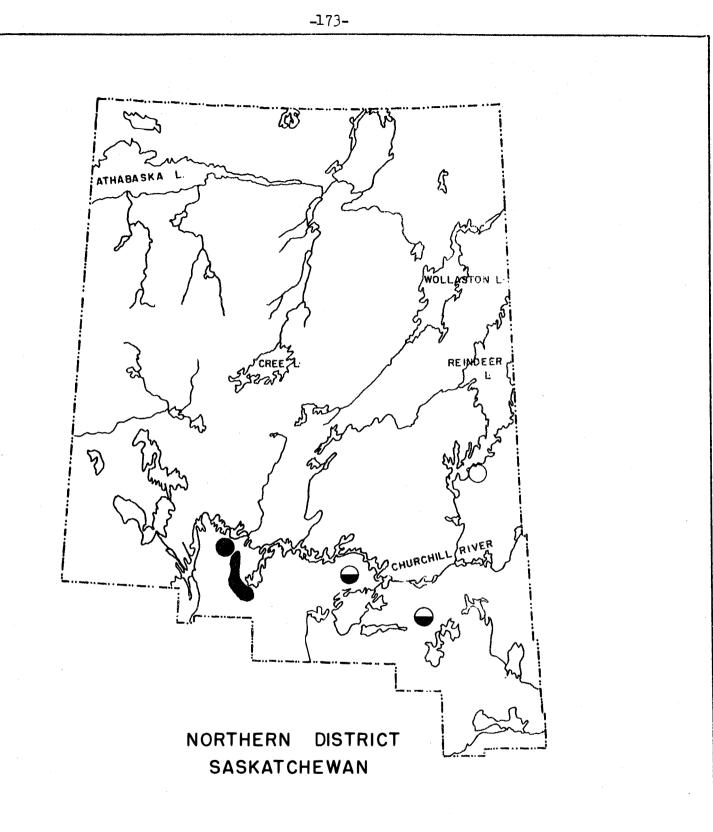
SASKATCHEWAN

FIG-I LARCH SAWFLY - 1965 LOCATION OF POINTS WHERE INFESTATIONS WERE DETERMINED BY GROUND AND AERIAL SURVEYS.

🔿 Light 🖨 Moderate 💮 Severe

SCALE 64 miles-1 inch 50 0 50





FIG·3

JACK-PINE BUDWORM INFESTATIONS AS DETERMINED BY GROUND AND AERIAL SURVEYS - 1965

O Light

Moderate

Severe

SCALE 64 miles-1 inch

10. ANNUAL DISTRICT REPORT

÷.

MEADOW LAKE DISTRICT OF SASKATCHEWAN

1965

by

C. L. Rentz

CANADA DEPARTMENT OF FORESTRY

FOREST INSECT AND DISEASE SURVEY

WINNIPEG, MANITOBA

March, 1966

10.1 INTRODUCTION

Surveys were carried out from mid-May to mid-October, and totals of 217 insect and 84 disease collections were made. Eight hours of chartered and three hours and fifty minutes of flying time provided by the Saskatchewan Department of Natural Resources were utilized in recording intensity and distribution of important insects and diseases in the District.

In addition to regular insect and disease surveys, special emphasis was placed on surveys of bark beetles, wood borers, leaf eating beetles, insect diseases and insect galls. Survey sub-projects carried out during the season were: (1) population sampling of the boxelder twig borer; (2) forest tent caterpillar egg population studies; (3) sequential sampling of larch sawfly egg populations; (4) larch sawfly population studies at permanent plots; (5) sampling for <u>Saperda</u> borers in poplar; and (6) population studies of small mammals. Mass collections of forest tent caterpillar, aspen leaf beetle, and the prairie tent caterpillar were collected for parasite studies. Special collections of black-knot of cherry and of insect galls were made for personnel of the Winnipeg laboratory.

The most important change in insect conditions was the complete collapse of the forest tent caterpillar infestation which had previously defoliated most of the continuous trembling aspen stands in the District. Little change was noted in the status of other major insects. Larch sawfly populations remained at low levels and the yellow-headed spruce sawfly caused only very light defoliation to single trees and ornamental plantings. Leaf blights on deciduous trees were common, while rust infections on coniferous trees were sporadic. Globose gall and spindle rusts were widely scattered throughout most jack pine stands.

The co-operation and assistance received from provincial forestry officials and private co-operators, is gratefully acknowledged.

10,2 INSECT CONDITIONS

10.2.1. LARCH SAWFLY, <u>Pristiphora erichsonii</u> (Htg.):- This sawfly was present in all tamarack bogs, but defoliation was light and only individual branches were attacked. Results of sequential sampling of larch sawfly egg populations conducted at three permanent sampling plots are shown below:

RESULTS OF SEQUENTIAL SAMPLING OF LARCH SAWFLY EGG POPULATIONS MEADOW LAKE DISTRICT - 1965

Plot No.		Infestation Rating		
	Location	No. of shoots counted	No. of shoots curled	Infestation rating 1965
102	Loon Lake	50	0	light
104	Pierceland	60	1	light
105	St. Cyr	50	0	light

(Infestation ratings: L = up to 35% defoliation)

A total of 477 cocoons were collected at the Loon Lake plot for parasite studies. Examination of the cocoons indicated that 7.33 per cent were destroyed by fall emergence of <u>Bessa harveyi</u> (T.T.) and .42 per cent by disease organisms. A representative number of larvae dissected showed that effective parasitism was 33 per cent by <u>B. harveyi</u> larvae and 13.5 per cent by <u>Mesoleuis tenthredinis</u> Morley. In addition, 6 per cent of the larvae were diseased, .5 per cent destroyed by undetermined causes, and 15.5 per cent of the larvae contained encapsulated <u>M. tenthredinis</u> eggs.

10.2.2. YELLOW-HEADED SPRUCE SAWFLY, <u>Pikonema alaskensis</u> Roh.:- This defoliator caused very little damage during the current season. Larvae were collected throughout the District, but populations were very low. The highest larval populations were recorded at Loon Lake, where one planted white spruce tree was 70 per cent defoliated. However, nearby trees yielded only single larvae and defoliation was not discernable.

10.2.3. ASPEN LEAF BEETLE, <u>Chrysomela crotchi</u> Brown:- Collections of this leaf beetle were taken in the Spiritwood, Mildred, Corn-Beef-Creek, Jeanotte Lake, Pierceland and Golden Ridge areas. Low populations caused only light skeletcnizing of trembling aspen foliage in all areas mentioned.

10.2.4. AMERICAN ASPEN BEETLE, <u>Gonioctena americana</u> (Schffr.): This aspen defoliator was common throughout the District. Populations, however, were low 10.2.5. PRAIRIE TENT CATENPILLAR, <u>Malacosoma lutescens</u> (N. & D.):-Highest populations of this tentmaker were recorded from Fort Pitt south through Lloydminster to Marsden. In some instances 100 per cent of the chokecherry was affected. In the Witchekan, Battlefords Provincial Park and Loon Lake areas, damage was restricted to single clumps of rose and chokecherry bushes.

10.2.6. FOREST TENT CATERPILLAR, <u>Malacosoma disstria</u> (Hbn.):- Infestations of this defoliator of trembling aspen collapsed during the past season. The eggs appeared to hatch successfully, but the majority of the larvae died while in the first instar. Only eleven larval collections were recorded throughout the District; the highest populations occurring in the Spiritwood area where a trace of defoliation was recorded. Single scattered larvae were collected in the Loon Lake, Golden Ridge and Rapid View areas, but damage was negligible.

Egg-band surveys conducted during the fall indicate continued low population levels for 1966. The results of these surveys are shown in Table 1.

TABLE 1

Results of Forest Tent Caterpillar Egg-band Survey

Meadow Lake District - 1965

(Based on the examination of 3 co-dominant trembling aspen at each sampling point.)

Station	No. Location	Av. d.b.h. (ins.)	Av. ht. (ft.)	Av. crown Depth	Áv. No. Egg-bands per tree	Defoliation forecast for 1966
l	Ministikiwan Lake	2.6	24.7	16.3	0	Nil
2	Rapid View	3.0	29.3	19.7	0	Nil
3	Cold Lake	3.6	25.0	19.7	0	Nil
4	Mildred	2.8	22.0	17.6	0	Nil
5	Spiritwood	3.7	28.0	21.3	0	Ńil
6	Belbutte	2.7	22.2	14.0	0	Nil
7	Kelley Lake	3.7	30.0	19.0	0	Nil
8	Flotten Lake	3.4	23.0	18.0	0	Nil
10	Green Lake	3.3	27.3	19.3	0	Nil
11	Golden Ridge	3.0	21.0	17.0	0	Nil

10.2.7. POPLAR VAGABOND <u>APHID</u>, <u>Mordwilkoja</u> <u>vagabunda</u> Walsh:- This gall aphid caused considerable curling of foliage of trembling aspen trees throughout the District. Although in some instances 80 per cent of the foliage on individual trees was affected, infestations generally ranged from light to moderate.

10.2.8. BOXELDER TWIG BORER, <u>Proteoteras willingana</u> Kft.:- Light populations of this twig borer occurred in most Manitoba maple shelterbelts examined. Counts were made on branches from five trees in shelterbelts at Goodsoil, Bolney and Loon Lake. The data obtained from these populations studies is shown in Table 2.

TABLE 2

Results of Boxelder Twig Borer Population Counts Meadow Lake District of Saskatchewan

1965

(Based on examination of four branches 36 inches long from each crown level on 5 trees at each sample point.)

				No. of twigs examined and twig borer populations by crown levels					er
	T	ree Dat	e	Lo	wer	Mi	d	Uppe	r
Location	Av. ht. (ft.)	Av. crown depth (ft.)	Av. crown width (ft.)	No. of twigs	No. of borers	No. of twigs	No. of borers	No. of twigs	No. of borers
Goodsoil	21.2	18.0	12.4	372	11	437	14	501	10
Bolney	22.6	17.8	11.2	395	13	414	13	378	12
Loon Lake	20.0	17.4	11.6	388	18	378	16	361	14

10.2.9. OTHER NOTEWORTHY INSECTS:-

Insect	Host(s)	Locality	Remarks
<u>Aceria parapopuli</u> (Kiefer) (Poplar bud gall mite)	Aspen, trembling	Spiritwood and Meadow Lake	Very light infesta- tions at Spiritwood; moderate to heavy in a small patch at Meadow Lake.
<u>Acleris</u> <u>variana</u> (Fern) (Black-headed budworm)	Spruce, black and white	Goodsoil and Corn-beef Freek	Very light in both locations; damage negligible.
<u>Acrobasis</u> <u>betuella</u> Hulst. (Birch tube maker)	Birch, white	Loon Lake	Very light.
<u>Acronicta</u> <u>dactylina</u> Grt. (A dagger moth)	Willow, Aspen, trembling	Loon River, Meadow Lake and Loon Lake	Low populations; no noticeable defoliation.
Agrilus criddlei Frost (Flat-headed wood borer)	Willow	Spiritwood, Baupame, Golden Ridge, Edwards Lake and Pierceland	Light infestations; galls rare.
<u>Anoplonyx luteipes</u> (Cress.) (A sawfly)	Tamarack	Northern portion of the District.	Very low populations; no hoticeable defoliation.
<u>Archips</u> <u>cerasivoranus</u> Fitch. (Ugly-nest tortrix)	Chokecherry, eastern	Meota, Loon Lake and Lloydminster	Populations low; only single scattered tents observed.
<u>Chermes</u> <u>cooleyi</u> Gillette (Cooley spruce gall aphid)	Spruce, white	Goodsoil	Light damage on several trees.

10.2.9. OTHER NOTEWORTHY INSECTS (CONT D):-

ſġŧŗŢŢŴġŖĿŎŢĸĸŊĊĬĸĬĊĸŎſĊĿĸĊŢĿĸĹŎĸĸĊĔŔĸĔĊŔĊIJĬĊĬĊĬĸĬĊĬĸĸŨŎĸĸĔĿĸĊĔĸĸĔĬĸĸŦĔĿĸĔĬĸĸŢĬĸĸŎ	ang kang manipungkang bergang bir di mang mang ang mang mang mang mang mang	and an early stand of the	
Insect	Host(s)	Locality	Remarks
<u>Chermes lariciatus</u> (Patch) (Spruce pineapple gall aphid)	Spruce, black and white	Throughout the District	Occurred commonly but galls were not numerous
<u>Choristoneura</u> <u>fumiferana</u> (Clem.) (Spruce budworm)	Tamarack, Spruce, white and black	Meetoos and Chitek Lake	Very low populations; no noticeable defoliation.
<u>Choristoneura pinus</u> Free. (Jack-pine budworm)	Pine, jack	Chitek Lake	Low populations; no noticeable defoliation.
<u>Choristoneura</u> <u>rosaceana</u> Harr. (Oblique-banded leaf roller)	Willow	Loon Lake area	Light damage to scattered willow clumps.
<u>Dichelonyx backi</u> Kby. (A leaf chafer)	Tamarack	Chitek Lake	Very light infestation.
<u>Dimorphoteryx</u> pinquis (Nort.) (A sawfly)	Birch, white	Loon Lake	Very low populations.
<u>Epinota solandriana</u> Linn. (A leaf roller)	Aspen, trembling	Steele's Narrows	Low populations.
<u>Eupithecia luteata</u> Packard (A looper)	Tamarack	Chitek Lake	Light infestations.
<u>Fenusa dohrnii</u> Tischb. (European alder leaf miner)	Alder	Loon Lake	Low populations causing light damage to leaves.
<u>Feralia jocosa</u> Gn. (Green-stripped spruce caterpillar)	Pine, jack Spruce, white	Edwards Lake and Jumbo Beach	No noticeable defoliation.

10.2.9. OTHER NOTEWORTHY INSECTS (CONT'D):-

ç

Insect	Host(s)	Locality	Remarks
<u>Galerucella decora</u> (Say) (Grey willow isaf beetle)	Willow, Caragana, Pine, jack Aspen, trembling	Goodsoil, Green Lake, Loon Lake, Battlefords Provincial Park and Corn-Beef Creek	
Halisidota maculata (Harr.) (Spotted tussock moth)	Willow and Poplar, balsam	Loon Lake and Meadow Lake.	Common, but no serious defoliation.
<u>Hemichroa</u> <u>crocea</u> (Fourcroy) (Striped alder sawfly)	Alder	Loon Lake	Light damage to several trees.
<u>Lepyrus palustris</u> Scop. (A weevil)	T am arack, Alder, Willow and Aspen, trembling	Throughout District	Very common, but no noticeable damage.
<u>Lithocolletis</u> <u>salicifoliella</u> Chamb. (Aspen blotch miner)	Aspen, trembling	Loon Lake and St. Walberg	Very light damage.
<u>Nematus</u> <u>limbatus</u> Cress (A s _a wfly)	s.Willow	Loon Lake area	Very low populations.
<u>Nycteola cinereana</u> N. & D. (An owlet moth)	Poplar, balsam	Corn-Beef Creek	Very light, no noticeable damage.
<u>Oberea schaumi</u> Lee (Round-headed woodborer)	Aspen, trembling and Poplar, balsam	Fort Pitt _a nd Chitek Lake	Light damage to stems of young trees.
<u>Orsodacne atra</u> Ahr. (A leaf beetle)	Aspen, trembling	Green Lake and Loon Lake	Only adults collected; very light populations.

10.2.9. OTHER NOTEWORTHY INSECTS (CONT'D):-

ŝ.

میکیو میرید میں ر م

Insect	Host(s)	Locality	Remarks
<u>Petrova</u> <u>albicapitana</u> (Busch.) (Pitch nodule maker)	Pine, jack	Throughout the District	Common in all stands examined.
Phylloconistis populiella Cham. (A leaf miner)	Aspen, trembling	Loon Lake and Golden Ridge	Very light infestations.
Phytophaga rigidae (O. & S.) (Beaked willow-gall fly)	Willow	Battlefords Provincial Park _a nd P <u>i</u> erceland	Light populations in both areas.
<u>Pissodes</u> <u>strobi</u> (Peck) (White-pine weevil)	Spruce, white and Pine, jack	Meetoos, Pierce- land and Loon River	Most common on white spruce regeneration.
<u>Pseudexentera</u> oregonana Wlshn. (A leaf roller)	Aspen, trembling	Lloydminster area	Light damage.
<u>Rhabdophaga</u> <u>strobiloides</u> (Walsh) (Willow cone∝gall midge)	Willow	Pierceland, Edwards Lake, Meota and Battlefords Provincial Park	Light infestations.
<u>Saperda</u> <u>calcarata</u> Say (The poplar borer)	Aspen, trembling	Loon Lake, Pierceland and Golden Ridge	Usually light damage; occasional tree moderately attacked.
<u>Saperda</u> <u>concolor</u> Lec. (A poplar-gall Saperda)	Willow	Loon River and Loon Lake	C ommon, b u t damage light.
Saperda moesta Lec. (A poplar-twig borer)	Poplar, balsam	Leoville, Mid~ night Lake, Edwards Lake, Golden Ridge and Loon Lake	Moderate infestations in most areas; usuall young trees attacked.

10.2.9. OTHER NOTEWORTHY INSECTS (CONT'D)

Host(s)	Locality	Remarks
Aspen, trembling	Lloydminster, Spiritwood and Baupame	Very light damage.
Tamarack	Chitek Lake	Very low populations
Spruce, white	Green Lake	Very low populations
Pine, jack	Golden Ridge	No damage noted.
Aspen, trembling and Birch, white	Throughout the District	Low populations but occurred commonly.
Aspen, trembling and Willow	Pierce Lake and Pierceland	Very light infestations.
Pine, jack	Golden Ridge area and Edwards Lake	Low populations on regeneration.
Aspen, trembling	Spiritwood	Low populations.
Spruce, white	Goodsoil	Light damage.
	Aspen, trembling Tamarack Spruce, white Pine, jack Aspen, trembling and Birch, white Aspen, trembling and Willow Pine, jack Aspen, trembling	Aspen, tremblingLloydminster, Spiritwood and BaupameTamarackChitek LakeTamarackGreen LakeSpruce, whiteGolden RidgePine, jackGolden RidgeAspen, trembling and Birch, whiteThroughout the DistrictAspen, trembling and WillowPierce Lake and PiercelandPine, jackGolden Ridge area and Edwards LakeAspen, tremblingSpiritwood

10.3 TREE DISEASE CONDITIONS

10.3.1. DWARF MISTLETOE, Arceuthobium americanum Nutt.:- This parasitic plant occurs in almost all jack pine stands in the District. In older stands up to 80 per cent of the trees are attacked, and in some instances mortality is quite noticeable. In young, vigorous stands only an occasional broom may be noted, and no mortality has been recorded to date.

10.3.2. HYPOXYLON CANKER, <u>Hypoxylon pruinatum</u> (Klotsche) Cke:- This canker of trembling aspen occurs commonly in the District. Although damage is usually restricted to single trees, a two acre patch was noted in the Rapid View area within which all trees were affected. In 1965, collections were taken at Meadow Lake, Green Lake, Flotten Lake, St. Walberg, Golden Ridge, Rapid View, and along the Beaver River south of Goodsoil.

10.3.3. MACROPHOMA GALL ON POPLARS, <u>Diplodia tumefaciens</u> (Shear) Zalasky:- Light infections, confined to occasional aspen trees, were noted at many points in the District. All trees within an area of about two acres near Loon Lake were heavily attacked and some mortality was occurring in smaller trees.

Organism and Disease	Host(s)	Locality	Remarks	
<u>Apiosporinia collinsii</u> (Schw.) Hoehn (Witches broom on Saskatoon)	Saskatoon	Jeanotte Lake, Pierceland and Loon Lake	Light damage to foliage.	
<u>Caliciopsis</u> <u>calicioides</u> (Ellis & Evi.) Fitzp. (A bark fungus)	Poplar, balsam	Throughout the District	Infects large, overmature trees; damage light.	
<u>Chrysomyxa</u> <u>arctostaphyli</u> Diet. (Yellow witches' broom)	Spruce, black	Throughout the District	Brooms small and occur sporadically.	
<u>Chrysomyxa ledicola</u> Lagerh. (Spruce needle rust)	Spruce, black	Pierceland, Loon Lake, Flotten Lake and Ministikwan Lake	Light infections.	
<u>Chrysomyxa pirolata</u> Wint. (Spruce cone rust)	Spruce, white	Ministikwan Lake and Loon Lake	Light infections.	

10.3.4. OTHER NOTEWORTHY DISEASES:-

-185-

10.3.4. OTHER NOTEWORTHY DISEASES (CONT'D):-

....

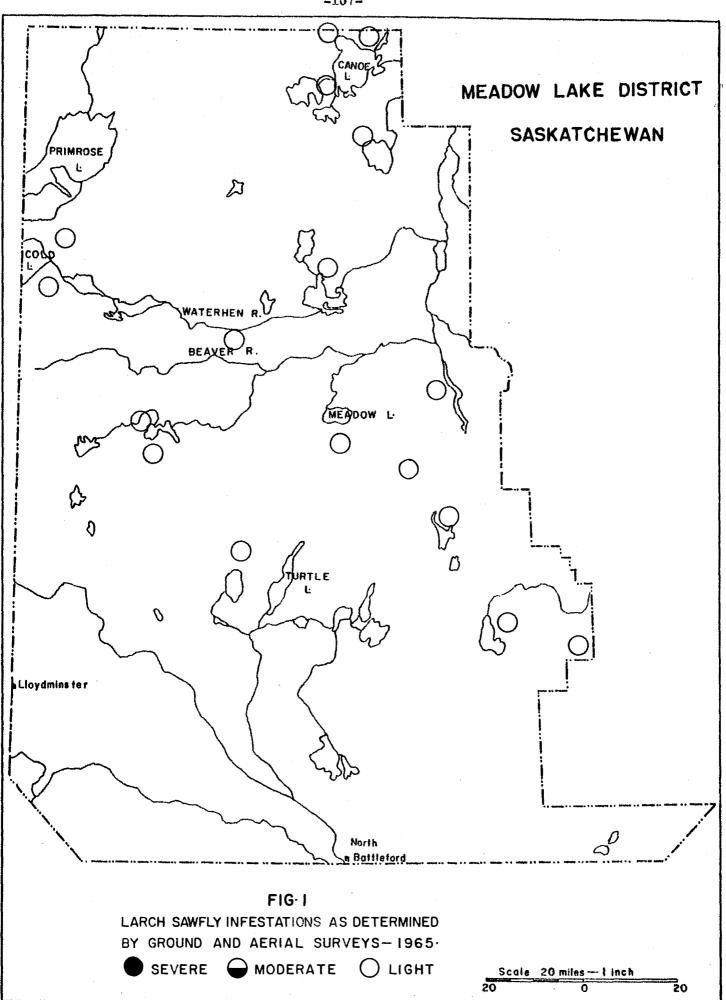
Organism and Disease	Host(s)	Locality	Remarks
		v	
<u>Ciborinia whetzelii</u> (Sear.) (An ink spot)	Aspen, trembling	Neeb and St. Walberg	Heavy infections in small patches.
<u>loccomyces hiemalia</u> Higgins (Cherry shot-hole)	Cherry, pin	Loon River and Loon Lake	Causing discolouratiand early leaf fall.
<u>Cronartium</u> <u>comandrae</u> Peck. (Comandra blister rust)	Pine, jack	Pierceland, Goodsoil, Golden Ridge and Steele's Narrows	Damage restricted to single scattered branches on occasion trees.
Cytospora chrysosperma (Pers.) Fr. (Cytospora canker)	Aspen, trembling	Golden Ridge and Meadow Lake	Light damage common.
Drepanopeziza, populorur (Desm.) Hohn. (A leaf spot)	n Aspen, trembling	Walberg, Flotte	Very common; some n small patches of noticeable damage.
Fomes <u>igniarius</u> (L. ex Fr.) Kickx (White trunk r ot)	Aspen, trembling	Loon Lake	Very light infection.
Lenzites saepiaria (Wulf) Fr. (A slash fungus)	Spruce, white	Loon Lake	On living tree that had been windthrown
<u>Linospora</u> <u>tetraspora</u> Thompson (A leaf blight)	Poplar, balsam	Pierceland	A small patch of young trees affected
<u>Melampsora bigelowii</u> Thum. (A Salix-Larix rust)	Willow	Pierceland, Cold Lake, Ministikwan Lake and Loon River	Heavy in Pierceland and Loon River area light elsewhere.
<u>Melampsora medusae</u> Thum. (Larch-Aspen rust)	A spen, trembling	Pierceland	Light infection in an aspen blu ff .

10.3.4. OTHER NOTEWORTHY DISEASES (CONT D)

.

<u>,</u> *

Onconi cu	anna an	a dan kadalan kululuk di misi ng pang ng pang ng pang katang masa ng pang masa ng pang ng pang ng pang ng pang	- Relations and an an an and a second sec
Organism and Disease	Host (s)	Locality	Remarks
<u>Nectria cinnabarina</u> (Tode ex Fr.) Fr. (A coral spot)	Maple, Manitoba	Goodsoil	Very light infection on twigs.
Peridermium harknessii J.P. Moore (Globose gall rust)	Pine, jack	Corn-Beef Creek Edwards Lake an Golden Ridge	, Very light infection d
Phragmidium speciosum (Fr.) Cke (A rust on rose)	Rose	Throughout the District	Common
Pollaccia radiosa (Lib. Bald. & Cif. (Leaf and twig blight))Aspen, trembling	Throughout the District	Most severe on regeneration.
<u>Polyporus tomentosus</u> Fr. (White pocket rot)	Spruce, white	Loon Lake area	Only four collection of sporophores were found in the Distric
<u>Puccinia caricis</u> var. <u>grossulariata</u> Arth. (A rust)	Geoseberry	Loon Lake	50 per cent of leaves on four bushes attacked.
<u>Rhytisma Salicinum</u> (Pers.) Fr. (Tar spot)	Willow	Loon Lake	Light infection.
Septoria musiva Pr. (Leaf spot)	Poplar, balsem	Throughout the District	Discolouration of leaves common; light damage.
Stigmina negundinis (Berk. & Curt.) M.B. Ellis (A dieback)	Maple, Manitoba	Goodseil	Very light infection on branches and twigs.
Uncinula salicis (D.C. ex Morat) Wint. (Powdery mildew)	\texttt{Poplar}_s bals an	Loon Lake	Light infection on leaves.



-187-

11. ANNUAL DISTRICT REPORT

WEST_CENTRAL DISTRICT OF SASKATCHEWAN

1965

by

B. B. McLeod and C. L. Rentz

CANADA DEPARTMENT OF FORESTRY FOREST INSECT AND DISEASE SURVEY WINNIPEG, MANITOBA

March, 1966

11.1 INTRODUCTION

Forest insect and disease surveys were carried out periodically during the season and totals of 191 insect and 71 disease samples were taken. Survey sub-projects carried out were: (1) population counts of the boxelder twig borer; (2) mass collections of prairie tent caterpillar larvae; (3) mass collections of fall cankerworm larvae; (4) mass collection of insects inhabiting black-knot of cherry; and (5) special surveys of elm in shelterbelts for the native elm bark beetle. In association with the latter, four hours and 55 minutes of aerial time were used to conduct a survey along the North and South Saskatchewan rivers to determine the distribution of elm stands.

The most notable change in the status of major insects was the general decline of the fall cankerworm outbreak in the western section of the District.

The spruce budworm, yellow-headed spruce sawfly and gray willow leaf beetle remained at low population levels.

Hypoxylon canker of trembling aspen and die-back diseases of Manitoba maple continue to be the most conspicuous disease problems. Aspen stands, which suffered heavy mortality in the 1961 drought, are showing some recovery with new sucker growth ringing many of the dead bluffs. Herbicide damage was notable mainly in the southeastern part of the District.

11.2 INSECT CONDITIONS

11.2.1 FALL CANKERWORM, <u>Alsophila pometaria</u> (Harr.):- Populations declined except in the southeastern section of the District. Numerous Manitoba maple shelterbelts in the Watson area suffered defoliation ranging up to 100 per cent. A mass collection of mature larvae from this area indicated parasitism of only 2 per cent. Surveys in the area bounded by highways 3, 6, 14, 5 and 2 revealed low populations and light damage, and this applied also in the Rosthern, Outlook, Milden, Battleford and Perdue areas.

11.2.2 BOXELDER TWIG BORER, <u>Proteoteras willingana</u> (Kft.):- Light infestations of this twig borer were recorded on Manitoba maple at Saskatoon, Delisle, Vanscoy, Outlook, Englefield, Birch Hills, Resource, Naicam and Domremy. Population studies were continued with the results shown in Table 1.

TABLE 1

BOXELDER TWIG BORER POPULATION COUNTS

WEST-GENTRAL DISTRICT OF SASKATCHEWAN

(Based on examination of four 36" branches from three crown levels of five trees at each sample point.)

	Ţ	<u>ree Dat</u> Av.	. <u></u> Av.				xamined by crown		g borer	
	AV.	crown	crown	Lo	wer	М	id	Upp	er	
Location	ht. (ft,)	depth (ft.)	width (ft.)	No.cf twigs	No. of borers		No. of borers	No.of twigs	No. of borers	
Outlock	•	16.6	11.8	412	14	497	10	403	16	
Saskatoon		17.4	11.6 17.0	554 1068	3 13	460 994	10 16	579	13 26	
Domremy	22.8	17.2	⊥ ! oU	1000	<u>ر</u> ۱	774	10	1131	20	

11.2.3 ASPEN LEAF BEETLE, <u>Chrysomela crotchi</u> Brown: Populations were scattered throughout eastern and central portions of the District. Patchy, moderate to severe skeletonizing of the foliage of trembling aspen reproduction was recorded in the Haultain-Dundurn areas, and in the community pastures between Donavon and the South Saskatchewan River. Light feeding damage occurred between Waldheim and Rosthern, and along Highway No. 14 between Lanigan and Viscount. Small patches of light damage occurred in the Dana, Broderick and Wynyard areas. Adults were collected in the St. Brieux, Melfort, Domremy and Elston areas, but the damage was not serious.

11.2.4 NATIVE ELM BARK BEETLE, <u>Hylurgopinus rufipes</u> (Eichh.) The occurrence of the native elm bark beetle in high numbers at Outlook, Saskatchewan prompted an intensive survey to be carried out to determine its distribution in the area. Planted and native elm throughout some 1,400 square miles were examined. Positive results were obtained from native elm along the Saskatchewan River near Outlook and from planted elm in an abandoned shelterbelt near Milden (sec.26, tp.29, rge.12, W 3rd mer.). Surveys elsewhere in the District proved negative.

11.2.5 GRAY WILLOW-LEAF BEETLE, <u>Galerucella decora</u> (Say): Adults were common throughout the District early in the season and light skeletonizing of the foliage of trembling aspen reproduction occurred in the Middle Lake area. However, expected high larval populations did not develop, and only light damage to willow occurred at Drake, Watrous, Wynyard, St. Louis, Wakaw, Muenster, Domremy and Biggar.

11.2.6 PRAIRIE TENT CATERPILLAR, <u>Malacosoma lutescens</u> (N. & D.):-Populations of this tent-maker generally declined, but moderate concentrations of tents were again present in the Pike Lake area south of Saskatoon, and at a point 12 miles south of Battleford. Light infestations were recorded at Outlook, Donavon, Vanscoy, Rosthern and Dana.

A mass collection of larvae was taken from the Pike Lake area and when reared to the adult stage showed effective parasitism of 6.5 per cent.

11.2.7 SPRUCE BUDWORM, <u>Choristoneura fumiferana</u> Clem.:- Low populations prevailed in many spruce shelterbelts throughout the District. The previously reported infestation south of Rosthern remained at a low level with less than 10 per cent of the new foliage destroyed. A mass collection of 70 larvae from this area showed a parasitism of 11 per cent. Low populations and very light feeding damage to shelterbelt plantings were recorded at Resource, on the Melfort Experimental Farm, and at Asquith.

Insect species	Host(s)	Locality	Remarks
<u>Aceria parapopuli</u> (Keifer) (Poplar bud gall mite)	Aspen, trembling	Resource and Dafoe	Light damage.
<u>Acleris</u> <u>variana</u> Fern. (Black-headed budworm)	Spruce, white	Re source, Ethelton and Melfort	Low populations in shelterbelts.
<u>Acronicta</u> <u>americana</u> (Harris) (American dagger moth)	Ash, green	Dundurn	Single collection; no defoliation.
Acronicta <u>fragilis</u> Gn. (A dagger moth)	Willow	Laura	Single collection; no defoliation.
<u>Adalia frigida</u> Gn. (A lady beetle)	Willow Caragana Spruce, white Maple, Manitoba	Watrous, Dana, Domremy, Melfort, Brancepath, Rosthern and Englefield.	Adult populations low in all areas; traces of feeding damage on willow.
<u>Agrilus criddlei</u> Frost (A wood borer)	Willow	Rosthern, North Battleford and St. Louis	Low populations.
<u>Archips</u> <u>cerasivoranus</u> (Fitch) (Ugly-nest caterpillar)	Cherry, choke	Outlook	Light infestations along the South Saskatchewan River

11.2.8 OTHER NOTEWORTHY INSECTS:-

11.2.8 OTHER NOTEWORTHY INSECTS:-

Insect species	Host(s)	Locality	Remarks
<u>Biston cognitaria</u> (Guenée) (Pepper-and-salt moth)	Maple, Manitoba Caragana Elm, white	Colonsay, Hanley, Dundurn, Melfort and Brancepath	Low populations causing very light damage.
<u>Brachyrhinus ovatus</u> (Linnaeus) (Strawberry root wee v il	Spruce, white	Drake	Single specimen; no damage.
<u>Badebecia urticana</u> Hbn. (A leaf roller)	Willow Aspen, trembling	St. Louis, Cud- worth and Wakaw	Very low population
<u>Caligrapha alni</u> (Schffr.) (A leaf beetle)	Willow	Drake	Single collection o adults; very light feeding on single willow thicket.
<u>Campaea</u> <u>perlata</u> Gn. (The fringed looper)	Willow Maple, Manitoba	Cudworth and Quill Lake	Only single larva i collections; no defoliation observe
<u>Chermes lariciatus</u> Patch (A gall aphid)	Spruce, white	Ethelton	Very light infesta- tion on white spruc plantings.
<u>Choristoneura</u> <u>conflictana</u> (Wlk.) (Large aspen tortrix)	Aspen, trembling	Gudworth	Low population leve very light defoliation.
<u>Compsolechia</u> <u>niveopulvella</u> Chamb. (A leaf roller)	Aspen, trembling	St. Louis, Daphne, Dana, Watrous and Muenster	Low populations; feeding damage ligh in all areas.
<u>Erannis tiliaria</u> (Harn. (Linden looper))Elm, white	Perdue	Low populations on shelterbelts in the Perdue-Biggar areas
Enargia decolor W1k. (A noctuid)	Aspen, trembling	St. Louis, Watrous, and Middle Lake	All collections contained single larva; no noticeabl damage.
<u>Epinotia</u> <u>solandriana</u> Linn. (A leaf roller)	Aspen, trembling	Muenster	Single collection; no damage observed.

-193-

11.2.8 OTHER NOTEWORTHY INSECTS:-

Insect species	Host(s)	Locality	Remarks
<u>Eupsilia</u> <u>tristigmata</u> Grt. (An owlet moth)	Maple, Manitoba	Quill Lake	Low populations.
<u>Gracilaria negundella</u> Chambers (Boxelder leaf roller)	Maple, Manitoba	Birch Hills and Perdue	Widely scattered low populations with very light defoliation.
<u>Halisodota maculata</u> (Harr.) (Spotted tussock moth)	C aragana Maple, Manitoba	Dundurn, Melfort, Domremy and Birch Hills	Low populations in farm shelterbelts.
<u>Hyperetis</u> <u>amicaria</u> (HS.) (A looper)	Willow	Dana	Populations very low.
<u>Itame loricaria</u> Evers. (A looper)	Willow Cherry, choke Aspen, trembling	Outlook, Richard, Drake, Lanigan, Dana, Watrous and Englefield	Widely scattered low population; defo- liation very light in all areas.
<u>Lecanium corni</u> Bouché (European fruit lecanium)	M _a pl e, Manitoba	Birch Hills and Domremy	Light infestations in shelterbelts.
Leptocoris trivittatus (Say.) (Boxelder bug)	Maple, Manitoba	Hanley	Low populations.
<u>Lepyrus palustris</u> Scop. (A weevil)	Willow	Richard	Single adult collection.
<u>Lopidea dakota</u> Knight (Caragana plant bug)	Caragana	Brancepath and Melfort	Common in shelterbelts.
<u>Melanolophia</u> <u>canadaria</u> Gn. (A loop er)	Caragana Maple, Manitoba	Hanley, Dundurn, Brancepath, Clavet, Colonsay and Melfor	
Mordwilkoja vagabunda (Walsh) (Poplar vagabond aphid		Muenster, Lipsett and Delisle	Light infestations on reproduction.
Operophtera bruceata (Hulst.) (Bruce spanworm)	Willow Cherry, choke Aspen, trembling Poplar, balsam	Throughout eastern section of District	Low populations in al areas; very light feeding damage.

11.2.8 OTHER NOTEWORTHY INSECTS:-

Insect species	Host(s)	Locality	Remarks
<u>Orthosia hibisci</u> Gn. (A fruit worm)	Willow Ash, green	Muenster and Rosthern	Very low populations.
<u>Orsodacne</u> <u>atra</u> Ahr. (À leaf beetle)	Aspen, trembling	Lanigan, Daphne, Cudworth, St. Louis and Englefield	Adults only in col- lections; no visible defoliation.
<u>Oberea schaumi</u> Lec. (The poplar twig borer)	Aspen, trembling	Domremy, Wakaw, Lanigan and Cudworth	Light infestations in reproduction.
Pandemis <u>canadana</u> Kft. (A tortricid moth)	Aspen, trembling	Watrous	Low populations.
<u>Pareophora minuta</u> (MacGillivary) (Ash sawfly)	Ash, green	Rosthern	Approximately 10 per cent defoliation in one shelterbelt.
Phenacaspis <u>pinifoliae</u> (Fitch) (Pine needle scale)	Spruce, white	Domremy, Rosthern, and Asquith	Light infestations all areas.
Phyllocolpa sp. (A sawfly)	Aspen, trembling	Elstow and Dana	Low populations; light leaf curling.
Phytophaga rigidae (0.S.) (Willow beaked-gall fly)	Willow	Rosthern, Waldheim, Richard, Drake, La c Vert, Cudworth and D _a foe	
<u>Pikonema alaskensis</u> (Roh.) (Yellow⊆ headed spruce sawfly)	Spruce, white	Domremy, Muenster, Meskanaw, Melfort, Elstow and Ethleton	
Pikonema dimmockii (Cress.) (Green-headed spruce sawfly)	Spruce, white	Ethleton	Single collection.
<u>Protoboarmia porcelani</u> <u>indicataria</u> Wlk. (Dotted line looper)	<u>a</u> Spruce, white	Lanigan	No visible damage.

· .

11.2.8 OTHER NOTEWORTHY INSECTS:--

Insect species	Host(s)	Locality	Remarks
Protitame virginalis Hlst. (A looper)	Aspen, trembling	Hanley	Very low populations.
Raphia frater Grt. (An owlet moth)	Cherry, pin	Clavet	Single collection; no defoliation.
<u>Rhabdophaga</u> <u>strobiloides</u> (Walsh) (Willow cone gall midge)	Willow	Rosthern, Waldheim, Drake, Richard, Lac Vert, Dana, Cudworth and Dafoe	Common in all areas.
<u>Saperda</u> <u>calcarata</u> Say. (The poplar borer)	Aspen, trembling	Throughout District	Common in aspen woodlots and bluffs.
Saperda <u>concolor</u> Lec. (The poplar-gall saperda)	Willow	Wolverine, Ros- thern, Waldheim, Richards, Drake, St.Gregor, Spalding Dafoe, Donavon and Broderick	Common in most areas some wind breakage a Rosthern and Wolverine.
Sphinx chersis (Hubner) (The great ash sphinx)	Ash, green Elm, white	Milden and Pike Lake	C _a using light de- foliation to shade trees in Milden area
<u>Tetralopha</u> <u>asperatella</u> (Clem.) (The webworm)	Aspen, trembling	Donav on and Hanley	Low populations.

11.3 TREE DISEASE CONDITIONS

11.3.1 HYPOXYLON GANKER OF ASPEN, <u>Hypoxylon pruinatum</u> (Klotsche) Cke:-This disease of trembling aspen occurrs throughout the District. Farm woodlots and natural stands or bluffs in the eastern section of the District were examined for this canker, and the results are listed below:

Location	No. of trees examined	No. of trees with cankers
Waldheim	150	3
St. Louis	20	ĩ
Daphne	15	3
Englefield	10	1
Muenster	30	6

Location	No. of trees examined	No. of trees with cankers
St. Brieux	12	1
Elstow	12	1

11.3.2 MACROPHOMA GALL ON POPLARS, <u>Diplodia tumefaciens</u> (Shear) Zalasky:- <u>D</u>. <u>tumefaciens</u> galls were recorded at several locations in the District. A small patch of aspen near the Town of Donavon was severely infected. Light infections were found at Daphne, St. Louis and Waldheim.

11.3.3 FROST DAMAGE: Late spring frosts (the last on June 9) caused varying degrees of damage to new growth throughout most of the District. Heavy frost damage to foliage of shrubs and reproduction trees occurred in the Burr, Biggar and Red Pheasant areas. Trees in the Silver Park area were about 35 per cent damaged and light damage to foliage was recorded in the Melfort, Delmay and Waldeim areas.

11.3.4 DIE-BACK OF MANITOBA MAPLE: - Examination of Manitoba maple in the District revealed a considerable amount of shoot and twig die-back. Samples were taken from shelterbelts in the Saskatoon, Domremy and Birch Hills areas. In addition to damage caused by field sprays, the following fungi were identified:

> <u>Sphaeropsis albescens</u> Ell. & Ev. <u>Phoma fumosa</u> Ell. & Ev. <u>Pleurostromella acerina</u> Petrack <u>Epicoccum nigrum Link</u> <u>Diplodia atrata</u> (Desm.) Sacc. <u>Tubercularia vulgaris</u> Tode ex Fr. <u>Alternaria sp.</u> <u>Cytospora sp.</u> <u>Cytospora annulata</u> Ell. & Ev. <u>Stigmina negundinis</u> (Berk. & Curt.) M. B. Ellis

11.3.5 STEM CANKERS OF CARAGANA:- Stem cankers were common in caragana shelterbelts in the Birch Hills and Melfort areas. Samples revealed the presence of three fungi causing light damage. They were: <u>Camarosporium</u> <u>caraganae</u> Karst., <u>Cucurbiteria caraganae</u> Karst., and <u>Tubercularia vulgare</u> Tode. ex Fr.

11.3.6 OTHER NOTEWORTHY DISEASES:-

Organism and Disease	Host(s)	Locality	Remarks
<u>Caliciopsis calicioides</u> (Ell. & Ev.) Fitzp. (A bark fungus)	Poplar, balsam	Battleford and Silver Park	Common on mature trees with heavy bark.

11.3.6 OTHER NOTEWORTHY DISEASES:_

			
Organism and Disease	$H_{O}st(s)$	Locality	Remarks
<u>Ceratocystis</u> <u>fimbriata</u> (Ell. & Halst.) Davidson (Target canker)	Aspen, trembling	Swanson and Dafoe	About 25 per cent trees near Dafoe infected.
<u>Coccomyces hiemalis</u> Higgins (Shot hole of Cherry)	Cherry, choke	Outlook	Light infections along the South Saskatchewan River.
<u>Cytospora ambiens</u> Sacc.	Elm	Rosthern and Milden	Light infections.
<u>Cytospora</u> chrysosperma (Pers.) Fr. (A canker)	Aspen ₉ trembling	Kinley, Humboldt, Domremy, Haultain and Dafoe	Infection heaviest i the Humboldt area.
<u>Dibotryon morbosum</u> (Schw.) Theiss. & Syd. (Black knot of cherry	Cherry, choke	Wakaw, Dana, Mel- fort and Muenster	Infections scattered severe in localized areas.
<u>Drepanopeziza</u> <u>populorum</u> (Desm.) V. Hohn (A leaf spot)	Aspen, trembling	Elstow and Dafoe	Light.
<u>Fomes ignarius</u> (L. ex Fr.) Gill. (White trunk rot)	Aspen, trembling	Haultain and Muenster	Common in most woodlots.
<u>Gymnosporangium</u> <u>biseptatum</u> Ell. Bull. and <u>Gymnosporangium</u> <u>nidus-avis</u> Thaxt. (Rusts on Saskatoon)	Saskatoon	Saskatchewan River Valley	Severe infection alo river from O _u tlook t Batouche and from Laird to Langham.
<u>Pedosphaera</u> <u>oxyacanthae</u> var. <u>tridactyla</u> (Wallr.) Salmon	Cherry, dhoke	Donavon	Light infections in area.
<u>Pollaccia</u> <u>radiosa</u> (Lib.) Bald. & Cif. (Aspen shoot blight)	Aspen, trembling	Melfort	Light infection 4 miles south of town.

11.3.6 OTHER NOTEWORTHY DISEASES:-

,

Organism and Disease	Host(s)	Locality	Remarks
Pollaccia sp. (A shoot blight)	Cottonwood	Laura	Light infection of sucker growth at base of mature trees.
<u>Septoria caraganae</u> (Jacq.) Died. (A leaf spot)	Caragana	Melfort and Birch Hills	Severe infections at both locations.
Septoria musiva Pk. (Leaf spot)	Poplar, northwest	Melfort	Light infections to sapling size plantings.
<u>Uncinula salicis</u> (DC. ex Merat) Wint. (Powdery mildew)	Willow	Dana	Light infection of shaded foliage.

-199-

Aceria parapopuli	8, 52, 93, 106, 140, 161, 179, 191
Acleris variana	8, 26, 41, 51, 74, 88, 106, 122, 140,
	159, 179, 191
Acrobasis betulella	26, 54, 77, 161, 179
Acronicta americanaum	54, 191
Acronicta dactylina	54, 123, 140, 179
Acronicta fragilis	123, 191
Acronicta grisea	123
Acronicta impressa	54
Acronicta innotata	123
Acronicta lepusculina	54
Acronicta guadrata	54
Adalia frigida	141, 191
Adoxus obscurus	93, 161
<u>Aegeria tibialis</u>	161
Agrilus anxius	161
Agrilus criddlei	141, 179, 191
Alsophila pometaria	8, 24, 41, 51, 77, 123, 189
Altica ambiens alni	93
Altica populi	26, 54, 123, 141, 161
	107
Amauronematus sp.	14
Amorbia humerosana	
Anomogyna elimata	
Anoplonyx canadensis	93, 124, 161
Anoplonyx luteipes	93, 124, 141, 161, 179
Aphidae	93, 107, 141
Aphrophora signoreti	124
Archippus albertus	141,161
Archippus packardianus	25, 161
Archips cerasivoranus	40, 53, 74, 94, 124, 141, 179, 191
Archips negundana	35, 40, 55
Arge clavicornis	94, 107, 124, 161
Arge pectoralis	41, 94, 124
Argyrotaenia tabulana	
	94
Argyrotaenia occultana	94
	0. 200
Badebecia urticana	94, 192
Bessa harveyi	21, 37, 73, 120, 137, 176
Biston cognataria	55, 192
Brachyrhinus ovatus	192
Bucculatrix canadensisella	9, 41, 55, 92, 107, 1 2 4, 162
Calligrapha alni	55, 192
Campaea perlata	94, 125, 142, 162, 192
Cecidomya balsamicola	94, 107
Cecidomyia negundinis	55
Chermes cooleyi	55, 94, 142, 162, 179
Chermes lariciatus	26, 51, 74, 89, 107, 125, 142, 162, 180,192
Choristoneura conflictana	55, 77, 94, 125, 142, 192
Choristoneura fumiferana	5, 22, 41, 49, 73, 87, 107, 120,138,158,
ANALTS AND CALCULATED AND CONCERNENT OF AND CONC	و171و (12 يو 12 يو 10 يو 10 ورا ورب ويب ويب وي ورب ورب ويب وي ورب ورب ورب وي ورب وي ورب وي ورب وي ورب وي ورب و
Chariet anours river	
Choristoneura pinus	7, 21, 37, 51, 95, 125, 137, 138, 158, 180
Choristoneura rosaceana	25, 180
Chrysomela crotchi	9, 25, 40, 52, 75, 92, 107, 121, 122, 139,
	140, 159, 176, 190

Chrysomela knabi Chrysomela scripta Chrysomelid sp. Cicadellid sp. Cimbex americana Compsolechia niveopulvella Corythucha arcuata Corythucha elegans Croesus latitarsus	95, 142, 162 56 107 95, 108 56, 125 56, 192 26 56 26, 95
Dendroctonus valens Dichelonyx backi Dimorphopteryx pinguis Dioryctria reniculella Drino bohemica Ectoedemia populella Enargia decolor Epicauta fabricii Epicnaptera americana Epinotia solandriana Eriophyes sp. Eriophyes fraxinflora Eriosma americanum Eucosma gloriola Eupithecia filmata Eupithecia luteata Eupsilia tristigmata	142 56, 142, 180 95, 108, 142, 180 56, 95, 108, 125, 162 138 95 192 57 142 57, 95, 180, 192 57, 192 96, 108 57 57, 125 20, 41 96, 108 96, 108, 142, 162, 180 193
Fenusa dohrnii Feralia jocosa Galerucella cavicollis Galerucella decora Gluphisia septentrionalis Gonioctena americana Gracillaria negundella Gracillarid sp. Griselda radicana	77, 96, 126, 180 77, 162, 180 52 40, 52, 74, 92, 122, 140, 159, 181, 190 142 9, 26, 40, 57, 75, 96, 122, 143, 159, 176 25, 193 96, 108, 159 96, 108
Halisidota maculata Harloa confusa Hemichroa crocea Herculia thymetusalis Holocremnus sp. nr. nematorum Homoglaea hircina Hylobius pinicola Hylobius pinicola Hylurgopinus rufipes Hypagyrtis piniata Hyperetis amicaria Hyphantria cunea	lui, 57, 77, 96, 181, 193 162 77, 92, 126, 181 143 3,20 57 109, 162 9, lui, 54, 97, 190 143 193 25, lui, 58, 75
Ichthyura albosigma Idiocerus spp. Itame loricaria	143 109 58, 77, 126, 193
Janus abbreviatus	143, 162

Lambdina fiscellaria fiscellaria Lecanium corni Lecanium coryli Leptocorus trivittatus Lepyrus palustris Lexis bicolor Lithocolletis salicifoliella Lithophane amanda Lithophane thaxeri Lopidea dakota Macremphytus varianus Magdalis armicollis Magdalis gentilis Malacosoma disstria Malacosoma lutescens Malacosoma pluviale Metroptera pravella Mesoleius tenthredinis Mordwilkoja vagabunda Mulsantina hudsonia Nematus limbatus Nematus populi Nematus unicolor Neodiprion abietis complex Neodiprion maurus Neodiprion nanulus nanulus Neodiprion pratti banksianae Neodiprion virginianus complex Nepytia canosaria Nycteola cinereana Nycteola frigidana Nymphalis antiopa Oberea schaumi Oligonychus ununguis Operophera bruceata Orgyia antiqua Orsodacne atra Orthosia hibisci

PaleacritavernataPalthisangulalisPandemiscanadanaPareophoraminutaParorgyiaplagiataPemphiguspopulitransversusPetrovaalbicapitanaPhenacaspispinifoliaePhratoraamericanaPhyllocnistispopuliellaPhyllophagaanxiaPhysokermespiceae

78, 126, 143 193 26 58, 193 58, 78, 143, 163, 181, 193 163 25, 58, 78, 92, 109, 126, 143, 163, 181 97, 109, 163 143 58, 126, 143, 193 27, 109 59 163 8, 22, 38, 75, 90, 120, 139, 160, 177 27, 54, 75, 122, 140, 177, 190 42, 78, 97, 109, 163 97 21, 37, 73, 120, 137, 176 59, 78, 97, 126, 144, 163, 177, 193 144 78, 93, 127, 163, 181 97 59, 163 9, 22, 37, 89, 109, 127, 144, 159 38, 78, 90 38, 90, 144 38 38, 59, 78, 90, 127, **14**4, 163 27, 127 144, 181 144 27, 59, 77, 127 59, 144, 164, 181, 194 9, 27, 51 59, 97, 193 78, 97, 109 60, 97, 109, 127, 164, 181, 194 60, 194 8, 24, 60 144 25, 60, 98, 144, 194 194 109, 144 60, 98, 110 42, 60, 79, 98, 127, 145, 164, 182 9, 22, 37, 60, 78, 128, 194 98, 110, 128, 164 27, 61, 110, 128, 182 98, 110, 145, 194 12 145

Pikonema alaskensis Pikonema dimmockii Pissodes strobi Plagodis alcoolaria Pleroneura borealis Pristiphora erichsonii Pristiphora siskiyouensis Proteoteras willingana Protitame virginalis Protoboarmia porcelaria Pseudexentera improbana oregonana Raphia frater Rhabdophaga strobiloides Rheumaptera hastata Saperda calcarata Saperda concolor Saperda moesta Saperda tridentata Sarcophaga aldrichi Sciaphila duplex Schizura concinna Semiothisa bicolorata Semiothisa sexmaculata Semiothisa signaria dispuncta Sphinx chersis Surphus sp. <u>Syneta pilosa</u> Syngrapha alias

Phytophaga rigidae

Taniva albolineana Tetralopha asperatella Toumeyella numismaticum Trichiocampus irregularis Trichiosoma triangulum Tritneptis klugij

Xylomyges dolosa

Zale duplicata largera Zeiraphera fortunana Zenobia pleonectusa manitobae

27, 61, 79, 98, 128, 145, 164, 182, 194 9, 22, 37, 61, 73, 89, 110, 120, 138, 158, 164, 176, 194 27, 42, 61, 78, 89, 110, 128, 145, 194 38, 74, 98, 145, 164, 182 110 145 7, 21, 36, 51, 62, 72, 88, 119, 136, 157, 175 98, 164 24, 42, 53, 79, 178, 189 145, 195 145, 194 145, 182 195 27, 61, 79, 98, 111, 128, 145, 164,182,195 145 28, 61, 146, 165, 182, 195 28, 61, 146, 164, 182, 195 28, 146, 165, 182 28, 62 8, 23, 76 25, 62, 99, 183 79 28, 62, 128 28, 42, 62, 99, 128, 146, 183 62, 146 195 170 99, 111, 146, 165, 183 183 62 25, 38, 42, 79, 99, 129, 146, 165, 183, 195 28, 42, 99, 129, 146 99,165 99, 111, 183 137 62

INDEX TO TREE DISEASES

99, 111

183

79, 99, 183

Alternaria sp. Apiosporina collinsii Arceuthobium americanum Arceuthobium pusillum Asteroma salicis Atropellis piniphila 150, 196 64, 129, 150, 167, 184 29, 36, 43, 81, 103, 130, 147, 148, 165,184 29, 36, 103, 130 65 63

Bifusella crepidiformis

Caliciopsis calicioides Camarosporium caraganae Cenangium furfuraceum Ceratocystis fimbriata Ceuthospora phacidoides Chrysomyxa arctostaphyli Chrysomyxa ledi Chrysomyxa ledicola Chrysomyxa pirolata Chrysomxya weirii Ciporinia bifrons Ciborinia whetzelii Coccomyces hiemalis Cronartium comandrae Cryptochaeta rufa Cryptosporiopsis cornina Cucurbitaria caraganae Cytospora ambiens Cytospora annulata Cytospora chrysosperma Cytospora horrida Cytospora suffusa Cytospora sp. Daedalea unicolor Diatrype disciformis Diatrypella faracea Diobotryon morbosum Diplodia atrata Diplodia tumefaciens Discula quercina Dothiorella pyrenophora Drepanopeziza populorum Epicoccum nigrum Erwinia amylovora Favolus alveolaris Fomes fomentarius Fomes igniarius Fomes pinicola Fomes robustus Fomes roseus Gloeocoryneum cinereum Godronia seriata Gymnosporangium biseptatum Gymnosporangium clavariaforme Gymnosporangium clavipes Gymnosporangium nidusavis Gymnosporangium sp.

6Ц 150, 167, 184, 196 196 130 150, 197 65 65, 80, 100, 112, 130, 151, 166, 18μ 10, 30, 100, 130, 151, 168 10, 35, μ3, 80, 100, 111, 129, 151, 167,18μ μμ, 151, 168, 18μ 63, 81 100 11, 65, 80, 185 64, 151, 168, 185, 197 11, 30, 43, 130, 151, 168, 185 151 151 196 197 196 2, 30, 63, 168, 185, 197 65 168 196 168 103 103 168, 197 196 44, 67, 82, 101, 131, 149, 184, 196 30 65 30, 81, 103, 131, 168, 185, 197 196 63 103 112, 169 65, 81, 112, 151, 168, 185, 197 30, 81, 169 169 112 65 66 197 66 44 66, 103, 197

66, 112