# Comet Vale Sand Project Mine Closure Plan



Prepared by MLG Oz Limited

Mining Lease Application

Environmental Group Site Name: To be Advised Environmental Group Site Code: To be Advised

Version Number: V0.1

Date of Submission: 23 March 2023 Tenement Holder: MLG Oz Limited Phone Number: (08) 9022 7746

# Revision Summary Table

Date	Revision	Document Name	File Name	Summary
23 March 2023	Reg ID: To be advised.	Comet Vale Project Mine Closure Plan	Comet Vale Mine Closure Plan.Docx	This Mine Closure Plan is being submitted as part of the Mining Proposal for the Mining Lease application
	Version 0.1			

# 2020 MCP Checklist

Q#	Mine Closure Plan (MCP) Checklist	Y/N/NA	Page	Comments	Changes from Previous Version Y/N	Page #	Summary
1	Has the Checklist been endorsed by a senior representative within the tenement holder/operating company? (See bottom of checklist.)	Y	V	Endorsed by Murray Leahy, Director, MLG Oz Limited.	N	N/A	N/A
Pub	lic Availability						
2	Are you aware that all approved MCPs will be made publicly available?	Υ	N/A	N/A	N	N/A	N/A
3	Is there any information in this MCP that should not be publicly available?	N	N/A	N/A	N	N/A	N/A
4	If "Yes" to Q3, has confidential information been submitted in a separate document/section?	N/A	N/A	N/A	N	N/A	N/A
Cov	er Page, Table of Contents						
5	Does the MCP cover page include:  Project title  Company name\ Contact details (including telephone numbers and email addresses)  Document ID and version number  Date of submission (needs to match the date of this checklist)	Y	Cover Page	N/A	N	N/A	N/A
Sco	Scope and Purpose						
6	State why the MCP is submitted (e.g. as part of a mining proposal, a reviewed MCP or to fulfil other legal requirements)	Y	N/A	MCP is being submitted as part of the Comet Vale Mining Proposal	N	N/A	N/A

Q#	Mine Closure Plan (MCP) Checklist	Y/N/NA	Page	Comments	Changes from Previous Version Y/N	Page #	Summary
Proj	ect Overview						
7	Does the project summary include:  • Land ownership details (include any land management agency responsible for the land / reserve and the purpose for which the land / reserve [including surrounding land] is being managed).  • Location of the project.  • Comprehensive site plan(s).  • Background information on the history and status of the project.	Υ	9	N/A	N	N/A	N/A
Lega	al Obligations and Commitments						
8	Does the MCP include a consolidated summary or register of closure obligations and commitments?	Υ	3	N/A	N	N/A	N/A
Stak	eholder Engagement						
9	Have all stakeholders involved in closure been identified?	Υ	15	N/A	N	N/A	N/A
10	Does the MCP include a summary or register of historic stakeholder engagement with details on who has been consulted and the outcomes?	Y	18	N/A	N	N/A	N/A
11	Does the MCP include a stakeholder consultation strategy to be implemented in the future?	Υ	16	N/A	N	N/A	N/A
Post	t-mining land use(s) and Closure or	utcomes					
12	Does the MCP include agreed post-mining land use(s), closure outcomes and conceptual landform design diagram?	Υ	36	N/A	N	N/A	N/A
13	Does the MCP identify all potential (or pre-existing) environmental legacies, which may restrict the post mining land use (including contaminated sites)?	N	N/A	There are no aspects that could inhibit the successful rehabilitation of the Project.	N	N/A	N/A
14	Has any soil or groundwater contamination that occurred, or is suspected to have occurred,	N	14	N/A	N	N/A	N/A

Q#	Mine Closure Plan (MCP) Checklist	Y/N/NA	Page	Comments	Changes from Previous Version Y/N	Page #	Summary
	during the operation of the mine, been reported to DWER as required under the Contaminated Sites Act 2003?						
Dev	elopment of Completion Criteria						
15	Does the MCP include an appropriate set of specific completion criteria and closure performance indicators?	Υ	43	N/A	N	N/A	N/A
16	Does the MCP include baseline data (including pre-mining studies and environmental data)?	Y	18	N/A	N	N/A	N/A
17	Has materials characterisation been carried out consistent with applicable standards and guidelines (e.g. GARD Guide)?	N	N/A	No waste materials are produced as part of this Project.	N	N/A	N/A
18	Does the MCP identify applicable closure learnings from benchmarking against other comparable mine sites?	Υ	47	N/A	N	N/A	N/A
19	Does the MCP identify all key issues impacting mine closure outcomes and outcomes (including potential contamination impacts)?	Y	43	N/A	N	N/A	N/A
20	Does the MCP include information relevant to mine closure for each domain or feature?	Y	Appendix 6	N/A	N	N/A	N/A
Iden	itification and Management of Closi	ure Issues					
21	Does the MCP include a gap analysis/risk assessment to determine if further information is required in relation to closure of each domain or feature?	Y	37	N/A	N	N/A	N/A
22	Does the MCP include the process, methodology, and has the rationale been provided to justify identification and management of the issues?	Y	37	N/A	N	N/A	N/A
23	Does the MCP include a summary of closure implementation strategies and activities for the proposed operations or for the whole site?	Y	46	N/A	N	N/A	N/A

Q#	Mine Closure Plan (MCP) Checklist	Y/N/NA	Page	Comments	Changes from Previous Version Y/N	Page #	Summary
24	Does the MCP include a closure work program for each domain or feature?	Υ	Appendix 6	N/A	N	N/A	N/A
25	Does the MCP contain site layout plans to clearly show each type of disturbance as defined in Schedule 1 of the MRF Regulations?	Y	Figure 2	N/A	N	N/A	N/A
26	Does the MCP contain a schedule of research and trial activities?	Υ	47	N/A	N	N/A	N/A
27	Does the MCP contain a schedule of progressive rehabilitation activities?	N	N/A	Progressive rehabilitation is continuously undertaken	N	N/A	N/A
28	Does the MCP include details of how unexpected closure and care and maintenance will be handled?	Υ	46	N/A	N	N/A	N/A
29	Does the MCP contain a schedule of decommissioning activities?	Υ	46	N/A	N	N/A	N/A
30	Does the MCP contain a schedule of closure performance monitoring and maintenance activities?	Υ	48	N/A	N	N/A	N/A
Clos	sure Monitoring and Maintenance						
31	Does the MCP contain a framework, including methodology, quality control and remedial strategy for closure performance monitoring including post-closure monitoring and maintenance?	Υ	48	N/A	N	N/A	N/A
Fina	incial Provisioning for Closure						
32	Does the MCP include costing methodology, assumptions and financial provision to resource closure implementation and monitoring?	Y	51	N/A	N	N/A	N/A
33	Does the MCP include a process for regular review of the financial provision?	Υ	51	N/A	N	N/A	N/A
Man	agement of Information and Data						
34	Does the MCP contain a description of management strategies including systems and processes for the retention of mine records?	Υ	51	N/A	N	N/A	N/A

#### Corporate Endorsement:

I hereby certify that to the best of my knowledge, the information within this mine closure plan and checklist is true and correct and addresses all the requirements of the Guidelines for Mine Closure Plans approved by the Director General of the Department of Mines, Industry Regulation and Safety.

Name: Murray Leahy

Position: Director, MLG Oz Limited

Signed:

Date: 23 March 2023

# Table of Contents

1.	Project Summary	9
1.1 1.2 1.3	SCOPE PROJECT OWNERSHIP LOCATION, ACCESS AND TENURE OPERATIONS AND INFRASTRUCTURE	9 9
1.4 2.	IDENTIFICATION OF CLOSURE OBLIGATIONS	
2.1 2.1.1 2.1.2 2.1.3	LEGISLATION  Environment Protection and Biodiversity Conservation Act 1999 (EPBC Act) (Cth)  Mining Act 1975 (WA) (Mining Act)  Environmental Protection Act 1986 (WA)	13 13
2.1.4 2.2	Contaminated Sites Act 2003	14 14
2.2.1 2.2.2	ANZMEC/MCA Strategic Framework for Mine Closure	14
2.3	Legal Obligations Register	14
3.	Stakeholder Engagement	15
3.1	Stakeholder Identification	
3.2	STAKEHOLDER COMMUNICATION STRATEGYSTAKEHOLDER ENGAGEMENT REGISTER	
3.3		
4.	BASELINE DATA	
4.1	REGIONAL SETTING	
4.2 4.3	Geology	
4.4	SOILS AND LANDFORMS	
4.4.1	2022 Soil Assessment	
4.5 4.5.1	FLORA AND VEGETATION	
4.5.1	Conservation Significant Flora	
4.5.3	Weeds	
4.6	Fauna and Habitat	
4.6.1	Vertebrate Fauna and Habitat	
4.6.2	Conservation Significant Species	
4.6.3 4.7	Short Range Endemics	
4.7	HYDROLOGY	
4.9	Hydrogeology	
4.10	Waste Characterisation	
4.11	HERITAGE AND SOCIAL SETTING	33
4.11.1	Land Use and Community	
4.11.2	Aboriginal Heritage	34
4.11.3	European Heritage	
4.12	Knowledge Gaps	36
5.	POST MINING LAND USE AND CLOSURE OBJECTIVES	
5.1	POST MINING LAND USE	
5.2	CLOSURE OBJECTIVES	
6.	CLOSURE RISK ASSESSMENT	37
6.1	RISK ASSESSMENT METHODOLOGY	37

6.2 6.3	Defining Risk Assessment Criteria	
7.	CLOSURE OUTCOMES AND COMPLETION CRITERIA	43
8.	CLOSURE IMPLEMENTATION	46
8.1 8.1.1 8.1.2 8.1.3 8.2 8.3 8.4	CLOSURE IMPLEMENTATION STRATEGY Planned Closure Unplanned Closure Care and Maintenance CLOSURE AND REHABILITATION TASKS PROGRESSIVE REHABILITATION RESEARCH, INVESTIGATION AND TRIALS	
9.	CLOSURE MONITORING AND MAINTENANCE	48
9.1 9.2 9.3 9.4 9.5 9.6	MONITORING PROCEDURES AND SCHEDULE REHABILITATION EARTHWORKS MONITORING AND SUPERVISION REHABILITATION MONITORING SITE INSPECTIONS MAINTENANCE REPORTING	
10.	FINANCIAL PROVISIONING FOR CLOSURE	51
11.	MANAGEMENT OF INFORMATION AND DATA	51
12.	REVIEWED MINE CLOSURE PLANS	52
13.	References	52
	Tables	
Table 1:	Comet Vale Infrastructure and Disturbance	11
Table 2:	Stakeholder Identification Register	15
Table 3:	Stakeholder Communication Strategy	16
Table 4:	Fauna Habitat	26
Table 5:	LiDAR Malleefowl Mound Detections	27
Table 6:	Risk Matrix	37
Table 7:	Consequence Criteria	38
Table 8:	Likelihood Criteria	38
Table 9:	Closure Risk Assessment	39
Table 10:	Closure Objectives, Interim Completion Criteria and Assessment Tools	44
Table 11:	Monitoring Components and Outcomes	48
Table 12:	Corrective Actions	50

# Figures

Figure 1:	Location Plan	10
Figure 2:	Proposed Site Layout	12
Figure 3:	Vegetation Communities	23
Figure 4:	Conservation Significant Flora	24
Figure 5:	Fauna Habitats	28
Figure 6:	Malleefowl Survey Records	29
Figure 7:	Project Hydrology	32
Figure 8:	Aboriginal Heritage Places	35
	Charts	
Chart 1:	Menzies Climate Data	19

# **Appendices**

Appendix 1: Soils Assessment

Appendix 2: Flora and Vegetation Survey (2018)

Appendix 3: Flora and Fauna Desktop Assessment

Appendix 4: Flora and vegetation Survey 2022

Appendix 5: AHIS Heritage Report
Appendix 6: Closure Task Register

#### 1. PROJECT SUMMARY

# 1.1 Scope

The Comet Vale Sand Project (Comet Vale, the Project) is a new sand and gravel mine located 96 km north of Kalgoorlie in the Goldfields-Esperance region of Western Australia. The Project is owned and operated by MLG Oz Limited (MLG). Sand and gravel products are mined at the Project and sold on demand to the domestic markets of Kalgoorlie-Boulder and surrounding districts.

This Mine Closure Plan (MCP) has been prepared to support a Mining Proposal that is being submitted to the Department of Mines, Industry Regulation and Safety (DMIRS) for the Mining Lease application (MLA). The Mining Proposal requests approval to undertake mining operations across 77.7 ha with an additional 19.27 ha for development of site access tracks. The MCP has been developed in accordance with the DMIRS Statutory Guidelines for Mine Closure, released in March 2020 (DMIRS 2020).

# 1.2 Project Ownership

The Comet Vale Sand Project is owned solely by MLG (ABN 53 102 642 366). MLG is listed on the Australian Stock Exchange as ASX:MLG.

All compliance and regulatory requirements regarding this assessment document should be forwarded by email or post to the following addresses:

Proponent: MLG Oz Limited Address: PO Box 1484

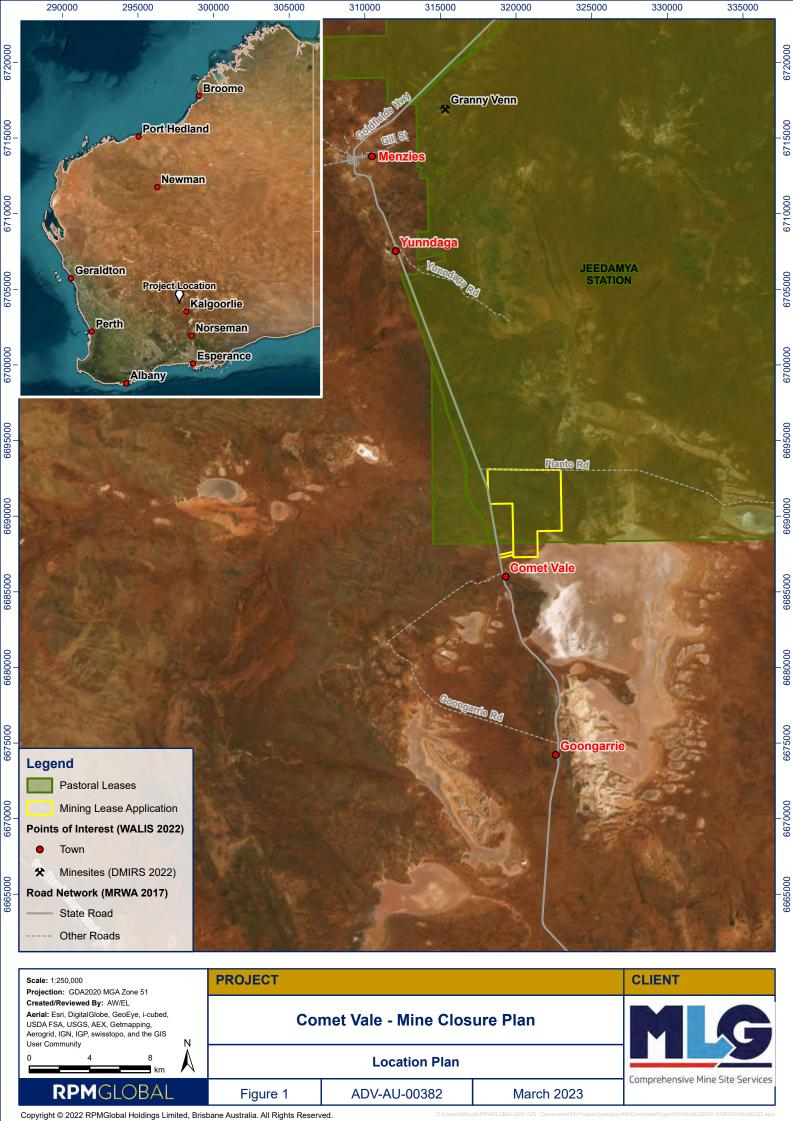
Kalgoorlie WA 6433

Contact: Mr Murray Leahy
Title: Managing Director
Company: MLG Oz Limited
Phone: (08) 9022 7746

E-mail: murray@mlgoz.com.au

# 1.3 Location, Access and Tenure

The Project is located 26 km southeast of Menzies and 96 km north of Kalgoorlie-Boulder, in the Goldfields-Esperance Region of Western Australia. It is accessed from the Goldfields Highway and unsealed site access roads. The Mining Lease Application covers an area of 1,938.6 ha. The location of the Project is shown in Figure 1.



# 1.4 Operations and Infrastructure

The Project is a sand and gravel mining operation that consists of shallow excavation of sand and gravel for use in the local construction industry. The proposed site layout in provided in Figure 2.

The proposed mining operation will be carried out using a basic strip-mining methodology, comprising:

- Pre-stripping of vegetation and soil, which will be stockpiled in low windrows perpendicular to the active mining area for later use in rehabilitation.
- Excavating sand and gravel to a typical depth of 1.5 m (maximum of 5 m) that is subsequently screened into different product sizes and loaded into road trains for transport offsite.
- Progressive rehabilitation of mined areas.

The operation will typically be carried out by:

- 1 x Komatsu 155 bulldozer (pre-strip and rehabilitation activities).
- 1 x Caterpillar 966H front end loader (road train loading of the material).
- 2 x Kenworth road trains (transport of the mined sand and gravel to the end customer).
- 1 x Kenworth water truck (dust suppression).
- 1 x Caterpillar 140H grader for road maintenance.
- 1 x Mobile screening plant.

Explosives will not be used as part of strip-mining activities, and disturbed land will be progressively rehabilitated.

No waste rock or tailings will be produced by this operation.

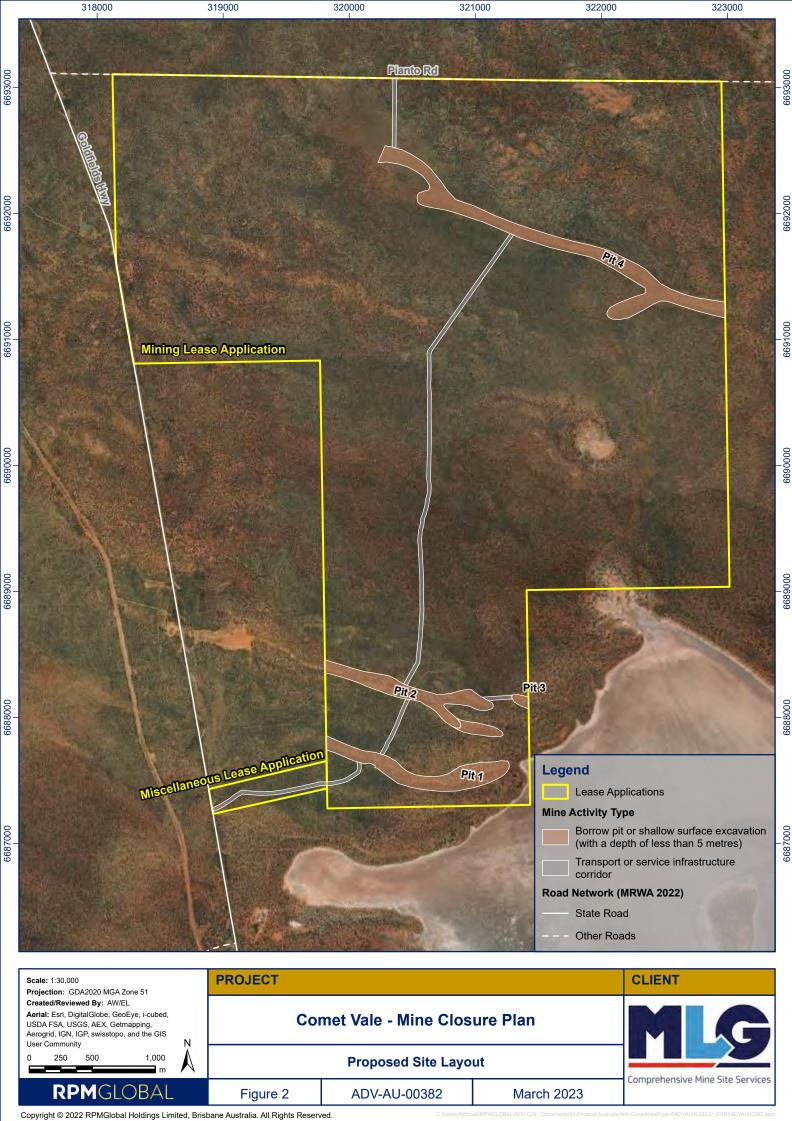
Sand and gravel will be mined from four separate areas, referred to as Pit 1, 2, 3 and 4. The sand and gravel will be picked up by a front-end loader and loaded into the mobile screening plant. The plant will be situated within already disturbed areas and will move across the active working area as required. The screened product will be stockpiled and loaded into road trains when required by a front-end loader. No further processing is proposed for this Project.

Up to 70,000 tonnes per annum of sand and gravel material will be excavated from the Project area. The life of mine (LoM) for this Project is approximately 20 years (2043).

Project disturbance areas are shown in Figure 2 and summarised in Table 1 with a total of 96.87 ha of proposed disturbance.

Table 1: Comet Vale Infrastructure and Disturbance

DMIRS Description (EARS Online)	MLG Description	Total (ha)
Shallow excavation (depth of less than 5 m – above groundwater)	Pit 1-4	77.75
Transport Corridor	Tracks	19.13
Total		96.87



## 2. IDENTIFICATION OF CLOSURE OBLIGATIONS

Legislation and other legal obligations applicable to closure and rehabilitation of the Comet Vale Project are summarised in the following subsections. These will be incorporated within a Legal Obligations Register that will be developed and maintained by MLG to include all commitments and obligations that must be adhered to at closure (refer to Section 2.3).

# 2.1 Legislation

# 2.1.1 Environment Protection and Biodiversity Conservation Act 1999 (EPBC Act) (Cth)

The Commonwealth Environment Protection and Biodiversity Conservation Act 1999 (EPBC Act) has established a nationally consistent framework for environmental assessment of new projects and variations to existing projects. Mining projects that have the potential to impact on matters of national environmental significance are assessed under this legislation.

The Project been referred under the EPBC Act and is currently under assessment. There are currently no closure obligations recognised under the EPBC Act.

#### 2.1.2 Mining Act 1975 (WA) (Mining Act)

The *Mining Act 1978* (Mining Act) regulates mining leases, licences, and terms and conditions for mines on private and crown land. Relevant aspects relating to mine closure are summarised below.

#### Mining Proposals

This MCP supports a new Mining Proposal application (2023) for the development of a sand and gravel mine. Commitments made from Mining Proposal applications are added to the Legal Obligations Register (Section 2.3).

#### Mine Closure Plan

There is no existing MCP for Comet Vale. This MCP is the first version for the project and has been prepared to support the Mining Proposal.

#### Tenement Conditions

There are no current tenement conditions.

#### 2.1.3 Environmental Protection Act 1986 (WA)

The *Environmental Protection Act 1986* (EP Act) provides for the prevention, control and abatement of pollution and environmental harm for the conservation, preservation, protection, enhancement and management of the environment. Parts of the EP Act relevant to the Project are summarised below.

#### Part IV - Environmental Impact Assessment

A Part IV assessment occurs when the Environmental Protection Authority (EPA) determines that the proposal should be assessed due to the potential for a significant impact on the environment. An explanation of 'significance' is provided in the document 'Statement of Environmental Principles, Factors and Objectives' prepared by the EPA in June 2018. Using this guidance, the impact of the proposed MLG operations should not trigger significance under Part IV of the EP Act requiring assessment by the EPA and thereby being bound by a Ministerial approval and associated conditions under Part IV.

#### Part V - Prescribed Premise, Works Approval and Licences

Part V (Section 52) of the EP Act establishes a range of statutory instruments to permit the assessment and management of environmental outcomes arising from emissions from industry by the Department of Water and Environmental Regulation (DWER). Prescribed Premise categories are defined in Schedule 1 of the *Environmental Protection Regulations 1987*. Registration of the mobile screening unit at the Project will be required, with an application to be submitted in 2023. Any closure-related obligations will be added to the Legal Obligations Register.

#### Part V - Clearing of Native Vegetation

Part V (Section 51) of the EP Act specifies that clearing of native vegetation in Western Australia requires a permit. The clearing provisions of this Act are described in the *Environmental Protection Amendment Act 2003* (Western Australia) and the *Environmental Protection (Clearing of Native Vegetation) Regulations 2004*.

A Native Vegetation Clearing Permit (NVCP) which encompasses proposed clearing within the MLA will be submitted for the proposed disturbance area in 2023. Closure and rehabilitation obligations associated with the permit will be added to the Legal Obligations Register (Section 2.3).

#### 2.1.4 Contaminated Sites Act 2003

The *Contaminated Sites Act 2003* (CS Act) requires that known or suspected contamination is reported to DWER where the substance is present at above background concentrations in the land or waters of a site that presents or potentially presents a risk of harm to human health, the environment or any environmental value.

A search of the DWER Contaminated Sites Database indicated that no confirmed contaminated sites have been listed under the CS Act within the Project area. There are no suspected contaminated sites associated with the Project. Should this change, any associated closure obligations will be updated within the Legal Obligations Register (Section 2.3).

### 2.2 Guidelines

#### 2.2.1 ANZMEC/MCA Strategic Framework for Mine Closure

The Australian and New Zealand Minerals and Energy Council (ANZMEC) and Minerals Council of Australia (MCA) developed 'The Strategic Framework for Mine Closure (Strategic Framework)' (ANZMEC/MCA, 2000) which is intended to promote a nationally consistent approach to mine closure management in all Australian jurisdictions. The Strategic Framework has established principles for mine closure that are agreed between regulating authorities and the mining industry.

#### 2.2.2 DMIRS Guidelines for Preparation of MCPs

In March 2020, DMIRS released revised, statutory guidelines for the development of MCPs. These guidelines adopted the objectives and principles of the Strategic Framework, whilst providing further description of how MCPs in Western Australia can meet these objectives and principles. This MCP has been developed in accordance with the 2020 statutory guidelines (DMIRS 2020).

# 2.3 Legal Obligations Register

All closure obligations identified under the various acts and approval documentation, as discussed above, will be collated into a single Legal Obligations Register. The Legal Obligations Register will form a comprehensive checklist

for MLG to use during the closure process and will be updated annually to reflect any changes and maintain its relevance.

# 3. STAKEHOLDER ENGAGEMENT

MLG is committed to actively engaging with stakeholders to assist with effective mine closure planning. **MLG's** stakeholder engagement process includes:

- Identification of stakeholders and interested parties (Section 3.1)
- Development of a communication strategy for engaging stakeholders throughout the life of mine (Section 3.2)
- Maintenance of a Stakeholder Engagement Register that tabulates the outcomes of stakeholder engagement (Section 3.3)

#### 3.1 Stakeholder Identification

A list of stakeholders and their primary interest in the Project are identified in the Stakeholder Identification Register presented in Table 2. The Stakeholder Identification Register will be reviewed and updated accordingly throughout the life of the Project as new stakeholders are identified.

Table 2: Stakeholder Identification Register

Stakeholder Group	Stakeholder Identification	Vested Interests
Federal Government	Department of Climate Change, Energy, the Environment and Water (DCCEEW)	Maters of national environmental significance (Leipoa ocellata).
State Government	Department of Water Environment Regulation (DWER)	<ul> <li>Licensing</li> <li>Contaminated sites</li> <li>Final land use</li> <li>Regulatory reporting of emissions</li> <li>Surface water and groundwater protection</li> </ul>
	Department of Mines, Industry Regulation and Safety (DMIRS)	<ul> <li>Mining Proposals and Mine Closure Plans and associated closure and rehabilitation</li> <li>Regulatory reporting of disturbances</li> <li>Mine safety</li> <li>Final land use and achievement of completion criteria</li> <li>Consultation strategy</li> </ul>
	Department of Planning, Lands and Heritage (DPLH)	<ul><li>Post closure land use</li><li>Transfer of liability</li></ul>
	Department of Biodiversity, Conservation and Attractions (DBCA)	Protection of biodiversity
	Department of Aboriginal Affairs (DAA)	<ul><li>Aboriginal heritage / cultural sites</li><li>Final land use</li></ul>
	Main Roads Western Australia (MRWA)	Road maintenance
	Menzies Shire	

Stakeholder Group	Stakeholder Identification	Vested Interests
Local Government and Industry organisations	Town of Menzies	<ul> <li>Use of public roads and Shire amenities</li> <li>Final land use</li> <li>Long-term safety of closed site</li> <li>Employment opportunities during operations and closure</li> <li>Use of infrastructure following cessation of mining</li> </ul>
	Goldfields-Esperance Development Commission	Transition to closure
	Goldfields-Esperance and Regional Chamber of Commerce and Industry	Employment opportunities during closure and rehabilitation
Local Community/Land	Local Community	Protection of heritage sites
Users/Industries		Mine colure planning and long-term liabilities
		Final land use and rehabilitation
Pastoralist	Jeedamya Pastoral Lease	Post closure land use
	(PLN050457)	Weed management
MLG Oz	Shareholders	Closure liability
		Sustainability
	Employees, caretakers and	Employment opportunities
	families	Training
		Transition into closure
	Corporate and senior manager	Closure and rehabilitation
		Financials and liabilities
	Consultants / contractors	Transition to closure
		Contracting opportunities

# 3.2 Stakeholder Communication Strategy

The purpose of the stakeholder closure communication strategy is to ensure that relevant stakeholders are kept informed and have the opportunity to provide input on mine closure aspects of mining operations. It also aims to minimise the impact of mine closure on both workers and the local community. The communication strategy is targeted at the different stakeholder groups listed in Table 2 to ensure closure information is distributed in a timely and coordinated manner and will be updated as the operation progresses and key stakeholder groups change. The closure communication strategy is summarised in Table 3.

Table 3: Stakeholder Communication Strategy

Stakeholder Group	Stakeholder Identification	Vested Interest	Focus
Local Government, Co	mmunity and Land	Jsers	
Menzies Shire/ Town of Menzies and local community	As required	Shire council meetings	<ul><li>End land use</li><li>Transition to post-mining business</li></ul>
Pastoralist	Annually	Annual meeting with pastoralist or as required to	Final land use and potential use of some mine

Stakeholder Group	Stakeholder Identification	Vested Interest	Focus
		provide an update on operations and mine closure	infrastructure (E.g. retention of roads)
Goldfields-Esperance Development Commission, Goldfields-Esperance and Regional Chamber of Commerce and Industry	As required	• Meetings	<ul><li>Final land use</li><li>Employment opportunities</li></ul>
Federal Federal			
DCCEEW	As Required	• Meetings	Maters of national environmental significance (Leipoa ocellata).
State			
DMIRS	Annually	<ul> <li>Review of MCP (every three years)</li> <li>Annual Environmental Report (AER)</li> <li>Site inspections</li> </ul>	<ul> <li>Decommissioning</li> <li>Safety</li> <li>Materials characterisation</li> <li>Closure designs and task register</li> <li>Rehabilitation progress</li> <li>Closure criteria</li> <li>Landform stability</li> <li>Final land use</li> <li>Consultation strategy</li> </ul>
DWER	As required	<ul><li>Site inspections</li><li>Correspondence</li></ul>	<ul> <li>Pollution control</li> <li>Contaminated sites</li> <li>Post closure surface water management.</li> </ul>
Other Departments (e.g., DPLH, EPA, DBCA, DAA, MRWA)	As required	<ul><li>Meetings</li><li>Correspondence</li></ul>	<ul><li>Biodiversity</li><li>Protection of heritage sites</li><li>Road maintenance</li></ul>
MLG Oz  MLG Management	Biannual	Management meetings	Cost of closure
Team		<ul> <li>Three yearly review of MCP</li> <li>Annual reporting</li> </ul>	<ul> <li>Future liabilities</li> <li>Closure and rehabilitation methodology</li> <li>Relationships with community and government stakeholders</li> <li>Sustainability</li> <li>Training</li> </ul>
Shareholders	Annually	Annual Report	Cost of closure

Stakeholder Group	Stakeholder Identification		Vested Interest		Focus
		•	Annual General Meeting	•	Sustainability
				•	Liabilities
Employees	One year prior to	•	Workshops	•	Transition to mine closure
	closure.	•	Group meetings	•	Training

# 3.3 Stakeholder Engagement Register

To date, stakeholder engagement has largely focused on the development and operation of the Project. Closure related consultation is therefore limited. MLG understands that early engagement on closure related aspects is an important part of achieving positive closure outcomes. MLG will undertake stakeholder engagement as detailed above and will maintain a consultation register that documents all closure related communications with stakeholders. This register will be updated regularly and will be included in future iterations of the MCP.

#### 4. BASFLINE DATA

The following subsections provide a summary of baseline environmental and closure related data. This has been used to:

- Inform rehabilitation and closure requirements (Section 5).
- Identify closure related risks and the management measures needed to treat these risks during the mine closure process (Section 6).
- Inform the development of criteria for closure monitoring and performance (Section 7).
- Inform the establishment of achievable closure outcomes and goals in a local and regional context (Section 7).
- Establish baseline conditions for closure monitoring programs (Section 9).

The baseline data used for this MCP has been derived from a number of studies, desktop assessments and field surveys.

# 4.1 Regional Setting

The Project is located within the East Murchison subregion of the Murchison Region as described by the Interim Biogeographic Regionalisation from Australia (IBRA) Version 7 (DoEE 2020). The East Murchison sub region is situated in the Yilgarn Craton covering an area of 7,847,996 ha (Cowan et al., 2001).

The Murchison sub-region is characterised by its internal drainage and elevated red desert sandplains with minimal dune development. The vegetation is dominated by Mulga woodlands with ephemerals, hummock grasslands, saltbush shrublands and *Halosarcia* shrublands (Cowan et al., 2001).

The Project is located on relatively flat land with undulating dune systems. The Project slopes from northwest to southeast with an upper contour of 415.5 m (relative level to Australian Height Datum – RL AHD) to a lower contour of RL 358 m (AHD).

#### Closure Considerations

Landforms should be profiled and rehabilitated as far as practicable to be compatible with the surrounding landscape, with consideration to slope angles and elevations.

# 4.2 Geology

The tenement area is located within the Kalgoorlie Province as defined by Tille in Soil-landscapes of Western **Australia's rangelands and arid interior** (2006). The Kalgoorlie Province is located on the central eastern portion of the Yilgarn Carton, predominantly over Archean rocks. The basement rocks consist mainly of granite, gneiss and greenstone. To the north, where the tenement area is located, even-grained porphyritic granite rocks with quartz vein and doloire dyke intrusions are common (Tille, 2006).

Interdunal areas consist of flat undulating zones containing residual iron rich pisolithic gravels. The pisolites are up to 1.5 cm in diameter, consist mainly of goethite and are used for maintenance of gravel roads. There is a surficial quartz sand sheet and dune sand cover.

#### Closure Considerations

Based on all available geological information, it is not anticipated that the geology within the Project area will have any closure implications, with all materials being geochemically benign.

#### 4.3 Climate

The nearest meteorological station to the Project is Menzies (Bureau of Meteorology site number 012052), located approximately 26 km to the north. Site 012052 readings commenced in 1986 with the latest available data from 13 April 2019 (Chart 1).

The annual average rainfall reported at the site is 254 mm (BOM n.d.). The highest rainfall typically occurs in February (32.5 mm) and the lowest rainfall occurs in September (10.4 mm). The annual average number of days of rain is 32.3 (BOM n.d.). Temperatures range from a mean maximum of 35.1°C in January to 17.0°C in July. Minimum mean temperatures at the Project site range from 19.7°C in January to 5.3°C in July. On average, there are 63.5 days per annum where the temperature is above 35°C The highest mean number of days per month is January, with 17.9 days above 35°C.

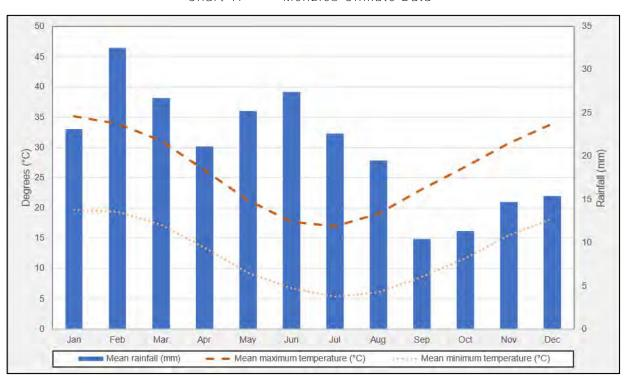


Chart 1: Menzies Climate Data

#### Closure Considerations

Climate modelling (CSIRO n.d.) generally points towards a hotter, drier climate for the region, which is currently described as hot and dry for most of the year. Where water is already limited, increased evapotranspiration and less rainfall will put additional stress on the water resources available, suggesting that both mining companies and the local community will need to adapt their practices to use less water and cope in the hotter extremes. A greater incidence and severity of extreme weather events or storms is also predicted, including high winds (10 to 15% increase by 2030) and intense rainfall (20 to 30% increase by 2030). While closure designs include consideration to these conditions, climate change is unlikely to significantly affect closure of the Project given the subtle landforms and favourable soil properties.

#### 4.4 Soils and Landforms

The Project is located within the Norsman Zone of the Kalgoorlie Province (Tille, 2006). The Norseman Zone consists of undulating plains and uplands on granitic rock of the Yilgarn Craton. Soils of the Norseman Zone include calcareous loamy earths, yellow sandy and loamy earths, red loamy earths, red deep sands and salt lake soils (Tille, 2006).

The soils of the middle and western areas of the Project are characterised by dunes and plains with some granitic outcrop and considerable surface cover of ironstone gravels with some calcrete in low lying areas. Chief soils are yellow and red earthy sands on the plains, sometimes containing ironstone gravel.

The north-eastern section of the Project area is characterised by flat to undulating valley plains and pediment with some rock outcrop. Chief soils are alkaline and neutral red earths often with a scatter of gravel. The southern section of the Project is characterised by salt lakes and their associated areas with common soils being gypseous and saline loams.

#### 4.4.1 2022 Soil Assessment

RPM Global was commissioned by MLG to conduct a Soil Assessment of MLG's three proposed sites including Comet Vale (tenement E29/742), Mt Keith (tenement E53/1480), and Jonah Bore (tenement M36/657). The full report is provided in Appendix 1. The key findings from this survey specific to Comet Vale comprise (RPM 2022):

- The materials are loose, pale red-brown aeolian sands with very low plant available water capacity.
- Although the sands have a low risk of generating significant amounts of dust, they contain substantial
  amounts of fine to medium sand-sized particles that are easily mobilised by moderate to strong wind. The
  growth of emerging seedlings may be impacted by the associated sand blasting if the area is not thoroughly
  ripped.
- The sands are moderately acidic, with pH values ranging from 5.3 to 5.6. As the soils are comprised mainly of silica particles with very low concentrations of exchangeable aluminium, the acidity levels are unlikely to be a problem for common sand dune species (notably spinifex) in the arid regions of WA.
- The sands are non-saline and non-sodic.
- Nutrient contents and soil organic matter contents are extremely low. Low phosphorus buffering capacity
  (PBI) and cation exchange capacity (CEC) values indicate soils have very little capacity to retain soluble
  nutrients applied as soluble fertilisers or mineralised organic materials. The very low nutrient status is unlikely
  to support high vegetation densities or complex communities, and application of slow-release, balanced
  fertilisers may be beneficial for initial revegetation of the site.
- Heavy metal and metalloid concentrations are exceptionally low and, with the exception of slightly elevated nickel.

Overall, the soils are described as stable, geochemically benign aeolian sands with limited nutritional value for plant growth. Given that local, native plant species are adapted to these conditions, revegetation of disturbed surfaces is expected to occur over time. This is reinforced by the positive performance of areas that have already been rehabilitated by MLG at other nearby mining operations, as demonstrated by rehabilitation performance monitoring reports (Blueprint, 2021a, 2021b) and general site observations.

#### Closure Considerations

The soils at the Project show no limiting factors that could impede the successful rehabilitation of disturbed areas. The use of local native species, which are well adapted to the local soil conditions, will be used to progressively rehabilitate the site.

Soils from clearing activities will be appropriately stored and protected during operations (e.g., from vehicle traffic, saline water, erosion) to aid in the successful rehabilitation of disturbed areas. Topsoil stockpiles are to be used as part of progressive rehabilitation work as soon as possible to take advantage of residual seedbank and organic matter.

The use of fertiliser is unlikely necessary to revegetate disturbed areas, however this will be determined based on the performance of early rehabilitation work.

# 4.5 Flora and Vegetation

Several flora and vegetation surveys have been completed for Comet Vale comprising:

- Flora and Vegetation Survey of the Comet Vale Project (Goldfields Landcare Services (GLS 2018) Appendix 2)
- Flora and Fauna Desktop Assessment (RPM 2021) (Appendix 3)
- Flora and Vegetation Survey of the Comet Vale Project (GLS 2022) Appendix 4)

The information presented here is a comprehensive overview of flora and vegetation based on the findings of each survey completed for the Project

#### 4.5.1 Vegetation Communities

Recent field flora and vegetation surveys were completed by GLS (2022), surveying approximately 774 ha of the Comet Vale Sand Project area. Based on the vegetation condition scale adapted from Kieghery 1994 and Trudgen 1998 as cited in the Technical Guidance Flora and Vegetation Surveys for Environmental Impact Assessment (EPA 2016), the condition of the vegetation within the Project area was classified as Good. Disturbance present within the survey area (36.5 ha) was mostly attributed to access tracks and historic mining activities.

A total of six vegetation communities were identified in the Project area (Figure 3) and consist of:

- Frankenia Low Shrublands (2.70 ha).
- Greenstone Hill Non-halophytic Eucalypt Woodlands (0.98 ha).
- Mulga Wanderrie Grassy Shrublands (150.18 ha).
- Sandplain Acacia Shrubland (440.32 ha).
- Sandplain Gum Stratum (100.57 ha).
- Sand Dune Shrubland (78.53 ha).

None of the vegetation associations are aligned with any federal or state listed Threatened Ecological Communities (TECs) or state-listed Priority Ecological Communities (PECs).

#### 4.5.2 Conservation Significant Flora

A desktop assessment of the Project area was undertaken on 15 June 2021 by interrogating the NatureMap database (DBCA n.d.) and EPBC Protected Matters Search Tool (DCCEEW n.d.). The desktop assessment identified 20 conservation significant flora species with the potential to occur in the area. The desktop component of the detailed flora and vegetation survey conducted by GLS in 2021 identified the closest TEC being 'Depot Springs stygofauna complex' located approximately 273 km northwest of the Project. The nearest PEC recorded is the 'Emu Land System' 23 km south of the Project area.

The field survey component recorded a total of 215 species (including sub-species and varieties) from 40 families and 106 genera in the Project area; conservation significant flora species recorded are shown on Figure 4. The following conclusions were drawn based on the survey results:

- No plant species gazetted as Threatened or Declared Rare Flora under the *Biodiversity Conservation Act* 2016 (W.A.) (BC Act) were recorded in the Project area.
- No plant species listed as Threatened under the EPBC Act were recorded.
- Nine Priority species were recorded in the Project area, with the greatest concentration occurring where their populations overlapped in the southeast corner of the Project area. While some of these species are widespread regionally and abundant within the Project area, one species, *Persoonia leucopogon* (Priority 1) was restricted within the survey area to one small population of 27 stems in Sand Plain Acacia Scrubland (but within 50 m of base of a dune) and three single stems, encountered elsewhere (GLS 2022).

#### 4.5.3 Weeds

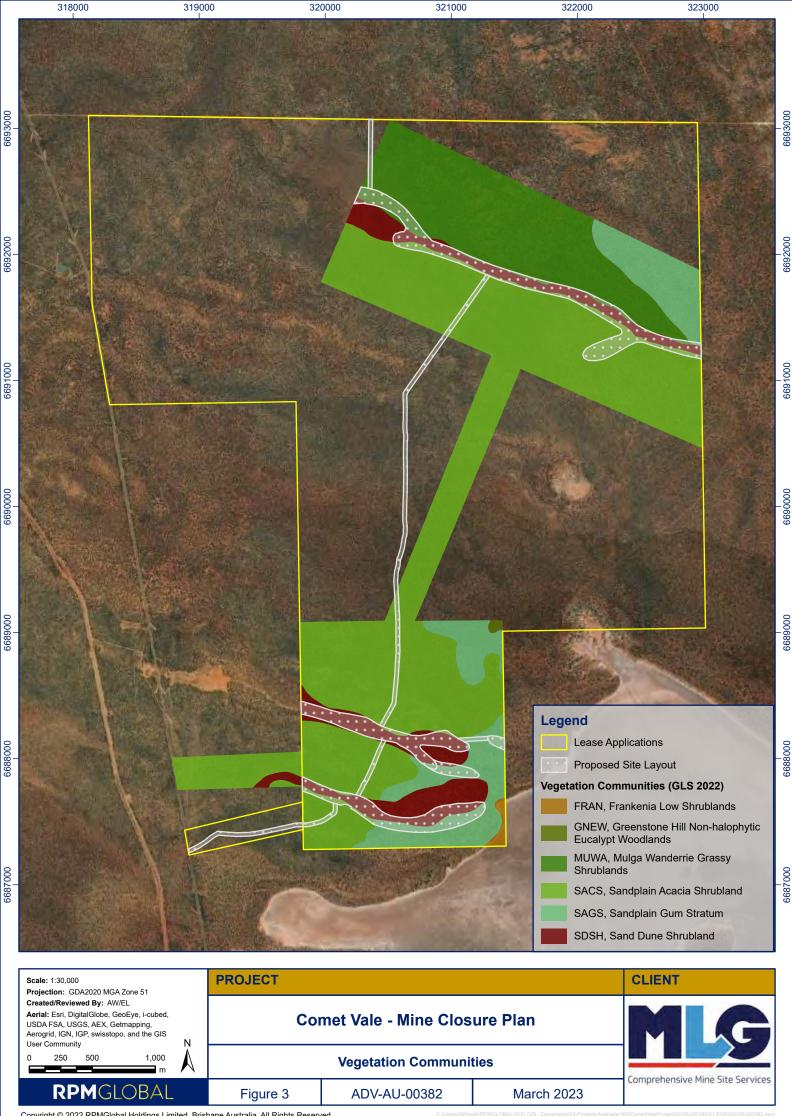
Recent field survey (GLS 2018) provided the following findings on weeds and introduced species:

- No introduced weed species or plants listed as *Weeds of National Significance* (WoNS) under the *EPBC Act* were recorded within the survey area.
- No introduced species or Declared Pests listed under the *Biosecurity and Agriculture Management Act 2007* (BAM Act) were recorded from the study area.

#### Closure Considerations

It is not anticipated that closure would have any additional impact on the surrounding flora and vegetation. Closure activities are planned to minimise the impact on surrounding environment with the intent to return the environmental biodiversity to an acceptable level which includes safe, stable and non-polluting landforms. All rehabilitated areas will use seed stored in the stockpiled topsoil with additional seeding unlikely to be required. As observed in other comparable projects operated by MLG, vegetation via natural recruitment processes is also expected to contribute to revegetation of disturbed surfaces. Monitoring of the rehabilitation will occur to assess if additional seeding of local provenance species is necessary.

The MLG weed management program will ensure that all vehicles and plant equipment are in a clean condition and free of soil and vegetative matter prior to entering the Project site. The proposed weed management and monitoring processes during and post closure will ensure that weed populations and diversity do not increase.





#### 4.6 Fauna and Habitat

#### 4.6.1 Vertebrate Fauna and Habitat

MLG commissioned Western Wildlife to undertake a Targeted Malleefowl Survey in conjunction with a Basic Vertebrate Fauna Survey in 2021. A desktop assessment followed by field survey was conducted to identify fauna habitats and likely presence of conservation significant fauna species within the proposed disturbance areas. The fauna survey was conducted in accordance with the following guidance:

- Technical guidance: terrestrial vertebrate fauna surveys for environmental impact assessment (Environmental Protection Authority (EPA), 2020).
- Survey Guidelines for Australia's Threatened Birds (Department of the Environment, Heritage, Water, and the Arts (DEWHA 2010).

The fauna habitat types identified are relatively common in the IBRA region with restricted habitat types such as granite outcrops and wetlands largely absent from the Project area. The habitats include (Western Wildlife, 2022):

- Mulga Woodland.
- Acacia Shrubland.
- Sand Dune.
- Eucalypt-spinifex Sandplain.
- Salt Lake.

The Project area is likely to support a relatively intact faunal assemblage as it is situated in a larger tract of relatively undisturbed native vegetation. A total of four amphibians, 78 reptiles, 150 birds and 39 mammals have the potential to occur in the survey area.

#### 4.6.2 Conservation Significant Species

The fauna study identified four species listed under the EPBC Act as having the potential to occur in the Project area:

- Arid Bronze Azure Butterfly (*Ogyris subterrestris petrina*) Critically Endangered Not recorded.
- Night Parrot (*Pezoporus occidentalis*) Endangered Not recorded.
- Malleefowl (*Leipoa ocellata*) Vulnerable Recorded.
- Chuditch (Dasyurus geoffroii) Vulnerable Not recorded.

The five fauna habitats identified in the study area have been assessed for their likelihood to support Malleefowl as summarised in Table 4 and graphically presented on Figure 5.

Table 4: Fauna Habitat

Fauna Habitat	Key Habitat Elements	Likely Malleefowl Presence	Total Area (ha)
Mulga Woodland	<ul> <li>Tall, dense shrubland provides habitat for nesting birds.</li> <li>Larger mulga trees provide crevices and small hollows.</li> <li>Leaf litter and gravelly sands provide breeding habitat for Malleefowl.</li> </ul>	<ul> <li>Known to occur.</li> <li>Malleefowl mounds identified during field survey.</li> <li>Evidence such as tracks observed during field survey.</li> <li>Highly likely mounds identified during LiDAR surveys.</li> </ul>	150.5
Acacia Shrubland	<ul> <li>Tall, dense shrubland provides habitat for nesting birds.</li> <li>Leaf litter and gravelly sands provide breeding habitat for Malleefowl.</li> <li>Scattered mallee eucalypts provide crevices and small hollows.</li> </ul>	<ul> <li>Known to occur.</li> <li>Malleefowl mounds identified</li> <li>Evidence such as tracks observed during field survey</li> <li>Highly likely mounds identified during LiDAR surveys.</li> </ul>	423.3
Sand Dune	<ul> <li>Loose sands provide habitat for fossorial reptiles.</li> <li>Scattered mallee eucalypts provide crevices and small hollows.</li> </ul>	<ul> <li>Known to traverse through Sand Dune habitat type.</li> <li>No mounds identified during field survey or LiDAR survey.</li> </ul>	81.7
Eucalypt- spinifex Sandplain	<ul> <li>Scattered mallee eucalypts provide crevices and small hollows.</li> <li>Consolidated sands provide habitat for burrowing fauna.</li> <li>Spinifex provides habitat for some reptiles.</li> </ul>	<ul> <li>Known to traverse through Eucalypt-spinifex Sandplain habitat type.</li> <li>No mounds identified during field survey or LiDAR survey.</li> </ul>	115.5
Salt Lake	May support waterbirds when inundated.	No evidence of Malleefowl as unsuitable for breeding or foraging.	2.3
		Total	773.3

The desktop assessment included a review of the Western Australian Department of Biodiversity, Conservation and Attractions (DBCA) known locations of Malleefowl records within 70 km of the Project. The database identified numerous records of Malleefowl that was supported with the identification of five Malleefowl mounds in the survey area including one recently active, one inactive and three historic mounds. An additional recently active mound was identified opportunistically by Western Wildlife outside of the study area (Western Wildlife, 2022).

A Light Detecting and Ranging (LiDAR) survey was undertaken by Andidti in 2022 to understand the potential extent of Malleefowl within the initial survey area and the surrounding area of 49 km<sup>2</sup>. The LiDAR results were analysed to identify potential mounds and rated on the degree of certainty. The ratings used are:

- Rating 1: Very closely matches a typical Malleefowl mound shape and is highly likely to be a Malleefowl mound.
- Rating 2: Is similar to a Malleefowl mound shape and could be a Malleefowl mound.
- Rating 3: Is a mound shape that is approximately within the parameters of size for a Malleefowl mound. This could be an old Malleefowl mound, a mound of earth around living or dead tree/vegetation, natural hummocks around waterways, etc.

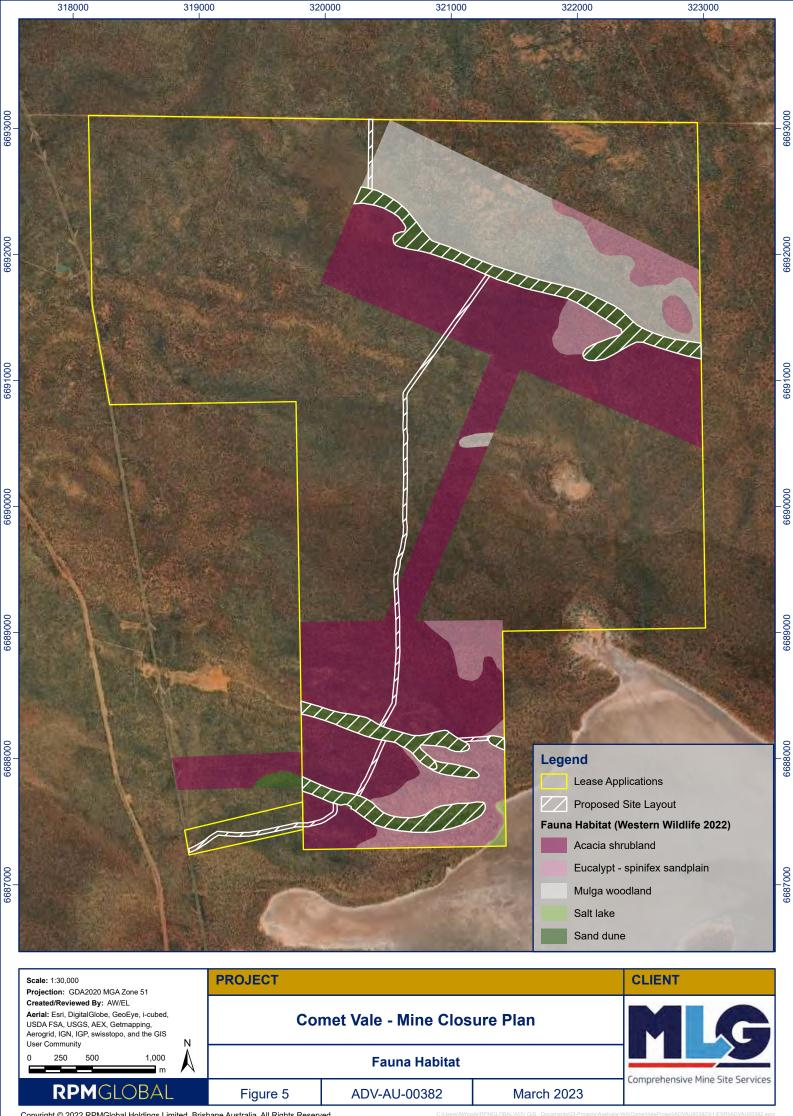
The results of the LiDAR survey are outlined in Table 5. These combined with the records from the field survey conducted by Western Wildlife are displayed in Figure 6.

Table 5: LiDAR Malleefowl Mound Detections

Rating	Survey Area	Regional Area	Total
Rating 1	4	7*	11
Rating 2	1	6	7
Rating 3	3	8	11
Total	8	21	29

<sup>\*</sup> Initial report of Survey area classified this mound as a Rating 2. It was subsequently upgraded in the regional survey analysis.

Source: (Anditi, 2022a, 2022b).





#### 4.6.3 Short Range Endemics

Invertebrate Solutions Pty Ltd (2022) was contracted to complete a Short Range Endemic (SRE) desktop assessment of MLGs four proposed deposits sites including Comet Vale (tenement E297/42), Mt Keith (tenement E53/1480), 16 Mile Well (tenement E36/1003) and Jonah Bore (tenement M36/657). This survey was undertaken in regard to the 'Technical Guidance – Sampling of short-range endemic invertebrate fauna' (EPA 2016).

The Project area has potential SRE habitats, associated with the drainage lines, sand dunes and the denser vegetated areas in the northeastern and south western sections of the Project area. The desktop assessment identified:

- No Confirmed SRE Species.
- One likely SRE Species with a high likelihood of occurrence.
- Anamid trapdoor spider (Kwonkan goongarriensis).
- One possible SRE Species with a moderate likelihood of occurrence.
- Anamid trapdoor spider (Aname 'MYG347 -DNA').
- Three possible SRE Species with a low likelihood of occurrence.
- Pseudoscoprions (Sundochemes 'PSE020', Synsphyronus 'PSE023' and Beierolpium 'sp. 8/2').
- One potentially occurring conservation significant invertebrate with a moderate likelihood of occurrence.
- Mygalomorph spider Idiosoma clypeatum DBCA Priority 3.

Any potential SRE taxa would not be restricted to the small amount of habitat present within the Project area as these habitats extend beyond the Project area and are continuous in the regional landscape. All identified species are considered Possible SREs due to data deficiencies and absence of taxonomic frameworks that prohibit a conclusive assignment of SRE status. The remaining species identified from desktop resources were found to be widespread.

#### Closure Considerations

Re-establishment of local plant communities as part of progressive rehabilitation activities will assist in the return of fauna over time. For the species of conservation significance and others that may be present, none are restricted to habitats within the Project area, and many are wide-ranging. The status of all species of conservation significance, therefore, should not be adversely affected by the proposed closure works.

#### 4.7 Subterranean Fauna

Subterranean fauna does not require investigation due to the mining operations not intersecting groundwater and the low impact activities undertaken on the tenement.

# 4.8 Hydrology

Regionally, the Project lies within the Raeside-Ponton catchment within the Salt Lake Basin of the Western Plateau Division, as delineated in the Department of Water and Environmental Regulations (DWER) Hydrographic Catchments Database (DWER, 2023).

Locally, the tenement is situated across five small catchments, with the Project footprint located almost entirely within two of these:

- A central, internally draining catchment with all associated drainage terminating within a small, unnamed mud pan located to the southeast of the tenement. This catchment covers approximately 13 km² and contains the northern mining area and the majority of the Project haul roads.
- A southern catchment that drains into the north-west extremity of Lake Goongarrie. This catchment covers approximately 29 km², of which 13 km² is situated within the tenement. The southern mining area and associated haul roads are located within this catchment.

Local topography is generally subdued, comprising a series of low sand dunes, a broader topographic high area towards the northwest corner of the tenement and a topographic low area where the tenement adjoins Lake Goongarrie. Elevations in the topographic high area are in the order of 415 m RL (AHD) while Lake Goongarrie is situated at approximately 353 m RL (AHD). Gradients across the tenement are low, averaging between 1 and 2% and generally not exceeding 10%. The steepest gradients are associated with the sand dune areas, which have gradients varying between 2% and 10%.

There are no defined drainage lines within the tenement, with stormwater flow expected to occur as sheetwash in a south-easterly direction. Under normal rainfall events, stormwater flows are expected to be limited across the Project area due to the highly permeable aeolian sands. More extreme storm events may produce sheetwash that will broadly follow drainage paths.

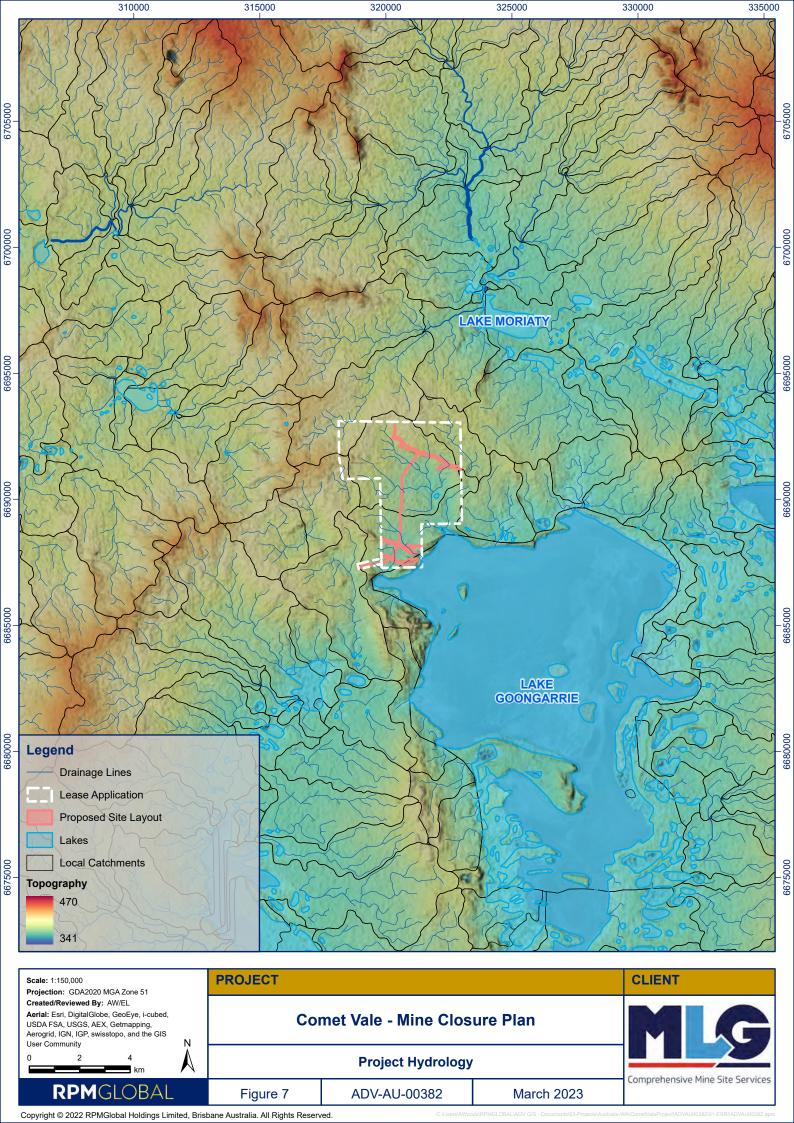
The nearest surface water features to the Project comprise the forementioned Lake Goongarrie and associated mud pan to the immediate north. Lake Goongarrie is an ephemeral salt-lake which covers an area of 113 km<sup>2</sup> and forms part of the Rebecca Paleochannel (oriented north to south) covering an area of approximately 8,715 km<sup>2</sup>. This drainage has a dominant flow towards the east to the Eucla Basin through Lake Yindarlgooda and Lake Marmion.

Flooding associated with these two surface water features is not expected to impact the Project area, with a minimum 10 m elevation differential between the closest mine infrastructure and water body (Lake Goongarrie and/or mud flat).

Project hydrology is shown in Figure 7.

#### Closure Considerations

Rehabilitation activities should reinstate natural drainage conditions as far as practicable. The rehabilitated pits will form gentle depressions in the landscape. Stormwater inflow into the pits should be minimised as far as practicable to minimise ponding in the base of the pits. This can be achieved by standard stormwater management measures such as construction of earth bunds on the upstream pit crest. The established rehabilitation regime also includes the covering of the pit base with 300 mm of topsoil/growth medium. This can accommodate most storm events without any significant ponding.



# 4.9 Hydrogeology

A review of several key studies undertaken on the Goldfields' hydrogeology, including those undertaken by Commander et.al. (1992), K.H. Morgan and Associates (2000), and Parsons Brinckerhoff (2004), has been used to develop a conceptual hydrogeological model of the regional hydrogeology:

- The Project is located within the Goldfields Groundwater Area (Rebecca Sub Area) and partially within the Lake Goongarrie catchment, where the bulk of the water resources are saline with a total dissolved solids content (TDS) of over 14,000 mg/L and dominated by Na and CI ions.
- Rainfall infiltration is the main source of aquifer recharge throughout the region with increasing salinities as Lake Goongarrie is approached.
- Drainage is uncoordinated and directed towards the paleodrainages of Lake Goongarrie, Lake Ballard, and Lake Marmion.
- Discharge from the groundwater systems takes place by evaporation from salt lakes.
- Groundwater occurrence can be grouped as follows:
  - Tertiary sediments. The Lake Rebecca system, which includes Lake Goongarrie, is the surface expression of an extensive ancient river system. Locally these palaeochannel sediments reach a thickness of up to 60 m, generally being low permeability silts and clays but with basal layers of moderate permeability sands.
  - Regolith horizon. The Tertiary sediments are incised into a weathering profile, with a thickness of up to about 60 m. Permeability can range from low to very high and is typically greatest in saprock and oxidised bedrock near the base of the oxidised profile. It is commonly higher in ultramafic and siliceous sedimentary rocks. Water quality in these unconfined aquifers can be fresh to brackish and this resource has been used for pastoral supplies.
  - Bedrock. Below the base of oxidation, permeability is generally very low and decreases further with depth. Development in the footwall basalt produces very little water. Fresh rock mining in the region generally produces only small flows from fractured rock aquifers located in the ore environment. These waters are typically hypersaline.

Given the superficial depth of the target aeolian sands, groundwater will not be encountered as part of the Project's operations.

#### Closure Considerations

Groundwater depths are expected to be well below the base of the pits. No impacts on groundwater resources are anticipated as part of ongoing mining and closure implementation.

#### 4.10 Waste Characterisation

No mine waste is produced by the Project.

# 4.11 Heritage and Social Setting

#### 4.11.1 Land Use and Community

The Project is located 22.1 km south of Menzies within the Menzies Shire. Menzies is a small town with a population of 108, of which approximately 44 % are of indigenous decent (Australian Bureau of Statistics) (ABS n.d.). Kalgoorlie-Boulder is approximately 100 km south of the Project site which has a population of approximately 29,306 people (ABS n.d.) Mining, prospecting, pastoralism and tourism are the principal economic activities in the area.

#### 4.11.2 Aboriginal Heritage

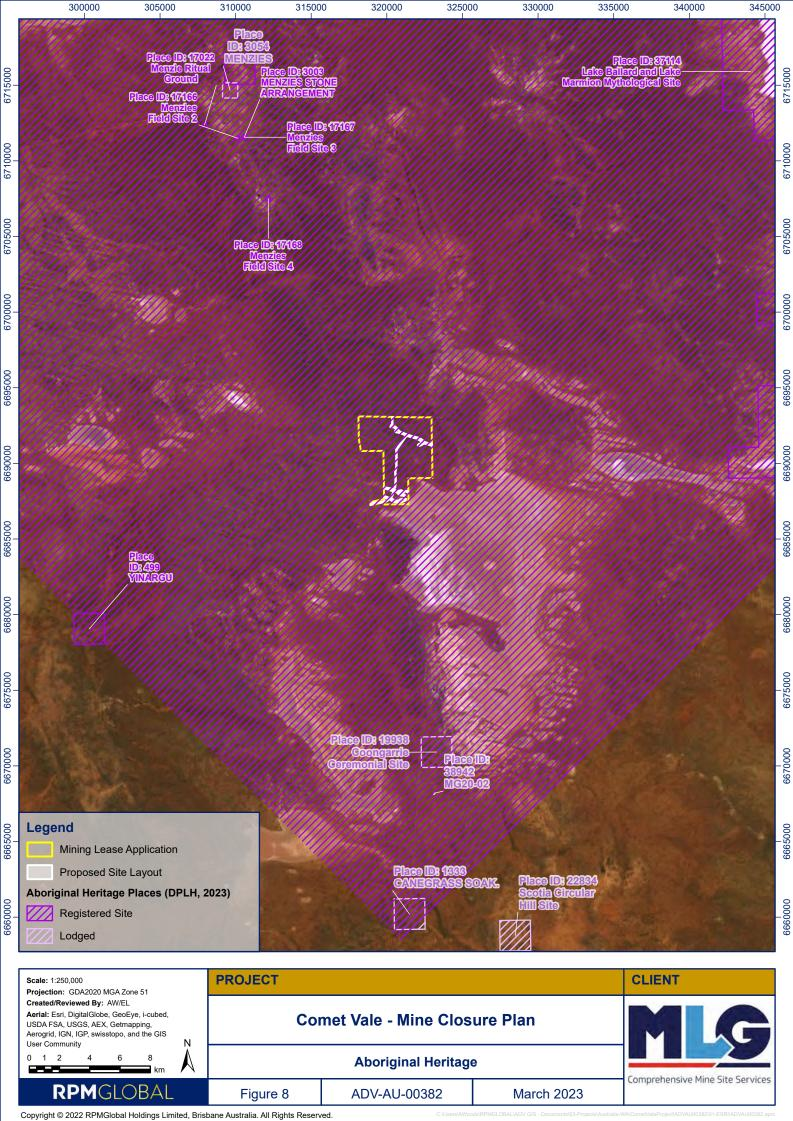
A search of the Department of Planning, Lands and Heritage (DPLH) Aboriginal Heritage Inquiry System (AHIS) was undertaken on 17 March 2023. This search confirmed that no registered or lodged Aboriginal heritage sites are listed within tenement E29/742 (DPLH n.d.). The nearest Aboriginal heritage sites are Menzies Field Site (Place ID: 17168; 15.4 km northwest of the Project) and Coongarrie Ceremonial Site (Place ID: 19938; 15.5 km south of the Project). The ML area and site layout is designed to avoid all Aboriginal heritage sites, with a minimum buffer of 10 m from the proposed disturbance and the ML area boundary. The full report is provided in Appendix 5 and results are represented in Figure 8.

#### 4.11.3 European Heritage

A search of the Heritage Council State Heritage Office Inherit database was undertaken on 17 March 2023 (Heritage Council State Heritage Office, n.d.). No places of European heritage value were recorded withing the Project area.

#### Closure Considerations

Social/heritage related impacts associated with closure activities are not anticipated. MLG will liaise with DPLH and Indigenous Groups to discuss relevant aspects of closure as required. MLG will notify relevant authorities should any artefacts or skeletal remains be uncovered during closure activities.



### 4.12 Knowledge Gaps

There are no knowledge gaps that could impede the successful closure and rehabilitation of the Project. MLG has operated and rehabilitated a number of comparable projects in the broader Goldfields region of Western Australia which has allowed the rehabilitation process to be refined.

# 5. POST MINING LAND USE AND CLOSURE OBJECTIVES

### 5.1 Post Mining Land Use

The Project area currently comprises native ecosystems with the key land uses of the broader region comprising mining and pastoralism. The proposed post mining land use objective is the re-establishment of native ecosystems that are compatible with light grazing activities.

As part of stakeholder engagement, MLG Oz will ensure that the post-mining land use is further defined and agreed with key stakeholders.

## 5.2 Closure Objectives

The objectives of this MCP aim to facilitate well-planned and effective mine rehabilitation and closure for the Project by providing a process to (adapted from ANZMEC / MCA (2000)):

- Enable all stakeholders to have their interests considered during the mine closure process.
- Allow closure to occur in an orderly, cost-effective and timely manner.
- Enable the cost of closure to be adequately represented in MLG Oz accounts.
- Provide clear accountability and adequate resources for closure.
- Establish a set of indicators which will demonstrate the success of the closure process.
- Enable MLG Oz to meet agreed closure criteria to the satisfaction of the relevant authority.

The broad objectives for closure of the Project are (in line with the ANZMEC/MCA (2000) framework for mine closure and DMIRS closure guidelines (2020) to leave the site, to the extent required by the agreed post-mining land uses:

- Safe for future land uses with access to hazardous areas restricted.
- Stable, with post-mining landforms resistant to failure and erosion, and downstream deposition minimised or contained.
- Non-polluting, with adverse drainage from post-mining landforms prevented or contained and contaminated sites managed in accordance with current DWER guidelines.
- Rehabilitated such that soil profiles, drainage and other characteristics are reinstated as far as practicable, allowing a self-sustaining native vegetation cover to develop over time.

#### CLOSURE RISK ASSESSMENT

## 6.1 Risk Assessment Methodology

To identify closure issues associated with the Project, a risk assessment was undertaken in accordance with Australian Standards (AS / NZS 31000:2009). The risk assessment was undertaken as follows:

- All conceivable closure risk pathways were identified.
- Identified risks were evaluated to derive an inherent risk rating, prior to the application of management measures.
- Appropriate management measures were identified for each risk using the hierarchy of control:
  - Elimination: Physical removal of the risk.
  - Substitution: Replacing the risk with something that does not produce a risk or produces a lesser risk.
  - Engineering: Control risks via engineered means.
  - Administrative: Use of procedures and management plans to minimise associated risks.
- The resulting risk pathways were then re-evaluated to derive a residual risk rating and to ensure that all residual risks are as low as reasonably practicable. Key environmental risks and treatments associated with the Project were identified through:
  - Technical assessment of key closure and environmental features.
  - Internal workshops and review.
  - Experience with other comparable mine sites.

## 6.2 Defining Risk Assessment Criteria

Risk categories were determined using a five-by-five risk matrix (Table 6), with pre-defined closure criteria for "Likelihood" and "Consequence" categories (Table 7 and Table 8, respectively). Consequence definitions focus on environmental and safety impacts associated with closure while the likelihood definitions have been developed to cover a broad time scale. Identification of key issues specific to each closure domain is provided in the Closure Task Register (Appendix 6) along with domain-specific management measures.

Table 6: Risk Matrix

Likelihood	Consequence						
Likelinood	Insignificant	Minor	Moderate	Major	Severe		
Almost Certain	Medium	High	High	Extreme	Extreme		
Likely	Medium	Medium	High	High	Extreme		
Possible	Low	Medium	Medium	High	High		
Unlikely	Low	Low	Medium	Medium	High		
Rare	Low	Low	Low	Medium	Medium		

Table 7: Consequence Criteria

Consequence				
Insignificant	Minor	Moderate	Major	Severe
Environment	Environment	Environment	Environment	Environment
No detectable	Detectable but minor	Change exceeds	Change exceeds natural	Severe impact on
impact to	impact to fauna/flora,	natural variation with	variation with major	fauna/flora, habitat,
fauna/flora, habitat,	habitat, and soil and	moderate impact on	impact on fauna/flora,	and soil & land
soil, and land	land ecosystems	fauna/flora, habitat,	habitat, and soil and	ecosystems and/or
ecosystems and/or	and/or water uses.	and soil and land	land ecosystems and/or	water uses. Serious,
beneficial water	Requires some	ecosystems and/or	water uses. Requires a	irreversible long-term
uses. Requires very	management.	water uses. Requires a	significant level of	impact on valued
minor or no		moderate level of	management.	ecosystem and its
management.		management.		function. Requires
				major levels of ongoing
				management.
Stability	Stability	Stability	Stability	Stability
Site is safe, stable a	Site is safe, all major	Site is safe, and any	Site cannot be	Site is unsafe, unstable
non-polluting. Post	landforms are stable,	stability or pollution	considered safe, stable	and/or causing
mining land use is	and any stability or	issues require minor,	or non-polluting without	pollution or
not adversely	pollution issue are	ongoing maintenance	long-term management	contamination that will
affected.	contained and require	by end land-user. Post	or intervention.	cause an ongoing
	no residual	mining land use cannot	Post mining land use	residual affect. Post
	management. Post	proceed without some	cannot proceed without	mining land use cannot
	mining land use is not	management.	ongoing management.	be achieved.
	adversely affected.			
Public Health and	Public Health and	Public Health and	Public Health and	Public Health and
Safety and	Safety and Community	Safety and Community	Safety and Community	Safety and Community
Community	Typically, a medical	Reversible injury or	Fatality and/or severe	Multiple fatalities or
Minor Injury –	treatment injury.	moderate irreversible	irreversible disability or	permanent health
typically first aid and	Unresolved low level	damage or impairment	impairment to one or	impacts to multiple
no medical	community	to one or more	more persons.	persons. Permanent or
treatment. Isolated	dissatisfaction. Short-	persons. Community	Significant social harm.	irreversible social
community	term damage to	dissatisfaction and/or	Regional/state media	harm. National media
complaint resolved	relationship with	social harm with	interest. Significant	interest. Irreversible
via existing site	one or more	business implications.	damage to stakeholder	damage to stakeholder
procedures. No	stakeholders.	Reversible damage to	relationships and	relationships and
damage to		relationship with	reputation.	reputation.
reputation or		stakeholders and		
relationships with		reputation.		
stakeholders.				

Table 8: Likelihood Criteria

Likelihood					
Almost Certain	Likely	Possible	Unlikely	Rare	
The event is expected	The event should occur	The event could occur	The event could	The event is extremely	
to occur in most	and there is a higher	but there is a higher	occur, but it is very	unlikely, only a slight	
circumstances.	percentage chance that	percentage chance that	improbable.	chance of occurring.	
Frequency of one or	it will occur.	it will not occur.	Frequency of once	Frequency of once in	
more per year.	Frequency of once per	Frequency of once in	in 250 years.	500 years.	
	decade.	100 years.			

## 6.3 Risk Assessment

The Comet Vale closure risk assessment is presented as

Table 9.

Table 9: Closure Risk Assessment

Phase	Event or	Risk Pathway	Import	Inhere	Inherent Risk Assessment		Treatment and Key	Resid	ual Risk Assessme	ent
PHASE	Activity	RISK Palliway	Impact	Likelihood	Consequence	Risk	Knowledge	Likelihood	Consequence	Risk
Post Closure	Human or stock fall into shallow excavation.	Steep gradients and/or drop-offs not removed at closure.	Potential injury or loss of stock.	Possible	Moderate	MEDIUM	Pit wall angles reduced to between 12° and 15°.  Limit access to	Rare	Minor	LOW
							<ul> <li>Limit access to pit areas by rehabilitating access roads and tracks.</li> </ul>			
Post Closure	Failure of pit walls.	<ul> <li>Poorly constructed pit walls.</li> <li>Pit walls not reduced to design angles.</li> <li>Poor drainage design.</li> </ul>	Potential injury or loss of stock. Reduced vegetation establishment. Failure to meet post mining land uses requirements.	Possible	Moderate	MEDIUM	<ul> <li>Pit wall angles reduced to between 12° and 15°.</li> <li>Appropriate drainage design and construction.</li> <li>Landform compliance audit following closure.</li> </ul>	Unlikely	Minor	LOW

Phase	Event or	Diek Dathway	Impact	Inhere	ent Risk Assessm	ent	Treatment and Key	Residual Risk Assessment		
PHase	Activity	Risk Pathway	Impact	Likelihood	Consequence	Risk	Knowledge	Likelihood	Consequence	Risk
Closure	Rehabilitated areas have minimal vegetative growth.	<ul> <li>Insufficient rainfall or heavy rainfall erodes seed and topsoil.</li> <li>Poor application of growth medium.</li> <li>Poor surface water management.</li> </ul>	<ul> <li>Ponding in the pit base inhibits vegetation growth</li> <li>Visual impact (aesthetics).</li> <li>Erosion and sedimentation.</li> </ul>	Possible	Minor	MEDIUM	<ul> <li>Appropriate landform design and drainage management.</li> <li>Sufficient, viable growth medium respread over landforms.</li> <li>Supervision and quality control over rehabilitation earthworks.</li> <li>Rehabilitation performance. monitoring</li> </ul>	Unlikely	Minor	LOW
Operations / Post Closure	Spread of weeds or introduction of new weed species limits establishment of native species.	<ul> <li>Lack of weed         hygiene on         incoming equipment         / machinery.</li> <li>Lack of weed         management         practices on site.</li> </ul>	<ul> <li>Reduction in germination and growth of native species.</li> <li>Increased erosion and sedimentation.</li> <li>Reduction in fauna habitat.</li> </ul>	Possible	Minor	MEDIUM	Adherence to vehicle equipment and plant hygiene guidelines to minimise potential for weed spread.      Implement weed management and monitoring programs.	Unlikely	Minor	LOW

Dhaaa	Event or	Diek Dathway	lmnoot	Inher	ent Risk Assessm	ent	Treatment and Key	Resid	ual Risk Assessm	ent
Phase	Activity	Risk Pathway	Impact	Likelihood	Consequence	Risk	Knowledge	Likelihood	Consequence	Risk
Operations / Post Closure	Interruption of surface water drainage.	Poor rehabilitation and landform design.	<ul> <li>Sedimentation.</li> <li>Interruption of water courses.</li> <li>Ponding.</li> </ul>	Unlikely	Minor	LOW	<ul> <li>Appropriate         drainage design         and construction.</li> <li>Established         rehabilitation         methodology.</li> <li>Rehabilitation         performance         monitoring.</li> </ul>	Rare	Minor	LOW
Operations / Post Closure	Excessive dust generation.	Wind erosion	<ul> <li>Reduced air quality.</li> <li>Loss of surrounding vegetation.</li> </ul>	Possible	Minor	MEDIUM	<ul> <li>Progressive rehabilitation.</li> <li>Rehabilitation performance monitoring.</li> </ul>	Rare	Minor	LOW
Post Closure	Roads permanently alter surface water flow patterns.	Haul and access roads not reprofiled to reinstate natural drainage paths.	Ponding and erosion, downstream sedimentation.	Possible	Minor	MEDIUM	Roads that are not retained by the pastoralist, Shire or other 3 <sup>rd</sup> party will be reprofiled to reinstate drainage as far as practicable.	Rare	Minor	LOW
Post Closure	Deep compaction of soils on haul and access roads.	Compaction of soils during operational phase, compaction due to heavy machinery used during rehabilitation.	<ul> <li>Insufficient revegetation and increased erosion.</li> <li>Increased runoff due to compaction.</li> </ul>	Possible	Minor	MEDIUM	Haul and access roads (not remaining) will be reprofiled and deep to increase infiltration and facilitate surface water drainage.	Rare	Minor	LOW

Phase	Event or	Risk Pathway	Impact	Inhere	ent Risk Assessme	ent	Treatment and Key	Resid	ual Risk Assessm	ent
FIIaSe	Activity	RISK Palliway	Шраст	Likelihood	Consequence	Risk	Knowledge	Likelihood	Consequence	Risk
Operations / Post Closure	Changes to community expectations and post mining land use.	<ul> <li>Inadequate community consultation.</li> <li>Conflict between stakeholders and MLG regarding closure and post mining land use.</li> <li>Not responding to community concerns and complaints.</li> </ul>	<ul> <li>Changes to closure and rehabilitation expectations.</li> <li>Inadequate provisioning available to meet expectations.</li> </ul>	Possible	Major	HIGH	<ul> <li>Ongoing consultation with the local community and pastoral owner.</li> <li>Consultation with stakeholders in accordance with stakeholder consultation strategy.</li> </ul>	Rare	Minor	LOW
Operations / Post Closure	Inadequate understanding of the existing environment and the impacts of the operations.	<ul> <li>Negative community and statutory attitudes to the Project.</li> <li>Monitoring data not collected and or reviewed.</li> <li>Existing environment not understood.</li> </ul>	Poor rehabilitation success.	Unlikely	Minor	LOW	<ul> <li>Adequate monitoring data is in place.</li> <li>Regular review and assessment of monitoring.</li> </ul>	Rare	Minor	LOW

# 7. CLOSURE OUTCOMES AND COMPLETION CRITERIA

Completion criteria are agreed standards to be achieved on particular aspects of closure and rehabilitation. MLG has adopted guidelines published by ANZMEC/MCA (2000) and endorsed by DMIRS, asserting that completion criteria should be:

- Specific enough to reflect a unique set of environmental, social and economic circumstances.
- Measurable to demonstrate that rehabilitation is trending towards analogue indices.
- Achievable or realistic so that the criteria being measured are attainable.
- Relevant to the objectives that are being measured and the risks being managed and flexible enough to adapt to changing circumstances without compromising objectives.
- Time-bound so that the criteria can be monitored over an appropriate time frame to ensure the results are robust for ultimate relinquishment.

Five broad closure outcomes have been identified for Comet Vale (Table 10). These outcomes are based on legislative obligations and commitments (Section 2), stakeholder consultation (Section 3.3), baseline data (Section 4), the proposed post-closure land use (Section 5.1), closure objectives (Section 5.2), and the risk assessment (Section 6).

For each closure outcome, one or more performance criteria have been set to assess the level of success in meeting the outcome, together with the measurement tools and performance indicators that will be used to inform the criteria. **These outcomes and criteria represent MLG's position at this point in** time and may change in future iterations of the MCP to accommodate changes to the Project, additional baseline and monitoring data, rehabilitation successes and failures and stakeholder input.

Table 10: Closure Objectives, Interim Completion Criteria and Assessment Tools

Closure Objective	Closure Outcomes	Completion Criteria Description	Measurement Tool
Safety Future land uses with access to hazardous areas restricted.	All excavation pits will be made safe by reducing pit slopes to have shallow gradients of between 12° and 15°.	All excavation pits have slope gradients of between 12° and 15°.	Geospatial assessment using a digital terrain model and/or survey.
	Access to pit areas will be restricted by rehabilitating access roads and tracks.	All accessways that are not retained by a 3 <sup>rd</sup> party will be rehabilitated to prevent vehicular access.	Audit by a competent person.
Stable Post-mining landforms resistant to failure and erosion, and downstream deposition minimised or contained.	All excavations will be constructed, or remediated as far as practicable, to minimise erosion over the long term, including significant gullying or movement, with slope angles at designed gradients.	<ul> <li>Mine landforms constructed / remediated in accordance with the provisions detailed in the Closure Task Register (Section 8) (e.g., slope angles, soil cover).</li> <li>Rehabilitation performance monitoring shows no significant changes to erosion features over a five-year period.</li> </ul>	<ul> <li>Audit of compliance with design parameters.</li> <li>Site specific rehabilitation performance monitoring program that includes remote sensing and a ground-based assessment.</li> </ul>
Non-Polluting Adverse drainage from post-mining landforms prevented or contained and contaminated sites managed in accordance with current DWER guidelines.	Landforms will be non-polluting with no measurable impacts to surface water quality, soils or other receptors.	<ul> <li>No residual or suspected contamination.</li> <li>No evidence of problematic mine drainage.</li> </ul>	<ul> <li>Contaminated site investigation (if required).</li> <li>Site audits / observations.</li> </ul>
Rehabilitated Soil profiles, drainage and other characteristics are reinstated as far as practicable, allowing a self-sustaining native vegetation cover to develop over time.	Landforms will be rehabilitated to have a self-sustaining ecosystem that, in time, will be comparable to the surrounding area with respect to vegetation density and diversity.	<ul> <li>Vegetation Quadrat Criteria:</li> <li>Assessment area has a species richness that is comparable to the target ecosystem (60% or more of the total number of species identified in analogue site).</li> <li>Vegetation is in a condition that is comparable to the target ecosystem (analogue site). Comparable is defined as being within one level of the target ecosystem as determined using the vegetation condition scale outlined in Keighery (1994).</li> </ul>	Site specific rehabilitation performance monitoring program that incorporates a remote sensing assessment in combination with a field component that employs traditional flora survey methodologies.

Closure Objective	Closure Outcomes	Completion Criteria Description	Measurement Tool
		<ul> <li>Number of weed species and abundance is comparable to or less than the target ecosystem (analogue site).</li> </ul>	
		Remote Sensing Criteria:	
		<ul> <li>The overall vegetation index distribution of an assessment area is within the range of the broader, undisturbed tenement distribution at the time of the assessment.</li> </ul>	
		<ul> <li>The long-term vegetation density trend (i.e., positive, neutral, or negative) is comparable to, or better than, the surrounding vegetation (i.e., undisturbed vegetation).</li> </ul>	
		<ul> <li>Assessment area shows no isolated negative change in vegetation density between assessment periods.</li> </ul>	

#### 8. CLOSURE IMPLEMENTATION

## 8.1 Closure Implementation Strategy

Closure planning should occur throughout the life of a mine and reflect the type of landforms, infrastructure and other features present on site at the end of mine life that were constructed during the operational phase of the project (planned closure). However, mining can often cease earlier than expected resulting in unplanned closure. Unplanned closure occurs when a mine is closed (e.g., for financial or operational reasons) and landforms and other features have not been finalised to an agreed closure design (e.g., smaller footprints, depths, volumes etc). Alternatively, a mine can be placed in a state of Care and Maintenance that can extend for months or years.

Closure strategies for each of these scenarios is accounted for in the following subsections.

#### 8.1.1 Planned Closure

Site wide planned closure will occur once all ore reserves have been exhausted across the Project. This is currently anticipated to occur 20 years from commencement of operations (2043). Closure implementation will follow a project schedule outlined in a final Closure Implementation Plan that will be prepared at least six months prior to planned closure. Mine closure will be considered to be complete and successful once it can be demonstrated that all completion criteria have been met. A tenement relinquishment plan will be submitted to DMIRS in order to obtain final lease relinquishment once MLG can demonstrate that completion criteria have been achieved. Prior to these steps, preparation for planned closure will be undertaken in accordance with this MCP and its future revisions.

#### 8.1.2 Unplanned Closure

The unforeseen and premature cessation of mining may occur due to a number of reasons including market forces, company business reasons and overestimation of mineral resources.

Unplanned permanent closure of the Project will be undertaken in accordance with the measures established for planned closure, however the shallow excavations may not have been constructed to final design (e.g., depth and footprint). The landforms will be rehabilitated using the same principles as for planned closure, notably surface water management measures, final slope angles and topsoil cover.

Residual sand and gravel is likely to remain should unplanned closure occur, and final pit/landform dimensions may be smaller than planned. Rehabilitation activities will not be impacted and will be undertaken in accordance with the measures outlined for planned closure.

#### 8.1.3 Care and Maintenance

The Project may be temporarily suspended due to adverse economic or operational circumstances. A temporary shutdown of this nature is normally planned and assumes that the operation will recommence, although this may take months or years.

Should this eventuate for Comet Vale, a Care and Maintenance Plan will be developed in accordance with Section 42 of the *Mines Safety and Inspection Act 1994* and submitted to DMIRS prior to implementation.

The plan will address environmental hazards related to incomplete, un-rehabilitated and potentially unstable landforms, as well as site access tracks. Key environmental management criteria which need to be addressed by the care and maintenance plan are summarised as follows:

- Environmental audit of the site to determine the status (environmental risk) of all components of the site.
- Removal of certain mobile machinery / plant / equipment.

- Construction of fencing or bunding to prevent unauthorised access to mine workings.
- Removal of the remaining ore stockpiles.
- Maintenance of relevant roads and drainage systems.
- Continued monitoring. Where monitoring identifies any potential environmental or safety concerns, the necessary steps to rectify the issue should be undertaken.

#### 8.2 Closure and Rehabilitation Tasks

For closure management purposes, the features or areas of a mine site may be broken down into groups or areas (commonly referred to as closure domains) based on the types of rehabilitation works required at closure. The closure domains at Comet Vale are divided between the pits and the access tracks.

The only mine landforms associated with the Project that will remain post-closure comprise the pits, which will be battered down to form shallow depressions in the landscape.

All other disturbed areas will be re-profiled to match the surrounding environment. Where possible, drainage patterns will be returned to pre-mining flow patterns, provided that they do not compromise the stability of the pits.

All landforms will be rehabilitated to provide long-term geochemical and geotechnical stability allowing the reestablishment of native vegetation over time.

Domain specific closure tasks are detailed within the Closure Task Register, provided in Appendix 6.

### 8.3 Progressive Rehabilitation

MLG recognises that the progressive rehabilitation of disturbed areas plays an important role in closure planning and is committed to progressive rehabilitation where practicable. Progressive rehabilitation offers a number of benefits in that it:

- May mitigate existing risk issues associated with the disturbed land (e.g., dust, sedimentation).
- Provides information, data, knowledge and experience that may assist in successfully rehabilitating land disturbed by mining activities in the future.
- Reduces the residual disturbance and therefore closure liability and Mine Rehabilitation Fund contribution.
- Provides evidence to stakeholders that MLG is committed to, and is capable of, successfully closing and rehabilitating the mining operation to achieve the stated post-closure land use.

The rehabilitation schedule will generally follow closely behind the mine schedule, with areas being rehabilitated once mining in those areas has ceased and as new areas are opened to mining.

Progressive rehabilitation will be undertaken at the Project and will include the following tasks:

- Battering the shallow pit walls to 12-15 degrees.
- Respreading topsoil on the pit floor to a typical depth of 300 mm.
- Respreading stockpiled vegetation to provide habitat and nutrients.
- Ripping pit surfaces to assist in the capture of windblown seed, infiltration of water and reduced erosion potential.

This is the same methodology used in progressive rehabilitation at other Projects that MLG operates in the Coolgardie region. The methodology has proven effective with a return of native flora species and an overall absence of erosion features such as gullying and rilling.

## 8.4 Research, Investigation and Trials

There are no data or knowledge gaps that could impede the successful closure and rehabilitation of the Project. The local environment is well understood and MLG has operated and rehabilitated comparable sites within the region. This has allowed MLG to refine the rehabilitation process with positive results as demonstrated by rehabilitation performance monitoring reports (Blueprint, 2021a, 2021b) and general site observations.

#### 9. CLOSURE MONITORING AND MAINTENANCE

Rehabilitation and closure monitoring and maintenance programs will be initiated with the objective of ensuring the success of rehabilitation works, demonstrating achievement of completion criteria and identifying the need for maintenance works. Monitoring works will be undertaken on a regular basis post closure to assess the following:

- Compliance with closure design parameters.
- Physical stability of rehabilitated areas.
- Chemical stability of rehabilitated areas.
- Ecological function of rehabilitated areas.
- Impacts on final land use objectives.
- The requirement for maintenance or remedial work.

The specific components of the monitoring program are described in the following subsections.

## 9.1 Monitoring Procedures and Schedule

Closure and rehabilitation phases and monitoring components are summarised in Table 11. Specific outcomes are defined for each phase of monitoring.

Table 11: Monitoring Components and Outcomes

Timing	Monitoring Component	Proposed Frequency	Outcome
Operations	Weed monitoring and control.	Annually.	Occurrence of weeds minimised.
	Detailed survey pick-up / remote sensing for disturbance areas.	Annually.	Improvement and refinement of closure data.
	Assessment of	Annually.	Refinement of completion criteria.
	completed rehabilitation.	- / Williadily.	Refined rehabilitation designs.
Rehabilitation	Earthworks monitoring and supervision.	Ongoing until complete.	<ul><li>Design criteria achieved.</li><li>Confidence in constructed</li></ul>
	Audit of compliance with design parameters.	Once per landform/area.	landforms and likely rehabilitation performance.
	Rehabilitation survey quality control.	Once per landform/area.	<ul> <li>Landforms confirmed safe, stable and non-polluting.</li> </ul>

Timing	Monitoring Component	Proposed Frequency	Outcome
	Site specific rehabilitation monitoring program.	Annually.	
Post-Closure	Site specific     rehabilitation monitoring     program using a     combination of remote     sensing and traditional     flora survey     methodologies.	Annually, until differences become negligible at which point the frequency will change to triennially.	<ul> <li>Confidence in constructed landforms and confirmation that rehabilitated landforms are performing as expected.</li> <li>Landforms confirmed safe, stable, non-polluting and supportive of a self-sustaining</li> </ul>
	General site inspections and photo monitoring.	Annually	<ul> <li>native ecosystem.</li> <li>Demonstration of achieved completion criteria.</li> <li>Submission of completion report to DMIRS.</li> </ul>

## 9.2 Rehabilitation Earthworks Monitoring and Supervision

Supervision of all rehabilitation earthworks is integral to ensuring final landforms achieve their intended design criteria. Earthworks will be supervised by a suitably qualified person who will ensure specifications, as detailed in the rehabilitation procedures and Closure Task Register, are met. An audit will be undertaken following completion of rehabilitation earthworks to ensure compliance with design parameters.

A quality assurance / quality control program will be developed and implemented during the rehabilitation phase to minimise the likelihood of construction errors.

### 9.3 Rehabilitation Monitoring

MLG Oz has developed a rehabilitation monitoring program that is applied across all MLG projects. The program uses a combination of qualitative data, derived from traditional flora survey methodologies (quadrat assessment), and quantitative data derived from remote sensing.

The methodology allows for the assessment of a number of key rehabilitation parameters over time. These include:

#### Qualitative data:

- Vegetation community (key species and abundance).
- Weed species and abundance.
- Erosion features (general observations for the purpose of ground truthing remote sensing data).
- Cover material features (e.g. soil/cover types).

#### Quantitative data:

- Vegetation health and density (assessed via Normalised Difference Vegetation Index (NDVI)).
- Erosion features (gully numbers and dimensions, if present).
- Drainage (flow paths and catchments).

By comparing the progress of rehabilitated landforms over time, it is possible to assess whether the rehabilitated areas are progressing towards parameters identified at analogue sites. Monitoring over time will assist in ensuring

that if progress towards indices of analogue sites is not occurring then the reason is identified and the need for remedial work recognised and carried out where necessary.

It is anticipated that rehabilitation monitoring will be undertaken annually until differences between years are negligible, at which point the monitoring frequency will be reviewed and reduced (likely every three years).

## 9.4 Site Inspections

Annual inspections will be undertaken across all accessible areas of the Project for 10 years following closure. The inspections will support the rehabilitation performance monitoring program and help identify any issues requiring attention or management, particularly with respect to public and livestock safety.

This should include consideration to the following:

- Identification of potential safety issues or concerns before they arise.
- No new or unexpected areas of instability or subsidence have developed in the rehabilitated pits.
- Decommissioned roads and tracks remain unused.
- No unexpected drainage or hydrological issues have developed (e.g. ponding, concentrated stormwater flows).

The site inspection findings should be documented and include photographs of identified issues.

#### 9.5 Maintenance

The rehabilitation performance will be the key factor in determining the need and scale of remedial actions at the Project. If the monitoring program indicated landscape dysfunction or loss of ecosystem health over time, direct intervention may be required.

Corrective measures will be considered should the rehabilitated profile not be achieved or is shown to be trending away from the completion criteria. Relevant stakeholders will be consulted to assist in determining the most appropriate corrective measures to apply. Potential corrective measures are described in Table 12.

AspectMeasureWeedsIncrease weed control until target criteria are met.RehabilitationInvestigation as to reason behind rehabilitation issue. This may include geochemical testing to determine soil properties that are hostile to plant growth (e.g. nutrient deficiencies). Undertake soil amelioration and supplementary seeding where required.StabilityShould areas of instability be identified, an investigation will be undertaken to identify the cause with subsequent remedial earthworks.Public SafetyShould it be determined that access to the site is insufficiently restricted, or should safety hazards be identified, remedial earthworks will be undertaken.

Table 12: Corrective Actions

## 9.6 Reporting

Rehabilitation performance will be reported in the Annual Environmental Report and Mining Rehabilitation Fund (MRF) submission to DMIRS.

#### 10. FINANCIAL PROVISIONING FOR CLOSURE

A closure cost estimate has been developed for the Project and will be updated annually as part of corporate accounting and financial provisioning. The closure cost estimate has been largely developed using first principles, with the bill of quantities derived from survey data, remote sensing data, aerial imagery and experience with other MLG projects. In summary, the following components were taken into consideration when developing the closure cost estimate:

- Calculation of closure task areas: A surface area measurement of each closure task area was determined from analysis of recent aerial photography, survey data and spatial data associated with future developments.
- Calculation of closure task volumes: Volumes of rehabilitation material for each closure task were estimated using recent aerial photography, survey data and experience with other, similar operations.
- Application of closure task rates: Earthmoving rates for each closure task were multiplied by the corresponding quantity. MLG undertakes rehabilitation utilising MLG-owned equipment and earthmoving rates are derived on this basis.
- Provisional cost estimates for monitoring, management and consultation: Provision is made for the following items:
  - Closure monitoring.
  - Maintenance / remediation of rehabilitated areas.
  - Technical assistance, consultant advice during the closure and rehabilitation phase.
  - Consultation with stakeholders.

#### 11. MANAGEMENT OF INFORMATION AND DATA

The information collected during the site inspection and monitoring activities will be used to assess the progress of the rehabilitated areas towards the completion criteria set out within this MCP.

MLG will retain the following information relating to closure and rehabilitation:

- Monitoring databases and analytical reports.
- Regulatory reports (e.g. Annual Audit Compliance Reports and AERs).
- Information regarding areas of disturbance, including mapping data.
- Availability and volumes of materials required for rehabilitation.
- Life of mine plans and production scheduling information.
- Layout diagrams.
- Significant spills and regulatory reportable incident records.
- Contaminated site investigations and reports, if any.
- Correspondence with regulators and other stakeholders.
- Lessons learned from previous site rehabilitation activities or at similar mine sites.

All documents and data associated with the operation and closure of the project will be stored on the corporate database.

#### 12. REVIEWED MINE CLOSURE PLANS

This is the first Mine Closure Plan for the Comet Vale Sand Project.

#### 13. REFERENCES

ABS (Australian Bureau of Statistics) (n.d.) Search Census data | Australian Bureau of Statistics. [Online] [Accessed on 17th March 2023] https://www.abs.gov.au/census/find-census-data/search-by-area.

Anditi (2022a) Comet Vale 2 Malleefowl Mound Analysis-Rev1.

Anditi (2022b) Comet Vale Malleefowl Mound Analysis.

ANZMEC/MCA (2000) 'Strategic Framework for Mine Closure, National Library of Australia Catalogue Data. Australian and New Zealand Minerals and Energy Council; and Minerals Council of Australia.'

Blueprint (2021a) Eight Mile Rock Hole Project, Rehabilitation Performance Assessment. An unpublished report prepared for MLG Oz Limited. .

Blueprint (2021b) Jonah Bore Project, Rehabilitation Performance Assessment. An unpublished report prepared for MLG Oz Limited.

BOM (Bureau of Meteorology) (n.d.) *Climate statistics for Australian locations*. [Online] [Accessed on 16th March 2023] http://www.bom.gov.au/climate/averages/tables/cw\_012052.shtml.

Commander, D. P., Smith, R. A. and Kern, A. M. (1992) 'Hydrogeology of the Tertiary palaeochannels in the Kalgoorlie region (Roe palaeodrainage).' Geological Survey of Western Australia.

Cowan, M., Graham, G. and McKenzie, N. (2001) 'Murchison 1 (MUR1 – East Murchison subregion).' The Biodiversity Audit of Western Australia; Eds McKenzie, N.L., May, J.E. and McKenna, S.

CSIRO (Commonwealth Scientific and Industrial Research Organisation (n.d.) *Climate Change in Australia Information for Australia's Natural Resource Management Regions: Technical Report, CSIRO and Bureau of Meteorology, Australia.* [Online] [Accessed on 17th March 2023] https://www.csiro.au/en/research/environmental-impacts/climate-change/Climate-change-information.

Department of Biodiversity Conservation and Attraction (DBCA) (n.d.) *NatureMap.* [Online] [Accessed on 23rd June 2021] https://static.dbca.wa.gov.au/pages/naturemap.html.

Department of Climate Change Energy the Environment and Water (DCCEEW) (n.d.) *Protected Matters Search Tool - DCCEEW.* [Online] [Accessed on 17th June 2021] https://www.dcceew.gov.au/environment/epbc/protected-matters-search-tool.

DEWHA (Department of the Environment Water Heritage and the Arts) (2010) Survey guidelines for Australia's threatened birds: Guidelines for detecting birds listed as threatened under the Environment Protection and Biodiversity Conservation Act 1999. Canberra.

DMIRS (Department of Mines Industry Regulation and Safety) (2020) *Statutory-Guidelines for Mine Closure Plans*. Department of Mines, Industry Regulation and Safety, Government of Western Australia.

DoEE (Department of Environment and Energy) (2020) *Interim Biogeographic Regionalisation for Australia, Version* 7. Department of Environment and Energy, Commonwealth of Australia.

DPLH (Department of Planning Land and Heritage) (n.d.) *Aboriginal Heritage Inquiry System*. [Online] [Accessed on 17th March 2023] https://espatial.dplh.wa.gov.au/AHIS/index.html?viewer=AHIS.

DWER (Department of Water and Environmental Regulation) (2023) *Hydrographic Catchments Database*. https://catalogue.data.wa.gov.au/dataset/hydrographic-catchments-catchments.

Environmental Protection Authority (EPA) (2016) *Technical Guidance: Sampling of short range endemic invertebrate fauna.* Environmental Protection Authority, Government of Western Australia.

Environmental Protection Authority (EPA) (2020) *Technical Guidance: Terrestrial vertebrate fauna surveys for environmental impact assessment.* Environmental Protection Authority, Government of Western Australia.

EPA (Environment Protection Authority) (2016) *Environmental Factor Guideline: Flora and Vegetation*. Environmental Protection Authority, Government of Western Australia.

GLS (Goldfields Landcare Services) (2018) Flora and Vegetation Survey of the Comet Vale Project.

GLS (Goldfields Landcare Services) (2022) Flora and Vegetation Survey of the Comet Vale Project.

Heritage Council State Heritage Office (n.d.) *InHerit Database*. [Online] [Accessed on 17th March 2023] http://inherit.stateheritage.wa.gov.au/Public/.

Invertebrate Solutions (Invertebrate Solutions Pty Ltd) (2022) Desktop Assessment for Short Range Endemic Fauna for Sand and Gravel Pits - Comet Vale, Mt Keith, Thunderbox and Jonah Bore, Northern Goldfields, Western Australia.


Morgan K. H. and Associates (2000) Dewatering Sand Queen Mine. Menzies District - North Coolgardie Mineral Field WA.

Parsons Brinckerhoff (2004) Hydrogeological Prefeasibility Study - Sand George Prospect.

RPM (RPMGlobal Pty Ltd) (2022) Comet Vale, Jonah Bore and Mt Keith Deposits, Soil Assessment. An unpublished report prepared for MLG Oz Limited.

Tille, P. (2006) Soil-Landscape Zones of the WA Rangelands and Arid Interior.

Western Wildlife (2022) Comet Vale Project: Basic Vertebrate Fauna Survey and Targeted Malleefowl Survey 2021.







Reference: P-116573

RPM Ref: ADV-AU-00235

RPM Advisory Services Pty Ltd

Level 2, 131 St Georges Terrace Perth WA 6000 Australia

> Phone: +61 8 9482 0700 Fax: +61 8 9482 0799

Murray Leahy Managing Director **MLG Oz Limited** 10 Yindi Way Kalgoorlie WA 6430

Dear Murray,

3 March 2022

Re: Soil Assessment - Comet Vale, Jonah Bore and Mt Keith Deposits

Blueprint Environmental Strategies Pty Ltd ("Blueprint") (prior to its acquisition by RPMGlobal Holdings Limited, acting under its wholly-owned subsidiary, RPM Advisory Services Pty Ltd, together "RPM") was commissioned by MLG Oz Limited ("MLG" or the "Client") to complete a soil assessment for the Comet Vale, Jonah Bore and Mt Keith Deposits.

The following Memorandum is a deliverable as defined as part of the scope of work agreed on in P-116573.

Yours Sincerely,

Siobhan Pelliccia Manager – ESG West

Mellinia

**RPM Advisory Services Pty Ltd** 



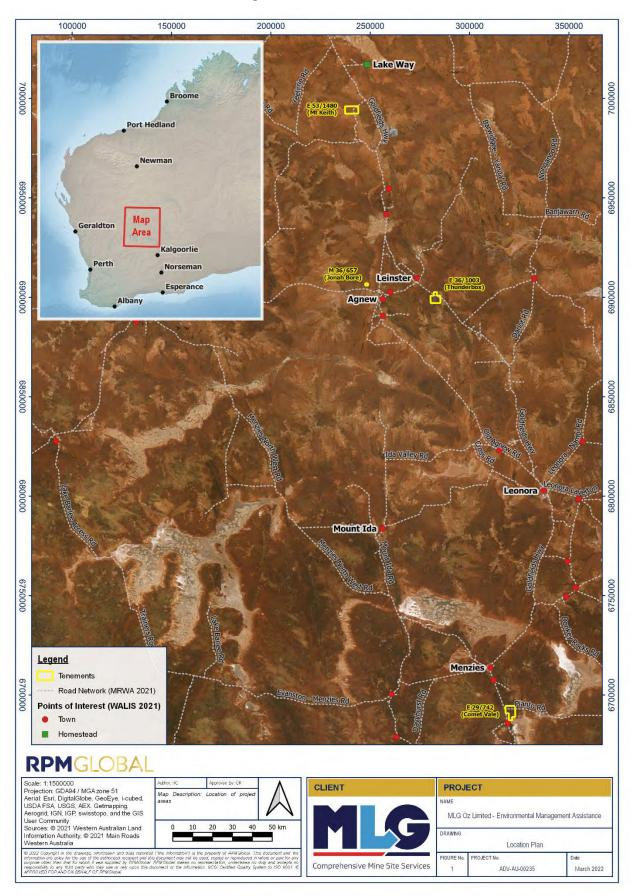
#### 1. Introduction

MLG Oz Limited ("MLG") was established in 2002 and currently operates 29 sites throughout Western Australia. MLG offers a range of value added services from bulk haulage, crushing and screening, aggregate and sand supplies. Its client base includes some of Australia's largest resource companies in the gold, iron ore and nickel sectors.

MLG is seeking approval for developing sand supply operations at its Comet Value, Jonah Bore and Mt Keith deposits in the northeast Goldfields region of WA (**Figure 1**). This Memorandum provides an assessment of key physical and chemical properties of soil samples collected from each deposit, with a focus on the suitability of these materials for rehabilitation of the sites following mine closure.

## **RPMGLOBAL**

Figure 1: Location Plan





#### 2. Methodology

Representative samples of surface soil (0-20 cm) and subsoil (20-40 cm) were collected by MLG staff from the following locations:

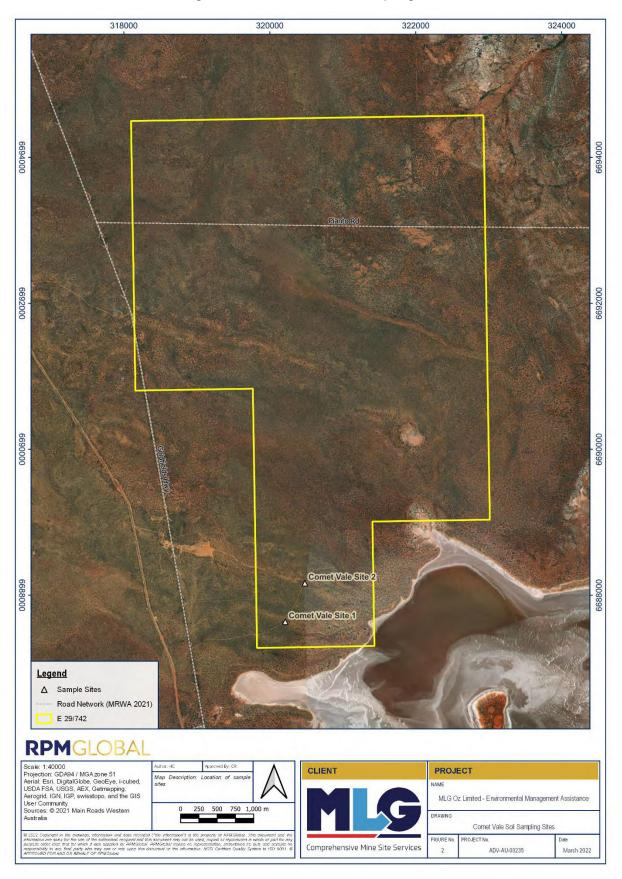
- Two locations (Site 1 and Site 2) from Comet Vale (Figure 2);
- Two locations (Site 1 and Site 2) from Jonah Bore (Figure 3); and
- Two locations (Site 1 and Site 2) from Mt Keith (Figure 4).

The samples were submitted to Envirolab Services (WA) Pty Ltd (MPL Envirolabs), located in Myaree, WA, for analysis of the following parameters:

- pH of a 1:5 soil:water extract.
- Electrical conductivity (EC) of a 1:5 soil:water extract.
- Extractable sulfur by extraction with 0.25 M KCl solution at 40°C (KCL 40 test).
- Exchangeable cations (Ca, Mg, Na and K) by extraction with 1 M ammonium chloride, pH 7 solution.
- Extractable aluminium by extraction with 1 M KCl solution.
- Total nitrogen.
- Total phosphorus.
- Ammonium and nitrate nitrogen (by extraction with 1 M KCI).
- Extractable phosphorus (water extract).
- Phosphorus Buffer Index (PBI).
- Particle size distribution (PSD) by dry sieving through a stacked series of 150, 100, 75, 37.5, 19, 9.5, 4.75, 2.36, 1.18, 0.60, 0.425, 0.30, 0.15 and 0.075 mm sieves.
- Emerson Class Number using AS 1289.3.8.1 2017 (contracted to Western Geotechnical & Laboratory Services, Welshpool).
- Acid digestible metals and metalloids (As, B, Ba, Be, Cd, Co, Cr, Cu, Hg, Mn, Mo, Ni, Pb, Sb, Se, Sn, Zn).

## RPMGLOBAL

Figure 2: Comet Vale Soil Sampling Sites








Figure 3: Jonah Bore Soil Sampling Sites






Figure 4: Mt Keith Soil Sampling Sites



#### 3. Results and Discussion

#### 3.1 Comet Vale Samples

Site information and results from laboratory analyses used to inform this assessment are presented in the following locations:

- Plate 1 shows characteristics of the soil profile such as colour, texture and consistency.
- Figure 5 presents particle size distribution data for four samples from Comet Vale.
- Table 1 presents results for pH, EC and Emerson Class Number.
- Table 2 presents results for plant nutrients and PBI.
- **Table 3** presents results for exchangeable cations (Ca, Mg, Na, K and Al) and calculated vales for Cation Exchange Capacity (CEC) and Exchangeable Sodium Percentage (ESP).
- **Table 4** presents results for acid-digestible metals and metalloids. Results have been compared with concentration threshold values for clean fill under the DWER Landfill Waste and Classification Definitions 1996 (as amended 2019), where available. These threshold values are:

	`	
-	Arsenic	14 mg/kg
-	Barium	5%
-	Boron	5%
-	Beryllium	2 mg/kg
-	Cadmium	0.4 mg/kg
-	Cobalt	5%
-	Copper	5%
-	Manganese	5%
-	Mercury	0.2 mg/kg
-	Molybdenum	10 mg/kg
-	Lead	2 mg/kg
-	Nickel	4 mg/kg
-	Selenium	2 mg/kg

On the basis of this information, key findings relating to the characteristics of sand from Comet Vale are as follows:

- Plate 1 shows that this soil is typical of pale reddish-brown sands from aeolian dune systems in the arid regions of Western Australia. The soil is uniform in colour and texture throughout the excavated profile, and apart from minor plant roots, is devoid of leaf litter and humus in the surface horizon.
- The particle size distributions of four samples tested (**Figure 5**) indicate very well sorted sand with a median particle diameter of approximately 0.3 mm. The fine fraction contents, which includes very fine sand (0.02 to 0.075 mm), silt (0.002 to 0.02 mm) and clay (<0.002 mm), are very low (≤2%). The lack of fine material means that there is a low risk of dust generation, but also means the soil profile will be very well drained and have a low plant–available water holding capacity (PAWC).
- The samples are moderately acidic, as indicated by pH values between 5.4 and 5.6 (Table 1). These values are typical of leached siliceous sands, which are naturally acidic and have very little pH buffering capacity.
- The soil is non-saline, as indicated by low EC values ranging from 6.1 to 6.3 µS.cm (Table 1).
- Emerson Class Numbers of 5 indicate that the fine fraction materials have a low potential for dispersion.
   Spontaneous dispersion and hard-setting behaviours are not expected for this soil type.



- Nutrient contents of these samples are very low, as indicated by low concentrations of total N, total P, NH<sub>4</sub>-N, NO<sub>3</sub>-N, extractable S and extractable P presented in **Table 2**. PBI values, ranging from 27 to 29, are rated as very low, indicating the soil has very little capacity to retain nutrients supplied as soluble fertilisers or by mineralisation of organic matter.
- Exchangeable cation concentrations (Table 3) are very low, with all values except for calcium being below the laboratory reporting limits. These values indicate very low concentrations of calcium, magnesium and potassium (all essential plant nutrients) and confirm the limited capacity of the soil to retain other essential plant nutrients.
- The soils are classified as non-sodic, noting that soil sodicity is largely irrelevant to sandy sands.
- Concentrations of metals and metalloids (Table 4), with only nickel levels (4.3 to 4.9 mg/kg) exceeding the WA concentration threshold for clean fill (4 mg/kg). These values do not represent a risk to human health or the environment and remain well below the average global concentration of nickel in the Earth's crust (80 mg/kg, Smith and Huyck 1999).



Plate 1: Soil Profile at Comet Vale



Comet Vale 100 90 80 70 Percent pasing 60 - Site 1 0-20 50 -Site 1 20-40 40 30 - Site 2 0-20 20 -Site 2 20-40 10 0 0.01 0.1 1 10 100 1000 Particle Diameter (mm)

Figure 5: Particle Size Distribution - Comet Vale Samples

Table 1: pH, EC and Emerson Class - Comet Vale Samples

Sample	Units	Sample 1	Sample 2	Sample 3	Sample 4
Location	-	Site 1	Site 1	Site 2	Site 2
Depth	cm	0 - 20	20 - 40	0 - 20	20 - 40
рН	pH units	5.5	5.4	5.6	5.6
EC	μS/cm	6.1	6.3	6.3	6.1
<b>Emerson Class</b>	-	5	5	5	5

Table 2: Nutrients - Comet Vale Samples

Sample	Units	Sample 1	Sample 2	Sample 3	Sample 4
Location	-	Site 1	Site 1	Site 2	Site 2
Depth	cm	0 - 20	20 - 40	0 - 20	20 - 40
Total N	mg/kg	79	87	45	57
Total P	mg/kg	14	14	15	14
Ammonium-N	mg/kg	5.0	6.2	4.4	5.1
Nitrate-N	mg/kg	0.36	0.34	0.26	0.32
Extractable S	mg/kg	3	3	3	3
Extractable P	mg/kg	<0.5	<0.5	<0.5	<0.5
PBI	-	28	29	28	27

Table 3: Exchangeable Cations - Comet Vale Samples

Sample	Units	Sample 1	Sample 2	Sample 3	Sample 4
Location	-	Site 1	Site 1	Site 2	Site 2
Depth	cm	0 - 20	20 - 40	0 - 20	20 - 40
Calcium	cmol(+)/kg	0.3	0.3	0.3	0.4
Magnesium	cmol(+)/kg	<0.41	<0.41	<0.41	<0.41
Sodium	cmol(+)/kg	<0.22	<0.22	<0.22	<0.22
Potassium	cmol(+)/kg	<0.13	<0.13	<0.13	<0.13
Aluminium	cmol(+)/kg	<0.07	<0.07	<0.07	<0.07
CEC	cmol(+)/kg	<1	<1	<1	<1
ESP	%	<1	<1	<1	<1



Table 4: Metals and Metalloids – Comet Vale Samples

Sample	Units	Sample 1	Sample 2	Sample 3	Sample 4
Location	-	Site 1	Site 1	Site 2	Site 2
Depth	cm	0 - 20	20 - 40	0 - 20	20 - 40
Arsenic	mg/kg	1.3	1.5	1.7	1.7
Boron	mg/kg	<1	<1	<1	<1
Barium	mg/kg	2.8	3.1	2.6	2.7
Beryllium	mg/kg	<0.5	<0.5	<0.5	<0.5
Cadmium	mg/kg	<0.1	<0.1	<0.1	<0.1
Cobalt	mg/kg	1.0	1.2	1.3	1.2
Chromium	mg/kg	75	82	97	100
Copper	mg/kg	1.7	2.0	2.3	2.2
Mercury	mg/kg	<0.01	<0.01	<0.01	<0.01
Manganese	mg/kg	12	11	20	16
Molybdenum	mg/kg	<0.5	<0.5	<0.5	<0.5
Nickel	mg/kg	4.3	4.7	4.9	4.8
Lead	mg/kg	1.3	1.4	1.6	1.7
Antimony	mg/kg	<0.5	<0.5	<0.5	<0.5
Selenium	mg/kg	0.1	0.1	0.2	0.2
Tin	mg/kg	<0.5	<0.5	<0.5	<0.5
Zinc	mg/kg	1.5	1.3	1.2	1.2

#### 3.2 Jonah Bore Samples

Site information and results from laboratory analyses used to inform this assessment are presented in the following locations:

- Plate 2 show characteristics of the soil profile such as colour, texture and consistency.
- Figure 6 presents particle size distribution data for four samples from Comet Vale.
- Table 5 presents results for pH, EC and Emerson Class Number.
- Table 6 presents results for plant nutrients and PBI.
- **Table 7** presents results for exchangeable cations (Ca, Mg, Na, K and Al) and calculated vales for Cation Exchange Capacity (CEC) and Exchangeable Sodium Percentage (ESP).
- Table 8 presents results for acid-digestible metals and metalloids. Results have been compared with concentration threshold values for clean fill under the DWER Landfill Waste and Classification Definitions 1996 (as amended 2019), where available. These threshold values are:

	•	
-	Arsenic	14 mg/kg
-	Barium	5%
-	Boron	5%
-	Beryllium	2 mg/kg
-	Cadmium	0.4 mg/kg
-	Cobalt	5%
-	Copper	5%
-	Manganese	5%
-	Mercury	0.2 mg/kg
-	Molybdenum	10 mg/kg
-	Lead	2 mg/kg
-	Nickel	4 mg/kg
-	Selenium	2 mg/kg



On the basis of this information, key findings relating to the characteristics of sand from Jonah Bore are as follows:

- Plate 2 shows that this soil is typical of pale reddish-brown sands from aeolian dune systems in the arid
  regions of Western Australia. The soil is uniform in colour and texture throughout the excavated profile,
  and apart from minor plant roots, is devoid of leave litter and humus in the surface horizon.
- The particle size distributions of four samples tested (**Figure 6**) indicates very well sorted sand with a median particle diameter of approximately 0.25 mm. The fine fraction contents, which includes very fine sand (0.02 to 0.075 mm), silt (0.002 to 0.02 mm) and clay (<0.002 mm), are very low (≤2%). The lack of fine material means that there is a low risk of dust generation, but also means the soil profile will be very well drained and have a low plant–available water holding capacity (PAWC).
- The samples are moderately acidic, as indicated by pH values of 5.3 (**Table 5**). These values are typical of leached siliceous sands, which are naturally acidic and have very little pH buffering capacity.
- The soil is non-saline, as indicated by low EC values ranging from 7.0 to 8.0 µS.cm (Table 5).
- Emerson Class Numbers of 5 indicate that the fine fraction materials have a low potential for dispersion. Spontaneous dispersion and hard-setting behaviours are not expected for this soil type.
- Nutrients contents of these samples are very low, as indicated by low concentrations of total N, total P, NH<sub>4</sub>-N, NO<sub>3</sub>-N, extractable S and extractable P presented in Table 6. PBI values, ranging from 17 to 29, are rated as very low, indicating the soil has very little capacity to retain nutrients supplied as soluble fertilisers or by mineralisation of organic matter.
- Exchangeable cation concentrations (Table 7) are very low, with all values except for calcium being below the laboratory reporting limits. These values indicate very low concentrations of calcium, magnesium and potassium (all essential plant nutrients) and confirm the limited capacity of the soil to retain other essential plant nutrients.
- The soils are classified as non-sodic, noting that soil sodicity is largely irrelevant to sandy sands.
- Concentrations of metals and metalloids (Table 8) were all below the WA concentration thresholds for clean fill. Chromium values were slightly elevated (16 190 mg/kg), but are considered to be of no environmental consequence as chromium is expected in to present in very stable minerals (such as chromite, FeCr<sub>2</sub>O<sub>4</sub>) in which it occurs as the almost insoluble trivalent form (Cr<sup>3+</sup>).



Plate 2: Soil Profile at Jonah Bore



Jonah Bore 100 90 80 Percent pasing 70 60 Site 1 0-20 50 40 -Site 1 20-40 30 Site 2 0-20 20 10 0 0.01 0.1 10 100 1 1000 Particle Diameter (mm)

Figure 6: Particle Size Distribution - Jonah Bore Samples

Table 5: pH, EC and Emerson Class – Jonah Bore Samples

Sample	Units	Sample 1	Sample 2	Sample 3
Location	-	Site 1	Site 1	Site 2
Depth	cm	0 - 20	20 - 40	0 - 20
pH	pH units	5.3	5.3	5.3
EC	μS/cm	7.0	8.0	7.1
Emerson Class	-	5	5	5

Table 6: Nutrients - Jonah Bore Samples

Sample	Units	Sample 1	Sample 2	Sample 3
Location	-	Site 1	Site 1	Site 2
Depth	cm	0 - 20	20 - 40	0 - 20
Total N	mg/kg	54	46	65
Total P	mg/kg	31	28	34
Ammonium-N	mg/kg	6.5	6.1	4.7
Nitrate-N	mg/kg	0.19	0.21	0.32
Extractable S	mg/kg	3	4	3
Extractable P	mg/kg	<0.5	<0.5	<0.5
PBI	_	26	29	17

Table 7: Exchangeable Cations – Jonah Bore Samples

Sample	Units	Sample 1	Sample 2	Sample 3
Location	-	Site 1	Site 1	Site 2
Depth	cm	0 - 20	20 - 40	0 - 20
Calcium	cmol(+)/kg	<0.25	<0.25	0.4
Magnesium	cmol(+)/kg	<0.41	<0.41	<0.41
Sodium	cmol(+)/kg	<0.22	<0.22	<0.22
Potassium	cmol(+)/kg	<0.13	<0.13	<0.13
Aluminium	cmol(+)/kg	<0.07	<0.07	<0.07
CEC	cmol(+)/kg	<1	<1	<1
ESP	%	<1	<1	<1



Table 8: Metals and Metalloids - Jonah Bore Samples

Sample	Units	Sample 1	Sample 2	Sample 3
Location	-	Site 1	Site 1	Site 2
Depth	cm	0 - 20	20 - 40	0 - 20
Arsenic	mg/kg	1.8	1.9	
Boron	mg/kg	<1	<1	<1
Barium	mg/kg	1.8	1.9	2.0
Beryllium	mg/kg	<0.5	<0.5	<0.5
Cadmium	mg/kg	<0.1	<0.1	<0.1
Cobalt	mg/kg	0.9	0.7	0.9
Chromium	mg/kg	190	160	160
Copper	mg/kg	2.7	2.4	3.1
Mercury	mg/kg	<0.01	<0.01	<0.01
Manganese	mg/kg	17	15	20
Molybdenum	mg/kg	<0.5	<0.5	<0.5
Nickel	mg/kg	3.9	3.2	3.8
Lead	mg/kg	2.8	2.5	2.8
Antimony	mg/kg	<0.5	<0.5	<0.5
Selenium	mg/kg	0.3	0.3	0.3
Tin	mg/kg	<0.5	<0.5	<0.5
Zinc	mg/kg	2.4	2.0	4.4

#### 3.3 Mt Keith Samples

Site information and results from laboratory analyses used to inform this assessment are presented in the following locations:

- Plate 3 show characteristics of the soil profile such as colour, texture and consistency.
- Figure 7 presents particle size distribution data for four samples from Comet Vale.
- Table 9 presents results for pH, EC and Emerson Class Number.
- Table 10 presents results for plant nutrients and PBI.
- Table 11 presents results for exchangeable cations (Ca, Mg, Na, K and Al) and calculated vales for Cation Exchange Capacity (CEC) and Exchangeable Sodium Percentage (ESP).
- Table 12 presents results for acid-digestible metals and metalloids. Results have been compared with concentration threshold values for clean fill under the DWER Landfill Waste and Classification Definitions 1996 (as amended 2019), where available. These threshold values are:

	•	
-	Arsenic	14 mg/kg
-	Barium	5%
-	Boron	5%
-	Beryllium	2 mg/kg
-	Cadmium	0.4 mg/kg
-	Cobalt	5%
-	Copper	5%
-	Manganese	5%
-	Mercury	0.2 mg/kg
-	Molybdenum	10 mg/kg
-	Lead	2 mg/kg
-	Nickel	4 mg/kg
-	Selenium	2 mg/kg



On the basis of this information, key findings relating to the characteristics of sand from Jonah Bore are as follows:

- Plate 3 shows that this soil is typical of pale reddish-brown sands from aeolian dune systems in the arid regions of Western Australia. The soil is uniform in colour and texture throughout the excavated profile, and apart from minor plant roots, is devoid of leave litter and humus in the surface horizon.
- The particle size distributions of four samples tested (**Figure 7**) indicates very well sorted sand with a median particle diameter of approximately 0.3 mm. The fine fraction contents, which includes very fine sand (0.02 to 0.075 mm), silt (0.002 to 0.02 mm) and clay (<0.002 mm), are very low (≤2%). The lack of fine material means that there is a low risk of dust generation, but also means the soil profile will be very well drained and have a low plant –available water holding capacity (PAWC).
- The samples are moderately acidic, as indicated by pH values of 5.3 to 5.6 (Table 9). These values are typical of leached siliceous sands, which are naturally acidic and have very little pH buffering capacity.
- The soil is non-saline, as indicated by low EC values ranging from 4.6 to 7.0 μS.cm (Table 9).
- Emerson Class Numbers of 5 indicate that the fine fraction materials have a low potential for dispersion.
   Spontaneous dispersion and hard-setting behaviours are not expected for this soil type.
- Nutrients contents of these samples are very low, as indicated by low concentrations of total N, total P, NH<sub>4</sub>-N, NO<sub>3</sub>-N, extractable S and extractable P presented in Table 10. PBI values, ranging from 13 to 23, are rated as very low, indicating the soil has very little capacity to retain nutrients supplied as soluble fertilisers or by mineralisation of organic matter.
- Exchangeable cation concentrations (Table 11) are very low, with all values being below the laboratory reporting limits. These values indicate very low concentrations of calcium, magnesium and potassium (all essential plant nutrients) and confirm the limited capacity of the soil to retain other essential plant nutrients.
- The soils are classified as non-sodic, noting that soil sodicity is largely irrelevant to sandy sands.
- Concentrations of metals and metalloids (Table 8) were all below the WA concentration thresholds for clean fill.



Plate 3: Soil Profile at Mt Keith



Mt Keith 100 90 80 70 Percent pasing 60 - Site 1 0-20 50 Site 1 20-40 40 30 - Site 2 0-20 20 -Site 2 20-40 10 0 0.01 0.1 10 100 1000 1 Particle Diameter (mm)

Figure 7: Particle Size Distribution - Mt Keith Samples

Table 9: pH, EC and Emerson Class - Mt Keith Samples

Sample	Units	Sample 1	Sample 2	Sample 3	Sample 4
Location	-	Site 1	Site 1	Site 2	Site 2
Depth	cm	0 - 20	20 - 40	0 - 20	20 - 40
pН	pH units	5.5	5.6	5.3	5.3
EC	μS/cm	4.6	4.9	7.0	6.7
Emerson Class	-	5	5	5	5

Table 10: Nutrients - Mt Keith Samples

Sample	Units	Sample 1	Sample 2	Sample 3	Sample 4
Location	-	Site 1	Site 1	Site 2	Site 2
Depth	cm	0 - 20	20 - 40	0 - 20	20 - 40
Total N	mg/kg	70	59	19	19
Total P	mg/kg	30	34	21	19
Ammonium-N	mg/kg	3.9	5.1	6.1	6.1
Nitrate-N	mg/kg	0.23	0.31	0.11	0.12
Extractable S	mg/kg	<2	<2	5	4
Extractable P	mg/kg	<0.5	<0.5	<0.5	<0.5
PBI	-	23	22	13	22

Table 11: Exchangeable Cations – Mt Keith Samples

Sample	Units	Sample 1	Sample 2	Sample 3	Sample 4
Location	-	Site 1	Site 1	Site 2	Site 2
Depth	cm	0 - 20	20 - 40	0 - 20	20 - 40
Calcium	cmol(+)/kg	<0.25	<0.25	<0.25	<0.25
Magnesium	cmol(+)/kg	<0.41	<0.41	<0.41	<0.41
Sodium	cmol(+)/kg	<0.22	<0.22	<0.22	<0.22
Potassium	cmol(+)/kg	<0.13	<0.13	<0.13	<0.13
Aluminium	cmol(+)/kg	< 0.07	<0.07	<0.07	<0.07
CEC	cmol(+)/kg	<1	<1	<1	<1
ESP	%	<1	<1	<1	<1



Table 12: Metals and Metalloids - Mt Keith Samples

Sample	Units	Sample 1	Sample 2	Sample 3	Sample 4
Location	-	Site 1	Site 1	Site 2	Site 2
Depth	cm	0 - 20	20 - 40	0 - 20	20 - 40
Arsenic	mg/kg	1.8	1.9	1.3	1.3
Boron	mg/kg	<1	<1	<1	<1
Barium	mg/kg	2.5	2.7	3.0	3.0
Beryllium	mg/kg	<0.5	<0.5	<0.5	<0.5
Cadmium	mg/kg	<0.1	<0.1	<0.1	<0.1
Cobalt	mg/kg	0.7	0.7	<0.5	<0.5
Chromium	mg/kg	75	77	64	59
Copper	mg/kg	2.4	2.6	1.5	1.6
Mercury	mg/kg	<0.01	<0.01	<0.01	<0.01
Manganese	mg/kg	18	22	13	12
Molybdenum	mg/kg	<0.5	<0.5	<0.5	<0.5
Nickel	mg/kg	2.1	2.6	1.3	1.4
Lead	mg/kg	2.2	2.2	1.4	1.3
Antimony	mg/kg	<0.5	<0.5	<0.5	<0.5
Selenium	mg/kg	0.2	0.2	0.2	0.2
Tin	mg/kg	<0.5	<0.5	<0.5	<0.5
Zinc	mg/kg	2.1	2.2	1.5	1.2

#### 4. Conclusions

The physical and chemical properties of sands from Comet Vale (Section 3.1), Jonah Bore (Section 3.2) and Mt Keith (Section 3.3) are sufficiently similar for the same rehabilitation strategies to be applied at each deposit. Characteristics that need to be considered when implementing site rehabilitation include:

- The materials are loose, pale red-brown aeolian sands with very low plant available water capacity.
- Although the sands have a low risk of generating significant amounts of dust, they contain substantial
  amounts of fine to medium sand-sized particles that are easily mobilised by moderate to strong wind
  gusts. The growth of emerging seedlings may be impacted by the associated sand blasting if the area
  is not thoroughly ripped.
- The sands are moderately acidic, with pH values ranging from 5.3 to 5.6. As the soils are comprised mainly of silica particles with very low concentrations of exchangeable aluminium, the acidity levels are unlikely to be a problem for common sand dune species (notably Spinifex triodia) in the arid regions of WA.
- The sands are non-saline and non-sodic.
- Nutrients contents and soil organic matter contents are extremely low. Low PBI and CEC values
  indicate they have very little capacity to retain soluble nutrients applied as soluble fertilisers or
  mineralised organic materials. The very low nutrient status is unlikely to support high densities of plant
  species, and application of slow-release, balanced fertilisers may be beneficial for revegetation of each
  site.
- Heavy metal and metalloid concentrations are exceptionally low and, with the exception of slightly elevated nickel (when compared to DWER contamination threshold values) in the Comet Vale sample, comply with "clean fill" criteria in WA (DWER 2019).

In summary, the soils from all sites have comparable properties, comprising stable, geochemically benign aeolian sands with limited nutritional value for plant growth. Given that local, native plant species are adapted to these conditions, revegetation of disturbed surfaces is expected to occur over time. This is reinforced by the positive performance of areas that have already been rehabilitated by MLG, as demonstrated by rehabilitation performance monitoring reports (Blueprint 2021a, Blueprint 2021b) and general site observations.

This Memorandum has been prepared for MLG Oz Limited only for the purpose set out in and subject to the terms and conditions of its engagement with Blueprint Environmental Strategies Pty Ltd. This Memorandum must be read in its entirety and is subject to all limitations, assumptions and conditions as set out in its engagement and the body of the Memorandum. RPM does not authorise reliance on this Memorandum by any third party except for relevant government agencies, RPM and will not be liable for any loss or damage suffered by a third party relying on this Memorandum.



#### 5. References

Blueprint Environmental Strategies Pty Ltd (Blueprint) (2021a). *Eight Mile Rock Hole Project, Rehabilitation Performance Assessment.* An unpublished report prepared for MLG Oz Limited.

Blueprint Environmental Strategies Pty Ltd (Blueprint) (2021b). *Jonah Bore Project, Rehabilitation Performance Assessment.* An unpublished report prepared for MLG Oz Limited.

DWER (2019). Landfill Waste and Classification Definitions 1996 (as amended 2019). Department of Water and Environmental Regulation (DWER). December 2019.

Smith, KS and Huyck, HO (1999). An Overview of the Abundance, Relative Mobility, Bioavailability, and Human Toxicity of Metals. Reviews in Economic Geology. Volume 6, Chapter 2.

APPENDIX 2: FLORA AND VEGETATION SURVEY (20	18)

# RECONNAISSANCE FLORA AND VEGETATION SURVEY

of the

## **Comet Vale Project**

**Prepared for** 

MLG Oz Pty. Ltd.



Prepared by
Goldfields Landcare Services
August 2018

#### **TABLE OF CONTENTS**

		Page
1.	<u>SUMMARY</u>	6
2.	INTRODUCTION	7
	2.1 Location	
	2.2 Climate	
	2.3 Land Systems	
	2.4 Vegetation	
	2.5 Rare and Priority Flora  2.6 Threatened Flora Species and Feel spice! Communities	
	2.6 Threatened Flora Species and Ecological Communities	
3.	OBJECTIVES.	11
	3.1 Background Research	
	3.2 Reconnaissance Survey	
4.	METHODS	15
	4.1 Definitions of Survey Limitations	
	4.2 Survey Limitations	
	•	
<b>5.</b>	<u>RESULTS</u>	20
	5.1 Flora	
	5.2 Conservation Status of the Flora	
	5.3 Vegetation	
	5.4 Condition of the Plant Communities	
6.	<u>DISCUSSION</u>	66
_		
7.	RECOMMENDATIONS	<b>.6</b> 7
8.	LIST OF PARTICIPANTS	67
Λ	DEDEDENCES	(0
9.	REFERENCES.	08
	PLATES	
Pl	late 1: Area of Potential Ecological Significance	25
Pl	late 2: Area 1 Sand Dune Shrubland (SDSH)	27
Pl	late 3: Area 1 Sand Plain-Gum Stratum (SAGS) Variety A	28
P1	late 4: Area 1 Sand Sheet/Dune/Lunette (SAGS) Variety B	29
	late 5: Area 1 Sandplain Acacia Shrubland (SACS)	
<b>P</b> 1	late 6: Area 1 Frankenia Low Shrublands (FRAN)	31

## **TABLE OF CONTENTS (continued)**

### PLATES (continued)

Plate 7: Area I Greenstone Hill (non-halophytic) Eucalypt Woodland (GNE)	<b>W</b> )32
Plate 8: Area 2 Sand Dune Shrubland (SDSH)	34
Plate 9: Area 2 Mulga Wanderrie Grass Shrublands (MUWA)	35
Plate 10: Area 2 Sand Plain-Gum Stratum (SAGS)	36
Plate 11: Area 2 Sandplain Acacia Shrubland (SACS)	37
Plate 12: Alyxia tetanifolia (P3)	40
Plate 13: Alyxia tetanifolia flower	41
Plate 14: Eucalyptus jutsonii subsp. jutsonii (P4)	44
Plate 15: Eucalyptus jutsonii subsp. jutsonii flower	45
Plate 16: Homalocalyx grandiflorus (P3)	47
Plate 17: Homalocalyx grandiflorus flower	48
Plate 18: Grevillea secunda (P4)	51
Plate 19: Grevillea secunda flower	52
Plate 20: Newcastelia insignis (P2)	54
Plate 21: Acacia eremophila var. variabilis (P3)	57
Plate 22: Acacia eremophila var. variabilis pods	58
Plate 23: Persoonia leucopogon (P1) pods	60
Plate 24: Thryptomene eremaea (P2)	62
Plate 25: Hysterobaeckea ochropetala subsp. cometes (P3)	64
TABLES	
Table 1: TEC and PEC nearest the survey area	14
Table 2: Survey Limitations	17
	0 1 0 0

## **TABLE OF CONTENTS (continued)**

#### **FIGURES**

Map 1: Location Map	.8
Map 2: Comet Vale Project Survey Areas	.9
Map 3: Survey Tracks, Southern area1	8
Map 4: Survey Tracks, Northern Area1	9
Map 5: Comet Vale Project Area 1 Vegetation Map2	26
Map 6: Comet Vale Project Area 2 Vegetation Map	33
Map 7: Alyxia tetanifolia ( <b>P3</b> ) Distribution Area 1	12
Map 8: Alyxia tetanifolia ( <b>P3</b> ) Distribution Area 2	13
Map 9: Eucalyptus jutsonii subsp. jutsonii Distribution Area 1	46
Map 10: Homalocalyx grandiflorus (P3) Distribution Area 1	49
Map 11: Homalocalyx grandiflorus (P3) Distribution Area 2	50
Map 12: Grevillea secunda (P4) Distribution Area 1	53
Map 13: Newcastelia insignis (P2) Distribution Area 1	55
Map 14: Newcastelia insignis ( <b>P2</b> ) Distribution Area 2	56
Map 15: Acacia eremophila var. variabilis (P3) Distribution Area 1	59
Map 16: Persoonia leucopogon (P1) Distribution Area 1	61
Map 17: Thryptomene eremaea ( <b>P2</b> ) Distribution Area 2	63
Map 18: <i>Hysterobaeckea ochropetala</i> subsp. <i>cometes</i> ( <b>P3</b> ) Distribution Area 2	65

#### **APPENDICES**

- A1: Conservation Codes for Western Australian Flora and Fauna (Department of Parks and Wildlife, 2015)
- A2: Definition of Threatened Flora Species (Environment Protection and Biodiversity Conservation Act 1999 (Commonwealth))

#### **TABLE OF CONTENTS (continued)**

#### **APPENDICES** (continued)

- A3: Definitions and Criteria of Threatened Ecological Communities (Department of Environment and Conservation 2013)
- A4: Definitions and Criteria for Priority Ecological Communities (Department of Environment and Conservation 2013)
- B: Vegetation Condition Scale (Kieghery 1994, Trudgen 1998))
- C: Vegetation Classification System (Modified Muir 1977)
- D: Species of Conservation Significance recorded from the Department of Biodiversity, Conservation and Attractions data search. July 2017
- E: Plant Species List by Vegetation Type

#### 1. **SUMMARY**

Goldfields Landcare Services was initially contracted by MLG Oz Pty. Ltd. to conduct a Level 1 Flora and Vegetation Survey over two areas, (Area 1 and Area 2), covering approximately 374 Ha on their Exploration Lease E 29/742, located approximately 21 kilometres southeast of Menzies. Subsequently an additional 138 Ha was surveyed within Unoccupied Crown Land adjacent to Area 1 for a total surveyed area of 512 Ha.

The field survey was carried out between 20.05.17 and 29.07.18.

One hundred and seventy-four vascular plant species have been recorded from within the survey areas. The most prevalent family was *Fabaceae* with 31 species.

No plant species gazetted as "Threatened" pursuant to Part 2 of the Biodiversity Conservation Act 2016 Western Australia (W A) (The Conservation Codes for Western Australian Flora and Fauna) and no plant species listed as "Critically Endangered" under the Environment Protection and Biodiversity Conservation Act 1999 (EPBC Act 1999, Commonwealth) have been recorded within the surveyed areas.

Seven plant species of conservation significance were recorded within the survey areas: Persoonia leucopogon (P1); Newcastelia insignis (P2); Acacia eremophila var. variabilis (P3); Alyxia tetanifolia (P3); Homalocalyx grandiflorus (P3); Eucalyptus jutsonii subsp. jutsonii (P4) and Grevillea secunda (P4).

Two more species of conservation significance were located just outside one of the survey areas: *Thryptomene eremaea* (P2) and *Hysterobaeckea ochropetala* subsp. *cometes* (P3).

No Threatened Ecological Communities (TEC) or Priority Environmental Communities (PEC) were encountered during the survey.

One area of potential ecological significance was recorded.

No non-native introduced species were recorded within the survey areas.

Six vegetation types were recorded and described within the survey area.

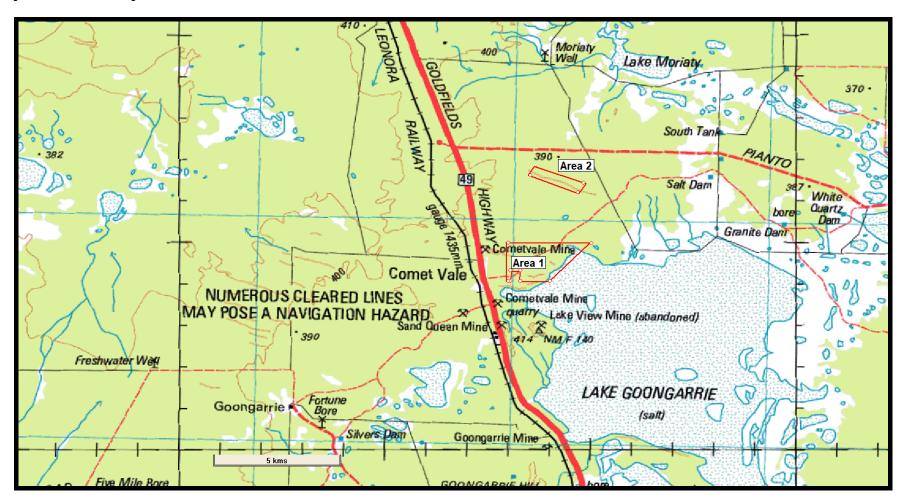
The vegetation condition was rated as "Good" based on the Vegetation Condition Scale adapted from Keighery (1994) and Trudgen (1998) (Appendix B).

#### 2. INTRODUCTION

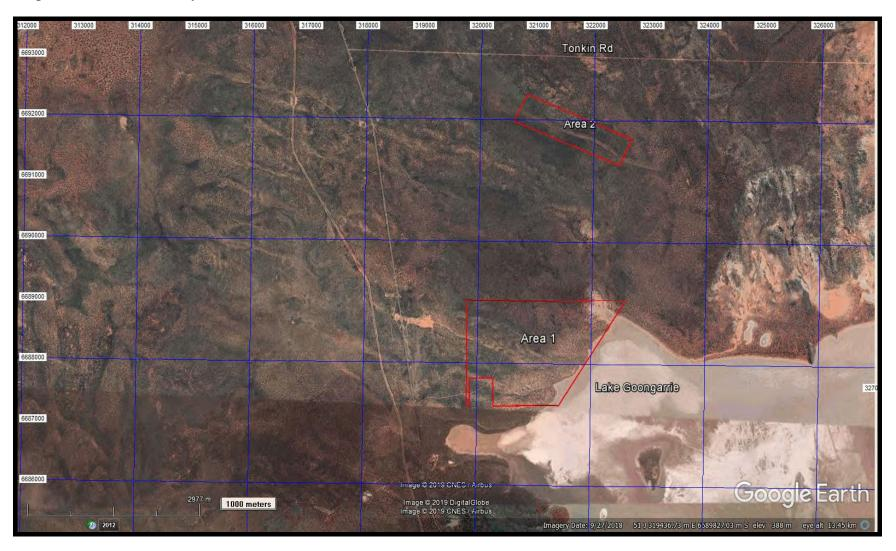
#### 2.1 Location

The two areas surveyed are located approximately 24 and 27 kilometres south-east of Menzies; 1.3 kilometres north-east of the old Comet Vale townsite and 0.9 kilometres east of the Goldfields Highway. Approximately 73% of the areas lie within Exploration Lease E 29/742 and 23% within Unoccupied Crown Land.

Map 1: Location Map



**Map 2: Comet Vale Survey Areas** 



#### 2.2 Climate

Beard described the climate of the Murchison Region, (Austin Botanical District) in <u>Plant Life of Western Australia</u>, within which the survey area lies, as "Arid with summer and winter rains; annual precipitation 200 mm". (Beard 1990, p. 186)

The nearest Bureau of Meteorology weather station is located at Menzies which lies approximately 23 kilometres north-north-west of the survey area.

Records from the station for 104 years from 1896 to 2017 show that the mean annual rainfall is 254 mm with almost 80% of that normally falling within the eight months of January to August. The wettest month is February with a mean of 32.2 mm, while the means for the remaining seven months range from 19.7 to 27.6 mm.

The four months of September to December receive a combined total of just 52 mm constituting 20% of the annual total.

For 94 years from 1898 to 1995 the mean annual maximum temperature was 26.3° C and the mean annual minimum temperature was 12.6° C (Bureau of Meteorology 2017).

#### 2.3 Land Systems

The surveyed areas lie within the Eastern Murchison (MUR01) sub-region of the Murchison (MUR) region as classified under the Interim Biogeographic Regionalisation of Australia (IBRA) Version 7.

In the WA Department of Agriculture's <u>Technical Bulletin</u>, No 87 An inventory and <u>condition survey of the north-eastern Goldfields</u>, Western Australia, authors H. Pringle *et.al*. describe land systems according to their topography, soils and vegetation. The 1: 250 000 scale map of the land systems accompanying the report shows the areas surveyed for this project lie almost entirely within the Marmion Land System with a portion of lake edge lying within the Carnegie Land System.

These land systems are described as follows:

"Marmion Land System: Extensive gently undulating sand plains (mixed spinifex, acacia, heath and mallees).

"Carnegie Land System: Salt lakes with fringing saline flats and dunes."

#### 2.4 Vegetation

Technical Bulletin No. 87 identifies six different landform units which may exist within the Marmion Land System and ten within the Carnegie Land System.

Each landform unit hosts a number of different vegetation types.

#### 2.5 Rare and Priority Flora

In WA, under the *Wildlife Conservation Act 1950* all plants are protected. Some, which are under threat of extinction, are classified as Threatened Species. Others which are either under consideration to be declared as Threatened Species or still require monitoring are classified as Priority Flora species. The definitions of the five different classifications of Priority Species and that of Threatened Species and Presumed Extinct Species are shown in Appendix A1.

#### 2.6 Threatened Flora Species and Ecological Communities

Listed threatened species and ecological communities are recognized as a matter of national environmental significance. Consequently, any action that is likely to have a significant impact on listed threatened species and ecological communities under the *Environment Protection and Biodiversity Conservation Act 1999* (Commonwealth) must be referred to the Minister and undergo an environmental assessment and approval process. (Department of the Environment and Energy) The different categories of threatened species and threatened ecological communities and their respective definitions are shown in Appendices A2 and A3.

#### 3. OBJECTIVES

Goldfields Landcare Services was contracted by MLG Oz Pty. Ltd. to conduct a Level 1 Flora and Vegetation Survey over two areas covering approximately 512 Ha on their Exploration Lease E 29/742, located approximately 21 kilometres southeast of Menzies at its closest point, as part of the company's assessment of a potential sand mining operation.

The Flora and Vegetation survey was conducted in compliance with EPA Technical Guidance Statement, December 2016, guidelines.

#### 3.1 Background Research

The purpose is to gather background information on the target area (usually at the locality scale). This involves a search of available sources of literature, data and map-based information.

#### **Threatened and Priority Flora**

• A database search for Rare and Priority Flora possibly occurring within 40 kilometres of the survey area was carried out by the W.A. Department of Biodiversity, Conservation and Attractions (DBCA) on 16.10.2017, (Ref. No. 31-1017FL). Thirty-three plant species classified as Threatened or Priority species were recorded from the DBCA search.

The W.A. DBCA Threatened and Priority Flora Database (TPFL) contained five species, the WA Herbarium Database (WAHerb) contained 18 and the Threatened and Priority Flora Species List (TPList) contained 26, however some species occurred in more than one of the searches resulting in a total of 33 Threatened or Priority species being recorded:

One species was listed as Declared Rare Flora (Threatened).

Seven species were listed as Priority 1.

Five species were listed as Priority 2.

Seventeen species were listed as Priority 3.

Three species were listed as Priority 4.

 The search results were crosschecked against the results of a search of the Environment Protection and Biodiversity Conservation Act 1999 (EPBC Act) List of Threatened Flora.

One species (*Eucalyptus crucis* subsp. *crucis*) is listed as Declared Rare Flora in the W.A. Department of Biodiversity, Conservation and Attractions (DBCA) search and is listed as Vulnerable in the EPBC list.

One species (*Tecticornia flabelliformis*) listed as P1 in the DBCA list is listed as Vulnerable in the EPBC list.

One species (*Eliocharis papillosa*) listed as P3 in the DBCA list is listed as Vulnerable in the EPBC list.

• A DBCA NatureMap Species Report was created online on 15.05.2017 covering an area with a 40-km radius from the centre of the survey area which revealed 17 priority plant species occurring within it.

One species were listed as Priority 1

Three species were listed as Priority 2

Seven species were listed as Priority 3

Three species were listed as <u>Priority 4:</u> (See Appendix D)

All of these species also appeared in the DBCA searches resulting in a total of 33 Priority species identified from four searches, potentially occurring in the area.

• A Protected Matters Report was generated from the Department of Environment and Energy's online search facility on 19.03.18. The report provides general guidance on matters of national environmental significance and other matters protected by the Environment Protection and Biodiversity Conservation Act (EPBC). The search covered an area of approximately 945 square kilometres surrounding the two areas surveyed and listed three plant species as Threatened, which may occur within that area or whose habitat may occur in that area, they are:

*Eliocharis papillosa* listed as Vulnerable - species or species habitat known to occur within area.

Gastrolobium graniticum listed as Endangered - species or species habitat likely to occur within area.

*Ricinocarpos brevis* listed as Endangered – species or species habitat may occur within area.

Detailed EPBC Act conservation category definitions are shown in appendix A2.

The above report also lists two invasive plant species that may occur within the search area:

Carrichtera annua (Ward's Weed) – species or species habitat may occur within area.

Cenchrus ciliaris (Buffel-grass) – species or species habitat may occur within area.

• One additional Priority species sampled on site, Grevillea secunda, was subsequently identified as a Priority 4 species from the Florabase website although it did not appear on any of the above lists.

#### **Threatened and Priority Communities**

A search on DBCA's online list of Threatened Ecological Communities (TEC) revealed that none were listed within 300 kilometres of the survey area.

DBCA's list of Priority Ecological Communities (PEC) shows the nearest PEC is the Priority 1 classified area which is described as "Banded Ironstone Hills with *Dryandra arborea* on Unallocated Crown Land in excellent condition north west Menzies area." This PEC is over 60 kilometres north west of the survey area at its nearest point.

The Australian Government Department of Environment and Energy's List of Threatened Ecological Communities viewed online, shows that the TEC nearest the survey area is that of the "Eucalypt Woodlands of the Western Australian Wheatbelt" which is classified as Critically Endangered.

At its nearest point, the boundary of this TEC lies approximately 200 kilometres south west of the survey area.

Table 1: TEC And PEC Nearest The Survey Area

Community Name	Status
Eucalypt Woodlands of the Western	Critically Endangered
Australian Wheatbelt (TEC)	
Banded Ironstone Hills with Dryandra	P1
arborea (PEC)	

#### 3.2 Reconnaissance survey

The purposes of a Level 1 Flora and Vegetation Survey are:

- i) to verify the accuracy of the background study;
- ii) to further delineate and characterize the flora and the range of vegetation units present in the target area; and
- iii) to identify potential impacts.

This involves a target area visit by suitably qualified personnel to undertake selective, low intensity sampling of the flora and vegetation, and to produce maps of vegetation units and vegetation condition at an appropriate scale. (Environmental Protection Authority Technical Guidance Statement, Dec. 2016)

#### 4. <u>METHODS</u>

Fieldwork was undertaken between the 4<sup>th</sup> October 2017 and 29 July 2018 to conduct quadrat surveys at selected locations which were identified on the Google Earth image of the area as being representative of the different vegetation types, and to record and collect plant samples.

Landform units and their component elements were identified from the WA Department of Agriculture's <u>Technical Bulletin</u>, No 87 An inventory and condition <u>survey of the north-eastern Goldfields</u>, <u>Western Australia</u>, Pringle *et.al*. Vegetation types were interpreted from quadrat surveys and defined on a Google Earth image.

The survey areas were accessed from an existing track running north east from the Goldfields Highway to Pianto/Tonkin road and from fence line tracks. Traverses were conducted on foot within the survey areas.

Twenty quadrat surveys were conducted within the survey areas.

Each 20m x 20m quadrat survey recorded descriptions of: Landscape, Surface, Rock Type, Soils, Overall Vegetation Type, Fire Age, Condition/Disturbances, Vegetation Stratum Height, Total Percentage Cover and Dominant Species from which a vegetation description was deduced using the Vegetation Classification System shown at Appendix C. A list of species together with their height and percentage cover was also recorded.

Plant species were recorded or sampled, and locations were recorded using a Garmin GPSmap76csx device. Photographs were taken in each of the four cardinal directions and of the ground from the centre of the quadrat +/- 2m. Opportunistic samples, notes, photographs and GPS coordinates were also taken to aid the mapping and reporting.

Specimens collected in the field were subsequently identified using appropriate text references, plant keys and web sites.

Nine specimens were sent to the WA Herbarium for identification, four of which were confirmed to be Priority species, namely, *Persoonia leucopogon* (P1), *Thryptomene eremaea* (P2), *Acacia eremophila* var *variabilis* (P3), and *Grevillea secunda* (P4).

#### 4.1 Definitions of Survey Limitations

According to the EPA Guidance Statement June 2016 for Terrestrial Flora and Vegetation Surveys for Environmental Impact Assessment in Western Australia, flora and vegetation surveys may be limited by the following:

- sources of information and availability of contextual information (i.e. pre-existing background versus new material);
- the scope (i.e. what life forms, etc., were sampled);
- Proportion of flora collected and identified (based on sampling, timing and intensity);
- completeness and further work which might be needed (e.g. was the relevant area fully surveyed);
- mapping reliability;
- timing, weather, season, cycle;
- disturbances (fire, flood, accidental human intervention etc.);
- intensity (in retrospect, was the intensity adequate);
- resources;
- access problems; and
- experience levels (e.g. degree of expertise in plant identification to taxon level).

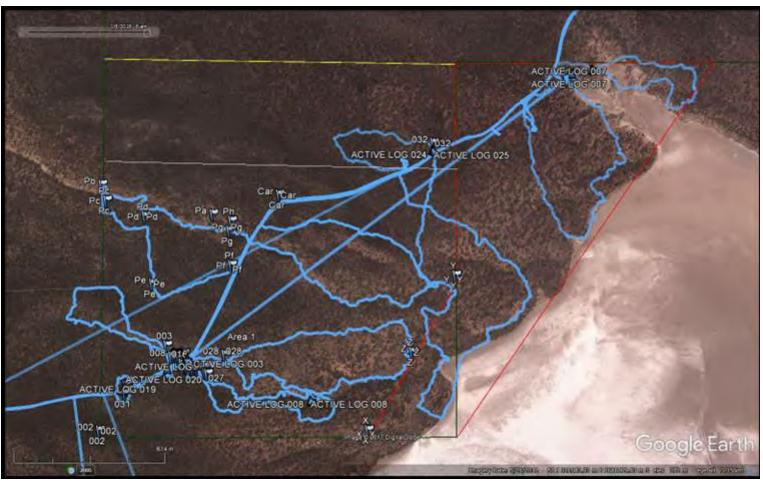
An assessment of these aspects is detailed in the table below:

## **4.2 Survey Limitations**

**TABLE 2: Survey Limitations** 

ASPECT	CONSTRAINT	COMMENT
Sources and availability of contextual information	No	The WA Department of Agriculture's  Technical Bulletin, No. 87 An inventory and condition survey of the north-eastern Goldfields, Western Australia, provides extensive reference material for the area.
Scope	No	The survey was detailed and covered all aspects of flora and vegetation assessment.
Proportion of flora collected and identified	No	Traverses covered the six vegetation types encountered. Sampling was detailed and identification to species level was 100% complete.
Completeness	No	Twenty quadrat surveys and extensive foot traverses deemed sufficient.
Mapping reliability	No	Detail considered adequate for this level of survey in this region.
Timing	No	September -November is recommended timing for this region. Oct-Jan deemed adequate.
Disturbances	No	No impediments encountered.
Intensity	No	Survey intensity considered to be adequate.
Resources	No	Resources were adequate with 19-person days devoted to botanical survey work.
Access Problems	Yes	Project completion was delayed by five months being the time taken by Dept of Planning Lands and Heritage to issue permit to conduct survey on 136 Ha of Unoccupied Crown Land. Physical access was via 4WD on existing tracks and by foot.
Experience Levels	No	Personnel have extensive field experience in the Eastern and North-Eastern Goldfields and Murchison Region.

Map 3: Survey Tracks, Southern area



Key: tracks

Map 4: Survey Tracks, Northern area



Key: tracks

#### 5. RESULTS

#### 5.1 Flora

Twenty quadrats, each 20m x 20m were surveyed.

A total of 161 separate plant specimens (including duplicates) were collected from within the survey areas.

One hundred and seventy-four different species, including sub-species and varieties have been identified from 31 families and 87 genera.

The most abundant genera were *Acacia* with 23 species followed by *Eremophila* with 10, and *Eucalyptus* and *Grevillea* with ten species each. A complete list of species recorded is shown in the attached Appendix E.

No non-native introduced species were recorded within the survey areas.

Seven plant species of conservation significance were recorded within the two survey areas and two species from just outside the northern area. They are: *Persoonia leucopogon* (P1); *Newcastelia insignis* (P2); *Thryptomene eremaea* (P2); *Acacia eremophila* var. *variabilis* (P3); *Alyxia tetanifolia* (P3); *Homalocalyx grandiflorus* (P3) *Hysterobaeckea ochropetala* subsp *cometes* (P3); *Eucalyptus jutsonii* subsp. *jutsonii* (P4) and *Grevillea secunda* (P4). (See Maps 5-16)

#### 5.2 Conservation Status of the Flora

No plant species gazetted as Declared Rare Flora pursuant to subsection (2) of section 23F of the *Wildlife Conservation Act 1950* (WA) and no species listed as Threatened pursuant to the List of Threatened Flora of the *Environment Protection and Biodiversity Conservation Act 1999* (Commonwealth) (Department of Environment and Energy) were recorded from within the survey area.

A search was carried out of DBCA's Threatened and Priority Ecological Communities online database and revealed that there are no known occurrences of Threatened Ecological Communities (TEC's) recorded within 300 kilometres of the survey area.

The list of Priority Ecological Communities (PEC) was viewed online in the DBCA's database with the nearest recorded being the Banded Ironstone Formations located approximately 60 kilometres north west of the survey area.

No TEC or PEC were encountered during the survey.

#### 5.3 Vegetation

The Vegetation types described below occur within different landforms, which, in turn, occur within different land systems as described below:

#### **Land Systems**

As mentioned in Section 2.4 above, two land systems were identified during the background research from the Department of Agriculture's Technical Bulletin 87 which covered the survey areas:

"Marmion Land System: Extensive gently undulating sand plains (mixed spinifex, acacia, heath and mallees)."

"Carnegie Land System: Salt lakes with fringing saline flats and dunes."

An additional land system, "Yilgangi", was found during the survey to be represented in a relatively small area (< 8 Ha), fringing the north western corner of Lake Goongarrie, which was not identified on the 1:250 000 scale map accompanying the bulletin, possibly due to the fact that it would have been too small to depict at that scale.

The <u>Yilgangi Land System</u> is described as: "Low breakaways with saline, gravelly lower plains, supporting predominantly halophytic low shrublands."

.

#### **Landforms**

Six different **landform units** may occur within the Marmion Land System, eight within the Yilgangi Land System and ten within the Carnegie Land System.

#### **Marmion Land System Landforms:**

Three of the six Landform units were identified within the Marmion Land System:

**Unit 1-Sand sheet** – gently undulating sandplain. The vegetation was described as: "Scattered to moderately close acacia tall shrubland with occasional small mallees, a heath stratum, and spinifex and wanderrie grasses, each occasionally dominant."

Unit 5-Dunes – occasional low (<10m) dunes occurring in the more extensive areas of Unit 1. The vegetation was described as: "Variable, often moderately close tall shrublands consisting of acacias, mallees, *Callitris collumelaris* (native pine), *Grevillea* spp. *Hakea* spp. with a heath stratum and spinifex."

**Unit 6** – Narrow drainage tracts- occasional narrow (<500 m wide), linear zones receiving concentrated run-on from Unit 2. The vegetation was described as: "Close *Acacia aneura* tall shrublands, understory may contain heath species, hardpan low shrubs, and wanderrie grasses."

Although Unit 2, referred to above, barely encroached into the survey area, its influence in providing run-off, together with a lower elevation in the landscape, provide the conditions and vegetation consistent with that described in Unit 6.

Unit 2 was described as, "Stripped surfaces – exfoliating low (5 m) outcrops of granite with narrow fringing plains."

#### **Carnegie Land System Landforms**

Of the ten different Landform units which may occur in the Carnegie Land System, two were identified:

Unit 1- Lake beds – lake floors. Unvegetated.

Unit 3- Saline plains- level to gently undulating highly saline lower plains and drainage zones. The vegetation was described as: "Scattered to moderately close low shrublands, usually *Halosarcia* spp. (samphire) but also *Frankenia* spp. (frankenia)."

#### **Yilgangi Land System Landforms**

One of the eight Landform units possibly occurring within the Yilgangi Land System was mapped:

Unit 1- Breakaways – narrow, stripped, lateritised surfaces above escarpments (generally < 10 m high), with stony scree slopes. The vegetation was described as:

"Scattered eucalypt woodland in the south... [of the Technical Bulletin No 87-survey area] Scattered mixed shrublands... elsewhere."

#### **Vegetation Types**

#### **Marmion Land System Vegetation Types**

Occurring within the **Sand sheet landform**, the Vegetation Type classification of **Sandplain spinifex hummock grassland (SASP)** described in Technical Bulletin No.87 covers a number of different sub-types; typically determined by the depth of the underlying sand and the dominance of Spinifex and represented by their upper strata, including Mallees and Mulga

Two of these sub-types were identified and mapped within both surveyed areas:

- Sandplain -gum stratum SAGS (Variety A and Variety B)
- Sand dune shrubland SDSH

One other vegetation type occurring within the **Sand sheet landform** was also prominent in both areas;

• Sandplain acacia shrublands - SACS

This vegetation type differed from the first two mentioned above most notably by the absence of Spinifex.

• Mulga grassy wanderrie shrublands – MUWA

#### **Carnegie Land System Vegetation Types**

The south-eastern corner of survey Area 1 encroaches on a salt lake, Lake Goongarrie.

One Vegetation Type was mapped within this land system: **Frankenia low shrublands** – **FRAN.** Although it is recognised that a similar vegetation type, Samphire low shrublands (SAMP) predominated in some sections of the lake edge it was not differentiated in the mapping at the scale of approximately 1:8000.

#### **Yilgangi Land System Vegetation Type**

A small area of breakaways with stony foot slopes occurs on the north-western corner of Lake Goongarrie which is considered to be a landform described as

occurring within the Yilgangi Land System. It appears to be an extension of the Yilgangi Land System that has been shown on the 1:250 000 map accompanying Technical Bulletin 87 as occurring approximately 2.5 kilometres to the east.

The Landform unit is described in Technical Bulletin 87 as:" Breakaways-narrow stripped, lateritised surfaces above escarpments (generally < 10 m high), with stony scree slopes."

Within this Landform unit, one Vegetation Type was identified and mapped:

• Greenstone hill (non - halophytic) eucalypt woodlands- GNEW

#### **Area of Potential Ecological Significance**

At one point in Survey Area 1 (51J 322017 m E; 6688833 m S) the three different Land Systems described above, converge.



Plate 1: Showing confluence of sand sheet shrubs within the Marmion Land System, with blackbutt gums on breakaways within Yilgangi Land System and samphire on lake edge within Carnegie Land System.

Although relatively small this portion of the Yilgangi Land System designated as Greenstone hill (non - halophytic) eucalypt woodlands, GNEW is of ecological significance. By virtue of its convergence at one point with the other two much larger land systems identified, it creates an area rich in species and relatively high biological diversity.

Examples of the various vegetation types identified and mapped within the two survey areas follow.

**Map 5: Comet Vale Project Area 1 Vegetation Map** 
































































P



Page 52 | 86








P
















#### **5.4 Condition of the Plant Communities**

Based on the vegetation condition scale adapted from Kieghery (1994) and Trudgen (1998) (Appendix B) the condition of the vegetation within the areas surveyed was "Good".

# 6. **DISCUSSION**

A total of 174 species (including sub-species and varieties) from 31 families and 87 genera were recorded in the survey area. The most prevalent families recorded were *Fabaceae* with 31 species, *Myrtaceae with 24* and *Proteaceae* with 14 species. (Appendix E)

In the area surveyed:

- No plant species gazetted as Threatened or Declared Rare Flora pursuant to subsection (2) of section 23F of the *Wildlife Conservation Act 1950* (WA) was recorded.
- No plant species listed as Threatened pursuant to Schedule 1 of the *Environment Protection and Biodiversity Conservation Act 1999* (Commonwealth) (Department of Sustainability, Water, Population and Community) was recorded.
- Nine species listed as a Priority species by the Department of Biodiversity Conservation and Attractions (2018) were recorded: *Persoonia leucopogon* (P1), *Newcastelia insignis* (P2), *Thryptomene eremaea* (P2), *Acacia eremophila* var. *variabilis* (P3), *Alyxia tetanifolia* (P3), *Homalocalyx grandiflorus* (P3), *Hysterobaeckea ochropetala* subsp. *cometes* (P3), *Eucalyptus jutsonii* subsp. *jutsonii* (P4) and *Grevillea secunda* (P4).
- No Threatened Ecological Communities listed by the Department of Parks and Wildlife (2017) were recorded.
- No Priority Ecological Communities listed by the Department of Parks and Wildlife (2017) were recorded.
- No Threatened Ecological Communities listed by the Australian Government Department of Environment and Energy were identified.
- One area of potentially high ecological significance was located as described in Section 5.3 of this report.

# 7. **RECOMMENDATIONS**

The following recommendations are made to protect and enhance the conservation and botanical values in the Comet Vale Project area:

- Ground disturbance and clearing of vegetation should be limited to that which is essential for the development of the project.
- If this project is to proceed and disturbance to the Priority Flora identified is unavoidable, an application to impact Priority Flora should be submitted to the Regional DBCA office.
- Retain and stockpile cleared vegetation for use in the later rehabilitation of disturbed areas.
- Where possible, maintain existing drainage systems, e.g. do not allow roads etc. to disrupt or divert historic flow patterns.
- Apply weed control measures.

## 8. PARTICIPANTS

Mr Phil Stanley Dip Cart; Dip Hort and Ms Paula Pavlovic BA, MA of Goldfields Landcare Services carried out the survey work, plant identification, mapping and report preparation for this project. Licenses for Scientific or Other Prescribed Purposes Numbers: SL012108 and SL012109.

## 9. REFERENCES

Beard, J.S. (1990). Plant Life of Western Australia. Kenthurst, NSW: Kangaroo Press.

Bell, Una. <u>Common Native Grasses of Southwest WA</u>. Perth: Department of Environment and Conservation, 2008.

Blackall, W.E. and Grieve, B.J. <u>How to Know Western Australian Wildflowers, Part 1.</u> Perth: University of Western Australia, 1988.

Blackall, W.E. and Grieve, B.J. <u>How to Know Western Australian Wildflowers, Part IIIA</u>. Perth: University of Western Australia, 1980.

Blackall, W.E. and Grieve, B.J. <u>How to Know Western Australian Wildflowers, Part IIIB</u>. Perth: University of Western Australia, 1981.

Blackall, W.E. and Grieve, B.J. <u>How to Know Western Australian Wildflowers, Part IV.</u> Perth: University of Western Australia, 1982.

Brooker, M.I.H. and D.A. Kleinig (2001). <u>Field Guide to Eucalypts, South-western and Southern Australia Volume 2, Second Edition.</u> Melbourne: Bloomings Books.

Bureau of Meteorology. Climate Statistics for Australian Locations. <a href="http://reg.bom.gov.au/climate/averages/tables/cw">http://reg.bom.gov.au/climate/averages/tables/cw</a> 003093.shtml Retrieved July 2017.

Chinnock, R.J. Eremophila and allied genera. Sydney: Rosenberg Publishing Pty Ltd, 2007

Debenham, C. The Language of Botany. The Society for Growing Australian Plants.

Datson, Bindy. <u>Samphires in Western Australia.</u> Perth: Department of Conservation and Land Management, 2002.

Department of Agriculture. <u>Technical Bulletin No 87</u>, <u>An inventory and condition survey of the north-eastern Goldfields</u>, <u>Western Australia</u>. South Perth, 1994.

Department of Agriculture and Food. <a href="https://www.agric.wa.gov.au/declared-plants/decla

Department of Mines, Industry Regulation and Safety. <a href="http://www.dmp.wa.gov.au">http://www.dmp.wa.gov.au</a>. Retrieved July 2017.

Department of Biodiversity, Conservation and Attractions Definitions of Conservation Codes. <a href="https://www.dpaw.wa.gov.au/images/documents/plants-animals/threatened-species/Listings/conservation">https://www.dpaw.wa.gov.au/images/documents/plants-animals/threatened-species/Listings/conservation</a> code definitions.pdf, 2015. Retrieved July 2017.

Department of Biodiversity, Conservation and Attractions Definitions of Threatened and Priority Ecological Communities. https://www.dpaw.wa.gov.au/images/plants-

#### animals/threatened-

species/definitions categories and criteria for threatened and priority ecological communities.pdf, 2013. Retrieved July 2017.

Department of Environment and Energy. <a href="http://www.environment.gov.au/cgibin/sprat/public/publiclookupcommunities.pl">http://www.environment.gov.au/cgibin/sprat/public/publiclookupcommunities.pl</a>. Retrieved July 2017.

Department of the Environment and Energy. *Environment Protection and Biodiversity Conservation Act 1999*. (Commonwealth) <a href="http://www.environment.gov.au/epbc">http://www.environment.gov.au/epbc</a> Retrieved July 2017.

Flora Base, Western Australia Herbarium online resource. <a href="https://florabase.dpaw.wa.gov.au/">https://florabase.dpaw.wa.gov.au/</a>, Retrieved May to July 2017.

Grieve, B.J. <u>How to Know Western Australian Wildflowers, Part 2, Second Edition</u>. Perth: University of Western Australia, 1998

Google Earth image. Retrieved October 2017 to August 2018.

Maslin, Bruce R. and Reid, Jordan E. "A Taxonomic Revision of Mulga (Acacia Aneura and its Close Relatives: Fabaceae) in Western Australia." <u>Nuytsia</u> 22 (2012): 129-294.

Mitchell, A.A. and D.G. Wilcox. <u>Arid Shrubland Plants.</u> Nedlands: Department of Agriculture, 1994.

Technical Guidance, Flora and Vegetation Surveys for Environmental Impact Assessment. <a href="http://www.epa.wa.gov.au/sites/default/files/Policies\_and\_Guidance/EPA%20Technical%20">http://www.epa.wa.gov.au/sites/default/files/Policies\_and\_Guidance/EPA%20Technical%20</a> Guidance%20-%20Flora%20and%20Vegetation%20survey Dec13.pdf. Retrieved July 2018.

"Wattle, Acacias of Australia." CD-ROM. ABRS and CALM. 2001.

Wildlife Conservation Act of 1950 (Government of Western Australia).

World Wide Wattle. (www.worldwidewattle.com) Retrieved May to August 2017

**Appendix A1:** Conservation Codes for Western Australian Flora and Fauna (Department of Biodiversity, Conservation and Attractions, 2016)

Specially protected	Description
fauna and flora Code	
	Threatened species
Т	Published as Specially Protected under the Wildlife Conservation Act 1950, and listed under Schedules 1 to 4 of the Wildlife Conservation (Specially Protected Fauna) Notice for Threatened Fauna and Wildlife Conservation (Rare Flora) Notice for Threatened Flora (which may also be referred to as Declared Rare Flora). Threatened fauna is that subset of 'Specially Protected Fauna' declared to be 'likely to become extinct' pursuant to section 14(4) of the Wildlife Conservation Act. Threatened flora is flora that has been declared to be 'likely to become extinct or is rare, or otherwise in need of special protection', pursuant to section 23F(2) of the Wildlife Conservation Act. The assessment of the conservation status of these species is based on their national extent and ranked according to their level of threat using IUCN Red List categories and criteria as detailed below.
	Critically endangered species
CR	Threatened species considered to be facing an extremely high risk of extinction in the wild. Published as Specially Protected under the Wildlife Conservation Act 1950, in Schedule 1 of the Wildlife Conservation (Specially Protected Fauna) Notice for Threatened Fauna and Wildlife Conservation (Rare Flora) Notice for Threatened Flora.
	Endangered species
EN	Threatened species considered to be facing a very high risk of extinction in the wild. Published as Specially Protected under the Wildlife Conservation Act 1950, in Schedule 2 of the Wildlife Conservation (Specially Protected Fauna) Notice for Threatened Fauna and Wildlife Conservation (Rare Flora) Notice for Threatened Flora.
	Vulnerable species
VU	Threatened species considered to be facing a high risk of extinction in the wild. Published as Specially Protected under the Wildlife Conservation Act 1950, in Schedule 3 of the Wildlife Conservation (Specially Protected Fauna) Notice for Threatened Fauna and Wildlife Conservation (Rare Flora) Notice for Threatened Flora.
	Presumed extinct species
EX	Species which have been adequately searched for and there is no reasonable doubt that the last individual has died. Published as Specially Protected under the Wildlife Conservation Act 1950, in Schedule 4 of the Wildlife Conservation (Specially Protected Fauna) Notice for Presumed Extinct Fauna and Wildlife Conservation (Rare Flora) Notice for Presumed Extinct Flora.

**Appendix A1:** Conservation Codes for Western Australian Flora and Fauna (Department of Biodiversity, Conservation and Attractions, 2016) *continued* 

Specially protected fauna and flora Code	Description
	Migratory birds protected under an international agreement
IA	Birds that are subject to an agreement between the government of Australia and the governments of Japan (JAMBA), China (CAMBA) and The Republic of Korea (ROKAMBA), and the Bonn Convention, relating to the protection of migratory birds. Published as Specially Protected under the Wildlife Conservation Act 1950, in Schedule 5 of the Wildlife Conservation (Specially Protected Fauna) Notice.
	Conservation dependent fauna
CD	Fauna of special conservation need being species dependent on ongoing conservation intervention to prevent it becoming eligible for listing as threatened. Published as Specially Protected under the Wildlife Conservation Act 1950, in Schedule 6 of the Wildlife Conservation (Specially Protected Fauna) Notice.
os	Other specially protected fauna
	Fauna otherwise in need of special protection to ensure their conservation.  Published as Specially Protected under the Wildlife Conservation Act 1950, in Schedule 7 of the Wildlife Conservation (Specially Protected Fauna) Notice.

**Appendix A1:** Conservation Codes for Western Australian Flora and Fauna (Department of Biodiversity, Conservation and Attractions, 2016) *continued* 

Priority Species	Description
Codes	
	Priority 1: Poorly-known species
P1	Species that are known from one or a few locations (generally five or less) which are potentially at risk. All occurrences are either: very small; or on lands not managed for conservation, e.g. agricultural or pastoral lands, urban areas, road and rail reserves, gravel reserves and active mineral leases; or otherwise under threat of habitat destruction or degradation. Species may be included if they are comparatively well known from one or more locations but do not meet adequacy of survey requirements and appear to be under immediate threat from known threatening processes. Such species are in urgent need of further survey
	Priority 2: Poorly-known species
P2	Species that are known from one or a few locations (generally five or less), some of which are on lands managed primarily for nature conservation, e.g. national parks, conservation parks, nature reserves and other lands with secure tenure being managed for conservation. Species may be included if they are comparatively well known from one or more locations but do not meet adequacy of survey requirements and appear to be under threat from known threatening processes. Such species are in urgent need of further survey.
	Priority 3: Poorly-known species
P3	Species that are known from several locations, and the species does not appear to be under imminent threat, or from few but widespread locations with either large population size or significant remaining areas of apparently suitable habitat, much of it not under imminent threat. Species may be included if they are comparatively well known from several locations but do not meet adequacy of survey requirements and known threatening processes exist that could affect them. Such species are in need of further survey.
	Priority 4: Rare, Near Threatened and other species in need of monitoring
P4	(a) Rare. Species that are considered to have been adequately surveyed, or for which sufficient knowledge is available, and that are considered not currently threatened or in need of special protection, but could be if present circumstances change. These species are usually represented on conservation lands.
	(b) Near Threatened. Species that are considered to have been adequately surveyed and that are close to qualifying for Vulnerable, but are not listed as Conservation Dependent.
	(c) Species that have been removed from the list of threatened species during the past five years for reasons other than taxonomy.

**Appendix A2:** Definition of Threatened Flora Species (Environment Protection and Biodiversity Conservation Act 1999 (Commonwealth))

Category Code	Category
	Extinct
Ex	Species which at a particular time if, at that time, there is no reasonable doubt that the last member of the species has died.
	Extinct in the Wild
ExW	Species which is known only to survive in cultivation, in captivity or as a naturalized population well outside its past range; or it has not been recorded in its known and/or expected habitat, at appropriate seasons, anywhere in its past range, despite exhaustive surveys over a time frame appropriate to its life cycle and form.
	Critically Endangered
CE	Species which at a particular time if, at that time, it is facing an extremely high risk of extinction in the wild in the immediate future, as determined in accordance with the prescribed criteria.
	Endangered
E	Species which is not critically endangered and it is facing a very high risk of extinction in the wild in the immediate or near future, as determined in accordance with the prescribed criteria.
	Vulnerable
V	Species which is not critically endangered or endangered and is facing a high risk of extinction in the wild in the medium-term future, as determined in accordance with the prescribed criteria.
	Conservation Dependent
CD	Species which at a particular time if, at that time: a) the species is the focus of a specific conservation program, the cessation of which would result in the species becoming vulnerable, endangered or critically endangered; or b) the following subparagraphs are satisfied: (i) the species is a species of fish; (ii) the species is the focus of a plan of management that provides for management actions necessary to stop the decline of, and support the recovery of, the species so that its chances of long term survival in nature are maximized; (iii) the plan of management is in force under a law of the Commonwealth or of a State or Territory; (iv) cessation of the plan of management would adversely affect the conservation status of the species.

# **Appendix A3:** Definitions and Criteria of Threatened Ecological Communities (Department of Environment and Conservation 2013)

Category Code	Category
	Presumed Totally Destroyed
PD	An ecological community will be listed as Presumed Totally Destroyed if there are no recent records of the community being extant and either of the following applies:
	(i) Records within the last 50 years have not been confirmed despite thorough searches or known likely habitats or;
	(ii) All occurrences recorded within the last 50 years have since been destroyed.
	Critically Endangered
CE	A) The estimated geographic range, and/or total area occupied, and/or number of discrete occurrences since European settlement have been reduced by at least 90% <b>and either or both</b> of the following apply (i or ii): i) geographic range, and/or total area occupied and/or number of discrete occurrences are continuing to decline such that total destruction of the community is imminent (within approximately 10 years); ii) modification throughout its range is continuing such that in the immediate future (within approximately 10 years) the community is unlikely to be capable of being substantially rehabilitated.
	B) Current distribution is limited, <b>and one or more</b> of the following apply (i, ii or iii): i) geographic range and/or number of discrete occurrences, and/or area occupied is highly restricted and the community is currently subject to known threatening processes which are likely to result in total destruction throughout its range in the immediate future (within approximately 10 years); ii) there are very few occurrences, each of which is small and/or isolated and extremely vulnerable to known threatening processes; iii) there may be many occurrences but total area is very small and each occurrence is small and/or isolated and extremely vulnerable to known threatening processes.
	C) The ecological community exists only as highly modified occurrences that may be capable of being rehabilitated if such work begins in the immediate future (within approximately 10 years).
	Endangered
EN	An ecological community will be listed as <b>Endangered</b> when it has been adequately surveyed and is not Critically Endangered but is facing a very high risk of total destruction in the near future. This will be determined on the basis of the best available information by it meeting <b>any one or more of</b> the following criteria (A, B, or C):  A) The geographic range, and/or total area occupied, and/or number of discrete occurrences have been reduced by at least 70% since European settlement <b>and either or both</b> of the following apply (i or ii):  i) the estimated geographic range, and/or total area occupied and/or number of discrete occurrences are continuing to decline such that total destruction of the community is likely in the short term future (within approximately 20 years); ii) modification throughout its range is continuing such that in the short term future (within approximately 20 years) the community is unlikely to be capable of being substantially restored or rehabilitated.  B) Current distribution is limited, <b>and one or more</b> of the following apply (i, ii or iii): i) geographic range and/or number of discrete occurrences, and/or area occupied is highly restricted and the community is currently subject to known threatening processes which are likely to result in total destruction throughout its range in the short term future (within approximately 20 years); ii) there are few occurrences, each of which is small and/or isolated and all or most occurrences are very vulnerable to known threatening processes; iii) there may be many occurrences but total area is small and all or most occurrences are small and/or isolated and very vulnerable to known threatening processes.  C) The ecological community exists only as very modified occurrences that may be capable of being substantially restored or rehabilitated if such work begins in the short-term future (within approximately 20 years).
	Vulnerable
VU	An ecological community will be listed as <b>Vulnerable</b> when it has been adequately surveyed and is not Critically Endangered or Endangered but is facing a high risk of total destruction or significant modification in the medium to long-term future. This will be determined on the basis of the best available information by it meeting <b>any one or more of</b> the following criteria (A, B or C):  A) The ecological community exists largely as modified occurrences that are likely to be capable of being substantially restored or rehabilitated.  B) The ecological community may already be modified and would be vulnerable to threatening processes, is restricted in area and/or range and/or is only found at a few locations.  C) The ecological community may be still widespread but is believed likely to move into a category of higher threat in the medium to long term future because of existing or impending threatening processes.

# **Appendix A4:** Definitions and Criteria for Priority Ecological Communities (Department of Environment and Conservation 2013)

Category Code	Category
	Poorly-known ecological communities:
P1	Ecological communities that are known from very few occurrences with a very restricted distribution (generally ≤5 occurrences or a total area of ≤ 100ha). Occurrences are believed to be under threat either due to limited extent, or being on lands under immediate threat (e.g. within agricultural or pastoral lands, urban areas, active mineral leases) or for which current threats exist. May include communities with occurrences on protected lands. Communities may be included if they are comparatively well-known from one or more localities but do not meet adequacy of survey requirements, and/or are not well defined, and appear to be under immediate threat from known threatening processes across their range.
	Poorly-known ecological communities:
P2	Communities that are known from few occurrences with a restricted distribution (generally ≤10 occurrences or a total area of ≤200ha). At least some occurrences are not believed to be under immediate threat of destruction or degradation. Communities may be included if they are comparatively well known from one or more localities but do not meet adequacy of survey requirements, and/or are not well defined, and appear to be under threat from known threatening processes.
	Poorly known ecological communities:
P3	(i)Communities that are known from several to many occurrences, a significant number or area of which are not under threat of habitat destruction or degradation or:
	(ii) communities known from a few widespread occurrences, which are either—large or with significant remaining areas of habitat in which other occurrences may occur, much of it not under imminent threat, or; (iii) communities made up of large, and/or widespread occurrences, that may or may not be represented in the reserve system, but are under threat of modification across much of their range from processes such as grazing by domestic and/or feral stock, and inappropriate fire regimes. Communities may be included if they are comparatively well known from several localities but do not meet adequacy of survey requirements and/or are not well defined, and known threatening processes exist that could affect them.
P4	Ecological communities that are adequately known, rare but not threatened or meet criteria for Near Threatened, or that have been recently removed from the threatened list. These communities require regular monitoring.
	<ul> <li>(iii) Rare. Ecological communities known from few occurrences that are considered to have been adequately surveyed, or for which sufficient knowledge is available, and that are considered not currently threatened or in need of special protection, but could be if present circumstances change. These communities are usually represented on conservation lands.</li> <li>(ii) Near Threatened. Ecological communities that are considered to have been adequately surveyed and that do not qualify for Conservation Dependent, but that are close to qualifying for Vulnerable.</li> <li>(iii) Ecological communities that have been removed from the list of threatened communities during the past five years.</li> </ul>
	Conservation Dependent ecological communities
P5	Ecological communities that are not threatened but are subject to a specific conservation program, the cessation of which would result in the community becoming threatened within five years.

**Appendix B:** Vegetation Condition Scale for Eremaean and Northern Botanical Provinces (Keighery 1994, Trudgen 1988)

**Excellent -** Pristine or nearly so, no obvious signs of damage caused by human activities since European settlement.

**Very Good** - Some relatively slight signs of damage caused by human activities since European settlement. For example, some signs of damage to tree trunks caused by repeated fire, the presence of some relatively non-aggressive weeds, or occasional vehicle tracks.

**Good-** More obvious signs of damage caused by human activity since European settlement, including some obvious impact on the vegetation structure such as that caused by low levels of grazing or slightly aggressive weeds.

**Poor** - Still retains basic vegetation structure or ability to regenerate it after very obvious impacts of human activities since European settlement, such as grazing, partial clearing, frequent fires or aggressive weeds.

**Degraded** – Severely impacted by grazing, very frequent fires, clearing or a combination of these activities. Scope for some regeneration but not to a state approaching good condition without intensive management. Usually with a number of weed species present including very aggressive species.

Completely Degraded – Areas that are completely or almost completely without native species in the structure of their vegetation; i.e. areas that are cleared or 'parkland cleared' with their flora comprising weed or crop species with isolated native trees or shrubs.

### Appendix C: Vegetation Classification System

Form/Height	Canopy Cover						
	Dense	Mid-Dense	Sparse	Very Sparse	Scattered		
	70-100%	30-70%	10-30%	2-10%	<2%		
Trees>30m	Dense Tall Forest	Tall Forest	Tall Woodland	Open Tall Woodland	Scattered Tall Trees		
Trees 15-30m	Dense Forest	Forest	Woodland	Open woodland	Scattered Trees		
Trees 5-15m	Dense Low Forest A	Low Forest A	Low Woodland A	Open Low Woodland A	Scattered Low Trees A		
Trees <5m	Dense Low Forest B	Low Forest B	Low Woodland B	Open Low Woodland B	Scattered Low Trees B		
Mallee tree form	Dense Tree Mallee	Tree Mallee	Open Tree Mallee	Very Open Tree Mallee	Scattered Tree Mallees		
Mallee shrub form	Dense Shrub Mallee	Shrub Mallee	Open Shrub Mallee	Very Open Shrub Mallee	Scattered Shrub Mallees		
Shrubs >2m	Dense Thicket	Thicket	Scrub	Open Scrub	Scattered Tall Shrubs		
Shrubs 1-2m	Dense Heath	Heath	Low Scrub	Open Low Scrub	Scattered Shrubs		
Shrubs <1m	Dense Low Heath	Low Heath	Dwarf Scrub	Open Dwarf Scrub	Scattered Low Shrubs		
Mat plants, Bunch	Dense Mat Plants/	Mat Plants/Grass/	Open Mat Plants/	Very Open Mat Plants/	Scattered Mat Plants/		
Grass, Hummock	Grass/Hummock	Hummock Grass/	Grass/Hummock	Grass/Hummock Grass/	Grasses/Hummock		
Grass, Sedges, Herbs	Grass/Sedges/Herbs	Sedges/Herbs	Grass/Sedges/Herbs	Sedges/Herbs	Grasses/Sedges/Herbs		

**Appendix D:** Species of Conservation Significance (T: Threatened; P1, P2, P3, & P4: Priority ratings) recorded from Dept. of Biodiversity Conservation and Attractions data searches. Oct. 2017.

Taxon	ConsStatus	TPFL	TPList	WAHerb	NatureMap
Acacia eremophila var. variabilis	Р3			Х	Χ
Alyxia tetanifolia	Р3	Χ		Х	Х
Calandrinia sp. Goongarrie (F. Obbens, F. Hort					
& J. Hort FO 18/13)	P1		Х	X	Х
Calandrinia sp. Menzies (F. Hort et al. FH 4100)	Р3		Х		
Calytrix creswellii	Р3		Х		
Chrysocephalum apiculatum subsp.					
norsemanense	P3		Х	Х	
Elatine macrocalyx	P3			Х	Х
Eleocharis papillosa	P3		Х	X	Х
Eremophila mirabilis	P2		Х		
Eremophila praecox	P1		Х		
Eucalyptus crucis subsp. crucis	Т		Х		
Eucalyptus jutsonii subsp. jutsonii	P4		Х	Х	Х
Eutaxia actinophylla	Р3		Х		
Eutaxia nanophylla	Р3		Х		
Eutaxia rubricarina	Р3			Х	Х
Grevillea erectiloba	P4			Х	Х
Gunniopsis propinqua	Р3		Х		
Hakea rigida	P2		Х		
Homalocalyx grandiflorus	Р3	Х	Х	Х	Х
Malleostemon sp. Adelong (G.J. Keighery 11825)	P2		Х	Х	х
Melichrus sp. Bungalbin Hill (F.H. & M.P. Mollemans 3069)	Р3		Х		
Neurachne annularis	Р3		Х		Х
Newcastelia insignis	P2	Х	Х	Х	Х
Notisia intonsa	Р3		Х		
Persoonia leucopogon	P1	Х	Х	Х	
Philotheca coateana	Р3	Х	Х	Х	Х
Philotheca deserti subsp. brevifolia	Р3		Х		
Pterostylis elegantissima	P1		Х		
Ptilotus chortophytus	P1			Х	Х
Ptilotus rigidus	P1			Х	Х
Sowerbaea multicaulis	P4		Х	Х	Х
Tecticornia flabelliformis	P1		Х		
Thryptomene eremaea	P2		Х	Х	Х

#### Appendix E: Plant Species List by Vegetation Type.

Key: FRAN- Frankenia Low Shrubland; GNEW-Greenstone Hill Eucalypt Woodland; SACS-Sandplain Acacia Shrubland; SAGS- Sand Plain-Gum Stratum; SDSH-Sand Dune Shrubland; MUWA-Mulga Wanderrie Grassy Shrubland

Family	Genus	Species	FRAN	GNEW	SACS	SAGS	SDSH	MUWA
Aizoaceae	Gunniopsis	quadrifida	Х	Х		Х		
Aizoaceae	Gunniopsis	rodwayi	Х					
Amaranthaceae	Ptilotus	drummondii				Х		
Amaranthaceae	Ptilotus	obovatus				Х		Х
Amaranthaceae	Surreya	diandra	Х					
Apocynaceae	Alyxia	buxifolia		X		Χ	Х	Χ
Apocynaceae	Alyxia	tetanifolia (P3)				Х	Х	
Apocynaceae	Marsdenia	australis				Х	Х	
Araliaceae	Neosciadium	glochidiatum	Х					
Asparagaceae	Thysanotus	manglesianus			Х			Х
Asteraceae	Calocephalus	francisii	Х					
Asteraceae	Cratystylis	subspinescens				Х		
Asteraceae	Olearia	lanuginosa				Х	Х	
Asteraceae	Olearia	meullerii		X		Χ		
Asteraceae	Olearia	ramosissima					Х	
Asteraceae	Olearia	stuartii				Χ		
Asteraceae	Olearia	subspicata			Х	Х	Х	
Boraginaceae	Halgania	cyanea var. Allambi Station		Х		Х		
Casuarinaceae	Allocasuarina	helmsii		Х				
Casuarinaceae	Allocasuarina	spinosissima				Х	Х	
Casuarinaceae	Casuarina	pauper		Х		Х		

Appendix E: Plant Species List by Vegetation Type. continued

Family	Genus	Species	FRAN	GNEW	SACS	SAGS	SDSH	MUWA
Casuarinaceae	Casuarina	pauper		Х		Х		
Chenopodiaceae	Atriplex	bunburyana	Х			Х		
Chenopodiaceae	Atriplex	nana	Х					
Chenopodiaceae	Enchylaena	tomentosa				Х		
Chenopodiaceae	Maireana	amoena	Х			Х		
Chenopodiaceae	Maireana	glomerifolia				Х		
Chenopodiaceae	Maireana	sedifolia	Х					
Chenopodiaceae	Rhagodia	drummondii	Х	Х				
Chenopodiaceae	Salsola	australis				Х		
Chenopodiaceae	Sclerolaena	parviflora				Х		
Chenopodiaceae	Tecticornia	indica subsp. bidens	Х					
Chenopodiaceae	Tecticornia	peltata	Х					
Chenopodiaceae	Tecticornia	pergranulata subsp. pergranulata	Х					
Chenopodiaceae	Tecticornia	pterygosperma subsp. pterygosperma	X					
Chenopodiaceae	Tecticornia	undulata	Х					
Cuppressaceae	Callitris	columellaris	Х		Х	Х	Х	
Cyperaceae	Chrysitrix	distigmatosa C.B.Clarke				Х	Х	
Cyperaceae	Schoenus	subaphyllus				Х	Х	
Ericaceae	Leucopogon	sp Coolgardie					Х	
Euphorbiaceae	Bertya	dimerostigma				Х	Х	
Fabaceae	Acacia	accuminata						Х
Fabaceae	Acacia	birkittii		Х	Х	Х	Х	
Fabaceae	Acacia	caesaneura		Х	Х	Х		Х

Appendix E: Plant Species List by Vegetation Type. continued

Family	Genus	Species	FRAN	GNEW	SACS	SAGS	SDSH	MUWA
Fabaceae	Acacia	coletioides		Х		Х	Х	
Fabaceae	Acacia	craspedocarpa					X	X
Fabaceae	Acacia	effusifolia		X	Х		Х	X
Fabaceae	Acacia	eremophila var. variabilis (P3)			Х	Χ	X	
Fabaceae	Acacia	erinaceae		Χ				
Fabaceae	Acacia	fragilis			Х	Χ		
Fabaceae	Acacia	hemiteles		X	Х	Χ		
Fabaceae	Acacia	incurvaneura			Х	Χ	X	
Fabaceae	Acacia	jennerae			Х	Χ		
Fabaceae	Acacia	ligulata	X	X		Χ	X	
Fabaceae	Acacia	longispinea		Χ	Х	Χ	X	
Fabaceae	Acacia	murrayana			Х			
Fabaceae	Acacia	oswaldii		X				
Fabaceae	Acacia	prainii		X	Х	Χ		
Fabaceae	Acacia	quadrimarginea					X	
Fabaceae	Acacia	ramulosa var. ramulosa	X	X	Х	X	Х	X
Fabaceae	Acacia	sibina					Х	
Fabaceae	Acacia	sibirica						Х
Fabaceae	Acacia	steedmanii subsp. steedmanii				Х		
Fabaceae	Acacia	tetragonaphylla		Х			Х	Х
Fabaceae	Bossiaea	walkeri		Х		Х		
Fabaceae	Daviesia	grahamii				Х		

### **Appendix E:** Plant Species List by Vegetation Type. *continued*

Family	Genus	Species	FRAN	GNEW	SACS	SAGS	SDSH	MUWA
Fabaceae	Jacksonia	arida	Х	Х		Х	Х	
Fabaceae	Leptosema	aculeatum				Х	X	
Fabaceae	Leptosema	chambersii					Х	
Fabaceae	Mirbelia	rhagodioides		X		Х	Χ	
Fabaceae	Senna	artemisioides subsp. filifolia		X		Х	X	Х
Fabaceae	Templetonia	incrassata		X				
Frankeniaceae	Frankenia	sessilis var. sessilis	Х					
Goodeniaceae	Scaevola	spinescens		X		Х	Χ	Χ
Gyrostemonaceae	Gyrostemon	ramulosus				Х	Х	
Lamiaceae	Dampiera	lavandulaceae				Х		
Lamiaceae	Newcastelia	insignis (P2)				Х	X	
Lamiaceae	Pityrodia	lepidota					Χ	
Lamiaceae	Prostanthera	althoferi subsp. althoferi		X	X			Χ
Lamiaceae	Prostanthera	campbellii			Χ	Х	X	Χ
Lamiaceae	Prostanthera	grylloana						Χ
Lamiaceae	Spartothamnella	teucriflora				Х		
Lamiaceae	Westringea	cephalantha		X		Х	X	
Lamiaceae	Westringea	rigida		X	Χ	Х	Χ	
Loranthaceae	Amyema	fitzgeraldii				Х	Х	
Malvaceae	Brachychiton	gregorii					Х	Χ
Malvaceae	Hannafordia	quadrivalvis F. Muell. subsp. quadrivalvis				X		

Appendix E: Plant Species List by Vegetation Type. continued

Family	Genus	Species	FRAN	GNEW	SACS	SAGS	SDSH	MUWA
Malvaceae	Seringia	velutina					Х	
Myrtaceae	Aluta	aspera subsp. aspera		Х	Х		Х	Х
Myrtaceae	Calytrix	birdii				Х	Х	
Myrtaceae	Calytrix	watsonii				Х	Χ	
Myrtaceae	Enekbatus	cryptandroides			Х			
Myrtaceae	Eucalyptus	ceratocorys				Х	Х	
Myrtaceae	Eucalyptus	clelandiorum		X				
Myrtaceae	Eucalyptus	concinna		Х		Х		Х
Myrtaceae	Eucalyptus	jutsonii subsp. jutsonii (P4)			Х	Х	Χ	
Myrtaceae	Eucalyptus	leptopoda		X	Х	Х	Х	Χ
Myrtaceae	Eucalyptus	moderata			Х	Х		
Myrtaceae	Eucalyptus	oldfieldii		X	Х	Х	Χ	
Myrtaceae	Eucalyptus	oleosa				Х		Χ
Myrtaceae	Eucalyptus	rigidula		X	X	Х	X	Χ
Myrtaceae	Eucalyptus	transcontinentalis		X		Х	Χ	
Myrtaceae	Homalocalyx	grandiflorus (P3)			Х	Х	X	
Myrtaceae	Homalocalyx	thryptomenoides			X			Χ
Myrtaceae	Hysterobaeckea	ochropetala subsp. cometes <b>(P3)</b>			Х			
Myrtaceae	Leptospermum	erubescens			Х	Х	Х	
Myrtaceae	Leptospermum	fastigiatum					Х	
Myrtaceae	Malleostemon	roseus			Х		Х	
Myrtaceae	Melaleuca	uncinata		Х	Х	Х	Х	

Appendix E: Plant Species List by Vegetation Type. continued

Family	Genus	Species	FRAN	GNEW	SACS	SAGS	SDSH	MUWA
Myrtaceae	Micromyrtus	flaviflora			Х	Х		Х
Myrtaceae	Thryptomene	eremaea (P2)						Χ
Myrtaceae	Thryptomene	urceolaris		Х	Х	Х	Χ	
Myrtaceae	Verticordia	helmsii			Х	Х	Χ	X
Pittosporaceae	Bursaria	occidentalis		Х		Х	X	
Pittosporaceae	Marianthus	bicolor				Х	Χ	
Pittosporaceae	Pittosporum	angustifolium				Х		
Poaceae	Astrostipa	elegantissima	Х			Х		Х
Poaceae	Eragrostis	eriopoda						Χ
Poaceae	Eragrostis	falcata	Х			Х		
Poaceae	Eriopoda	dielsii				Х		
Poaceae	Monachather	paradoxus					Χ	
Poaceae	Rytidosperma	caespitosum			Х	Х	X	X
Poaceae	Triodia	basedowii	Х	X		Х		Χ
Poaceae	Triodia	schinzii		X	Х	Х	Χ	
Proteaceae	Grevillea	acacioides			Х		X	
Proteaceae	Grevillea	berryana				Х		Χ
Proteaceae	Grevillea	dydimobotrya subsp. dydimobotrya				Х	Χ	
Proteaceae	Grevillea	eremophila				Х	Х	
Proteaceae	Grevillea	extorris			Х		Х	
Proteaceae	Grevillea	juncifolia			Х	Х	X	
Proteaceae	Grevillea	oligomera						Х

**Appendix E:** Plant Species List by Vegetation Type. *continued* 

Family	Genus	Species	FRAN	GNEW	SACS	SAGS	SDSH	MUWA
Proteaceae	Grevillea	pterosperma		Х		Х	Х	
Proteaceae	Grevillea	sarissa	Х	Х		Х	Х	
Proteaceae	Grevillea	secunda (P4)				Χ	X	
Proteaceae	Hakea	francisiana		Χ		Χ	X	
Proteaceae	Persoonia	coriaceae				Χ		
Proteaceae	Persoonia	leucopogon (P1)			Х	Χ	X	
Proteaceae	Persoonia	saundersiana				Χ	Х	
Restionaceae	Lepidobolus	deserti		Χ			X	
Rhamnaceae	Cryptandra	distigma					X	
Rubiaceae	Psydrax	suevolens				Χ		Χ
Rutaceae	Phebalium	canaliculatum		Х	Х	Χ	X	Χ
Rutaceae	Phebalium	laevigatum		Χ		Χ	X	
Rutaceae	Philotheca	brucei subsp. brucei				Χ		Χ
Rutaceae	Philotheca	tomentella						Χ
Rutaceae	Psydrax	suevolens						Χ
Santalaceae	Exocarpos	aphyllus	X	Χ	Х	Χ	X	
Santalaceae	Exocarpos	sparteus				X		
Santalaceae	Santalum	accuminatum		Χ		Χ	X	
Santalaceae	Santalum	spicatum		Х		Х		Х
Sapindaceae	Dodonaea	amblyophylla				Х	Х	
Sapindaceae	Dodonaea	lobulata		Х		Х		Χ
Sapindaceae	Dodonaea	rigida				Х	Х	Х

Appendix E: Plant Species List by Vegetation Type. continued

Family	Genus	Species	FRAN	GNEW	SACS	SAGS	SDSH	MUWA
Sapindaceae	Dodonaea	stenozyga		Х				
Sapindaceae	Dodonaea	viscosa subsp. angustissima	Х	Х		Х		
Scrophulariaceae	Eremophila	alternifolia		Х				
Scrophulariaceae	Eremophila	caperata		X		Х	Х	
Scrophulariaceae	Eremophila	clarkei						Х
Scrophulariaceae	Eremophila	decipiens	X	Χ		Х	Х	
Scrophulariaceae	Eremophila	forrestii subsp. forrestii		Х	Х	Х		Χ
Scrophulariaceae	Eremophila	latrobei subsp. latrobei				Х		Х
Scrophulariaceae	Eremophila	metallicorum		Χ				
Scrophulariaceae	Eremophila	miniata	X	X				
Scrophulariaceae	Eremophila	Mt. Jackson		Х				
Scrophulariaceae	Eremophila	oppositifolia		Χ				
Scrophulariaceae	Eremophila	platythamnos subsp. platythamnos				Х	Х	
Scrophulariaceae	Eremophila	scoparia		Х		Х		
Solanaceae	Anthotroche	pannosa				Х	Х	
Solanaceae	Duboisia	hopwoodii					Х	
Solanaceae	Solanum	lasiophyllum				Х	Х	Χ
Solanaceae	Solanum	orbiculatum	Х					
Stylideaceae	Stylidium	warriedarense						Х
Thymelaeaceae	Pimelea	microcephala subsp. microcephala				Х		
Zygophyllaceae	Zygophyllum	aurantiacum	Х	Х				

# APPENDIX 3: FLORA AND FAUNA DESKTOP ASSESSMENT



# **NatureMap Species Report**

#### Created By Guest user on 23/06/2021

Current Names Only Yes
Core Datasets Only Yes

Method 'Predefined Area Intersect'

Area Type Mining Tenements (live)

Intersect E 29/742

Buffer '20 km'

Group By Kingdom

Kingdom	Species	Records
Animalia	283	4234
Fungi	11	15
Plantae	452	1399
Protozoa	2	2
TOTAL	748	5650

Name ID Species Name

Naturalised Conservation Code Tendemic To Query Area

Animalia	
1.	24559 Acanthagenys rufogularis (Spiny-cheeked Honeyeater)
2.	24260 Acanthiza apicalis (Broad-tailed Thornbill, Inland Thornbill)
3.	24261 Acanthiza chrysorrhoa (Yellow-rumped Thornbill)
4.	24264 Acanthiza robustirostris (Slaty-backed Thornbill)
5.	24265 Acanthiza uropygialis (Chestnut-rumped Thornbill)
6.	25535 Accipiter cirrocephalus (Collared Sparrowhawk)
7.	25536 Accipiter fasciatus (Brown Goshawk)
8.	Allodessus bistrigatus
9.	Alona rigidicaudis
10.	Alona sp. a (GOL)
11.	Aname tepperi
12.	24312 Anas gracilis (Grey Teal)
13.	24315 Anas rhynchotis (Australasian Shoveler)
14.	24316 Anas superciliosa (Pacific Black Duck)
15.	Anax papuensis
16.	44630 Anilios bicolor Y
17.	44631 Anilios bituberculatus
18.	44637 Anilios hamatus
19.	44650 Anilios waitii
20.	Anisops gratus
21.	Anisops thienemanni
22.	24561 Anthochaera carunculata (Red Wattlebird)
23.	Antichiropus sp.
24.	25528 Aphelocephala leucopsis (Southern Whiteface)
25.	Apocyclops dengizicus
26.	24285 Aquila audax (Wedge-tailed Eagle)
27.	24341 Ardea pacifica (White-necked Heron)
28.	Argiope protensa
29.	25566 Artamus cinereus (Black-faced Woodswallow)
30.	24356 Artamus personatus (Masked Woodswallow)
31.	Asadipus phaleratus
32.	Asadipus yundamindra
33.	Austrolestes annulosus
34.	Austrolestes io
35.	Backobourkia collina
36.	Backobourkia heroine
37.	Barnardius zonarius
38.	Berosus munitipennis
39.	24319 Biziura lobata (Musk Duck)
40.	Boeckella triarticulata
41.	42380 Brachyurophis fasciolatus subsp. fasciolatus (Narrow-banded Shovel-nosed Snake)







	Name ID	Species Name	Naturalised	Conservation Code	<sup>1</sup> Endemic To Que Area
42.		Brachyurophis semifasciatus (Southern Shovel-nosed Snake)			
43.	33935	Branchinella simplex (fairy shrimp (inland WA))		P1	
44.		Cacomantis flabelliformis (Fan-tailed Cuckoo)			
45.	42307	Cacomantis pallidus (Pallid Cuckoo)			
46.		Cavasteron crassicalcar			
47.		Cercartetus concinnus (Western Pygmy-possum, Mundarda)			
48.		Certhionyx variegatus (Pied Honeyeater)			
49.		Chalinolobus gouldii (Gould's Wattled Bat)			
50.		Charadrius ruficapillus (Red-capped Plover)			
51.		Chenonetta jubata (Australian Wood Duck, Wood Duck)			
52.	47909	Cheramoeca leucosterna (White-backed Swallow)			
53.		Chironomus tepperi			
54.		Chrysococcyx osculans (Black-eared Cuckoo)			
55.		Cinclosoma castaneothorax (Chestnut-breasted Quail-thrush)			
56.		Cladorhynchus leucocephalus (Banded Stilt)			
57.		Climacteris affinis (White-browed Treecreeper)			
58.		Colluricincla harmonica (Grey Shrike-thrush)			
59.	25568	Coracina novaehollandiae (Black-faced Cuckoo-shrike)			
60.		Cormocephalus turneri			
61.		Corvus bennetti (Little Crow)			
62.		Corvus coronoides (Australian Raven)			
63.		Corvus orru (Torresian Crow)			
64.		Cracticus nigrogularis (Pied Butcherbird)			
65.		Cracticus tibicen (Australian Magpie)			
66.		Cracticus torquatus (Grey Butcherbird)			
67.		Cracticus torquatus subsp. torquatus (Grey Butcherbird)			
68.		Cryptoblepharus australis			
69.		Cryptoblepharus buchananii			
70.	25020	Cryptoblepharus plagiocephalus			
71.		Cryptochironomus griseidorsum			
72.		Ctenophorus cristatus (Bicycle Dragon)			
73.		Ctenophorus fordi (Mallee Sand Dragon)			
74.		Ctenophorus reticulatus (Western Netted Dragon)			
75. 76		Ctenophorus salinarum (Salt Pan Dragon)			
76.		Ctenophorus scutulatus (Lozenge-marked Dragon)			
77.		Ctenotus atlas Ctenotus brooksi			
78. 79.		Ctenotus leae			
80.		Ctenotus leae			
81.		Ctenotus schomburgkii			
82.		Ctenotus uber subsp. uber (Spotted Ctenotus)			
83.		Ctenotus xenopleura			
84.	25002	Culicoides sp.			
85.	25080	Cyclodomorphus melanops subsp. elongatus (Slender Blue-tongue)			
86.		Cygnus atratus (Black Swan)			
87.	2-1022	Cyprinotus cingalensis			
88.		Cyrtophora parnasia			
89.		Daphnia sp.			
90.	25673	Daphoenositta chrysoptera (Varied Sittella)			
· · · ·		Dasyurus geoffroii (Chuditch, Western Quoll)		Т	
91.	24092	,,,,,			
91. 92.					
92.	24995	Delma australis			
92. 93.	24995 24997	Delma australis Delma butleri			
92. 93. 94.	24995 24997	Delma australis  Delma butleri  Demansia psammophis subsp. psammophis (Yellow-faced Whipsnake)			
92. 93. 94. 95.	24995 24997 25247	Delma australis  Delma butleri  Demansia psammophis subsp. psammophis (Yellow-faced Whipsnake)  Diaphanosoma unguiculatum			
92. 93. 94. 95. 96.	24995 24997 25247	Delma australis  Delma butleri  Demansia psammophis subsp. psammophis (Yellow-faced Whipsnake)  Diaphanosoma unguiculatum  Dicaeum hirundinaceum (Mistletoebird)			
92. 93. 94. 95. 96.	24995 24997 25247	Delma australis  Delma butleri  Demansia psammophis subsp. psammophis (Yellow-faced Whipsnake)  Diaphanosoma unguiculatum  Dicaeum hirundinaceum (Mistletoebird)  Dingosa humphreysi			
92. 93. 94. 95. 96. 97.	24995 24997 25247	Delma australis  Delma butleri  Demansia psammophis subsp. psammophis (Yellow-faced Whipsnake)  Diaphanosoma unguiculatum  Dicaeum hirundinaceum (Mistletoebird)  Dingosa humphreysi  Dingosa simsoni			
92. 93. 94. 95. 96. 97. 98.	24995 24997 25247 25607	Delma australis  Delma butleri  Demansia psammophis subsp. psammophis (Yellow-faced Whipsnake)  Diaphanosoma unguiculatum  Dicaeum hirundinaceum (Mistletoebird)  Dingosa humphreysi  Dingosa simsoni  Diplacodes bipunctata			
92. 93. 94. 95. 96. 97. 98. 99.	24995 24997 25247 25607	Delma australis  Delma butleri  Demansia psammophis subsp. psammophis (Yellow-faced Whipsnake)  Diaphanosoma unguiculatum  Dicaeum hirundinaceum (Mistletoebird)  Dingosa humphreysi  Dingosa simsoni  Diplacodes bipunctata  Diplodactylus granariensis subsp. granariensis			
92. 93. 94. 95. 96. 97. 98. 99.	24995 24997 25247 25607 24929 24940	Delma australis  Delma butleri  Demansia psammophis subsp. psammophis (Yellow-faced Whipsnake)  Diaphanosoma unguiculatum  Dicaeum hirundinaceum (Mistletoebird)  Dingosa humphreysi  Dingosa simsoni  Diplacodes bipunctata  Diplodactylus granariensis subsp. granariensis  Diplodactylus pulcher			
92. 93. 94. 95. 96. 97. 98. 99. 100. 101.	24995 24997 25247 25607 24929 24940 30909	Delma australis  Delma butleri  Demansia psammophis subsp. psammophis (Yellow-faced Whipsnake)  Diaphanosoma unguiculatum  Dicaeum hirundinaceum (Mistletoebird)  Dingosa humphreysi  Dingosa simsoni  Diplacodes bipunctata  Diplodactylus granariensis subsp. granariensis  Diplodactylus pulcher  Diporiphora amphiboluroides (Mulga Dragon)			
92. 93. 94. 95. 96. 97. 98. 99. 100. 101. 102. 103.	24995 24997 25247 25607 24929 24940 30909 24470	Delma australis  Delma butleri  Demansia psammophis subsp. psammophis (Yellow-faced Whipsnake)  Diaphanosoma unguiculatum  Dicaeum hirundinaceum (Mistletoebird)  Dingosa humphreysi  Dingosa simsoni  Diplacodes bipunctata  Diplodactylus granariensis subsp. granariensis  Diplodactylus pulcher  Diporiphora amphiboluroides (Mulga Dragon)  Dromaius novaehollandiae (Emu)			
92. 93. 94. 95. 96. 97. 98. 99. 100. 101. 102. 103. 104.	24995 24997 25247 25607 24929 24940 30909 24470 25092	Delma australis  Delma butleri  Demansia psammophis subsp. psammophis (Yellow-faced Whipsnake)  Diaphanosoma unguiculatum  Dicaeum hirundinaceum (Mistletoebird)  Dingosa humphreysi  Dingosa simsoni  Diplacodes bipunctata  Diplodactylus granariensis subsp. granariensis  Diplodactylus pulcher  Diporiphora amphiboluroides (Mulga Dragon)  Dromaius novaehollandiae (Emu)  Egernia depressa (Southern Pygmy Spiny-tailed Skink)			
92. 93. 94. 95. 96. 97. 98. 99. 100. 101. 102. 103. 104. 105.	24995 24997 25247 25607 24929 24940 30909 24470 25092	Delma australis  Delma butleri  Demansia psammophis subsp. psammophis (Yellow-faced Whipsnake)  Diaphanosoma unguiculatum  Dicaeum hirundinaceum (Mistletoebird)  Dingosa humphreysi  Dingosa simsoni  Diplacodes bipunctata  Diplodactylus granariensis subsp. granariensis  Diplodactylus pulcher  Diporiphora amphiboluroides (Mulga Dragon)  Dromaius novaehollandiae (Emu)  Egernia depressa (Southern Pygmy Spiny-tailed Skink)  Egernia formosa			
92. 93. 94. 95. 96. 97. 98. 99. 100. 101. 102. 103. 104. 105. 106.	24995 24997 25247 25607 24929 24940 30909 24470 25092 25094	Delma australis  Delma butleri  Demansia psammophis subsp. psammophis (Yellow-faced Whipsnake)  Diaphanosoma unguiculatum  Dicaeum hirundinaceum (Mistletoebird)  Dingosa humphreysi  Dingosa simsoni  Diplacodes bipunctata  Diplodactylus granariensis subsp. granariensis  Diplodactylus pulcher  Diporiphora amphiboluroides (Mulga Dragon)  Dromaius novaehollandiae (Emu)  Egernia depressa (Southern Pygmy Spiny-tailed Skink)  Egernia formosa  Egretta novaehollandiae			
92. 93. 94. 95. 96. 97. 98. 99. 100. 101. 102. 103. 104. 105. 106. 107.	24995 24997 25247 25607 24929 24940 30909 24470 25092 25094	Delma australis  Delma butleri  Demansia psammophis subsp. psammophis (Yellow-faced Whipsnake)  Diaphanosoma unguiculatum  Dicaeum hirundinaceum (Mistletoebird)  Dingosa humphreysi  Dingosa simsoni  Diplacodes bipunctata  Diplodactylus granariensis subsp. granariensis  Diplodactylus pulcher  Diporiphora amphiboluroides (Mulga Dragon)  Dromaius novaehollandiae (Emu)  Egernia depressa (Southern Pygmy Spiny-tailed Skink)  Egernia formosa  Egretta novaehollandiae  Elseyornis melanops (Black-fronted Dotterel)			
92. 93. 94. 95. 96. 97. 98. 99. 100. 101. 102. 103. 104. 105. 106. 107. 108.	24995 24997 25247 25607 24929 24940 30909 24470 25092 25094	Delma australis  Delma butleri  Demansia psammophis subsp. psammophis (Yellow-faced Whipsnake)  Diaphanosoma unguiculatum  Dicaeum hirundinaceum (Mistletoebird)  Dingosa humphreysi  Dingosa simsoni  Diplacodes bipunctata  Diplodactylus granariensis subsp. granariensis  Diplodactylus pulcher  Diporiphora amphiboluroides (Mulga Dragon)  Dromaius novaehollandiae (Emu)  Egernia depressa (Southern Pygmy Spiny-tailed Skink)  Egernia formosa  Egretta novaehollandiae  Elseyornis melanops (Black-fronted Dotterel)  Eolophus roseicapillus			
92. 93. 94. 95. 96. 97. 98. 99. 100. 101. 102. 103. 104. 105. 106. 107.	24995 24997 25247 25607 24929 24940 30909 24470 25092 25094 47937	Delma australis  Delma butleri  Demansia psammophis subsp. psammophis (Yellow-faced Whipsnake)  Diaphanosoma unguiculatum  Dicaeum hirundinaceum (Mistletoebird)  Dingosa humphreysi  Dingosa simsoni  Diplacodes bipunctata  Diplodactylus granariensis subsp. granariensis  Diplodactylus pulcher  Diporiphora amphiboluroides (Mulga Dragon)  Dromaius novaehollandiae (Emu)  Egernia depressa (Southern Pygmy Spiny-tailed Skink)  Egernia formosa  Egretta novaehollandiae  Elseyornis melanops (Black-fronted Dotterel)			







	Name ID	Species Name	Naturalised	Conservation Code	<sup>1</sup> Endemic To Query Area
112.		Eremiascincus richardsonii (Broad-banded Sand Swimmer)			
113.	24379	Erythrogonys cinctus (Red-kneed Dotterel)			
114.		Ethmostigmus curtipes			
115.	0.4000	Ethmostigmus rubripes			
116.		Eurostopodus argus (Spotted Nightjar)			
117. 118.		Falco berigora (Brown Falcon) Falco cenchroides (Australian Kestrel, Nankeen Kestrel)			
119.		Fulica atra (Eurasian Coot)			
120.		Furina ornata (Moon Snake)			
121.		Gavicalis virescens (Singing Honeyeater)			
122.		Gehyra purpurascens			
123.	24959	Gehyra variegata			
124.	25530	Gerygone fusca (Western Gerygone)			
125.	24443	Grallina cyanoleuca (Magpie-lark)			
126.		Grayenulla australensis			
127.		Hemicordulia tau			
128.		Heterocypris sp. 540			Υ
129.		Heteronotia binoei (Bynoe's Gecko)			
130.		Hieraaetus morphnoides (Little Eagle)			
131.		Himantopus himantopus (Black-winged Stilt)			
132. 133.	24491	Hirundo neoxena (Welcome Swallow)			
134.		Hoggicosa alfi Hoggicosa bicolor			
135.		Hoggicosa forresti			
136.		Hoggicosa storri			
137.		Hoggicosa wolodymyri			
138.		Hogna crispipes			
139.		Hogna salifodina			
140.		Holasteron humphreysi			
141.		Holconia nigrigularis			
142.		Holconia westralia			
143.		Homoeothele micans			
144.		Hyphydrus elegans			
145.		Isopedella cana			
146. 147.		Isopedella saundersi  Kwankan geografiansia			
147.		Kwonkan goongarriensis Lampona quinqueplagiata			
149.		Lamponina scutata			
150.		Latrodectus hasseltii			
151.	24557	Leipoa ocellata (Malleefowl)		Т	
152.		Lerista kingi			
153.	25149	Lerista macropisthopus subsp. macropisthopus			
154.	25162	Lerista picturata			
155.	42411	Lerista timida			
156.		Lialis burtonis			
157.		Lichenostomus leucotis (White-eared Honeyeater)			
158.		Lichmera indistincta (Brown Honeyeater)			
159.		Liopholis inornata (Desert Skink)			
160. 161.	41417	Liopholis striata (Night Skink) Longrita millewa			
162.	30935	Lucasium maini			
163.	30000	Lycosa australicola			
164.	24135	Macropus robustus subsp. erubescens (Euro, Biggada)			
165.		Macrothrix breviseta			
166.		Macrothrix sp.			
167.	24326	Malacorhynchus membranaceus (Pink-eared Duck)			
168.	25652	Malurus leucopterus (White-winged Fairy-wren)			
169.	25654	Malurus splendens (Splendid Fairy-wren)			
170.		Mandjelia humphreysi			
171.	24583	Manorina flavigula (Yellow-throated Miner)			
172.		Maraura macracantha (formerly Alona macrocantha)			
173.	4700	Masasteron piankai  Melanada pa qualilata (Haadad Pahin)			
174.		Melanodryas cucullata (Hooded Robin)  Melithroptus brovinsetria (Prouve booded Honouseter)			
175. 176.		Melithreptus brevirostris (Brown-headed Honeyeater) Melithreptus brevirostris subsp. leucogenys (Brown-headed Honeyeater)			
176. 177.		Menetia greyii			
177.		Merops ornatus (Rainbow Bee-eater)			
179.	000	Mesocyclops brooksi			
180.	25693	Microeca fascinans (Jacky Winter)			
181.		Micronecta gracilis			
			Department o	Biodiversity,	MESTERN








		Species Name	Naturalised	Conservation Code	Area
182.	24904	Moloch horridus (Thorny Devil)			
183.		Molycria vokes			
184.	25190	Morethia butleri			
185.	24223	Mus musculus (House Mouse)	Υ		
186.	25425	Neobatrachus kunapalari (Kunapalari Frog)			
187.	25427	Neobatrachus sutor (Shoemaker Frog)			
188.	25428	Neobatrachus wilsmorei (Plonking Frog)			
189.	24740	Neophema splendida (Scarlet-chested Parrot)			
190.		Nephila edulis			
191.	24966	Nephrurus laevissimus			
192.	24971	Nephrurus vertebralis			
193.		Newnhamia sp.			
194.		Nicodamus mainae			
195.	24094	Ningaui ridei (Wongai Ningaui)			
196.		Ningaui yvonneae (Southern Ningaui)			
197.		Nomindra leeuweni			
198.	24224	Notomys alexis (Spinifex Hopping-mouse)			
199.		Notomys mitchellii (Mitchell's Hopping-mouse)			
200.		Nyctophilus geoffroyi (Lesser Long-eared Bat)			
201.		Nymphicus hollandicus (Cockatiel)			
202.		Ocyphaps lophotes (Crested Pigeon)			
203.		Occetis sp.			
204.	24618	Oreoica gutturalis (Crested Bellbird)			
205.		Oreoica gutturalis (Orested Bellbird) Oreoica gutturalis subsp. gutturalis (Crested Bellbird (southern))			
205. 206.	J-10 1 1	Orteorica guitturaiis subsp. guitturaiis (Crested Bellolid (Southerny)  Orthetrum caledonicum			
206. 207.	24085	Oryctolagus cuniculus (Rabbit)	Υ		
208.	24000	Oxyopes amoenus	ī		
209.		• •			
209. 210.	24610	Oxyopes dingo			
210.		Pachycephala inornata (Gilbert's Whistler)			
		Pachycephala rufiventris (Rufous Whistler)			
212.		Parasuta monachus  Paraleletus etriotus (Ctrioted Paralelete)			
213.	25082	Pardalotus striatus (Striated Pardalote)			
214.		Pediana occidentalis			
215.		Pediana tenuis			
216.	40000	Pescecyclops sp. 442=462=465=CB2 (salinarum in Morton)			
217.		Petrochelidon ariel (Fairy Martin)			
218.		Petrochelidon nigricans (Tree Martin)			
219.		Petroica goodenovii (Red-capped Robin)			
220.	24409	Phaps chalcoptera (Common Bronzewing)			
221. 222.		Phryganoporus candidus Phryganoporus nigrinus			
223.	25702	Podargus strigoides (Tawny Frogmouth)			
	23/03				
224.	24007	Poecilipta smaragdinea			
225.		Pogona minor subsp. minor (Dwarf Bearded Dragon)			
226.		Poliocephalus poliocephalus (Hoary-headed Grebe)			
227.		Polytelis anthopeplus (Regent Parrot)			
228.	24683	Pomatostomus superciliosus (White-browed Babbler)			
229.		Procladius DEC sp. P1 (formerly P.paludicola P1 no U-claws)			
230.	05004	Procladius paludicola			
231.		Pseudechis australis (Mulga Snake)			
232.		Pseudomys albocinereus (Ash-grey Mouse)			
233.		Pseudomys bolami (Bolam's Mouse)			
234.		Pseudomys hermannsburgensis (Sandy Inland Mouse)			
235.		Pseudonaja mengdeni (Western Brown Snake)			
236.		Pseudonaja modesta (Ringed Brown Snake)			
237.	25434	Pseudophryne occidentalis (Western Toadlet)			
238.	,	Ptilonorhynchus guttatus			
239.		Purnella albifrons (White-fronted Honeyeater)			
240.		Pygopus nigriceps			
241.		Pyrrholaemus brunneus (Redthroat)			
242.	24776	Recurvirostra novaehollandiae (Red-necked Avocet)			
243.		Repandocypris austinensis			Y
244.		Reticypris sp. 544			Υ
245.		Rhipidura albicauda			
246.		Rhipidura albiscapa (Grey Fantail)			
247.		Rhipidura leucophrys (Willie Wagtail)			
248.	24982	Rhynchoedura ornata (Western Beaked Gecko)			
249.		Sandalodes superbus			
250.		Scolopendra laeta			
251.		Scolopendra morsitans			








	Name ID	Species Name	Naturalised	Conservation Code	<sup>1</sup> Endemic To Query Area
252.	24199	Scotorepens balstoni (Inland Broad-nosed Bat)			
253.		Simoselaps bertholdi (Jan's Banded Snake)			
254.	30948	Smicrornis brevirostris (Weebill)			
255.	24108	Sminthopsis crassicaudata (Fat-tailed Dunnart)			
256.	24109	Sminthopsis dolichura (Little long-tailed Dunnart)			
257.	24111	Sminthopsis gilberti (Gilbert's Dunnart)			
258.	24114	Sminthopsis hirtipes (Hairy-footed Dunnart)			
259.	24329	Stictonetta naevosa (Freckled Duck)			
260.	25597	Strepera versicolor (Grey Currawong)			
261.	24923	Strophurus assimilis (Goldfields Spiny-tailed Gecko)			
262.	24927	Strophurus elderi			
263.	24949	Strophurus wellingtonae			
264.		Supunna picta			
265.	25269	Suta fasciata (Rosen's Snake)			
266.		Synothele goongarrie			Υ
267.	25705	Tachybaptus novaehollandiae (Australasian Grebe, Black-throated Grebe)			
268.	24331	Tadorna tadornoides (Australian Shelduck, Mountain Duck)			
269.	30870	Taeniopygia guttata (Zebra Finch)			
270.		Tanytarsus fuscithorax/semibarbitarsus			
271.	25203	Tiliqua occipitalis (Western Bluetongue)			
272.	25207	Tiliqua rugosa subsp. rugosa			
273.		Trachyspina goongarrie			Υ
274.		Tribonyx ventralis (Black-tailed Native-hen)			
275.	24983	Underwoodisaurus milii (Barking Gecko)			
276.		Urodacus similis			
277.		Varanus caudolineatus			
278.	25216	Varanus giganteus (Perentie)			
279.	25218	Varanus gouldii (Bungarra or Sand Monitor)			
280.	25526	Varanus tristis (Racehorse Monitor)			
281.	25227	Varanus tristis subsp. tristis (Racehorse Monitor)			
282.		Vespadelus baverstocki (Inland Forest Bat)			
283.	24206	Vespadelus regulus (Southern Forest Bat)			
Fungi					
284.	27574	Acarospora citrina			
285.		Austroparmelina chlorolecanorica			
286.		Flavoparmelia rutidota			
287.		Geastrum floriforme			
288.		Geastrum sp.			
289.	27905	Paraporpidia glauca			
290.		Poronia erici			
291.	28000	Psora decipiens			
292.	48835	Pycnoporus coccineus			
293.	44221	Xalocoa ocellata			
294.	28186	Xanthoparmelia versicolor			
Plantae					
	3249	Acacia hurkittii (Sandhill Wattle)			
295. 296.		Acacia burkittii (Sandhill Wattle) Acacia caesaneura			
296. 297.		Acacia calesaneura  Acacia colletioides (Wait-a-while)			
297. 298.		Acacia coiletioldes (Wait-a-Wnile) Acacia coolgardiensis (Spinifex Wattle)			
299. 299.		Acacia desertorum var. desertorum			
300.		Acacia desertorum var. desertorum  Acacia duriuscula			
300.		Acacia effusifolia			
301.		Acacia erimophila var. eremophila			
303.		Acacia eremophila var. variabilis		P3	
304.		Acacia erinacea			
305.		Acacia helmsiana			
306.		Acacia hemiteles			
307.		Acacia heteroneura var. jutsonii			
308.		Acacia inceana subsp. inceana			
309.		Acacia jennerae			
310.		Acacia ligulata (Umbrella Bush, Watarka)			
311.		Acacia longispinea			
312.		Acacia merrallii			
313.		Acacia mulganeura			
314.		Acacia murrayana (Sandplain Wattle)			
315.		Acacia nigripilosa subsp. nigripilosa			
316.		Acacia oswaldii (Miljee, Nelia)			
317.		Acacia quadrimarginea			
318.		Acacia ramulosa (Horse Mulga)			
			Department	of Biodiversity,	WESTERN







	Name ID	Species Name	Naturalised	Conservation Code	<sup>1</sup> Endemic To Query Area
319.		Acacia ramulosa var. ramulosa			
320.		Acacia sibina			
321. 322.		Acacia sibirica (Bastard Mulga) Acacia synchronicia			
323.		Acacia tetragonophylla (Kurara, Wakalpuka)			
324.		Acacia xerophila var. xerophila			
325.	7817	Actinobole uliginosum (Flannel Cudweed)			
326.	18163	Actinotus sp. Comet Vale (A.V. Milewski AVM 1093)			
327.		Alectryon oleifolius subsp. canescens			
328.		Allocasuarina eriochlamys subsp. eriochlamys			
329. 330.		Allocasuarina helmsii Allocasuarina spinosissima			
331.		Alternanthera nodiflora (Common Joyweed)			
332.		Aluta aspera subsp. aspera			
333.	6565	Alyxia buxifolia (Dysentery Bush)			
334.		Alyxia tetanifolia		P3	
335.		Amphipogon caricinus var. caricinus			
336.		Amyema benthamii  Amyema fitzgaraldii (Pinguphan Miatlaton)			
337. 338.		Amyema fitzgeraldii (Pincushion Mistletoe)  Amyema gibberula var. gibberula			
339.		Amyema miquelii (Stalked Mistletoe)			
340.		Amyema nestor			
341.		Androcalva luteiflora (Yellow-flowered Rulingia)			
342.	7836	Angianthus tomentosus (Camel-grass)			
343.		Anthotroche pannosa (Felted Anthotroche)			
344. 345.		Arthropodium sp. Goldfields (H. Pringle 2188) Asteridea athrixioides			
345. 346.		Attiplex codonocarpa (Flat-topped Saltbush)			
347.		Atriplex coordicarpa (For Saltbush)			
348.		Atriplex nana			
349.	2469	Atriplex nummularia (Old Man Saltbush)			
350.	11516	Atriplex nummularia subsp. spathulata (Old Man Saltbush)			
351.		Atriplex paludosa (Marsh Saltbush)			
352. 353.		Atriplex quadrivalvata var. quadrivalvata			
353. 354.		Atriplex quadrivalvata var. quadrivalvata Atriplex stipitata (Mallee Saltbush)			
355.		Atriplex vesicaria (Bladder Saltbush)			
356.		Austrostipa eremophila			
357.	17246	Austrostipa nitida			
358.		Austrostipa platychaeta			
359.		Austrostipa scabra			
360.		Bertya dimerostigma  Poorbovia coccines (Tex Vine, With Italy)			
361. 362.		Boerhavia coccinea (Tar Vine, Wituka) Bossiaea walkeri			
363.		Brachychiton gregorii (Desert Kurrajong, Ngalta)			
364.		Brachyscome ciliaris			
365.	7413	Brunonia australis (Native Cornflower)			
366.	19069	Brunonia sp. Goldfields (K.R. Newbey 6044)			
367.		Bryum lanatum  Dult and the land at the			
368. 369.		Bulbostylis barbata  Bursaria occidentalis			
369. 370.		Bursaria occidentalis  Calandrinia eremaea (Twining Purslane)			
371.		Calandrinia elemaca (Twining Fursiane)  Calandrinia lehmannii			
372.	2860	Calandrinia polyandra (Parakeelya)			
373.	48773	Calandrinia quartzitica		P1	
374.		Calandrinia sculpta			
375.		Calandrinia translucens			
376.		Callistemon phoeniceus (Lesser Bottlebrush, Dubarda)			
377. 378.		Callitris columellaris (White Cypress Pine) Callitris preissii (Rottnest Island Pine, Maro)			
379.		Calotis hispidula (Bindy Eye)			
380.		Calytrix amethystina			
381.		Calytrix birdii			
382.	13654	Calytrix breviseta subsp. stipulosa			
383.		Calytrix watsonii			
384.		Carthamus lanatus (Saffron Thistle)	Υ		
385. 386.		Casuarina pauper (Black Oak) Centipeda thespidioides (Desert Sneezewood)			
387.		Centrolepis eremica			
388.		Cephalipterum drummondii (Pompom Head)			
			Department of	Biodiversity,	MESTERN







	Name ID	Species Name	Naturalised	Conservation Code	<sup>1</sup> Endemic To Que Area
389.	7924	Ceratogyne obionoides (Wingwort)			
390.	5491	Chamelaucium ciliatum			
391.	12818	Cheilanthes sieberi subsp. sieberi			
392.	2487	Chenopodium curvispicatum			
393.	765	Chrysitrix distigmatosa			
394.	47153	Chrysocephalum apiculatum subsp. glandulosum			
395.	47074	Chrysocephalum apiculatum subsp. norsemanense		P3	
396.	7933	Chthonocephalus pseudevax (Woolly Groundheads)			
397.	2778	Codonocarpus cotinifolius (Native Poplar, Kundurangu)			
398.	4566	Comesperma volubile (Love Creeper)			
399.	40927	Commersonia magniflora subsp. oblongifolia			
400.	6612	Convolvulus clementii			
401.	7939	Conyza bonariensis (Flaxleaf Fleabane)	Υ		
402.	7950	Cratystylis microphylla (Small-leaved Grey Bush)			
403.	6955	Crenidium spinescens			
404.	16183	Cryptandra aridicola			
405.	48865	Cucumis myriocarpus subsp. myriocarpus	Υ		
406.	809	Cyperus rigidellus			
407.	814	Cyperus squarrosus			
408.	7480	Dampiera tenuicaulis (Slender-stemmed Dampiera)			
409.	6218	Daucus glochidiatus (Australian Carrot)			
410.	3813	Daviesia grahamii			
411.	6759	Dicrastylis flexuosa			
412.	2498	Didymanthus roei			
413.	19854	Dillwynia sp. Coolgardie (V.E. Sands 637.3.1)			
414.	2799	Disphyma crassifolium (Round-leaved Pigface)			
415.	7961	Dittrichia graveolens (Stinkwort)	Υ		
416.	4752	Dodonaea adenophora			
417.	4753	Dodonaea amblyophylla			
418.	4769	Dodonaea lobulata (Bead Hopbush)			
419.	4779	Dodonaea rigida			
420.	11247	Dodonaea viscosa subsp. angustissima			
421.	6966	Duboisia hopwoodii (Pituri, Kundugu)			
422.		Dysphania plantaginella			
423.		Elatine macrocalyx		P3	
424.		Eleocharis papillosa		P3	
425.		Enekbatus cryptandroides			
426.		Eragrostis eriopoda (Woollybutt Grass, Wangurnu)			
427.		Eragrostis falcata (Sickle Lovegrass)			
428.		Eremophila alternifolia (Poverty Bush)			
429.		Eremophila caperata			
430.		Eremophila clarkei (Turpentine Bush)			
431.		Eremophila decipiens subsp. decipiens			
432.		Eremophila drummondii			
433.		Eremophila eriocalyx (Desert Pride)			
434.		Eremophila forrestii (Wilcox Bush)			
434.		Eremophila forrestii subsp. forrestii			
436.		Eremophila georgei			
		Eremophila glabra subsp. albicans			
437. 438.		Eremophila glabra subsp. albicans Eremophila glabra subsp. glabra			
438.					
		Eremophila granitica (Thin Isosod Poverty Bush)			
440.		Eremophila granitica (Thin-leaved Poverty Bush)			
441.		Eremophila interstans subsp. interstans			
442.		Eremophila latrobei subsp. latrobei			
443.		Eremophila miniata (Kopi Poverty Bush)			
444.		Eremophila oldfieldii subsp. angustifolia			
445.		Eremophila oppositifolia subsp. angustifolia			
446.		Eremophila pantonii			
447.		Eremophila parvifolia subsp. auricampa			
448.		Eremophila platythamnos subsp. exotrachys			
449.		Eremophila platythamnos subsp. platythamnos			
450.		Eremophila psilocalyx			
451.		Eremophila pustulata (Warted Eremophila)			
452.		Eremophila scoparia (Broom Bush ()			
453.	7269	Eremophila serrulata (Serrate-leaved Eremophila)			
		Eremophila sp.			
454.		Eremophila spuria			
454. 455.	15168				
		Eriachne pulchella subsp. pulchella			
455.	16486				










1972		Name ID	Species Name	Naturalised	Conservation Code	<sup>1</sup> Endemic To Query Area
441.   14.00	459.	12739	Erymophyllum ramosum			
1920						
441-0-   Case-Spirace Coloration Control Patient February						
4-64.   555   Ευκερόγια σειστιαν (Victora Desard Males)     4-65.   5-65   Ευκερόγια σειστιαν (Victora Desard Males)     4-66.   5-65   Ευκερόγια σειστιαν (Victora Desard Males)     4-76.   5-65   Ευκερόγια σειστιαν (Victora Desard Males)     4-76.   1-76   Ευκερόγια σειστιαν (Victora Desard Males)     4-77.   5-76   Ευκερόγια σειστιαν (Victora) Desard Males)     4-77.   5-76   Ευκερόγια σειστιαν (Victora) Desard Males)     4-77.   5-76   Ευκερόγια σειστιαν (Victora) Desard Males)     4-78.   5-76   Ευκερόγια σειστιαν (Victora) Desard Males)     4-78.   5-76   Ευκερόγια σειστιαν (Δεταγα Δεταγα						
481b.         5000 Exclosylation conformacy (Victorian Deard Nation)           481c.         5612 February (Victorian)           487.         5612 February (Victorian)           488.         1349 Consignation exhibitorians (Simplican Deard Nation)           489.         1349 Consignation (Victorian)           470.         5610 Consignation programs (Annabe Control           471.         5612 Consignation (Victorian)           472.         5615 Consignation (Victorian)           473.         5615 Consignation (Victorian)           474.         3618 Consignation (Victorian)           475.         5615 Consignation (Victorian)           476.         3618 Consignation (Victorian)           477.         3619 Consignation (Victorian)           478.         3619 Consignation (Victorian)           479.         3610 Consignation (Victorian)           470.         3610 Consignation (Victorian)           471.         3610 Consignation (Victorian)           472.         3610 Consignation (Victorian)           473.         3611 Consignation (Victorian)           474.         3612 Consignation (Victorian)           475.         3612 Consignation (Victorian)           476.         3612 Consignation (Victorian)           477.         3610						
667.   5502   Elvalopius educorousia sindup altrocorousia	465.					
488.   33-49   Europipus obtomicrones subsp. obtomicrones	466.	5612	Eucalyptus cylindrocarpa (Woodline Mallee)			
450,   1534   Exception obtervioration state, plantomenula						
470.         5950         Europious genicity (Yoren)           471.         5950         Europious genicity (Yoren)           472.         5950         Europious (Incontinues)           474.         31950         Europious (Incontinues)           475.         13950         Europious (Incontinues)           476.         13050         Europious (Incontinues)           477.         5751         Europious (Incontinues)           478.         13050         Europious (Incontinues)           478.         13037         Europious (Incontinues)           478.         13037         Europious (Incontinues)           480.         5725         Europious (Incontinues)           481.         5726         Europious (Incontinues)           482.         2001         Europious (Incontinues)           483.         5747         Europious (Incontinues)           484.         5751         Europious (Incontinues)           485.         5752         Europious (Incontinues)           486.         5753         Europious (Incontinues)           487.         1277         Europious (Incontinues)           488.         5733         Europious (Incontinues)           489.         5733						
471.         560E         Euckophysis proclinals (Griffithe Story Gum)           472.         567E         Euckophysis potrials (Griffithe Story Gum)           473.         567E         Euckophysis potralisation (James Automatics)         P4           476.         1508E         Euckophysis potralisation (James Automatics)         P4           476.         1508E         Euckophysis potraportis automatics (Minkel)           478.         1503D         Euckophysis potraportis automatics (Minkel)           478.         1503D         Euckophysis potraportis (Minkele)           480.         572E         Euckophysis potraportis (Minkele)           481.         572E         Euckophysis devices (Edited Minkele)           482.         2020         Euckophysis and Euckophysis (Edited Minkele)           483.         574F         Euckophysis and Euckophysis (Edited Minkele)           484.         574E         Euckophysis and Euckophysis (Edited Minkele)           485.         574E         Euckophysis and Euckophysis (Edited Minkele)           486.         576E         Euckophysis and Euckophysis (Edited Minkele)           487.         22070         Euckophysis and Euckophysis (Edited Minkele)           488.         574E         Euckophysis and Euckophysis (Edited Minkele)           489.						
472.         5656         Escalyptus of utilitarial (Gardian's Carly Coun)           474.         31815         Escalyptus, Introni studies patroni         P4           475.         18956         Escalyptus interportus plant March Mental         P4           476.         18956         Escalyptus interportus plant March Mental         P4           477.         18027         Escalyptus interportus plant March Mental         P4           478.         18032         Escalyptus interportus plant March Mental         P4           479.         18032         Escalyptus interportus plant March Mental         P4           481.         5725         Escalyptus opticas (Galfertal Marko)         P4           482.         20101         Escalyptus opticas (Galfertal Marko)           483.         5761         Escalyptus opticas (Galfertal Marko)           484.         5761         Escalyptus opticas (Galfertal Marko)           485.         5761         Escalyptus opticas (Galfertal Marko)           486.         5761         Escalyptus opticas (Galfertal Marko)           487.         2071         Escalyptus opticas (Galfertal Marko)           488.         5761         Escalyptus opticas (Fire County opticas (Galfertal Marko)           489.         5762         Escalyptus opticas (						
475. Str. Superior Stront Subsidies (Stront Subsidies) Artonia (Stront Autonia) Artonia (Str						
475.         1958; Euckylpuls ulpotophyla flamow-leared Red Mallere)           476.         6701         Euckylpuls utrapocone lafter, such south           477.         6701         Euckylpuls utrapocone life flore Midnery           478.         1932         Euckylpuls uncokense           480.         672         Euckylpuls uncokense           481.         972         Euckylpuls uncokense           482.         2007         Euckylpuls opticus derival (Mallere)           483.         6747         Euckylpuls underess aufter, obersen           484.         5768         Euckylpuls under State (Stathment Hallere)           485.         5768         Euckylpuls under State (Stathment Hallere)           486.         5768         Euckylpuls under State (Stathment Hallere)           487.         29070         Euckylpuls under State (Stathment Hallere)           488.         5769         Euckylpuls under State (Stathment Hallere)           489.         2013         Euckylpuls under State (Stath Hallere)           480.         2013         <	473.					
478. 1006 Eucolystus Incipacional (incident Maria) 478. 1007 Eucolystus Incipacional (incident Maria) 478. 1007 Eucolystus Incipacional (incident Maria) 479. 1003 Eucolystus Incidental Incidental Author,	474.	31815	Eucalyptus jutsonii subsp. jutsonii		P4	
477. 570 Euculypus Incoplores (Real Monte, Moral) 478. 1937 Euculypus Incoplores auto, insopholes 479. 1932 Euculypus Incolness (Interest Malline) 481. 5775 Euculypus ofraces surject ofraces (Carlind Malline) 481. 5776 Euculypus ofraces surject ofraces (Carlind Malline) 482. 2039 Euculypus ofraces surject ofraces (Carlind Malline) 483. 5776 Euculypus opensory (Spublis (Sittleward Malline) 484. 5776 Euculypus spinoprops (Spublis (Sittleward Malline) 485. 5776 Euculypus spinoprops (Spublis (Sittleward Malline) 487. 2077 Euculypus spinoprops (Spublis (Sittleward Malline) 488. 5773 Euculypus spinoprops (Spublis (Sittleward Malline) 489. 2073 Euculypus spinoprops (Spublis (Sittleward Malline) 480. 5802 Euculypus spinopropsis (Foreign (Alline) 481. 1977 Euculypus malateni 482. 1972 Euculypus spinopropsis (Foreign) 483. 2074 Euculypus spinopropsis (Foreign) 484. 1987 Euculypus spinopropsis (Foreign) 485. 500 Erastenia faculda 486. 500 Erastenia faculda 487. 500 Erastenia faculda 488. 511 Erastenia sottos (Bustis) Fizikoria) 589. 510 Erastenia sottos (Bustis) Fizikoria) 580. 510 Erastenia sottos (Bustis) Fizikoria) 580. 511 Erastenia sottos (Bustis) Fizikoria) 580. 512 Erastenia sottos (Bustis) Fizikoria) 581. 513 Erastenia sottos (Bustis) Fizikoria) 582 Erastenia sottos (Bustis) Fizikoria) 583 Euculypus sottos (Bustis) Fizikoria) 584 Erastenia sottos (Bustis) Fizikoria) 585 Erastenia sottos (Bustis) Fizikoria) 586 Erastenia Sottos (Bustis) Fizikoria) 587 Erastenia sottos (Bustis) Fizikoria) 588 Erastenia Erastenia Sottos (Bustis) Fizikoria) 589 Erastenia Erastenia Erastenia Erastenia Erastenia 580 Erastenia Erastenia Erastenia Erastenia 581 Erastenia Erastenia Erastenia Erastenia 581 Erastenia Erastenia Erastenia Erastenia 581 Erastenia Erastenia Erastenia Erastenia 582 Erastenia Erastenia Erastenia Erastenia 583 Erastenia Erastenia Erastenia 583 Erastenia Erastenia E	475.	15682	Eucalyptus leptophylla (Narrow-leaved Red Mallee)			
478. 1007 Exemptor colorated subsp. Recopholes 479. 10073 Exemptor colorated (Collector Maller) 480. 5776 Exemptor colorated (Collector Maller) 481. 5776 Exemptor colorated (Collector Maller) 482. 2008 (Exemptor places author, colorated (Anteller) 483. 5747 (Exemptor places author, colorated (Anteller) 484. 5776 (Exemptor places (Bornation Maller) 485. 5776 (Exemptor places (Bornation Maller) 486. Exemptor places (Bornation Collector Maller) 487. 2007 (Exemptor places (Bornation Collector Maller) 488. 5776 (Exemptor places (Bornation Collector Maller) 489. 2007 (Exemptor places author) 480. Exemptor places (Bornation Collector Maller) 480. 2007 (Exemptor places author) 481. 1702 (Exemptor places author) 482. 1702 (Exemptor places author) 483. 2007 (Exemptor places author) 484. 1907 (Exemptor places author) 485. 2007 (Exemptor places author) 486. 2007 (Exemptor places author) 487. 2007 (Exemptor places author) 488. 500 (Frantienia Insultana (Locale Flowered Frantienia) 489. 2007 (Exemptor places author) 480. 500 (Frantienia Insultana (Locale Flowered Frantienia) 481. 1007 (Frantienia Insultana (Locale Flowered Frantienia) 483. 501 (Frantienia Insultana (Locale Flowered Frantienia) 501 (Frantienia Insultana (Locale Flowered Frantienia) 502 (Frantienia Insultana (Locale Flowered Frantienia) 503 (Frantienia Insultana (Locale Flowered Frantienia) 504 (Frantienia Insultana (Locale Flowered Frantienia) 505 (Frantienia Insultana (Locale Flowered Frantienia) 506 (Frantienia Insultana (Locale Flowered Frantienia) 507 (Frantienia Insultana (Locale Flowered Frantienia) 508 (Frantienia Insultana (Locale Flowered Frantienia) 509 (Frantienia Insultana (Locale Flowered Frantienia) 500 (Frantienia Insultana (Locale Flowered Frantienia) 501 (Frantienia Insultana (Locale Flowered Frantienia) 502 (Frantienia Insultana (Locale Flowered Frantienia) 503 (Frantienia Insultana (Locale Flowered Frantienia) 504 (Frantienia Insultana (Locale Flowered Frantienia) 505 (Frantienia Insultana (Locale Flowered Frantienia) 506 (Frantienia Insult						
479.   19328 Excelliptura incoloration (Collective Malling)						
490.   5726   Euckytus olificials (Orlificials Maller)     491.   2726   Euckytus olificials (Orlificials Maller)     492.   2009   Euckytus olificials olificials olificials     493.   578   Euckytus olificials olificials     494.   576   Euckytus olificials     495.   576   Euckytus allificials     496.   576   Euckytus allificials     496.   576   Euckytus allificials     497.   29710   Euckytus allificials     498.   576   Euckytus allificials     498.   5773   Euckytus allificials     499.   29733   Euckytus allificials     490.   590   Euckytus allificials     490.   590   Euckytus allificials     491.   17072   Euckytus allificials     491.   17072   Euckytus allificials     492.   17072   Euckytus allificials     493.   20742   Euckytus allificials     494.   17072   Euckytus allificials     495.   2000   Frankenia allificials     496.   5200   Frankenia allificials     497.   5200   Frankenia allificials     498.   5200   Frankenia allificials     498.   5201   Frankenia allificials     499.   5201   Frankenia allificials     500.   6143   Glachimosayon aureum (Common Poptiower)     501.   5000   Georghimosayon aureum (Common Poptiower)     502.   1500   Georghimosayon aureum (Common Poptiower)     503.   7695   Goodenia minutolida     504.   7607   Goodenia minutolida     505.   7765   Goodenia minutolida     506.   7767   Goodenia minutolida     507.   7606   Goodenia minutolida     518.   1964   Girevillea acapactolida     519.   1544   Girevillea acapactolida     511.   1655   Girevillea acapactolida     512.   1545   Girevillea acapactolida     513.   1654   Girevillea acapactolida     514.   1656   Girevillea acapactolida     515.   1652   Girevillea acapactolida     516.   1659   Girevillea acapactolida     517.   1676   Goodenia minutolida     518.   1696   Girevillea acapactolida     519.   1623   Girevillea acapactolida     510.   1641   Girevillea acapactolida     511.   1655   Girevillea acapactolida     512.   1656   Girevillea acapactolida     513.   1656   Girevillea acapactolida     51						
481.         5726 Euchyptes otens author oleosa           482.         2009 Euchyptes platycorys (Boorabbin Malloe)           483.         5747 Euchyptus platycorys (Boorabbin Malloe)           485.         5768 Euchyptus splatycorys (Boorabbin Malloe)           486.         Euchyptus sp.           487.         22701 Euchyptus sp.           488.         5732 Euchyptus sp. Mulig Rock (KD. Hill & L.A. S. Johnson KH 2668)           488.         5733 Euchyptus transcontinential (Redrovod Purgul)           489.         22733 Euchyptus splatycomysis (Yorati)           401.         17027 Europrysitis platesperomoises           402.         16722 Europrysitis platesperomoises           403.         2002 Europrysitis platesperomoises           404.         1037 Eucopops splytius (Leafless Ballort)           405.         5200 Frankenia Bauthra (Loose Plowered Frankenia)           405.         5200 Frankenia Bauthra (Loose Plowered Frankenia)           407.         5210 Frankenia Burchatal           408.         5201 Frankenia Burchatal           409.         12780 Globaria teruliaina           409.         12780 Globaria teruliaina           409.         12780 Globaria teruliaina           501.         8002 Ginephoiai teruliaina           502.         1503 Goruphona st						
483. 574 Eucalyptae playcorge (Bocrathin Meline) 484. 576 Eucalyptae simicrophinia (Salmon Cum, Wurak) 485. Eucalyptae simicrophinia (Salmon Cum, Wurak) 486. Eucalyptae simicrophinia (Salmon Cum, Wurak) 487. 3970 Eucalyptae simicrophinia (Salmon Cum, Wurak) 488. 5793 Eucalyptae simicrophinia (Salmon Cum, Wurak) 489. 3973 Eucalyptae simicrophinia (Salmon Cum, Wurak) 480. 5802 Eucalyptae simicrophinia (Salmon Cum, Wurak) 481. 10722 Europhyrus playsaperminia (Yoreal) 482. 16722 Europhyrus playsaperminia (Yoreal) 483. 10702 Europhyrus madeimi 484. 10977 Eucalyptae simicrophinia 485. 5000 Finalismia dictional (Loose Flowered Frankenia) 486. 5000 Finalismia inaltivoa (Loose Flowered Frankenia) 487. 5010 Finalismia puncitata 488. 5012 Finalismia puncitata 489. 12700 Gilberita inaltivoa (Loose Flowered Frankenia) 480. 5012 Finalismia puncitata 5012 Finalismia puncitata 502 Finalismia puncitata 503 Girephosa Isanismima 504 Girephosa Isanismima 505 Gilberita inaltivoa 506 Girephosa Isanismima 507 Finalismia Gilberita inaltivoa (Loose) 508 Girephosa Isanismima 509 Girephosa Isanismima 509 Girephosa Isanismima 500 Girephosa Isanismima 500 Girephosa Isanismima 501 Girephosa Isanismima 502 Girephosa Isanismima 503 Girephosa Isanismima 504 Girephosa Isanismima 505 Girephosa Isanismima 506 Girephosa Isanismima 507 Finalismia Girephosa Isanismima 508 Girephosa Isanismima 509 Girephosa Isanismima 509 Girephosa Isanismima 500						
484. 576 Eucalyptus aptivula (Staff-leaved Malloe) 485. 676 Eucalyptus sealmonophiola (Salmon Gum, Wurak) 486. 6776 Eucalyptus sealmonophiola (Salmon Gum, Wurak) 487. 29701 Eucalyptus sp. Mujag Rock (K.D. Hill & L.A. Johnson KH 2668) 488. 6773 Eucalyptus sealmonophiola (Salmon Gum, Wurak) 489. 29733 Eucalyptus structure (Rodwood, Purgud) 489. 29733 Eucalyptus structure (Victoria Spring Mallee) 480. 5002 Eucalyptus signamensis (Rodwood, Purgud) 481. 11022 Euryomyrius Indeptoses (Rodwood, Purgud) 481. 11022 Euryomyrius Indeptoses 482. 41022 Europyrius maletonia 483. 20742 Euracia rubricarina 484. 10077 Eucacapse aphyllus (Leafiess Ballart) 485. 5000 Frankania Rourida 486. 5000 Frankania Rourida 487. 5010 Frankania Rourida 488. 5112 Frankania setasa (Brasty Frankania) 489. 5112 Frankania setasa (Brasty Frankania) 500. 6143 Gischrocapyon auruum (Common Poptlower) 501. 8002 Grephosis terulusiina 500. 7496 Goodenia baratiman 500. 7496 Goodenia baratiman 500. 7516 Goodenia baratiman 501. 7517 Goodenia mirmulodes 502. 7518 Goodenia havilandii 503. 7619 Goodenia havilandii 504. 767 Goodenia mirmulodes 507. 7656 Goodenia samthosparma (Yellow-seeded Goodenia) 508. 1579 Greviliea eremophila 510. 1461 Gorelina mirmulodes 511. 1684 Greviliea eremophila 512. 1564 Greviliea eremophila 513. 1694 Greviliea eremophila 514. 15954 Greviliea eremophila 515. 2007 Greviliea eremophila 516. 1579 Greviliea eremophila 517. 2007 Greviliea eremophila 518. 2008 Greviliea eremophila 519. 1684 Greviliea mematophylis subsp. puralosia 519. 1684 Greviliea sanissa subsp. puralosia 519. 1694 Greviliea sanissa subsp. puralosia 510. 1695 Greviliea eremophylis subsp. puralosia 511. 2007 Greviliea sanissa subsp. puralosia 512. 1694 Greviliea sanissa subsp. puralosia 513. 2008 Greviliea sanissa subsp. puralosia 514. 1765 Greviliea parassa (Wheel Crev. Dandjir) 515. 2164 Greviliea parassa (Wheel Crev. Dandjir) 517. 2017 Greviliea parassa (Wheel Trev. Dandjir) 518. 217. 1765 Hakea errinyra	482.	20091	Eucalyptus oleosa subsp. oleosa			
485.         8766         Euclaybus Sp.           486.         Euclaybus Sp.           487.         29101         Euclaybus Sp.           488.         5738         Euclaybus transconterentals (Factwood Purgut)           489.         29738         Euclaybus trivalor (Victorial)           490.         5802         Euclaybus vigleamensis (Vorrell)           491.         11702         Euryomyntus maideni           491.         1972         Euryomyntus kaptaspemoides           492.         18722         Euryomyntus maideni           493.         2014 z. Eutlade rubricatina         P3           494.         1097         Euclaspea sphyllus (Leafless Ballari)         P3           495.         5200         Frankenia Buctrad         P3           496.         5205         Frankenia Buctrada         P3           497.         5210         Frankenia Buctrada         P3           498.         5212         Frankenia subtrada (Local Erradiana)         P3           501.         502.         Euclaspea Buctrada Status (Euclass Farakania)         P3           503.         7436         Gischrozaryon aurum (Common Papilower)         P3           504.         7507         Goodenia erramophila <t< th=""><th>483.</th><th>5747</th><th>Eucalyptus platycorys (Boorabbin Mallee)</th><th></th><th></th><th></th></t<>	483.	5747	Eucalyptus platycorys (Boorabbin Mallee)			
486. Eucalyptus sp. Mulga Rock (K.D. Hill & L.A.S. Johnson KH 2688) 487. 29701 Eucalyptus transcontinentals (Radwood, Pungul) 488. 29733 Eucalyptus transcontinentals (Radwood, Pungul) 480. 29733 Eucalyptus transcontinentals (Radwood, Pungul) 481. 17027 Eupromytus Ingiamaniss (Victoris Spring Mallero) 482. 16722 Euryomytus Ingiamaniss (Ingiamanis (Ingiamanis Ingiamanis Ing						
487.         28701         Eucalyptus stynkovinionalis (Redwood, Pungul)           488.         5793         Eucalyptus trivalor (Victoria Spring Mallor)           480.         5802         Eucalyptus vigramensis (Vornel)           491.         17072         Europhytus sylindermoides           492.         17072         Europhytus peliospermoides           493.         20742         Euraka nabricanna         p3           494.         10877         Europhytus deplospermoides           495.         5200         Frankenia feuralida           496.         5206         Frankenia Bushira (Loose Flowerd Frankenia)           497.         5210         Frankenia puncutata           498.         5210         Frankenia puncutata           498.         5212         Frankenia puncutata           499.         12780         Silbarborasoryan aureum (Common Poptlower)           500.         6143         Silschroozayna aureum (Common Poptlower)           501.         503         7695         Goodenia boardinai           504.         7507         Goodenia boardinai           505.         7514         Goodenia boardinai           506.         7527         Goodenia vanthosperma (Yallow-seeded Goodenia)           508		5766				
488.         5793         Eucalyptus transcontinentalis (Redwood, Pungul)           489.         2873         Eucalyptus trivalva (Victoria Spring Mallee)           490.         5802         Eucalyptus vilgarmensi (Vironal)           491.         17027         Euryomytus Belapapermodes           492.         1672         Euryomytus Insidenti           493.         20742         Euroaka nubricanta         p3           494.         10877         Exocarpos aphyllus (Leafless Ballert)         p3           495.         5206         Frankenia Isotifica (Loose Flowered Frankenia)           496.         5206         Frankenia Isotifica (Loose Flowered Frankenia)           497.         5210         Frankenia punctata           498.         5212         Frankenia punctata           499.         12780         Gilberna transfela           500.         6143         Gilberna transfela           501.         8002         Geophois terrusisma           502.         15306         Gamphrena sp. Bellei (D.W. Goodeli 22 15)           503.         7495         Goodenia hardinosele           504.         7507         Goodenia hardinosele           505.         7527         Goodenia varinosele           506.		29701				
488						
1972   Eurycmyrtus Reptospermoides	489.					
492.       16722       Euryomynus maidenii       p3         493.       20742       Eutskir zubricariana       p3         494.       10977       Excaprose aphyllus (Leafless Ballart)	490.	5802	Eucalyptus yilgarnensis (Yorrell)			
493.       20742       Eutaxiar urbrioranna       p3         494.       10977       Excarpos aphyllus (Leafless Ballarr)         496.       5200       Frankenia fecunda         497.       5210       Frankenia sectosa (Eristly Frankenia)         497.       5210       Frankenia sectosa (Eristly Frankenia)         498.       5212       Frankenia sectosa (Eristly Frankenia)         499.       12780       Gilberta tenulcila         500.       6143       Gilschrocasyon aurum (Common Papflower)         501.       8002       Geophosis tenuissima         502.       15306       Goordenia beardinana         503.       7495       Goodenia beardinana         504.       7507       Goodenia beardinana         505.       7518       Goodenia beardinani         506.       7527       Goodenia hardinadii         507.       7565       Goodenia hardinadii         508.       1518       Grevillea auranchiyale         510.       1441       Grevillea pranthra subsp. haplantha         511.       15845       Grevillea juncifolia subsp. termelopita         512.       15844       Grevillea juncifolia subsp. termelopita         513.       19841       Grevillea junc	491.	17027	Euryomyrtus leptospermoides			
494. 10877 Excarpos aphyllus (Leafless Ballart) 495. 5200 Frankenia fecunda 496. 5206 Frankenia fecunda 497. 5210 Frankenia punctata 498. 5212 Frankenia punctata 498. 5212 Frankenia punctata 499. 5210 Frankenia punctata 499. 5212 Frankenia punctata 500. 6143 Glisbrita tenuliolia 500. 6143 Glisbrita tenuliolia 501. 8002 Gnephosis tenuissima 502. 15306 Gomphrena sp. Beiele (D.W. Goodali 3215) 503. 7495 Goodenia berardiana 504. 7507 Goodenia derardiana 505. 7514 Goodenia havilandii 506. 7527 Goodenia vantosperma (Yellow-seeded Goodenia) 507. 7565 Goodenia barniuolodes 508. 1946 Grevillea acacioides 509. 15769 Grevillea acacioides 509. 15769 Grevillea acacioides 509. 15769 Grevillea acacioides 509. 15845 Grevillea incinitolia subsp. haplantha 511. 15845 Grevillea juncifolia subsp. temulenta 513. 19541 Grevillea inematophylia subsp. panicosta 514. 19543 Grevillea nematophylia subsp. panicosta 515. 15849 Grevillea nematophylia subsp. panicosta 516. 15878 Grevillea acasiosa subsp. supraplana 517. 2077 Grevillea acasiosa subsp. supraplana 518. 19843 Grevillea acasiosa subsp. supraplana 519. 12823 Grevillea acasiosa subsp. supraplana 519. 12823 Grevillea acasiosa subsp. supraplana 522. 2830 Gunnopsis sadifica (Stutrs Piglico) 523. 2784 Gyrostemon ramulosus (Corkybark) 524. 2163 Alakea francisiana (Emu Tree) 525. 2182 Hakea minyma						
496. 5206 Frankenia facunda 496. 5206 Frankenia facunda 497. 5210 Frankenia purcata 498. 5212 Frankenia setosa (Bristy Frankenia) 499. 12780 Gilberta tenuliolia 500. 6143 Gilschrocaryon aureum (Common Popflower) 501. 8002 Gnephosis tenuissima 502. 15306 Gomphrena sp. Belele (D.W. Goodall 3215) 503. 7495 Goodenia berardiana 504. 7507 Goodenia erremphila 505. 7514 Goodenia havilandii 506. 7527 Goodenia mimuloides 507. 7565 Goodenia mimuloides 507. 7565 Goodenia mimuloides 508. 1946 Grevillea acacioides 509. 6769 Grevillea eremophila 511. 15845 Grevillea eremophila 512. 15844 Grevillea juncifolia subsp. paplantha 513. 19541 Grevillea inematophylia subsp. paplantha 514. 19543 Grevillea inematophylia subsp. paplantha 515. 19542 Grevillea inematophylia subsp. paplantha 516. 19543 Grevillea nematophylia subsp. panlacosta 517. 2077 Grevillea nematophylia subsp. panlacosta 518. 19543 Grevillea nematophylia subsp. panlacosta 519. 19543 Grevillea nematophylia subsp. panlacosta 519. 12823 Grevillea nematophylia subsp. panlacosta 519. 12823 Grevillea sarissa subsp. recitiepala 520. 13458 Grevillea sarissa subsp. sarissa 521. 2007 Ginniopsis quadrifida (Sturts Pigface) 522. 2810 Gunniopsis supelirida (Sturts Pigface) 523. 2182 Hakea minyme 524. 2163 Hakea francisiana (Erm Tree) 525. 2182 Hakea preissi (Needle Tree, Dandjin) 527. 17556 Hakea recurva subsp. arida					P3	
496. 5206 Frankenia laxillora (Loose Flowered Frankenia) 497. 5210 Frankenia punciata 498. 5212 Frankenia setosa (Bristly Frankenia) 499. 12780 Gibberta tenulifolia 500. 6143 Glischrocaryon aureum (Common Popflower) 501. 8002 Gnephosis tenuissima 502. 115306 Gomphrena sp. Belele (D.W. Goodell 3215) 503. 7495 Goodenia berardiane 504. 7507 Goodenia deremophila 505. 7514 Goodenia havilandii 506. 7527 Goodenia minuloides 507. 7565 Goodenia minuloides 507. 7565 Goodenia manuloides 508. 1946 Grevillea acacioides 509. 1949 Grevillea puncifolia subsp. puncifolia 510. 14413 Grevillea haplantha subsp. haplantha 511. 15845 Grevillea incifolia subsp. puncifolia 512. 15844 Grevillea incifolia subsp. puncifolia 513. 19541 Grevillea mematophylla subsp. nematophylla 514. 19543 Grevillea nematophylla subsp. piancosta 515. 19542 Grevillea nematophylla subsp. piancosta 516. 19543 Grevillea nematophylla subsp. piancosta 517. 2077 Grevillea pricoperma 518. 2088 Grevillea oligomera 519. 12823 Grevillea oligomera 519. 12823 Grevillea sarissa subsp. recitepale 520. 13458 Grevillea sarissa subsp. recitepale 521. 2807 Gunniopsis quadrifida (Sturts Pigface) 522. 2810 Gunniopsis spelfraga 523. 2784 Gyrostenon ramulosus (Corkybark) 524. 2163 Hakea francisiana (Emu Tree) 525. 2182 Hakea priessii (Needle Tree, Dandjin) 527. 17556 Hakea recurva subsp. parida						
498. 5212 Frankenia setosa (Bristly Frankenia) 499. 12780 Gilberta tenulolia 500. 6143 Gilsertocaryon aureum (Common Popflower) 501. 8002 Gnephosis tenuissima 502. 15306 Gomphrena sp. Belele (D.W. Goodali 32 15) 503. 7495 Goodenia berardiana 504. 7507 Goodenia brardiania 505. 7514 Goodenia havilandii 506. 7527 Goodenia arimuloides 507. 7565 Goodenia vanthosperma (Yellow-seeded Goodenia) 508. 1946 Grevillea acacioides 509. 15769 Grevillea eremophila 510. 14413 Grevillea alpantha subsp. haplantha 511. 15845 Grevillea juncifolia subsp. juncifolia 512. 15844 Grevillea juncifolia subsp. juncifolia 513. 15941 Grevillea anematophylla subsp. nematophylla 514. 19543 Grevillea nematophylla subsp. nematophylla 515. 19842 Grevillea nematophylla subsp. nematophylla 516. 19978 Grevillea aperisse subsp. supraplana 517. 2077 Grevillea pierosperma 518. 2088 Grevillea sarissa (Wheel Grevillea) 519. 12823 Grevillea sarissa subsp. sarissa 521. 2807 Gunniopsis septifraga 522. 2784 Gymostemon ramulosus (Corkybark) 523. 2784 Hakea rimuyma 524. 2163 Hakea rimuyma 525. 2182 Hakea rimuyma						
499.         12780 Gilberta tenuifolia           500.         6143 Gilschrocaryon aureum (Common Poptlower)           501.         8002 Gnophosis tenuissima           502.         15306 Gomphrena sp. Belele (D.W. Goodall 3215)           503.         7495 Goodenia berardiana           504.         7507 Goodenia denomphila           505.         7514 Goodenia havilandii           506.         7527 Goodenia mimuloides           507.         7565 Goodenia mimuloides           508.         1946 Grevillea acacioides           509.         15769 Grevillea aremophila           510.         14413 Grevillea aremophila           511.         15845 Grevillea princifolia subsp. inacifolia           512.         15844 Grevillea juncifolia subsp. pematophylla           513.         19541 Grevillea mematophylla subsp. pelaricosta           515.         19542 Grevillea nematophylla subsp. pelaricosta           515.         19542 Grevillea nematophylla subsp. supraplana           516.         15978 Grevillea sarissa subsp. secitiepala           520.         13456 Grevillea sarissa subsp. secitiepala           521.         2807 Gunniopsis sputifida (Stuts Pigface)           522.         2810 Gunniopsis sputifida           523.         2182 Hakea minyme	497.	5210	Frankenia punctata			
500. 6143 Glischrocaryon aureum (Common Popflower) 501. 8002 Gnephosis tenusisima 502. 15306 Gonphrena sp. Belele (D.W. Goodall 3215) 503. 7495 Goodenia berardiana 504. 7507 Goodenia eremophila 505. 7514 Goodenia havilandii 506. 7527 Goodenia minulioides 507. 7565 Goodenia minulioides 508. 1946 Grevillea acacioides 509. 15769 Grevillea eremophila 510. 14413 Grevillea acacioides 511. 15845 Grevillea juncifolia subsp. haplantha 511. 15845 Grevillea juncifolia subsp. haplantha 511. 15844 Grevillea juncifolia subsp. temulenta 513. 19541 Grevillea nematophylia subsp. nematophylia 514. 19543 Grevillea nematophylia subsp. palanosta 515. 19542 Grevillea inematophylia subsp. supraplana 516. 15978 Grevillea operate 517. 2077 Grevillea ermatophylia subsp. supraplana 518. 2088 Grevillea sarissa (Wheel Grevillea) 519. 12823 Grevillea sarissa (Wheel Grevillea) 520. 13458 Grevillea sarissa subsp. sarissa 521. 2807 Gunniopsis quadrifide (Sturts Pydace) 522. 2810 Gunniopsis quadrifide (Sturts Pydace) 523. 2784 Gyrostemon ramulosus (Corkybark) 524. 2163 Hakea francisiana (Emu Tree) 525. 2184 Hakea minimma 527. 17556 Hakea recurva subsp. narida	498.	5212	Frankenia setosa (Bristly Frankenia)			
501.         8002         Gnephosis tenuissima           502.         15306         Gomphrena sp. Belele (D.W. Goodall 3215)           503.         7495         Goodenia berardiana           504.         7507         Goodenia havilandii           505.         7514         Goodenia mimuloides           507.         7565         Goodenia mimuloides           508.         1946         Grevillea arendoides           509.         15769         Grevillea eremophila           510.         14413         Grevillea eremophila           511.         15845         Grevillea inpunifolia subsp. puncifolia           512.         15844         Grevillea inpunifolia subsp. temulenta           513.         19541         Grevillea nematophylla subsp. nematophylla           514.         19543         Grevillea nematophylla subsp. punicosta           515.         19542         Grevillea nematophylla subsp. punicosta           516.         15978         Grevillea pterosperma           517.         2077         Grovillea pterosperma           519.         12823         Grevillea sarissa subsp. rectitepala           521.         2807         Gunniopsis quadrifia (Sturts Pgface)           522.         2810         Gunn						
<ul> <li>502. 15306 Gomphrena sp. Belele (D.W. Goodall 3215)</li> <li>503. 7495 Goodenia berardiana</li> <li>504. 7507 Goodenia eremophila</li> <li>505. 7514 Goodenia havilandii</li> <li>506. 7527 Goodenia mimuloides</li> <li>507. 7565 Goodenia xanthosperma (Yellow-seeded Goodenia)</li> <li>508. 1946 Grevillea accioides</li> <li>509. 15769 Grevillea eremophila</li> <li>510. 14413 Grevillea haplantha subsp. haplantha</li> <li>511. 15845 Grevillea haplantha subsp. juncifolia</li> <li>512. 15844 Grevillea juncifolia subsp. temulenta</li> <li>513. 19541 Grevillea nematophylla subsp. nematophylla</li> <li>514. 19543 Grevillea nematophylla subsp. planicosta</li> <li>515. 19542 Grevillea nematophylla subsp. supraplana</li> <li>516. 15978 Grevillea oligomera</li> <li>517. 2077 Grevillea pterosperma</li> <li>518. 2088 Grevillea sarissa (Wheel Grevillea)</li> <li>519. 21823 Grevillea sarissa subsp. sertispala</li> <li>520. 13458 Grevillea sarissa subsp. sarissa</li> <li>521. 2807 Gunniopsis quadrifida (Sturs Pigface)</li> <li>522. 2810 Gunniopsis septifraga</li> <li>523. 2784 Gyrostemon ramulosus (Corkybark)</li> <li>524. 2163 Hakea francisiana (Emu Tree)</li> <li>525. 218 Hakea francisiana (Emu Tree)</li> <li>527. 17556 Hakea recurva subsp. arida</li> </ul>						
503.       7495       Goodenia berardiana         504.       7507       Goodenia havilandii         505.       7514       Goodenia havilandii         506.       7527       Goodenia havilandii         507.       7565       Goodenia xanthosperma (Yellow-seeded Goodenia)         508.       1946       Grevillea acacicides         509.       15769       Grevillea aeacicides         510.       14413       Grevillea aematophilla         511.       15845       Grevillea juncifolia subsp. juncifolia         512.       15844       Grevillea juncifolia subsp. temulenta         513.       19541       Grevillea nematophylla subsp. nematophylla         514.       19543       Grevillea nematophylla subsp. planicosta         515.       19542       Grevillea nematophylla subsp. supraplana         516.       15978       Grevillea petrosperma         517.       2077       Grevillea petrosperma         518.       2088       Grevillea sarissa subsp. rectitepala         520.       13458       Grevillea sarissa subsp. sarissa         521.       2807       Gunniopsis quadrifida (Sturts Pigface)         522.       2810       Gunniopsis septifraga         523.       2784			•			
504. 7507 Goodenia eremophila 505. 7514 Goodenia havilandii 506. 7527 Goodenia mimuloides 507. 7565 Goodenia mimuloides 508. 1946 Grevillea acacioides 509. 15769 Grevillea acacioides 509. 15769 Grevillea eremophila 510. 14413 Grevillea juncitolia subsp. haplantha 511. 15845 Grevillea juncitolia subsp. juncifolia 512. 15844 Grevillea juncitolia subsp. juncifolia 513. 19541 Grevillea juncitolia subsp. temulenta 514. 19543 Grevillea nematophylla subsp. nematophylla 515. 19542 Grevillea nematophylla subsp. planicosta 515. 19542 Grevillea nematophylla subsp. supraplana 516. 15978 Grevillea oligomera 517. 2077 Grevillea piterosperma 518. 2088 Grevillea sarissa (Wheel Grevillea) 519. 12823 Grevillea sarissa subsp. rectitepala 520. 13458 Grevillea sarissa subsp. sarissa 521. 2807 Gunniopsis quadrifida (Sturts Pigface) 522. 2810 Gunniopsis septifraga 523. 2784 Gyostermor namulosus (Corkybark) 524. 2163 Hakea francisiana (Emu Tree) 525. 2182 Hakea minyma 526. 2186 Hakea preissii (Needle Tree, Dandjin) 527. 17556 Hakea recurva subsp. arida						
506. 7527 Goodenia mimuloides 507. 7565 Goodenia xanthosperma (Yellow-seeded Goodenia) 508. 1946 Grevillea acacioides 509. 15769 Grevillea haplantha subsp. haplantha 510. 14413 Grevillea haplantha subsp. haplantha 511. 15845 Grevillea juncifolia subsp. juncifolia 512. 15844 Grevillea juncifolia subsp. temulenta 513. 19541 Grevillea nematophylla subsp. nematophylla 514. 19543 Grevillea nematophylla subsp. planicosta 515. 19542 Grevillea nematophylla subsp. supraplana 516. 15978 Grevillea nematophyla subsp. supraplana 517. 2077 Grevillea oligomera 518. 2088 Grevillea sarissa (Wheel Grevillea) 519. 12823 Grevillea sarissa subsp. rectitepala 520. 13488 Grevillea sarissa subsp. rectitepala 521. 2807 Gunniopsis quadrilida (Sturts Pigface) 522. 2810 Gunniopsis spetifraga 523. 2784 Gyrostemon ramulosus (Corkybark) 524. 2163 Hakea rincisana (Emu Tree) 525. 2182 Hakea minyma 526. 2196 Hakea preissii (Needle Tree, Dandjin) 527. 17556 Hakea recurva subsp. arida						
507. 7565 Goodenia xanthosperma (Yellow-seeded Goodenia) 508. 1946 Grevillea acacioides 509. 15769 Grevillea eremophila 510. 14413 Grevillea premophila 511. 15845 Grevillea juncifolia subsp. puncifolia 512. 15844 Grevillea juncifolia subsp. temulenta 513. 19541 Grevillea nematophylla subsp. pematophylla 514. 19543 Grevillea nematophylla subsp. pematophylla 515. 19542 Grevillea nematophylla subsp. supraplana 516. 19543 Grevillea nematophylla subsp. supraplana 517. 2077 Grevillea pterosperma 518. 2088 Grevillea sarissa (Wheel Grevillea) 519. 12823 Grevillea sarissa subsp. sectitepala 520. 13458 Grevillea sarissa subsp. sectitepala 521. 2807 Gunniopsis quadrifiad (Sturts Pigface) 522. 2810 Gunniopsis septifraga 523. 2784 Gyrostemon ramulosus (Corkybark) 524. 2163 Hakea francisiana (Emu Tree) 525. 2182 Hakea minyma 526. 2196 Hakea preissii (Needle Tree, Dandjin) 527. 17556 Hakea recurva subsp. arida	505.	7514	Goodenia havilandii			
508. 1946 Grevillea acacioides 509. 15769 Grevillea eremophila 510. 14413 Grevillea haplantha subsp. haplantha 511. 15845 Grevillea juncifolia subsp. juncifolia 512. 15844 Grevillea juncifolia subsp. temulenta 513. 19541 Grevillea nematophylla subsp. nematophylla 514. 19543 Grevillea nematophylla subsp. planicosta 515. 19542 Grevillea nematophylla subsp. supraplana 516. 15978 Grevillea oligomera 517. 2077 Grevillea plerosperma 518. 2088 Grevillea sarissa (Wheel Grevillea) 519. 12823 Grevillea sarissa subsp. rectitepala 520. 13458 Grevillea sarissa subsp. rectitepala 521. 2807 Gunniopsis quadrifida (Sturts Pigface) 522. 2810 Gunniopsis septifraga 523. 2784 Gyrostemon ramulosus (Corkybark) 524. 2163 Hakea francisiana (Emu Tree) 525. 2182 Hakea minyma 526. 2196 Hakea riecurva subsp. arida	506.	7527	Goodenia mimuloides			
<ul> <li>509. 15769 Grevillea eremophila</li> <li>510. 14413 Grevillea haplantha subsp. haplantha</li> <li>511. 15845 Grevillea juncifolia subsp. juncifolia</li> <li>512. 15844 Grevillea juncifolia subsp. temulenta</li> <li>513. 19541 Grevillea nematophylla subsp. nematophylla</li> <li>514. 19543 Grevillea nematophylla subsp. planicosta</li> <li>515. 19542 Grevillea nematophylla subsp. supraplana</li> <li>516. 15978 Grevillea oligomera</li> <li>517. 2077 Grevillea pterosperma</li> <li>518. 2088 Grevillea sarissa (Wheel Grevillea)</li> <li>519. 12823 Grevillea sarissa subsp. rectitepala</li> <li>520. 13458 Grevillea sarissa subsp. sarissa</li> <li>521. 2807 Gunniopsis quadrifida (Sturts Pigface)</li> <li>522. 2810 Gunniopsis septifraga</li> <li>524. 2163 Hakea francisiana (Emu Tree)</li> <li>525. 2182 Hakea minyma</li> <li>526. 2196 Hakea recurva subsp. arida</li> </ul>			, ,			
<ul> <li>510. 14413 Grevillea haplantha subsp. haplantha</li> <li>511. 15845 Grevillea juncifolia subsp. juncifolia</li> <li>512. 15844 Grevillea juncifolia subsp. temulenta</li> <li>513. 19541 Grevillea nematophylla subsp. nematophylla</li> <li>514. 19543 Grevillea nematophylla subsp. planicosta</li> <li>515. 19542 Grevillea nematophylla subsp. supraplana</li> <li>516. 15978 Grevillea oligomera</li> <li>517. 2077 Grevillea pterosperma</li> <li>518. 2088 Grevillea sarissa (Wheel Grevillea)</li> <li>519. 12823 Grevillea sarissa subsp. rectitepala</li> <li>520. 13458 Grevillea sarissa subsp. sarissa</li> <li>521. 2807 Gunniopsis quadrifida (Sturts Pigface)</li> <li>522. 2810 Gunniopsis spetifraga</li> <li>524. 2163 Hakea francisiana (Emu Tree)</li> <li>525. 2182 Hakea minyma</li> <li>526. 2196 Hakea preissii (Needle Tree, Dandjin)</li> <li>527. 17556 Hakea recurva subsp. arida</li> </ul>						
511. 15845 Grevillea juncifolia subsp. juncifolia 512. 15844 Grevillea juncifolia subsp. temulenta 513. 19541 Grevillea nematophylla subsp. nematophylla 514. 19543 Grevillea nematophylla subsp. planicosta 515. 19542 Grevillea nematophylla subsp. supraplana 516. 15978 Grevillea oligomera 517. 2077 Grevillea plerosperma 518. 2088 Grevillea sarissa (Wheel Grevillea) 519. 12823 Grevillea sarissa subsp. rectitepala 520. 13458 Grevillea sarissa subsp. sarissa 521. 2807 Gunniopsis quadrifida (Sturts Pigface) 522. 2810 Gunniopsis septifraga 523. 2784 Gyrostemon ramulosus (Corkybark) 524. 2163 Hakea francisiana (Emu Tree) 525. 2182 Hakea minyma 526. 2196 Hakea preissii (Needle Tree, Dandjin) 527. 17556 Hakea recurva subsp. arida						
<ul> <li>512. 15844 Grevillea juncifolia subsp. temulenta</li> <li>513. 19541 Grevillea nematophylla subsp. nematophylla</li> <li>514. 19543 Grevillea nematophylla subsp. planicosta</li> <li>515. 19542 Grevillea nematophylla subsp. supraplana</li> <li>516. 15978 Grevillea oligomera</li> <li>517. 2077 Grevillea plerosperma</li> <li>518. 2088 Grevillea sarissa (Wheel Grevillea)</li> <li>519. 12823 Grevillea sarissa subsp. rectitepala</li> <li>520. 13458 Grevillea sarissa subsp. rectitepala</li> <li>521. 2807 Gunniopsis quadrifida (Sturts Pigface)</li> <li>522. 2810 Gunniopsis septifraga</li> <li>523. 2784 Gyrostemon ramulosus (Corkybark)</li> <li>524. 2163 Hakea francisiana (Emu Tree)</li> <li>525. 2182 Hakea minyma</li> <li>526. 2196 Hakea recurva subsp. arida</li> </ul>						
<ul> <li>513. 19541 Grevillea nematophylla subsp. nematophylla</li> <li>514. 19543 Grevillea nematophylla subsp. planicosta</li> <li>515. 19542 Grevillea nematophylla subsp. supraplana</li> <li>516. 15978 Grevillea oligomera</li> <li>517. 2077 Grevillea pterosperma</li> <li>518. 2088 Grevillea sarissa (Wheel Grevillea)</li> <li>519. 12823 Grevillea sarissa subsp. rectitepala</li> <li>520. 13458 Grevillea sarissa subsp. sarissa</li> <li>521. 2807 Gunniopsis quadrifida (Sturts Pigface)</li> <li>522. 2810 Gunniopsis septifraga</li> <li>523. 2784 Gyrostemon ramulosus (Corkybark)</li> <li>524. 2163 Hakea francisiana (Emu Tree)</li> <li>525. 2182 Hakea minyma</li> <li>526. 2196 Hakea recurva subsp. arida</li> </ul>						
515. 19542 Grevillea nematophylla subsp. supraplana 516. 15978 Grevillea oligomera 517. 2077 Grevillea pterosperma 518. 2088 Grevillea sarissa (Wheel Grevillea) 519. 12823 Grevillea sarissa subsp. rectitepala 520. 13458 Grevillea sarissa subsp. sarissa 521. 2807 Gunniopsis quadrifida (Sturts Pigface) 522. 2810 Gunniopsis septifraga 523. 2784 Gyrostemon ramulosus (Corkybark) 524. 2163 Hakea francisiana (Emu Tree) 525. 2182 Hakea minyma 526. 2196 Hakea preissii (Needle Tree, Dandjin) 527. 17556 Hakea recurva subsp. arida	513.					
516. 15978 Grevillea oligomera 517. 2077 Grevillea pterosperma 518. 2088 Grevillea sarissa (Wheel Grevillea) 519. 12823 Grevillea sarissa subsp. rectitepala 520. 13458 Grevillea sarissa subsp. sarissa 521. 2807 Gunniopsis quadrifida (Sturts Pigface) 522. 2810 Gunniopsis septifraga 523. 2784 Gyrostemon ramulosus (Corkybark) 524. 2163 Hakea francisiana (Emu Tree) 525. 2182 Hakea minyma 526. 2196 Hakea preissii (Needle Tree, Dandjin) 527. 17556 Hakea recurva subsp. arida	514.	19543	Grevillea nematophylla subsp. planicosta			
517. 2077 Grevillea pterosperma 518. 2088 Grevillea sarissa (Wheel Grevillea) 519. 12823 Grevillea sarissa subsp. rectitepala 520. 13458 Grevillea sarissa subsp. sarissa 521. 2807 Gunniopsis quadrifida (Sturts Pigface) 522. 2810 Gunniopsis septifraga 523. 2784 Gyrostemon ramulosus (Corkybark) 524. 2163 Hakea francisiana (Emu Tree) 525. 2182 Hakea minyma 526. 2196 Hakea preissii (Needle Tree, Dandjin) 527. 17556 Hakea recurva subsp. arida						
518.       2088 Grevillea sarissa (Wheel Grevillea)         519.       12823 Grevillea sarissa subsp. rectitepala         520.       13458 Grevillea sarissa subsp. sarissa         521.       2807 Gunniopsis quadrifida (Sturts Pigface)         522.       2810 Gunniopsis septifraga         523.       2784 Gyrostemon ramulosus (Corkybark)         524.       2163 Hakea francisiana (Emu Tree)         525.       2182 Hakea minyma         526.       2196 Hakea preissii (Needle Tree, Dandjin)         527.       17556 Hakea recurva subsp. arida			-			
<ul> <li>519. 12823 Grevillea sarissa subsp. rectitepala</li> <li>520. 13458 Grevillea sarissa subsp. sarissa</li> <li>521. 2807 Gunniopsis quadrifida (Sturts Pigface)</li> <li>522. 2810 Gunniopsis septifraga</li> <li>523. 2784 Gyrostemon ramulosus (Corkybark)</li> <li>524. 2163 Hakea francisiana (Emu Tree)</li> <li>525. 2182 Hakea minyma</li> <li>526. 2196 Hakea preissii (Needle Tree, Dandjin)</li> <li>527. 17556 Hakea recurva subsp. arida</li> </ul>						
520. 13458 Grevillea sarissa subsp. sarissa 521. 2807 Gunniopsis quadrifida (Sturts Pigface) 522. 2810 Gunniopsis septifraga 523. 2784 Gyrostemon ramulosus (Corkybark) 524. 2163 Hakea francisiana (Emu Tree) 525. 2182 Hakea minyma 526. 2196 Hakea preissii (Needle Tree, Dandjin) 527. 17556 Hakea recurva subsp. arida						
521. 2807 Gunniopsis quadrifida (Sturts Pigface) 522. 2810 Gunniopsis septifraga 523. 2784 Gyrostemon ramulosus (Corkybark) 524. 2163 Hakea francisiana (Emu Tree) 525. 2182 Hakea minyma 526. 2196 Hakea preissii (Needle Tree, Dandjin) 527. 17556 Hakea recurva subsp. arida						
523.       2784       Gyrostemon ramulosus (Corkybark)         524.       2163       Hakea francisiana (Emu Tree)         525.       2182       Hakea minyma         526.       2196       Hakea preissii (Needle Tree, Dandjin)         527.       17556       Hakea recurva subsp. arida			·			
<ul> <li>524. 2163 Hakea francisiana (Emu Tree)</li> <li>525. 2182 Hakea minyma</li> <li>526. 2196 Hakea preissii (Needle Tree, Dandjin)</li> <li>527. 17556 Hakea recurva subsp. arida</li> </ul>	522.	2810	Gunniopsis septifraga			
525. 2182 Hakea minyma 526. 2196 Hakea preissii (Needle Tree, Dandjin) 527. 17556 Hakea recurva subsp. arida						
526. 2196 Hakea preissii (Needle Tree, Dandjin) 527. 17556 Hakea recurva subsp. arida						
527. 17556 Hakea recurva subsp. arida						
·						







	Name ID	Species Name	Naturalised	Conservation Code	<sup>1</sup> Endemic To Query Area
529.	29840	Halgania cyanea var. Allambi Stn (B.W. Strong 676)			
530.		Halgania cyanea var. Charleville (R.W. Purdie +111)			
531.		Halgania integerrima			
532. 533.		Haloragis dura Haloragis odontocarpa (Mulga Nettle)			
534.		Haloragis odontocarpa forma octoforma			
535.		Haloragis trigonocarpa			
536.		Hannafordia bissillii subsp. bissillii			
537.	17781	Hannafordia quadrivalvis subsp. quadrivalvis			
538.		Helipterum craspedioides (Yellow Billy Buttons)			
539.		Hemigenia brachyphylla			
540. 541.		Hemiphora elderi (Red Velvet) Homalocalyx grandiflorus		P3	
542.		Homalocalyx thryptomenoides		F3	
543.		Hybanthus floribundus subsp. curvifolius			
544.	8086	Hypochaeris glabra (Smooth Catsear)	Υ		
545.	48649	Hysterobaeckea ochropetala subsp. cometes		P3	
546.		Indigofera occidentalis			
547.		Isoetopsis graminifolia (Cushion Grass)			
548. 549.		Isolepis congrua  Jacksonia arida			
549. 550.		Lachnostachys coolgardiensis			
551.		Lawrencella davenportii			
552.		Lawrencia squamata			
553.	7587	Lechenaultia striata			
554.		Leiocarpa websteri			
555.		Lemooria burkittii			
556. 557.		Lepidium platypetalum (Slender Peppercress) Lepidium rotundum (Veined Peppercress)			
558.		Lepidobolus deserti			
559.		Leptomeria preissiana			
560.	5848	Leptospermum fastigiatum			
561.	5852	Leptospermum nitens			
562.		Leucopogon sp. Boorabbin (K.R. Newbey 8374)			
563.		Leucopogon sp. Coolgardie (M. Hislop & F. Hort MH 3197)			
564. 565.		Lobelia fissiflora  Lomandra effusa (Scented Matrush)			
566.		Lycium australe (Australian Boxthorn)			
567.		Lysiana murrayi (Mistletoe, Parka-Parka)			
568.	2533	Maireana amoena			
569.		Maireana appressa			
570.		Maireana georgei (Satiny Bluebush)			
571. 572.		Maireana glomerifolia (Ball Leaf Bluebush)			
573.		Maireana lanosa (Woolly Bluebush)  Maireana oppositifolia			
574.		Maireana pyramidata (Sago Bush)			
575.	2563	Maireana sedifolia (Pearl Bluebush, Myall)			
576.	2565	Maireana suaedifolia			
577.		Maireana trichoptera (Downy Bluebush)			
578.		Malreana triptera (Threewinged Bluebush)		DO	
579. 580.		Malleostemon sp. Adelong (G.J. Keighery 11825)  Malva weinmanniana		P2	
581.		Marianthus bicolor (Painted Marianthus)			
582.		Medicago minima (Small Burr Medic)	Υ		
583.		Melaleuca conothamnoides			
584.		Melaleuca halmaturorum			
585.		Melaleuca hamata			
586.		Micromyrtus panetovia			
587. 588.		Milotia incurva  Milotia incurva			
589.		Minuria cunninghamii (Bush Minuria)			
590.		Mirbelia microphylla			
591.		Mirbelia seorsifolia			
592.	490	Monachather paradoxus			
593.		Monotaxis luteiflora			
594.		Myriocephalus pygmaeus			
595. 596.		Myriophyllum decussatum  Newcastelia hexarrhena (Lambs' Tails)			
596. 597.		Newcastelia insignis		P2	
598.		Nicotiana rotundifolia (Round-leaved Tobacco)		. 2	
		*	Department of	of Biodiversity,	WESTERN








	Name ID	Species Name	Naturalised	Conservation Code	¹Endemic To Q Area
599.		Olearia exiguifolia (Small-leaved Daisy Bush)			
600.		Olearia humilis			
601.		Olearia lanuginosa (Woolly Daisy Bush)			
602.		Olearia muelleri (Goldfields Daisy)			
603.		Olearia pimeleoides (Pimelea Daisybush, Burrobunga)			
604.		Olearia sp. Eremicola (Diels & Pritzel s.n. PERTH 00449628)			
605.		Olearia stuartii			
606.		Olearia subspicata (Spiked Daisy Bush)	Υ		
607. 608.		Oligocarpus calendulaceus Parietaria cardiostegia	Y		
609.		Persoonia leucopogon		P1	
610.		Persoonia saundersiana		FI	
611.		Phebalium brevifolium			
612.		Phebalium canaliculatum			
613.		Phebalium (Ilifolium (Slender Phebalium)			
614.		Phebalium laevigatum			
615.		Phebalium microphyllum			
616.		Phebalium tuberculosum			
617.		Philotheca brucei subsp. brucei			
		Philotheca coateana		Do	
618. 619.		Philotheca coateana Philotheca tomentella		P3	
620. 621.		Phyllanthus erwinii Phyllota humilis			
622.		Physiosis viscida			
		Physopsis viscida  Pimelea trichestachya (Spiked Piceflower)			
623. 624.		Pimelea trichostachya (Spiked Riceflower)			
625.		Pittosporum angustifolium Pityrodia lepidota			
626.		Plagiobothrys plurisepalus  Plagiobothrys plurisepalus			
627.		Plantago drummondii (Sago Weed)			
628.		Podolepis aristata subsp. affinis			
629.		Podolepis capillaris (Wiry Podolepis)			
630.		Podolepis lessonii			
631.		Podotheca angustifolia (Sticky Longheads)			
632.		Podotheca wilsonii			
633.		Poranthera leiosperma  Report have primarkette (Caroll Bernathera)			
634.		Poranthera althofori			
635.		Prostanthera althofori			
636. 637		Prostanthera campholiii			
637.		Prostanthera campbellii			
638. 639.		Prostanthera grylloana Pseudognaphalium luteoalbum (Jersey Cudweed)			
640.		,			
641.		Psydrax suaveolens Ptilotus aervoides			
642.		Ptilotus aervoides Ptilotus carlsonii			
643.		Ptilotus chamaecladus			
644.				D4	
645.		Ptilotus chortophytus  Ptilotus drummondii (Narrowlaaf Mulla Mulla)		P1	
646.		Ptilotus drummondii (Narrowleaf Mulla Mulla) Ptilotus drummondii var. minor			
		Ptilotus drummondii var. minor Ptilotus exaltatus (Tall Mulla Mulla)			
647. 648.		,			
649.		Ptilotus gaudichaudii Ptilotus helipteroides (Hairy Mulla Mulla)			
		, , , , , , , , , , , , , , , , , , , ,			
650. 651		Ptilotus obovatus (Cotton Bush) Ptilotus polystachyus (Prince of Wales Feather)			
651. 652		, , , , , , , , , , , , , , , , , , , ,		D4	
652. 653		Prilotus rigidus  Panunculus pontandrus var. platucarnus		P1	
653.		Ranunculus pentandrus var. platycarpus			
654.		Rhagodia drummondii			
655.		Rhagodia preissii subsp. preissii			
656.		Rhodanthe charsleyae			
657.		Rhodanthe chlorocephala subsp. rosea			
658.		Rhodanthe chlorocephala subsp. splendida			
659. 660		Rhodanthe floribunda  Phodanthe haigii			
660. 661		Rhodanthe haigii			
661.		Rhodanthe maryonii  Phodanthe appositifolia subsp. appositifolia			
662.	13249	Rhodanthe oppositifolia subsp. oppositifolia			
663.	4705	Riccia bifurca	· ·		
664.		Ricinus communis (Castor Oil Plant)	Y		
665. 666.		Roepera aurantiaca subsp. aurantiaca			
		Roepera ovata	.,		
	11151	Rostraria pumila	Υ		
667.		Rumay hypogogua	.,		
		Rumex hypogaeus	Y , Saint .	tment of Biodiversity,	MES WES



	Name ID	Species Name	Naturalised	Conservation Code	<sup>1</sup> Endemic To Query Area
669.	40425	Rytidosperma caespitosum			
670.	6929	Salvia verbenaca (Wild Sage)	Υ		
671.	2356	Santalum acuminatum (Quandong, Warnga)			
672.	2359	Santalum spicatum (Sandalwood, Wilarak)			
673.	7644	Scaevola spinescens (Currant Bush, Maroon)			
674.	41660	Schenkia australis			
675.	8200	Schoenia cassiniana (Schoenia)			
676.	48355	Schoenoplectiella dissachantha			
677.	1015	Schoenus subaphyllus			
678.		Sclerolaena cuneata (Yellow Bindii)			
679.		Sclerolaena densiflora			
680.		Sclerolaena deserticola			
681.		Sclerolaena diacantha (Grey Copperburr)			
682.		Sclerolaena drummondii			
683.		Sclerolaena eurotioides (Fluffy Bindii)			
684.		Sclerolaena fusiformis			
685.		Sclerolaena gardneri			
686.		Sclerolaena parviflora (Small-flower Saltbush)			
687.		Senecio lacustrinus			
688.		Senna artemisioides			
689.		Senna artemisioides subsp. filifolia			
690.		Senna artemisioides subsp. x artemisioides			
691.		Senna cardiosperma			
692.		Senna charlesiana			
693. 694.		Senna pleurocarpa Seringia velutina (Velvet firebush)			
695.		Sida ectogama			
696.		Solanum cleistogamum			
697.		Solanum hoplopetalum (Thorny Solanum)			
698.		Solanum lasiophyllum (Flannel Bush, Mindjulu)			
699.		Solanum orbiculatum subsp. orbiculatum (Round-leaved Solanum)			
700.		Solanum plicatile			
701.		Sowerbaea multicaulis (Many Stemmed Lily)		P4	
702.		Stackhousia muricata subsp. annual (W.R. Barker 2172)		, ,	
703.		Stenanthemum stipulosum			
704.		Stenopetalum filifolium			
705.		Stenopetalum lineare var. lineare			
706.		Surreya diandra			
707.		Swainsona colutoides (Bladder Vetch)			
708.		Tecticornia arborea (Bulli Bulli)			
709.	31492	Tecticornia disarticulata			
710.	33319	Tecticornia indica subsp. bidens			
711.	31674	Tecticornia peltata			
712.	33297	Tecticornia pergranulata subsp. pergranulata (Blackseed Samphire)			
713.	31618	Tecticornia pruinosa			
714.	33218	Tecticornia pterygosperma subsp. pterygosperma			
715.	31717	Tecticornia undulata			
716.	4248	Templetonia aculeata			
717.	35841	Templetonia incrassata			
718.	48603	Teucrium teucriiflorum			
719.	19695	Thryptomene eremaea		P2	
720.	6068	Thryptomene urceolaris			
721.		Thysanotus manglesianus (Fringed Lily)			
722.		Trachymene cyanopetala			
723.		Trachymene ornata (Spongefruit)			
724.		Tragus australianus (Small Burrgrass)			
725.		Trichanthodium skirrophorum			
726.		Triglochin hexagona (Six-point Arrowgrass)			
727.		Triglochin mucronata			
728.		Triodia desertorum			
729.		Triodia rigidissima			
730.		Triodia scariosa			
731.		Tripogonella loliiformis			
732.		Triptilodiscus pygmaeus			
733.		Velleia cycnopotamica			
734.		Velleia daviesii (Hairy Velleia)			
735.		Velleia rosea (Pink Velleia)			
736.		Verticordia helmsii			
737. 738.		Vincetoxicum lineare Vittadinia dissecta var. hirta			
730.	11/00	villadiina dissocia val. Iliita	Department of	Biodiversity.	WESTERN







	Name ID	Species Name	Naturalised	Conservation Code	<sup>1</sup> Endemic To Query Area
739.	8268	Vittadinia humerata			
740.		Wahlenbergia sp.			
741.	13331	Waitzia acuminata var. acuminata			
742.	46093	Waitzia fitzgibbonii			
743.	6938	Westringia cephalantha			
744.	9247	Westringia rigida (Stiff Westringia)			
745.	1403	Wurmbea tenella (Eight Nancy)			
746.	1257	Xanthorrhoea thorntonii (Grass Tree)			
Protozoa					
747.	38980	Badhamia versicolor			Υ
748.	39056	Paradiacheopsis fimbriata			

- Conservation Codes

  1 Rare or likely to become extinct
  X Presumed extinct
  IA Protected under international agreement
  S Other specially protected fauna
  1 Priority 1
  2 Priority 2
  3 Priority 2
  4 Priority 5

- <sup>1</sup> For NatureMap's purposes, species flagged as endemic are those whose records are wholely contained within the search area. Note that only those records complying with the search criterion are included in the calculation. For example, if you limit records to those from a specific datasource, only records from that datasource are used to determine if a species is restricted to the query area.



APPENDIX 4: FLORA AND VEGETATION SURVEY	2022

# FLORA AND VEGETATION SURVEY

of the

# **Comet Vale Project**

**Prepared for** 

## MLG Oz Ltd.



Prepared by
Goldfields Landcare Services
April 2022

#### TABLE OF CONTENTS

		Page
1.	<u>SUMMARY</u>	6
2.	INTRODUCTION	7
	2.1 Location	
	2.2 Objective	
	2.3 Survey Categories	
	2.4 Background Research	
	2.4.1 Rare and Priority Flora	
	2.4.2 Threatened and Priority Ecological Community Searches	
	2.4.3 Climate	
	2.4.4 Land Systems	
	2.4.5 Vegetation	
3.	METHODS	17
	3.1 Definitions of Survey Limitations	
	3.2 Survey Limitations	
4	RESULTS	22
т.		
	4.1 Flora	
	<ul><li>4.2 Vegetation Classification</li><li>4.3 Statistical Analysis</li></ul>	
	4.4 Condition of the Plant Communities	
	4.4 Condition of the Flant Communities	
5.	<u>DISCUSSION</u>	61
6.	RECOMMENDATIONS	66
7.	PARTICIPANTS.	67
8	REFERENCES	68

## **TABLE OF CONTENTS (continued)**

#### **TABLES**

Table 1: TEC and PEC nearest the Survey Area
Table 2: Survey Limitations
Table 3: Vegetation Type Proportions within Survey Area27
Table 4: Priority Species Ranking and Abundance
Table 5: Vegetation Condition Scale61
Table 6: Species List for the Saline Depression65
MAPS
Map 1: Location Map 2021 Detailed Survey Area8
Map 2: PEC Search Results
Map 3: 2021 Detailed Survey Tracks
Map 4: Comet Vale Vegetation and Quadrat locations
Map 5: Persoonia leucopogon (P1) Regional Distribution
Map 6: Persoonia leucopogon (P1) Survey Area Distribution
Map 7: Apatelantha insignis (P2) Regional Distribution
Map 8: Apatelantha insignis (P2) Survey Area Distribution
Map 9: Thryptomene eremaea (P2) Regional Distribution
Map 10: Thryptomene eremaea (P2) Survey Area Distribution
Map 11: Acacia eremophila var. variablilis (P3) Regional Distribution41
Map 12: Acacia eremophila var. variablilis (P3) Survey Area Distribution42
Map 13: Alyxia tetanifolia ( <b>P3</b> ) Regional Distribution
Map 14: Alyxia tetanifolia (P3) Survey Area Distribution
Map 15: Homalocalyx grandiflorus (P3) Regional Distribution
TABLE OF CONTENTS (continued)

	48
Map 17: Hysterobaeckea ochropetala subsp. cometes (P3) Regional Distribution	51
Map 18: Hysterobaeckea ochropetala subsp. cometes (P3) Survey Area Distribution	.52
Map 19: Eucalyptus jutsonii subsp. jutsonii (P4) Regional Distribution	.54
Map 20: Eucalyptus jutsonii subsp. jutsonii (P4) Survey Area Distribution	.55
Map 21: Grevillea secunda (P4) Regional Distribution	57
Map 22 Grevillea secunda (P4) Survey Area Distribution:	58
Map 23: Vegetation Condition	.60
FIGURES	
Figure 1: Menzies Mean Rainfall Graph	.14
Figure 2: Ward's Method Dendrogram	.28
Figure 3: Species Area Curve	.29
PLATES	
Plate 1: Persoonia leucopogon (P1)	
	.31
Plate 2: Apatelantha insignis (P2)	
Plate 2: Apatelantha insignis (P2)  Plate 3: Thryptomene eremaea (P2)	.34
	.34 .37
Plate 3: Thryptomene eremaea (P2)	.34 .37 .50
Plate 3: Thryptomene eremaea ( <b>P2</b> )	.34 .37 .50
Plate 3: Thryptomene eremaea (P2)  Plate 4: Acacia eremophila var. variabilis (P3)  Plate 5: Acacia eremophila var. variabilis (P3) Pods	.34 .37 .50 .50
Plate 3: Thryptomene eremaea (P2)  Plate 4: Acacia eremophila var. variabilis (P3)  Plate 5: Acacia eremophila var. variabilis (P3) Pods  Plate 6: Alyxia tetanifolia (P3)	.34 .37 .50 .50
Plate 3: Thryptomene eremaea (P2)  Plate 4: Acacia eremophila var. variabilis (P3)  Plate 5: Acacia eremophila var. variabilis (P3) Pods  Plate 6: Alyxia tetanifolia (P3)  Plate 7: Alyxia tetanifolia (P3) Flower	.34 .37 .50 .50 .43 .43

#### **PLATES** (continued)

Plate 11:	Hysterobaeckea ochropetala subsp. cometes (P3) Flower	49
Plate 12:	Hysterobaeckea ochropetala subsp. cometes (P3) Fruit	50
Plate 13:	Eucalyptus jutsonii subsp. jutsonii (P4)	53
Plate 14:	Eucalyptus jutsonii subsp. jutsonii (P4) Flowers	53
Plate 15:	Grevillea secunda (P4)	56
Plate 16:	Grevillea secunda (P4) Flower	56
Plate 17:	View of Saline Depression from NE	63
Plate 18:	Eremophila glabra subsp. tomentosa Growing in Saline Depression6	53
Plate 19:	Vegetation Fringing Saline Depression6	54

#### **APPENDICES**

- A: Species of Conservation Significance Database Search Results
- B: Quadrat Sampling Site Descriptions
- C: Plant Species List by Vegetation Type
- D: Conservation Code Definitions
- E: Vegetation Classification System

#### 1. **SUMMARY**

Goldfields Landcare Services (GLS) conducted a Reconnaissance Flora and Vegetation Survey for MLG Oz Pty Ltd (MLG) on the Companies Exploration Lease, E 29/742, at Comet Vale, approximately 21 kilometres south-east of Menzies, over two areas covering 374 Ha. An additional 138 Ha was also surveyed within the adjacent Unoccupied Crown Land (UCL) making the total area surveyed 512 Ha. That survey was carried out between 04.10.2017 and 29.07. 2018.

A Detailed Flora and Vegetation Survey was subsequently commissioned and carried out between 17.09.2021 and 14.11.2021. This survey covered an area of 774 Ha. It excluded the previously surveyed UCL and included two proposed haulage corridors linking the surveyed areas to the Goldfields Highway.

Two Botanists conducted the fieldwork which consisted of quadrat surveys, traverses, a releve and opportunistic sampling, as well as recording the locations of the Priority plant species in and around the survey area.

Two hundred and fifteen vascular plant species have been recorded from within the survey areas. The most prevalent family was *Fabaceae* with 35 species.

No plant species gazetted as "Threatened" pursuant to Part 2 of the *Biodiversity Conservation Act 2016* Western Australia (W A) (The Conservation Codes for Western Australian Flora and Fauna) and no plant species listed as "Critically Endangered" under the *Environment Protection and Biodiversity Conservation Act 1999* (EPBC Act 1999, Commonwealth) have been recorded within the surveyed areas.

Nine plant species of conservation significance were recorded within the survey areas: Persoonia leucopogon (P1); Apatelantha insignis (P2); Thryptomene eremaea (P2); Acacia eremophila var. variabilis (P3); Alyxia tetanifolia (P3); Homalocalyx grandiflorus (P3); Hysterobaeckea ochropetala subsp. cometes (P3). Eucalyptus jutsonii subsp. jutsonii (P4) and Grevillea secunda (P4).

No Threatened Ecological Communities (TEC) or Priority Environmental Communities (PEC) were encountered during the survey.

No non-native introduced species were recorded within the survey areas.

Six vegetation types were recorded and described within the survey area.

The vegetation condition was rated as "Good" based on the Vegetation Condition Scale adapted from Keighery (1994) and Trudgen (1998) (Appendix B).

# 2. <u>INTRODUCTION</u>

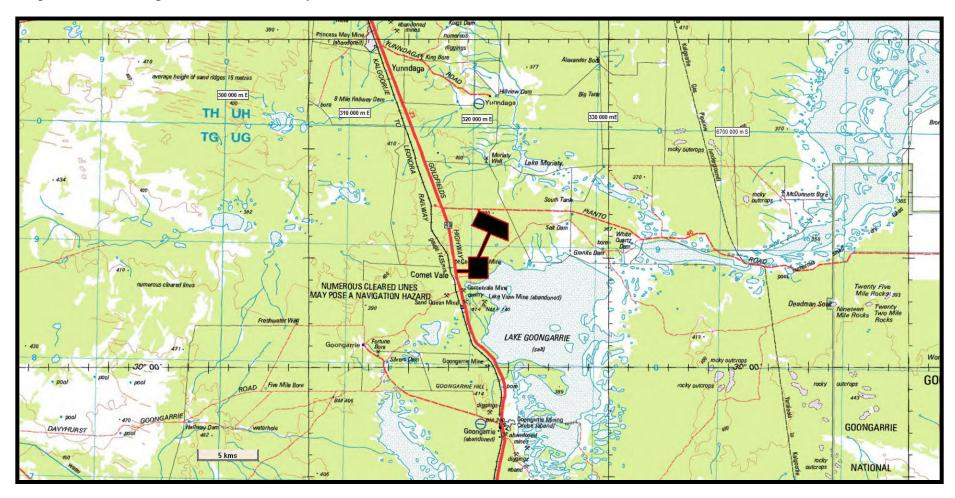
#### 2.1 Location

The area surveyed is located 100 kilometres north of Kalgoorlie in Western Australia. It sits within the Shire of Menzies local government area and is 21 kilometres south-east of the town of Menzies. The area lies within MLG Oz Ltd.'s Exploration Lease E 29/742 where it is situated between the Goldfields Highway on the western side and Lake Goongarrie on the eastern.

The now abandoned townsite of Comet Vale, 1.5 kilometres south of the survey area, was gazetted shortly after the discovery of gold there in 1894, More recently, gold and sand have been mined locally, and extensive nickel and base metal exploration conducted throughout the area.

The pre-European vegetation mapped by Beard et al (2013) shows the vegetation type, within which this survey area lies, to have been Hummock grassland, (Triodia spp.) which is described as scattered low trees over dwarf shrubs or mixed short grass and spinifex mixed species. This vegetation type covers an area of 1.6 million hectares or 6.3% of the total area of WA. (Beard 2013, p.14)

Map 1: Location Map 2021 Detailed Survey Area



## 2.2 Objective

Following the 2017/18 Reconnaissance Survey, Goldfields Landcare Services (GLS) conducted a Detailed Flora and Vegetation Survey, together with Targeted surveys to delineate the boundaries of Priority plant species, over an area of 774 Ha on MLG's Exploration Lease E 29/742, as part of the company's assessment of a potential sand mining operation.

The surveys were conducted in compliance with EPA Technical Guidance Statement, December 2016, guidelines.

## 2.3 Survey Categories

## **Reconnaissance Survey**

"A reconnaissance survey is undertaken to verify the information obtained from the desktop study, to characterise the flora and to delineate the vegetation units present. In some instances, a reconnaissance survey is necessary to determine the type of survey required. A reconnaissance survey generally involves a site visit by an experienced botanist to undertake low intensity sampling of the flora and vegetation, to describe the general vegetation characteristics and condition at an appropriate scale. The reconnaissance survey should clarify whether the area may support any significant flora or vegetation. If significant flora or vegetation is located or considered likely to be present during a reconnaissance survey, a targeted or detailed survey may be required." (EPA 2016, p. 5)

## **Targeted Survey**

"A targeted survey is used to gather information on significant flora and/or vegetation. A targeted survey aims to determine the size and extent of all significant flora populations or vegetation in the survey area and to place any impacts into context" (EPA 2016, p. 5)

## **Detailed Survey**

"A detailed survey is necessary for significant proposals to adequately address the EPA's objective for Flora and Vegetation, as a preliminary or key environmental factor of assessment." (EPA 2016, p.5)

#### 2.4 Background Research

The purpose is to gather background information on the target area (usually at the locality scale). This involves a search of available sources of literature, data, and map-based information.

In the WA Department of Agriculture's *Technical Bulletin, No 87 An inventory and condition survey of the north-eastern Goldfields, Western Australia*, authors H. Pringle *et.al.* 1994 describe land systems according to their topography, soils and vegetation, reference to which, has provided the basis for the identification of the vegetation types described in this survey.

The other relevant survey report reviewed was Goldfields Landcare Services. (2017) "Flora and Vegetation survey of the Comet Vale Project" prepared for MLG Oz Ltd.

## 2.4.1 Rare and Priority Flora Searches

In WA, under the *Biodiversity Conservation Act 2016* WA (BC Act), all plants are protected. Some, which are under threat of extinction, are classified as Threatened Species. Others which are either under consideration to be declared as Threatened Species or still require monitoring are classified as Priority Flora species. The definitions of the five different classifications of Priority Species and that of Threatened Species and Presumed Extinct Species are shown in Appendix D.

A database search for Rare and Priority Flora potentially occurring within 50 kilometres of the centre of the survey area was carried out by the WA Department of Biodiversity Conservation and Attractions (DBCA) on 29.09.21, (Ref. No. 12-0921FL).

The search results were cross-checked against the results of a search of the *Environment Protection and Biodiversity Conservation Act 1999* (EPBC Act) list of Threatened Flora.

A Protected Matters Report was generated from the Department of Environment and Energy's online search facility on 07.03.2022. The report provides general guidance on matters of national environmental significance and other matters protected by the EPBC Act. The search area was located approximately at the centre of the survey area with a 40-kilometre buffer. Four plant species were listed as Endangered within the search area and three species as Vulnerable. See Appendix A.

There are 23 species classified as Threatened or Priority species recorded in the DBCA searches.

The W.A. Department of Parks and Wildlife (DPaW) Threatened and Priority Flora Database (TPFL) contained five species.

The West Australia Herbarium Database (WAHerb) contained 23.

A DBCA NatureMap Species Report was generated on 26.08.21 covering an area with a 40-km radius from the survey area which revealed 20 priority plant species occurring within it.

Some species occurred in more than one of the searches resulting in a total of 28 species of conservation significance from five searches, potentially occurring in the area (See Appendix A).

- Four species were listed as <u>Threatened (Rare)</u>
- Six plant species were listed as <u>Priority 1</u>
- Four plant species were listed as <u>Priority 2</u>
- Eleven plant species were listed as <u>Priority 3</u>
- Three plant species were listed as Priority 4

## 2.4.2 Threatened and Priority Ecological Communities Searches

Listed threatened species and ecological communities are recognized as a matter of national environmental significance. Consequently, any action that is likely to have a significant impact on listed threatened species and ecological communities under the *EPBC Act* must be referred to the Minister. The different categories of threatened species and threatened ecological communities and their respective definitions are shown in Appendices D.

The Australian Government Department of Environment and Energy's (DoEE) List of Threatened Ecological Communities (TEC) viewed online shows that the TEC nearest the survey area is Depot Springs stygofauna community, 237 kilometres north-west of the survey area.

A database search was conducted by the DBCA of TEC's and PEC's endorsed by the minister for the environment on 09.09 21 (Ref: 49-0821EC)

The search revealed that the nearest TEC to the survey area is the Depot Springs stygofauna complex which is located approximately 273 kilometres north-west.

Ten areas within 50 kilometres of the survey area were identified as PEC's. All were designated as Emu Land System (P3) threatened by overgrazing.

The nearest PEC to this survey area is located approximately 23 kilometres south of the survey area. (See map on page 13)

Table 1: TEC and PEC's Nearest the Survey Area.

<b>Community Name</b>	Status
Depot Springs stygofauna complex	Vulnerable (B)
(TEC)	
Emu Land System (405) (PEC)	P3

**Map 2: PEC Search Results** 



NB: Coloured areas south of the survey area represent individual locations designated as Emu Land System (P3)

#### 2.4.3 Climate

Beard described the climate of the Murchison Region, (Austin Botanical District) in <u>Plant Life of Western Australia</u>, within which the survey area lies, as "Arid with summer and winter rains; annual precipitation 200 mm". (Beard 1990, p. 186)

The nearest Bureau of Meteorology (BOM) weather station, number 12052, is located at Menzies, which lies approximately 23 kilometres north-north-west of the survey area.

Records from the station for 105 years from 1896 to 2018 show that the mean annual rainfall is 254 mm with almost 80% of that normally falling within the eight months of January to August. The four months of September to December receive a combined total of just 52 mm constituting 20% of the annual total. The wettest month is February with a mean of 32.5 mm.

For 95 years from 1898 to 1996 the mean annual maximum temperature was 26.3° C, and the mean annual minimum temperature was 12.6° C (Bureau of Meteorology 2022).

Location: 012052 MENZIES Mean rainfall (mm) Data for Year ( 2019 ) 30 20 10 .lu1 Hay Jun Aug Sep 0ct Nov Month ⊒012052 Mean rainfall (mm) ∎Data for Year ( 2019 ) australian Governmen Bureau of Meteorology Created on Mon 21 Mar 2022 18:00 PM AEDT

Figure 1: Menzies Mean Rainfall Graph.

(BOM 2022)

## 2.4.4 Land Systems

Although lying within 30 kilometres of the northern boundary of the South West Interzone, the surveyed areas fall entirely within the Eastern Murchison (MUR01) sub-region of the Murchison (MUR) region as classified under the Interim Biogeographic Regionalisation of Australia (IBRA) Version 7, which states:

"Under the Convention of Biological Diversity, Australia has worked towards a target of 17 per cent of our continent to be protected as part of the National Reserve System. In building the National Reserve System, priority is given to under-represented bioregions that have less than 10 per cent of their remaining area protected in reserves." (Department of Environment and Energy (DEE) 2021).

The Murchison Bioregion is classed as Underrepresented with less than 1% protected in reserves (DWER 2021d). It is described as:

"Mulga low woodlands, often rich in ephemerals, on outcrop and fine-textured Quaternary alluvial and eluvial surfaces mantling granitic and greenstone strata of the northern part of the Yilgarn Craton. Surfaces associated with the occluded drainage occur throughout with hummock grasslands on Quaternary sandplains, saltbush shrublands on calcareous soils and Halosarcia low shrublands on saline alluvia. Areas of red sandplains with mallee-mulga parkland over hummock grasslands occur in the east." (Thackway and Cresswell 1995, p. 68)

In *Plant Life of Western Australia*, Dr. John Beard described and mapped the vegetation in the Austin Botanical District, now recognised as The Murchison Region which covers 316,239 square kilometres. He characterised the vegetation as "Predominantly mulga low woodland (*Acacia aneura*) on plains, reduced to scrub on hills. Tree steppe of *Eucalyptus* spp. and *Triodia basedowii* on sand plains." Referring to the Eastern half of the region he wrote that it has "catenas comprising sandplains on the higher ground, loam soils on the slopes and plains, and salt lakes in the valley bottoms. In some case there are "low level sandplains" in the valleys formed of sand transported from the upper parts of the landscape." (Beard 1990, p. 187)

In the WA Department of Agriculture's *Technical Bulletin, No. 87 An inventory and condition survey of the north-eastern Goldfields, Western Australia*, authors H. Pringle *et.al.* (Technical Bulletin No. 87) describe land systems according to their topography, soils and vegetation. The 1: 250 000 scale map of the land systems accompanying the report shows the areas surveyed for this project lie

almost entirely within the Marmion Land System with a portion of lake edge lying within the Carnegie Land System.

These land systems are described as follows:

"Marmion Land System: Extensive gently undulating sand plains (mixed spinifex, acacia, heath and mallees). (Pringle et al. p. 240)

"Carnegie Land System: Salt lakes with fringing saline flats and dunes." (Pringle et al. p.186)

# 2.4.5 Vegetation

Technical Bulletin No. 87 identifies six different landform units which may exist within the Marmion Land System and ten within the Carnegie Land System.

Each landform unit hosts a number of different vegetation types.

# 3. METHODS

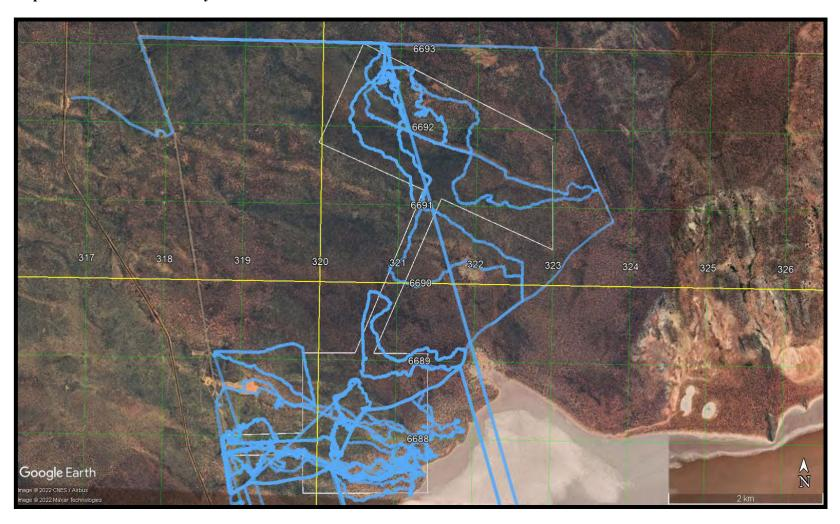
The field surveys were designed to provide data to facilitate the characterisation of the vegetation types present and produce a map depicting those units. Also, to search for Threatened or Priority plants species likely to occur in the area.

The fieldwork for the Reconnaissance Survey was carried out between 04.10.2017 and 29.07.2018 and for the Detailed and Targeted surveys from 17.09.21 to 14.11.22. They were designed to confirm the validity of the imagery interpretations made from satellite data of the area, to record and collect plant samples from traverses, and quadrat surveys, to determine the presence or otherwise of potential PEC's and flora of conservation significance and to record the condition of the vegetation.

Land Systems and associated Landform units were identified from the WA Department of Agriculture's *Technical Bulletin, No. 87 An inventory and condition survey of the north-eastern Goldfields, Western Australia.* Vegetation Types were interpreted from quadrat surveys and vegetation type boundaries defined using satellite imagery.

The survey areas were accessed from an existing track running north- east from the Goldfields Highway to Pianto/Tonkin Road and from fence line tracks. Traverses were conducted on foot within the survey areas.

**Map 3: 2021 Detailed Survey Tracks** 



Key: tracks

Twenty-one quadrat surveys were conducted in 2017/18, and seven in 2021

Each 20m x 20m quadrat survey recorded descriptions of: Landscape, Surface, Rock Type, Soils, Overall Vegetation Type, Fire Age, Condition/Disturbances, Vegetation Stratum Height, Total Percentage Cover and Dominant Species from which a vegetation description was deduced using the Vegetation Classification System shown at Appendix E. A list of species together with their height and percentage foliar cover was also recorded.

Plant species were recorded or sampled, and locations were recorded using a Garmin GPSmap76csx device and a Garmin g66i device. Photographs were taken from the north – west corner of each quadrat. Opportunistic samples, notes, photographs, and GPS coordinates were also taken to aid the mapping and reporting.

Specimens collected in the field were subsequently identified using appropriate text references, plant keys and web sites.

Nine specimens collected during the reconnaissance survey and four from the Detailed and Targeted surveys were sent to the WA Herbarium for positive identification,

The methods adopted for the Targeted Surveys of the Priority plant species were determined by the abundance and distribution of each of the nine species. This varied from relatively few. spread over a large area e.g., *Persoonia leucopogon* (P1), where individual stems were recorded and boundaries mapped to extremely abundant and widespread, e.g., *Hysterobaeckea ochropetala* subsp. *cometes* (P3) where locations of stems were recorded in traverses and density estimates derived from that data.

## 3.1 Definitions of Survey Limitations

According to the EPA Guidance Statement June 2016 for Terrestrial Flora and Vegetation Surveys for Environmental Impact Assessment in Western Australia, flora and vegetation surveys may be limited by the following:

- sources of information and availability of contextual information (i.e. preexisting background versus new material);
- the scope (i.e. what life forms, etc., were sampled);
- Proportion of flora collected and identified (based on sampling, timing and intensity);
- completeness and further work which might be needed (e.g. was the relevant area fully surveyed);
- mapping reliability;

- timing, weather, season, cycle;
- disturbances (fire, flood, accidental human intervention etc.);
- intensity (in retrospect, was the intensity adequate);
- resources;
- access problems; and
- experience levels (e.g. degree of expertise in plant identification to taxon level). (EPA, pp.13-15)

An assessment of these aspects is detailed in the table below:

# **3.2 Survey Limitations**

**TABLE 2: Survey Limitations** 

ASPECT	CONSTRAINT	COMMENT
Sources and availability of contextual information	No	The WA Department of Agriculture's Technical Bulletin, No. 87 An inventory and condition survey of the north- eastern Goldfields, Western Australia, provides extensive reference material for the area. The 2017/18 survey provided data for the 2021 Detailed and Targeted Surveys
Scope	No	The project comprised reconnaissance, detailed and targeted surveys and covered all aspects of flora and vegetation assessment and requirements for IBSA data submission. For practical purposes, the extent of the populations of some widely distributed Priority plant species, beyond the survey area, was not determined.
Proportion of flora collected and identified	No	Traverses and quadrats covered the six vegetation types encountered. Sampling was

		detailed and identification to species level was 99% complete.
Completeness	No	Twenty eight quadrat surveys and extensive foot traverses deemed sufficient.
Mapping reliability	No	Detail considered adequate for this level of survey in this region.
Timing	No	The recommended timing for the Eremaean botanical province is March-June, however the proximity of this survey area to the South-West Interzone influences flowering times and favours a Spring survey.
Disturbances	No	No impediments encountered.
Intensity	No	Survey intensity considered to be adequate.
Resources	No	Resources were adequate with 53-person days devoted to botanical survey work.
Access Problems	No	Survey areas accessible by foot and four-wheel drive vehicle.
Experience Levels	No	Personnel have combined over 32 years field surveying experience in the Eastern and North-Eastern Goldfields and Murchison Region.

#### 4. **RESULTS**

#### 4.1 Flora

Twenty-eight quadrats, each 20m x 20m were surveyed.

A total of 161 separate plant specimens (including duplicates) were collected from within and around the survey areas.

Two hundred and fifteen different species, including sub-species and varieties have been identified from 40 families and 102 genera.

NB These figures do not include the eight additional species located in a saline depression, outside the survey area, which are noted in the Discussion, Section 5, but were not included in the statistical analysis of the data shown in Section 4.3.

The most abundant genera were *Acacia* with 28 species followed by *Eremophila* with 14, *Eucalyptus* with 12 and *Grevillea* with 11 species.

A complete list of species recorded is shown in the attached Appendix C.

No non-native introduced species were recorded within the survey areas.

A database search was conducted by the DBCA of TEC's and PEC's endorsed by the minister for the environment on 09.09 21 (Ref: 49-0821EC)

The search revealed that the nearest TEC to the survey area is the Depot Springs stygofauna complex which is located approximately 273 kilometres north-west.

The nearest PEC to this survey area is the Emu Land System located approximately 23 kilometres south of the survey area.

No TEC's or PEC's were encountered during the survey.

No plant species gazetted as Declared Rare Flora pursuant to Part 2 of the *Biodiversity Conservation Act 2016* (W. A.) and no species listed as Threatened pursuant to the List of Threatened Flora of the *EPBC Act* (Department of Agriculture, Water and the Environment) has been recorded from within the survey area.

Nine plant species of conservation significance were recorded within and around the survey area. They are: *Persoonia leucopogon* (P1); *Apatelantha insignis* (P2); *Thryptomene eremaea* (P2); *Acacia eremophila* var. *variabilis* (P3); *Alyxia tetanifolia* (P3); *Homalocalyx grandiflorus* (P3) *Hysterobaeckea ochropetala* subsp *cometes* (P3); *Eucalyptus jutsonii* subsp. *jutsonii* (P4) and *Grevillea secunda* (P4). (See Maps 9-26)

## 4.2 Vegetation Classification

The Vegetation types described occur within different landforms, which, in turn, occur within different land systems as described below:

## **Land Systems**

As mentioned in Section 2.4 above, two land systems were identified during the background research from the Department of Agriculture's Technical Bulletin 87 which covered the survey areas:

"Marmion Land System: Extensive gently undulating sand plains (mixed spinifex, acacia, heath and mallees)." (Pringle et al. p. 240)

<u>"Carnegie Land System</u>: Salt lakes with fringing saline flats and dunes." (Pringle et al. p. 186)

An additional land system, "Yilgangi", was found during the reconnaissance survey to be represented in a relatively small area (< 8 Ha), fringing the north-western corner of Lake Goongarrie, which was not identified on the 1:250 000 scale map accompanying the bulletin, probably due to the fact that it would have been too small to depict at that scale.

The <u>Yilgangi Land System</u> is described as: "Low breakaways with saline, gravelly lower plains, supporting predominantly halophytic low shrublands." (Pringle et al. p. 288)

#### Landforms

Six different **landform units** may occur within the Marmion Land System, eight within the Yilgangi Land System and ten within the Carnegie Land System.

# **Marmion Land System Landforms**:

Three of the six Landform units were identified within the Marmion Land System:

**Unit 1-Sand sheet** – gently undulating sandplain. The vegetation was described as: "Scattered to moderately close acacia tall shrubland with occasional small mallees, a heath stratum, and spinifex and wanderrie grasses, each occasionally dominant." (Pringle et al. p. 241)

Unit 5-Dunes – occasional low (<10m) dunes occurring in the more extensive areas of Unit 1. The vegetation was described as: "Variable, often moderately close tall shrublands consisting of acacias, mallees, *Callitris collumelaris* (native pine), *Grevillea* spp. *Hakea* spp. with a heath stratum and spinifex." (Pringle et al. p. 241)

Unit 6 – Narrow drainage tracts- occasional narrow (<500 m wide), linear zones receiving concentrated run-on from Unit 2. The vegetation was described as: "Close *Acacia aneura* tall shrublands, understory may contain heath species, hardpan low shrubs, and wanderrie grasses." (Pringle et al. p. 241)

Although Unit 2, referred to above, barely encroached into the survey area, its influence in providing run-off, together with a lower elevation in the landscape, provide the conditions and vegetation consistent with that described in Unit 6.

Unit 2 was described as, "Stripped surfaces – exfoliating low (5 m) outcrops of granite with narrow fringing plains." (Pringle et al. p. 241)

# **Carnegie Land System Landforms**

Of the ten different Landform units which may occur in the Carnegie Land System, two were identified:

**Unit 1- Lake beds** – lake floors. Unvegetated.

**Unit 3- Saline plains-** level to gently undulating highly saline lower plains and drainage zones. The vegetation was described as: "Scattered to moderately close low shrublands, usually *Halosarcia* spp. (samphire) but also *Frankenia* spp. (frankenia)." (Pringle et al. p. 187)

#### Yilgangi Land System Landforms

One of the eight Landform units possibly occurring within the Yilgangi Land System was mapped:

Unit 1- Breakaways – narrow, stripped, lateritised surfaces above escarpments (generally < 10 m high), with stony scree slopes. The vegetation was described as: "Scattered eucalypt woodland in the south... [of the Technical Bulletin No 87-survey area] Scattered mixed shrublands... elsewhere." (Pringle et al. p. 289)

#### **Vegetation Types**

#### **Marmion Land System Vegetation Types**

Occurring within the **Sand sheet landform**, the Vegetation Type classification of **Sandplain spinifex hummock grassland (SASP)** described in Technical Bulletin No.87 covers a number of different sub-types; typically determined by the depth of the underlying sand, the dominance of Spinifex, and represented by their upper strata, including Mallees and Mulga.

Three of these sub-types of SASP were identified and mapped within the surveyed area:

- Sandplain -gum stratum SAGS
- Sand dune shrubland SDSH
- Sandplain acacia shrublands SACS

One additional vegetation type was found within the Marmion Land System:

• Mulga wanderrie grassy shrublands – MUWA

## **Carnegie Land System Vegetation Types**

The south-eastern corner of survey Area,1 encroaches on a salt lake, Lake Goongarrie.

One Vegetation Type was mapped within this land system: **Frankenia low shrublands** – **FRAN.** Although it is recognised that a similar vegetation type, Samphire low shrublands (SAMP) predominated in some sections of the lake edge it was not differentiated in the mapping at the scale of approximately 1:10 000.

## **Yilgangi Land System Vegetation Type**

A small area of breakaways with stony foot slopes occurs on the north-western corner of Lake Goongarrie which is considered to be a landform described as occurring within the Yilgangi Land System. It appears to be an extension of the Yilgangi Land System that has been shown on the 1:250 000 map accompanying Technical Bulletin 87 as occurring approximately 2.5 kilometres to the east.

The Landform unit is described in Technical Bulletin 87 as:" Breakaways-narrow stripped, lateritised surfaces above escarpments (generally < 10 m high), with stony scree slopes."

Within this Landform unit, one Vegetation Type was identified and mapped:

• Greenstone hill (non - halophytic) eucalypt woodlands- GNEW

Find below the complete map of vegetation types with quadrats locations from the survey:

Map 4: Comet Vale Vegetation and Quadrat Locations.

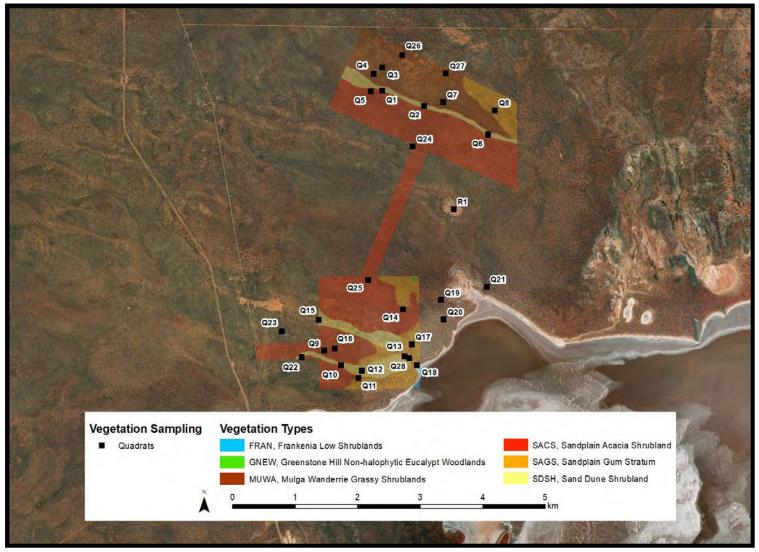


Table 3: Vegetation Type Proportions within the Survey Area

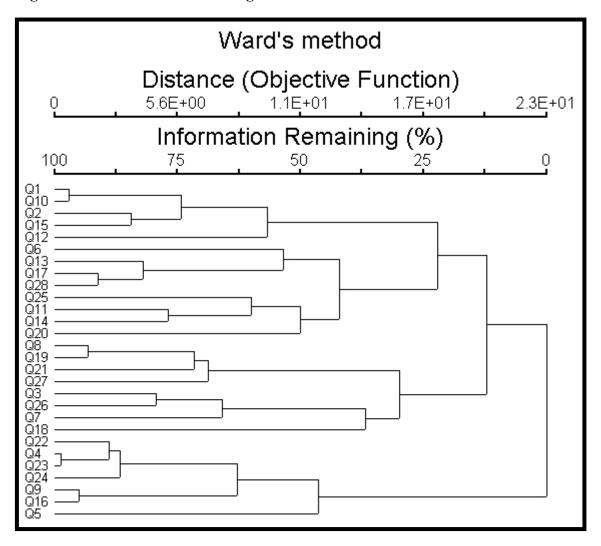
VEG TYPE	HECTARES
FRAN, Frankenia Low Shrublands	2.7
GNEW, Greenstone Hill Non-halophytic Eucalypt Woodlands	0.981
MUWA, Mulga Wanderrie Grassy Shrublands	150.184
SACS, Sandplain Acacia Shrubland	440.317
SAGS, Sandplain Gum Stratum	100.567
SDSH, Sand Dune Shrubland	78.532
Grand Total	773.281

# 4.3 Statistical analysis

A group cluster analysis was carried out on the data collected from the reconnaissance and detailed surveys, and a dendrogram was produced using Ward's method (Ward 1963). This is one of two methods recommended by McCune and Grace (2002),

Based on presence/absence of species, the dendrogram confirmed the grouping of 26 of the 28 quadrats into the vegetation types in which they had been previously mapped. The remaining two quadrats, 25 and 22, fell close to the mapped boundaries of the vegetation types to which they had been allocated.

Figure 2: Ward's Method Dendrogram



Quadrats 1,10, 2,15, 12, and 6 are in SDSH

Quadrats 13, 17, and 28 are in SAGS

Quadrat 25 is in SACS

Quadrats 11, 14, 20, 8 and 19 are in SAGS

Quadrat 21 is in GNEW

Quadrats 27, 3, 26, and 7 are in MUWA

Quadrat 18 is in FRAN

Quadrat 22 is in SDSH

Quadrats 4, 23, 24, 9,16 and 5 are in SACS

A species-area curve was produced using the Sorensen/Bray-Curtis distance measure with  $\beta$  set to -0.25, as recommended by McCune and Grace (2002)

One hundred and four species were collected opportunistically in addition to the 111 species collected within the quadrats giving a total of 215.

First and second order jack-knife estimates, calculated from the quadrat records, of the total number of species occurring within the survey area, were 159.2 and 190.4 respectively.

Chao2 classic form and Chao2 bias corrected form estimates were 184.5 and 176.6 respectively.

These figures indicate that the 111 taxa recorded from the quadrat surveys represent between 58.3 and 69.7% of the total taxa on the site.

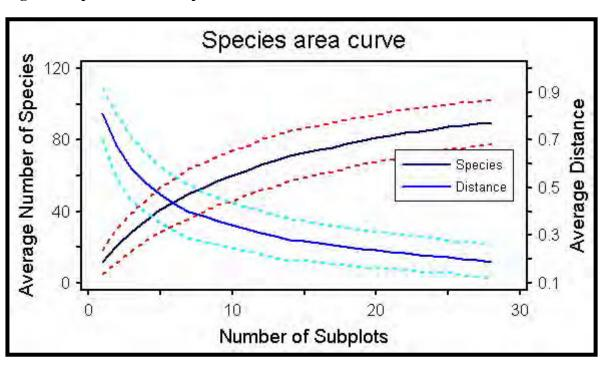


Figure 3: Species Area Graph

## **Priority Flora species**

Nine Priority flora species were encountered within the area surveyed. *Persoonia leucopogon* (P1), *Apatelantha insignis* (P2), *Thryptomene eremaea* (P2), *Acacia eremophila* var. *variabilis* (P3), *Alyxia tetanifolia* (P3), *Homalocalyx grandiflorus* (P3), *Hysterobaeckea ochropetala* subsp. *cometes* (P3), *Eucalyptus jutsonii* subsp. *jutsonii* (P4), and *Grevillea secunda* (P4). Many of these were overlapping populations particularly in the south-eastern corner of the survey area.

The table below shows the total number of the various Priority species recorded within and around the survey area. Four species were found to extend well beyond the extent of the surveys: *Hysterobaeckea ochropetala* subsp. *cometes* (P3); *Eucalyptus jutsonii* subsp. *jutsonii* (P4); *Alyxia tetanifolia* (P3)and *Thryptomene eremaea* (P2).

Details of these species are shown below:

**Table 4: Priority Species Ranking and Abundance** 

Priority ranking	Abundance
P1	30
Persoonia leucopogon	30
P2	4047
Apatelantha insignis	47
Thryptomene eremaea	4000
Р3	14834
Acacia eremophila var. variabilis	326
Alyxia tetanifolia	359
Homalocalyx grandiflorus	7703
Hysterobaeckea ochropetala subsp. cometes	6446
P4	1452
Eucalyptus jutsonii subsp. jutsonii	1001
Grevillea secunda	451
Total	20363

Plate 1: Persoonia leucopogon (P1)



Persoonia leucopogon (P1) was the least abundant of the Priority plant species observed with a total of 30 recordings. Although individual sightings were made in Sand Dune Shrubland and Sandplain Gum Stratum, the majority, 90%, occurred in one population which was growing on both sides of the access track at the base of a dune in the south-eastern part of the survey area, in Sandplain Acacia Shrublands.

Persoonia leucopogon (P1) is described in Florabase as: "Erect or decumbent shrub, 0.3-0.6 m high. Fl. Yellow/green-yellow, Oct to Dec. Yellow sand or sandy clay."

Map 5: Persoonia leucopogon (P1) Regional Distribution.

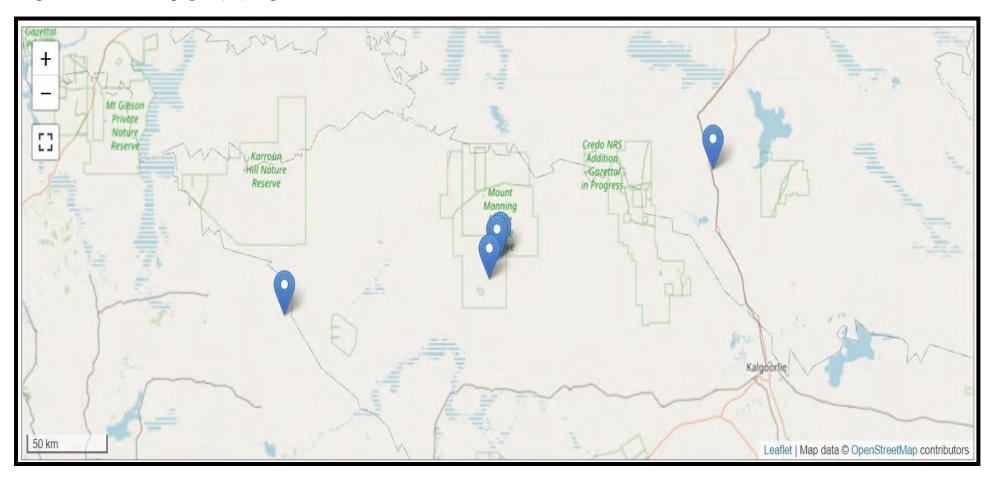





Image used with the permission of the Western Australian Herbarium, Department of Biodiversity, Conservation and Attraction (<a href="https://florabase.dpaw.wa.gov.au/browse/profile/2266">https://florabase.dpaw.wa.gov.au/browse/profile/2266</a>) Accessed on Thursday 14 April 2022













.









































| 124







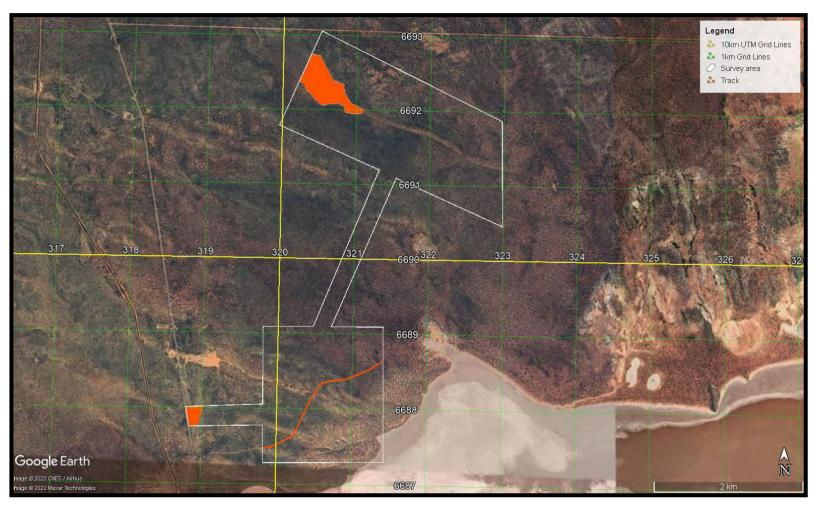
#### 4.4 Condition of the Plant Communities

The vegetation in the area surveyed had been subjected to a variety of historical disturbances dating back to the discovery of gold in the area around 1894, (Wikipedia) and the subsequent requirement for mining timbers and condenser fuel. Sandalwood was also harvested from the area, and fence post cut to contain the sheep on the surrounding sheep stations. More recently, the mineral exploration boom of the late 1960's has left a number of old grid lines and drill sites throughout the area. Adjacent to the Goldfields Highway, which is within five kilometres of the furthest point of the survey area, some old borrow pits have been left to naturally revegetate. Sand has been mined from a now abandoned pit covering approximately 6.5 hectares which is located adjacent to the Goldfields Highway and within 500 m of this survey area

Near the north-western corner of the survey area, a bush fire, estimated to have occurred approximately 10 years ago, had burnt approximately 30 Ha of the survey area. The disturbance from the borrow pits covers approximately four hectares of the proposed southern haul road alignment. An additional 2.5 hectares has been classed as disturbed to cover the track passing through the southern part of the survey area, and only those grid lines which are still readily navigable on foot and discernable on Google Earth when viewed at a scale of approximately 1:13 000. Although these areas totalling 36.5 hectares or 4.7 % of the total survey area, have been disturbed, they are capable of regeneration and therefore not classified as Degraded.

Based on the vegetation condition scale adapted from Kieghery (1994) and Trudgen (1998), shown below, the condition of the vegetation in the area surveyed was classified as Good.

**Map 23: Vegetation Condition** 



Highlighted portions indicate disturbed areas

**Table 5: Vegetation Condition Scale** for Eremaean and Northern Botanical Provinces (Keighery 1994, Trudgen 1988) taken from EPA (2016)

Excellent	Pristine or nearly so, no obvious signs of damage caused by human activities since European settlement.						
Very Good	Some relatively slight signs of damage caused by human activities since European settlement. For example, some signs of damage to tree trunks caused by repeated fire, the presence of some relatively non-aggressive weeds, or occasional vehicle tracks.						
Good	More obvious signs of damage caused by human activity since European settlement, including some obvious impact on the vegetation structure such as that caused by low levels of grazing or slightly aggressive weeds.						
Poor	Still retains basic vegetation structure or ability to regenerate it after very obvious impacts of human activities since European settlement, such as grazing, partial clearing, frequent fires or aggressive weeds.						
Degraded	Severely impacted by grazing, very frequent fires, clearing or a combination of these activities. Scope for some regeneration but not to a state approaching good condition without intensive management. Usually with a number of weed species present including very aggressive species.						
Completely Degraded	Areas that are completely or almost completely without native species in the structure of their vegetation; i.e. areas that are cleared or 'parkland cleared' with their flora comprising weed or crop species with isolated native trees or shrubs.						

## 5. **DISCUSSION**

The WA Department of Agriculture's Technical Bulletin, No. 87 covers a survey area of 100 570 square kilometres. The Marmion Land System, within which this survey falls, occupies 4943 square kilometres or 4.9% of that area.

Six vegetation types were recorded and mapped within this Detailed Survey area of 774 hectares, which represents 0.16% of the land system.

Nine priority species were found growing in and around the survey area with the greatest concentration occurring where their populations overlapped in the southeast corner of the survey area. While some of these species are widespread regionally and abundant within

the survey area, one species, *Persoonia leucopogon* (P1) was restricted within the survey area to one small population of 27 stems in SACS (but within 50 metres of base of a dune) and three single stems, encountered elsewhere.

Given the nature of the proposed activity, i.e., shallow strip mining of sand, and associated haulage roads, any physical disturbance created would be confined to the Sand Dune Shrubland and Sandplain Acacia Shrubland vegetation types, with potential for indirect disturbance to the adjacent transition zones or vegetation types of Sandplain Gum Stratum and Mulga Wanderrie Grassland As referred to below, the high concentration of Priority species between the existing access track in the south of the survey area and Lake Goongarrie must be considered to be under threat if mining operations extended in to this area.

Although falling outside the Detailed Survey area, a feature observed on the Google Earth image of the area (51J 321965 m E; 6690160 m S) which appeared anomalous within the surrounding vegetation type of Sandplain Acacia Shrubland, was investigated and found to be a saline depression covering approximately five hectares. A releve' was conducted and recorded several species which had not been seen elsewhere during the survey.

It was subsequently determined that the depression was fed from a drainage tract funnelling water into it from the north-west, which, in turn, was fed from a broad valley, and that one of the proposed haulage roads would intersect that drainage tract approximately 600m up-slope from the depression.


Given the potential of the proposed haul road to divert the drainage and have a detrimental effect on the environment in and around this depression, consideration should be given to its construction in order to minimise any unintended consequences.

Photographs of the saline depression and a list of the species recorded around it are shown below, with those species not observed elsewhere marked with an asterisk:

Plate 17: View of Saline Depression from NE



Plate 18: Eremophila glabra subsp. tomentosa Growing in Saline Depression



**Plate 19: Vegetation Fringing Saline Depression** 



.

List of species recorded in and around the saline depression located at  $51J\ 321965\ m\ E;\ 6690160\ m\ S$ 

**Table 6: Species list for Saline Depression** 

Melaleuca	halmaturorum*
Frankenia	fecunda*
Tecticornia	indica subsp. bidens
Angianthus	tomentosus
Atriplex	bunburyana
Eremophila	glabra subsp. tomentose*
Senecio	pinnatifolius*
Senecio	lacustrinus*
Eremophila	decipiens subsp. decipiens
Maireana	sedifolia
Eremophila	metallicorum
Calandrinia	translucens*
Lyceum	austral*
Solanum	lasiophyllum
Ptilotus	obovatus
Enchylaena	tomentosa
Maireana	georgei*
Pittosporum	angustifolium
Grevillea	sarissa
Senna	artemisioides subsp. filifolia
Acacia	jennerae
	Tecticornia Angianthus Atriplex Eremophila Senecio Senecio Eremophila Maireana Eremophila Calandrinia Lyceum Solanum Ptilotus Enchylaena Maireana Pittosporum Grevillea Senna

<sup>\*</sup>Observed only at this location

#### 6. <u>CONCLUSIONS AND RECOMMENDATIONS</u>

A total of 215 species (including sub-species and varieties) from 40 families and 106 genera have been recorded in the survey area. The most prevalent families recorded were *Fabaceae* and *Myrtaceae* (Appendix C).

- No plant species gazetted as Threatened or Declared Rare Flora pursuant to subsection (2) of section 23F of the *Biodiversity Conservation Act* 2016 (W. A.) were recorded.
- No plant species listed as Threatened pursuant to Schedule 1 of the *Environment Protection and Biodiversity Conservation Act 1999* (Commonwealth) (Department of Agriculture, Water, and the Environment) were recorded.
- No species listed as Declared by the Department of Agriculture and Food Western Australia under the *Biosecurity and Agricultural Management Act* 2007 were recorded.
- No plant species listed as a Weed of National Significance (WoNS) under the *EPBC Act* were encountered in the survey area. Weeds of National Significance are considered by the States and Territories to pose a significant threat to biodiversity.
- Nine species identified as Priority species, listed by DBCA (2019) have been recorded.
- No TECs listed by the DBCA (2019) were recorded.
- No TECs listed by the Australian Government Department of Environment and Energy were identified.
- No PECs listed by the DBCA (2019) were recorded.

An Index of Biodiversity Surveys for Assessment (I.B.S.A.) data package has been prepared in accordance with the requirements of *the Environmental Protection Act of 1986*. and the priority flora report forms will be submitted.

The following recommendations are made to protect and enhance the conservation and botanical values in the Comet Vale Project area:

- Ground disturbance and clearing of vegetation should be limited to that which is essential for the development of the project.
- If this project is to proceed and disturbance to the Priority Flora identified is unavoidable, an application to impact Priority Flora should be submitted to the Regional DBCA office.

- Retain and stockpile cleared vegetation for use in the later rehabilitation of disturbed areas as per techniques previously employed at other MLG operated sites.
- Where possible, maintain existing drainage systems e.g., do not allow roads etc. to disrupt or divert historic flow patterns.
- Apply weed control measures.

#### 7. PARTICIPANTS

Mr Phil Stanley Dip Cart, Dip Hort and Ms Paula Pavlovic BA, MA of Goldfields Landcare Services carried out the field work, plant identification, mapping, report and IBSA data preparation for this project. Flora Taking (Biological Assessment) Licence numbers: FB2000231 and FB62000232.

Statistical analysis was conducted by Dr Chris Hancock, BSc, PhD and GIS mapping by Mr Andrew Waters, BSc, GradCertGIS, AdvCertHort. of Woodgis.

#### 8. REFERENCES

Beard, J.S. Plant Life of Western Australia. Kenthurst, NSW: Kangaroo Press, 1990.

Beard, J.S. and GR Beeston, JM Harvey, AJM Hopkins, DP Shepherd. *The vegetation of Western Australia at the 1:3,000,000 scale*. Conservation Science Western Australia. 9(1): 1-152 (2013).

https://www.dpaw.wa.gov.au/images/documents/about/science/cswa/articles/CONSERVATION\_SCIENCE\_VOL\_9.1print\_ready\_low.pdf\_Retrieved\_April 2022.

Bell, Una. *Common native grasses of southwest WA*. Perth: Department of Environment and Conservation, 2008.

Blackall, W.E. and Grieve, B.J. *How to know Western Australian wildflowers, part 1*. Perth: University of Western Australia, 1988.

Blackall, W.E. and Grieve, B.J. *How to know Western Australian wildflowers, part IIIA*. Perth: University of Western Australia, 1980.

Blackall, W.E. and Grieve, B.J. *How to know Western Australian wildflowers, part IIIB*. Perth: University of Western Australia, 1981.

Blackall, W.E. and Grieve, B.J. *How to know Western Australian wildflowers, part IV.* Perth: University of Western Australia, 1982.

Brooker, M.I.H. and D.A. Kleinig. *Field guide to Eucalypts, south-western and Southern Australia volume 2 ,second edition.* Melbourne: Bloomings Books, 2001.

Bureau of Meteorology. *Groundwater Dependent Ecosystems Atlas*. <a href="http://www.bom.gov.au/water/groundwater/gde/map.shtml">http://www.bom.gov.au/water/groundwater/gde/map.shtml</a> Retrieved March 2022.

Chinnock, R.J. Eremophila and allied genera. Sydney: Rosenberg Publishing Pty Ltd, 2007

Debenham, C. The Language of Botany. The Society for Growing Australian Plants.

Department of Agriculture, Water and the Environment. *Australia's bioregions (IBRA)*, (Commonwealth) <a href="https://www.environment.gov.au/land/nrs/science/ibra">https://www.environment.gov.au/land/nrs/science/ibra</a> Retrieved Sept 2021a.

Department of Agriculture, Water and the Environment. *Environment Protection and Biodiversity Conservation Act 1999*. (Commonwealth) <a href="http://www.environment.gov.au/epbc">http://www.environment.gov.au/epbc</a> Retrieved Sept 2021b.

Department of Agriculture, Water and the Environment. *National Reserve System – IBRA Subregion Protection Level*. <a href="https://www.environment.gov.au/system/files/pages/5b3d2d31-2355-4b60-820c-e370572b2520/files/ibra-subregions-protection-2020.pdf">https://www.environment.gov.au/system/files/pages/5b3d2d31-2355-4b60-820c-e370572b2520/files/ibra-subregions-protection-2020.pdf</a> Retrieved Sept 2021c.

Department of Agriculture, Water and the Environment. *National Reserve System – Underrepresented Bioregions*.

https://www.environment.gov.au/system/files/pages/5b3d2d31-2355-4b60-820c-e370572b2520/files/ibra-underrep-capad-2020.pdf Retrieved Sept 2021d.

Department of Agriculture, Water and the Environment. *Protected Matters Search Tool.* (Commonwealth) <a href="http://www.environment.gov.au/epbc/protected-matters-search-tool">http://www.environment.gov.au/epbc/protected-matters-search-tool</a> Retrieved March 2022a.

Department of Agriculture, Water and the Environment. <a href="http://www.environment.gov.au/cgi-bin/sprat/public/publiclookupcommunities.pl">http://www.environment.gov.au/cgi-bin/sprat/public/publiclookupcommunities.pl</a>. Retrieved March 2022b

Department of Agriculture, Water and the Environment. *Threatened ecological communities in Western Australia*. (Commonwealth)

https://www.environment.gov.au/biodiversity/threatened/communities/wa Retrieved March 2022c

Department of Biodiversity, Conservation and Attractions. *Biodiversity Conservation Act* 2016 summary table. <a href="https://www.dbca.wa.gov.au/sites/default/files/2019-10/Biodiversity%20Conservation%20Act%202016%20summary%20table.pdf">https://www.dbca.wa.gov.au/sites/default/files/2019-10/Biodiversity%20Conservation%20Act%202016%20summary%20table.pdf</a> Retrieved Feb 2022

Department of Biodiversity, Conservation and Attractions. *Threatened and Priority Flora*, *Fauna and Ecological Communities Database Searches*. <a href="https://www.dpaw.wa.gov.au/images/Database%20Search%20request%20information%20sheet%20PDF%20213%20KB.pdf">https://www.dpaw.wa.gov.au/images/Database%20Search%20request%20information%20sheet%20PDF%20213%20KB.pdf</a> Retrieved Sept 2021.

Department of the Environment and Energy. *Interim Biogeographic Regionalisation for Australia, Version 7 419 subregions.* (Commonwealth) <a href="http://www.environment.gov.au/system/files/pages/5b3d2d31-2355-4b60-820c-e370572b2520/files/subregions-new.pdf">http://www.environment.gov.au/system/files/pages/5b3d2d31-2355-4b60-820c-e370572b2520/files/subregions-new.pdf</a> Retrieved August 2021.

Department of Parks and Wildlife *Definitions of Conservation Codes*. <a href="https://www.dpaw.wa.gov.au/images/documents/plants-animals/threatened-species/Listings/Conservation%20code%20definitions.pdf">https://www.dpaw.wa.gov.au/images/documents/plants-animals/threatened-species/Listings/Conservation%20code%20definitions.pdf</a>, 2016. Retrieved April 2022.

Department of Parks and Wildlife *Definitions of Threatened and Priority Ecological Communities*. <a href="https://www.dpaw.wa.gov.au/images/plants-animals/threatened-species/definitions categories and criteria for threatened a priority ecological communities.pdf">https://www.dpaw.wa.gov.au/images/plants-animals/threatened-species/definitions categories and criteria for threatened a priority ecological communities.pdf</a>, 2013. Retrieved April 2022.

Department of Parks and Wildlife *Threatened species Listings*. <a href="https://www.dpaw.wa.gov.au/images/documents/plants-animals/threatened-species/Listings/Priority%20Ecological%20Communities%20list.pdf">https://www.dpaw.wa.gov.au/images/documents/plants-animals/threatened-species/Listings/Priority%20Ecological%20Communities%20list.pdf</a> Retrieved April 2022.

Department of Primary Industries and Regional Development. Research Library. *Geographic Information Services Maps. Pre-European Vegetation of Western Australia*. https://researchlibrary.agric.wa.gov.au/gis maps/16/ Retrieved April 2022.

Environmental Protection Authority. *Technical Guidance Flora and Vegetation Surveys for Environmental Impact Assessment December 2016.*<a href="https://www.epa.wa.gov.au/sites/default/files/Policies\_and\_Guidance/Guideline-Flora-Vegetation-131216">https://www.epa.wa.gov.au/sites/default/files/Policies\_and\_Guidance/Guideline-Flora-Vegetation-131216</a> 4.pdf Retrieved August 2021.

Flora Base, Western Australia Herbarium online resource. <a href="https://florabase.dpaw.wa.gov.au/">https://florabase.dpaw.wa.gov.au/</a>, Retrieved April 2022.

Green, J.W. Malleostemon, a new genus of Myrtaceae (subfamily Leptospermoideae, tribe Chamelaucieae) from south-western Australia. Nuytsia 4 (1983): 295-315.

Grieve, B.J. *How to know Western Australian wildflowers, part 2, second edition.* Perth: University of Western Australia, 1998.

Goldfields Landcare Services. Flora and Vegetation Reconnaissance survey of the Comet Vale Project. Unpublished report prepared for MLG Oz Pty. Ltd., 2018.

Google Earth image. Retrieved October to December 2018.

Guerin, Greg. (2006) *Systematics and biology of Hemigenia R. Br. And Microcorys*. [Unpublished doctoral dissertation]. R.Br.School of Earth and Environmental Sciences, Discipline of Environmental Biology.

Hunter, John T. and Jeremy J. Bruhl. *Three new species of Phyllanthus (Euphorbiaceae: Phyllantheae) for the Northern Terrritory, one new species for Western Australia, and notes on other Phyllanthus species occurring in these regions.* Nuytsia 11(2): 147-163 (1997).

Lander, N.S. New species of Olearia (Asteraceae: Astereae) endemic to Western Australia. Nuytsia 7(2): 141-159 (1990).

Maslin, Bruce R. *Miscellaneous new species of Acacia (Fabaceae: Mimosoideae) from southwest Western Australia*. Nuytsia 24 (2014): 139-159.

McCune, B. and Grace, J.B. *Analysis of Ecological Communities*. MjM Software Design. Gleneden Beach, Oregon (2002).

Meissner, Rachel and Jessica Wright. Flora and vegetation of banded iron formations of the Yilgarn Craton: Perseverance Greenstone Belt. Conservation Science W. Aust. 7 (3): 593-604 (2010).

Mitchell, A.A. and D.G. Wilcox. *Arid Shrubland Plants*. Nedlands: Department of Agriculture, 1994.

Obbens, F.J. A review of the tuberous Calandrinia species (section Tuberosae), including three new species for Western Australia. Nuytsia 16(1): 95–115 (2006).

Pringle, H.J.R., A.M.E. Van Vreeswyk and S.A.Gilligan. *Technical Bulletin No.87, An inventory and condition survey of the north-eastern Goldfields, Western Australia*. South Perth: Department of Agriculture, 1994.

Rye, B.L. A partial revision of the south-western Australian species of Micromyrtus (Myrtaceae: Chamelaucieae). Nuytsia 16(1): 117–147 (2006).

Rye, B. L. A revision of south-western Australian species of Micromyrtus (Myrtaceae) with five antisepalous ribs on the hypanthium. Nuytsia 15 (2002): 101-122.

Rye, Barbara L. An update to the taxonomy of some Western Australian genera of Myrtaceae tribe Chamelaucieae. 1. Calytrix. Nuytsia 23 (2013): 483-501.

Rye, B.L. New and priority taxa in the genera Cryptandra and Stenanthemum (Rhamnaceae) of Western Australia. Nuytsia 10 (1995): 255-305.

Rye, Barbara L. Reinstatement of Ericomyrtus (Myrtaceae: Chamelaucieae), with three new combinations. Nuytsia 25 (2015): 131-143.

Rye, B. L. and M. E. Trudgen. *Aluta, a new Australian genus of Myrtaceae*. Nuytsia 13 (2000): 345-266.

Urban, Anne. Wildflowers and Plants of Central Australia. Fishermen's Bend Victoria: Portside Editions Pty Ltd, 1993.

Wildlife Conservation Act of 1950 (Government of Western Australia). <a href="https://www.legislation.wa.gov.au/legislation/statutes.nsf/main\_mrtitle\_1080\_homepage.html">https://www.legislation.wa.gov.au/legislation/statutes.nsf/main\_mrtitle\_1080\_homepage.html</a> Retrieved August 2021.

World Wide Wattle. (www.worldwidewattle.com) Retrieved Nov 2021.

# **Appendix A: Species of Conservation Significance Database Search Result**

**Appendix A:** Species of Conservation Significance recorded from DBCA data searches and DAWE Protected Matters Search. (See Key at bottom)

Taxon	Cons_Code	WAHERB	TPFL	NatureMap	<b>EPBCA</b>	<b>Protected Matters</b>
Acacia eremophila var. variabilis	3	X		X		
Alyxia tetanifolia	3	X	X	X		
Apatelantha insignis (prev. AKA Newcastelia insignis)	2	X	X	X		
Calandrinia quartzitica	1	X		X		
Chrysocephalum apiculatum subsp. norsemanense	3	X		X		
Elatine macrocalyx	3	X		X		
Eleocharis papillosa	3	X		X	V	
Eucalyptus educta	2	X		X		
Eucalyptus jutsonii subsp. jutsonii	4	X		X		Vulnerable
Eutaxia rubricarina	3	X		X		
Gastrolobium graniticum	T				T	Endangered
Grevillea erectiloba	4	X		X		
Grevillea subterlineata	3	X				
Homalocalyx grandiflorus	3	X	X	X		
Hysterobaeckea ochropetala subsp. cometes	3	X		X		
Malleostemon sp. Adelong (G.J. Keighery 11825)	2	X		X		
Myriophyllum lapidicola	T					Endangered
Notisia intonsa	3	X				
Persoonia leucopogon	1	X	X	X		
Philotheca coateana	3	X	X	X		
Ptilotus rigidus	1	X		X		

Taxon	Cons_Code	WAHERB	TPFL	NatureMap	<b>EPBCA</b>	<b>Protected Matters</b>
Ptilotus sp. Kalgoorlie (J. Jackson & B. Moyle						
260)	1	X				
Rhodanthe uniflora	1	X		X		
Ricinocarpos brevis	T				Е	Endangered
Sowerbaea multicaulis	4	X		X		
Tecticornia flabelliformis	1				V	Vulnerable
Thelimytra stellata	T				Е	Endangered
Thryptomene eremaea	2	X		X		

### KEY:

T: Threatened (DBCA)

P1, P2, P3, & P4: Priority rating (DBCA)

**EPBC**: Environment Protection and Biodiversity Conservation Act 1999

E: Endangered (EPBC)

**CE:** Critically Endangered

V: Vulnerable

WAHerb: WA Herbarium Database (DBCA)

NatureMap: NatureMap (DBCA)


**TPFL**: Threatened and Priority Flora Database (DBCA)
































































**Appendix C: Species List by Vegetation Type** 

# **Appendix C: Species List by Vegetation Type**

Eamily	Genus	Smaries	SDSH	SACS	SAGS	MUW	GNE W	FRAN
Family		Species	SDSH	SACS		A		
Aizoaceae	Gunniopsis	quadrifida			X		X	X
Aizoaceae	Gunniopsis	rodwayi						X
Amaranthaceae	Ptilotus	drummondii			X			
Amaranthaceae	Ptilotus	exultatus			X			
Amaranthaceae	Ptilotus	obovatus			X	X		
Amaranthaceae	Ptilotus	polystachyus			X			
Amaranthaceae	Surreya	diandra						X
Apocynaceae	Alyxia	buxifolia	X	X	X	X	X	
Apocynaceae	Alyxia	tetanifolia (P3)	X		X		X	
Apocynaceae	Leichhardtia	australis	X		X			
Araliaceae	Hydrocotyle	glochidiata						X
Asparagaceae	Thysanotus	manglesianus		X		X		
Asteraceae	Calocephalus	francisii						X
Asteraceae	Cratystylis	subspinescens			X			
Asteraceae	Olearia	lanuginosa	X		X			
Asteraceae	Olearia	meullerii		X	X	X	X	
Asteraceae	Olearia	ramosissima	X					
Asteraceae	Olearia	stuartii			X			
Asteraceae	Olearia	subspicata	X	X	X			
Asteraceae	Rhodanthe	floribunda		X				
Asteraceae	Waitzia	accuminata				X		
Boraginaceae	Halgania	cyanea var. Allambi Station			X		X	

Family	Genus	Species	SDSH	SACS	SAGS	MUW A	GNE W	FRAN
•		1	SUSIT		SAGS	A	**	FRAN
Campanulaceae	Lobelia	fissiflora		X				
Casuarinaceae	Allocasuarina	erioclamys	X					
Casuarinaceae	Allocasuarina	helmsii		X			X	
Casuarinaceae	Allocasuarina	Sp.				X		
Casuarinaceae	Allocasuarina	spinosissima	X		X			
Casuarinaceae	Casuarina	pauper			X		X	
Chenopodiaceae	Atriplex	bunburyana			X			X
Chenopodiaceae	Atriplex	nana						X
		rhadinostachya subsp.						
Chenopodiaceae	Dysphania	rhadinostachya				X		
Chenopodiaceae	Enchylaena	tomentosa			X			
Chenopodiaceae	Maireana	amoena			X			X
Chenopodiaceae	Maireana	glomerifolia			X			
Chenopodiaceae	Maireana	sedifolia						X
Chenopodiaceae	Rhagodia	drummondii					X	X
Chenopodiaceae	Salsola	australis			X			
Chenopodiaceae	Sclerolaena	parviflora			X			
Chenopodiaceae	Tecticornia	indica subsp. bidens						X
Chenopodiaceae	Tecticornia	peltata						X
Chenopodiaceae	Tecticornia	pergranulata subsp. pergranulata						X
Chenopodiaceae	Tecticornia	pterygosperma subsp. pterygosperma						X
Chenopodiaceae	Tecticornia	undulata						X
Cupressaceae	Callitris	columellaris	X	X	X			
Cupressaceae	Callitris	preissii				X		

Family	Genus	Species	SDSH	SACS	SAGS	MUW A	GNE W	FRAN
Cyperaceae	Chrysitrix	distigmatosa			X			X
Cyperaceae	Schoenus	subaphyllus	X		X			
Ericaceae	Leucopogon	sp Coolgardie (M. Hislop & F. Hort MH 3917)	X					
Euphorbiaceae	Bertya	dimerostigma	X	X	X			
Fabaceae	Acacia	accuminata				X		
Fabaceae	Acacia	aneura					X	
Fabaceae	Acacia	burkittii	X	X		X	X	
Fabaceae	Acacia	caesaneura		X	X	X	X	
Fabaceae	Acacia	colletioides	X		X	X	X	
Fabaceae	Acacia	coolgardiensis subsp. coolgardiensis	X		X	X		
Fabaceae	Acacia	craspedocarpa	X			X		
Fabaceae	Acacia	effusifolia	X	X	X	X	X	
Fabaceae	Acacia	eremophila var. variabilis (P3)			X			
Fabaceae	Acacia	erinaceae					X	
Fabaceae	Acacia	fragilis		X	X			
Fabaceae	Acacia	hemiteles		X	X	X	X	
Fabaceae	Acacia	heteroneura var. jutsonii		X				
Fabaceae	Acacia	incurvaneura	X	X	X	X		
Fabaceae	Acacia	jennerae		X	X			
Fabaceae	Acacia	ligulata	X		X		X	X
Fabaceae	Acacia	longispinea	X	X	X		X	
Fabaceae	Acacia	murrayana		X				
Fabaceae	Acacia	oswaldii					Х	

						MUW	GNE	
Family	Genus	Species	SDSH	SACS	SAGS	A	W	FRAN
Fabaceae	Acacia	oswaldii					X	
Fabaceae	Acacia	prainii		X	X		X	
Fabaceae	Acacia	quadrimarginea	X					
Fabaceae	Acacia	ramulosa var. ramulosa	X	X	X	X	X	X
Fabaceae	Acacia	sibina	X	X				
Fabaceae	Acacia	sibirica				X		
Fabaceae	Acacia	steedmanii subsp. steedmanii			X			
Fabaceae	Acacia	stowardii				X	X	
Fabaceae	Acacia	tetragonaphylla	X		X	X	X	
Fabaceae	Bossiaea	walkeri			X		X	
Fabaceae	Daviesia	grahamii			X			
Fabaceae	Jacksonia	arida	X		X		X	X
Fabaceae	Leptosema	aculeatum	X		X			
Fabaceae	Leptosema	chambersii	X					
Fabaceae	Mirbelia	rhagodioides	X		X		X	
Fabaceae	Senna	artemisioides subsp. filifolia	X	X	X	X	X	
Fabaceae	Templetonia	incrassata					X	
Frankeniaceae	Frankenia	sessilis						X
Goodeniaceae	Brunonia	australis	X	X				
Goodeniaceae	Coopernookia	strophiolata	X					
Goodeniaceae	Dampiera	ramosa	X					
Goodeniaceae	Goodenia	berardiana				X		
Goodeniaceae	Goodenia	daviesii		X				
Goodeniaceae	Goodenia	havilandii				X	X	

Family	Genus	Species	SDSH	SACS	SAGS	MUWA	GNEW	FRAN
Goodeniaceae	Goodenia	rosea				X		
Goodeniaceae	Leschenaultia	striata	X					
Goodeniaceae	Scaevola	spinescens	X	X	X	X	X	
Gyrostemonaceae	Gyrostemon	ramulosus	X		X			
Haloragaceae	Haloragis	odontocarpa		X				
Hemerocallidaceae	Dianella	revoluta	X					
Lamiaceae	Apatelantha	insignis (P2)	X		X			
Lamiaceae	Apatelantha	viscida		X				
Lamiaceae	Dampiera	lavandulaceae			X			
Lamiaceae	Hemigenia	brachyphylla		X				
Lamiaceae	Pityrodia	lepidota	X					
Lamiaceae	Pityrodia	loricata		X				
Lamiaceae	Prostanthera	althoferi subsp. althoferi		X		X		
Lamiaceae	Prostanthera	campbellii	X	X	X	X		
Lamiaceae	Prostanthera	grylloana		X		X		
Lamiaceae	Teucrium	teucriiflorum			X			
Lamiaceae	Westringia	cephalantha	X	X	X		X	
Lamiaceae	Westringia	rigida	X	X	X	X	X	
Loranthaceae	Amyema	benthamii				X		
Loranthaceae	Amyema	fitzgeraldii	X		X			
Loranthaceae	Amyema	gibberula var. gibberula				X		
Loranthaceae	Amyema	linophylla				X		
Malvaceae	Brachychiton	gregorii	X			X	X	
Malvaceae	Hannafordia	quadrivalvis subsp. quadrivalvis			X			

						MUW	GNE	
Family	Genus	Species	SDSH	SACS	SAGS	A	W	FRAN
Malvaceae	Seringia	velutina	X					
Myrtaceae	Aluta	aspera subsp. aspera	X	X		X	X	
Myrtaceae	Calytrix	birdii	X		X			
Myrtaceae	Calytrix	watsonii	X		X			
Myrtaceae	Enekbatus	cryptandroides		X				
Myrtaceae	Enekbatus	eremaeus	X	X				
Myrtaceae	Eucalyptus	ceratocorys	X		X			
Myrtaceae	Eucalyptus	clelandiorum					X	
Myrtaceae	Eucalyptus	concinna			X	X	X	
Myrtaceae	Eucalyptus	aff. concinna				X		
Myrtaceae	Eucalyptus	hypolaena			X			
Myrtaceae	Eucalyptus	jutsonii subsp. jutsonii (P4)	X	X	X		X	
Myrtaceae	Eucalyptus	leptopoda	X	X	X	X	X	
Myrtaceae	Eucalyptus	moderata		X	X			
Myrtaceae	Eucalyptus	oldfieldii	X	X	X		X	
Myrtaceae	Eucalyptus	oleosa subsp. oleosa			X	X		
Myrtaceae	Eucalyptus	rigidula	X	X	X	X	X	
Myrtaceae	Eucalyptus	transcontinentalis	X		X		X	
Myrtaceae	Euryomyrtus	maidenii		X				
Myrtaceae	Homalocalyx	grandiflorus (P3)	X	X	X			
Myrtaceae	Homalocalyx	thryptomenoides	X	X		X		
Myrtaceae	Hysterobaeckea	ochropetala subsp. cometes (P3)	X	X				
Myrtaceae	Leptospermum	erubescens	X	X	X			

						MUW	GNE	
Family	Genus	Species	SDSH	SACS	SAGS	A	W	FRAN
Myrtaceae	Leptospermum	fastigiatum	X					
Myrtaceae	Malleostemon	roseus	X	X				
Myrtaceae	Melaleuca	uncinata	X	X	X		X	
Myrtaceae	Micromyrtus	clavata	X					
Myrtaceae	Micromyrtus	flaviflora		X	X	X		
Myrtaceae	Micromyrtus	maidenii		X				
Myrtaceae	Micromyrtus	monotaxis	X					
Myrtaceae	Thryptomene	eremaea (P2)				X		
Myrtaceae	Thryptomene	urceolaris	X	X	X		X	
Myrtaceae	Verticordia	helmsii	X		X	X		
Phyllanthaceae	Poranthera	leiosperma		X				
Pittosporaceae	Bursaria	occidentalis	X	X	X		X	
Pittosporaceae	Marianthus	bicolor	X		X			
Pittosporaceae	Pittosporum	angustifolium			X			
Poaceae	Amphipogon	caricinus		X	X			
Poaceae	Austrostipa	elegantissima			X	X		X
Poaceae	Eragrostis	eriopoda				X		
Poaceae	Eragrostis	falcata			X			X
Poaceae	Eriopoda	dielsii			X			
Poaceae	Monachather	paradoxus	X					
Poaceae	Rytidosperma	caespitosum	X	X	X	X		
Poaceae	Triodia	basedowii		X	X	X	X	X
Poaceae	Triodia	schinzii	X	X	X		X	

						MUW	GNE	
Family	Genus	Species	SDSH	SACS	SAGS	A	W	FRAN
Poaceae	Triodia	schinzii	X	X	X		X	
Proteaceae	Banksia	elderiana	X					
Proteaceae	Grevillea	acacioides	X	X				
Proteaceae	Grevillea	berryana		X	X	X		
Proteaceae	Grevillea	didymobotrya subsp. didymobotrya	X		X			
Proteaceae	Grevillea	eremophila	X		X			
Proteaceae	Grevillea	extorris	X	X				
Proteaceae	Grevillea	juncifolia	X	X	X			
Proteaceae	Grevillea	oligomera		X		X		
Proteaceae	Grevillea	pterosperma	X	X	X		X	
Proteaceae	Grevillea	sarissa	X		X		X	X
Proteaceae	Grevillea	secunda (P4)	X		X			
Proteaceae	Grevillea	stenobotrya	X					
Proteaceae	Hakea	francisiana	X	X	X		X	
Proteaceae	Persoonia	coriaceae			X			
Proteaceae	Persoonia	leucopogon (P1)	X	X	X			
Proteaceae	Persoonia	saundersiana	X		X			
Pteridaceae	Cheilanthes	sieberi				X		
Restionaceae	Lepidobolus	deserti	X					
Rhamnaceae	Cryptandra	distigma	X					
Rubiaceae	Psydrax	suaveolens			X	X		
Rutaceae	Phebalium	canaliculatum	X	X	X	X	X	
Rutaceae	Phebalium	laevigatum	X		X		X	

## **Appendix C: Species List by Vegetation Type (continued)**

Family	Genus	Species	SDSH	SACS	SAGS	MUWA	GNEW	FRAN
Rutaceae	Philotheca	brucei subsp. brucei				X		
Rutaceae	Philotheca	tomentella	X			X		
Santalaceae	Exocarpos	aphyllus	X	X	X	X	X	X
Santalaceae	Exocarpos	sparteus			X			
Santalaceae	Santalum	accuminatum	X		X		X	
Santalaceae	Santalum	spicatum			X	X	X	
Sapindaceae	Dodonaea	amblyophylla	X		X			
Sapindaceae	Dodonaea	lobulata			X	X	X	
Sapindaceae	Dodonaea	rigida		X	X	X		
Sapindaceae	Dodonaea	stenozyga					X	
Sapindaceae	Dodonaea	viscosa subsp. angustissima	X		X		X	X
Scrophulariaceae	Eremophila	alternifolia					X	
Scrophulariaceae	Eremophila	caperata	X		X	X		
Scrophulariaceae	Eremophila	clarkei				X		
Scrophulariaceae	Eremophila	decipiens subsp. decipiens	X		X		X	X
Scrophulariaceae	Eremophila	eriocalyx		X				
Scrophulariaceae	Eremophila	forrestii subsp. forrestii		X	X	X	X	
Scrophulariaceae	Eremophila	glabra subsp. albicans		X				
Scrophulariaceae	Eremophila	latrobei subsp. latrobei			X	X		
Scrophulariaceae	Eremophila	metallicorum					X	
Scrophulariaceae	Eremophila	miniata					X	X
Scrophulariaceae	Eremophila	oppositifolia					X	
Scrophulariaceae	Eremophila	platythamnos subsp. platythamnos	X		X	X		

**Appendix C: Species List by Vegetation Type (continued)** 

Family	Genus	Species	SDSH	SACS	SAGS	MUWA	GNEW	FRAN
Scrophulariaceae	Eremophila	scoparia			X		X	
Scrophulariaceae	Eremophila	sp. Mt Jackson (G.J. Keighery 4372)					X	
Solanaceae	Anthotroche	pannosa	X		X			
Solanaceae	Duboisia	hopwoodii	X					
Solanaceae	Solanum	lasiophyllum	X		X	X		
Solanaceae	Solanum	orbiculatum						X
Stylideaceae	Stylidium	warriedarense				X		
Thymelaeaceae	Pimelea	microcephala subsp. microcephala			X			
Zygophyllaceae	Zygophyllum	aurantiacum					X	X

## **Key:**

**SDSH:** Sand dune shrublands.

**SACS:** Sandplain acacia shrublands

**SAGS:**. Sandplain gum stratum

MUWA: Mulga wanderrie grassy shrublands

**GNEW:** Greenstone hell eucalypt woodlands

FRAN: Frankenia low shrublands

## **Appendix D: Conservation Code Definitions**

**Appendix D1:** Conservation Codes for Western Australian Flora and Fauna (Department of Biodiversity, Conservation and Attractions, 2016) Retrieved April 2022

Specially protected	Description			
fauna and flora Code	·			
	Threatened species			
Т	Threatened species Listed by order of the Minister as Threatened in the category of critically endangered, endangered or vulnerable under section 19(1), or is a rediscovered species to be regarded as threatened species under section 26(2) of the Biodiversity Conservation Act 2016 (BC Act). Threatened fauna is that subset of 'Specially Protected Fauna' listed under schedules 1 to 3 of the Wildlife Conservation (Specially Protected Fauna) Notice 2018 for Threatened Fauna. Threatened flora is that subset of 'Rare Flora' listed under schedules 1 to 3 of the Wildlife Conservation (Rare Flora) Notice 2018 for Threatened Flora. The assessment of the conservation status of these species is based on their national extent and ranked according to their level of threat using IUCN Red List categories and criteria as detailed below.			
	Critically endangered species			
CR	Threatened species considered to be "facing an extremely high risk of extinction in the wild in the immediate future, as determined in accordance with criteria set out in the ministerial guidelines". Listed as critically endangered under section 19(1)(a) of the BC Act in accordance with the criteria set out in section 20 and the ministerial guidelines. Published under schedule 1 of the Wildlife Conservation (Specially Protected Fauna) Notice 2018 for critically endangered fauna or the Wildlife Conservation (Rare Flora) Notice 2018 for critically endangered flora.			
	Endangered species			
EN	Threatened species considered to be "facing a very high risk of extinction in the wild in the near future, as determined in accordance with criteria set out in the ministerial guidelines". Listed as endangered under section 19(1)(b) of the BC Act in accordance with the criteria set out in section 21 and the ministerial guidelines. Published under schedule 2 of the Wildlife Conservation (Specially Protected Fauna) Notice 2018 for endangered fauna or the Wildlife Conservation (Rare Flora) Notice 2018 for endangered flora.			
	Vulnerable species			
VU	Threatened species considered to be "facing a high risk of extinction in the wild in the medium-term future, as determined in accordance with criteria set out in the ministerial guidelines". Listed as vulnerable under section 19(1)(c) of the BC Act in accordance with the criteria set out in section 22 and the ministerial guidelines. Published under schedule 3 of the Wildlife Conservation (Specially Protected Fauna) Notice 2018 for vulnerable fauna or the Wildlife Conservation (Rare Flora) Notice 2018 for vulnerable flora.			
	Extinct species			
EX	Species where "there is no reasonable doubt that the last member of the species has died", and listing is otherwise in accordance with the ministerial guidelines (section 24 of the BC Act). Published as presumed extinct under schedule 4 of the Wildlife Conservation (Specially Protected Fauna) Notice 2018 for extinct fauna or the Wildlife Conservation (Rare Flora) Notice 2018 for extinct flora.			
	Extinct in the wild species			
EW	Species that "is known only to survive in cultivation, in captivity or as a naturalised population well outside its past range; and it has not been recorded in its known habitat or expected habitat, at appropriate seasons, anywhere in its past range, despite surveys over a time frame appropriate to its life cycle and form", and listing is otherwise in accordance with the ministerial guidelines (section 25 of the BC Act). Currently there are no threatened fauna or threatened flora species listed as extinct in the wild. If listing of a species as extinct in the wild occurs, then a schedule will be added to the applicable notice.			

**Appendix D2:** Conservation Codes for Western Australian Flora and Fauna (Department of Biodiversity, Conservation and Attractions, 2016) Retrieved April 2022*continued* 

Specially protected species	Description			
	Migratory species			
MI	Fauna that periodically or occasionally visit Australia or an external Territory or the exclusive economic zone; or the species is subject of an international agreement that relates to the protection of migratory species and that binds the Commonwealth; and listing is otherwise in accordance with the ministerial guidelines (section 15 of the BC Act). Includes birds that are subject to an agreement between the government of Australia and the governments of Japan (JAMBA), China (CAMBA) and The Republic of Korea (ROKAMBA), and fauna subject to the Convention on the Conservation of Migratory Species of Wild Animals (Bonn Convention), an environmental treaty under the United Nations Environment Program. Migratory species listed under the BC Act are a subset of the migratory animals, that are known to visit Western Australia, protected under the international agreements or treaties, excluding species that are listed as Threatened species. Published as migratory birds protected under an international agreement under schedule 5 of the Wildlife Conservation (Specially Protected Fauna) Notice 2018.			
	Species of special conservation interest (conservation dependent fauna)			
CD	Fauna of special conservation need being species dependent on ongoing conservation intervention to prevent it becoming eligible for listing as threatened, and listing is otherwise in accordance with the ministerial guidelines (section 14 of the BC Act). Published as conservation dependent fauna under schedule 6 of the Wildlife Conservation (Specially Protected Fauna) Notice 2018			
os	Other specially protected species			
	Fauna otherwise in need of special protection to ensure their conservation, and listing is otherwise in accordance with the ministerial guidelines (section 18 of the BC Act). Published as other specially protected fauna under schedule 7 of the Wildlife Conservation (Specially Protected Fauna) Notice 2018.			

**Appendix D3:** Conservation Codes for Western Australian Flora and Fauna (Department of Biodiversity, Conservation and Attractions, 2016) Retrieved April 2022*continued* 

<b>Priority Species Codes</b>	Description
	Priority 1: Poorly-known species
P1	Species that are known from one or a few locations (generally five or less) which are potentially at risk. All occurrences are either: very small; or on lands not managed for conservation, e.g. agricultural or pastoral lands, urban areas, road and rail reserves, gravel reserves and active mineral leases; or otherwise under threat of habitat destruction or degradation. Species may be included if they are comparatively well known from one or more locations but do not meet adequacy of survey requirements and appear to be under immediate threat from known threatening processes. Such species are in urgent need of further survey.
	Priority 2: Poorly-known species
P2	Species that are known from one or a few locations (generally five or less), some of which are on lands managed primarily for nature conservation, e.g. national parks, conservation parks, nature reserves and other lands with secure tenure being managed for conservation. Species may be included if they are comparatively well known from one or more locations but do not meet adequacy of survey requirements and appear to be under threat from known threatening processes. Such species are in urgent need of further survey.
	Priority 3: Poorly-known species
Р3	Species that are known from several locations, and the species does not appear to be under imminent threat, or from few but widespread locations with either large population size or significant remaining areas of apparently suitable habitat, much of it not under imminent threat. Species may be included if they are comparatively well known from several locations but do not meet adequacy of survey requirements and known threatening processes exist that could affect them. Such species are in need of further survey.
	Priority 4: Rare, Near Threatened and other species in need of monitoring
P4	<ul> <li>(a) Rare. Species that are considered to have been adequately surveyed, or for which sufficient knowledge is available, and that are considered not currently threatened or in need of special protection but could be if present circumstances change. These species are usually represented on conservation lands.</li> <li>(b) Near Threatened. Species that are considered to have been adequately surveyed and that are close to qualifying for Vulnerable but are not listed as</li> </ul>
	Conservation Dependent.
	(c) Species that have been removed from the list of threatened species during the past five years for reasons other than taxonomy.

**Appendix D4:** Definition of Threatened Flora Species (Environment Protection and Biodiversity *Conservation Act 1999* (Commonwealth)) Retrieved April 2022

Category Code	Category
	Extinct
Ex	Species which at a particular time if, at that time, there is no reasonable doubt that the last member of the species has died.
	Extinct in the Wild
ExW	Species which is known only to survive in cultivation, in captivity or as a naturalized population well outside its past range; or it has not been recorded in its known and/or expected habitat, at appropriate seasons, anywhere in its past range, despite exhaustive surveys over a time frame appropriate to its life cycle and form.
	Critically Endangered
CE	Species which at a particular time if, at that time, it is facing an extremely high risk of extinction in the wild in the immediate future, as determined in accordance with the prescribed criteria.
	Endangered
E	Species which is not critically endangered and it is facing a very high risk of extinction in the wild in the immediate or near future, as determined in accordance with the prescribed criteria.
	Vulnerable
V	Species which is not critically endangered or endangered and is facing a high risk of extinction in the wild in the medium-term future, as determined in accordance with the prescribed criteria.
	Conservation Dependent
CD	Species which at a particular time if, at that time: a) the species is the focus of a specific conservation program, the cessation of which would result in the species becoming vulnerable, endangered or critically endangered; or b) the following subparagraphs are satisfied: (i) the species is a species of fish; (ii) the species is the focus of a plan of management that provides for management actions necessary to stop the decline of, and support the recovery of, the species so that its chances of long term survival in nature are maximized; (iii) the plan of management is in force under a law of the Commonwealth or of a State or Territory; (iv) cessation of the plan of management would adversely affect the conservation status of the species.

# **Appendix D5:** Definitions and Criteria of Threatened Ecological Communities (Department of Environment and Conservation 2013) Retrieved April 2022

Category Code	Category
	Presumed Totally Destroyed
PD	An ecological community will be listed as Presumed Totally Destroyed if there are no recent records of the community being extant and either of the following applies:
	(i) Records within the last 50 years have not been confirmed despite thorough searches or known likely habitats or;
	(ii) All occurrences recorded within the last 50 years have since been destroyed.
	Critically Endangered
CE	A) The estimated geographic range, and/or total area occupied, and/or number of discrete occurrences since European settlement have been reduced by at least 90% and either or both of the following apply (i or ii): i) geographic range, and/or total area occupied and/or number of discrete occurrences are continuing to decline such that total destruction of the community is imminent (within approximately 10 years); ii) modification throughout its range is continuing such that in the immediate future (within approximately 10 years) the community is unlikely to be capable of being substantially rehabilitated.
	B) Current distribution is limited, and one or more of the following apply (i, ii or iii): i) geographic range and/or number of discrete occurrences, and/or area occupied is highly restricted and the community is currently subject to known threatening processes which are likely to result in total destruction throughout its range in the immediate future (within approximately 10 years); ii) there are very few occurrences, each of which is small and/or isolated and extremely vulnerable to known threatening processes; iii) there may be many occurrences but total area is very small and each occurrence is small and/or isolated and extremely vulnerable to known threatening processes.
	C) The ecological community exists only as highly modified occurrences that may be capable of being rehabilitated if such work begins in the immediate future (within approximately 10 years).
	Endangered
EN	An ecological community will be listed as <b>Endangered</b> when it has been adequately surveyed and is not Critically Endangered but is facing a very high risk of total destruction in the near future. This will be determined on the basis of the best available information by it meeting <b>any one or more of</b> the following criteria (A, B, or C):  A) The geographic range, and/or total area occupied, and/or number of discrete occurrences have been reduced by at least 70% since European settlement <b>and either or both</b> of the following apply (i or ii):  i) the estimated geographic range, and/or total area occupied and/or number of discrete occurrences are continuing to decline such that total destruction of the community is likely in the short term future (within approximately 20 years);  ii) modification throughout its range is continuing such that in the short term future (within approximately 20 years) the community is unlikely to be capable of being substantially restored or rehabilitated.  B) Current distribution is limited, <b>and one or more</b> of the following apply (i, ii or iii): i) geographic range and/or number of discrete occurrences, and/or area occupied is highly restricted and the community is currently subject to known threatening processes which are likely to result in total destruction throughout its range in the short term future (within approximately 20 years); ii) there are few occurrences, each of which is small and/or isolated and all or most occurrences are very vulnerable to known threatening processes; iii) there may be many occurrences but total area is small and all or most occurrences are small and/or isolated and very vulnerable to known threatening processes.  C) The ecological community exists only as very modified occurrences that may be capable of being substantially restored or rehabilitated if such work begins in the short-term future (within approximately 20 years).
	Vulnerable
VU	An ecological community will be listed as <b>Vulnerable</b> when it has been adequately surveyed and is not Critically Endangered or Endangered but is facing a high risk of total destruction or significant modification in the medium to long-term future. This will be determined on the basis of the best available information by it meeting <b>any one or more of</b> the following criteria (A, B or C):  A) The ecological community exists largely as modified occurrences that are likely to be capable of being substantially restored or rehabilitated.  B) The ecological community may already be modified and would be vulnerable to threatening processes, is restricted in area and/or range and/or is only found at a few locations.  C) The ecological community may be still widespread but is believed likely to move into a category of higher threat in the medium to long term future because of existing or impending threatening processes.

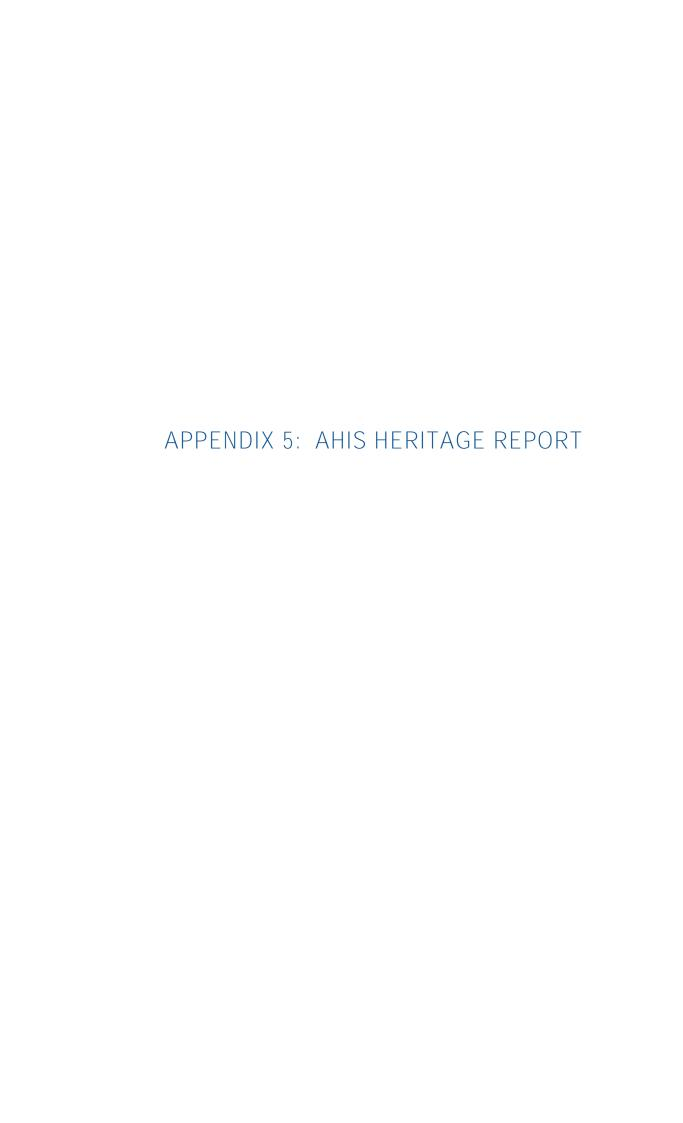
# **Appendix D6:** Definitions and Criteria for Priority Ecological Communities (Department of Environment and Conservation 2013) Retrieved April 2022

Category Code	Category			
	Poorly-known ecological communities:			
P1	Ecological communities that are known from very few occurrences with a very restricted distribution (generally $\leq$ 5 occurrences or a total area of $\leq$ 100ha). Occurrences are believed to be under threat either due to limited extent, or being on lands under immediate threat (e.g. within agricultural or pastoral lands, urban areas, active mineral leases) or for which current threats exist. May include communities with occurrences on protected lands. Communities may be included if they are comparatively well-known from one or more localities but do not meet adequacy of survey requirements, and/or are not well defined, and appear to be under immediate threat from known threatening processes across their range.			
	Poorly-known ecological communities:			
P2	Communities that are known from few occurrences with a restricted distribution (generally ≤10 occurrences or a total area of ≤200ha). At least some occurrences are not believed to be under immediate threat of destruction or degradation. Communities may be included if they are comparatively well known from one or more localities but do not meet adequacy of survey requirements, and/or are not well defined, and appear to be under threat from known threatening processes.			
	Poorly known ecological communities:			
Р3	(i)Communities that are known from several to many occurrences, a significant number or area of which are not under threat of habitat destruction or degradation or:			
	(ii) communities known from a few widespread occurrences, which are either large or with significant remaining areas of habitat in which other occurrences may occur, much of it not under imminent threat, or; (iii) communities made up of large, and/or widespread occurrences, that may or may not be represented in the reserve system but are under threat of modification across much of their range from processes such as grazing by domestic and/or feral stock, and inappropriate fire regimes.  Communities may be included if they are comparatively well known from several localities but do not meet adequacy of survey requirements and/or are not well defined, and known threatening processes exist that could affect them.			
P4	Ecological communities that are adequately known, rare but not threatened or meet criteria for Near Threatened, or that have been recently removed from the threatened list. These communities require regular monitoring.			
	6. Rare. Ecological communities known from few occurrences that are considered to have been adequately surveyed, or for which sufficient knowledge is available, and that are considered not currently threatened or in need of special protection, but could be if present circumstances change. These communities are usually represented on conservation lands.  (ii) Near Threatened. Ecological communities that are considered to have been adequately surveyed and that do not qualify for Conservation Dependent, but that are close to qualifying for Vulnerable.  (iii) Ecological communities that have been removed from the list of threatened communities during the past five years.			
	Conservation Dependent ecological communities			
P5	Ecological communities that are not threatened but are subject to a specific conservation program, the cessation of which would result in the community becoming threatened within five years.			

## **Appendix E: Vegetation Classification System**

## **Appendix E:** Vegetation Classification System (Modified Muir 1977)

Form/Height	Canopy Cover					
	Dense	Mid-Dense	Sparse	Very Sparse	Scattered	
	70-100%	30-70%	10-30%	2-10%	<2%	
Trees>30m	Dense Tall Forest	Tall Forest	Tall Woodland	Open Tall Woodland	Scattered Tall Trees	
Trees 15-30m	Dense Forest	Forest	Woodland	Open woodland	Scattered Trees	
Trees 5-15m	Dense Low Forest A	Low Forest A	Low Woodland A	Open Low Woodland A	Scattered Low Trees A	
Trees <5m	Dense Low Forest B	Low Forest B	Low Woodland B	Open Low Woodland B	Scattered Low Trees B	
Mallee tree form	Dense Tree Mallee	Tree Mallee	Open Tree Mallee	Very Open Tree Mallee	Scattered Tree Mallees	
Mallee shrub form	Dense Shrub Mallee	Shrub Mallee	Open Shrub Mallee	Very Open Shrub Mallee	Scattered Shrub Mallees	
Shrubs >2m	Dense Thicket	Thicket	Scrub	Open Scrub	Scattered Tall Shrubs	
Shrubs 1-2m	Dense Heath	Heath	Low Scrub	Open Low Scrub	Scattered Shrubs	
Shrubs <1m	Dense Low Heath	Low Heath	Dwarf Scrub	Open Dwarf Scrub	Scattered Low Shrubs	
Mat plants, Bunch	Dense Mat Plants/	Mat Plants/Grass/	Open Mat Plants/	Very Open Mat Plants/	Scattered Mat Plants/	
Grass, Hummock	Grass/Hummock	Hummock Grass/	Grass/Hummock	Grass/Hummock Grass/	Grasses/Hummock	
Grass, Sedges, Herbs	Grass/Sedges/Herbs	Sedges/Herbs	Grass/Sedges/Herbs	Sedges/Herbs	Grasses/Sedges/Herbs	



## **List of Registered Aboriginal Sites**

For further important information on using this information please see the Department of Planning, Lands and Heritage's Disclaimer statement at https://www.dplh.wa.gov.au/about-this-website

#### **Search Criteria**

No Registered Aboriginal Sites in Mining Tenement - E 29/742

#### Disclaimer

The Aboriginal Heritage Act 1972 preserves all Aboriginal sites in Western Australia whether or not they are registered. Aboriginal sites exist that are not recorded on the Register of Aboriginal Sites, and some registered sites may no longer exist.

The information provided is made available in good faith and is predominately based on the information provided to the Department of Planning, Lands and Heritage by third parties. The information is provided solely on the basis that readers will be responsible for making their own assessment as to the accuracy of the information. If you find any errors or omissions in our records, including our maps, it would be appreciated if you email the details to the Department at AboriginalHeritage@dplh.wa.gov.au and we will make every effort to rectify it as soon as possible.

#### Copyright

Copyright in the information contained herein is and shall remain the property of the State of Western Australia. All rights reserved.

#### **Coordinate Accuracy**

Coordinates (Easting/Northing metres) are based on the GDA 94 Datum. Accuracy is shown as a code in brackets following the coordinates.



**List of Registered Aboriginal Sites** 

For further important information on using this information please see the Department of Planning, Lands and Heritage's Disclaimer statement at <a href="https://www.dplh.wa.gov.au/about-this-website">https://www.dplh.wa.gov.au/about-this-website</a>

### **Basemap Copyright**

Map was created using ArcGIS software by Esri. ArcGIS and ArcMap are the intellectual property of Esri and are used herein under license. Copyright © Esri. All rights reserved. For more information about Esri software, please visit <a href="https://www.esri.com">www.esri.com</a>.

Satellite, Hybrid, Road basemap sources: Esri, DigitalGlobe, GeoEye, Earthstar Geographics, CNES/Airbus DS, USDA, USGS, AeroGRID, IGN, HERE, DeLorme, Intermap, INCREMENT P, NRCan, Esri Japan, METI, Esri China (Hong Kong), Esri Korea, Esri (Thailand), MapmyIndia, NGCC, © OpenStreetMap contributors, and the GIS User Community.

Topographic basemap sources: Esri, HERE, DeLorme, Intermap, increment P Corp., GEBCO, USGS, FAO, NPS, NRCAN, GeoBase, IGN, Kadaster NL, Ordnance Survey, Esri Japan, METI, Esri China (Hong Kong), swisstopo, MapmyIndia, © OpenStreetMap contributors, and the GIS User Community.

Map of Registered Aboriginal Sites

For further important information on using this information please see the Department of Planning, Lands and Heritage's Disclaimer statement at https://www.dplh.wa.gov.au/about-this-website



Copyright for topographic map information shall at all times remain the property of the Commonwealth of Australia, Geoscience Australia - National Mapping Division. All

Aerial Photos, Cadastre, Local Government Authority, Native Title boundary, Roads data copyright © Western Australian Land Information Authority (Landgate).

Mining Tenement, Petroleum Application, Petroleum Title boundary data copyright © the State of Western Australia (Department of Mines, Industry Regulation and Safety).





List of Other Heritage Places

For further important information on using this information please see the Department of Planning, Lands and Heritage's Disclaimer statement at <a href="https://www.dplh.wa.gov.au/about-this-website">https://www.dplh.wa.gov.au/about-this-website</a>

#### Search Criteria

No Other Heritage Places in Mining Tenement - E 29/742

#### Disclaimer

The Aboriginal Heritage Act 1972 preserves all Aboriginal sites in Western Australia whether or not they are registered. Aboriginal sites exist that are not recorded on the Register of Aboriginal Sites, and some registered sites may no longer exist.

The information provided is made available in good faith and is predominately based on the information provided to the Department of Planning, Lands and Heritage by third parties. The information is provided solely on the basis that readers will be responsible for making their own assessment as to the accuracy of the information. If you find any errors or omissions in our records, including our maps, it would be appreciated if you email the details to the Department at AboriginalHeritage@dplh.wa.gov.au and we will make every effort to rectify it as soon as possible.

#### Copyright

Copyright in the information contained herein is and shall remain the property of the State of Western Australia. All rights reserved.

#### Coordinate Accuracy

Coordinates (Easting/Northing metres) are based on the GDA 94 Datum. Accuracy is shown as a code in brackets following the coordinates.



List of Other Heritage Places

For further important information on using this information please see the Department of Planning, Lands and Heritage's Disclaimer statement at <a href="https://www.dplh.wa.gov.au/about-this-website">https://www.dplh.wa.gov.au/about-this-website</a>

### Basemap Copyright

Map was created using ArcGIS software by Esri. ArcGIS and ArcMap are the intellectual property of Esri and are used herein under license. Copyright © Esri. All rights reserved. For more information about Esri software, please visit <a href="https://www.esri.com">www.esri.com</a>.

Satellite, Hybrid, Road basemap sources: Esri, DigitalGlobe, GeoEye, Earthstar Geographics, CNES/Airbus DS, USDA, USGS, AeroGRID, IGN, HERE, DeLorme, Intermap, INCREMENT P, NRCan, Esri Japan, METI, Esri China (Hong Kong), Esri Korea, Esri (Thailand), MapmyIndia, NGCC, © OpenStreetMap contributors, and the GIS User Community.

Topographic basemap sources: Esri, HERE, DeLorme, Intermap, increment P Corp., GEBCO, USGS, FAO, NPS, NRCAN, GeoBase, IGN, Kadaster NL, Ordnance Survey, Esri Japan, METI, Esri China (Hong Kong), swisstopo, MapmyIndia, © OpenStreetMap contributors, and the GIS User Community.

Map of Other Heritage Places

For further important information on using this information please see the Department of Planning, Lands and Heritage's Disclaimer statement at https://www.dplh.wa.gov.au/about-this-website



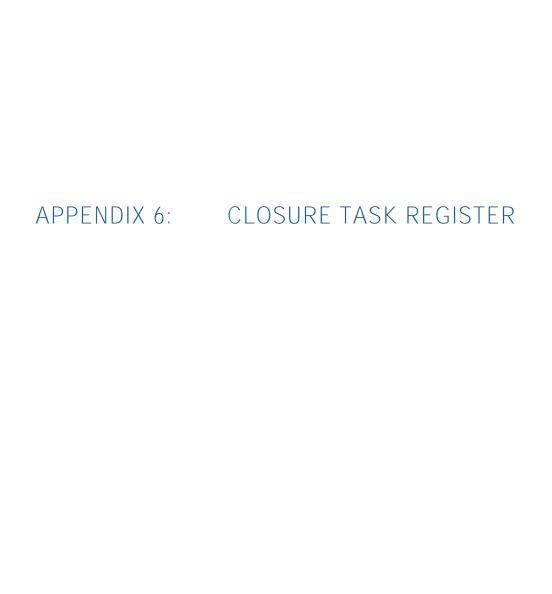


Copyright for topographic map information shall at all times remain the property of the Commonwealth of Australia, Geoscience Australia - National Mapping Division. All

Aerial Photos, Cadastre, Local Government Authority, Native Title boundary, Roads data copyright © Western

Mining Tenement, Petroleum Application, Petroleum Title boundary data copyright © the State of Western Australia (Department of Mines, Industry Regulation and Safety).





## Domain 1: Pits

## **Key Components**

- Pit
- Pit walls / slopes

## Closure Outcomes

- All excavation pits will be made safe by constructing the slopes to have gradients between 12° and 15°.
- Access to pit areas will be restricted by rehabilitating access roads.
- All excavation pits will be constructed, or remediated as far as practicable, to minimise erosion over the long term, including significant gullying, tunnelling, deflation, or movement, with slope angles at designed gradients.
- Landforms will be non-polluting with no measurable impacts to surface water quality or other receptors.
- Landforms will be rehabilitated to have a selfsustaining ecosystem that, in time, will be comparable to the surrounding area with respect to vegetation density and diversity.



## Key Closure Planning Considerations and Issues

- Ensure drainage is adequate and will not compromise rehabilitation work.
- Ensure final slope angles are within design parameters.

## Key Knowledge Gaps / Proposed Studies and Trials

There are no significant knowledge gaps that could impede the successful closure and rehabilitation of the Project.

## Works Program for Planned Closure

Pit

- Push down stockpiled material (vegetation and topsoil) surrounding pit and reprofile to form final batters with angles of no more than 15°.
- Reprofile and place 300 mm of growth medium (topsoil) over cleared areas, including the access ramp.
- Rip all surfaces along the contour and seed with native, local species.
- Paddock dump material across the pit ramp to prevent stormwater ingress. This should be at least 1 m high with a minimum 2.5 m basal width.

## Works Program for Unplanned Closure

Closure tasks for unplanned closure will be similar to planned closure, however the pit footprint may be smaller.

## Performance Monitoring

Site specific rehabilitation monitoring

Site specific rehabilitation monitoring using a combination of remote sensing and aspects of EFA to assess:

- Compliance aspects (area, elevations, slope angles).
- Erosion aspects (gully formation).
- Drainage (flow paths and catchments).
- Vegetation (density/health, community, weeds).

## Domain 2: Roads

## **Key Components**

Roads

## Closure Outcomes

- Access to pit areas will be restricted by rehabilitating access roads.
- Landforms will be non-polluting with no measurable impacts to surface water quality or other receptors.
- Landforms will be rehabilitated to have a selfsustaining ecosystem that, in time, will be comparable to the surrounding area with respect to vegetation density and diversity.



## Key Closure Planning Considerations and Issues

- Reinstatement of natural drainage as far as practicable.
- Control of weeds.

## Key Knowledge Gaps / Proposed Studies and Trials

• There are no significant knowledge gaps that could impede the successful closure and rehabilitation of the Project.

## Works Program for Planned Closure

Roads

- Respread windrows.
- Reprofile and reinstate natural drainage as far as practicable.
- Deep rip all surfaces and seed with native, local species.
- Place bunds (>1.5 m high by 2.5 m wide) across main access ways.

## Works Program for Unplanned Closure

Closure tasks for unplanned closure will be similar to planned closure.

## Performance Monitoring

Site Inspections

• Site inspections will be undertaken at least annually.