

# Reconnaissance Flora and Vegetation Survey of the Jeffreys Find Gold Project- August 2022

#### Prepared for



FINAL V2.0 **November 2022** 

Prepared by:

**Native Vegetation Solutions** 

PO Box 41 KALGOORLIE Ph: (08) 9021 5818 Mob: 0407 998 953

1000. 0407 990 900

Email: <a href="mailto:eren@nativevegsolutions.com.au">eren@nativevegsolutions.com.au</a>

1	INTROL	UCTION	1
	1.1 OB.	ECTIVES	3
	1.2 GE	DLOGY AND VEGETATION	3
		MATE	
	1.3.1	Temperature	
	1.3.2	Rainfall	4
2.	ASSES:	SMENT METHODOLOGY	5
	2.1 PER	SONNEL AND REPORTING	5
		LIMINARY DESKTOP STUDY	
	2.2.1	Known Previous Flora and Vegetation Surveys	
	2.2.2	Environment Protection and Biodiversity Conservation Act Protected Ma	ıtters 5
	2.2.3	Threatened Flora and Communities	
	2.2.4	Environmentally Sensitive Areas (ESAs) and Conservation Reserves	
	2.2.5	Land Systems	5
	2.2.6 2.2.7	Vegetation Type, Extent and Status	
	2.2.7	Dieback	
		INVESTIGATION	
	2.3.1	Licenses	
	2.3.2	Field Methods	
	2.3.3	Post-Field Methods	7
	2.3.4	Mapping	
	2.3.5	IBSA Data Package	
		MENCLATURE AND TAXONOMY	
		TATIONS	
3.	RESUL	TS	10
	3.1 PRE	LIMINARY DESKTOP ASSESSMENT	10
	3.1.1	EPBC Act PMST	
	3.1.2	Threatened Flora and Communities	
	3.1.3	Environmentally Sensitive Areas and Conservation Reserves	10
	3.1.4	Land Systems	
	3.1.5 3.1.6	Vegetation Type, Extent and Status  Wetlands	
	3.1.7	Dieback	
	0.1.7	DIEDACK	14
	3.2 FIEL		
	3.2 FIEL 3.2.1	DIEDACKD ASSESSMENT	15
		D ASSESSMENT	15
	3.2.1 3.2.2 3.2.3	D ASSESSMENT Threatened Flora Vegetation Type, Extent and Status Weeds	15 15 15
	3.2.1 3.2.2	D ASSESSMENT Threatened Flora Vegetation Type, Extent and Status	15 15 15
4.	3.2.1 3.2.2 3.2.3 3.2.4	D ASSESSMENT Threatened Flora Vegetation Type, Extent and Status Weeds	15 15 15 28
	3.2.1 3.2.2 3.2.3 3.2.4 DISCUS	D ASSESSMENT Threatened Flora Vegetation Type, Extent and Status Weeds Vegetation Condition SION	1515152828
5.	3.2.1 3.2.2 3.2.3 3.2.4 DISCUS	D ASSESSMENT Threatened Flora Vegetation Type, Extent and Status Weeds Vegetation Condition SION	
5. 6.	3.2.1 3.2.2 3.2.3 3.2.4 DISCUS REFERI	D ASSESSMENT Threatened Flora Vegetation Type, Extent and Status Weeds Vegetation Condition SION ENCES	
5. 6. A	3.2.1 3.2.2 3.2.3 3.2.4 DISCUS REFERI GLOSS	Threatened Flora Vegetation Type, Extent and Status Weeds Vegetation Condition SION ENCES ARY RELEVANT GOVERNMENT DATABASE SEARCH RESULTS	
5. 6. Al	3.2.1 3.2.2 3.2.3 3.2.4 DISCUS REFERI GLOSS PPENDIX	Threatened Flora Vegetation Type, Extent and Status Vegetation Condition  SION ENCES  RELEVANT GOVERNMENT DATABASE SEARCH RESULTS THREATENED FLORA DATABASES SEARCH RESULTS	
5. 6. Al Al	3.2.1 3.2.2 3.2.3 3.2.4 DISCUS REFERI GLOSS PPENDIX 2	Threatened Flora Vegetation Type, Extent and Status Vegetation Condition SION ENCES I RELEVANT GOVERNMENT DATABASE SEARCH RESULTS THREATENED FLORA DATABASES SEARCH RESULTS S VEGETATION DEFINITIONS	
5. 6. Al Al	3.2.1 3.2.2 3.2.3 3.2.4 DISCUS REFERI GLOSS PPENDIX 2 PPENDIX 2 PPENDIX 3	Threatened Flora Vegetation Type, Extent and Status Vegetation Condition  SION ENCES  RELEVANT GOVERNMENT DATABASE SEARCH RESULTS THREATENED FLORA DATABASES SEARCH RESULTS	

# **Figures**

Figure 2: Mean temperature ranges for Norseman Aero weather station	Figure 1: Regional map of survey location	2
Figure 3: Monthly and mean rainfall for Norseman Aero weather station	Figure 2: Mean temperature ranges for Norseman Aero weather station	4
Figure 5: Vegetation Group B within the survey area		
Figure 5: Vegetation Group B within the survey area	Figure 4: Vegetation Group A within the survey area	16
Figure 6: Vegetation Group C within the survey area		
Figure 7: Vegetation Group D within the survey area		
Figure 9: Vegetation Group F within the survey area		
Figure 10: Vegetation Group G within the survey area	Figure 8: Vegetation Group E within the survey area	20
Figure 11: Vegetation Group H within the survey area	Figure 9: Vegetation Group F within the survey area	21
Figure 12: Vegetation Group I within the survey area	Figure 10: Vegetation Group G within the survey area	22
Figure 13: Vegetation Group J within the survey area	Figure 11: Vegetation Group H within the survey area	23
Figure 14: Vegetation Group K within the survey area		
Tables Table 1: List of potential survey limitations		
Table 1: List of potential survey limitations		
Table 1: List of potential survey limitations	Figure 16: Existing disturbance within the survey area	27
Table 2: Land Systems occurring within the survey area (DPIRD, 2017)		_
Table 3: Extent of Beard Associations within the survey area		
Table 4: Summary of information regarding Pre-European and current vegetation extent of Vegetation Association 8 within the survey area		
Vegetation Association 8 within the survey area		11
Table 5: Summary of information regarding Pre-European and current vegetation extent of Vegetation Association 125 within the survey area		
Vegetation Association 125 within the survey area		11
Table 6: Summary of information regarding Pre-European and current vegetation extent of Vegetation Association 221 within the survey area		10
Vegetation Association 221 within the survey area	Table 6: Summers of information regarding Dre European and aurrent vegetation extent of	12
Table 7: Summary of information regarding Pre-European and current vegetation extent of Vegetation Association 525 within the survey area		12
Vegetation Association 525 within the survey area		12
Table 8: Summary of information regarding Pre-European and current vegetation extent of Vegetation Association 676 within the survey area13	· · · · · · · · · · · · · · · · · · ·	13
Vegetation Association 676 within the survey area13		10
	Vegetation Association 676 within the survey area	13
	Table 9: Vegetation Group Summary	

#### 1 INTRODUCTION

Auric Mining Ltd (ASX: AWJ) are focused on exploration and development of gold assets in Western Australia's Eastern Goldfields region and is the owner of its Jeffreys Find Gold Project through its subsidiary Jeffreys Find Pty Ltd.

Native Vegetation Solutions (NVS) was supplied with a survey area located approximately 60 km Northeast of Norseman in the Coolgardie Region (COO) of Western Australia (Figure 1).

The total survey area received from Auric Mining Ltd covers approximately 257.8 ha. The survey area lies within Mining Tenement M 63/242, Exploration Tenements E 63/1165, E 63/1832 and E 63/2180, and Miscellaneous Tenement L 63/097. Actual disturbance footprints are not yet defined; however, clearing required within the boundary of the survey area is anticipated to be less than the total survey area.

This report will encompass results of the reconnaissance flora and vegetation survey within the Jeffreys Find Gold Project survey area.

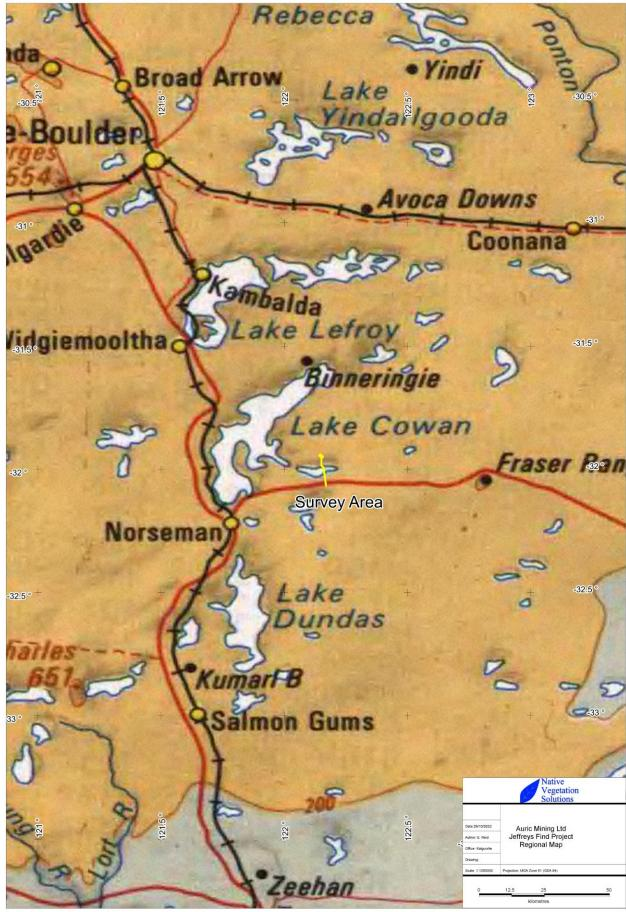


Figure 1: Regional map of survey location

#### 1.1 Objectives

The objective of this report is to document the results of the flora and vegetation component of a reconnaissance assessment conducted in accordance with:

- Environmental Factor Guideline- Flora and Vegetation (EPA, 2016); and
- Technical Guidance- Flora and Vegetation Surveys for Environmental Impact Assessment (EPA, 2016a).

A reconnaissance assessment has two components:

- 1). Desktop study which includes a literature review and a search of the relevant databases;
- 2). Reconnaissance survey of the survey area to verify the desktop survey, to define vegetation units present in the area, search for species of conservation significance and to determine potential sensitivity to impact.

As part of the reporting for the reconnaissance assessment, NVS has conducted a flora and vegetation survey which includes broad-scale vegetation mapping and vegetation condition mapping of the survey area.

The scope of work for the reconnaissance flora and vegetation survey was to:

- conduct a desktop study that includes a literature review and search of the relevant databases;
- describe the vegetation associations in the survey area;
- prepare an inventory of species occurring in the survey area;
- identify any vegetation communities or flora species of conservation significance;
- map broad-scale vegetation groups found within the survey area, including vegetation condition; and
- provide recommendations, including the management of perceived impacts to flora and vegetation within the survey area.

#### 1.2 Geology and Vegetation

The survey area lies in the Coolgardie (COO) Interim Biogeographic regionalisation of Australia (IBRA) bioregion, more specifically the Eastern Goldfields (COO03) subregion. The Eastern Goldfields subregion covers over 5 million hectares and comprises the Yilgarn craton's 'Eastern Goldfields' Terrains. The subregion is characterised by gentle undulating plains, the west containing Archaean greenstone ridges and low hills, while the east contains a horst of Proterozoic granulite. In the western half there are a series of large playa lakes which are remnants of an ancient major drainage line. The dominant soil type is Calcareous earth, which cover most of the plains and greenstone areas. The vegetation of the Eastern Goldfields botanical subregion consists of mallees, diverse *Eucalyptus* woodlands and *Dodonaea* shrublands and is rich in endemic *Acacia*'s. The salt lakes support dwarf shrublands of samphire. *Acacia* thickets and shrubheaths are found on sandplains (CALM, 2002).

#### 1.3 Climate

The climate is classified as Arid to Semi-Arid with 200-300 mm of rainfall, sometimes in summer but usually in winter (CALM, 2002). The nearest official meteorological weather station with the most complete and up to date temperature information is Norseman Aero (station number 012009), which is located approximately 45 km southwest of the survey area.

#### 1.3.1 Temperature

Mean annual minimum temperature at Norseman Aero is 10.0°C and mean annual maximum temperature is 25.2°C (BOM, 2022). The coldest temperatures are attained in July (mean minimum temperature 4.1°C), the hottest is January (mean maximum temperature 32.6°C) and diurnal temperature variations are relatively consistent throughout the year (Figure 2).

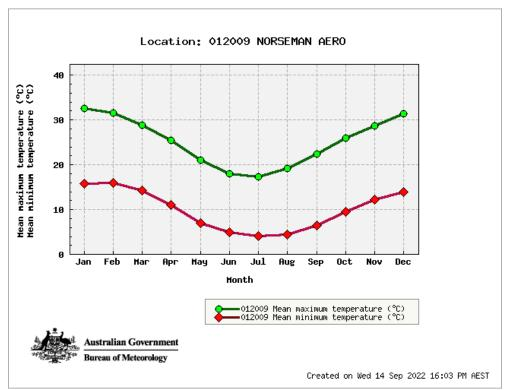


Figure 2: Mean temperature ranges for Norseman Aero weather station

#### 1.3.2 Rainfall

The annual average rainfall at Norseman Aero is 284.9 mm, which falls (>1 mm) on an average of 45 rain-days (BOM, 2022). Larger rainfall events occur from January to April, as well as August and November (Figure 3). Prior to the survey in 2022, rainfall in February, April, June and August exceeded monthly averages while rainfall for all other months remained below monthly averages (BOM, 2022).

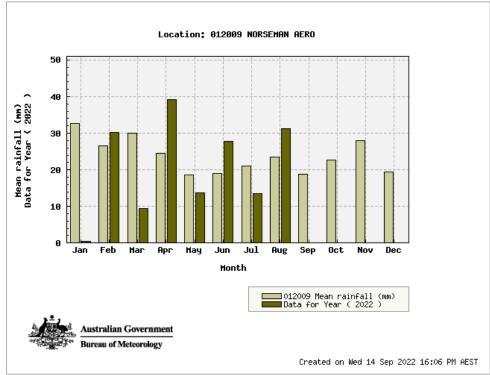


Figure 3: Monthly and mean rainfall for Norseman Aero weather station

#### 2. ASSESSMENT METHODOLOGY

## 2.1 Personnel and Reporting

The following personnel were involved in the Reconnaissance flora and vegetation survey:

- Mr Eren Reid (BSc- Biological Science), Principal Botanist, Native Vegetation Solutions, undertook the survey, vegetation mapping, data collation, field identification of flora, preparation and review of the report. Mr Eren Reid has over 18 years' experience in botanical surveys throughout the Murchison region and over a variety of environments across western Australia.
- Ms Adele Thomasz (BSc- Conservation and Wildlife Biology), Native Vegetation Solutions, data collation and preparation of the report. Adele Thomasz has over 5 years' experience working in the conservation sector and one year specifically working on botanical survey reporting; and
- Mr Frank Obbens (BSc), Consultant Botanist, Bushtech Consultancy, undertook identification of unknown samples collected in the field. Mr Frank Obbens has over 22 years' experience offering botanical identification and conducting taxonomic investigations to consultancies and industry.

# 2.2 Preliminary Desktop Study

A preliminary assessment of the survey area and its potential constraints was undertaken by reviewing relevant government agency managed databases (Sections 2.2.1 to 2.2.6, and Appendices 1 & 2) and consulting with government agencies where necessary. The following sections provide a summary of desktop searches undertaken for the project.

#### 2.2.1 Known Previous Flora and Vegetation Surveys

#### 2.2.2 Environment Protection and Biodiversity Conservation Act Protected Matters

The Environment Protection and Biodiversity Conservation Act 1999 (EPBC Act) Protected Matters Search tool (PMST) was utilised to provide results for matters of National Environmental Significance within the survey area using the survey area as the search criteria with a 3 km buffer (DAWE, 2022).

#### 2.2.3 Threatened Flora and Communities

The Threatened and Priority Flora Database managed by the Department of Biodiversity, Conservation and Attractions (DBCA) was searched for threatened and priority flora within a 20km radial area of the survey area (DBCA, 2022a).

The Threatened and Priority Ecological Communities (TECs and PECs) database was searched to determine the presence of PECs or TECs (DBCA, 2022), with Geographic Information System (GIS) data supplied for assessment, within a 20 km radial area of the survey area.

#### 2.2.4 Environmentally Sensitive Areas (ESAs) and Conservation Reserves

The Department of Water and Environmental Regulation (DWER, 2022) Clearing Permit System Map Viewer was used to determine the location of any ESAs and Conservation Reserves.

#### 2.2.5 Land Systems

As part of the Rangeland resource surveys, the Department of Agriculture mapped the Land Systems of Western Australia (DPIRD, 2017). The purpose of the survey was to provide comprehensive description and mapping of the biophysical resources of the region, together with an evaluation of the condition of the soils and vegetation throughout. The report and the accompanying series of maps at 1:250,000 scale, are primarily intended as a reference for land

managers, land management advisers and land administrators, that is, the people most involved in planning and implementing land management practices. The report and complementary maps also provide researchers and the public with a basic reference on the landscape resources in Western Australia.

## 2.2.6 Vegetation Type, Extent and Status

Vegetation extent and status data was sourced from the Department of Agriculture and Food (DAFWA) report and its associated GIS file (Shepherd *et al*, 2002). This data comprises Beard's Pre-European vegetation groups.

DBCA's Statewide Vegetation Statistics (DBCA, 2019) was also referenced for the current extent of Beard's Vegetation Groups. The purpose of examining this information is to determine if the survey area lies within any vegetation groups defined by Beard that may have been subjected to widescale clearing for European settlement. The national objectives and targets for biodiversity conservation recognise that the retention of 30% or more of the pre-clearing extent of a Beard vegetation association is necessary if Australia's biological diversity is to be protected.

#### 2.2.7 Wetlands

The potential of wetlands within the project area was determined by examining DWER's Clearing Permit System Map Viewer (DWER, 2022).

#### 2.2.8 Dieback

Under normal circumstances Dieback is only considered a potential issue for any project if the project area lies within the Southwest Land Division and the mean annual rainfall of the area is greater than 400 mm. There is no record of *Phytophthora cinnamomi* (Dieback) establishing in natural ecosystems in regions receiving <400mm rainfall per annum (CALM, 2003). However, as indicated within the more recent Dieback guidelines (DBCA, 2020), other species of *Phytophthora* may persist east of the 400mm isohyet in unusually wet conditions. It is therefore recommended to conduct a risk assessment as per these guidelines.

#### 2.3 Site Investigation

A site visit of the Jeffreys Find Gold Project survey area was carried out by Botanist Eren Reid from Native Vegetation Solutions on the 25<sup>th</sup> of August 2022 to examine the flora and vegetation groups contained within the survey area. A total of 4 hours was spent on site traversing the survey area, by Yamaha Viking and on foot.

The survey was conducted in accordance with relevant Environmental Protection Authority's (EPA's) Statements and Technical Guidance (Section 1.1).

The EPA uses the Interim Biogeographic Regionalisation of Australia (IBRA) as the largest unit for Environmental Impact Assessment (EIA) decision making in relation to the conservation of biodiversity. Given the scale and nature of the proposed disturbance as well as the existing disturbance, and that the survey area is located within the Coolgardie (COO) IBRA region, a reconnaissance flora and vegetation survey was deemed appropriate.

#### 2.3.1 Licenses

Field work was conducted under Scientific License FB62000171, held by Mr Eren Reid with expiry 08/10/2022.

#### 2.3.2 Field Methods

Prior to the field work, the aerial photography was examined and representative sample sites for relevés were chosen to provide coverage over all viable vegetation types.

In the field, 20m x 20m relevé sites were established at these sites, taking into account representation of surrounding vegetation and vegetation boundaries. Relevé sites are represented in Appendix 4.

Each relevé site was captured on a TwoNav Aventura GPS at ±4m accuracy, using Universal Transverse Mercator location on GDA94 datum. Digital photographs were taken of each representative vegetation group present in the survey area.

Data collected at each relevé included:

- Photograph of representative vegetation group
- GPS Location
- Species Present
- Population Count/Estimate of Conservation Significant Flora (if present)
- Disturbance Level; and
- Vegetation Condition

Specimens of taxa not recognised by the Botanists were collected and pressed along with specimens of taxa recognised as, or thought to be, conservation-significant species.

The vegetation structure was assessed using the method developed by Muir (1977). Definitions of the vegetation structure are presented in Appendix 3.

The condition of each relevé was assessed using the method developed by Keighery (1994). Definitions of the condition scale are presented in Appendix 3.

Vegetation groups were mapped using the methods listed in section 2.3.4 below.

Opportunistic sampling of plant taxa and vegetation group mapping was also utilised in the survey area between relevé sampling points, via wandering traverses. Smaller singular relevé sites were also utilised as opportunistic sample sites to collect flora specimens and assist in mapping vegetation groups.

All sample sites and GPS tracks are included in Appendix 4.

#### 2.3.3 Post-Field Methods

Unknown specimens collected in the field were identified post field work by Frank Obbens (Bushtech Consultancy) and Eren Reid (NVS) with reference to published keys, WAHERB reference herbarium and information published on Florabase (WAHERB, 2022). Threatened flora range extensions and new locations were submitted to the Western Australian Herbarium (WAHERB) as per the EPA Technical Guidelines (EPA 2016a).

Species information was transferred into Microsoft Excel® worksheets representing presence/absence of species per vegetation group.

#### 2.3.4 Mapping

Vegetation mapping was produced via GPS recorded information in the field, cross-referenced with vegetation descriptions made in the field, overlaid on aerial imagery of the survey area. The GPS utilised (TwoNav Aventura GPS) displayed aerial imagery, hence real-time mapping of vegetation groups was available during field work.

Vegetation Health Condition was assessed in the field with reference to Keighery (1994).

GPS tracks and waypoints recorded during field work are presented in Appendix 4.

#### 2.3.5 IBSA Data Package

The Environmental Protection Authority (EPA), Department of Water and Environmental Regulation (DWER) and Department of Mines, Industry Regulation and Safety (DMIRS) require Index of Biodiversity Surveys for Assessments (IBSA) Data Packages to be submitted to support assessment and compliance under the *Environmental Protection Act 1986*.

An IBSA data package is a single file in .zip format, containing:

- one Metadata and Licensing Statement in .pdf format
- one survey report in .pdf format
- one plain-text survey report in .txt format
- a set of electronic data files, comprising:
  - one survey details spatial dataset in shapefile (.shp, etc.) or MapInfo (.tab, etc.) format
  - one or more survey data spatial datasets, as required, in shapefile (.shp, etc.) or MapInfo (.tab, etc.) format

The IBSA Data package for this survey has been submitted via the DWER IBSA Submission Portal.

#### 2.4 Nomenclature And Taxonomy

Nomenclature follows that used by the WAHERB.

The WAHERB has updated its sequence and arrangement of collections to conform to the systematic sequence of the Angiosperm Phylogeny Group (APGIII), with the result that many Families and Genera have been moved or renamed. This report attempts to follow those changes in relation to species recorded during this survey. Definitions of Threatened Flora are also included in Section 6 below.

## 2.5 Limitations

Table 1 lists potential limitations that may have affected the survey.

Table 1: List of potential survey limitations

Potential Limitations	Constraint (Y/N)	Comment
Competency and experience of the consultants undertaking the survey	N	Experienced and competent personnel conducted the survey. Eren Reid has over 18 years' experience in botanical surveys throughout the Murchison Region and over a variety of environments across Western Australia.
Scope	N	The Scope of work was adequately defined. Vascular flora species were the focus of the survey and were thoroughly sampled.
Proportion of flora identified during survey	Ν	As the survey was planned to target species of conservation significance and flora within a defined survey area, a complete census of the species present was attempted (Approx. 95%). Sufficient identifications were made to allow vegetation descriptions to be made.
Sources of information	N	Threatened and Priority Flora GIS information was available from DBCA.
Proportion of the task achieved	N	All tasks completed.
Timing/Season	N	The reconnaissance flora and vegetation survey was conducted in August 2022. Flowering annual species were present within the survey area, suggesting recent above average rainfall prior to the survey in 2022 was sufficient.
Disturbance in survey area	Ν	Minimal disturbance (mining areas, historical exploration and access tracks) was observed within the survey area, however, did not compromise the results of the survey as these areas were avoided whilst collecting data.
Intensity of survey effort	N	The survey intensity is considered to have been sufficient for a reconnaissance survey according to EPA (2016) guidelines. Areas most likely to contain threatened and priority species were targeted. Vegetation mapping sites were selected to provide adequate coverage of the survey area.
Resources	N	Resources, in terms of time, equipment, support and personnel were adequate to undertake and complete the reconnaissance survey.
Access problems	N	All the areas in need of survey were easily accessible from existing tracks, or by foot.
Availability of contextual information on the region	N	Contextual information regarding vegetation and flora of the Coolgardie bioregion is readily available. Adequate information was able to be accessed from available databases.

#### 3. RESULTS

#### 3.1 Preliminary Desktop Assessment

#### 3.1.1 EPBC Act PMST

Results of the EPBC PMST are included in Appendix 1.

The EPBC PMST indicated no TECs or Commonwealth Reserves within the requested survey area.

#### 3.1.2 Threatened Flora and Communities

The DBCA database searches revealed a potential for one Threatened and nine Priority Flora species to occur within a 20km radius of the survey area (DBCA, 2022a). No known locations of Threatened or Priority Flora occur within the survey area, with the closest Priority Flora located approximately 15.14 km southwest of the survey area.

Results of the threatened flora database search are included in Appendix 2, which includes the likelihood of each species to occur within the survey area.

The PEC/TEC search (DBCA, 2022) revealed that no PECs or TECs fall within the survey area. Two Priority 1 Ecological Communities fall within a 50 km radius of the survey area; Fraser Range Vegetation Complex, approximately 46km southeast of the survey area; and Plant Assemblages of the Southern Hills vegetation complex, approximately 46km southeast of the survey area. There are no TECs within 50 km of the survey area.

#### 3.1.3 Environmentally Sensitive Areas and Conservation Reserves

The survey area does not lie within or contain any Environmentally Sensitive Areas (ESA) or Conservation Reserves (DWER, 2022).

#### 3.1.4 Land Systems

As part of the Rangeland resource surveys, the Department of Agriculture mapped the Land Systems of Western Australia (DPIRD, 2017). The Land Systems occurring within the survey area are listed in Table 2 below and displayed in Appendix 4.

Table 2: Land Systems occurring within the survey area (DPIRD, 2017)

Land System	Description	Extent of Survey Area (ha)	% Of Survey Area (%)
DD14	Flat to undulating land with small valleys occasionally broken by low narrow rocky hills and ridges, or tors and bosses	58.78	22.80
Lakeside System	Sandplains with occasional sand dunes and prominent claypans, supporting mallee eucalypts and spinifex.	199.02	77.20

## 3.1.5 Vegetation Type, Extent and Status

Five vegetation units defined by Beard (1990) were identified as part of the desktop assessment. Vegetation units identify the Pre-European extent of vegetation, as mapped by Beard (1990). The national objectives and targets for biodiversity conservation recognise that the retention of 30% or more of the pre-clearing extent of Beard's vegetation associations is necessary if Australia's biological diversity is to be protected.

Information relating to the known Beard (1990) vegetation units within the survey area has been summarised in Table 3 to Table 8 below. This information has been compiled through both desktop assessments and the site visit.

The extent of all five Beard vegetation units within the survey area are less than 1% of the total area at each scale (Table 3), and each are above the 30% threshold at a State, bioregional and subregional level (

Table 4).

Table 3: Extent of Beard Associations within the survey area

Beard Vegetation Association	Extent within survey area (ha)	% of survey area (%)	By Association WA	By Association WA	By IBRA Region (COO)	By IBRA Sub- region (COO03)	<b>By Shire</b> (Shire of Dundas)
8	127.18	49.33	<1%	<1%	<1%	<1%	<1%
125	0.12	0.05	<1%	<1%	<1%	<1%	<1%
221	25.78	10.00	<1%	<1%	<1%	<1%	<1%
525	87.84	34.07	<1%	<1%	<1%	<1%	<1%
676	16.91	6.56	<1%	<1%	<1%	<1%	<1%

Table 4: Summary of information regarding Pre-European and current vegetation extent of Vegetation Association 8 within the survey area

Factor		Value					
Beard Vegetation Association*	8						
Vegetation Association Description*  Medium woodland; salmon gum & gimlet							
			Scale		<b>b- By Shire</b> (Shire of Dundas)  84,943** 99.99%**		
Pre-European Extent (ha)	By Association (WA)	By Association (WA)	<b>Region</b> (COO)	By IBRA Sub- region (COO03)			
	1,096,450*	694,638**	280,248**	226,086**	84,943**		
% Pre-European Extent Remaining	57.63%*	49.87%**	98.34%**	99.53%**	99.99%**		
Surrounding Land Use***  Mining, Exploration, Pastoral Lease							
Weed prevalence***	Low						

Table 5: Summary of information regarding Pre-European and current vegetation extent of Vegetation Association 125 within the survey area

Factor			Value				
Beard Vegetation Association*	125	25					
Vegetation Association Description*	Bare areas; salt lakes						
			Scale				
Pre-European Extent (ha)	By Association (WA)	By Association (WA)	By IBRA Region (COO)	By IBRA Sub- region (COO03)	of Dundas)		
	3,578,590*	3,485,785**	545,717**	303,090**	195,910**		
% Pre-European Extent Remaining	90.46%*	90.27%**	92.87%**	99.13%**	100.00%**		
Surrounding Land Use***	Mining, Exploration, Pastoral Lease						
Weed prevalence***	Low	LOW					

Table 6: Summary of information regarding Pre-European and current vegetation extent of Vegetation Association 221 within the survey area

<sup>\*</sup> Source: Shepherd *et al.* (2002) Appendix 2
\*\*Source: DBCA, (2019)
\*\*\*Source: Field Assessment

<sup>\*</sup> Source: Shepherd *et al.* (2002) Appendix 2 \*\*Source: DBCA, (2019) \*\*\*Source: Field Assessment

Factor			Value				
Beard Vegetation Association*	221	21					
Vegetation Association Description*	Succulent stepp	succulent steppe; saltbush					
		Scale					
Pre-European Extent (ha)	By Association (WA)	By Association (WA)	Region (COO)	By IBRA Sub- region (COO03)	of Dundas) 8,579**		
	58,600*	63,720**	19,497**	17,695**	8,579**		
% Pre-European Extent Remaining	100.00%*	94.04%**	99.01%**	99.03%**	100.00%**		
Surrounding Land Use***	Mining, Exploration, Pastoral Lease						
Weed prevalence***	Low						

Table 7: Summary of information regarding Pre-European and current vegetation extent of Vegetation Association 525 within the survey area

Factor		Value					
Beard Vegetation Association*	525	525					
Vegetation Association Description*	Mosaic: Medium woodland; salmon gum & gimlet / Medium woodland; merrit & red mallee						
			Scale		of Dundas)		
Pre-European Extent (ha)	By Association (WA)	By Association (WA)	By IBRA Region (COO)	By IBRA Sub- region (COO03)			
	236,629*	236,384**	236,384**	236,384**	161,562**		
% Pre-European Extent Remaining	100.00%*	100.00%**	100.00%**	100.00%**	100.00%**		
Surrounding Land Use***	Mining, Exploration, Pastoral Lease						
Weed prevalence***	Low						

Table 8: Summary of information regarding Pre-European and current vegetation extent of Vegetation Association 676 within the survey area

<sup>\*</sup> Source: Shepherd *et al.* (2002) Appendix 2
\*\*Source: DBCA, (2019)
\*\*\*Source: Field Assessment

<sup>\*</sup> Source: Shepherd *et al.* (2002) Appendix 2 \*\*Source: DBCA, (2019) \*\*\*Source: Field Assessment

Factor			Value				
Beard Vegetation Association*	676	76					
Vegetation Association Description*  Succulent steppe; samphire							
			Scale		b- By Shire (Shire of Dundas)  14,801**  100.00%**		
Pre-European Extent (ha)	By Association (WA)	By Association (WA)	By IBRA Region (COO)	By IBRA Sub- region (COO03)			
	1,907,938*	2,063,413**	117,073**	116,553**	14,801**		
% Pre-European Extent Remaining	99.01%*	95.18%**	99.99%**	99.99%**	100.00%**		
Surrounding Land Use***	Mining, Exploration, Pastoral Lease						
Weed prevalence***	Low						

<sup>\*</sup> Source: Shepherd et al. (2002) Appendix 2

#### 3.1.6 Wetlands

The DWER Clearing Permit System Map Viewer revealed no waterbodies within the survey area However Salt-Lake Lake Cowan is located less than 1 Km to the west of the survey Area. (DWER, 2022).

#### 3.1.7 Dieback

The survey area receives average annual rainfall of approximately 284.9 mm (BOM, 2022). Under normal circumstances Dieback is only considered a potential issue for any project if the project area lies within the Southwest Land Division and the mean annual rainfall of the area is greater than 400 mm. There is no record of *Phytophthora cinnamomi* (Dieback) establishing in natural ecosystems in regions receiving <400mm rainfall per annum (CALM, 2003). However, as indicated within the more recent Dieback guidelines (DBCA, 2020), other species of *Phytophthora* may persist east of the 400mm isohyet in unusually wet conditions. Therefore, if any clearing is to be completed within the survey area, it is recommended to conduct a risk assessment as per these guidelines.

Additionally, if clearing is proposed within the survey area, all measures should be taken to prevent any possible soil contamination (seeds of non-native species *etc.*) which poses a risk in the survey area during seasonally favourable conditions.

<sup>\*\*</sup>Source: DBCA, (2019)

\*\*\*Source: Field Assessment

#### 3.2 Field Assessment

#### 3.2.1 Threatened Flora

No Priority or Threatened Flora were recorded in the survey area.

#### 3.2.2 Vegetation Type, Extent and Status

A total of 23 Families, 52 Genera and 98 Species were recorded within the survey area. Eleven major vegetation groups were recorded in the survey area and range from Degraded to Very Good condition (using the scale of Keighery 1994, see Appendix 3). Existing disturbance within the survey area is comprised of historic exploration and access roads.

No unique or restricted vegetation communities were identified, and all vegetation types/communities are common, widespread and well represented in the Eastern Goldfields subregion.

The summary of vegetation groups contained within the survey area is summarised in Table 9 below. Maps of the survey area can be seen in Appendix 4.

**Table 9: Vegetation Group Summary** 

Vegetation Group	Veg Group Code	Families	Genera	Species	Area (ha)	Percentage of survey area (%)
Eucalyptus salubris and Eucalyptus oleosa over Melaleuca sheathiana and sclerophyll shrubs	А	20	35	57	182.37	70.73
Eucalyptus spreta over <i>Cratystylis</i> conocephala, <i>Atriplex vesicaria</i> and <i>Frankenia interioris</i> shrubland	В	12	18	24	1.30	0.50
Eucalyptus salubris woodland over Cratystylis conocephala and sclerophyll shrubland	С	15	25	39	13.42	5.20
Tecticornia shrubland	D	9	17	21	3.33	1.29
Cratystylis conocephala and mixed sclerophyll shrubland	Е	14	22	28	17.76	6.89
Eucalyptus salubris and Eucalyptus dundasii woodland over Cratystylis conocephala shrubland	F	15	24	36	15.27	5.92
Chenopod shrubland	G	6	12	16	1.92	0.74
Pittosporum angustifolium over sclerophyll and chenopod shrubland on greenstone hill rises and sandy areas	Н	11	17	20	7.55	2.93
Eucalyptus salubris and Eucalyptus dundasii woodland over chenopod shrubland	I	7	11	13	11.02	4.27
Mixed Eucalyptus woodland over sclerophyll shrubland	J	12	16	20	2.91	1.13
Very open chenopod shrubland	K	5	9	16	1.01	0.39
	Total	23*	52*	98*	257.86#	100#

Note: \* Within total survey area (not sum of column)
# Sum of column

The Jeffreys Find Gold Project vegetation groups are described in more detail below.

# 3.2.2.1 Eucalyptus salubris and Eucalyptus oleosa over Melaleuca sheathiana and sclerophyll shrubs (A)

This Woodland (Muir, 1977) consisted of 20 Families, 35 Genera and 57 Species. The vegetation group was approximately 182.37 ha which makes up 70.73% of the survey area.



Figure 4: Vegetation Group A within the survey area

# 3.2.2.2 Eucalyptus spreta over Cratystylis conocephala, Atriplex vesicaria and Frankenia interioris shrubland (B)

This Woodland (Muir, 1977) consisted of 12 Families, 18 Genera and 24 Species. The vegetation group was approximately 1.30 ha which makes up 0.50% of the survey area.



Figure 5: Vegetation Group B within the survey area

# 3.2.2.3 *Eucalyptus salubris* woodland over *Cratystylis conocephala* and sclerophyll shrubland (C)

This Woodland (Muir, 1977) consisted of 15 Families, 25 Genera and 39 Species. The vegetation group was approximately 13.42 ha which makes up 5.20% of the survey area.



Figure 6: Vegetation Group C within the survey area

# 3.2.2.4 Tecticornia shrubland (D)

This Low Heath D (Muir, 1977) consisted of 9 Families, 17 Genera and 21 Species. The vegetation group was approximately 3.33 ha which makes up 1.29% of the survey area.



Figure 7: Vegetation Group D within the survey area

# 3.2.2.5 Cratystylis conocephala and mixed sclerophyll shrubland (E)

This Dwarf Shrub C (Muir, 1977) consisted of 14 Families, 22 Genera and 28 Species. The vegetation group was approximately 17.76 ha which makes up 6.89% of the survey area.



Figure 8: Vegetation Group E within the survey area

# 3.2.2.6 Eucalyptus salubris and Eucalyptus dundasii woodland over Cratystylis conocephala shrubland (F)

This Woodland (Muir, 1977) consisted of 15 Families, 24 Genera and 36 Species. The vegetation group was approximately 15.27 ha which makes up 5.92% of the survey area.



Figure 9: Vegetation Group F within the survey area

# 3.2.2.7 Chenopod shrubland (G)

This Low Heath C (Muir, 1977) consisted of 6 Families, 12 Genera and 16 Species. The vegetation group was approximately 1.92 ha which makes up 0.74% of the survey area.



Figure 10: Vegetation Group G within the survey area

# 3.2.2.8 *Pittosporum angustifolium* over sclerophyll and chenopod shrubland on greenstone hill rises and sandy areas (H)

This Low Scrub B (Muir, 1977) consisted of 11 Families, 17 Genera and 20 Species. The vegetation group was approximately 7.55 ha which makes up 2.93% of the survey area.



Figure 11: Vegetation Group H within the survey area

# 3.2.2.9 *Eucalyptus salubris* and *Eucalyptus dundasii* woodland over chenopod shrubland (I)

This Woodland (Muir, 1977) consisted of 7 Families, 11 Genera and 13 Species. The vegetation group was approximately 11.02 ha which makes up 4.27% of the survey area.



Figure 12: Vegetation Group I within the survey area

# 3.2.2.10 Mixed Eucalyptus woodland over sclerophyll shrubland (J)

This Woodland (Muir, 1977) consisted of 12 Families, 16 Genera and 20 Species. The vegetation group was approximately 2.91 ha which makes up 1.13% of the survey area.



Figure 13: Vegetation Group J within the survey area

# 3.2.2.11 Very open chenopod shrubland (K)

This Open Dwarf Scrub D (Muir, 1977) consisted of 5 Families, 9 Genera and 16 Species. The vegetation group was approximately 1.01 ha which makes up 0.39% of the survey area.



Figure 14: Vegetation Group K within the survey area

# 3.2.2.12 Existing Disturbance

The existing disturbance included areas of historic exploration and small-scale excavation. Existing disturbance was incorporated into the vegetation condition mapped within the survey area.



Figure 15: Existing disturbance within the survey area

#### **3.2.3 Weeds**

Two weed species was recorded within the survey area, *Carrichtera annua* (Ward's Weed) and *Sonchus oleraceus* (Common Sowthistle). Neither species are considered Declared Pests (DPIRD, 2022).

# 3.2.4 Vegetation Condition

Evidence of historic exploration, mining activities and access roads were observed during the field assessment.

Overall, the condition of the vegetation was determined to range from "Degraded" to "Very Good" with most of the area falling into the "Good" or "Very good" Categories. Areas which were affected by historic exploration were deemed in "Good" condition, while areas affected by high occurrence of weeds and lack of understorey were deemed "Degraded". A map of the vegetation condition within the survey is depicted in Appendix 4.

#### 4. DISCUSSION

The field assessment established that the condition of the vegetation in the proposed disturbance area ranged from "Degraded" to "Very Good" with most of the area falling into the "Good" or "Very good" Categories. Areas which were affected by historic exploration were deemed in "Good" condition, while areas of high weed presence and lacking an understorey were deemed "Degraded". No areas of vegetation were assessed to be in "Pristine" condition.

Two weed species was recorded within the survey area, *Carrichtera annua* (Ward's Weed) and *Sonchus oleraceus* (Common Sowthistle). Neither species are considered Declared Pests (DPIRD, 2022).

No Priority or Threatened Flora were recorded in the survey area.

No TECs or PECs were recorded in the survey area.

No unique or restricted vegetation communities were identified, and all vegetation types/communities are common, widespread and well represented in the Eastern Goldfields subregion.

Any proposed disturbance/clearing of vegetation will result in a loss of species. However, given the size of the area and the extent of the Beard (1990) vegetation association elsewhere, the impact on the vegetation and its component flora will not affect the conservation values of either, or create fragmentation or patches of remnant vegetation.

The following recommendations arise from the reconnaissance flora and vegetation survey:

- Weed control measures should be implemented during and following earthworks; and
- Dust control measures should be implemented during earthworks.

#### 5. REFERENCES

Beard, J.S., (1990), Plant Life of Western Australia, Kangaroo Press Pty Ltd, NSW

BOM, (2022), Climate Data Online, Bureau of Meteorology,

http://www.bom.gov.au/climate/averages/

Accessed: 14/09/2022

CALM, (2002), A Biodiversity Audit of Western Australia's 53 Biogeographical Subregions in 2002- Coolgardie (COO3 Eastern Goldfields Subregion), Department of Conservation and Land Management

CALM, (2003), *Phytophthora cinnamomi and Diseases Caused by It, Volume 1-Management Guidelines*, Department of Conservation and Land Management

https://library.dbca.wa.gov.au/FullTextFiles/021873.pdf

Accessed: 21/05/2022

DAWE, (2022), Interim Biogeographic Regionalisation for Australia (IBRA), Department of Agriculture, Water and the Environment, Australian Government

https://www.environment.gov.au/land/nrs/science/ibra

Accessed: 15/09/2022

DAWE (2022a), *Protected Matters Search Tool*, Department of Agriculture, Water and the Environment, Australian Government

http://www.environment.gov.au/epbc/protected-matters-search-tool

Accessed: 16/09/2022

DBCA, (2019), 2018 Statewide Vegetation Statistics incorporating the CAR Reserve Analysis (Full Report)- Current as of March 2019, WA Department of Biodiversity, Conservation and Attractions. Perth

https://catalogue.data.wa.gov.au/dataset/dbca-statewide-vegetation-statistics

Accessed: 17/09/2022

DBCA, (2020), *Phytophthora Dieback Management Manual, October 2020*, Department of Biodiversity, Conservation and Attractions, Perth

https://www.dpaw.wa.gov.au/images/documents/conservation-management/pests-diseases/disease-risk-areas/DBCA%20PDMM%20v1.2%20October%202020.pdf

Accessed: 17/09/2022

DBCA, (2022), TEC/PEC Database Results Ref:32-1022EC, Department of Biodiversity, Conservation and Attractions

DBCA, (2022a), *Threatened Flora Database Results Ref:* 69\_1022FL, Department of Biodiversity, Conservation and Attractions

DPIRD, (2017), NRInfo Digital Mapping, Department of Primary Industries and Regional Development

https://maps.agric.wa.gov.au/nrm-info/

Accessed: 17/09/2022

DPIRD, (2022), *Declared Plants Database*, Department of Primary Industries and Regional Development, Western Australia

https://www.agric.wa.gov.au/pests-weeds-diseases/weeds/declared-plants

Accessed:16/05/2022

DWER, (2022), Clearing Permit System Map Viewer, Department of Water and Environmental Regulation

https://cps.dwer.wa.gov.au/main.html

Accessed: 16/09/2022

EPA, (2016), Environmental Factor Guideline: Flora and Vegetation, Environmental Protection Authority, Western Australia

EPA, (2016a), *Technical Guidance- Flora and Vegetation Surveys for Environmental Impact Assessment*, Environmental Protection Authority, Western Australia

Hussey, B.M.J., (2007), Western Weeds- A Guide to the Weeds of Western Australia, Weeds Society of Western Australia

Keighery, B.J., (1994), Bushland Plant Survey; A guide to plant community survey for the Community, Wildflower Society of Western Australia (Inc.) Nedlands

Lamp, C.A. and Collet, F., (1989), Field Guide to Weeds in Australia, Inkata Press

Muir, B.G., (1977), Biological Survey of the Western Australian Wheatbelt. Pt. 2. Vegetation and habitat of the Bendering Reserve. Records of the Western Australian Museum Supplement 3

Shepherd, D.P., Beeston, G.R. and Hopkins, A.J.M., (2002), *Land-Use and Vegetation in Western Australia- National Land and Water Resources Audit Report*, Technical Report 250, Department of Agriculture Western Australia

WAHERB, (2022), Florabase- the Western Australian Flora, Department of Parks and Wildlife <a href="http://florabase.dpaw.wa.gov.au/">http://florabase.dpaw.wa.gov.au/</a>
Accessed 14/09/2022

#### 6. GLOSSARY

#### **Acronyms:**

**BOM** Bureau of Meteorology, Australian Government

**BSc** Bachelor of Science

CALM Department of Conservation and Land Management (now DBCA)

COO
 COO03
 COO3
 CPS
 Coolgardie Bioregion (IBRA)
 Eastern Goldfields Subregion (IBRA)
 Clearing Permit System (DWER)

DBCA Department of Biodiversity, Conservation and Attractions, Western Australia
DMIRS Department of Mines, Industry Regulation and Safety, Western Australia
DPAW Department of the Environment and Energy, Australian Government
Department of Parks and Wildlife, Western Australia (now DBCA)

**DPIRD** Department of Primary Industries and Regional Development, Western Australia

**DRF** Declared Rare Flora (now classed as Threatened Flora)

**DWER** Department of Water and Environmental Regulation, Western Australia

EPA Environmental Protection Authority, Western Australia
EP Act Environmental Protection Act 1986, Western Australia

EPBC Act Environment Protection and Biodiversity Conservation Act 1999 (Commonwealth Act)

ESA Environmentally Sensitive Area
GIS Geographical Information System
ha Hectare (10,000 square metres)

IBRA Interim Biogeographic Regionalisation for Australia, DOTEE

IUCN International Union for the Conservation of Nature and Natural Resources – commonly known as the

World Conservation Union

km Kilometresm Metres

**NVS** Native Vegetation Solutions

PEC Priority Ecological Community, Western Australia

Ramsar A wetland site designated of international importance under the Ramsar Convention (UNESCO)

**TEC** Threatened Ecological Community

UNESCO United Nations Educational, Scientific and Cultural Organization

WA Western Australia

WAHERB Western Australian Herbarium (DBCA)

#### **Definitions:**

{DBCA (2019) Conservation Codes for Western Australian Flora and Fauna. Department of Biodiversity, Conservation and Attractions, Western Australia, January 2019}: -

#### T Threatened species:

Listed by order of the Minister as Threatened in the category of critically endangered, endangered or vulnerable under section 19(1), or is a rediscovered species to be regarded as threatened species under section 26(2) of the *Biodiversity Conservation Act 2016* (BC Act).

Threatened fauna is that subset of 'Specially Protected Fauna' listed under schedules 1 to 3 of the Wildlife Conservation (Specially Protected Fauna) Notice 2018 for Threatened Fauna.

**Threatened flora** is that subset of 'Rare Flora' listed under schedules 1 to 3 of the *Wildlife Conservation (Rare Flora) Notice 2018* for Threatened Flora.

The assessment of the conservation status of these species is based on their national extent and ranked according to their level of threat using IUCN Red List categories and criteria as detailed below.

#### CR Critically endangered species

Threatened species considered to be "facing an extremely high risk of extinction in the wild in the immediate future, as determined in accordance with criteria set out in the ministerial guidelines".

Listed as critically endangered under section 19(1)(a) of the BC Act in accordance with the criteria set out in section 20 and the ministerial guidelines. Published under schedule 1 of the *Wildlife Conservation (Specially Protected Fauna) Notice 2018* for critically endangered fauna or the *Wildlife Conservation (Rare Flora) Notice 2018* for critically endangered flora.

#### **EN Endangered species**

Threatened species considered to be "facing a very high risk of extinction in the wild in the near future, as determined in accordance with criteria set out in the ministerial guidelines".

Listed as endangered under section 19(1)(b) of the BC Act in accordance with the criteria set out in section 21 and the ministerial guidelines. Published under schedule 2 of the *Wildlife Conservation (Specially Protected Fauna) Notice 2018* for endangered fauna or the *Wildlife Conservation (Rare Flora) Notice 2018* for endangered flora

#### VU Vulnerable species

Threatened species considered to be "facing a high risk of extinction in the wild in the medium-term future, as determined in accordance with criteria set out in the ministerial guidelines".

Listed as vulnerable under section 19(1)(c) of the BC Act in accordance with the criteria set out in section 22 and the ministerial guidelines. Published under schedule 3 of the *Wildlife Conservation (Specially Protected Fauna) Notice 2018* for vulnerable fauna or the *Wildlife Conservation (Rare Flora) Notice 2018* for vulnerable flora.

#### **Extinct species:**

Listed by order of the Minister as extinct under section 23(1) of the BC Act as extinct or extinct in the wild.

#### **EX** Extinct species

Species where "there is no reasonable doubt that the last member of the species has died", and listing is otherwise in accordance with the ministerial guidelines (section 24 of the BC Act).

Published as presumed extinct under schedule 4 of the Wildlife Conservation (Specially Protected Fauna) Notice 2018 for extinct fauna or the Wildlife Conservation (Rare Flora) Notice 2018 for extinct flora.

#### EW Extinct in the wild species

Species that "is known only to survive in cultivation, in captivity or as a naturalised population well outside its past range; and it has not been recorded in its known habitat or expected habitat, at appropriate seasons, anywhere in its past range, despite surveys over a time frame appropriate to its life cycle and form", and listing is otherwise in accordance with the ministerial guidelines (section 25 of the BC Act).

Currently there are no threatened fauna or threatened flora species listed as extinct in the wild. If listing of a species as extinct in the wild occurs, then a schedule will be added to the applicable notice.

#### Specially protected species

Listed by order of the Minister as specially protected under section 13(1) of the BC Act. Meeting one or more of the following categories: species of special conservation interest; migratory species; cetaceans; species subject to international agreement; or species otherwise in need of special protection.

Species that are listed as threatened species (critically endangered, endangered or vulnerable) or extinct species under the BC Act cannot also be listed as Specially Protected species.

#### MI Migratory species

Fauna that periodically or occasionally visit Australia or an external Territory or the exclusive economic zone; or the species is subject of an international agreement that relates to the protection of migratory species and that binds the Commonwealth; and listing is otherwise in accordance with the ministerial guidelines (section 15 of the BC Act).

Includes birds that are subject to an agreement between the government of Australia and the governments of Japan (JAMBA), China (CAMBA) and The Republic of Korea (ROKAMBA), and fauna subject to the *Convention on the Conservation of Migratory Species of Wild Animals* (Bonn Convention), an environmental treaty under the United Nations Environment Program. Migratory species listed under the BC Act are a subset of the migratory animals, that are known to visit Western Australia, protected under the international agreements or treaties, excluding species that are listed as Threatened species.

Published as migratory birds protected under an international agreement under schedule 5 of the Wildlife Conservation (Specially Protected Fauna) Notice 2018.

#### CD Species of special conservation interest (conservation dependent fauna)

Fauna of special conservation need being species dependent on ongoing conservation intervention to prevent it becoming eligible for listing as threatened, and listing is otherwise in accordance with the ministerial guidelines (section 14 of the BC Act).

Published as conservation dependent fauna under schedule 6 of the Wildlife Conservation (Specially Protected Fauna) Notice 2018.

#### OS Other specially protected species

Fauna otherwise in need of special protection to ensure their conservation, and listing is otherwise in accordance with the ministerial guidelines (section 18 of the BC Act).

Published as other specially protected fauna under schedule 7 of the Wildlife Conservation (Specially Protected Fauna) Notice 2018.

#### P Priority Species

Possibly threatened species that do not meet survey criteria, or are otherwise data deficient, are added to the Priority Fauna or Priority Flora Lists under Priorities 1, 2 or 3. These three categories are ranked in order of priority for survey and evaluation of conservation status so that consideration can be given to their declaration as threatened fauna or flora.

Species that are adequately known, are rare but not threatened, or meet criteria for near threatened, or that have been recently removed from the threatened species or other specially protected fauna lists for other than taxonomic reasons, are placed in Priority 4. These species require regular monitoring.

Assessment of Priority codes is based on the Western Australian distribution of the species, unless the distribution in WA is part of a contiguous population extending into adjacent States, as defined by the known spread of locations

#### Priority 1: Poorly-known species

Species that are known from one or a few locations (generally five or less) which are potentially at risk. All occurrences are either: very small; or on lands not managed for conservation, e.g. agricultural or pastoral lands, urban areas, road and rail reserves, gravel reserves and active mineral leases; or otherwise under threat of habitat destruction or degradation. Species may be included if they are comparatively well known from one or more locations but do not meet adequacy of survey requirements and appear to be under immediate threat from known threatening processes. Such species are in urgent need of further survey.

#### Priority 2: Poorly-known species

Species that are known from one or a few locations (generally five or less), some of which are on lands managed primarily for nature conservation, e.g. national parks, conservation parks, nature reserves and other lands with secure tenure being managed for conservation. Species may be included if they are comparatively well known from one or more locations but do not meet adequacy of survey requirements and appear to be under threat from known threatening processes. Such species are in urgent need of further survey.

#### Priority 3: Poorly-known species

Species that are known from several locations, and the species does not appear to be under imminent threat, or from few but widespread locations with either large population size or significant remaining areas of apparently suitable habitat, much of it not under imminent threat. Species may be included if they are comparatively well known from several locations but do not meet adequacy of survey requirements and known threatening processes exist that could affect them. Such species are in need of further survey.

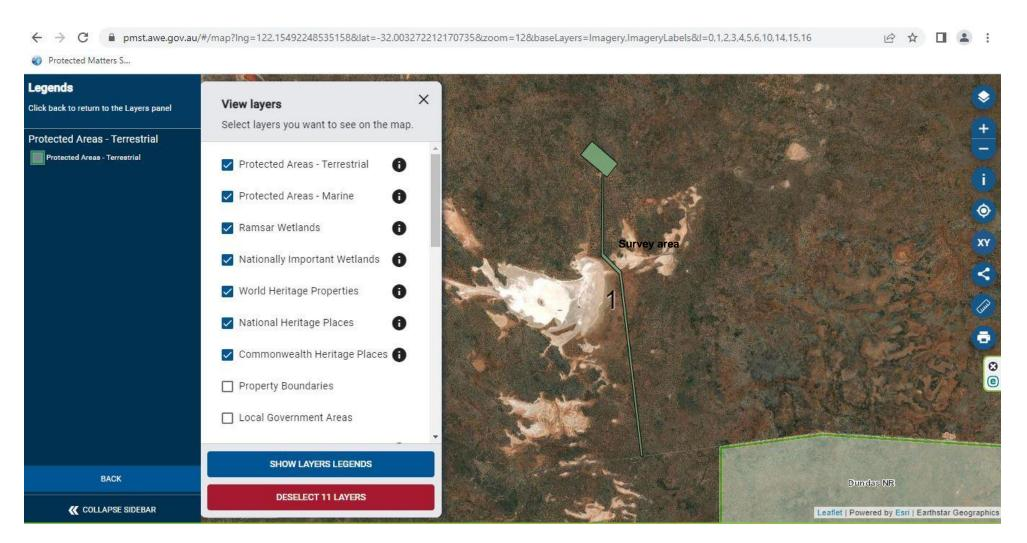
#### Priority 4: Rare, Near Threatened and other species in need of monitoring

- (a) Rare. Species that are considered to have been adequately surveyed, or for which sufficient knowledge is available, and that are considered not currently threatened or in need of special protection but could be if present circumstances change. These species are usually represented on conservation lands.
- (b) Near Threatened. Species that are considered to have been adequately surveyed and that are close to qualifying for vulnerable but are not listed as Conservation Dependent.
- (c) Species that have been removed from the list of threatened species during the past five years for reasons other than taxonomy.

Native Vegetation Solutions Page 34 of 65

## Appendix 1

## **Relevant Government Database Search Results**



The EPBC Protected Matters Search Tool showing no TECs or Commonwealth Reserves within the survey area (DAWE, 2022a)

Native Vegetation Solutions Page 36 of 65



## **EPBC Act Protected Matters Report**

This report provides general guidance on matters of national environmental significance and other matters protected by the EPBC Act in the area you have selected. Please see the caveat for interpretation of information provided here.

Report created: 16-Sep-2022

Summary Details

Matters of NES

Other Matters Protected by the EPBC Act

Extra Information

Caveat

<u>Acknowledgements</u>

#### Summary

#### Matters of National Environment Significance

This part of the report summarises the matters of national environmental significance that may occur in, or may relate to, the area you nominated. Further information is available in the detail part of the report, which can be accessed by scrolling or following the links below. If you are proposing to undertake an activity that may have a significant impact on one or more matters of national environmental significance then you should consider the Administrative Guidelines on Significance.

World Heritage Properties:	None
National Heritage Places:	None
Wetlands of International Importance (Ramsar	None
Great Barrier Reef Marine Park:	None
Commonwealth Marine Area:	None
Listed Threatened Ecological Communities:	None
Listed Threatened Species:	5
Listed Migratory Species:	6

#### Other Matters Protected by the EPBC Act

This part of the report summarises other matters protected under the Act that may relate to the area you nominated. Approval may be required for a proposed activity that significantly affects the environment on Commonwealth land, when the action is outside the Commonwealth land, or the environment anywhere when the action is taken on Commonwealth land. Approval may also be required for the Commonwealth or Commonwealth agencies proposing to take an action that is likely to have a significant impact on the

The EPBC Act protects the environment on Commonwealth land, the environment from the actions taken on Commonwealth land, and the environment from actions taken by Commonwealth agencies. As heritage values of a place are part of the 'environment', these aspects of the EPBC Act protect the Commonwealth Heritage values of a Commonwealth Heritage place. Information on the new heritage laws can be found at <a href="http://www.environment.gov.au/heritage">http://www.environment.gov.au/heritage</a>

A <u>permit</u> may be required for activities in or on a Commonwealth area that may affect a member of a listed threatened species or ecological community, a member of a listed migratory species, whales and other cetaceans, or a member of a listed marine species.

Commonwealth Lands:	None
Commonwealth Heritage Places:	None
Listed Marine Species:	10
Whales and Other Cetaceans:	None
Critical Habitats:	None
Commonwealth Reserves Terrestrial:	None
Australian Marine Parks:	None
Habitat Critical to the Survival of Marine Turtles:	None

#### Extra Information

This part of the report provides information that may also be relevant to the area you have

State and Territory Reserves:	None
Regional Forest Agreements:	None
Nationally Important Wetlands:	None
EPBC Act Referrals:	1
Key Ecological Features (Marine):	None
Biologically Important Areas:	None
Bioregional Assessments:	None
Geological and Bioregional Assessments:	None

## Details

#### Matters of National Environmental Significance

Listed Threatened Species	ted Threatened Species [Resource Information							
Status of Conservation Dependent and E Number is the current name ID.	xtinct are not MNES unde	r the EPBC Act.						
Scientific Name	Threatened Category	Presence Text	Buffer Status					
BIRD								
Calidris ferruginea								
Curlew Sandpiper [856]	Critically Endangered	Species or species habitat may occur within area	In feature area					
Falco hypoleucos								
Grey Falcon [929]	Vulnerable	Species or species habitat likely to occur within area	In feature area					
Leipoa ocellata								
Malleefowl [934]	Vulnerable	Species or species habitat likely to occur within area	In feature area					
Pezoporus occidentalis								
Night Parrot [59350]	Endangered	Species or species habitat may occur within area	In feature area					
MAMMAL								
Dasyurus geoffroii								
Chuditch, Western Quoll [330]	Vulnerable	Species or species habitat may occur within area	In feature area					
Listed Migratory Species		[ Res	source Information					
Scientific Name	Threatened Category	Presence Text	Buffer Status					
Migratory Marine Birds	•							
Apus pacificus								
Fork-tailed Swift [678]		Species or species habitat likely to occur within area	In feature area					
Migratory Terrestrial Species								
Motacilla cinerea								
Grey Wagtail [642]		Species or species habitat may occur within area	In feature area					

Scientific Name	Threatened Category	Presence Text	Buffer Status
Migratory Wetlands Species			
Actitis hypoleucos			
Common Sandpiper [59309]		Species or species habitat may occur within area	In feature area
Calidris acuminata			
Sharp-tailed Sandpiper [874]		Species or species habitat may occur within area	In feature area
Calidris ferruginea			
Curlew Sandpiper [856]	Critically Endangered	Species or species habitat may occur within area	In feature area
Calidris melanotos			
Pectoral Sandpiper [858]		Species or species habitat may occur within area	In feature area

## Other Matters Protected by the EPBC Act

Listed Marine Species		[ Resource Information						
Scientific Name	Threatened Category	Presence Text	Buffer Status					
Bird								
Actitis hypoleucos								
Common Sandpiper [59309]		Species or species habitat may occur within area	In feature area					
Apus pacificus								
Fork-tailed Swift [678]		Species or species habitat likely to occur within area overfly marine area	In feature area					
Bubulcus ibis as Ardea ibis								
Cattle Egret [66521]		Species or species habitat may occur within area overfly marine area	In feature area					
Calidris acuminata								
Sharp-tailed Sandpiper [874]		Species or species habitat may occur within area	In feature area					
Calidris ferruginea								
Curlew Sandpiper [856]	Critically Endangered	Species or species habitat may occur within area overfly marine area	In feature area					

Scientific Name	Threatened Category	Presence Text	Buffer Status
Calidris melanotos Pectoral Sandpiper [858]		Species or species habitat may occur within area overfly marine area	In feature area
Chalcites osculans as Chrysococcyx osc	ulans		
Black-eared Cuckoo [83425]		Species or species habitat likely to occur within area overfly marine area	In feature area
Merops ornatus			
Rainbow Bee-eater [670]		Species or species habitat may occur within area overfly marine area	In feature area
Motacilla cinerea			
Grey Wagtail [642]		Species or species habitat may occur within area overfly marine area	In feature area
Thinornis cucullatus as Thinornis rubrico	llis		
Hooded Plover, Hooded Dotterel [87735]		Species or species habitat may occur within area overfly marine area	In feature area

#### Extra Information

EPBC Act Referrals [Resource Information									
Title of referral	Reference	Referral Outcome	Assessment Status	Buffer Status					
Not controlled action									
Improving rabbit biocontrol: releasing another strain of RHDV, sthrn two thirds of Australia	2015/7522	Not Controlled Action	Completed	In feature area					

#### Caveat

#### 1 PURPOSE

This report is designed to assist in identifying the location of matters of national environmental significance (MNES) and other matters protected by the Environment Protection and Biodiversity Conservation Act 1999 (Cth) (EPBC Act) which may be relevant in determining obligations and requirements under the EPBC Act.

The report contains the mapped locations of:

- · World and National Heritage properties;
- · Wetlands of International and National Importance;
- · Commonwealth and State/Territory reserves;
- · distribution of listed threatened, migratory and marine species;
- · listed threatened ecological communities; and
- · other information that may be useful as an indicator of potential habitat value

#### 2 DISCLAIMER

This report is not intended to be exhaustive and should only be relied upon as a general guide as mapped data is not available for all species or ecological communities listed under the EPBC Act (see below). Persons seeking to use the information contained in this report to inform the referral of a proposed action under the EPBC Act should consider the limitations noted below and whether additional information is required to determine the existence and location of MNES and other protected matters.

Where data are available to inform the mapping of protected species, the presence type (e.g. known, likely or may occur) that can be determined from the data is indicated in general terms. It is the responsibility of any person using or relying on the information in this report to ensure that it is suitable for the circumstances of any proposed use. The Commonwealth cannot accept responsibility for the consequences of any use of the report or any part thereof. To the maximum extent allowed under governing law, the Commonwealth will not be liable for any loss or damage that may be occasioned directly or indirectly through the use of, or reliance

#### 3 DATA SOURCES

#### Threatened ecological communities

For threatened ecological communities where the distribution is well known, maps are generated based on information contained in recovery plans, State vegetation maps and remote sensing imagery and other sources. Where threatened ecological community distributions are less well known, existing vegetation maps and point location data are used to produce indicative distribution maps.

#### Threatened, migratory and marine species

Threatened, migratory and marine species distributions have been discerned through a variety of methods. Where distributions are well known and if time permits, distributions are inferred from either thematic spatial data (i.e. vegetation, soils, geology, elevation, aspect, terrain, etc.) together with point locations and described habitat; or modelled (MAXENT or BIOCLIM habitat modelling) using

Where little information is available for a species or large number of maps are required in a short time-frame, maps are derived either from 0.04 or 0.02 decimal degree cells; by an automated process using polygon capture techniques (static two kilometre grid cells, alpha-hull and convex hull); or captured manually or by using topographic features (national park boundaries, islands, etc.).

In the early stages of the distribution mapping process (1999-early 2000s) distributions were defined by degree blocks, 100K or 250K map sheets to rapidly create distribution maps. More detailed distribution mapping methods are used to update these distributions

#### 4 LIMITATIONS

The following species and ecological communities have not been mapped and do not appear in this report:

- · threatened species listed as extinct or considered vagrants;
- · some recently listed species and ecological communities;
- some listed migratory and listed marine species, which are not listed as threatened species; and
- migratory species that are very widespread, vagrant, or only occur in Australia in small numbers.

The following groups have been mapped, but may not cover the complete distribution of the species:

- · listed migratory and/or listed marine seabirds, which are not listed as threatened, have only been mapped for recorded
- seals which have only been mapped for breeding sites near the Australian continent

The breeding sites may be important for the protection of the Commonwealth Marine environment.

Refer to the metadata for the feature group (using the Resource Information link) for the currency of the information.

#### Acknowledgements

This database has been compiled from a range of data sources. The department acknowledges the following custodians who have contributed valuable data and advice:

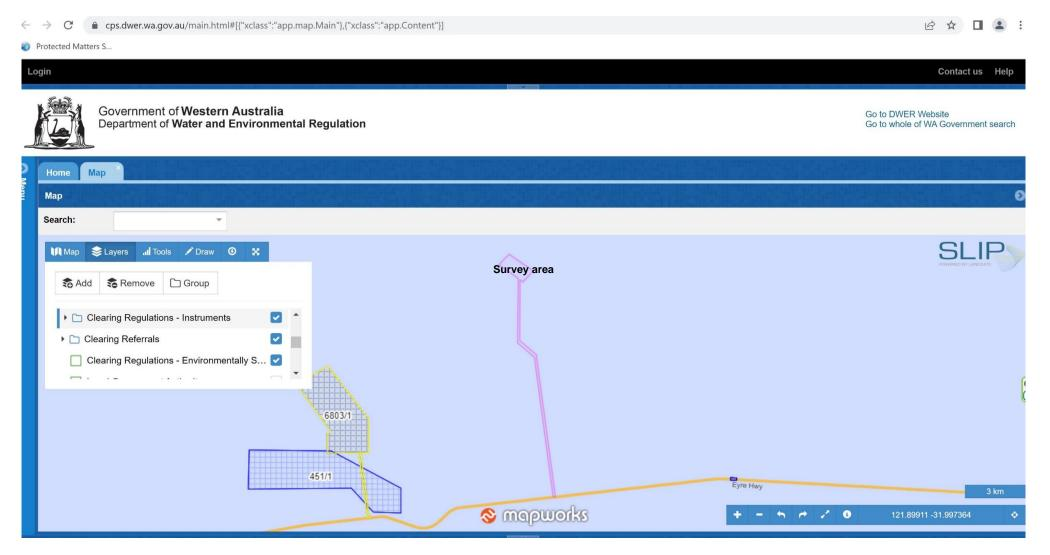
- -Office of Environment and Heritage, New South Wales
- -Department of Environment and Primary Industries, Victoria
- -Department of Primary Industries, Parks, Water and Environment, Tasmania
- -Department of Environment, Water and Natural Resources, South Australia
- -Department of Land and Resource Management, Northern Territory
- -Department of Environmental and Heritage Protection, Queensland
- -Department of Parks and Wildlife, Western Australia
- -Environment and Planning Directorate, ACT
- -Birdlife Australia
- -Australian Bird and Bat Banding Scheme
- -Australian National Wildlife Collection
- -Natural history museums of Australia
- -Museum Victoria
- -Australian Museum
- -South Australian Museum
- -Queensland Museum
- -Online Zoological Collections of Australian Museums
- -Queensland Herbarium
- -National Herbarium of NSW
- -Royal Botanic Gardens and National Herbarium of Victoria
- -Tasmanian Herbarium
- -State Herbarium of South Australia
- -Northern Territory Herbarium
- -Western Australian Herbarium
- -Australian National Herbarium, Canberra
- -University of New England
- -Ocean Biogeographic Information System
- -Australian Government, Department of Defence
- Forestry Corporation, NSW
- -Geoscience Australia
- -CSIRO
- -Australian Tropical Herbarium, Cairns
- -eBird Australia
- -Australian Government Australian Antarctic Data Centre
- -Museum and Art Gallery of the Northern Territory
- -Australian Government National Environmental Science Program
- -Australian Institute of Marine Science
- -Reef Life Survey Australia
- -American Museum of Natural History
- -Queen Victoria Museum and Art Gallery, Inveresk, Tasmania
- -Tasmanian Museum and Art Gallery, Hobart, Tasmania
- -Other groups and individuals

The Department is extremely grateful to the many organisations and individuals who provided expert advice and information on numerous draft distributions.

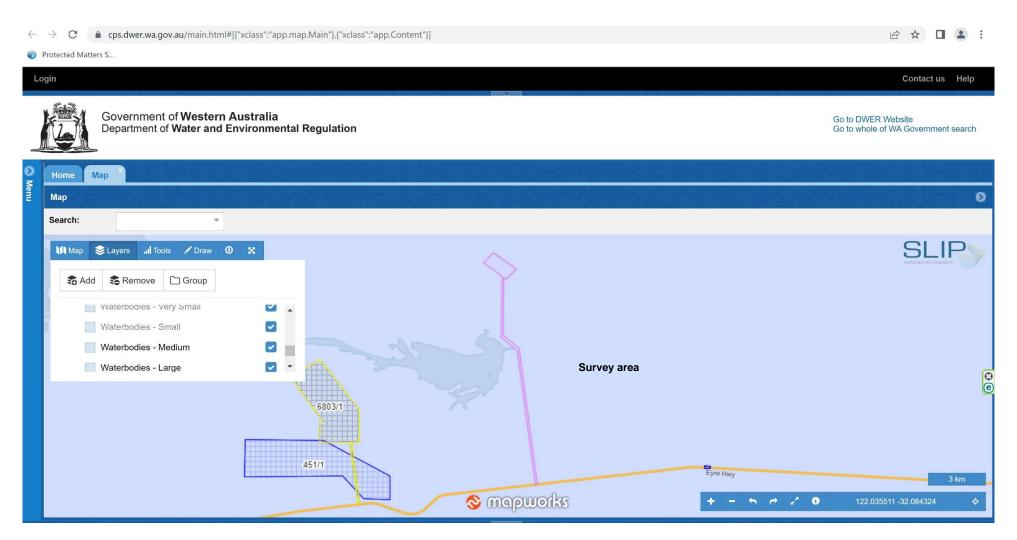
#### Please feel free to provide feedback via the Contact Us page.

#### © Commonwealth of Australia

Department of Agriculture Water and the Environment GPO Box 858 Canberra City ACT 2601 Australia +61 2 6274 1111



DWER's Clearing Permit System Map Viewer showing no ESA's (dark green shaded areas) within the survey area (DWER, 2022)



DWER Clearing Permit System Map Viewer showing no waterbodies within the survey area (DWER, 2022)

Native Vegetation Solutions Page 46 of 65

## Appendix 2

**Threatened Flora Databases Search Results** 

GIS information provided in the Search results (Reference: 69\_1022FL) listed the following species within a 20km radius of the survey area (DBCA, 2022a):

TAXON	CONS_CODE	Comment (Post Field Work)
		Unlikely- Possible suitable
Acacia kerryana	P2	habitat, searched extensively
Eucalyptus platydisca	Т	Unlikely- No suitable habitat
		Unlikely- Possible suitable
Chrysocephalum apiculatum subsp. norsemanense	P3	habitat, searched extensively
Bossiaea aurantiaca	P1	Unlikely- No suitable habitat
Allocasuarina eriochlamys subsp. grossa	Р3	Unlikely- No suitable habitat
Logania nanophylla	P2	Unlikely- No suitable habitat
Micromyrtus papillosa	P1	Unlikely- No suitable habitat
Myriophyllum petraeum	P4	Unlikely- No suitable habitat
Grevillea phillipsiana	P1	Unlikely- No suitable habitat
		Unlikely- Possible suitable
Eucalyptus polita	P3	habitat, searched extensively

# Appendix 3 Vegetation Definitions

## **Vegetation Condition Definitions (Keighery, 1994)**

Pristine (1). Pristine or nearly so, no obvious signs of disturbance.

**Excellent (2).** Vegetation structure intact, disturbance affecting individual species and weeds are non-aggressive species.

Very Good (3). Vegetation structure altered, obvious signs of disturbance.

For example, disturbance to vegetation structure caused by repeating fires, the presence of some more aggressive weeds, dieback, logging and grazing.

Good (4). Vegetation structure significantly altered by very obvious signs of multiple disturbance.

Retains basic vegetation structure or ability to regenerate it.

For example, disturbance to vegetation structure caused by frequent fires, the presence of some very aggressive weeds at high density, partial clearing, dieback and grazing.

Degraded (5). Basic vegetation structure severely impacted by disturbance.

Scope for regeneration but not to a state approaching good condition without intensive management.

For example, disturbance to vegetation structure caused by very frequent fires, the presence of very aggressive weeds, partial clearing, dieback and grazing.

**Completely Degraded (6).** The structure of the vegetation is no longer intact and the area is completely or almost completely without native species.


These areas are often described as 'parkland cleared' with the flora compromising weed or crop species with isolated trees or shrubs.

## **Vegetation Structure Definitions (Muir, 1977)**


			Canopy Cover								
		Dense	Mid-Dense	Sparse	Very Sparse						
		70-100%	30-70%	10-30%	2-10%						
Life Fo	orm/Height Class	d	С	i	r						
T Tre	es>30m	Dense Tall Forest	Tall Forest	Tall Woodland	Open Tall Woodland						
M Tree	es 15-30m	Dense Forest	Forest	Woodland	Open Woodlnd						
LA Tree	es 5-15m	Dense Low Forest A	Low Forest A	Low Woodland A	Open Low Woodland A						
LB Tree	es<5m	Dense Low Forest B	Low Forest B	Low Woodland B	Open Low Woodland B						
KT Ma	allee tree form	Dense Tree Mallee	Tree Mallee	Open Tree Mallee	Very Open Tree Mallee						
KS Ma	allee shrub form	Dense Shrub Mallee	Shrub Mallee	Open Shrub Mallee	Very Open Shrub Mallee						
S Shr	rubs>2m	Dense Thicket	Thicket	Scrub	Open Scrub						
SA Shr	rubs 1.5-2.0m	Dense Heath A	Heath A	Low Scrub A	Open Low Scrub A						
SB Shr	rubs 1.0-1.5m	Dense Heath B	Heath B	Low Scrub B	Open Low Scrub B						
SC Shr	rubs 0.5-1.0m	Dense Low Heath C	Low Heath C	Dwarf Scrub C	Open Dwarf Scrub C						
SD Shr	rubs 0.0-0.5m	Dense Low Heath D	Low Heath D	Dwarf Scrub D	Open Dwarf Scrub D						
P Ma	at plants	Dense Mat Plants	Mat Plants	Open Mat Plants	Very Open Mat Plants						
H Hu	ummock Grass	Dense Hummock Grass	Mid-Dense Hummock Grass	Hummock Grass	Open Hummock Grass						
GT Bu	unch grass >0.5m	Dense Tall Grass	Tall Grass	Open Tall Grass	Very Open Tall Grass						
GL Bu	unch grass <0.5m	Dense Low Grass	Low Grass	Open Low Grass	Very Open Low Grass						
J He	erbaceous spp.	Dense Herbs	Herbs	Open Herbs	Very Open Herbs						
VT See	edges >0.5m	Dense Tall Sedges	Tall Sedges	Open Tall Sedges	Very Open Tall Sedges						
VL Sec	dges <0.5m	Dense Low Sedges	Low Sedges	Open Low Sedges	Very Open Low Sedges						
X Fei	rns	Dense Ferns	Ferns	Open Ferns	Very Open Ferns						
Me	losses, liverwort	Dense Mosses	Mosses	Open Mosses	Very Open Mosses						

## Appendix 4

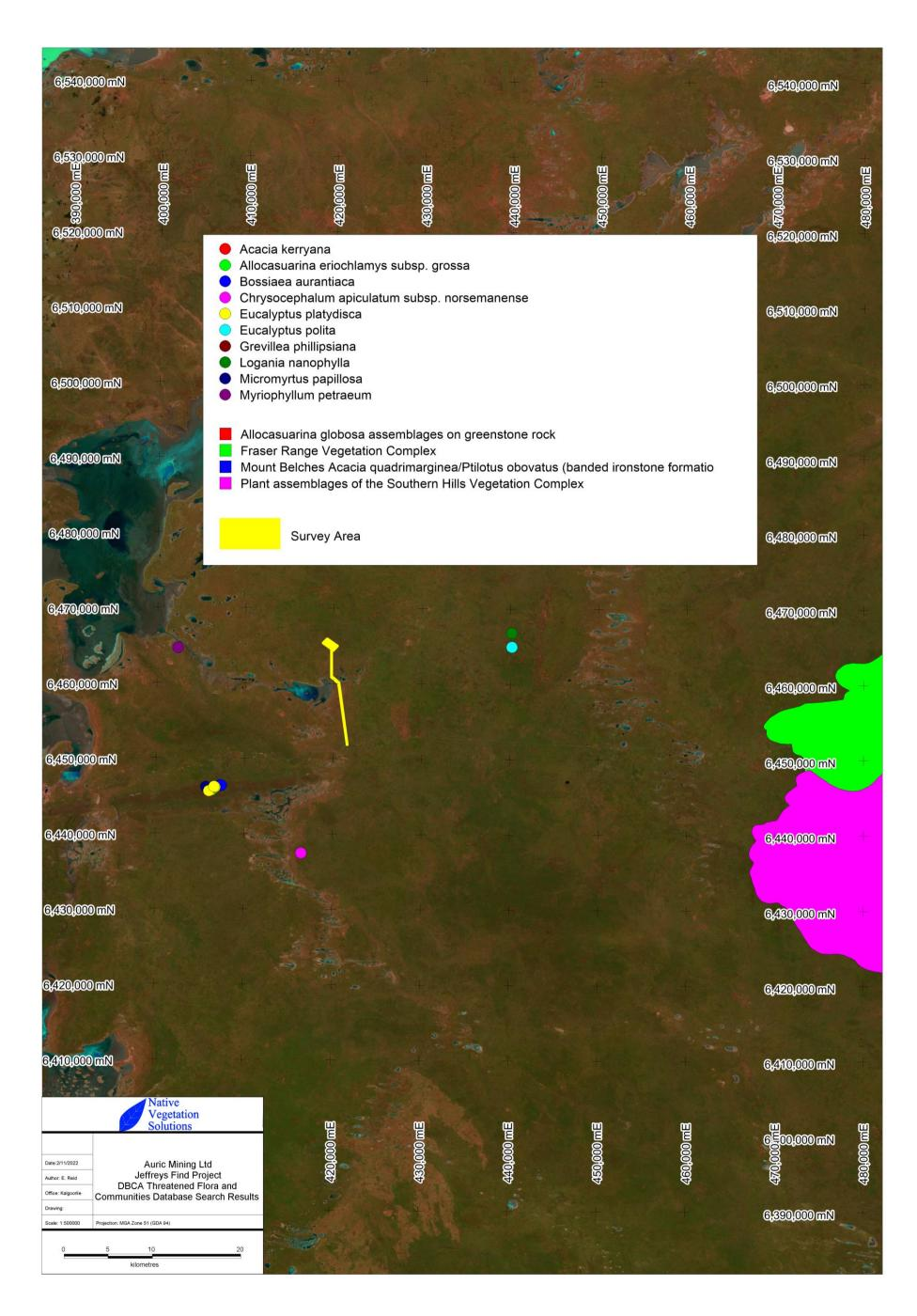
**Vegetation Mapping** 



Map 1: Jeffreys Find Gold Project survey area

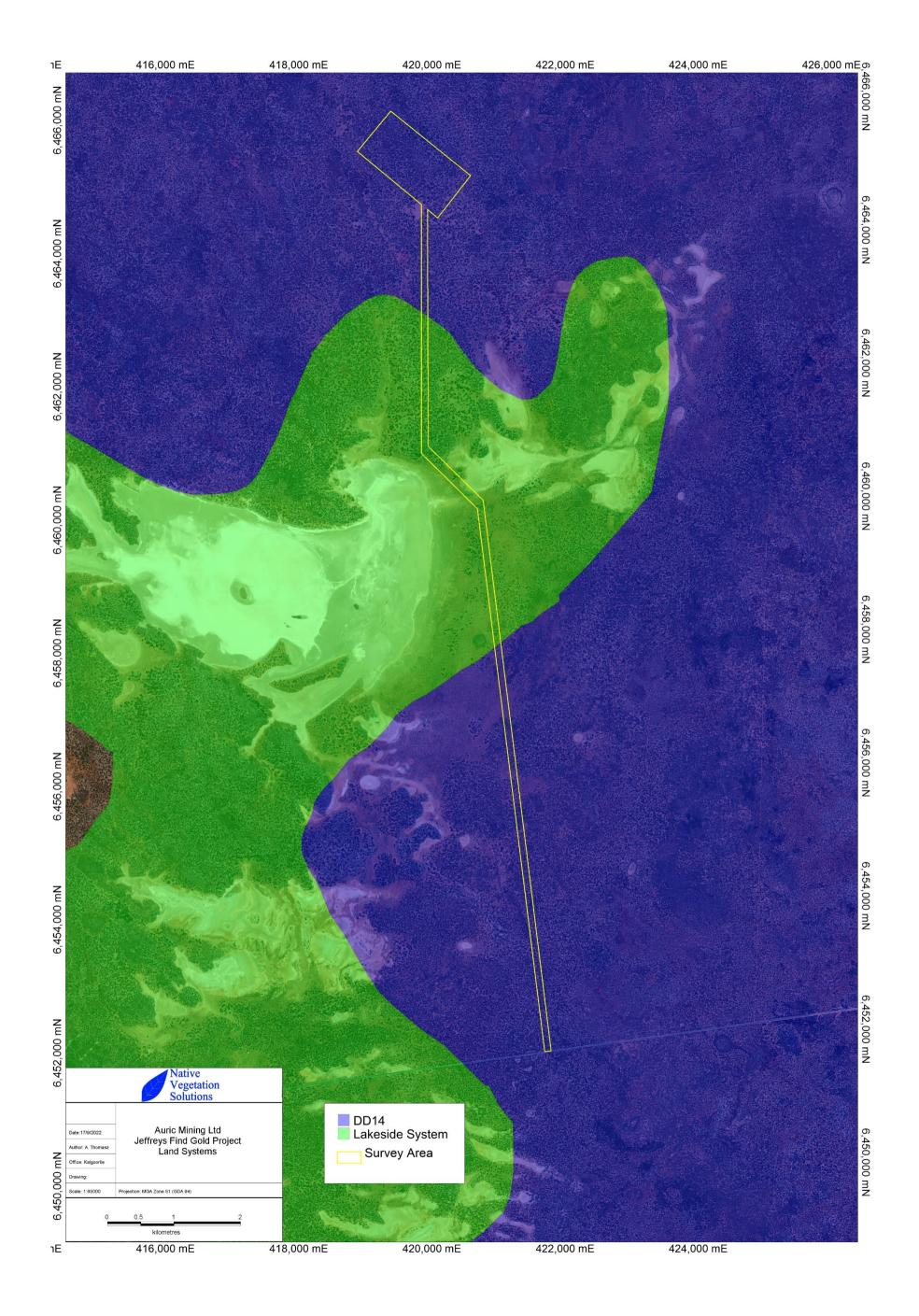


Map 2: NVS GPS Data for the Jeffreys Find Gold Project

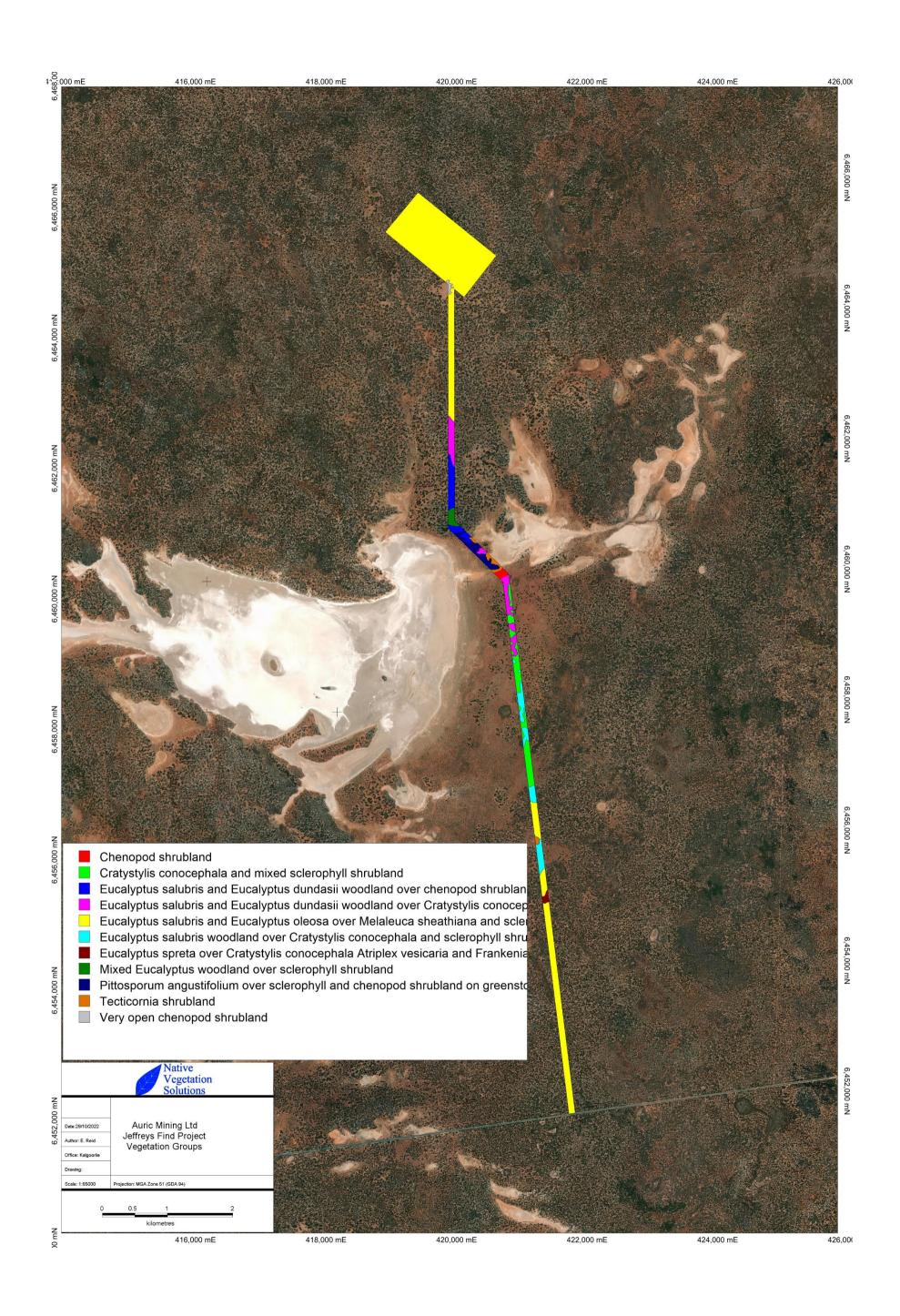


Map 3: DBCA Database search results showing Threatened and Priority flora within 20 km and PEC/PEC within 20 km of Jeffreys Find Gold Project survey area

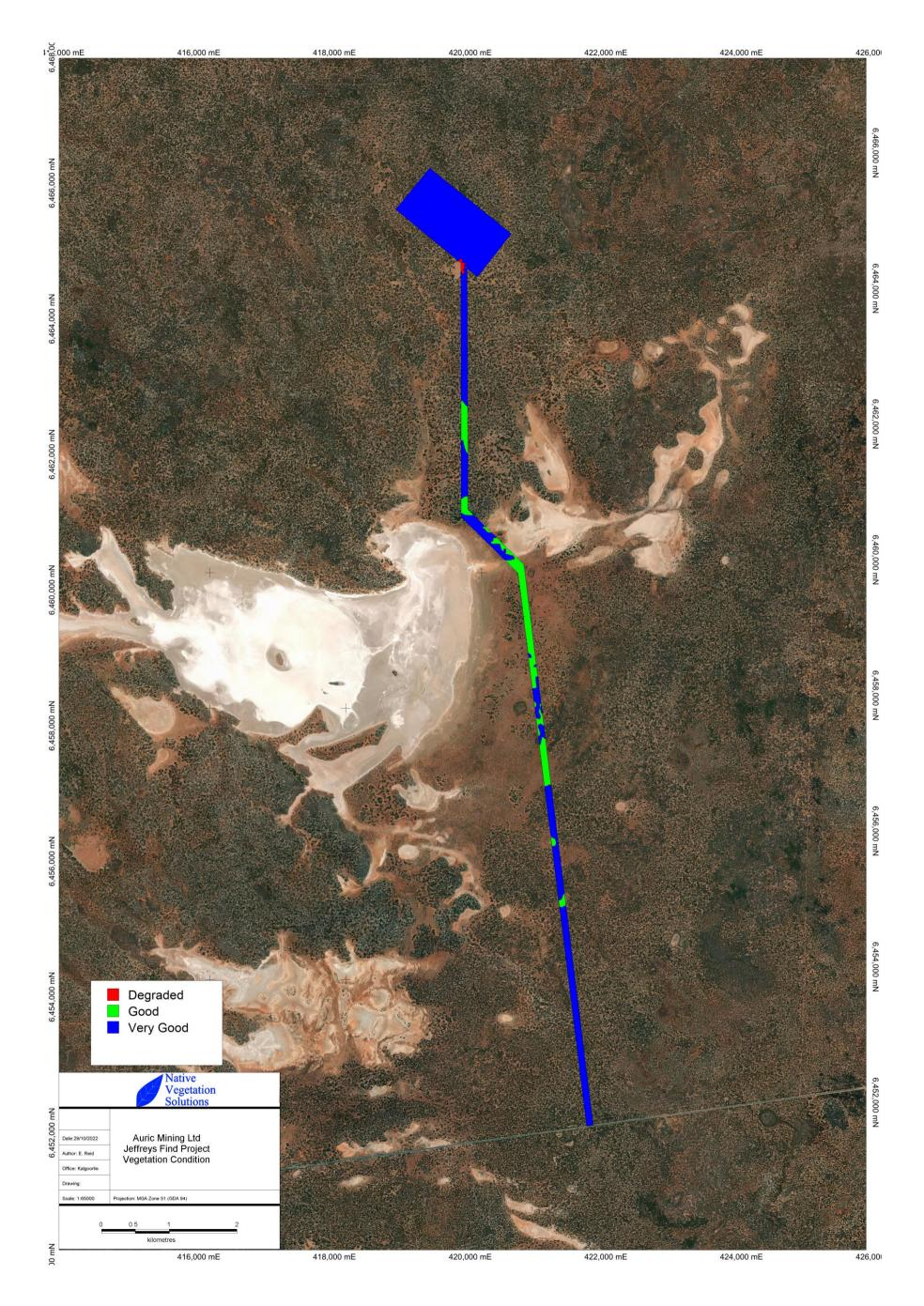
Native Vegetation Solutions
Page 55 of 65



Map 4: Land Systems for the Jeffreys Find Gold Project



Map 5: Vegetation Groups for Jeffreys Find Gold Project survey area



Map 6: Vegetation Condition for the Jeffreys Find Gold Project survey area

Appendix 5

**Species List** 

Species List per Vegetation Group

Family	Genus	on Group Species	Α	В	С	D	E	F	G	Н	ı	J	К
Aizoaceae	Carpobrotus	Carpobrotus modestus					*						
Aizoaceae	Disphyma	Disphyma crassifolium							*				-
Aizoaceae	Gunniopsis	Gunniopsis quadrifida	1			*							
Aizoaceae	Sarcozona	Sarcozona praecox	-	*		*							-
Amaranthaceae	Ptilotus	Ptilotus obovatus	*							*			-
			*										
Amaranthaceae	Ptilotus	Ptilotus eremita	*		*		*	*					
Apocynaceae	Alyxia	Alyxia buxifolia			*		*	*					
Asparagaceae	Thysanotus	Thysanotus manglesianus	*										
Asteraceae	Asteraceae	Actinobole uliginosum	*										
Asteraceae	Asteridea	Asteridea athrixioides	*		*			*					
Asteraceae	Brachyscome	Brachyscome ciliaris	*	*		*			*				*
Asteraceae	Calotis	Calotis hispidula	*										
Asteraceae	Cratystylis	Cratystylis conocephala	*	*	*		*	*				*	*
Asteraceae	Cratystylis	Cratystylis subspinescens							*	*			
Asteraceae	Hyalochlamys	Hyalochlamys globifera	1			*							
Asteraceae	Olearia	Olearia exiquifolia	*		*			*					
Asteraceae	Olearia	Olearia muelleri	*	*	*			*			*	*	
			*		*			*					-
Asteraceae	Olearia	Olearia pimeleoides	+ -		-		*						
Asteraceae	Olearia	Olearia magnifolia	<b>-</b>	<u> </u>	<b>.</b>		*						
Asteraceae	Podolepis	Podolepis aristata subsp. affinis	*	<u> </u>	*			*		ļ			<u> </u>
Asteraceae	Rhodanthe	Rhodanthe floribunda		<u> </u>	ļ		*			ļ			
Asteraceae	Senecio	Senecio pinnatifolius			<u> </u>	*			*	*	*		
Asteraceae	Sonchus	Sonchus oleraceus*				*				*			
Brassicaceae	Carrichtera	Carrichtera annua*											*
Chenopodiaceae	Atriplex	Atriplex holocarpa							*				
Chenopodiaceae	Atriplex	Atriplex nummularia subsp. spathulata		*								*	
Chenopodiaceae	Atriplex	Atriplex stipitata	*	*	*	*		*		*	*		*
Chenopodiaceae	Atriplex	Atriplex vesicaria	*	*	*	*	*	*	*	*	*		*
•		,	-						*				-
Chenopodiaceae	Enchylaena	Enchylaena tomentosa var. tomentosa	-										*
Chenopodiaceae	Eriochiton	Eriochiton sclerolaenoides	-										_
Chenopodiaceae	Maireana	Maireana amoena				*							
Chenopodiaceae	Maireana	Maireana carnosa			*	*	*	*	*				*
Chenopodiaceae	Maireana	Maireana georgei	*	*									
Chenopodiaceae	Maireana	Maireana glomerifolia								*			
Chenopodiaceae	Maireana	Maireana pentatropis	*		*			*		*			
Chenopodiaceae	Maireana	Maireana pyramidata							*				
Chenopodiaceae	Maireana	Maireana tomentosa	*		*			*					*
Chenopodiaceae	Maireana	Maireana trichoptera	*	*			*		*				*
Chenopodiaceae	Rhagodia	Rhagodia drummondii	*	*	*		*	*	*		*		
Chenopodiaceae	Rhagodia	Rhagodia eremaea	-			*							
•			*										-
Chenopodiaceae	Rhagodia	Rhagodia spinescens	-										_
Chenopodiaceae	Sclerolaena	Sclerolaena densiflora	<b>.</b>										*
Chenopodiaceae	Sclerolaena	Sclerolaena diacantha	*	*	*		*	*					*
Chenopodiaceae	Sclerolaena	Sclerolaena eriacantha											*
Chenopodiaceae	Sclerolaena	Sclerolaena eurotioides				*			*				*
Chenopodiaceae	Tecticornia	Tecticornia disarticulata					*			*	*		
Chenopodiaceae	Tecticornia	Tecticornia indica subsp. bidens	$\perp$	$L^{}$	$L^{}$	*							
Chenopodiaceae	Tecticornia	Tecticornia pergranulata				*							
Fabaceae	Acacia	Acacia donaldsonii			*		*						
Fabaceae	Acacia	Acacia erinacea										*	
Fabaceae	Acacia	Acacia hemiteles	*	t	*			*				*	<u> </u>
Fabaceae	Acacia	Acacia kalgoorliensis	+	1		*	*			<b> </b>			<del>                                     </del>
Fabaceae	Acacia	Acacia nyssophylla	*	<del>                                     </del>	*	<b>-</b>	*	*	<b>-</b>	<del>                                     </del>	<b>-</b>	<b>-</b>	<del>                                     </del>
			+-	*	<del>                                     </del>	<b> </b>	-	-	-	<del>                                     </del>	-	<b> </b>	-
Fabaceae	Daviesia	Daviesia aphylla	*	-	*	<b> </b>		*		<b> </b>			<del>                                     </del>
Fabaceae	Senna	Senna artemisioides subsp. ×artemisioides		ļ	*	ļ							-
Fabaceae	Senna	Senna artemisioides subsp. filifolia	*	<u> </u>	*		*	*		*		*	<u> </u>
Frankeniaceae	Frankenia	Frankenia interioris	*	*	ļ		*		*	ļ			
Frankeniaceae	Frankenia	Frankenia pauciflora	*	*									
Frankeniaceae	Frankenia	Frankenia setosa				*							
Geraniaceae	Erodium	Erodium cygnorum	*		*	*		*					
Goodeniaceae	Goodenia	Goodenia havilandii				*							
Goodeniaceae	Goodenia	Goodenia pinnatifida		1		*							
Goodeniaceae	Scaevola	Scaevola spinescens	*	*	*		*	*		*		*	
	Dianella	Dianella revoluta var. divaricata	*	<del>                                     </del>	*	l -		*				l -	
Hemerocallidaceae			*	<del>                                     </del>	*	<u> </u>		*	-	<del>                                     </del>	-	*	
Lamiaceae	Westringia	Westringia rigida		ļ	*	-4-		*		ļ		Ť	-
Montiaceae	Calandrinia	Calandrinia baccata	*	<u> </u>	<u> </u>	*				<u> </u>			
Myrtaceae	Eucalyptus	Eucalyptus dundasii		<u> </u>	<u> </u>			*			*	*	
Myrtaceae	Eucalyptus	Eucalyptus lesouefii	*			l	Ì	Ì	Ì	1	Ì	*	İ

Family	Genus	Species	Α	В	С	D	E	F	G	Н	- 1	J	K
Myrtaceae	Eucalyptus	Eucalyptus oleosa subsp. oleosa	*		*								
Myrtaceae	Eucalyptus	Eucalyptus salubris	*		*		*	*			*	*	
Myrtaceae	Eucalyptus	Eucalyptus spreta	*	*									
Myrtaceae	Eucalyptus	Eucalyptus transcontinentalis	*		*								
Myrtaceae	Melaleuca	Melaleuca pauperiflora										*	
Myrtaceae	Melaleuca	Melaleuca sheathiana	*										
Pittosporaceae	Pittosporum	Pittosporum angustifolium					*			*	*		
Poaceae	Aristida	Aristida contorta								*			
Poaceae	Austrostipa	Austrostipa elegantissima	*	*	*		*	*	*	*		*	*
Poaceae	Austrostipa	Austrostipa nitida	*		*		*	*				*	*
Poaceae	Monachather	Monachather paradoxus	*		*			*					
Santalaceae	Exocarpos	Exocarpos aphyllus	*	*	*		*	*		*		*	
Santalaceae	Santalum	Santalum acuminatum	*		*			*				*	
Sapindaceae	Alectryon	Alectryon oleifolius			*								
Sapindaceae	Dodonaea	Dodonaea microzyga var. acrolobata								*			
Sapindaceae	Dodonaea	Dodonaea stenozyga										*	
Sapindaceae	Dodonaea	Dodonaea viscosa subsp. angustissima	*	*	*		*	*		*	*		*
Scrophulariaceae	Eremophila	Eremophila caperata	*	*	*	*	*	*					
Scrophulariaceae	Eremophila	Eremophila decipiens subsp. decipiens	*	*	*		*	*	*	*		*	
Scrophulariaceae	Eremophila	Eremophila ionantha	*		*			*					
Scrophulariaceae	Eremophila	Eremophila parvifolia subsp. auricampa	*	*									
Scrophulariaceae	Eremophila	Eremophila scoparia	*		*		*	*	*		*		
Solanaceae	Duboisia	Duboisia hopwoodii	*	*	*		*	*		*	*	*	
Solanaceae	Lycium	Lycium australe	*	*			*			*			
Solanaceae	Solanum	Solanum nummularium	*								*		
Thymelaeaceae	Pimelea	Pimelea microcephala subsp. microcephala	*										
Zygophyllaceae	Roepera	Roepera aurantiaca	*		*			*				*	
Zygophyllaceae	Roepera	Roepera eremaea	*										