


## **Appendix R - Ecological Searches**





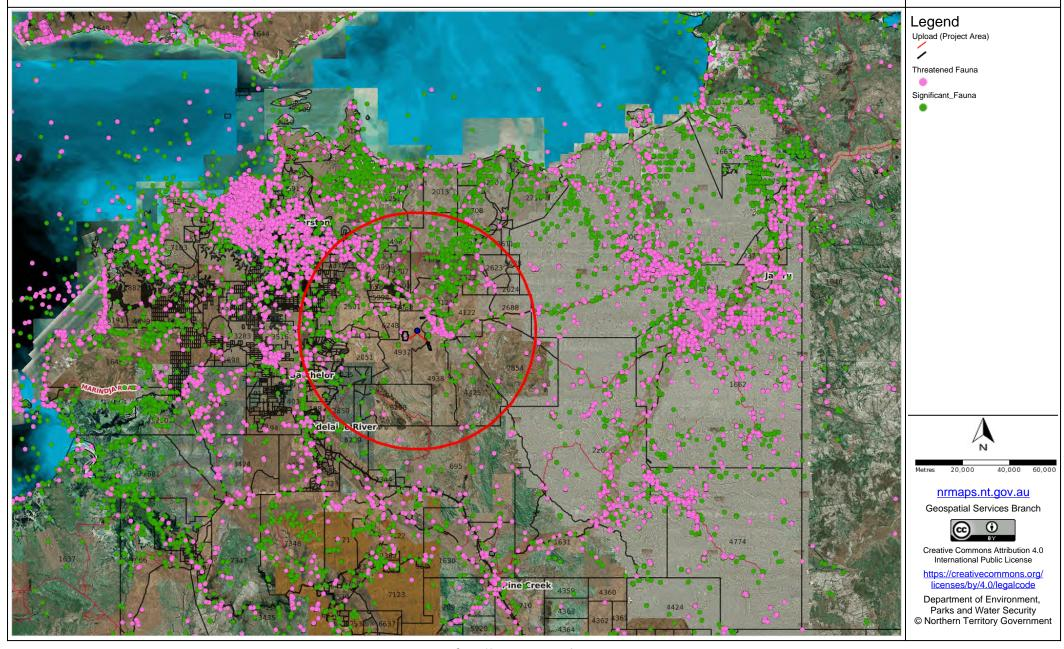
# **Appendix R-1 - NR Maps Search**



#### NORTHERN TERRITORY GOVERNMENT

#### NR MAPS

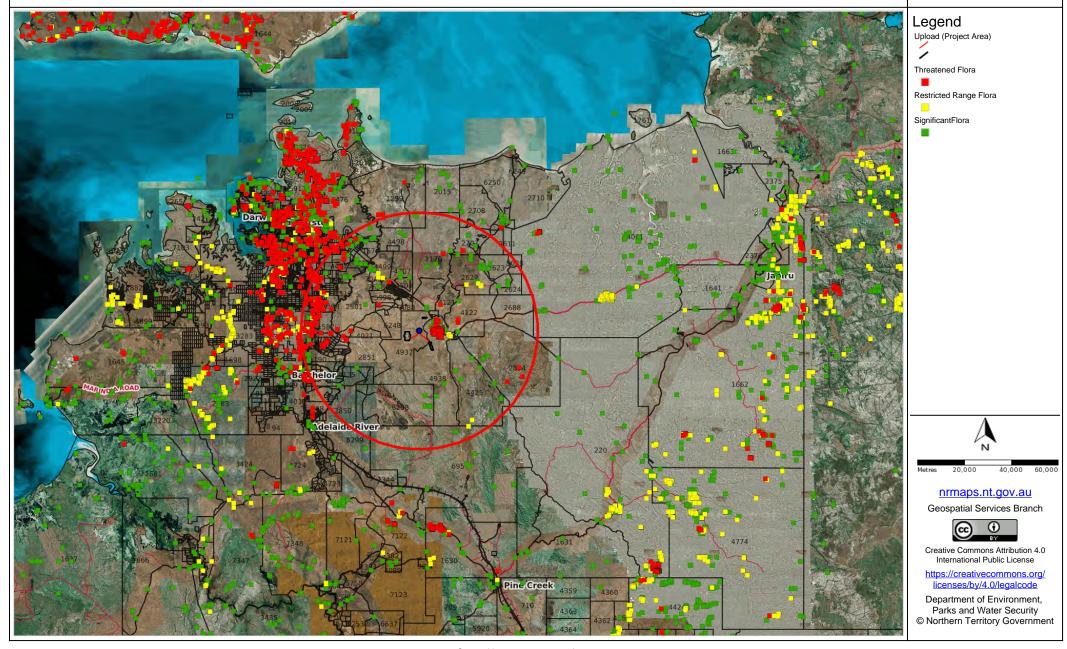
#### Threatened and Significant Fauna





#### NR MAPS

#### Threatened, Restricted Range and Significant Flora



NR MAPS Listed Fauna Threatened Species Recorded in 50 km Project Area Buffer						
Taxon ID	Scientific Name	Common Name	TWPC Act	EPBC Act		
10538	Trichosurus vulpecula arnhemensis	Common Brushtail Possum (north-western)	NT	VU		
6451	Pristis pristis	Largetooth Sawfish	VU	VU (Migratory)		
10001	Acanthophis hawkei	Plains Death Adder	VU	VU		
10486	Erythrura gouldiae	Gouldian Finch	VU	EN		
10503	Dasyurus hallucatus	Northern Quoll	CR	EN		
9695	Uperoleia daviesae	Howard Springs Toadlet	VU	Not Listed		
9963	Varanus panoptes	Yellow-spotted Monitor	VU	Not Listed		
53124	Mesembriomys gouldii gouldii	Black-footed Tree-rat (Kimberley and mainland Northern Territory)	VU	EN		
5691	Glyphis glyphis	Speartooth Shark	VU	CR		
9769	Lucasium occultum	Yellow-snouted Ground Gecko	VU	EN		
10508	Antechinus bellus	Fawn Antechinus	EN	VU		
158768	Geophaps smithii smithii	Partridge Pigeon (eastern)	VU	VU		
10241	Calidris tenuirostris	Great Knot	VU	CR (Migratory)		
9961	Varanus mertensi	Mertens' Water Monitor	VU	Not Listed		
10221	Rostratula australis	Australian Painted-snipe	VU	EN		
9962	Varanus mitchelli	Mitchell's Water Monitor	VU	Not Listed		
10211	Charadrius leschenaultii	Greater Sand Plover	VU	VU (Migratory)		
10558	Macroderma gigas	Ghost Bat	NT	VU		
10242	Calidris canutus	Red Knot	VU	EN (Migratory)		
10229	Numenius madagascariensis	Far Eastern Curlew	VU	CR (Migratory)		
10381	Epthianura crocea tunneyi	Yellow Chat (Alligator Rivers)	EN	EN		
10620	Rattus tunneyi	Pale Field-rat	VU	Not Listed		
5690	Glyphis garricki	Northern River Shark	EN	EN		
10591	Conilurus penicillatus	Brush-tailed Rabbit-rat	EN	VU		
10250	Calidris ferruginea	Curlew Sandpiper	VU	CR (Migratory)		
10210	Charadrius mongolus	Lesser Sand Plover	VU	EN (Migratory)		
10173	Erythrotriorchis radiatus	Red Goshawk	VU	VU		
10316	Tyto novaehollandiae kimberli	Masked Owl (northern mainland)	VU	VU		
10338	Amytornis woodwardi	White-throated Grasswren	VU	VU		
10226	Limosa lapponica	Bar-tailed Godwit	VU	Not listed - (Migratory)		
10510	Phascogale pirata	Northern Brush-tailed Phascogale	EN	VU		

NR MAPS Listed Threatened Flora Species Recorded in 50 km Project Area Buffer					
Taxon ID	Scientific Name	Common Name	TPWC Act	EPBC Act	
105583	Cycas armstrongii		VU		
2031132	Helicteres macrothrix	Helicteres	EN	EN	
4625648	Typhonium praetermissum	Typhonium	VU		
1752777	Ptychosperma macarthurii	Ptychosperma, Macarthurs Palm	EN		
4648240	Typhonium taylorii	Typhonium	EN	EN	
5301185	Cleome insolata		VU		
2017963	Utricularia dunstaniae	Utricularia, Bladderwort	VU		
1769827	Schoutenia ovata	Schoutenia	VU		
1600856	Monochoria hastata	Monochoria	VU		
1658979	Luisia corrugata	Luisia	VU		
1896721	Goodenia quadrifida	Goodenia	DD	VU	
1979263	Habenaria rumphii	Habenaria	EN		



# **Appendix R-2 - EPBC Search**




Critically Endangered Species or species habitat may occur within area   Greater Sand Plover, Large Sand Plover (Charadrius Vulnerable Species or species habitat known to occur within area   Greater Sand Plover, Large Sand Plover (Charadrius Vulnerable Species or species habitat known to occur within area   Greater Sand Plover, Large Sand Plover (Charadrius Vulnerable Species or species habitat known to occur within area   Greater Sand Rover, Large Sand Plover (Charadrius Vulnerable Species or species habitat known to occur within area   Vulnerable Species or species habitat known to occur within area   Vulnerable Species or species habitat known to occur within area   Vulnerable Species or species habitat known to occur within area   Vulnerable Species or species habitat known to occur within area   Vulnerable Species or species habitat known to occur within area   Vulnerable Species or species habitat known to occur within area   Vulnerable Species or species habitat known to occur within area   Vulnerable Species or species habitat known to occur within area   Vulnerable Species or species habitat known to occur within area   Vulnerable Species or species habitat known to occur within area   Vulnerable Species or species habitat known to occur within area   Vulnerable Species or species habitat known to occur within area   Vulnerable Species or species habitat known to occur within area   Vulnerable Species or species habitat known to occur within area   Vulnerable Species or species habitat known to occur within area   Vulnerable Species or species habitat known to occur within area   Vulnerable Species or species habitat known to occur within area   Vulnerable Species or species habitat known to occur within area   Vulnerable Species or species habitat known to occur within area   Vulnerable Species or species habitat known to occur within area   Vulnerable Species or species habitat known to occur within area   Vulnerable Species or species habitat known to occur within area   Vulnerable Species or specie		EPBC Act Protected Matters Search Tool Results			PMST Search Year	
Critically   Curlew Sand Plover, Large Sand Plover (Charadrius   Critically   Endangered   Species or species habitat may occur within area   <	<b>.</b>	Species	Status	Type of Presence	2017 - 20 km	2021 - 25 km
Grater Sand Pover, Large Sand Plover (Charadrius   Species or species habitat known to occur within area   V   Vulnerable   Species or species habitat known to occur within area   V   Vulnerable   Species or species habitat likely to occur within area   V   Vulnerable   Species or species habitat likely to occur within area   V   Vulnerable   Species or species habitat likely to occur within area   V   Vulnerable   Species or species habitat likely to occur within area   V   Vulnerable   Species or species habitat likely to occur within area   V   Vulnerable   Species or species habitat known to occur within area   V   Vulnerable   Species or species habitat known to occur within area   V   Vulnerable   Species or species habitat known to occur within area   V   Vulnerable   Species or species habitat known to occur within area   V   Vulnerable   Species or species habitat known to occur within area   V   Vulnerable   Species or species habitat known to occur within area   V   Vulnerable   Species or species habitat known to occur within area   V   Vulnerable   Species or species habitat known to occur within area   V   Vulnerable   Species or species habitat known to occur within area   V   Vulnerable   Species or species habitat known to occur within area   V   Vulnerable   Species or species habitat known to occur within area   V   Vulnerable   Species or species habitat known to occur within area   V   Vulnerable   Species or species habitat known to occur within area   V   Vulnerable   Species or species habitat known to occur within area   V   Vulnerable   Species or species habitat known to occur within area   V   Vulnerable   Species or species habitat known to occur within area   V   Vulnerable   Species or species habitat known to occur within area   V   Vulnerable   Species or species habitat known to occur within area   V   Vulnerable   Species or species habitat known to occur within area   V   Vulnerable   Species or species habitat known to occur within area   V   Vulnerable   Species or specie	NO.	Birds	•			
	1	Curlew Sandpiper (Calidris ferruginea )	1	Species or species habitat may occur within area	<b>✓</b>	✓
Endangered   Species or species habitat known to occur within area   V   V	2	I	Vulnerable	Species or species habitat known to occur within area		✓
Souldian Finch (Erythrura gouldiae)   Endangered   Species or species habitat known to occur within area   V   V	3		Endangered	Species or species habitat likely to occur within area	✓	✓
Separation (Falcon (Palcon (	4	Red Goshawk ( <i>Erythrotriorchis radiatus</i> )	Vulnerable	Species or species habitat known to occur within area	<b>✓</b>	✓
Crested Shrike-tit (northern), Northern Shrike-tit (Folcunculus frontatus whitei)  Vulnerable  Species or species habitat likely to occur within area  A partridge Pigeon (Geophaps smithi smithii)  Vulnerable  Species or species habitat known to occur within area  A partridge Pigeon (Geophaps smithi smithii)  Vulnerable  Species or species habitat known to occur within area  A partridge Pigeon (Geophaps smithi smithii)  Vulnerable  Species or species habitat known to occur within area  A partridge Pigeon (Geophaps smithi smithii)  Vulnerable  Species or species habitat may occur within area  A partridge Pigeon (Geophaps smithi smithii)  Vulnerable  Species or species habitat may occur within area  A partridge Pigeon (Geophaps smithii smithii)  Vulnerable  Species or species habitat may occur within area  A partridge Pigeon (Geophaps smithii smithii)  Vulnerable  Species or species habitat may occur within area  A partridge Pigeon (Geophaps smithii smithii)  Vulnerable  Species or species habitat may occur within area  A partridge Pigeon (Geophaps smithii smithii)  Vulnerable  Species or species habitat likely to occur within area  A partridge Pigeon (Geophaps smithii smithii)  Vulnerable  Species or species habitat likely to occur within area  A partridge Pigeon (Geophaps smithii smithii)  Vulnerable  Species or species habitat known to occur within area  A partridge Pigeon (Geophaps smithii smithii)  Vulnerable  Species or species habitat known to occur within area  A partridge Pigeon (Geophaps smithii smithii)  Vulnerable  Species or species habitat known to occur within area  A partridge Pigeon (Geophaps smithii smithii)  Vulnerable  Species or species habitat likely to occur within area  A partridge Pigeon (Geophaps smithii smithii)  Vulnerable  Species or species habitat known to occur within area  A partridge Pigeon (Geophaps smithii smithii)  Vulnerable  Species or species habitat likely to occur within area  A partridge Pigeon (Geophaps Smithi smithii)  Vulnerable  Species or species habitat likely to oc	5	Gouldian Finch (Erythrura gouldiae )	Endangered	Species or species habitat known to occur within area	✓	✓
folcunculus frontotus whitei   Vulnerable   Species or species habitat likely to occur within area   V   Vulnerable   Species or species habitat likely to occur within area   V   V   Species or species habitat likely to occur within area   V   V   V   V   V   V   V   V   V	6	Grey Falcon (Falco hypoleucos )	Vulnerable	Species or species habitat known to occur within area		✓
Battridge Pigeon (Geophaps smithii mithii)	7	1	Vulnerable	Species or species habitat likely to occur within area	✓	✓
Sestern Curlew, Far Eastern Curlew (Numenius modagoscariensis)   Endangered   Species or species habitat may occur within area   V   V   V   V   V   V   V   V   V	8		Vulnerable	Species or species habitat known to occur within area	✓	✓
One   Australian Painted Snipe (Rostratula australis)   Endangered   Species or species habitat may occur within area   ✓ ✓ ✓ ✓ ✓ ✓ ✓ ✓ ✓ ✓ ✓ ✓ ✓ ✓ ✓ ✓ ✓ ✓	9	Eastern Curlew, Far Eastern Curlew (Numenius	· ·		✓	✓
Masked Owl (northern) (Tyto novaehollandiae kimberli)	10			Species or species habitat may occur within area	✓	✓
Mammals	11				✓	✓
Brush-tailed Rabbit-rat, Brush-tailed Tree-rat, Pakooma (Conilurus penicillatus)  Northern Quoll (Dasyurus hallucatus)  Black-footed Tree-rat (Kimberley and mainland Northern Territory) (Mesembrioamys gouldii gouldii)  Northern Brush-tailed Phascogale (Phascogale pirata)  Bare-rumped Sheath-tailed Bat (Saccolaimus saccolaimus nudicluniatus)  Northern Brush-tailed Bat (Saccolaimus saccolaimus nudicluniatus)  Northern Brushtail Possum (Trichosurus vulpecula vulnerable Species or species habitat likely to occur within area vulnerable Species or species habitat likely to occur within area vulnerable Species or species habitat likely to occur within area vulnerable Species or species habitat likely to occur within area vulnerable Species or species habitat likely to occur within area vulnerable Species or species habitat likely to occur within area vulnerable Species or species habitat known to occur within area vulnerable Species or species habitat known to occur within area vulnerable Species or species habitat known to occur within area vulnerable Species or species habitat known to occur within area vulnerable Species or species habitat known to occur within area vulnerable Species or species habitat known to occur within area vulnerable Species or species habitat known to occur within area vulnerable Species or species habitat known to occur within area vulnerable Species or species habitat known to occur within area vulnerable Species or species habitat known						
Brush-tailed Rabbit-rat, Brush-tailed Tree-rat, Pakooma (Conilurus penicillatus)  Northern Quoli (Dasyurus hallucatus)  Black-footed Tree-rat (Kimberley and mainland Northern Territory) (Mesembriomys gouldii gouldii)  Northern Territory) (Mesembriomys gouldii gouldii)  Northern Territory) (Mesembriomys gouldii gouldii)  Northern Brush-tailed Phascogale (Phascogale pirata)  Bare-rumped Sheath-tailed Bat (Saccolaimus saccolaimus nubernasis)  Northern Brush-tailed Phascogale (Phascogale pirata)  Vulnerable  Species or species habitat likely to occur within area  Vulnerable  Species or species habitat likely to occur within area  Vulnerable  Species or species habitat likely to occur within area  Vulnerable  Species or species habitat likely to occur within area  Vulnerable  Species or species habitat likely to occur within area  Vulnerable  Species or species habitat known to occur within area  Vulnerable  Species or species habitat known to occur within area  Vulnerable  Species or species habitat known to occur within area  Vulnerable  Species or species habitat known to occur within area  Vulnerable  Species or species habitat known to occur within area  Vulnerable  Species or species habitat known to occur within area  Vulnerable  Species or species habitat known to occur within area  Vulnerable  Species or species habitat known to occur within area  Vulnerable  Species or species habitat known to occur within area  Vulnerable	12	Fawn Antechinus (Antechinus bellus )	Vulnerable	Species or species habitat likely to occur within area	✓	✓
A Northern Quoll (Dasyurus hallucatus)   Endangered   Species or species habitat known to occur within area   ✓ ✓ ✓ ✓ ✓ ✓ ✓ ✓ ✓ ✓ ✓ ✓ ✓ ✓ ✓ ✓ ✓ ✓	13	Brush-tailed Rabbit-rat, Brush-tailed Tree-rat,	Vulnerable		✓	✓
Species or species habitat likely to occur within area   V   V	14	· · · · · · · · · · · · · · · · · · ·	Endangered	Species or species habitat known to occur within area	✓	✓
Black-footed Tree-rat (Kimberley and mainland Northern Territory) (Mesembriomys gouldii gouldii)   Endangered   Species or species habitat known to occur within area   ✓ ✓ ✓ ✓ ✓ ✓ ✓ ✓ ✓ ✓ ✓ ✓ ✓ ✓ ✓ ✓ ✓ ✓	15		<u> </u>		✓	✓
Nabarlek (Top End) (Petrogale concinna canescens)   Endangered   Species or species habitat likely to occur within area   V   V	16	Black-footed Tree-rat (Kimberley and mainland	Endangered		✓	✓
Northern Brush-tailed Phascogale (Phascogale pirata )   Vulnerable   Species or species habitat likely to occur within area   ✓ ✓ ✓ ✓ ✓ ✓ ✓ ✓ ✓ ✓ ✓ ✓ ✓ ✓ ✓ ✓ ✓ ✓	17	, , , , , , , , , , , , , , , , , , , ,	Endangered	Species or species habitat likely to occur within area	✓	✓
Bare-rumped Sheath-tailed Bat (Saccolaimus saccolaimus nudicluniatus)	18		-		✓	✓
Northern Brushtail Possum ( <i>Trichosurus vulpecula arnhemensis</i> )  Vulnerable Species or species habitat likely to occur within area  Vulnerable Species or species habitat likely to occur within area  Vulnerable Species or species habitat likely to occur within area  Vulnerable Species or species habitat likely to occur within area  Vulnerable Species or species habitat likely to occur within area  Vulnerable Species or species habitat known to occur within area  Vulnerable Species or species habitat likely to occur within area  Vulnerable Species or species habitat likely to occur within area  Vulnerable Species or species habitat likely to occur within area  Vulnerable Species or species habitat likely to occur within area  Vulnerable Species or species habitat known to occur within area  Vulnerable Species or species habitat known to occur within area  Vulnerable Species or species habitat known to occur within area  Vulnerable Species or species habitat known to occur within area  Vulnerable Species or species habitat known to occur within area  Vulnerable Species or species habitat known to occur within area  Vulnerable Species or species habitat known to occur within area	19	Bare-rumped Sheath-tailed Bat (Saccolaimus saccolaimus			✓	✓
Water Mouse, False Water Rat (Xeromys myoides)   Vulnerable   Species or species habitat likely to occur within area   V   V	20	Northern Brushtail Possum ( <i>Trichosurus vulpecula</i>	Vulnerable	Species or species habitat likely to occur within area		✓
Reptiles  1.2 Plains Death Adder (Acanthophis hawkei) 1.3 Yellow-snouted Gecko, Yellow-snouted Ground Gecko (Lucasium occultum) 1.3 Sharks  1.4 Northern River Shark, New Guinea River Shark (Glyphis garricki) 1.5 Freshwater Sawfish, Largetooth Sawfish (Pristis pristis) 1.4 Speartooth shark (Glyphis glyphis) 1.5 Dwarf sawfish (Pristis clavata) 1.7 Vulnerable 1.8 Species or species habitat likely to occur within area 1.9 Vulnerable 1.0 Species or species habitat likely to occur within area 1.0 Vulnerable 1.1 Species or species habitat likely to occur within area 1.0 Vulnerable 1.1 Species or species habitat known to occur within area 1.0 Vulnerable 1.1 Species or species habitat known to occur within area 1.0 Vulnerable 1.1 Species or species habitat known to occur within area 1.1 Vulnerable 1.2 Species or species habitat likely to occur within area 1.2 Vulnerable 1.3 Vulnerable 1.4 Species or species habitat likely to occur within area 1.4 Vulnerable 1.5 Dwarf sawfish (Pristis clavata) 1.5 Vulnerable 1.6 Species or species habitat likely to occur within area 1.7 Vulnerable 1.7 Vulnerable 1.8 Species or species habitat likely to occur within area 1.8 Vulnerable 1.8 Vulnerable 1.8 Species or species habitat likely to occur within area 1.8 Vulnerable	21		Vulnerable	Species or species habitat likely to occur within area	✓	✓
Plains Death Adder (Acanthophis hawkei) Vulnerable Species or species habitat known to occur within area  Yellow-snouted Gecko, Yellow-snouted Ground Gecko (Lucasium occultum)  Sharks  Northern River Shark, New Guinea River Shark (Glyphis garricki)  Freshwater Sawfish, Largetooth Sawfish (Pristis pristis)  Yulnerable Species or species habitat likely to occur within area  Y  Y  Y  Species or species habitat likely to occur within area  Y  Y  Y  Species or species habitat known to occur within area  Y  Y  Y  Species or species habitat likely to occur within area  Y  Y  Species or species habitat likely to occur within area  Y  Y  Species or species habitat likely to occur within area  Y  Y  Species or species habitat likely to occur within area  Y  Y  Species or species habitat known to occur within area  Y  Y  Vulnerable Species or species habitat known to occur within area			•			
Sharks   Species or species habitat likely to occur within area   V   V	22	·	Vulnerable	Species or species habitat known to occur within area	✓	✓
Sharks  1.4 Northern River Shark, New Guinea River Shark (Glyphis garricki)  1.5 Freshwater Sawfish, Largetooth Sawfish (Pristis pristis)  1.4 Speartooth shark (Glyphis glyphis)  1.5 Dwarf sawfish (Pristis clavata)  1.5 Dwarf sawfish (Pristis clavata)  1.6 Sharks  Endangered Species or species habitat known to occur within area  1.7   1.8 Species or species habitat likely to occur within area  1.9 Species or species habitat known to occur within area  1.0 Species or species habitat known to occur within area  1.1 Species or species habitat known to occur within area  1.2 Species or species habitat known to occur within area	23			Species or species habitat likely to occur within area	✓	✓
Northern River Shark, New Guinea River Shark ( <i>Glyphis garricki</i> )  Endangered  Species or species habitat known to occur within area  V  Species or species habitat likely to occur within area  Species or species habitat likely to occur within area  Species or species habitat likely to occur within area  Species or species habitat known to occur within area  Species or species habitat known to occur within area  Species or species habitat known to occur within area  Species or species habitat known to occur within area  Vulnerable  Species or species habitat known to occur within area						
Freshwater Sawfish, Largetooth Sawfish ( <i>Pristis pristis</i> )  Vulnerable Species or species habitat likely to occur within area  Critically Endangered Species or species habitat known to occur within area  Dwarf sawfish ( <i>Pristis clavata</i> )  Vulnerable Species or species habitat likely to occur within area	24		Endangered	Species or species habitat known to occur within area	✓	✓
Critically Endangered Species or species habitat known to occur within area  ✓ University Endangered Species or species habitat known to occur within area  ✓ University Endangered Species or species habitat likely to occur within area	25		Vulnerable	Species or species habitat likely to occur within area	✓	✓
5 Dwarf sawfish ( <i>Pristis clavata</i> ) Vulnerable Species or species habitat likely to occur within area ✓	24	-	· ·		✓	
	25	Dwarf sawfish ( <i>Pristis clavata</i> )		Species or species habitat likely to occur within area	<b>✓</b>	
	26	Green sawfish ( <i>Pristis zijsron</i> )	Vulnerable	Species or species habitat likely to occur within area	✓	

Total 25 25

No.	Species	Status	Type of Presence	2017 - 20 km	2021 - 25 km
NO.	Plants				
1	Goodenia quadrifida	Vulnerable	Species or species habitat known to occur within area	✓	✓
2	Helicteres macrothrix	Endangered	Species or species habitat known to occur within area	✓	✓
3	Stylidium ensatum	Endangered	Species or species habitat known to occur within area	✓	<b>√</b>

NI.	Species	Threatened	Type of Presence	2017 20 1	2024 25 1
No.	Migratory Marine Birds			2017 - 20 km	2021 - 25 km
1	Fork-tailed Swift (Apus pacificus )		Species or species habitat likely to occur within area	✓	✓
	Migratory Marine Species	•			
2	Salt-water Crocodile, Estuarine Crocodile (Crocodylus			<b>√</b>	✓
2	porosus)		Species or species habitat likely to occur within area	•	•
3	Freshwater Sawfish, Largetooth Sawfish ( <i>Pristis pristis</i> )	Vulnerable	Species or species habitat likely to occur within area	✓	✓
4	Narrow sawfish (Anoxypristis cuspidata )	Vulnerable	Species or species habitat likely to occur within area	✓	
5	Loggerhead turtle (Caretta caretta )	Endangered		✓	
6	Green turtle (Chelonia midas )	Vulnerable		✓	
7	Leatherback turtle (Dermochelys coricea )	Endangered		✓	
8	Hawksbill turtle (Eremochelys imbricata)	Vulnerable		✓	
9	Olive ridley turtle ( <i>Lepidochelys olivacea</i> )	Endangered		✓	
10	Reef manta ray (Manta alfredi )			✓	
11	Giant manta ray (Manta birostris )			✓	
12	Humpback whale (Megaptera novaeangliae )	Vulnerable		✓	
13	Flatback turtle (Natator depressus )	Vulnerable		✓	
14	Common greenshank (Tringa nebularia)	•		•	
	Migratory				
15	Green sawfish (Pristis zijsron )	Vulnerable		✓	
16	Dwarf sawfish ( <i>Pristis clavata</i> )	Vulnerable		✓	
17	Largetooth sawfish (Pristis pristis )	Vulnerable		✓	
18	Indo-Pacific humpback dolphin (Sousa chinensis)			✓	
	Migratory Terrestrial Species				
19	Red-rumped Swallow (Cecropis daurica)		Species or species habitat may occur within area	✓	✓
20	Oriental Cuckoo (Cuculus optatus)		Species or species habitat known to occur within area	✓	✓
21	Barn Swallow (Hirundo rustica )		Species or species habitat likely to occur within area	✓	✓
22	Grey Wagtail (Motacilla cinerea)		Species or species habitat likely to occur within area	✓	✓
23	Yellow Wagtail (Motacilla flava )		Species or species habitat likely to occur within area	✓	✓
24	Rufous Fantail (Rhipidura rufifrons )		Species or species habitat known to occur within area	✓	✓
	Migratory Wetland Species				
25	Oriental Reed-Warbler (Acrocephalus orientalis )		Species or species habitat may occur within area	✓	✓
26	Common Sandpiper (Actitis hypoleucos )		Species or species habitat known to occur within area		✓
27	Sharp-tailed Sandpiper (Calidris acuminata )		Species or species habitat known to occur within area	✓	✓
28	Curlew Sandpiper (Calidris ferruginea)	Critically Endange	Species or species habitat may occur within area	✓	✓
29	Pectoral Sandpiper (Calidris melanotos)		Species or species habitat may occur within area		✓
	Greater Sand Plover, Large Sand Plover (Charadrius		· ·		,
30	leschenaultii )	Vulnerable	Species or species habitat known to occur within area		<b>√</b>
31	Oriental Plover, Oriental Dotterel (Charadrius veredus)		Species or species habitat may occur within area	✓	✓
32	Oriental Pratincole (Glareola maldivarum )		Species or species habitat may occur within area	✓	✓

33	Eastern Curlew, Far Eastern Curlew (Numenius madagascariensis)	Critically Endang	Species or species habitat may occur within area	✓	✓
34	Osprey (Pandion haliaetus )	eritically Eriaalig	Species or species habitat likely to occur within area	✓	✓
	Listed Marine Species				
35	Magpie Goose (Anseranas semipalmata)		Species or species habitat may occur within area		✓
36	Cattle Egret (Ardea ibis )		Species or species habitat may occur within area		✓
37	Sharp-tailed Sandpiper (Calidris acuminata)		Species or species habitat known to occur within area		✓
38	Black-eared Cuckoo (Chrysococcyx osculans)		Species or species habitat likely to occur within area		✓
39	White-bellied Sea-Eagle (Haliaeetus leucogaster)		Species or species habitat known to occur within area		✓
40	Rainbow Bee-eater (Merops ornatus)		Species or species habitat may occur within area		✓
41	Painted Snipe (Rostratula benghalensis )	Endangered	Species or species habitat may occur within area	✓	✓
42	Freshwater Crocodile ( <i>Crocodylus johnstoni</i> )		Species or species habitat may occur within area		<b>√</b>



# **EPBC Act Protected Matters Report**

This report provides general guidance on matters of national environmental significance and other matters protected by the EPBC Act in the area you have selected.

Information on the coverage of this report and qualifications on data supporting this report are contained in the caveat at the end of the report.

Information is available about <u>Environment Assessments</u> and the EPBC Act including significance guidelines, forms and application process details.

Report created: 20/08/21 00:47:58

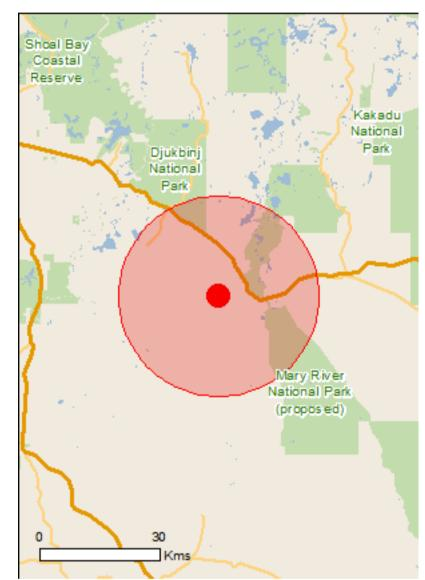
**Summary** 

**Details** 

Matters of NES
Other Matters Protected by the EPBC Act
Extra Information

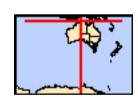
Caveat

<u>Acknowledgements</u>



This map may contain data which are ©Commonwealth of Australia (Geoscience Australia), ©PSMA 2015

Coordinates
Buffer: 25.0Km



### **Summary**

#### Matters of National Environmental Significance

This part of the report summarises the matters of national environmental significance that may occur in, or may relate to, the area you nominated. Further information is available in the detail part of the report, which can be accessed by scrolling or following the links below. If you are proposing to undertake an activity that may have a significant impact on one or more matters of national environmental significance then you should consider the <u>Administrative Guidelines on Significance</u>.

World Heritage Properties:	None
National Heritage Places:	None
Wetlands of International Importance:	None
Great Barrier Reef Marine Park:	None
Commonwealth Marine Area:	None
Listed Threatened Ecological Communities:	None
Listed Threatened Species:	28
Listed Migratory Species:	19

#### Other Matters Protected by the EPBC Act

This part of the report summarises other matters protected under the Act that may relate to the area you nominated. Approval may be required for a proposed activity that significantly affects the environment on Commonwealth land, when the action is outside the Commonwealth land, or the environment anywhere when the action is taken on Commonwealth land. Approval may also be required for the Commonwealth or Commonwealth agencies proposing to take an action that is likely to have a significant impact on the environment anywhere.

The EPBC Act protects the environment on Commonwealth land, the environment from the actions taken on Commonwealth land, and the environment from actions taken by Commonwealth agencies. As heritage values of a place are part of the 'environment', these aspects of the EPBC Act protect the Commonwealth Heritage values of a Commonwealth Heritage place. Information on the new heritage laws can be found at http://www.environment.gov.au/heritage

A <u>permit</u> may be required for activities in or on a Commonwealth area that may affect a member of a listed threatened species or ecological community, a member of a listed migratory species, whales and other cetaceans, or a member of a listed marine species.

Commonwealth Land:	1
Commonwealth Heritage Places:	1
Listed Marine Species:	24
Whales and Other Cetaceans:	None
Critical Habitats:	None
Commonwealth Reserves Terrestrial:	None
Australian Marine Parks:	None

#### **Extra Information**

This part of the report provides information that may also be relevant to the area you have nominated.

State and Territory Reserves:	3
Regional Forest Agreements:	None
Invasive Species:	25
Nationally Important Wetlands:	2
Key Ecological Features (Marine)	None

# Details

### Matters of National Environmental Significance

Listed Threatened Species Name	Status	[ Resource Information ] Type of Presence
Birds Calidris ferruginea		
Curlew Sandpiper [856]	Critically Endangered	Species or species habitat may occur within area
Charadrius leschenaultii Greater Sand Plover, Large Sand Plover [877]	Vulnerable	Species or species habitat known to occur within area
Epthianura crocea tunneyi Alligator Rivers Yellow Chat, Yellow Chat (Alligator Rivers) [67089]	Endangered	Species or species habitat likely to occur within area
Erythrotriorchis radiatus Red Goshawk [942]	Vulnerable	Species or species habitat known to occur within area
Erythrura gouldiae Gouldian Finch [413]	Endangered	Species or species habitat known to occur within area
Falco hypoleucos Grey Falcon [929]	Vulnerable	Species or species habitat known to occur within area
Falcunculus frontatus whitei Crested Shrike-tit (northern), Northern Shrike-tit [26013]	Vulnerable	Species or species habitat likely to occur within area
Geophaps smithii smithii Partridge Pigeon (eastern) [64441]	Vulnerable	Species or species habitat known to occur within area
Numenius madagascariensis Eastern Curlew, Far Eastern Curlew [847]	Critically Endangered	Species or species habitat may occur within area
Rostratula australis Australian Painted Snipe [77037]	Endangered	Species or species habitat may occur within area
Tyto novaehollandiae kimberli Masked Owl (northern) [26048]	Vulnerable	Species or species habitat likely to occur within area
Mammals		
Antechinus bellus Fawn Antechinus [344]	Vulnerable	Species or species habitat likely to occur within area

Name	Status	Type of Presence
Conilurus penicillatus Brush-tailed Rabbit-rat, Brush-tailed Tree-rat, Pakooma [132]	Vulnerable	Species or species habitat may occur within area
Dasyurus hallucatus Northern Quoll, Digul [Gogo-Yimidir], Wijingadda [Dambimangari], Wiminji [Martu] [331]	Endangered	Species or species habitat known to occur within area
Macroderma gigas Ghost Bat [174]	Vulnerable	Species or species habitat likely to occur within area
Mesembriomys gouldii gouldii Black-footed Tree-rat (Kimberley and mainland Northern Territory), Djintamoonga, Manbul [87618]	Endangered	Species or species habitat known to occur within area
Petrogale concinna canescens Nabarlek (Top End) [87606]	Endangered	Species or species habitat likely to occur within area
Phascogale pirata Northern Brush-tailed Phascogale [82954]	Vulnerable	Species or species habitat likely to occur within area
Saccolaimus saccolaimus nudicluniatus Bare-rumped Sheath-tailed Bat, Bare-rumped Sheathtail Bat [66889]	Vulnerable	Species or species habitat likely to occur within area
Trichosurus vulpecula arnhemensis Northern Brushtail Possum [83091]	Vulnerable	Species or species habitat likely to occur within area
Xeromys myoides Water Mouse, False Water Rat, Yirrkoo [66]	Vulnerable	Species or species habitat likely to occur within area
Plants		
Goodenia quadrifida [56035]	Vulnerable	Species or species habitat known to occur within area
Helicteres macrothrix [86586]	Endangered	Species or species habitat known to occur within area
Stylidium ensatum		
a triggerplant [86366]	Endangered	Species or species habitat may occur within area
Reptiles		
Acanthophis hawkei Plains Death Adder [83821]	Vulnerable	Species or species habitat known to occur within area
Lucasium occultum Yellow-snouted Gecko, Yellow-snouted Ground Gecko [82993]	Endangered	Species or species habitat likely to occur within area
Sharks		
Glyphis garricki Northern River Shark, New Guinea River Shark [82454]	Endangered	Species or species habitat known to occur within area
Pristis pristis Freshwater Sawfish, Largetooth Sawfish, River Sawfish, Leichhardt's Sawfish, Northern Sawfish [60756]	Vulnerable	Species or species habitat likely to occur within area
Listed Migratory Species		[ Resource Information ]
* Species is listed under a different scientific name on the Name	ne EPBC Act - Threatened Threatened	Species list.  Type of Presence
Migratory Marine Birds		

Name	Threatened	Type of Presence
Apus pacificus Fork-tailed Swift [678]		Species or species habitat likely to occur within area
Migratory Marine Species		
Crocodylus porosus Salt-water Crocodile, Estuarine Crocodile [1774]		Species or species habitat likely to occur within area
Pristis pristis Freshwater Sawfish, Largetooth Sawfish, River Sawfish, Leichhardt's Sawfish, Northern Sawfish [60756]	Vulnerable	Species or species habitat likely to occur within area
Migratory Terrestrial Species		
Cecropis daurica Red-rumped Swallow [80610]		Species or species habitat may occur within area
Cuculus optatus Oriental Cuckoo, Horsfield's Cuckoo [86651]		Species or species habitat known to occur within area
Hirundo rustica Barn Swallow [662]		Species or species habitat may occur within area
Motacilla cinerea Grey Wagtail [642]		Species or species habitat may occur within area
Motacilla flava Yellow Wagtail [644]		Species or species habitat likely to occur within area
Rhipidura rufifrons Rufous Fantail [592]		Species or species habitat known to occur within area
Migratory Wetlands Species		
Acrocephalus orientalis		
Oriental Reed-Warbler [59570]		Species or species habitat may occur within area
Actitis hypoleucos Common Sandpiper [59309]		Species or species habitat known to occur within area
Calidris acuminata		
Sharp-tailed Sandpiper [874]		Species or species habitat known to occur within area
Calidris ferruginea Curlew Sandpiper [856]	Critically Endangered	Species or species habitat may occur within area
Calidris melanotos Pectoral Sandpiper [858]		Species or species habitat may occur within area
Charadrius leschenaultii Greater Sand Plover, Large Sand Plover [877]	Vulnerable	Species or species habitat known to occur within area
Charadrius veredus Oriental Plover, Oriental Dotterel [882]		Species or species habitat may occur within area
Glareola maldivarum Oriental Pratincole [840]		Species or species habitat may occur within area
Numenius madagascariensis Eastern Curlew, Far Eastern Curlew [847]	Critically Endangered	Species or species

Name	Threatened	Type of Presence
		habitat may occur within
		area
Pandion haliaetus		
Osprey [952]		Species or species habitat likely to occur within area

### Other Matters Protected by the EPBC Act

Commonwealth Land [Resource Information]

The Commonwealth area listed below may indicate the presence of Commonwealth land in this vicinity. Due to the unreliability of the data source, all proposals should be checked as to whether it impacts on a Commonwealth area, before making a definitive decision. Contact the State or Territory government land department for further information.

Name

Defence - MT BUNDY TRAINING AREA

Commonwealth Heritage Places		[ Resource Information ]
Name	State	Status
Natural		
Mount Bundey Military Training Area	NT	Listed place
Listed Marine Species		[ Resource Information ]
* Species is listed under a different scientific name on the	e EPBC Act - Threatened	Species list.

Species is listed under a different scientific name on the EPBC Act - Threatened Species list.

Name Threatened Type of Presence

Birds

Acrocephalus orientalis

Oriental Reed-Warbler [59570] Species or species habitat

may occur within area

Actitis hypoleucos

Common Sandpiper [59309] Species or species habitat

known to occur within area

Anseranas semipalmata

Magpie Goose [978] Species or species habitat

may occur within area

Apus pacificus

Fork-tailed Swift [678] Species or species habitat

likely to occur within area

Ardea ibis

Cattle Egret [59542] Species or species habitat

may occur within area

Calidris acuminata

Sharp-tailed Sandpiper [874] Species or species habitat

known to occur within area

Calidris ferruginea

Curlew Sandpiper [856] Critically Endangered Species or species habitat

may occur within area

Calidris melanotos

Pectoral Sandpiper [858] Species or species habitat

may occur within

Name	Threatened	Type of Presence
		area
Charadrius leschenaultii Greater Sand Plover, Large Sand Plover [877]	Vulnerable	Species or species habitat known to occur within area
		Known to occur within area
Charadrius veredus Oriental Plover, Oriental Dotterel [882]		Species or species habitat may occur within area
Chrysococcyx osculans Black-eared Cuckoo [705]		Species or species habitat
		likely to occur within area
Glareola maldivarum Oriental Pratincole [840]		Species or species habitat may occur within area
Haliaeetus leucogaster		
White-bellied Sea-Eagle [943]		Species or species habitat known to occur within area
Hirundo daurica		
Red-rumped Swallow [59480]		Species or species habitat may occur within area
Hirundo rustica		
Barn Swallow [662]		Species or species habitat may occur within area
Merops ornatus		
Rainbow Bee-eater [670]		Species or species habitat may occur within area
Motacilla cinerea		
Grey Wagtail [642]		Species or species habitat may occur within area
Motacilla flava		
Yellow Wagtail [644]		Species or species habitat likely to occur within area
Numenius madagascariensis		
Eastern Curlew, Far Eastern Curlew [847]	Critically Endangered	Species or species habitat may occur within area
Pandion haliaetus		
Osprey [952]		Species or species habitat likely to occur within area
Rhipidura rufifrons		
Rufous Fantail [592]		Species or species habitat known to occur within area
Rostratula benghalensis (sensu lato)		
Painted Snipe [889]	Endangered*	Species or species habitat may occur within area
Reptiles		
Crocodylus johnstoni  Eroshwater Crocodila Johnston's Crocodila		Charina ar angaina habitat
Freshwater Crocodile, Johnston's Crocodile, Johnstone's Crocodile [1773]		Species or species habitat may occur within area
Crocodylus porosus  Solt water Crocodile Fetuerine Crocodile [1774]		Ongolog an accessor by Life 4
Salt-water Crocodile, Estuarine Crocodile [1774]		Species or species habitat likely to occur within area

### **Extra Information**

Mus musculus

House Mouse [120]

State and Territory Reserves	[ Resource Information ]
Name	State
Djukbinj	NT
Leaning Tree Lagoon	NT
Mary River	NT

Invasive Species

[Resource Information]

Weeds reported here are the 20 species of national significance (WoNS), along with other introduced plants that are considered by the States and Territories to pose a particularly significant threat to biodiversity. The following feral animals are reported: Goat, Red Fox, Cat, Rabbit, Pig, Water Buffalo and Cane Toad. Maps from Landscape Health Project, National Land and Water Resouces Audit, 2001.

Name	Status	Type of Presence
Birds		
Columba livia		
Rock Pigeon, Rock Dove, Domestic Pigeon [803]		Species or species habitat likely to occur within area
Frogs		
Rhinella marina		
Cane Toad [83218]		Species or species habitat known to occur within area
Mammals		
Bos taurus		
Domestic Cattle [16]		Species or species habitat likely to occur within area
Bubalus bubalis		
Water Buffalo, Swamp Buffalo [1]		Species or species habitat likely to occur within area
Canis lupus familiaris		
Domestic Dog [82654]		Species or species habitat likely to occur within area
Equus asinus		
Donkey, Ass [4]		Species or species habitat likely to occur within area
Equus caballus		
Horse [5]		Species or species habitat likely to occur within area
Felis catus		
Cat, House Cat, Domestic Cat [19]		Species or species habitat likely to occur within area

Species or species habitat

likely to occur

Name	Status	Type of Presence
		within area
Rattus rattus Black Rat, Ship Rat [84]		Species or species habitat likely to occur within area
Sus scrofa Pig [6]		Species or species habitat likely to occur within area
Plants		
Andropogon gayanus		
Gamba Grass [66895]		Species or species habitat likely to occur within area
Brachiaria mutica Para Grass [5879]		Species or species habitat likely to occur within area
Cenchrus ciliaris Buffel-grass, Black Buffel-grass [20213]		Species or species habitat may occur within area
Eichhornia crassipes Water Hyacinth, Water Orchid, Nile Lily [13466]		Species or species habitat likely to occur within area
Hymenachne amplexicaulis Hymenachne, Olive Hymenachne, Water Stargrass, West Indian Grass, West Indian Marsh Grass [31754]		Species or species habitat likely to occur within area
Jatropha gossypifolia Cotton-leaved Physic-Nut, Bellyache Bush, Cotton-leaf Physic Nut, Cotton-leaf Jatropha, Black Physic Nut [7507] Lantana camara		Species or species habitat likely to occur within area
Lantana, Common Lantana, Kamara Lantana, Large- leaf Lantana, Pink Flowered Lantana, Red Flowered Lantana, Red-Flowered Sage, White Sage, Wild Sage [10892]		Species or species habitat likely to occur within area
Mimosa pigra Mimosa, Giant Mimosa, Giant Sensitive Plant, ThornySensitive Plant, Black Mimosa, Catclaw Mimosa, Bashful Plant [11223] Parkinsonia aculeata		Species or species habitat likely to occur within area
Parkinsonia, Jerusalem Thorn, Jelly Bean Tree, Horse Bean [12301]		Species or species habitat likely to occur within area
Pennisetum polystachyon Mission Grass, Perennial Mission Grass, Missiongrass, Feathery Pennisetum, Feather Pennisetum, Thin Napier Grass, West Indian Pennisetum, Blue Buffel Grass [21194] Salvinia molesta		Species or species habitat likely to occur within area
Salvinia molesta Salvinia, Giant Salvinia, Aquarium Watermoss, Kariba Weed [13665]		Species or species habitat likely to occur within area
Vachellia nilotica Prickly Acacia, Blackthorn, Prickly Mimosa, Black Piquant, Babul [84351]		Species or species habitat may occur within area
Reptiles		
Hemidactylus frenatus Asian House Gecko [1708]		Species or species habitat likely to occur within area
Ramphotyphlops braminus Flowerpot Blind Snake, Brahminy Blind Snake, Cacing Besi [1258]		Species or species habitat likely to occur within area
Nationally Important Wetlands		[ Resource Information ]
Name		State
Adelaide River Floodplain System		NT

Name
Mary Floodplain System
NT

#### Caveat

The information presented in this report has been provided by a range of data sources as acknowledged at the end of the report.

This report is designed to assist in identifying the locations of places which may be relevant in determining obligations under the Environment Protection and Biodiversity Conservation Act 1999. It holds mapped locations of World and National Heritage properties, Wetlands of International and National Importance, Commonwealth and State/Territory reserves, listed threatened, migratory and marine species and listed threatened ecological communities. Mapping of Commonwealth land is not complete at this stage. Maps have been collated from a range of sources at various resolutions.

Not all species listed under the EPBC Act have been mapped (see below) and therefore a report is a general guide only. Where available data supports mapping, the type of presence that can be determined from the data is indicated in general terms. People using this information in making a referral may need to consider the qualifications below and may need to seek and consider other information sources.

For threatened ecological communities where the distribution is well known, maps are derived from recovery plans, State vegetation maps, remote sensing imagery and other sources. Where threatened ecological community distributions are less well known, existing vegetation maps and point location data are used to produce indicative distribution maps.

Threatened, migratory and marine species distributions have been derived through a variety of methods. Where distributions are well known and if time permits, maps are derived using either thematic spatial data (i.e. vegetation, soils, geology, elevation, aspect, terrain, etc) together with point locations and described habitat; or environmental modelling (MAXENT or BIOCLIM habitat modelling) using point locations and environmental data layers.

Where very little information is available for species or large number of maps are required in a short time-frame, maps are derived either from 0.04 or 0.02 decimal degree cells; by an automated process using polygon capture techniques (static two kilometre grid cells, alpha-hull and convex hull); or captured manually or by using topographic features (national park boundaries, islands, etc). In the early stages of the distribution mapping process (1999-early 2000s) distributions were defined by degree blocks, 100K or 250K map sheets to rapidly create distribution maps. More reliable distribution mapping methods are used to update these distributions as time permits.

Only selected species covered by the following provisions of the EPBC Act have been mapped:

- migratory and
- marine

The following species and ecological communities have not been mapped and do not appear in reports produced from this database:

- threatened species listed as extinct or considered as vagrants
- some species and ecological communities that have only recently been listed
- some terrestrial species that overfly the Commonwealth marine area
- migratory species that are very widespread, vagrant, or only occur in small numbers

The following groups have been mapped, but may not cover the complete distribution of the species:

- non-threatened seabirds which have only been mapped for recorded breeding sites
- seals which have only been mapped for breeding sites near the Australian continent

Such breeding sites may be important for the protection of the Commonwealth Marine environment.

### Coordinates

-12.90119 131.54082

### Acknowledgements

This database has been compiled from a range of data sources. The department acknowledges the following custodians who have contributed valuable data and advice:

- -Office of Environment and Heritage, New South Wales
- -Department of Environment and Primary Industries, Victoria
- -Department of Primary Industries, Parks, Water and Environment, Tasmania
- -Department of Environment, Water and Natural Resources, South Australia
- -Department of Land and Resource Management, Northern Territory
- -Department of Environmental and Heritage Protection, Queensland
- -Department of Parks and Wildlife, Western Australia
- -Environment and Planning Directorate, ACT
- -Birdlife Australia
- -Australian Bird and Bat Banding Scheme
- -Australian National Wildlife Collection
- -Natural history museums of Australia
- -Museum Victoria
- -Australian Museum
- -South Australian Museum
- -Queensland Museum
- -Online Zoological Collections of Australian Museums
- -Queensland Herbarium
- -National Herbarium of NSW
- -Royal Botanic Gardens and National Herbarium of Victoria
- -Tasmanian Herbarium
- -State Herbarium of South Australia
- -Northern Territory Herbarium
- -Western Australian Herbarium
- -Australian National Herbarium, Canberra
- -University of New England
- -Ocean Biogeographic Information System
- -Australian Government, Department of Defence
- Forestry Corporation, NSW
- -Geoscience Australia
- -CSIRO
- -Australian Tropical Herbarium, Cairns
- -eBird Australia
- -Australian Government Australian Antarctic Data Centre
- -Museum and Art Gallery of the Northern Territory
- -Australian Government National Environmental Science Program
- -Australian Institute of Marine Science
- -Reef Life Survey Australia
- -American Museum of Natural History
- -Queen Victoria Museum and Art Gallery, Inveresk, Tasmania
- -Tasmanian Museum and Art Gallery, Hobart, Tasmania
- -Other groups and individuals

The Department is extremely grateful to the many organisations and individuals who provided expert advice and information on numerous draft distributions.

Please feel free to provide feedback via the Contact Us page.