

Electronic Journal of University of Aden for Basic and Applied Sciences

EJUA-BA Vol. 1 No. 3 (2020)

https://doi.org/10.47372/ejua-ba.2020.3.36

ISSN: 2708-0684



RESEARCH ARTICLE

NATURAL PLANT SPECIES INVENTORY OF THE IMPORTANT PLANT AREAS IN ARABIAN PENINSULA: BANI OMAR, TAIZ GOVERNORATE, REPUBLIC OF YEMEN

Abdul Wali Ahmed Al-Khulaidi^{1,2,*}, Abdul Habib Al-Qadasi² & Othman Saad Saeed Al-Hawshabi³

- ¹Al-Baha University, Science and Art collage, Biology department, Baljurashi, Saudi Arabia
- ²Agricultural Research and Extension Authority, Yemen
- ³Biology Department, Faculty of Science, Aden University, Yemen

*Corresponding author: Abdul Wali Ahmed Al-Khulaidi; E-mail: abdulwali20@gmail.com

Received: 18 August 2020 / accepted: 22 September 2020 / Published online: 30 September 2020

Abstract

The study area is located on the South western mountains of Republic of Yemen, It is characterized by arid and semi-arid climate with high temperatures and low average annual rainfall. The aims of this study are to explore the natural plant species of one of the Important Plant areas of Arabian Peninsula and to evaluate the chance to be a protected area. 61 sample sites covering the whole ecological zones haven been conducted. 135 plant species are found, in which 3 plant species were endemic, 7 near endemic, 29 regional endemic. The study revealed also three vegetation communities with 7 vegetation associations (vegetation types). Vegetation dominated by *Ficus cordata, F. sycomorus, Salvadora persica Tamarix aphylla* and *Ziziphus spina-christ*i were found on main wadis. Vegetation communities dominated by *Acacia asak, Anisotes trisulcus, Jatropha variegate* and *Zygocarpum yemenense* were found on rocky slopes and stony plateau.

Keywords: Bani Omar, Endemism, Important Plant Areas, Taiz, Yemen, Vegetation.

1. Introduction

The protection and the conservation of species in their natural habitats what is called in-situ conservation has long been the proper conservation method for biodiversity in their habitats [1] and it is a conservation method for preserving of natural biodiversity and unique places with endemic, endangered and rare flora and fauna [2]. The conservation of biodiversity in their habitats includes the process of protection and conservation of ecosystems and then the preservation and rescue of the plant species and animals in their habitat [3]. Significant and trustable criteria and priorities that attract national environmental funds are crucial for preserving natural habitat [4]. The preservation of ecosystems is the main aim of the conservation of species in their natural habitats through developing a complete and suitable system of protected areas [5 & 6].

Natural protected areas prevent degradation of natural biodiversity and provide protection for all the plant and

animal species from overuse by humans and animals and they can be suitable place for research studies on and natural resources and offer suitable sites for monitoring and evaluating changes in environment and natural resources, therefore, an additional aim of this study is to suggest clearly defined areas which justify protected status. The objective of this study is to investigate the natural plant biodiversity of one of the hotspots of the Arabian Peninsula and to assess the possibility to be a protected site.

The Study Area

The study area is Bani Omar which belongs to Taiz Governorate, Yemen, and located between latitude 13° 10° and 13° 18° and between longitude 43° 50° and 44° 00°, the study area covers about 750 Km². and also located within Key Biodiversity Areas in the Eastern Afromontane Hotspot [7], (Figs. 1 & 2).

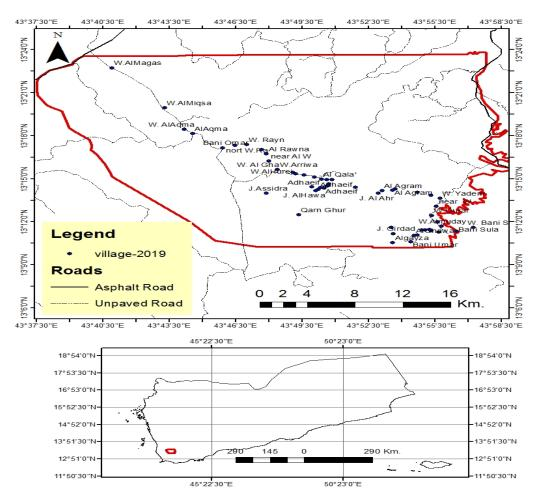


Figure 1. Location of the study area

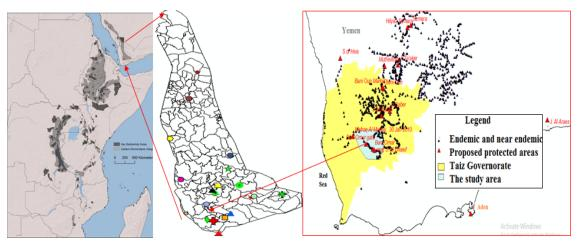
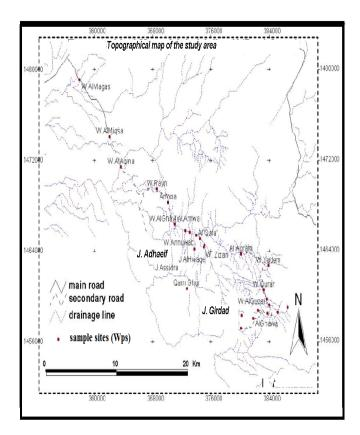
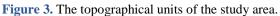


Figure 2. Map of Key Biodiversity Areas (KBA) in the Eastern Afromontane Hotspot and Yemen (CEPF, 2012). The study area in blue right is located within KBA.

Mountain rocky slopes, wadis, plateaus and rocky plains are the characteristic topographical features of the study area. Wadi Qurar and W. Al Agram are the main wadis in the area, the main mountains are Jabal Girdad and J. Adhaif. The altitude ranges between 400 and 1800 m above sea level (Figs 3 & 4).





2. Materials and Methods

A large number of methods have been used to evaluate and describe the vegetation communities of an area and to understand plant diversity. The Braun-Blanquet approach for classification and data collection of vegetation has been used in Yemen by [2 & 8]. Many vegetation studies in the world have been conducted using this approach and have been accepted as being suitable for illustrating vegetation communities and vegetation types [9-11]. The Braun-Blanquet approach includes information on topography such as slope, aspect, soil and climate and was and is still very useful for natural vegetation survey and classification of vegetation and can be used to estimate abundance and species composition [12 & 13].

The species records from the study area were classified using Braun-Blanquet into: (1) groups that show a similar distribution across the sample plots, these were named as sociological species groups and (2) into groups of sample plots with a large similarity named as vegetation associations or as vegetation types (Table 3).

2.1. Correspondence analysis

Correspondence Analysis (MCA) using Jolliffe's rule to group the plant species to communities using the statistical software of the Multi-Variate Statistical Package (MVSP) version. 4.2. (Fig. 8).

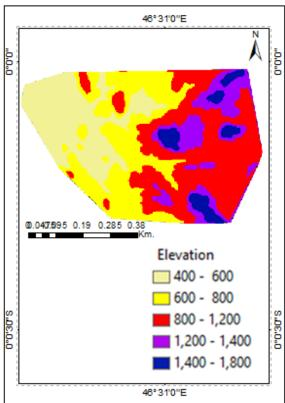


Figure 4. The altitude (m.) of the survey are

2.2. Frequency

Frequency is defined as the number of times a plant species is present within a given number of sample sites located constantly across a selected habitat and vegetation [14 & 15]. Plant frequency is considered as a useful tool for monitoring plant species changes over time at the same habitats or comparisons of different habitats. The frequency was calculated by dividing the number of plots in which a plant species occurs into the total number of sample sites.

2.3. Regional endemic

The regional endemic is the plant that occurs only in Arabian Peninsula and East Africa (Somalia, Ethiopia, Djibouti, Sudan, Kenya, Uganda, Tanzania) (Fig. 5), this region is part of the Somali-Masai regional centre of endemism and the Sudanian region [16], the Afromontane archipelago-like regional centre of endemism [17] and of the Eastern Afromontane Hotspot [18]. The distribution of regional endemic plants was based on the information gathered from Plants of the world [19-25].



Figure 5. Eastern Africa, 1 Somalia, 2 Ethiopia, 3 Djibouti, 4 Sudan (North & South), 5 Kenya, 6 Uganda, 7 Tanzania

3. Results & Discussion

About 135 plant species are recorded from the study area, in which three are endemic to Yemen namely *Euphorbia qarad*, *Jatropha variegate* and *Zygocarpum*

yemenense (Fig. 6 & Plate 1), 7 species are endemic to Arabian Peninsula found only in Yemen and Saudi Arabia (near-endemic), (Table 1; Fig. 7 & Plate 2) 29 species are regional endemic only found in Arabian Peninsula and East Africa (Somalia, Ethiopia, Djibouti, Sudan, Kenya, Uganda, and Tanzania) (Plate 3). These regions are called also The Eastern Afromontane Hotspot [7]. Few species (e.g. Cadaba rotundifolia, Ficus palmata, Indigofera spinosa) extend to Egypt, other species like Grewia schweinfurthii is only recorded from Yemen and East Africa [23]. The main wadis of the study area consist of woodland dominated by big trees such as e.g. Ficus cordata, F. sycomorus, Phoenix dactylifera, Trichilia emetic, and Ziziphus spina-christi, with the association of woody herbs and shrubs such as Indigofera oblongifolia, the endemic Jatropha variegate, and Salvadora persica. The rocky plateau covers mainly by communities dominated by Acacia etbaica and Searsia flexicaulis with Cadia purpurea, Grewia schweinfurthii, Ficus vasta, and Zygocarpum yemenense. The plants Acacia tortilis and Anisotes trisulcus cover the mountain slopes forming Acacia woodland associate species here are Acacia asak, A. hamulosa, A. laeta, A. mellifera, Commiphora spp., Grewia spp., and Jatropha spinosa.

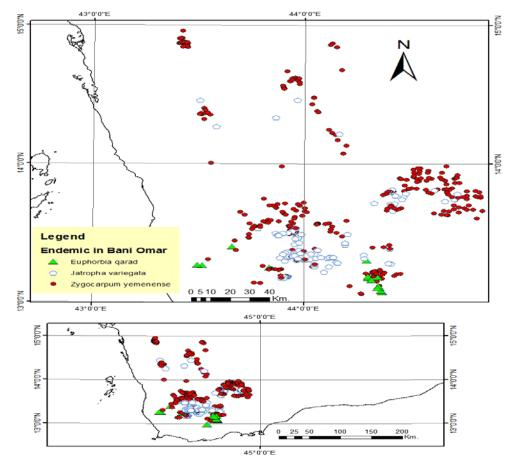


Figure 6. The distribution of 3 endemic plant species within Yemen that are found in the study area (*Euphorbia qarad, Jatropha variegate* and *Zygocarpum yemenense*). Almost all with very limited geographical zones on the Important Plant Areas of Yemen.

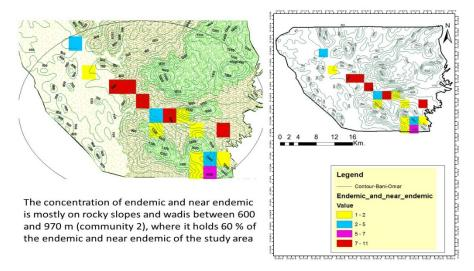


Figure 7. The distribution of endemic and near endemic plants with their numbers per 4 square kilometres.

Table 1. The frequency percentage of each plant species.

Plant name	Endemism	plateau	wadi	slope	Plant name	Endemism	plateau	wadi	slope
Abrus bottae	**	0	0	4.3	Ficus ingens		0	11.1	0
Abutilon fruticosum		0			Ficus palmata	***	0		0
Acacia asak	***	60	5.6		Ficus populifolia		0		0
Acacia ehrenbergiana		0	11.1		Ficus sycomorus		0	66.7	0
Acacia etbaica	***	100	0	4.3	Ficus vasta	***	40	0	0
Acacia hamulosa	***	20		14.9	Flueggea virosa		20	5.6	12.8
Acacia laeta		20	5.6	31.9	Grewia erythraea		40	0	8.5
Acacia mellifera		20	11.1	31.9	Grewia schweinfurthii	***	60	0	21.3
Acacia nilotica		0	0	2.1	Grewia tembensis	***	0		10.6
Acacia tortilis		40	5.6	53.2	Grewia tenax		0	0	2.1
Acalypha fruticosa		40		17	Grewia trichocarpa	***	20	11.1	8.5
Acokanthera schimperi		0			Indigofera arabica		0		2.1
Adenium obesum		40			Indigofera articulata		0		10.6
Aerva javanica		20			Indigofera oblongifolia		0		4.3
Aerva lanata		0	5.6		Indigofera sp.		0		2.1
Agave sisalana		0	0		Indigofera spinosa	***	40		19.1
Aloe sp.		20	0		Jatropha curcas		0		0
Andropogon sp.		0	0		Jatropha glauca	***	0		2.1
Anisotes trisulcus	***	20			Jatropha spinosa		0		23.4
Annona squamosa		0	5.6		Jatropha variegate	*	80		10.6
Aristida sp.		0			Justicia odora		0		4.3
Arundo donax		0			Kanahia laniflora		0		0
Bacopa monnieria		0			Kleinia odora	***	40	0	2.1
Barleria acanthoides		60	0		Leptadenia pyrotechnica		0		2.1
Barleria bispinosa	**	20	0		Maytenus parvifolia		20		0
Barleria proxima	***	0			Mimusops laurifolia	***	0		0
Barleria trispinosa		20	0		Ocimum filamentosum		0	0	2.1
Berchemia discolor		0	5.6		Pandanus odorifer		0	5.6	0
Blepharis edulis		40	0		Pavetta longiflora	**	20	0	0
Boscia arabica	**	0	5.6		Phoenix caespitosa	***	0		
Cadaba farinosa		0			Phoenix dactylifera		0		0
Cadaba longifolia	***	0			Pithecellobium dulce		0		0
Cadaba rotundifolia		0			Premna resinosa		0		6.4
Cadia purpurea	***	60	0		Prosopis juliflora		0		2.1
Calotropis procera		0			Pulicaria jaubertii	***	0		2.1
Caralluma sp.		0	0		Pulicaria somalensis		20	0	8.5
Chloris sp.		40	5.6		Pupalia lappacea				2.1
Cissus quadrangularis		80			Ricinus communis		20		4.3
Cissus rotundifolia	-				Ruellia forsskolii				
Combretum molle	_	40	11.1		Ruellia patula		20		2.1
Commicarpus helenae	_	20	5.6		Sageretia thea		0		2.1
Commicarpus plumbagineus	***	0	5.6		Salsola spec	**	0		
Commiphora gileadensis		20			Saltia papposa		0		10.6
Commiphora kataf Commiphora kua		20	0	4	Salvadora persica Sansevieria ehrenbergii	***	20		27.7
		20	0	34			20		27.7
Commiphora myrrha		0	0		Sansevieria forskaliana Sarcostemma viminale		40		25.5
Commiphora schimperi Commiphora sp.	_	0			Searsia flexicaulis	***	80	0	4.3
Commiphora sp.A		ő			Seddera arabica	***	20		14.9
Commipora sp2		ő	ŏ		Seddera latifolia		20		0
Conyza pyrrhopappa		0			Selaginella imbricata		20	_	6.4
Coptosperma graveolens		0	0		Senna alexandrina		0	0	2.1
Corchorus tridens		0	0	2.1			20		0
Cymbopogon schoenanthus		0	0		Senna obtusifolia		0		0
Cyphostemma digitatum	***	40	o		Senna occidentalis		0		0
Dactyloctenium scindicum		0	ő		Solanum incanum		40		8.5
Delonix elata		0			Stipagrostis hirtigluma		0		2.1
Dobera glabra		20	0		Tamarix aphylla		0		0
Dodonaea viscosa	 	20	0		Tamarix apnylla Tamarix nilotica		0		2.1
Echolium viride	—	20	5.6	0	Tetrapogon villosus		0		2.1
Euphorbia cuneata		20	0		Trichilia emetica		ő		0
Euphorbia inarticulata	**	40	5.6		Turraea parvifolia	***	20		14.9
Euphorbia garad	*	0			Typha domingensis		0		0
Fagonia indica		20			Ziziphus spina-christi		40		4.3
Ficus cordata		20	50		Zygocarpum yemenense	*	80		27.7
Ficus glumosa		20		8.5					

Key: Endemism: (*) endemic to Yemen, (**) endemic to Arabian Peninsula found only in Yemen and Saudi Arabia, (***) regional endemic only found in Arabian Peninsula and East Africa (Somalia, Ethiopia, Djibouti, Sudan, Kenya, Uganda, Tanzania).

3.1. The vegetation communities of the study areas

The plant species of the study area were classified using Braun-Blanquet and Correspondence Analysis into tree vegetation communities and 7 vegetation types (Figs 8 & 9 and Table 2).

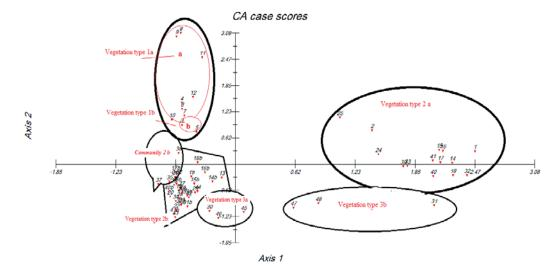


Figure 8. Correspondence Analysis (MCA) by means of Jolliffe's rule. The plant species were grouped to 6 vegetation types belong to the 3 main communities

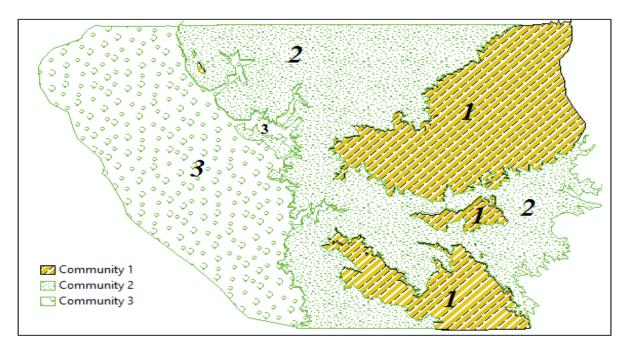


Figure 9. Main vvegetation communities of the study area. **1-** Jatropha variegata - Zygocarpum yemenense -Acacia asak, **2-** Salvadora persica - Cissus rotundifolia - Acacia laeta, **3-** Prosopis juliflora - Anisotes trisulcus - Acacia tortilis. (Table 2 is a legend of thmap showing a detail of each community).

Table 2. Legend to the main vegetation communities of the study area

Vegetation community	Vegetation type	Topography	Vegetation structure y	Dominant species	Associated species	Note
1. Jatropha	a) Searsia flexicaulis -	drainage lines, rocky slopes, and plateaus between 1000 and 1435 m.	woodland and shrub land	Searsia flexicaulis, and Acacia asak	Grewia schweinfurthii, Zygocarpum yemenense, Acacia etbaica, Cadia purpurea, Cyphostemma digitatum, Ficus vasta, Commiphora kua, Kleinia odora, Barleria bispinosa and Dodonaea viscosa.	High quantity of endemic and near-endemic plant species as well as economic plants.
variegata - Zygocarpum yemenense - Acacia asak	Acacia asak	mountain slopes and plateaus between 1180 and 1435 m		Acacia asak	A. etbaica, Grewia schweinfurthii, Zygocarpum yemenense, Jatropha variegate. Searsia flexicaulis, Cyphostemma digitatum, Ficus vasta and Kleinia odora,	Barleria bispinosa, Dodonaea viscosa, Maytenus parvifolia, Pavetta longiflora and Segeretia thea, are only confined to this type
	b) Pulicaria somalensis – Acacia asak	mountain slopes and rocky plain between 1000 and 1145 m		Acacia asak	Jatropha variegate, Euphorbia inarticulata, Cissus quadrangularis, Zygocarpum yemenense, Anisotes trisulcus and Cynanchum viminale	Aloe niebuhriana, Barleria trispinosa, Pulicaria somalensis, Seddera latifolia are only confined to this type.
	a) Ficus sycomorus – Ziziphus	wadis and rocky slopes between 600 and 970 m	woodland and shrubland	Cissus rotundifolia, and Acacia laeta	Acacia tortilis, Dobera glabra, Ficus cordata, Jatropha spinosa, Saltia papposa, Sansevieria ehrenbergiana, and many others	Has 6 endemic and near- endemic plant species and important economic plant species. The type covers a large
2. Salvadora persica –	spina- christi – Ficus cordata	rich wadis between 590 and 965 m		Ficus cordata and Ziziphus spina- christi	Arundo donax, Jatropha curcus, Ficus sycomorus, Phoenix dactylifera, Tamarix aphylla, T. arabica and Trichelia emetica,	Annona squamosa, Berchemia disclor, Ficus palmata, Mimusops laurifolia, and Pandanus odoriferus are only confined to this type.
Cissus rotundifolia - Acacia laeta	b. Indigofera articulata – Barleria proxima – Seddera arabica	moderate steep slope mountain of J. Adhaif, the altitude ranges between 640 and 895 m		Euphorbia cuneata	Acacia laeta, A. tortilis, Adenium obesum, Aerva javanica, Grewia schweinfurthii, Indigofera spinosa, Saltia papposa, Sansevieria ehrenbergiana, Zygocarpum yemenense and others	Very rare species such as Eleocharis geniculata, Fimbristylis cymosa and Ceratophyllum demersum were only found in this type.
	c. Boscia arabica- Acacia tortilis – Acacia laeta	steep rocky slopes of moderate altitude (between 660 and 970 m)		Acacia tortilis and Anisotes trisulcus	Acacia asak, A. laeta, A. mellifera, Acalypha fruticosa, Aerva javanica, Cissus rotundifolia, Cynanchum viminale, Dobera glabra, Fleuggia virosa, Jatropha spinosa and many others.	The species Cadaba farinosa, C. longifolia, Cassia senna, Euphorbia qarad and Grewia tenax are only found in this type
3. Prosopis juliflora -	a. Acacia tortilis – Anisotes trisulcus	Wadis, mountain slopes, rocky plains at low altitude areas (between 440 and 600 m)	Woodland	Acacia tortilis	Acacia ehrenbergiana, A. mellifera, Aerva javanica and Anisotes trisulcus.	
Anisotes trisulcus – Acacia tortilis		plains and rocky slopes (between 525 and 600 m)		Acacia tortilis	Acacia mellifera, A. ehrenbergiana, Anisotes trisulcus, Prosopis juliflora, and others.	Senna alexandrina and Cadaba rotundifolia are only found in this type
	b) Prosopis juliflora – Tamarix aphylla	wadis and adjacent rocky slope, (between 445 and 600 m)		Prosopis juliflora and Phoenix dactylifera	Acacia ehrenbergiana, Anisotes trisulcus, Aerva javanica, Indigofera oblongifolia, Tamarix aphylla, T. arabica, and others.	

Table 3. A matrix of sample sites in the columns (vegetation types) and plant species in the rows (sociological species groups).

Communities						1					1																					2																						_				3			_
Veg. types				а					b									а										b														_	:													а	1				b
Land form	Ω	Ω	S	ъ	S		S	S	S		S	≥	> :	≥ 3	≥ }	≥ }	≥ 3	≥ }	≥ }	≥ }	≥ 3	>	≥	>	≥ .	S	0	0	0	o 0	0	ဟ	S	S	S	S	S	S	S	S	S	S	S	S	S	S	S	S	U.	0	n u	0	0	0	0	o 0	S	S	S	≥	
Altitud (m)	1434	1430	1372			1425		1102	1144	1107		867		832	040	170	020	670	200	550	000	983	01/	603	290	895	246	200	100	643	040	970	890	827	852	828	818	883	812	840	298	743	715	710	700	710	680	629	661	638	617	, 10	500	571	563			222	525	555	
Releve	10	ם מ	0	9	7	7	12	2	4	2	13	15	4 4	1 5	. 4	30	8	24	33	1 -	-	25	ς ;	- S	3 8	3 %	28	35	36	3 2	5 4	2 4	14D	180	gg_	19	22 5	20	21	17b	15b	23	42	25b	27	29	30	24b	28	39b	40b	41h	43	44	54	3 5	34h	310	9 7	5	
Jatr vari	П	1	1	1	1	1			1	1															1																																				
Acac etba	1		1	1	1					1			4		L	L	1	L	L	Ļ	1	1	4	1	1	1	L	L	L	L		4		1	4	4						Ш						L	L	L		L	L	L	L	L	1	1	1	4	
Cadi purp	-	1			4	1		4	1	4	4	4	\perp	+	+	+	+	+	+	+	+	+	+	+	+	+	+	H	+	+	+	+	+	+	4	4	4	4	4			Н	4	_	_	4		L	L	H	\perp	+	+	L	+	+	+	+	4	4	
Sear flex	1			1	1			4	-	-	4	+	+	+	+	+	+	H	H	+	+	+	+	+	+	+	+	H	+	+	+	+	+	+	+	+	+	-	-			Н	-	_	_	_		L	L	H	+	H	+	H	H	+	+	+	+	4	
Cyph digi	-	1	1	+	-	1		-	-	+	-	+	+	+	+	+	+	+	+	+	+	+	+	+	+	+	+	+	+	+	+	+	+	+	+	+	+	-	-	_	_	Н	-	-	-		_	H	H	H	+	+	+	H	+	+	+	+	+	4	
Klei odor Ficu vast	1	+	+	+	+		1	+		1	+	+	+	+	+	+	+	+	+	+	+	+	+	+	+	+	+	+	+	+	+	+	+	+	+	+	+	+	-	Н	-	Н	-	-	-	-	-	H	H	Н	+	+	+	H	+	+	+	+	+		
Comm habe		1	+	+	+	1		1		+	+	+	+	+	+	+	+	+	+	+	+	+	+	+	t	1	+	+	+	+	+	+	+	+	+	+	+	+	-	Н	-	Н	\dashv	-	-	\dashv	-	H	H	Н	+	+	+	H	+	+	+	+	+		
Aloe nieb		+	+	+	+	-1		1	-	1		+	$^{+}$	+	$^{+}$	$^{+}$	$^{+}$	$^{+}$	$^{+}$	$^{+}$	$^{+}$	+	+	$^{+}$	t	٠	$^{+}$	$^{+}$	$^{+}$	t		$^{+}$	+	$^{+}$	+	+	+	+	\exists			Н	\exists	-	\neg	\dashv		Н	Н	Н	t	$^{+}$	$^{+}$	t	$^{+}$	t	$^{+}$	+	+	+	
Puli soma		†	Ť	\dagger	7			1	1	1	1	Ť	†	t	Ť	Ť	t	t	t	t	t	Ť	Ť	†	t	Ť	t	t	t	t		Ť	1	Ť	Ť	\dagger	+	7				Н						Н	Н	t	†	t	t	t	t	t	t	t	t	٦	
Ciss rotu	1	Т	Т	1	\neg	1		1	Ť	1	Ť	Т	T	Т	Т	Т	Т	1	Т	Т	Т	Т	1	1	1	Т	Т	Т	1	1	Ť	1	1		1	1	Т	\neg	1			1	1		\neg	1	1	1	1		1	Т	Т	T	1	Т	Т	Т	Ť	П	
Acalfrut		Т	Ť	T	T	1		T		1	1	Т	Ť	T	T	T	1		1	Ť	T		1	T	T	Т	T	T	T	T				1		T	T	T		1			1							Т	Т	T	T		1	T	T	T	1		
Acac asak	1	1	1	1	1		1	1	1		1	Т	Т	Т	Т	Т	Т	Т	T	Т	Т	1	Т	T	T	Т	Т	Т	1	1	Т	1	Т		1	T	1			1				1		1		1			Т	Т	Т	Г	Т	Т	Т	Т	1		
Grew schw	1	1	1	1	1		1	1																	Ι	1	1		1	1					1					1														L					1		
Zygo yeme	1	1		1	1		1	1	1	1		I				Ĺ	Ĺ	L	L	Ĺ		ſ				1	1	L	T	1					I	1		1	-1	1		П						1	1		Ĺ	Ĺ	Ĺ		Ĺ	Г	T				
Sarc vimi	Н	1	1	4	4	1	1	1		1	1	4	4	1	1	1	1	1	1	1	1	1	4	1	1	1	1	L	1	1	1	4	4	4	4	4	4	4		1		_1			1				1	Ŀ			1	L	1	1	1	1	1		
Aerv java	1	4	4	4	1	4		1		4	1	4	4	+	+	+	+	+	+	+	+	1	4	4	1	1				1	1	+	4	+	4	4	4	4	_	1	-	Ш		1		_	1		-	L		1	1	L	1	+	1	1	1	_	-
Anis tris	\vdash	+	+	+	1	4		1	4	1	1	+	+	+	+	+	+	+	+	+	+	+	+	+	1	+		1	_	1	1	+	1				1	4	1	Н	1							1		H	1	+	+	_			-	1	+	4	
Acac tort	\vdash	+	+	1	-	-		+	1	1	1	+	+	+	+	+	+	+	+	+	+	+	+	+		1			1	H	1	1	1	1	1	1	+	-	1		_	_ 1	1	1	-	1		1	H	H	+		1	1	1	1	1	1	1		
Euph cune Furr parv	+	1	1	1	+	+		1		+	1	+	+	+	+	+	+	+	+	+	+	+	+	+	1	1	1		1		1	+	+	+	+	+	+	1		1		Н	-	1	-	1		1	H	H		1	+	Н	+	+	+	+	1		
iurr parv Ciss quad	\vdash	1	+	1	1	\dashv		\rightarrow	1	1	+	1	+	+	+	+	+	+	+	+	+	+	+	+	÷	+	+	+		1	÷	+	+	+	+	+	+	1	-	1		Н	-	1	1			1	-	H	Ŧ.	1	+	L	1	+	+	+	t	۲	
Acac mell	\Box	+	+		1	+		-1	1	Ť	+	1	$^{+}$	$^{+}$	t	t	t	$^{+}$	$^{+}$	$^{+}$	t	+	+	+	+	+	$^{+}$	†		1	t	1	+	+	1	+	1	+	-	1		1	1	_	-	1	-1		1		t	$^{+}$	$^{+}$	_	1	1	1	+	1	۲	
Ruel gran	\Box	+	t		1	7		7		+	1	+	†	t	t	t	t	t	t	t	t	†	1	\dagger	†	†	t	1	t	1	t	ή	+	†	Ť	\dagger	Ť	+		Ė		H	-1			1		L,	H.	t	t	t	t	1	Ť	1	ή	+	1		
Salv pers	П	\dagger	Ť	Ť	Ť			\forall			t	\dagger	†	Ť	1	1	1	1	Ť	Ť	Ť	\dagger	Ť	\dagger	†	\dagger	Ť	T	Ť	Ť	t	\dagger	1	\dagger	1	\forall					1	Н				1		1		t	T	Ť	Ť	t	Ť	Ť	\dagger	Ť	1		
Comm myrr		j	Ť	j				Ţ		1	1		j		İ	İ	İ	İ	İ	İ		Ť	j	j	Ť	1	1	İ	Ť	T	1	İ		Ť	İ	1			1	1	Ė	1	1	1		1		1		İ		İ	1	1	İ		1	Ť	1		
Fleu viro						1		1	1		1						1			I			I		1				I	I	1			1							1			1								I					I		1		
Comm kata		_[ſ	1	1					Ţ	1	I	T			Ĺ	Ĺ	L	L	Ĺ		T	I			T	Ĺ	L	T	Г		T			1	I	I	I				Ц	1			1	1	1		Ĺ	Ĺ	Ĺ	Ĺ		Ĺ	Г	T	_[1		
Aden obes	1	4	1	4	4	4		4		1	1	4	4	1	1	1	1	1	1	1	1	1	4	1		1			1	1	1	4	4	1	4	4	4	4	4	1	1		4	_	_	4		1	L	L	1	1	1	L	1	1	1	1	1		
Indi spin	1	+	+	4	1	4		4	1	1	1	4	+	+	+	+	+	+	+	+	+	+	4	+	1	1	+	1	1	1	1	+	4	+	4	1	4	4	1		1		_	_	_	_		L	L	L	1	1	+	L	+	+	+	+	1	4	
Dobe glab	\vdash	+	+	1	4	4		4	4	+	+	+	+	+	+	+	+	+	+	+	+	+	+	+	+	+	+	+	+	+	ł	+	1		+	4	1		4	Н		1	4	4	_	1		1	H	H	+	+	+	1	+	+	+	+	+	4	
Sans ehre	1	+	+	+	-	-		+		+	+	+	+	+	+	+	+	+	+	+	+	+	+	+	+	1	+	1	+	1	1	+	1	+	1		+	1			1		1	-	-	-	_	H	H	H	+	+	+	H	1		+	+	+		
Acac hamu	\forall	+	+	+	+	1		\dashv	-	1	+	+	+	+	+	+	+	+	1	+	+	+	1	+	+	1	+	+	1	+	+	+	+	+	+	1	+	1		1		1	-	-	-	1	1	H	1	-	+	+	+	Н	+	+	1	+	+	+	
Grew trico Barl acan	₩	1	+	1	+	-	-	+	1	1	+	+	+	+	╁	╁	+	╁	+	╆	╁	+	1	+	+	-	1	╁	4	╁	1	+	+	+	+	+	+	-1	-1	_	_	Н	-	_	_	-	_	-	Н	۲	╁	╁	╁	t	╁	╁	+	+	+	۲	_
Blep edul	1	1	+	1	+	+		\exists	1	1	1	+	+	+	t	t	t	†	†	t		+	+	+	†		1	†	1	т	1	+	+	+	+	+	+	+		Н		Н			\exists				Н	H	١.	1	t	t	t	Т	+	+	1		
Ficu glum	Ħ	+	Ť	1	1	1	1	7		\forall	1	1	†	T	Ť	Ť	t	Ť	1	Ť	T	†	1	\dagger	†	†		Τ		1	1	+	†	†	+	1	1					Н							Н	t	T		Ť	t	Ť	t	†	T	1		
Comb moll		1	1	1							T		İ	1	Ť	Ť		Ť	Ť	İ			1	j		j	Ť	Ť	Ť	Ť	İ	İ		Ť	Ì	1														İ		İ	Ť	L	Ť	Ť	j	Ť	1		
Euph inar			Ī			1	1	1	1	1	1						Ι					1	I		1						I	İ																						L				1	1		
Comm plum		I	Ţ	_		1				I	Ţ		1	I	Γ	Γ	Γ	Γ	I	Γ	Γ	Ţ	I	I		1	I	I	I	Γ		I	I	I	I	I	I													Г	Г	Γ	I		I	Γ	I	I	I		
Sola inca	1	4	_	_	_	_		1		1	4	_	_	4	1	4	Ļ	1	4	L	4	Ļ	_	_	ļ	1	4	L	Ļ	4	1	_	1	_	_	_	_	_	_			Ш	_			_			_	L	Ļ	1	4	Ŀ	1	4	Ļ	_	1	_	
Zizi spin	\vdash	1	+	4	4	4		4		1	1	1		1		1		1	\perp		1			1	1	+	+	\perp	+	+	1	+	+	+	4	4	4	4	_			Н	4	_	1	_		L	H	H	-	+	+	L	+	+	1	+	1		
icu cord	\vdash	+	+	+	4	1		4	-	+	+	1	1				1	1	1		1			1	1	+	+	+	+	+	ł	+	+	+	+	+	+	4	_			Н	_	_	_	-		H	H	H	+	+	+	L	+	+	+	+	1	4	
icu syco	\vdash	+	+	+	-	-		+	-	+	J	+	1	1				1	1	1	1	1	1		+	+	+	+	+	+	ł	+	+	+	+	+	+	-	-	-	_	Н	-	-	-	-	_	1		H	+	+	+	F	+	+	+	+	+	+	
Calo proc Phoe caes	\Box	+	+	+	+	+		\dashv		+	1	1	+	1	+		1	+	+	+	+		1	1	1	+	+	+	+	+	ł	+	+	+	+	+	+	+	+	Н		Н	+	-	-	-		1	H	H	+	+	+	1	+	+	+	+	+		
Ficu popu	\Box	+	+	+	+	+		+	+	+	+	1	1	1	+	+	1	+	+	+	+	1	1	+	1	+	+	+	$^{+}$	۰	t	+	+	+	+	+	+	+		Н		Н		-	-					H	+	+	+	Н	+	+	+	+	+	+	
Pith dulc	\Box	+	+	+	+	7		\exists		+	t		1	t	t	1	1	1	†	1		Ť	+	\dagger	1	†	t	†	t	t	Ì	t	+	$^{+}$	+	+	+	+				Н								t	t	t	t	L	t	t	†	+	1	1	
Arun dona	П	Ť	Ť	1		T		7		\top	t	1	_	T	Ť		1	Ť	1	Ť	T	Ť	Ť	\dagger	1	\dagger	Ť	T	Ť	Ť	Ť	Ť	T	Ť	Ť	\forall	T					П								T	T	Ť	Ť	t	Ť	Ť	Ť	Ť	1	i	
Tric emet		İ	İ	Ì							Ī			1	İ	1		1		İ		İ	İ	İ	1				Ī		İ	İ		İ	İ															İ		İ		L			İ	İ	1		
latr curc			I								1	1	1	1		1		1											Ι	Ι	I																							L		Ι	I	I	1		
_ept pyro		T	I	I						I	1	T	T	Γ	Γ	Γ	Γ	Γ	Γ	Γ	Г	Τ		1	I	Т	Г	Г	Γ	Г	Γ	I	T	T	I	I	I												1		Г	Γ	Г	Г	Г	Г	Τ	T	1		
icu inge	Ш	Ţ	Ţ	1						_[Ţ	1	Ţ		1		L	L	L	L	L	Ţ	1	Ţ	Ţ	Ţ	L	L	L	L	L	Ţ			1	_[_[Ш						L	L	L	L	L	L	L	L	L	Ţ	Ţ	Ţ		
Acok schi	Ш	1	Ţ	4	_[_[_[1		1	Ţ				L	L	L			L	1	1				L	L	L		1	1		1	1		_[Ц						L	L	L	L					L	L	L	1	_	
Typh domi	Н	1	1	_	_	_		_		4	4	1	4	1	1	1	_		1	1	1	ļ	1	1	╀	1	1	L	1	1	1	1	1	1	_	4	4	_				Ц		_						L	1	1	1	L	1	1	ļ	1	4		
Phoe dact	\sqcup	1	4	4	4	4		4		4	1	1			1	1	1	1	1	1	+	1	4	1	1	1	+	1	1	1	l	4	4	4	4	4	4	4				Ш	_	_		_		L	L	L	-	1	+	L	+	1	1	1	1	1	
Indi oblo	\sqcup	1	4	4	4	4		4	4	4	1	1	_	1	+	+	+	+	+	+	+	1	4	4	1	+	+	+	+	+	1	+	4	+	4	4	4	4	_			Н	_	_	_			H	H	H	+	+	+	L	+	+	1	1	1	4	
Tama aphy	\vdash	+	+	4	4	4		4		-	1	4	1		1			1		+	+	+	+	+	1	+	+	\perp	+	+	1	+	+	+	4	4	4	4	4			Н	4	_	_	_		H	H	H	-	+	+	L	+	+	+	+	1		
Tama arab													1	1		1	1	1	1	1		1		-1	1	-1					1																1							1		1	-1	-1	-	1	

Table 3. Continued

eg. types																								•																																		
	П	_	a			_	+	J	b	_	†	J .				_	` `		٦	J	٦	_	Ų	1			b	J	7	+	Ţ	J									C	J	J	J	Ţ	J	J	J					_	a	J	+		b
Land form		<u>ه</u>								107 20 25 20 25	_										_					_	_	_	_	_			_														_			_	2 0		_	_	_		<u>≥</u>	
	1434	_	_	_	_	1425	_	1102				o ŏ	2 2	840	827	635	617	675	295	396	98	710	900	59(88	808	74	ő	74	64	6	80	82.	82.	828	8	88	81;	84	.98	4	1,1	7 2	3 3	7	000	9	2 00	617	9	662	22.	56.	29	227	52	ဂ္ဂိ	4
	10	n a	0 (0	0 1	. ?	- 5	7 6	2	_	_	5 4	4	16	17	18	98	4	74	32	-	N	52	4	8	8		8 5			\$ {	2 3	4 4	32	100	9				17	125		7 2									43	4	45	2 2	3 2	9 5	1 5	4
Acac laet	\perp	+	+	H	+	+	+	+	+	1	ł	+	H	H	H		Н		-	-	_			4	-	1	+	1	1	1	+	+	+	+	+		1	1	+	+	1	+	+	1	_	_	_	1	$\overline{}$	-	-	Н	+	+	+	+	+	
Jatr spin Bosc arab	Н	+	+	1	1	+	+	+	+	+	1	+	+	H	H	1	Н	Н	\dashv	\dashv	-	Н	Н	+	+	+	+	+	1	1	+	+	+	+	+	1	1	1	+	+		1	+	+	1	1	1	+	1	1	1	1	+	+	+	+	+	
Salt papp	П	†	۲	۰	Ť	Ť	T	T	1	Ť	t	t	t	t										1		1	1	1	T	1	Ť	†				Ť	Ť	1				Ť	†	Ť	†		1	t	t		Ė			T	T	Ť	Ť	
Aerv lana		İ	İ	İ	Ι	İ		I	I	Ι	I	I															1	1	1	1	İ												I	İ	İ	I	İ	İ	Ĺ	Ĺ		1			İ	1	I	
ago indi	Н	4	1	+	+	+	_	4	4	1	L	L	L	L		Ш								4	4	4	4	4	4	1	4	4	4	4	4	4	1	4	4	4	4	4	1	+	+	+	L	1	L	Ļ			4	4	4	4	4	
Grew temb	+	1	+	÷	+	1	+	+	+	+	ł	+	H	H	H	Н	Н				-	Н		+	-	+	+		+	+	+	+	+	+	1	+	1	1	1	+	+	+		+	+	-	1	+	+	₽	H	Н	+	+	+	+	+	
Grew eryt Prem resi	Н	1	$^{+}$	t	t	1	t	+	+	$^{+}$	t	+	t	H	Н		Н		\dashv	\exists	\exists	Н	Н	+	+	+	+	1	+	1	t	+	+	+	+	+	+	+	+	1		+	1	+	+		1	$^{+}$	١,	1	Н	Н	+		+	+	+	
Abru bott			İ	İ	İ	İ			İ	İ	İ	İ	İ															İ	1	1	İ	İ								1				İ	İ	İ	İ	İ		İ					1	1	Ī	
Cymb scho	Н	4	L	1	1	1	1	4	4	1	L	L	L	L										4	_	4	4	4	4	1	4	4	4	4	4	4	4	4	4	4	4	4	1	1	1	1	-	1	L	Ŀ			4	4	4	1	4	
Comm schi	Н	+	+	+	÷	+	+	+	+	+	╀	+	+	-			Н	Н	-	_	_	_		4	4	4	+	+	+	+	+	+	4	-	4	1	1	4	4	+	+	+	+	+	+	+	1	+	+	H	H	Н	4	+	+	4	+	
Sedd arab Sela imbr	Н	+	+	+	+	+	+	+		1	ł	+	H	H	H		Н				-	Н		\dashv	1	1	1	1	1	1	+	+	+	+	+	+	+	+	+	+	+	+	1	+	+	+	+	+	+	╁	Н	\dashv	+	+	+	+	+	
Barl prox	\Box	†	t	t	t	Ť		Ť	Ť	+	t	t	t	t										1		_	1	1	Ť	1	Ť	+			\forall		\forall	\forall					Ť	Ť	Ť	t	t	t	t	t	Н		+		T	t	+	
Comm hele		İ	İ	İ	Ι	İ					L															1			1															I	I			I								1		
ndi arti	Н	+	H	L	+	+	1	+	+	+	L	+	H	L					_	_				4	1	1	4	1	1	1	4	4	4	4	4	4	4	4	4	4	+	4	+	+	+	+	L	+	H	L		Н	4	+	+	4	4	
Aris spec Andr spec	\vdash	+	+	+	+	+	+	+	+	+	ł	+	H	\vdash	H		Н	H	-	-	-	Н	\dashv	\dashv	+	1	+	1	1	1	+	+	+	+	+	+	+	+	+	+	+	+	+	+	+	+	+	+	+	H	Н	\dashv	+	+	+	+	+	
Andr spec Just odoa	\forall	+	t	t	+	+	+	+	$^{+}$	+	t	+	t	+			Н	H			\exists	Н	H	1	+	1	+	1	1	1	$^{+}$	+	+	+	+	+	+	+	+	+	$^{+}$	+	+	+	+	+	t	+	+	t	Н	H	+	+	+	†		
Comm gila		1			İ	İ	Ĺ		İ		1															Ì				1														İ		1	İ								İ	1		
Pros juli	Ц	Ţ	Ļ	Ĺ	ļ	Ţ	Ţ	Ţ	Ţ	Ţ	ľ	Ļ	Ļ	Ļ	L	H		Į		Ī			Ц	J	Ţ	1	_[1	Ţ	ſ	ļ	1	Ţ	4	1	4	1	1	4		1	_	Ţ	Ţ	Ţ	Ļ	Ļ	Ļ	Ļ	F		Ц	1	_[Ţ	1	1	
Acac ehre	H	+	+	+	+	+	╁	+	+	+	+	+	+	-	H	Н	_	4	-	4	4	_	Н	\dashv	4	+	+	+	+	+	+	+	+	+	4	+	4	4	4	+	+	+	+	+	+	+	╀	+	+	╀	H	Н	1	+	+	+	4	-
Dodo visc Sege thea	\forall	1	+	+	+	+	t	+	+	+	t	+	H	H			Н					Н	H	\dashv	+	+	+	+	+	t	+	+	+	+	+	+	+	+	+	+	+	+	+	+	+	+	+	+	+	H		\dashv	+	+	+	+	-	
Barl bisp	П	Ť	Ť	Ť	Ť	1	T	T	T	Ť	Ť	T	T	T										T			T	T	T	T	Ť	T											Ť	Ť	Ť	T	Т	Ť	T	T				Т	T	Ť		
Mayt parv		I	I	I	I	1		I	I	I	I	I														4	1	I	I	I	I	I	I		\Box		\Box	\Box				1	I	I	I	I	I	I	L	I			1	I	I	1		
Pave long	Н	+	H	ł	ł	1	+	+	+	+	Ł	H	H	L	L		Н		_	_	_			4	-	4	4	+	+	+	+	+	4	4	4	4	4	4	4	4	+	+	+	+	+	+	H	+	H	H			4	+	+	+		_
Tare grav Ruel patu	Н	+	+	+	+	+	+	+	1	1	ł	+	+	H	H		Н	Н	-	-	-	Н		+	+	+	+	+	1	+	+	+	+	+	+	+	+	+	+	+	+	+	+	+	+	+	1	+	╁	╁	H	Н	+	+	+	+	-	_
Sedd lati	\Box	+	t	t	t	$^{+}$		$^{+}$		1	t	t	t	H										1			+	+	1	t	+	+	+		+		+	+	+				$^{+}$	$^{+}$	$^{+}$	$^{+}$	t	$^{+}$	†	t			+		+	t	٦	
Senn ital		İ	İ	İ	Ι	İ		I		1	I	I												_			1	I	I	1	İ												I	İ	I	I	İ	İ	Ĺ	Ĺ					İ	1		
Sans fors	ш	4	Ļ	1	4	1	1	4		1	L	L	L	L	L									4	_	4	4	4	4	1	4	1	4	4	4	4	4	4	_	4	4	4	1	1	1	+	L	1	L	L		Ц	4	4	4	4	_	
Ecbo viri	Н	+	+	÷	+	+	+	+		1	ł	1	+	H	H		Н	Н	-	-	-	Н	Н	+	-	+	+	+	+	+	+	+	+	+	+	+	+	+	+	+	+	+	+	+	+	+	H	+	╀	H	H	Н	+	+	+	+		-
Barl tris Delo regi	Н	+	٠	+	t	+	۲	+	+	1	t	+	+	-				Н	_	-	1	_	Н	+	+	+	+	+	+	+	+	+	+	+	+	+	+	+	_	+	+	+	+	+	+	+	٠	+	+	۲	H	Н	+	+	+	+	+	
Pand odor	П	T	T	Ť	Ť	Ť	T	T	T	Ť	Ť	T	T	T						1				T			T	T	T	T	Ť	T											Ť	Ť	Ť	T	Т	Ť	T	T					T	Ť		
Senn occi		I	I	I	Ţ	I		I	I	I	I	1	L							1				_		4	1	Ţ	I	I	Ţ	Ţ	I	4	\Box	4	\Box	\Box			1	1	I	I	Ţ	I	I	I	L	I			1	I	I	1		
Rici comm	Н	+	+	+	+	+	-	+	+	+	H	+	╄	H	H		Н		-	-	1		_	4	4	+	+	+	+	+	+	+	+	+	+	+	+	+	4	+	+	+	+	+	+	+	H	+	╀	╀	H	Н	+	+	+	+	4	_
Baco monn Cony pyro	\vdash	+	+	÷	+	+	+	+	+	+	ł	1	1	H	H	1	Н				-	-		-	+	+	+	+	+	+	+	+	+	+	+	+	+	+	+	+	+	+	+	+	+	+	H	+	+	╁	H	\dashv	+	+	+	+	-	
Senn obtu	\Box	+	t	t	t	t		†	†	†	t	1	1	H		1						Н		1				+	+	t	t	+	+		+		+	+	+				$^{+}$	$^{+}$	$^{+}$	t	t	$^{+}$	†	t					+	t	-	ŀ
icu palm			İ		İ				İ	İ	Ī	_	1																																			İ	İ	İ						1		Ī
Anno squa	Н	4	1	1	1	1	1	4	4	1	L	L	1	1										4	_	4	4	4	4	1	1	4	4	4	4	4	4	4	4	4	4	4	1	1	1	1	L	L	L	L			4	4	4	1		L
Kana lani	Н	+	+	+	+	+	+	+	+	+	ł	+	⊬	H	H	1	Н		-	-	-	Н	Н	+	+	+	+	+	+	+	+	+	+	+	+	+	+	+	+	+	+	+	+	+	+	+	H	+	⊬	H	H	Н	+	+	+	+		ŀ
Vimu laur Berc disc	\forall	+	t	$^{+}$	$^{+}$	+	+	+	$^{+}$	+	t	+	t	+			Н	1	+	+	-	1	H	1	+	+	+	+	+	t	$^{+}$	+	+	+	+	+	+	+	+	+	$^{+}$	+	+	$^{+}$	+	+	+	+	+	t	Н	H	+	+	$^{+}$	†		H
Abut frut			İ		İ		İ		İ		Ť	Ĺ	İ												1			İ		Ť	İ	İ	j								İ			İ			Ĺ			İ				İ	İ	1	_	
Acac nilo	Ц	1	f	Ĺ	Ţ	Ţ	Ţ	Ţ	Ţ	Ţ	I	F	Ĺ	F	Ĺ								Ц	_	1	4	Ţ	Ţ	1	Ţ	Ţ	Ţ	Ţ	Ţ	Ţ	Ţ	Ţ	Ţ	Ţ	Ţ	Ţ	1	Ţ	Ţ	Ţ	Ĺ	Ĺ	F	F	Ĺ	H	Ц	Ţ	1	Ţ	1		Ĺ
Chlo virg	+	+	+	+	+	+	+	+	+	+	ł	+	H	\vdash	H	Н	Н	H	-	-	-	Н	Н	\dashv	1	+	+	+	+	+	+	+	+	+	+	+	+	+	+	+	+	+	+	+	+	+	+	+	+	H	H	Н	+	+	+	+	-	ŀ
Dact scin Tetr spec	+	+	t	$^{+}$	+	+	+	+	+	+	t	t	t		H	Н	Н				-	Н	\forall	1	+	1	+	+	+	1	$^{+}$	+	+	+	+	+	+	+	+	+	$^{+}$	+	+	+	+	+	t	+	+	t		\forall	+	+	+	+	۲	
Puli jaub		İ	İ	İ	İ	İ	İ	İ	İ	İ	İ	İ	İ												j	j		İ	İ	1	İ	İ	j								İ		İ	İ	İ		İ	İ	İ	İ					İ	1		ŀ
ndi arab	Ц	1	ſ	Ĺ	Ţ	Ţ	ſ	Ţ	Ţ	T	I	F	Ĺ	E	Ĺ								Ц	1	J	4	4	1	1	Ţ	Ţ	Ţ	Ţ	Ţ	4	Ţ	4	4	Ţ	4	Ţ	1	Ţ	Ţ	T	Ĺ	Ĺ	F	F	Ĺ	H	Ц	4	1	Ţ	1		
Corc trid	Н	+	+	+	+	+	-	+	+	+	ł	+	H	H	H		Н	Н	-	-	-	H	\dashv	-	+	+	+	+	+	1	+	+	+	+	+	+	+	+	+	+	+	+	+	+	+	+	+	+	+	H	Н	\dashv	+	+	+	+		-
Stip spec Agav sisa	H	+	+	+	╁	+	╁	+	+	+	t	+	╁	+	-	Н	Н	۲	-	4	-	Н	Н	\dashv	4	+	+	+	+	1	+	+	1	+	+	+	+	+	+	+	+	+	+	+	+	+	+	+	╁	╁	H	Н	+	+	+	+	-	
Cada fari		İ	İ		İ	İ	İ		İ		Ī														j			İ		1	İ		Í		1						İ			İ			İ								İ	1		t
ndi spec		Ţ	Ι	Ι	Ţ	Ţ	Ţ	I	I	I	I	Γ	Γ												I			I	1	Ţ	Ţ	I	I	I		I	1				I		I	Ţ	I	Ι	Γ	I		Γ					I	1	1	ľ
Beci fila	\vdash	+	H	+	+	+	+	+	+	+	ł	+	H	H	H	Н	Н				_		Н	4	4	4	+	+	+	1	+	+	4	4	4	4	4	4	4	1	+	+	+	+	+	+	H	+	\vdash	H	H	Н	+	+	+	1	_	ŀ
Pupa lapp	+	+	+	+	+	+	+	+	+	+	+	+	H	\vdash	H		Н		-	-	-	Н	Н	\dashv	+	+	+	+	+	+	+	+	+	+	+	+	+	+	+	1	+	+	+	+	+	+	+	+	+	H	Н	Н	+	+	+	+		
Sals spec Cara spec	\forall	+	t	t	+	+	t	+	+	+	1	$^{+}$	t	H			Н		+	+	\exists	Н	H	1	+	+	+	+	+	1	†	+	+	+	+	+	+	+	+	+	+	+	1	+	+	$^{+}$	t	+	+	t	Н	Н	+	+	$^{+}$	+		ŀ
Euph gara		İ	İ	İ	İ	İ	İ	İ	İ	İ	İ	İ	İ											j	j			İ	İ	İ	İ	İ	j								İ		\rightarrow	1	İ		İ	İ	İ	İ					İ	Í		t
Grew tena	П	Ţ	Ţ	I	Ţ	Ţ	Ţ	Ţ	Ţ	Ţ	I	Γ	Γ	Г											I	П	Ţ	Ţ	Ţ	I	Ţ	Ţ	Ţ	I	Ţ	I	Ţ	Ţ	I	I	Ţ	Ţ	T	Ţ	1	Ţ	Γ	Ţ	Г	Γ		П	I	Ţ	Ţ	Ţ		Ĺ
Cada long	\vdash	+	+	+	+	+	-	+	+	+	-	+	H	H	H		Н		_	_	_	Н	Н	\dashv	4	4	+	+	+	1	+	+	+	+	+	+	+	+	4	+	+	+	+	+	+	+	1	+	+	H	H	Н	+	+	+	1	4	-
Jatr vilo Cada rotu	+	+	+	+	+	+	+	+	+	+	ł	+	H	\vdash			Н				-	Н	\vdash	\dashv	+	+	+	+	+	+	+	+	+	+	+	+	+	+	+	+	+	+	+	+	+	+	+	1	+	H		1	+	+	+	+	Н	
Cass senn	\forall	+	t	t	t	t	t	†	t	†	t	†	t		H	Н	Н				-	Н	\forall	1	+		+	+	+	t	†	\dagger	+	+	+	+	+	+	+	+	†	+	$^{+}$	t	$^{+}$	t	t	+	†	t		1	1	+	+	1	۲	
Comm sp2			Ι	Ī	İ	Ī	Ť		İ		Ť		Ī											T		1		İ		Ť	İ	İ	Ī								Ī			Ī			Ī			Ī					Ť	Ť	Ī	
Comm sp.A	П	T	Ι				1				Г	Т	Г											Т	П	Т	Т	Т	Т	T	Т	T	T	T	T	T	T	T	T	T	Т	Т	1	Т		T		т	T	Т	П	П	Т	Т	Т	Т		

Key: Land form: w= wadi, p= plateau, s= mountain slope, pl= plain

3.2. Plant frequency

The most abundant plant species in the study area with a frequency of more than 19% were the followings: Acacia asak. A. laeta, A. mellifera, A. tortilis, Acalypha fruticosa, Aerva javanica, Anisotes trisulcus, Cissus rotundifolia,, Commiphora myrrha, Cynanchum viminale, Euphorbia cuneata, Ficus sycomorus, Grewia schweinfurthii, Jatropha spinosa, Phoenix dactylifera, Sansevieria ehrenbergii, Ziziphus spina-christi and Zygocarpum yemenense (Fig. 10).

Wadis are characterized by the abundant of *Ficus* sycomorus, *F.* cordata, *Phoenix* dactylifera, *Tamarix* arabica Ziziphus spin-christi, while rocky plateau was abundant by *Acacia etbaica*, *Cissus rotundifolia*, *Jatropha variegate*, *Searsia flexicaulis*, and *Zygocarpum* yemenense. The mountain rocky slopes were abundant

by Acacia tortilis, A. asak, Anisotes trisulcus, Aerva javanica, and Commiphora myrrha (Table 1, Fig. 11).

Widespread plant species in the study area were Acacia asak and A. tortilis, Anisotes trisulcus and Cissus rotundifolia with a significant difference in abundance from landform to another. The frequency percentage of Acacia asak and Cissus rotundifolia remarkably increase from the wadi to the rocky slopes, and then to the plateaus. Variations in frequency percentages can be seen. Some plant species were at high frequencies in one landform and low frequencies or absent in other landforms (Table 1).

The frequency of endemic, near-endemic and regional endemic plant species varies from topography to other. *Zygocarpum yemenense, Jatropha variegate* and *Searsia flexicaulis* are more abundant on the rocky plateau of high altitude areas (Fig. 12).

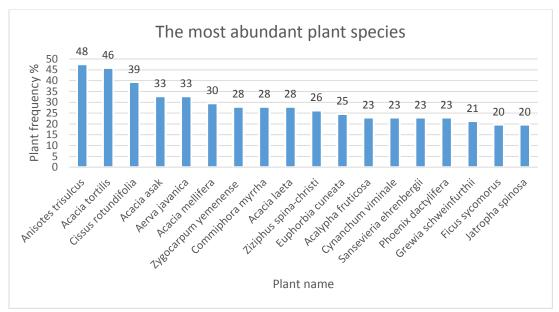


Figure 10. The most abundant plant species in the study area

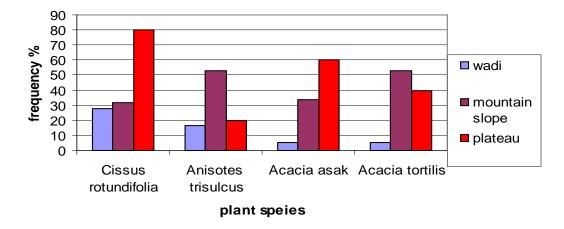


Figure 11. The abundant of focal plant species along the different topographical units.

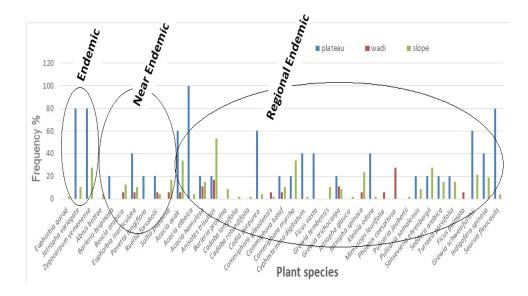


Figure 12. The frequency of endemic, near endemic and regional endemic species in the study area.

3.3. Plant species richness

The richness is a number of species that occur in the sample site, the plant richness is various from landform to other, fig. 13 shows the plant richness in the study area:

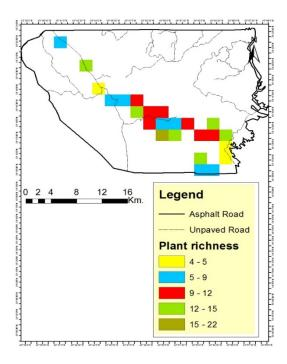


Figure 13. Plant richness per 4 square kilometre.

Few important habitats in Yemen have been already proposed by researchers [26]. Among these habitats the surveyed area, to date, this area has not declared as a protected area.

More than 36 candidate sites have been surveyed and 6 has been declared as nature protected natural habitats in Yemen, these are Utma, Socotra, Huf, J. Bura', north of

Kamran and wetland reserves in Aden [27]. These protected areas fall within IUCN Protected Area Category II, under which the area is to be managed and directed mostly for ecosystem protection and entertainment [28 & 29].

Plant ecology survey such as this study will help the government of Yemen in getting some of the following goals and targets:

Target 1. A comprehensive of identified plant species.

Target 2. An initial evaluation of the preservation status of all recognised flora, at national and international levels.

Target 3. Protection of almost half % of the Most Important Plant Areas (IPAs) for plant biodiversity preservation assured

The out pots of this study will feed directly into the Global Strategy for Plant Conservation (GSPC) process and through the Arabian Plant Specialist Group (APSG).

A significant of endemic and near-endemic of regional and local conservation concern are found in the survey area, these species are:

Abrus botte, Aloe niebuhriana, Barleria bispinosa, Boscia arabica, Euphorbia inarticulate, E. qarad, Jatropha variegate, Pavetta longiflora, Ruellia forsskolii, Saltia papposa, and Zygocarpum yemenense. The frequency percentage of these plants varies from habitat to other, none of these species are abundant in the entire region (Table 2).

A significant of regional endemic and of international conservation concern are found in the survey area, these species are:

EJUA

Acacia asak A. etbaica, A. hamulosa, Anisotes trisulcus, Barleria proxima, Cadaba longifolia, C. rotundifolia, Cadia purpurea, Commiphora gileadensis, C. kataf, C. myrrha, Cyphostemma digitatum, Ficus palmate, F. vasta, Grewia schweinfurthii, G. tembensis, G. trichocarpa, Indigofera spinosa, Jatropha glauca, J. spinosa, Kleinia odora, Mimusops laurifolia, Phoenix caespitose, Pulicaria jaubertii, P. somalensis, Sansevieria ehrenbergii, Searsia flexicaulis, Seddera arabica, and Turraea parvifolia.

The last findings of endemic, near endemic, nationally, regionally and globally threatened species make which fit the adopted criteria for the IPA program in Saudi Arabia, Oman and Yemen [26].

The vegetation of the study area is almost similar to that vegetation and flora of western mountain areas of the Arabian Peninsula and is characterized by woodland and shrubland dominated by Acacia spp. – Commiphora spp. Community [12, 30-32]. Vegetation community 1 that is found on high altitude areas holds an important flora of regional and international conservation concerns, with low plant diversity and vegetation cover, besides that vegetation community 1 is characterized by high inhabitants and settlements. Vegetation communities 2 & 3 which occupied the middle and low altitude of rocky mountain slopes areas are characterized by high plant diversity, dense vegetation cover, rich wadis, and low inhabitants with few settlements. Remarkable endemic and near-endemic plant species such as Abrus bottae, Boscia arabica, Euphorbia garad, and Saltia papposa, are limited to this habitat, but as scattered and as low frequency.

Vegetation communities 2 and 3 are more appropriate to be a protected area than vegetation community 1.

4. Conclusion

- The study area characterized by two different natural ecosystems, both ecosystems are located within the western mountains of the Arabian Peninsula.
- One represents the habitat of moderate to relatively high elevation area, with an altitude higher than 1000 m (vegetation community 1) and the second represents the habitat of low elevation areas with an altitude less than 1000 m (vegetation communities 2 and 3).
- The vegetation of the study area is almost similar to that vegetation and flora of western mountain areas of the Arabian Peninsula.
- Vegetation community 1 that is found on high altitude areas holds an important flora of regional and international conservation concerns, with low plant diversity and vegetation cover, besides that vegetation community 1 is characterized by high inhabitants and settlements.
- Vegetation communities 2 & 3 which occupied the middle and low altitude of rocky mountain slopes areas are characterized by high plant diversity, dense vegetation cover, rich wadis, and low inhabitants with few settlements. Remarkable endemic and near-endemic plant species such as Abrus bottae, Boscia arabica, Euphorbia qarad, and Saltia papposa, are limited to this habitat, but as scattered and as low frequency.
- Vegetation communities 2 and 3 are more appropriate to be a protected area than vegetation community 1.




Plate 1. Endemic to Yemen: A. Euphorbia qarad; B. Jatropha variegate; C. Zygocarpum yemenense




Plate 2. Endemic to Arabian Peninsula: A. Abrus bottae; B. Barleria bispinosa; C. Boscia arabica; D. Euphorbia inarticulate; E. Pavetta longiflora; F. Ruellia forsskolii; G. Saltia papposa




Plate 3. Regional endemic: A. Acacia etbaica; B. Barleria proxima; C. Commiphora kataf;
D. Ficus palmate; E. Ficus vasta; F. Grewia schweinfurthii; G. Grewia tembensis; H. Grewia trichocarpa;
I. Indigofera spinosa

Acknowledgments

we would like to express my gratefulness to the Sustainable Natural Resoures Management Programme (SNRMP) for the financing of this study. Especial thanks to Mr. Ali Abdulbari Al-Adimi, the previous head of SNRMP, the staff of EPA, in particular, Abdul Hakim Rajeh, and Afrah, Abu Ghanem and of Agricultural Research & Extension Authority (AREA), Taiz for their encouragement support and help.

References

[1] OECD, (2003). Agriculture and Biodiversity: Developing Indicators for Policy Analysis. Organization for Economic Co-operation and Development pp. 280.

https://books.google.com.sa/books/about/Agriculture and Biodiversity Developing.html?id=5 uCnC Yf6v4C&redir_esc=y

- [2] Al Khulaidi, A. A. (2006). Environmental and human determinates of vegetation distribution in the Hadhramaut region, Republic of Yemen. PhD thesis submitted to University of Edinburgh. 397 pp.
- [3] Moore, G. & Tymowski, W. (2004). Explanatory Guide to the International Treaty on Plant Genetic Resources for Food and Agriculture. IUCN. https://www.iucn.org/content/explanatory-guide-international-treaty-plant-genetic-resources-food-and-agriculture-0
- [4] Spellerberg, I. F. (1992). Evaluation and Assessment for Conservation: Ecological Guidelines for Determining Priorities for nature conservation Series: Vol. 4, pp 280. Chapman and Hall, London. https://www.springer.com/gp/book/978940105016 6
- [5] Knight, A. T., Smith, R. J., Cowling, R. M., Desmet, P. G., Faith, D. P., Ferrier, S. Gelderblom, C. M. Grantham, H., Lombard, M.T., Maze, K., Jeanne L. Nel, Parrish, J.D., Pence, G.Q.K., Possingham, H.P., Reyers, B., Rouget, M., Roux, D., & Wilson, K.A. (2007). Improving the Key Biodiversity Areas approach for effective conservation planning. BioScience 57: 256–261.
- [6] Margules, C. R. & Pressey, R. L. (2000). Systematic conservation planning. Nature 405: 243–253.
- [7] CEPF (2012). Ecosystem Profile: Eastern Afromontane Biodiversity Hotspot. Washington D.C.. Pp 268. Available at: https://www.cepf.net/
- [8] Westinga, E. & Thalen, D.C. (1980). A survey and problem analysis of the rangelands in the Rada district. Arnhem: ILACO. https://research.utwente.nl/en/publications/a-survey-and-problem-analysis-of-the-rangelands-in-the-rada-distr
- [9] Enright, N.J., & Nunez, M. A., (2013). The Braun-Blanquet reviews in Plant Ecology: in honour of our founding editor, Josias Braun-Blanquet. Plant Ecology Plant Ecology 214(12):1-2.
- [10] Van der, M. (1975). The Braun-Blanquet approach in perspective. Plant Ecology 30(3):213-219.
- [11] Zonneveld, I.S., Van Gils, H. & Thalen, D.C. (1979). Aspects of the ITC approach to vegetation survey. Documents phytosociologiques. Vol. IV. https://research.utwente.nl/en/publications/aspects-of-the-itc-approach-to-vegetation-survey

- [12] Al-Khulaidi, A. A. (2018). Main vegetation types of the Wadi Rijaf, Jabal Bura' protected area, Yemen, Albaha University Journal of Basic and Applied Sciences, 2(1), 21-31.
- [13] Werger, M. J. A. (1974). On concepts and techniques applied in the Ziirich-Montpellier method of vegetation survey. Bothalia 11, 3: 309-323
- [14] Daubenmire, R.F. (1968). Plant communities: A textbook of plant synecology. Harper and Row, New York. 300 pp. https://science.sciencemag.org/content/162/3854/656
- [15] Mueller-Dombois, D. & Ellenberg, H. (1974). Aims and methods of vegetation ecology. John Wiley and Sons, New York. 547 p. https://www.researchgate.net/publication/25946695 2_Aims_and_methods_of_vegetation_ecology
- [16] Zohary, M. (1973) Geobotanical Foundations of the Middle East. Vol. 1-2, Gustav Fischer Verlag Press, Stuttgart, Swets & Zeitlinger, Amsterdam. https://eunis.eea.europa.eu/references/821
- [17] White, F. (1983). The vegetation of Africa. A descriptive memoir to accompany the Unesco/Aetfat/UNSO vegetation map of Africa. UNESCO, Paris. https://unesdoc.unesco.org/ark:/48223/pf0000058054
- [18] Mallon, D.P. (2011). Global hotspots in the Arabian Peninsula. Biodiversity Conservation in the Arabian Peninsula Zoology in the Middle East, 54 (3), 13-20.
- [19] Edwards, S., Tadesse, M., Sebsebe, D. and Hedberg, I. (eds.) (2000). Flora of Ethiopia and Eritrea, Volume 2, Part 1, Magnoliaceae to Flacourliaceae. Addis Ababa and Uppsala, Sweden. pp. 532.
- [20] Hedberg, I. & Edwards, S. (eds.) (1989). Flora of Ethiopia, Vol. 3, Pittosporaceae-Araliaceae. Addis Ababa, Asmara and Uppsala, Sweden. pp 660.
- [21] Thulin, M., 1993. Flora of Somalia. Vol. 1, Royal Botanic Gardens, Kew, 493 pp.
- [22] Thulin, M., 1995. Flora of Somalia. Vol. 4, Royal Botanic Gardens, Kew, 298 pp.
- [23] Thulin, M., 1999. Flora of Somalia. Vol. 2, Royal Botanic Gardens, Kew, 303 pp.

- [24] Thulin, M., 2006. Flora of Somalia. Vol. 3, Royal Botanic Gardens, Kew, 626 pp.
- [25] Wood. J.R.I. (1997). A Handbook of the Yemen Flora. Royal Botanic Gardens, Kew. UK. pp 434.
- [26] Al Abbasi, T.M., Al-Farhan, A., AL-Khulaidi, A., Hall, M., Llewellyn, O.A., Miller, A. G. & Patzelt, A. (2010). Important Plant Areas in the Arabian Peninsula. EDINBURGH JOURNAL OF BOTANY 67 (1): 25–35.
- [27] SNRMP & UNDP (2014). Natural Protected area in Yemen. Sustainable Natural Resources Management Project and United Nations Development Programme.

 http://ye.chm-cbd.net/management-and-conservation/protected-area/lmhmyt-ltby-y-fy-lymn.pdf
- [28] IUCN, (2007). Defining Protected Areas. An international conference in Almeria, Spain,. https://portals.iucn.org/library/sites/library/files/documents/2008-106.pdf

- [29] IUCN & EUROPARC (2000). Guidelines for Protected Area Management Categories Interpretation and Application in Europe. Grafenau: EUROPARC. https://www.iucn.org/content/guidelines-protected-area-management-categories-europe-0
- [30] Al-Aklabi, A. Al-Khulaidi, A. A., Hussain, A. and Al-Sagher, N., (2016). Main vegetation types and plant species diversity along an altitudinal gradient of Al Baha region, Saudi Arabia. Saudi Journal of Biological Sciences, 23, 687–697.
- [31] Al-Khulaidi, A. A. (2013). Flora of Yemen. The Sustainable Natural Resource, Management Project (SNRMP II), EPA and UNDP, Republic of Yemen, 266 pp. .
- [32] Al-Khulaidi, A. A., Al-Hammadi, A. and Khaleela. N. (2018). Species composition and floristic diversity of west Taiz, Yemen. IJBPAS, 7(4): 461-479.

مقالة بحثية

حصر الأنواع النباتية الطبيعية في المناطق النباتية الهامة في شبه الجزيرة العربية: بنى عمر، محافظة تعز، الجمهورية اليمنية

3 عبد الولى أحمد الخليدي 1 و 2 عبد الحبيب مهيوب القدسي و عثمان سعد سعيد الحوشبي

1 قسم علوم الحياة، كلية العلوم والآداب، جامعة الباحة، المملكة العربية السعودية

2 هيئة البحوث الزراعية، اليمن

3 قسم علوم الحياة، كلية العلوم، جامعة عدن، اليمن

* الباحث الممثل: عبد الولى أحمد الخليدي؛ البريد الالكتروني: abdulwali20@gmail.com

استلم في: 18 أغسطس 2020 / قبل في: 22 سبتمبر 2020 / نشر في: 30 سبتمبر 2020

الملخص

تقع منطقة الدراسة على الجبال الجنوبية الغربية للجمهورية اليمنية، وتتميز بمناخ جاف وشبه جاف مع ارتفاع في درجات الحرارة وانخفاض في معدل هطول الأمطار السنوية. تهدف هذه الدراسة إلى استكشاف أنواع النباتات الطبيعية في إحدى المناطق الهامة نباتيا في شبه الجزيرة العربية وتقييم امكانية أن تصبح منطقة محمية. تم إجراء 61 عينة دراسية بحيث تغطي كل المواقع البيئية المختلفة للمنطقة. تم تسجيل 135 نوعًا من النباتات، 3 أنواع نباتية يقتصر تواجدها على اليمن (متوطنة) و 7 شبه مستوطنة يمند تواجدها الى مناطق اخرى من الجزيرة العربية وشرق افريقيا. كشفت الدراسة أيضًا ثلاثة مجتمعات نباتية تندرج تحتها 7 و 29 متوطنة اقليميا حيث يقتصر تواجدها على الجزيرة العربية وشرق افريقيا. كشفت الدراسة أيضًا ثلاثة مجتمعات نباتية تندرج تحتها 7 انماط نباتية (طرز نباتية). شوهدت النباتات التالية: الأثب Ficus cordata والخنس (سقم) F. sycomorus و الاثل Tamarix aphylla والمض 2ygocarpum والبكا Jatropha variegate والبكا Anisotes trisulcus والمض ويوسود المض 2ygocarpum على المنحررات والهضاب الصخرية.

الكلمات الرئيسية: بني عمر ، نباتات متوطنة، المناطق النباتية الهامة، تعز ، اليمن، غطاء نباتي.