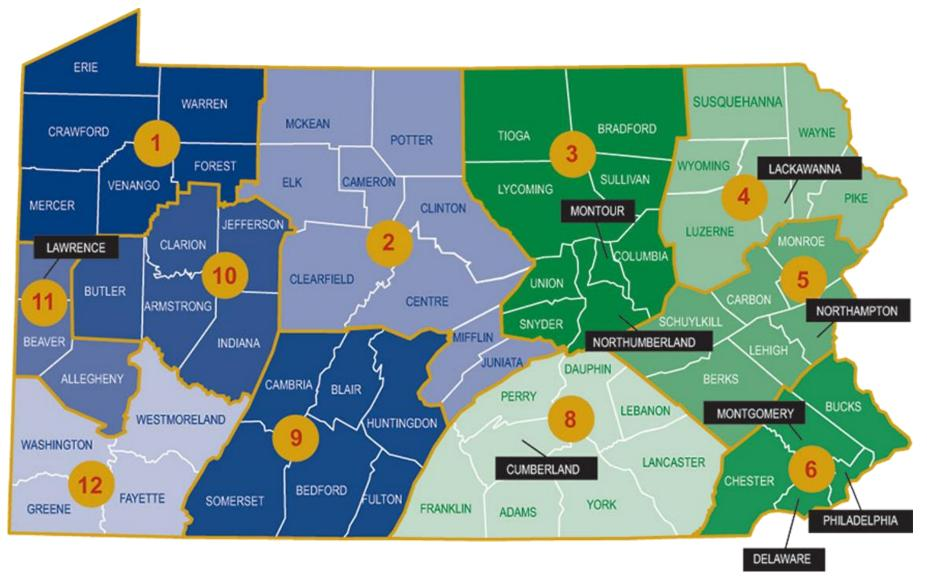
# ENGINEERING DISTRICT 12-0 2023 CONSTRUCTION PROJECTS

WILLIAM L. BEAUMARIAGE, P.E., ADE-C MARCH 1, 2023



# PENNDOT DISTRICT MAP





#### **PENNDOT DISTRICT 12**





William L. Beaumariage, P.E. Assistant District Executive- Construction



Construction Engineer



Construction Engineer Darin



Structure Control



Assistant E. Duvall

Materials Russell Duda, MM2



**Finals Unit** Mandy Fike



Nadra Humphrey, P.E.



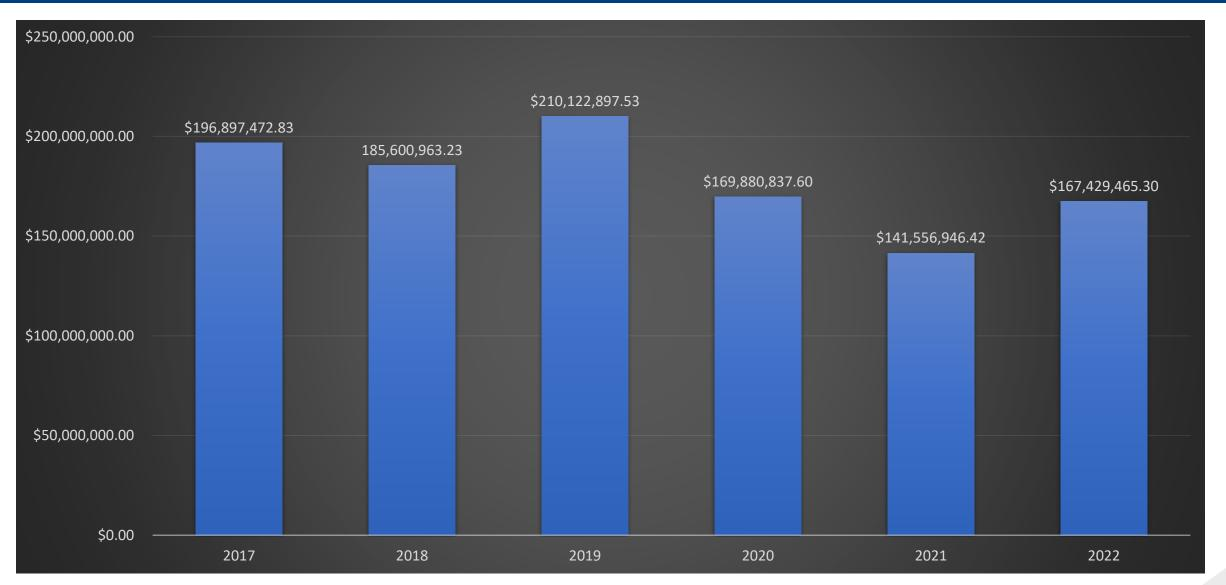
Clerical Staff Jordan Kenneally, **Clerical Assistant 3** 

# **DISTRICT 12 LETTING HISTORY**



1

#### **CONTRACT ESTIMATE PAYMENTS PER YEAR**





# **DEPARTMENT FORCE BRIDGES**





# **DEPARTMENT FORCE BRIDGES**

- Fayette County
- ECMS: 88878
- SR 4001-B10
- Let Date: 09/01/2023

SR 4001 over Rush Run 0050 - DFB

- Greene County
- ECMS: 79362
- SR 3013-N20
- Let Date: 04/01/2023

SR 3013 ov Br Pursley Ck – 0240 - DFB

- Westmoreland County
- ECMS: 105416
- SR 3010-B10
- Let Date: 09/01/2023

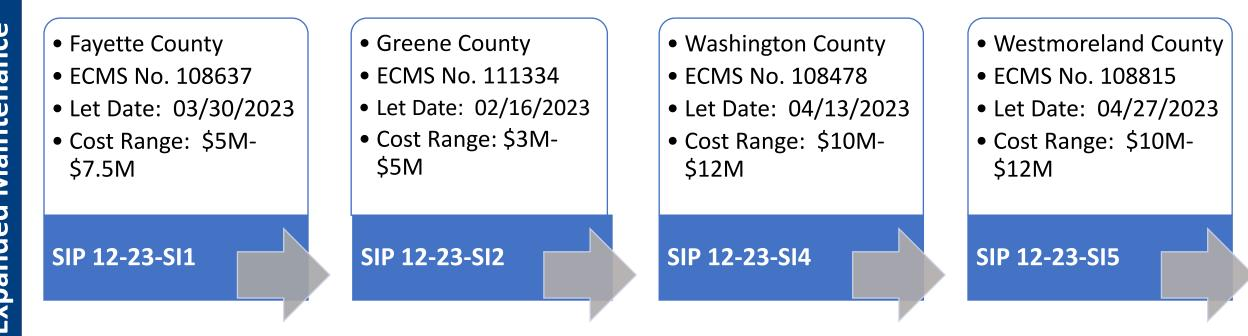
SR 3010 over Br Sewickley Creek - DFB

- Fayette County
- ECMS: 105820
- SR 1019-A20
- Let Date: 09/28/2023

SR 1019 over Breakneck Run - DFB

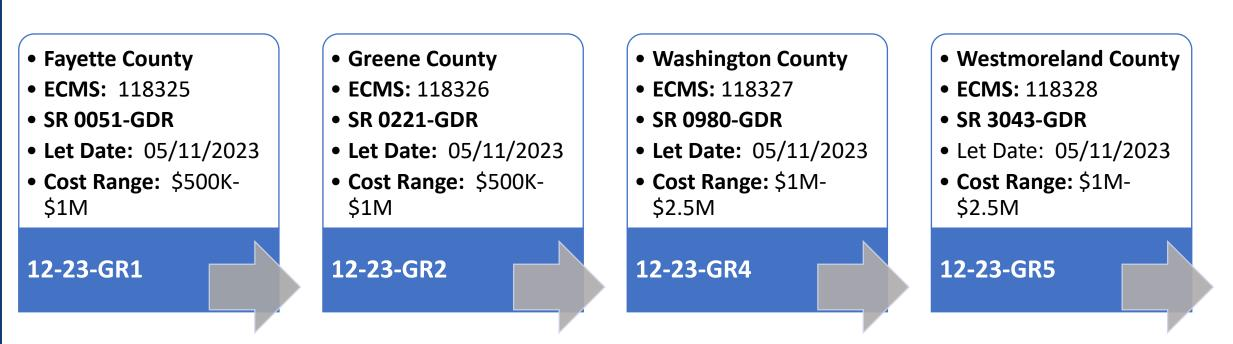


#### **SURFACE IMPROVEMENT PROJECT**



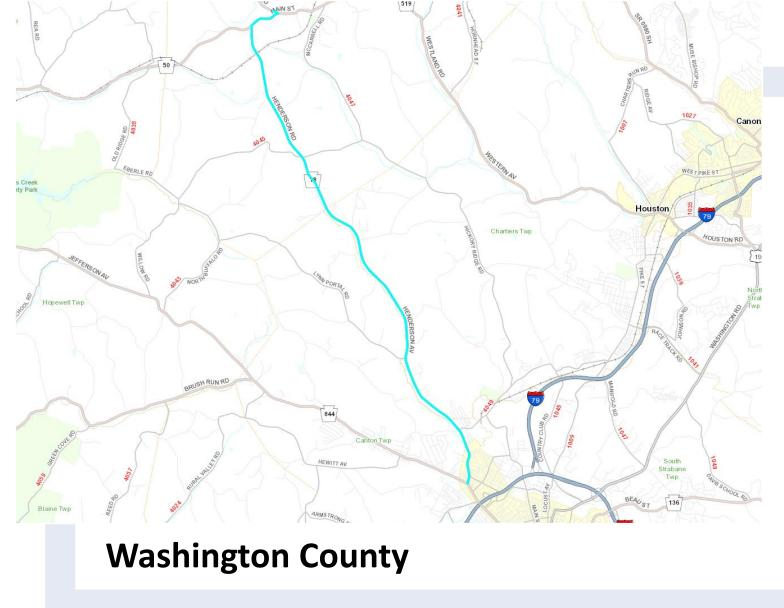


# **DISTRICT GUIDERAIL PROJECTS**



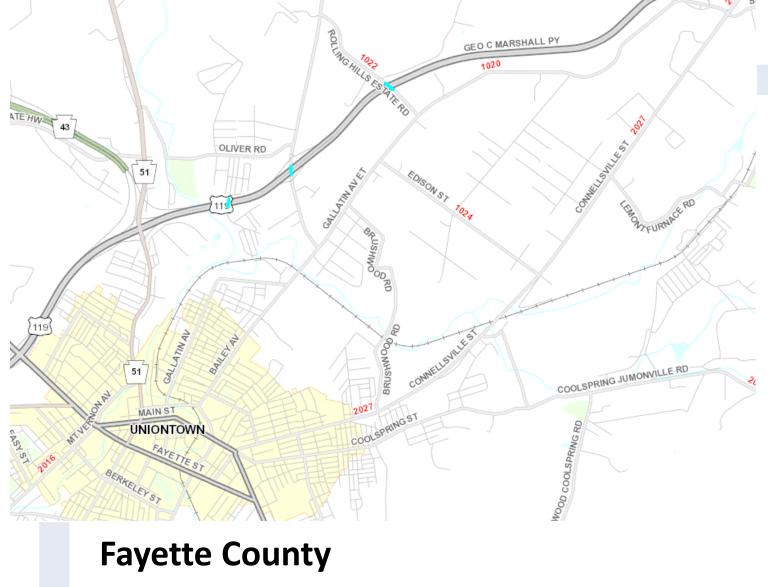


#### PA 18: PA 844 TO PA 50



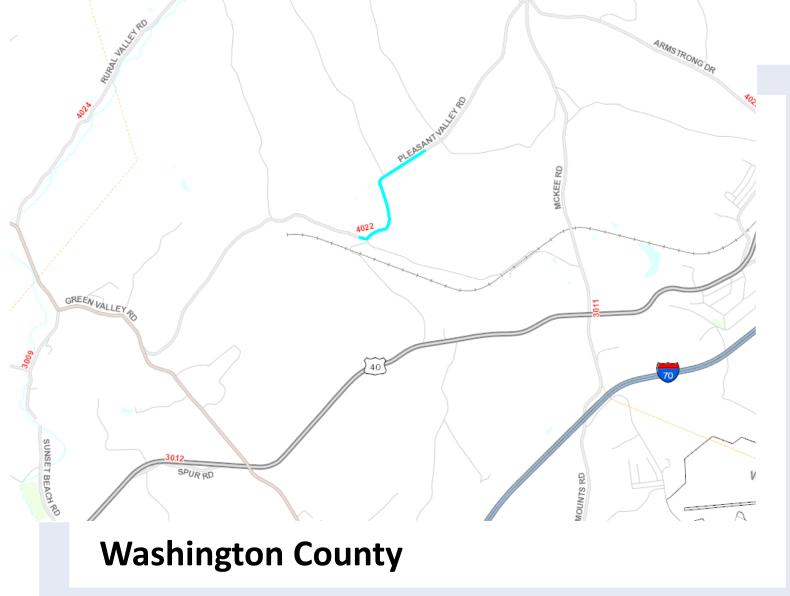
**ECMS:** 110065 SR 18-22R Let Date: 03/02/2023 Cost Range: \$6M - \$8M Scope of Work: milling and resurfacing, concrete reconstruction at the SR 18/SR 50 intersection, traffic signal replacement at the intersection with SR 4020 (Oak Grove Road) and North Hewitt Avenue and updating the drainage, guide rail, signing and pavement marking as well as other miscellaneous construction.

#### **2023 BRIDGE DECK PRESERVATION**



**ECMS:** 116690 **SR 40-11M** Let Date: 03/23/2023 Cost Range: \$2M - \$3M Scope of Work: Install latex-concrete overlays after performing hydrodemolition, as well as other various repairs including approach slabs, concrete repairs, and other miscellaneous construction.

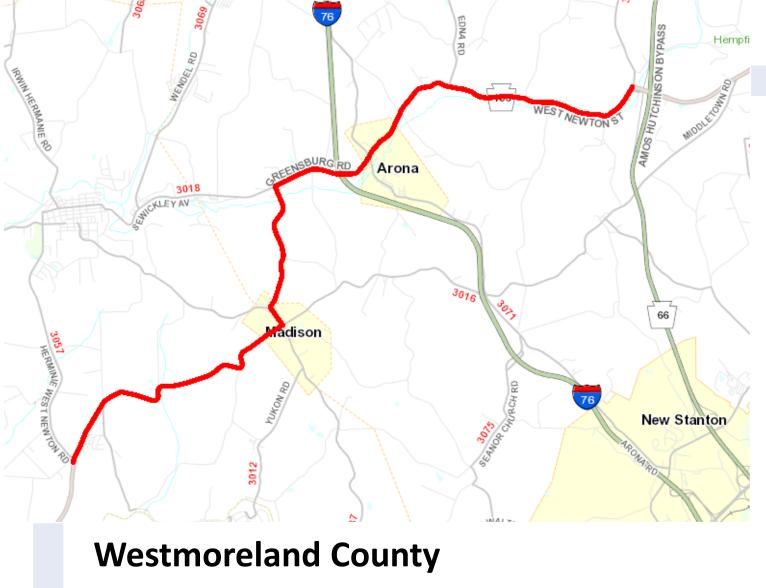
# SR 4022 OV BR BUFFALO CREEK



**ECMS:** 30709 **SR 40-11M** Let Date: 03/30/2023 **Cost Range:** \$1M - \$2M **Scope of Work:** Replacement of the bridge that carries S.R. 4022 (Pleasant Valley Road) over a Branch of Buffalo Creek. Also included will be roadway approach work, drainage upgrades, guide rail upgrades, signing and pavement marking upgrades, and other miscellaneous construction.

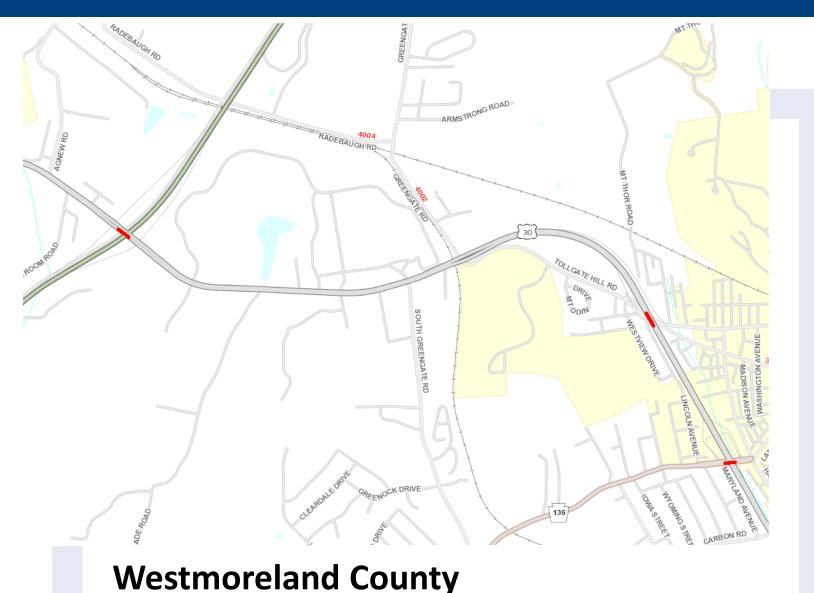


#### PA 136 PAVEMENT PRESERVATION



**ECMS:** 116186 SR 136-31R Let Date: 03/30/2023 **Cost Range:** \$7M - \$9M Scope of Work: Base repair, milling, resurfacing, drainage, guide rail, tree trimming, delineation and signing and other miscellaneous construction.

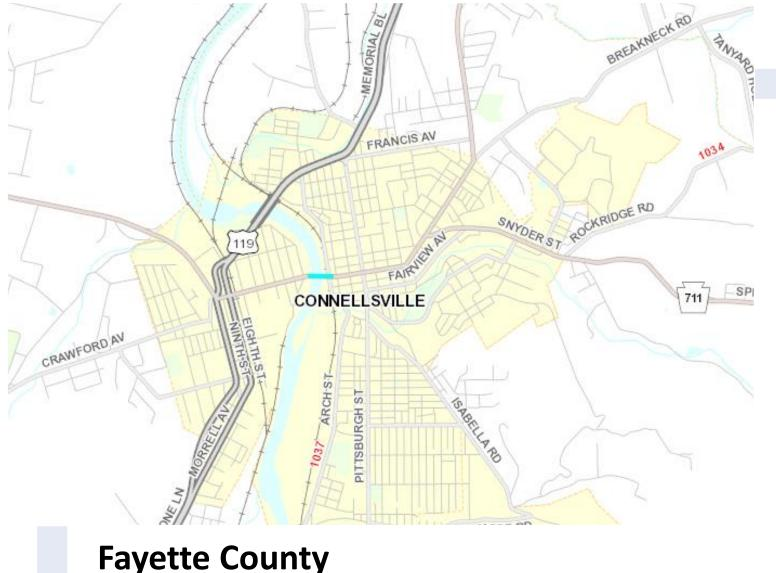
#### **US 30 OVER PA TURNPIKE EDAM PRESERVATION**



**ECMS:** 116501 **SR 30-30R** Let Date: 03/30/2023 Cost Range: \$1M -\$2M **Scope of Work: Replacing compression** seals and expansion dams that are worn, damaged and leaking.



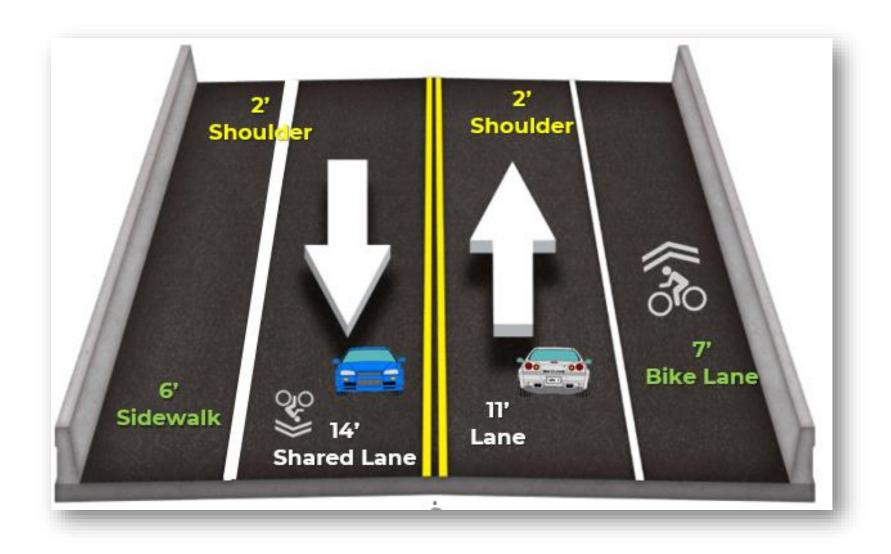
# PA 711 CRAWFORD AVE BRIDGE



**ECMS:** 74342 SR 711-06M Let Date: 04/13/2023 Cost Range: \$9M - \$11M **Scope of Work: Superstructure** replacement of the SR 0711 bridge carrying SR 0711, Crawford Avenue over the Youghiogheny River and other miscellaneous construction

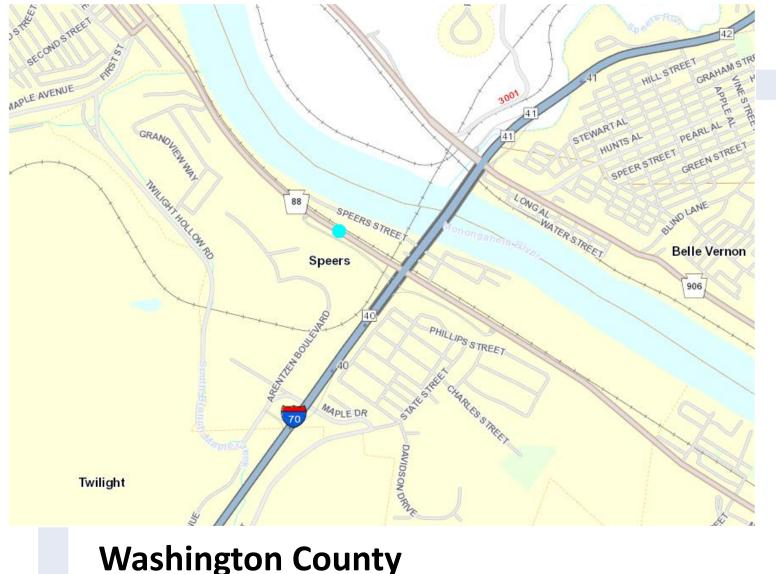


# PA 711 CRAWFORD AVE BRIDGE



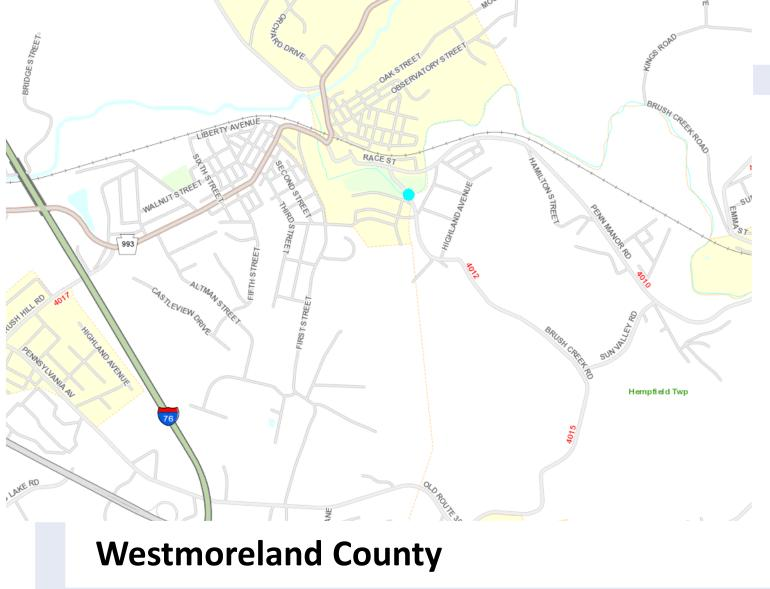


#### PA 88 OVER TRIB MON RIVER



**ECMS:** 76050 SR 88-S10 Let Date: 04/13/2023 Cost Range: \$1M - \$2M Scope of Work: Lining the structure with a pre-fabricated metal pipe arch and grouting the surrounding annular spaces. The existing downstream wingwalls will be replaced with a concrete U-Channel and the upstream walls will be modified to incorporate a trash rack. Traffic impacts will be minimal, as the existing two-lanes on SR 88 will be maintained, only shifted onto the shoulders of SR 88.

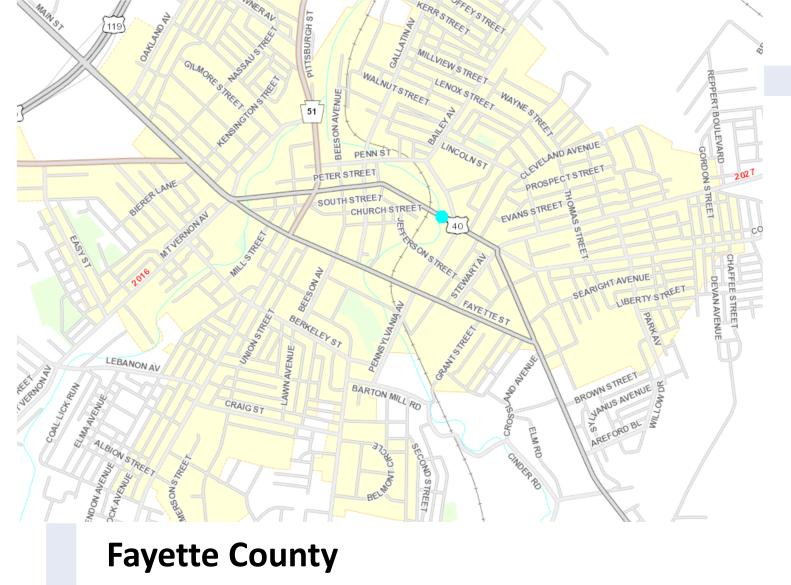
# **SR 4012 OVER BRUSH CREEK**



**ECMS:** 81960 SR 4012-A10 Let Date: 04/13/2023 **Cost Range:** \$2M - \$3M Scope of Work: Replacement of the bridge that carries S.R. 4012 (Brush Creek Road) over Brush Creek. Also included will be roadway approach work, drainage upgrades, guide rail upgrades, signing and pavement marking upgrades, and other miscellaneous construction



## **SR 2040 OVER REDSTONE CK**



**ECMS:** 93507 SR 2040-B10 Let Date: 04/13/2023 Cost Range: \$4M - \$6M Scope of Work: Replacement of the existing structure carrying SR 2040 over Redstone Creek with a precast concrete arch culvert, Redstone Creek realignment, creation of a floodplain, demolition of two buildings, constructing a temporary runaround, and other miscellaneous construction.

#### **D12 INTERSECTION WARNING SIGNS (HSIP)**

# istrictwide

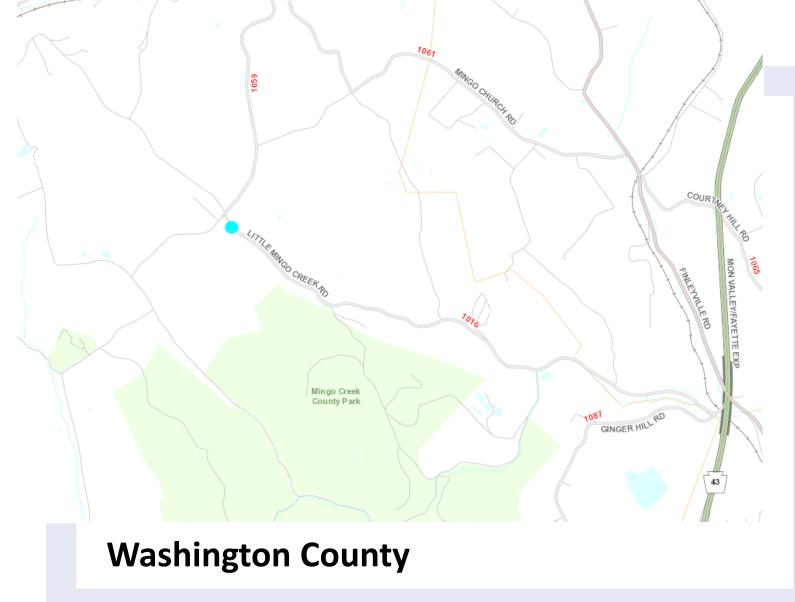
PENNDC

#### • ECMS: 118001 SR 51-Q10

- Let Date: 04/13/2023
- **Cost Range:** \$100K-\$500K

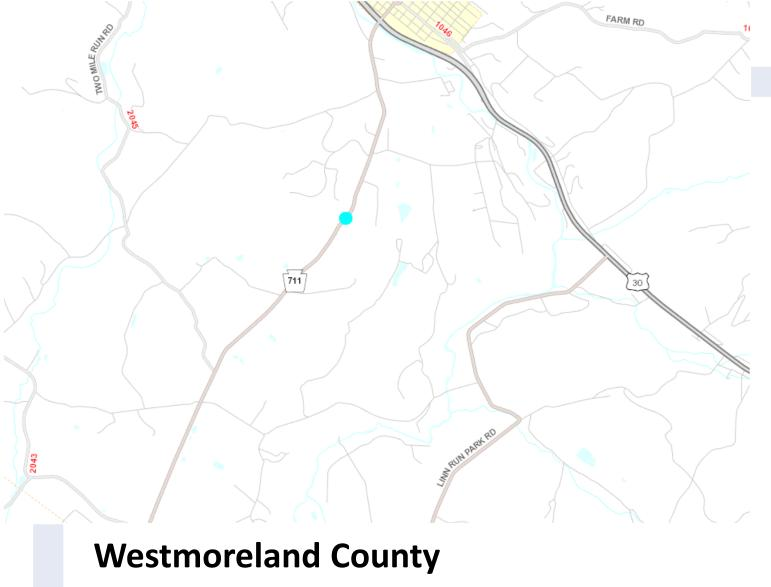
• Scope of Work: This project is to identify and install intersection warning signs, distance placards, and roadway name signs at identified non-controlled intersection on the Network Screening List Districtwide.

#### SR 1016 OV BR MINGO CR



**ECMS:** 31152 SR 1016-A20 Let Date: 04/27/2023 Cost Range: \$1M - \$2M Scope of Work: Replacement of the bridge that carries S.R. 1016 (Little Mingo Road) over a branch of Mingo Creek. Also included will be roadway approach work, drainage upgrades, guide rail upgrades, signing and pavement marking upgrades, and other miscellaneous construction.

#### **KOFFER RUN BRIDGE**



**ECMS:** 31818 SR 711-M10 Let Date: 04/27/2023 **Cost Range:** \$1M - \$2M Scope of Work: Replacement of the existing structure carrying SR 711 over Tributary to Loyalhanna Creek with a 72" reinforced concrete pipe, approximately 200' of stream enclosure with a 72" concrete pipe, three 8' inlet boxes, minor approach work, and other miscellaneous construction.

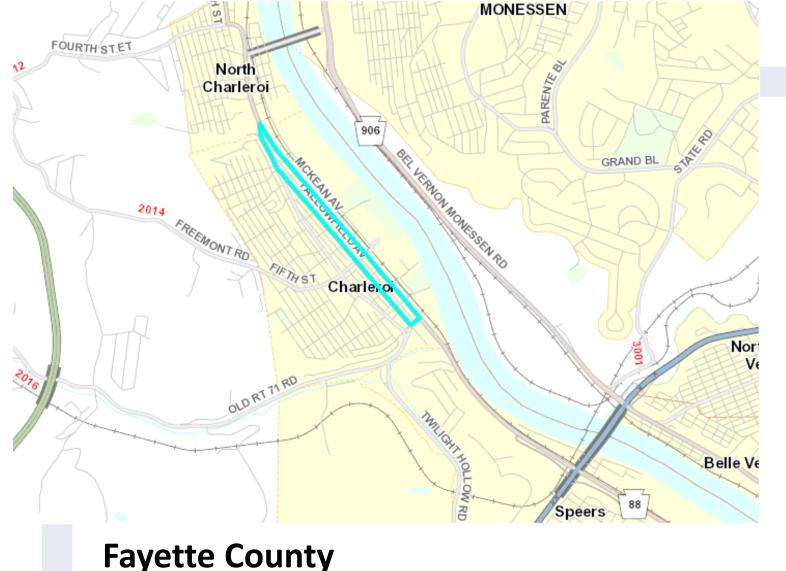
# **2023 – EDAM PRESERVATION**

# County ayette

ENNDC

- ECMS: 116500 SR 40-13M
- Let Date: 04/27/2023
- Cost Range: \$1M-\$2M
- Scope of Work: Includes various joint replacements and related work on several bridge on Routes 40, 70 and other SRs throughout the district.

#### PA 88 CHARLEROI CMAQ



**ECMS:** 110399 / 110401 **SR 88-SE5** Let Date: 06/08/2023 **Cost Range:** \$4M - \$6M Scope of Work: The replacement of 11 existing traffic signals along S.R. 0088 (McKean Avenue and Fallowfield Avenue), the removal of 4 existing traffic signals along S.R. 0088 (McKean Avenue and Fallowfield Avenue), updating ADA ramps, sidewalks, curbs, pavement markings, and signs along with other miscellaneous construction



#### **12-23-RPM**



• ECMS: 116235 SR 40-RPM

- Let Date: 06/08/2023
- Cost Range: \$500K-\$1M

 Scope of Work: Installing raised pavement markers on various routes in Fayette, Greene, Washington and Westmoreland Counties.

#### **I-70 ARNOLD CITY INTERCHANGE**



ECMS: 88508 SR 70-D10 Let Date: 07/13/2023 Cost Range: \$70M - \$85M

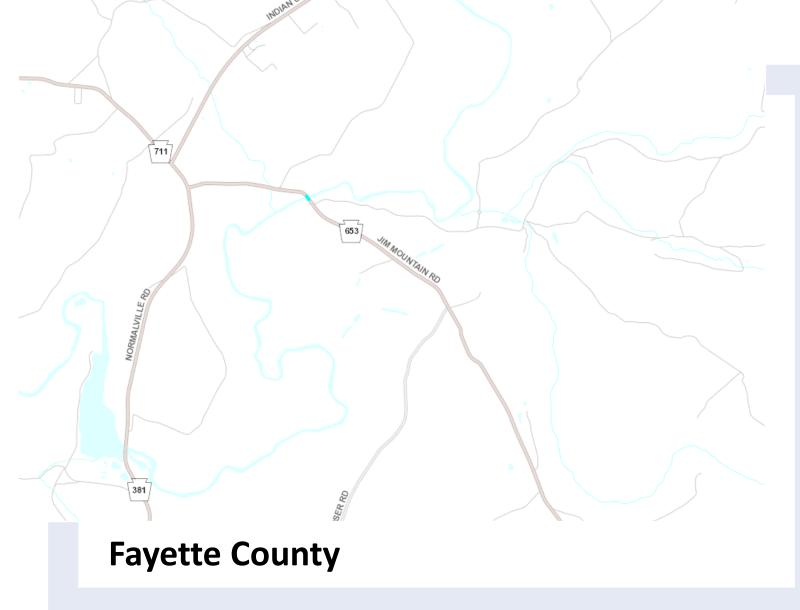
**Scope of Work:** The project involves improvements to the existing I-70 mainline and the Arnold City Interchange (i.e., Exit 44) in Rostraver Township, Westmoreland County. The project will also include the replacement of two bridges that cross over I-70, the SR 3011 (Indian Hill Road) bridge and the SR 3017 (Crawford Lane) bridge. The project length is approximately 1.9 miles and extends from the I-70 bridge over the Wheeling and Lake Erie Railroad (i.e., western terminus) to a point approximately 1.4 miles east of the Arnold City Interchange.

#### US 40 / PA 281 TURN LANE UPGRADES (HSIP)



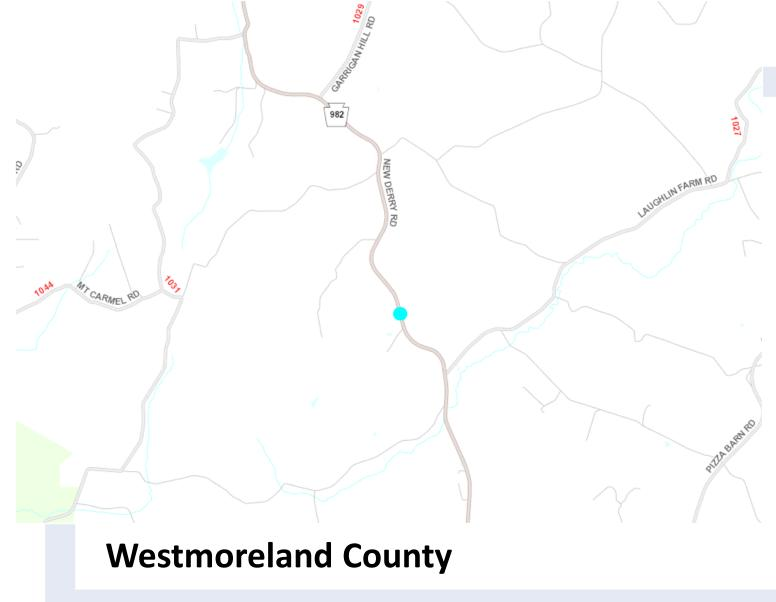
- ECMS: 118002 SR 40-J10
- Let Date: 07/13/2023
- Cost Range: \$500K-\$1M
- Scope of Work: Adding turn lanes at 2 separate intersections. It will also include updating existing signage, adding new signage, and paint markings for the new turn lanes added with-in both corridors.

### PA 653 OVER INDIAN CREEK



ECMS: 113781 SR 653-01M Let Date: 07/27/2023 **Cost Range:** \$2M - \$3M Scope of Work: This is a Superstructure Replacement project for the structure on SR 0653-01M a new Two Span Simple Composite I-Beam bridge carrying SR 0653 over Indian Creek. This project is the removal and replacement of the existing superstructure and reconstruction of portions of existing substructure and other miscellaneous construction.

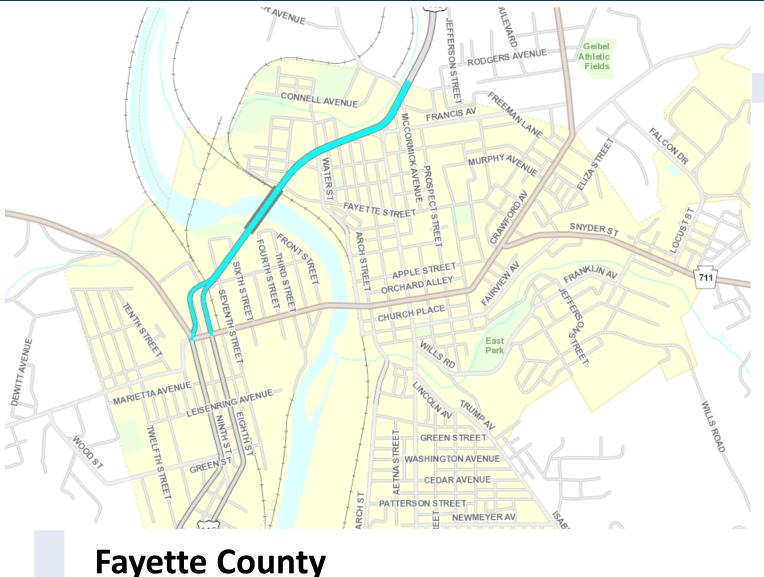
#### PA 982 OV STONY RUN



ECMS: 98860 SR 982-X10 Let Date: 08/10/2023 **Cost Range:** \$1M - \$2M Scope of Work: The project consists of the replacement of the existing SR 0982, Section X10 bridge over Unnamed Tributary to Stony Run in Derry Township, Westmoreland County. The existing structure is a single-span concrete slab bridge supported on full-height stone abutments with a normal clear span of approximately 7'-0" and a curb-to-curb width of

23'-0".

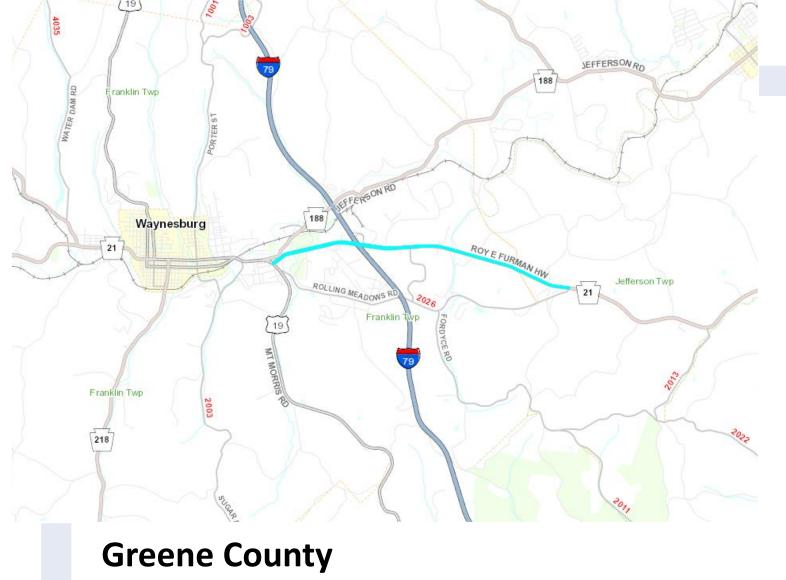
# **US 119 CONNELLSVILLE CMAQ**



ECMS: 110402 SR 119-SE4 Let Date: 08/10/2023 **Cost Range:** \$1M - \$2M Scope of Work: Full replacement of two (2) existing traffic signals, and upgrades to four (4) existing traffic signals including sidewalk and ADA curb ramp replacement as well as updating the pavement marking and signs.



#### PA 21 EAST OF WAYNESBURG

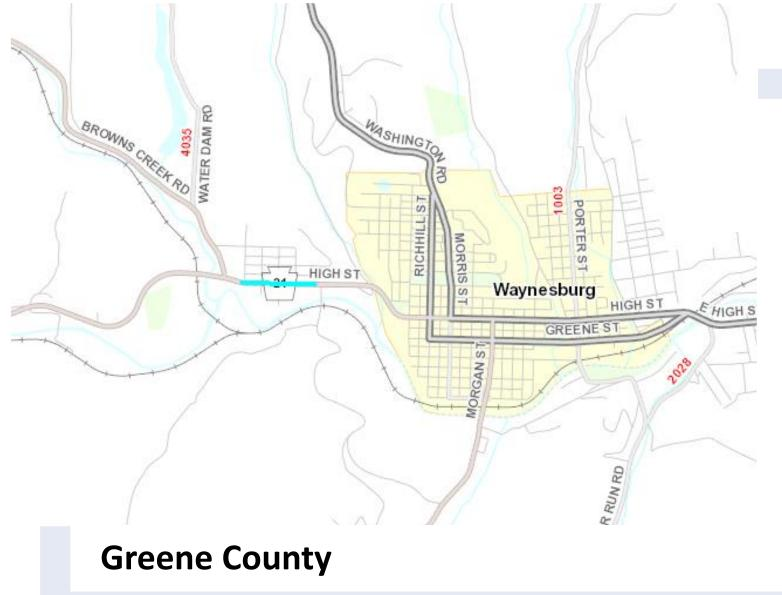


#### ECMS: 117441 SR 21-19R Let Date: 08/24/2023 Cost Range: \$4M - \$6M

Scope of Work: The project will consist of three separate routes, SR 0021, SR 2002, and SR 2009 situated in various municipalities in Greene County. SR 0021 will be broken into two arears the first beginning at segment 0380 offset 0000, segment 0381 offset 0000 ending at the Rolling Meadows Road at segment 0440 offset 3807 for approximately 3.5 miles. The scope of work will include concrete patching, base repair, milling and resurfacing, diamond grinding, possible signal upgrade (will be coordinated with the traffic unit), if any structures exist within the limits the bridge unit will consulted to see if any preservation work will be done, replacing guide rail to current standards, potential tree trimming, upgrade ADA ramps or install ADA ramps if needed, rpms, delineation and signing.

The second portion of SR 0021 will from Rolling Meadows Road segment 0380 offset 0000, segment 0381 offset 0000) to the Greene County/Fayette County line. From a needs study include any low cost improvements which may include the following removing passing zone, signing, pavement markings, removing obstacles within sight distance that are within legal right of way.

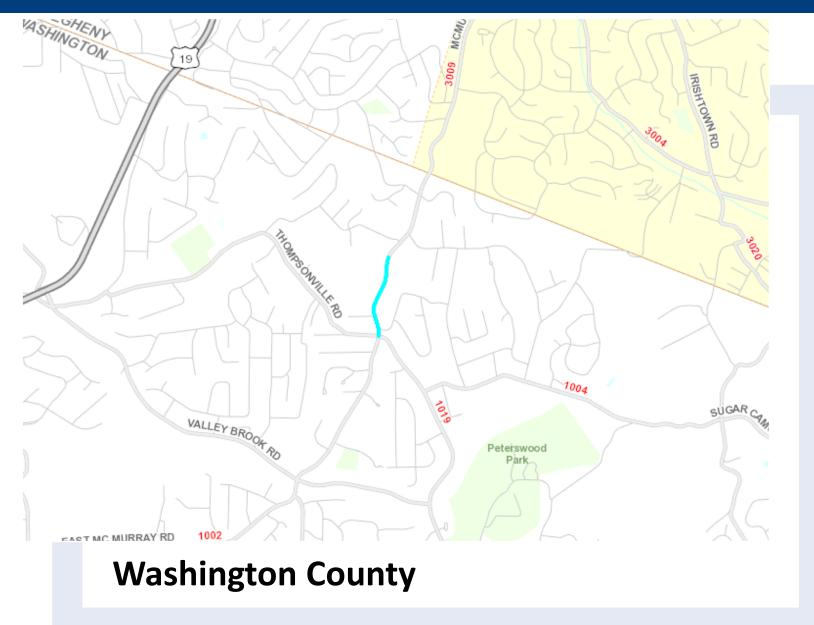
#### PA 18 / PA 21 SAFETY IMPROVEMENTS



ECMS: 118003 SR 21-0 Let Date: 10/05/2023 **Cost Range:** \$2M - \$3M Scope of Work: This is a safety project on SR 21 in Waynesburg to install a center turn lane in a corridor that is currently a 2-lane, 2-way roadway with many driveways and intersections.



#### **BEBOUT RD / E. MCMURRAY RD INTERSECTION**



ECMS: 109025 SR 1002-F10 Let Date: 10/19/2023 Cost Range: \$3M - \$5M

Scope of Work: This project consists of the reconstruction of the East McMurray/Bebout Rd. intersection which includes widening of SR 1002 (East McMurray Rd.) to include northbound and southbound left-turn lanes with a minor alignment shift, and widening of SR 1019 (Bebout Rd.) to include a westbound right-turn lane in Peters Township, Washington County. Local road Bittersweet Circle will be slightly realigned to the east. ADA compliant crosswalks will be provided across Bebout Rd. and across the eastern side of the intersection on East McMurry Rd.

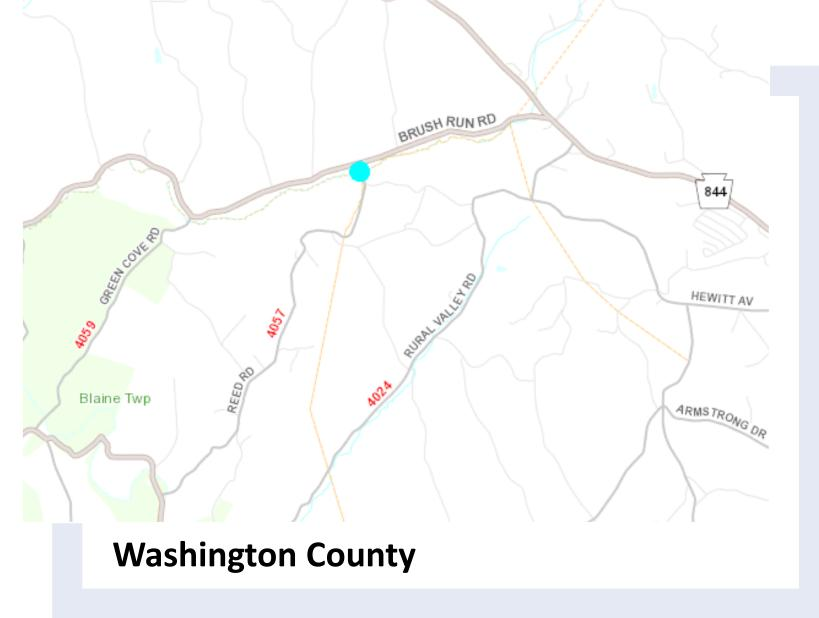
#### PA 201 / PA 217 FLASHING BEACON 2021 (HSIP)

# County ayette

PENNDC

ECMS: 118000 SR 201-B10
Let Date: 10/19/2023
Cost Range: \$100K-\$500K
Scope of Work: Placing flashing warning signals at 2 separate intersections. It will also include advanced warning signs for the new signals.

## **SR 4057 OVER BRUSH RUN**

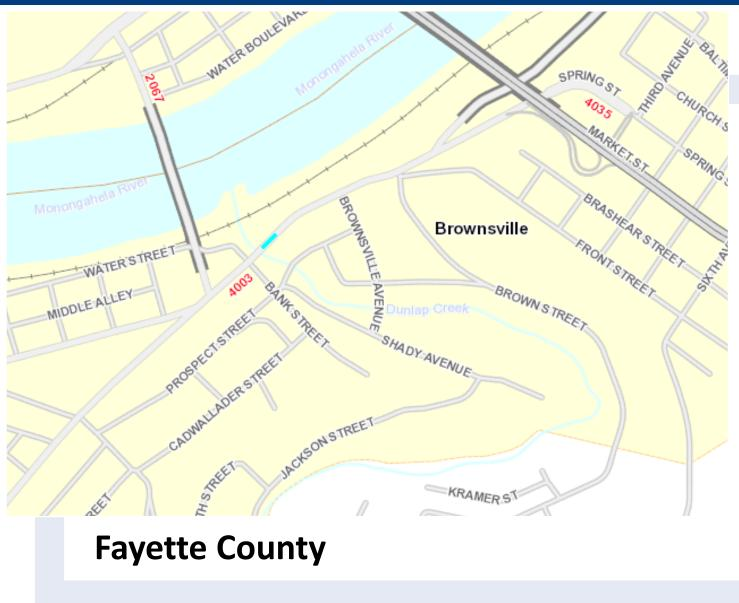


ECMS: 89052 SR 4057-D10 Let Date: 12/14/2023 Cost Range: \$1M - \$2M

**Scope of Work:** Replacement of the SR 4057 Bridge over Brush Run with a single span prestressed concrete spread box beam bridge with integral abutments. Also included is minor approach roadway work that will widen the existing roadway to accommodate 3' shoulders. Due to the widening, the northeastern embankment will be lined with rock to avoid relocating a stream. A mill and overlay will extend to the intersection with SR 331. Limits of work are from Segment 0070 Offset 2118 to Segment 0070 Offset 2666 in Buffalo and Hopewell Townships, Washington County.



#### **CAST IRON BRIDGE**



#### ECMS: 74344 SR 4003-03M Let Date: 12/14/2023 Cost Range: \$8M - \$10M

Scope of Work: The project is designed as a sensitive rehabilitation of the historic bridge structure that will remove later encumbrances and restore views of the bridge, while ensuring its continued structural integrity, stability, and soundness. In addition to the bridge rehabilitation, the project will include the installation of a new mid-block crossing and a pedestrian bridge for pedestrian safety and accessibility. The mid-block crossing will include yield ahead pavement markings, pedestrian crossing signs / placards, and crosswalk ahead signage in advance of the midblock crossing. The new pedestrian bridge will be located on the upstream side of the roadway structure so that the mid-block crossing will provide direct access to the pedestrian bridge. Share the road signs and sharrows will be included on Market Street to accommodate bicycles; there will also be signs for cyclists to dismount on both ends of the pedestrian bridge.

# **CONSTRUCTION MAPS**

HOME

**STEP ONE:** Follow this link **https://gis.penndot.gov/paprojects/PAProjects.aspx** 

**STEP TWO:** Click "Construction Projects"

**STEP THREE:** Click "View Projects"

#### Road & Bridge Project Construction >>

FOUR & TWELVE YEAR PLANS BRIDGE CONDITIONS

pennsylvania DEPARTMENT OF TRANSPORTATIO

View

Projects

CONTACT

ABOUT

View Construction Project Map

ransportation Construction Projects

Welcome to the Construction Project website, designed to provide you with an informational portal for learning about and viewing current projects on Pennsylvania's roads and bridges this construction season.

The Construction Project application is a web-based GIS mapping application and the application projects that are currently or will be active in 2023. This application allows you to map and obtain information on roadwork projects in your community. For project details such as planned traffic impacts or detours, check the applicable district's news announcements.

For travel information, visit www.511PA.com or call 5-1-1. 511PA is Pennsylvania's official travel information service which provides travelers with reliable, current traffic and weather information, as well as links to other transportation services.

©2023 Pennsylvania Department of Transportation



#### Thank you



825 N. Gallatin Avenue Extension P.O. Box 459 Uniontown, PA 15401

724-415-1026



WBEAUMARIA@pa.gov

WILLIAM L. BEAUMARIAGE, P.E., ADE-C



#### **FOLLOW PENNDOT**



#### www.PennDOT.pa.gov



0

#### www.DMV.pa.gov



PennsylvaniaDepartmentofTransportation



PennDOTSec

PennDOTSec

PennsylvaniaDOT

/company/PennDOT

PennsylvaniaDOT

