

Final Assessment

CEPF Investment in the Eastern Afromontane Biodiversity Hotspot

September 2012 - March 2020

Table of Contents

1.	I	NTRODUCTION	4
2.	C	EPF NICHE AND STRATEGY FOR INVESTMENT	5
3.	R	EGIONAL IMPLEMENTATION TEAM	8
3	3.2.	RIT Structure	9
4.	I	MPACT SUMMARY	11
5.	I	MPLEMENTATION	12
5	5.2.	COLLABORATION WITH CEPF DONORS AND OTHER FUNDERS RESOURCE ALLOCATION PORTFOLIO INVESTMENT BY STRATEGIC DIRECTION	14
6.	B	IODIVERSITY CONSERVATION RESULTS	19
ϵ	5.2.	GLOBALLY THREATENED SPECIES AND CEPF PRIORITY SPECIES. KEY BIODIVERSITY AREAS. Biological Prioritization of KBAs. Creation, Expansion, and Improved Management of Protected Areas. Improved Management of Production Landscapes KBAS Under Improved Management CORRIDORS	24 31 32 35
7.	C	IVIL SOCIETY STRENGTHENING RESULTS	40
7	7.2.	Types of Organizations Supported	41
8.	Н	UMAN WELL-BEING RESULTS	47
8	3.2.	Communities Benefiting	48
9.	E	NABLING CONDITIONS RESULTS	53
ç	9.2. 9.3.	POLICIES SUPPORTING BIODIVERSITY CONSERVATION COMPANIES ADOPTING BIODIVERSITY-FRIENDLY PRACTICES PARTNERSHIPS AND NETWORKS LEVERAGING ADDITIONAL RESOURCES	57 57
10	. 0	THER IMPACTS	59
11	. P	ROGRESS TOWARD LONG-TERM CONSERVATION GOALS	62
12	. LI	ESSONS FROM THE PORTFOLIO	63
1	2.2	L. GRANTEE-REPORTED LESSONS	64
13	. Fl	UTURE DIRECTIONS AND CONCLUSIONS	67
		Annex 1. Summary Figures Annex 2. Update on Progress Toward Targets in the Portfolio Logical Framework Annex 3. Contributions to the CEPF Global Indicators	75 81 82

Annex 6. Protected Area Management Effectiveness Tracking Tool (METT) Baseline Scores Generated	Due
to CEPF Grantees	94
Annex 7. Leverage Data for Applicable Grants	95
Annex 8. Progress Toward Long Term-Goals	
Annex 9. List of all communications materials, videos, films, photos, stories, articles produced	101
, , , , , , , , , , , , , , , , , , , ,	

1. Introduction

This report assesses achievement of the goals established in the Eastern Afromontane Biodiversity Hotspot (EAM) Ecosystem Profile and summarizes lessons from the grant portfolio over the period of September 2012 to March 2020. The findings are drawn from the experience, project reports, and deliverables generated by civil society groups implementing CEPF grants. This report builds upon previous Annual Portfolio Overviews and the Mid-Term Assessment of 2015.

The Eastern Afromontane Biodiversity Hotspot—which stretches over an arc of widely scattered but biogeographically similar mountains, covering an area of more than 1 million square kilometers and running over a straight-line distance of more than 4,000 kilometers—is remarkable for both its high level of biological diversity and the life-sustaining systems it maintains for millions of people. Characterized by a series of montane "islands" (including the highest peaks in Africa and Arabia) and extensive plateaus, the hotspot is home to several ecoregions, including the East African Montane forests, Southern Rift Montane Forest-Grassland mosaic, the Albertine Rift and the Ethiopian Upper Montane Forests, Woodlands, Bushlands and Grasslands, as well as the ecoregions of the Southern Montane "islands" in Malawi, Zimbabwe, Zambia and Mozambique. The result is a region suitable for a wide range of vegetation types, with an estimated 7,600 plant species, of which at least 2,350 are endemic to the region.



Figure 1. Map of the Eastern Afromontane Region

The hotspot covers 15 countries, from north to south: Saudi Arabia, Yemen, Eritrea, Ethiopia, South Sudan, Kenya, Uganda, the Democratic Republic of the Congo, Rwanda, Burundi, Tanzania, Zambia, Malawi, Mozambique and Zimbabwe. Overlaying the countries and ecoregions allows conceptualization of the hotspot as five units from north to south: the Arabian Peninsula, the Ethiopian Highlands, the Albertine Rift, the Eastern Arc Mountains, (including the Kenyan and northern Tanzanian volcanic mountains), and the Southern Highlands (including the Northern Lake Niassa Mountain Complex).

The challenge for CEPF in the region was one of sheer geographic breadth and diversity of the socio-political landscape. Grant-making took place in 14 of the countries in the hotspot – all except Saudi Arabia, which was not eligible. Over the seven years of implementation, grantees operated in English, French, Arabic, Amharic, kiSwahili, and Portuguese. The countries, themselves, have very different economic outlooks and very different operating environments for civil society. The issue for CEPF and its regional implementation team (RIT) was always to create a grants program that was more than the sum of its parts.

CEPF grant-making in the region formally began in September 2012 and continued through the conclusion of the RIT grant in March 2020.

2. CEPF Niche and Strategy for Investment

In 2011, the ecosystem profile team, consisting of experts from BirdLife International and Conservation International, consulted more than 200 stakeholders from civil society, government, and donor organizations to gather and synthesize data on biodiversity, socioeconomic context, institutional context, climate change, ecosystem services, and ongoing and planned conservation investments in the hotspot countries. This team identified 261 terrestrial KBAs, 49 freshwater KBAs, and 14 corridors, which include representative elements of the hotspot's 2,350 endemic plant species, 157 endemic bird species, 90 endemic reptile species, 100 endemic mammal species, 100 endemic amphibian species, and 181 globally threatened freshwater fish species.

To match the level of funding available from CEPF with a concomitant geographic scope, CEPF and the consulted stakeholders prioritized 37 terrestrial sites, 10 freshwater sites, and eight corridors. The terrestrial sites represent 5.5 million hectares, equivalent to 18 percent of the total area of KBAs or 5.5 percent of the total surface of the hotspot. Prioritization was based on the number of globally threatened species, presence of threatened habitat types, resilience to climate change, status of protection, provision of ecosystem services, threats, and opportunities for conservation action. Prioritization was also given to areas with smaller funding streams.

The ecosystem profile defined CEPF's niche as supporting civil society to apply innovative approaches to conservation in under-capacitated and underfunded protected areas, Key Biodiversity Areas, and corridors, thereby enabling changes in policy and building resilience in the region's ecosystems and economy to sustain biodiversity. This was expressed via four strategic directions that each had an initial allocation of funding.

Table 1. Strategic Directions, Investment Priorities and Funding Allocation per Ecosystem Profile

Strategic Direction	Investment Priority	Funding
1. Mainstream biodiversity into wider development policies, plans and projects to deliver the co-benefits of conservation, improved local livelihoods and economic development in priority corridors.	1.1 Enhance civil society efforts to develop and implement local government and community-level planning processes to mainstream biodiversity conservation, and leverage donor and project funding for livelihood activities that explicitly address causes of environmental degradation in and around priority KBAs in priority corridors. 1.2 Promote civil society efforts and mechanisms to mainstream biodiversity conservation into national development policies and plans, and into territorial planning in priority corridors and countries. 1.3 Support civil society to build positive relationships with the private sector to develop sustainable, long-term economic activities that will benefit biodiversity and reduce poverty in priority corridors.	\$3,200,000
2. Improve the protection and management of the KBA network throughout the hotspot.	2.1 Increase the protection status (via creation or expansion of protected areas) and/or develop, update and implement management plans for terrestrial priority KBAs. 2.2 Support the role of civil society organizations in the application of site safeguard policies and procedures including the strengthening of environmental impact assessment implementation to address ongoing and emerging threats to priority KBAs, including freshwater KBAs. 2.3 Advance the identification and prioritization of KBAs in Africa and the Arabian Peninsula.	\$2,800,000
3. Initiate and support sustainable financing and related actions for the conservation of priority KBAs and corridors.	3.1 Support civil society organizations to develop forest carbon partnerships and projects that advance biodiversity conservation in priority KBAs in Africa. 3.2 Support civil society organizations to develop partnerships and projects for non-carbon PES schemes and other market mechanisms in priority KBAs in Africa, in particular priority freshwater KBAs that influence freshwater biodiversity, livelihoods and health. 3.3 Support training for civil society organizations in fundraising and project management, including civil society at all levels, especially with respect to emerging opportunities for sustainable financing for biodiversity conservation and ecosystem management in Africa. 3.4 Support the institutional development of civil society organizations in Eritrea, South Sudan and Yemen, and their role in the conservation of KBAs in their respective countries.	\$2,300,000
4. Provide strategic leadership and effective coordination of CEPF investment through a regional implementation team (RIT).	 4.1 Build a broad constituency of civil society groups working across institutional and political boundaries toward achieving the shared conservation goals described in the ecosystem profile. 4.2. Act as a liaison unit for relevant networks throughout the Eastern Afromontane Hotspot to harmonize investments and direct new funding to priority issues and sites. 	\$1,500,000 \$9,800,000

The CEPF Donor Council formally approved the ecosystem profile in January 2012 with a five-year investment period set to begin with the engagement of the RIT. BirdLife International led a bidding consortium that the Donor Council selected with an initial engagement of September 2012 through August 2017.

In August 2015, the Secretariat and RIT conducted a <u>Mid-Term Assessment</u> which generated the following recommendations:

- Actively solicit grants for Strategic Direction 3, particularly in relation to payment for ecosystem services schemes.
- Allow grants in Kenya and Uganda, even if these countries had no priority KBAs per the ecosystem profile, particularly in relation to Strategic Direction 3.
- Allow all KBAs to receive grant applications related to any strategic direction.
- Create, or build on, geographic clusters of work.

Two further events provided significant direction to the portfolio.

- In 2016, the Secretariat commissioned the drafting of a "long-term vision" for the Albertine Rift and Eastern Arc Mountains (a sub-region within the hotspot that includes the four countries) to define a point when civil society would no longer require CEPF support.
- In 2016, the Global Environment Facility (GEF), through the CI GEF Project Agency, provided an additional \$2.2 million for the Eastern Afromontane Hotspot, within the framework of the project Effectively mainstreaming biodiversity conservation into government policy and private sector practice: piloting sustainability models to take the Critical Ecosystem Partnership Fund (CEPF) to scale, which also covered the Cerrado and Indo-Burma Hotspots. This funding enabled the initial five-year investment to be extended until March 2020.

Based on these developments, effective in December 2016, the funding structure of the portfolio was modified per Table 2.

Table 2. Strategic Directions and Funding Allocation Plus 2016 Addition of GEF Funds

Strategic Direction	Funding
1. Mainstream biodiversity into wider development policies, plans and projects to	
deliver the co-benefits of conservation, improved local livelihoods and economic	\$3,200,000
development in priority corridors	
2. Improve the protection and management of the KBA network throughout the	\$2,800,000
hotspot	\$2,000,000
3. Initiate and support sustainable financing and related actions for the conservation	\$2,300,000
of priority KBAs and corridors	\$2,500,000
4. Provide strategic leadership and effective coordination of CEPF investment	\$1,942,195
through a RIT	Ψ1,542,155
Additional GEF funding divided between SDs 1, 2 and 3	\$1,757,805
Total	\$12,000,000

From the additional GEF money, \$442,195 was allocated to the RIT and approved by CEPF's donors, specifically. However, the Donor Council did not formally allocate the remaining GEF money (\$1,757,805) to the remaining three strategic directions, leaving it to the Secretariat and RIT to allocate for greatest success.

3. Regional Implementation Team

3.1. RIT Structure

The RIT had a complex contractual and organizational structure. At the time of the RIT competition in mid-2012, the standard operating procedure for CEPF was to split RIT grants between administrative and programmatic components. BirdLife International, via its Africa Partnership Secretariat based in Nairobi, submitted the highest ranked paired proposals for the two components, in association with two subordinate partners: IUCN, via its offices in Nairobi and Maputo; and the Ethiopian Wildlife and Natural History Society (EWNHS), based in Addis Ababa. Normally, this would have yielded three separate agreements for BirdLife: RIT administration, RIT programs, and a fund for a small grant mechanism (SGM). However, due to unique elements of Ethiopian law on organizations being required to have a maximum of 30 percent of donor funds allocated to "headquarters" versus 70 percent of funds disbursed to the "field," EWNHS needed its own direct engagement with CEPF as both RIT and as the manager of its own SGM (whereas IUCN fell under the BirdLife agreement).

The original agreements with BirdLife and EWNHS were from September 2012 through August 2017. The agreement with EWNHS ultimately ended in October 2017 and BirdLife allowed its sub-grant agreement with IUCN to expire, per mutual agreement, as planned in August 2017. In the meantime, CEPF extended its agreements with BirdLife from August 2017 to March 2020.

From an accounting and contractual structure, the RIT ultimately appears as follows.

Agreement Holder	Administration	Programs	Total RIT	Small Grant Mechanism	Total Agreement Value
BirdLife	\$1,042,347		\$1,042,347		\$1,042,347
BirdLife		\$788,860	\$788,860		\$788,860
BirdLife			\$0	\$1,621,465	\$1,621,720
EWNHS	\$60,606	\$42,282	\$102,888	\$272,087	\$374,975
Total	\$1,102,9953	\$831,142	\$1,934,095	\$1,893,552	\$3,827,647
Percent of portfolio	9.26%	6.94%	16.2%		

Table 3. RIT Contract Structure

The terms of reference are ambitious for any RIT and were especially so in the Eastern Afromontane. Very few organizations had the capacity or mission to undertake the RIT role in this region. Of those, BirdLife International, with network partners (including EWNHS) in several of the EAM countries, and IUCN, with multiple program offices and network partners, were well-suited for the job. BirdLife and IUCN were able to make use of their network partners for country outreach to potential grantees and as a pool of experts for proposal review.

The RIT was originally based at BirdLife's offices in Nairobi and then moved to Kigali in 2017 due to visa restrictions on personnel in Kenya. As would reasonably be expected, there were changes to staff over seven years, but the core of the RIT—the team leader and the senior finance officer—remained the same for the life of the program.

Table 4. RIT Staffing (core personnel in bold)

Position	Name		Location	Dates
Team Leader	Maaike Manten	Birdl ife	Nairobi	Sept 2012 - Feb 2017
realli Leader	Maaike Manten	biruliie	Kigali	Mar 2017 - Mar 2020
Senior Financial Officer	Dalphine Adre	BirdLife	Nairobi	Sept 2012 - Mar 2020
Finance/Administration	Emmanuel Ntivuguruzwa	BirdLife	Kigali	June 2018 – Mar 2020
Albertine Rift Project	Jean-Paul	Birdl ife	Nairobi	Sept 2012 - July 2016
Officer	Ntungane	biruliie	Kigali	Aug 2016 - May 2019
Ethiopia Project Officer	Zewditu Tessema	EWNHS	Addis Ababa	Sept 2012 - Oct 2017
Mozambique Project	Richard Dixon	IUCN	Maputo	Sept 2012 - Oct 2014
Officer	Thomas Sberna	IUCN	Maputo	Jan 2015 - Dec 2017
Yemen Project Officer	Sharif Jbour	BirdLife	Amman	Sept 2012 - Aug 2017
Technical Coordinator	Leo Niskanen	IUCN	Nairobi	Sept 2012 - Aug 2017
M&E Specialist	Anthony Ochieng	BirdLife	Nairobi	Mar 2016 - Aug 2017
M&E Advisor	Mine Pabari	IUCN	Nairobi	Sept 2012 - June 2016
Ethiopia Advisor	Mengistu Wondafrash	EWNHS	Addis Ababa	Sept 2012 - Oct 2017
Ethiopia Accountant	Tesfaye Gebresenbet	EWNHS	Addis Ababa	Sept 2012 - Oct 2017
Senior Africa Advisor	Julius Arinaitwe	BirdLife	Nairobi	Sept 2012 - Dec 2017
Sellioi Allica Advisoi	Ademola Ajagbe	BirdLife	Ivaliobi	Jan 2018 - Mar 2020
	Munye Shawe		Nairobi	Sept 2012 - Aug 2013
Finance Manager	Chris Wuestner	BirdLife	Cambridge	Aug 2013 - Dec 2015
	Allesandra Cappelli	BirdLife	Carribridge	Jan 2016 - Mar 2020

3.2. RIT Advisory Board

The geographic scope of work for the RIT was immense, implying a huge amount of knowledge about applicants, opportunities for successful projects, and the work of governments, other donors, and the private sector. To assist with this, the RIT created an Advisory Board consisting of:

- 1. Neil Burgess (chair): UNEP World Conservation Monitoring Centre
- 2. Julian Bayliss: GEF Malawi
- 3. Nancy Chege: UNDP/GEF Kenya Small Grants Programme
- 4. Azeb Girmai: Independent expert
- 5. Ian Gordon: Independent expert and lead author ecosystem profile
- 6. Sam Kanyamibwa: Albertine Rift Conservation Society
- 7. Kiragu Mwangi: BirdLife International Conservation Leadership Programme
- 8. Mohammed Shobrak: Dean of Library Affairs of Taif University, BirdLife International Focal Point for Saudi Arabia, Advisor to Saudi Wildlife Authority
- 9. John Watkin: MacArthur Foundation
- 10. Julius Arinaitwe (beginning in 2017): BirdLife International Director of Partnership and Capacity Development

Other than Neil Burgess, who was paid for being the chairman and for strategic advice, the time for participation by each of these people was either voluntary or paid for by their host organizations. The Board met in person twice: in Laikipia, Kenya as part of the mid-term assessment in July 2015 and in Dar es Salaam, Tanzania in November 2017, at the close of the initial five-year investment period. The board met partly in person, and partly by telephone, as well, in March 2017.

The board played varied roles as a group and in their individual capacities. At the mid-term assessment in July 2015, these experts reviewed the portfolio to that point, in relation to the ecosystem profile, and advised that:

- The team revisit the ecosystem profile, which limited grants in specific KBAs to specific strategic directions / investment priorities. (By 2015, this was proving to unnecessarily limit proposals.)
- The team should continue its efforts to award grants in relation to Strategic Direction 3 on the promotion of payment for ecosystem services.
- In relation to the previous point, CEPF should include Kenya and Uganda as countries
 with eligible KBAs. Originally, those two countries were not prioritized by the profile
 team under the assumption that sufficient funding was already available. The
 argument was that for promotion of PES to be successful, work needed to take place
 in countries with appropriate enabling conditions, high capacity grantees, and
 precedent work.
- The team should re-double its efforts to make grants in Zambia, despite the fact that there was only one remote priority KBA in the country.
- Work should focus on globally threatened species (as the profile had no species priorities) and Climate Resilient Altitudinal Gradients (CRAGs) in relation to PES and production landscapes.
- As ongoing work in the full range of countries came to an end, awards from 2017 should focus on Kenya, Rwanda, Tanzania, and Uganda.

The March 2017 meeting advised on the move of the RIT from Nairobi to Kigali and on the calls for proposals in relation to the additional GEF funding. The November 2017 meeting further reviewed results from the "closing" portfolios in Ethiopia, Mozambique, and Yemen and discussed plans for sustainability beyond 2019, including engagement of relevant trust funds.

As a group and as individuals, several board members participated as informants and reviewers of the first long-term vision in late 2014 and its revision in mid-2017.

Individually, each Board member contributed in various ways. Neil Burgess and Ian Gordon served as proposal reviewers throughout the seven years of the program. John Watkin and Nancy Chege forged links between CEPF and the MacArthur Foundation and UNDP/GEF, respectively, with both leading the coordination in relation to grantees and projects. Nancy Chege further ensured that CEPF calls for proposals made it to her UNDP colleagues throughout the hotspot. Mohammed Shobrak supported capacity building activities for conservationists in Yemen. Kiragu Mwangi's engagement led to co-development of fundraising guides between the RIT and the Conservation Leadership Programme, and he advised on the establishment of the small grant mechanism.

At the close of the CEPF investment, Neil Burgess convened a virtual discussion with the Board to consider (1) the overall value of CEPF engagement in the hotspot, (2) the appropriateness of the grant methodology to achieve the aims in the profile, (3) the appropriateness of the terms of reference and structure of the RIT for the hotspot, (4) the value of the original and revised KBA methodology, (5) appropriateness of focusing on sites (for biodiversity conservation) as opposed to other conservation issues, (6) the value of the long-term vision process, (7) whether a 5-7 year investment is the appropriate length, and (8) the sustainability of achievements and impacts. Many of the recommendations from this discussion are incorporated into this report.

3.3. RIT and Secretariat Grant Management

The CEPF Secretariat formally received letters of inquiry, and then invited proposals, for large grants via its GEM database system from 2012-2016, then via its ConservationGrants system beginning in 2017. The Secretariat and RIT, together, were responsible for the award and management of large grants. The RIT managed solicitations and reporting on small grants using offline systems out of its offices in Nairobi, Kigali, and Addis Ababa. When the portfolio began, the Secretariat assigned two Grant Directors to the region, Pierre Carret and Dan Rothberg, with the assumption that the workload would require this. However, after one year, the Secretariat and RIT agreed that one Grant Director would be more appropriate. Dan Rothberg remained Grant Director for the life of the program. The program benefited from the continuity provided by one RIT and one Grant Director over seven years.

As shown in Annex 1, at any given moment, the RIT and Secretariat were managing multiple active small and large grants. This peaked at 67 active grants in October 2016 and February 2017.

4. Impact Summary

The annexes to this report include portfolio impacts in relation to the portfolio logical framework from the Ecosystem Profile (Annex 2), CEPF's global indicators (Annex 3), and Aichi targets on the Convention on Biodiversity (Annex 4). The summaries below reflect each of those indicators in ways of interest to varying stakeholders.

Biodiversity Conservation

- Number of KBAs in which CEPF-funded activities took place: 83
- Number of KBAs with strengthened management: 58
- Hectares of KBAs with strengthened management: 4,851,995
- Hectares of production landscape under improved management: 1,510,535
- Number of new protected areas formally declared/expanded: 11
- Hectares of new protected area: 1,428,329
- Number of new/improved management plans: 50
- Hectares of KBAs covered by new/improved management plans: 3,268,025
- Number of globally threatened species with reduced threats: 27
- Number of new species discovered: 6
- Number of new KBAs identified: 7

Here we highlight that over a vast political geography, grantees improved the management of 58 KBAs on over 4.8 million hectares of land – CEPF's fundamental measure of conservation. Further, over 1.4 million hectares of protected areas were created, a lasting legacy for the future.

Strengthening Civil Society

- Number of organizations receiving CEPF funds, either directly or as sub-grantees: 115
- Of those, the number that are based in the region (local/national grantees): 85
- Percentage of grant funding received by organizations based in the region (local/national grantees), not including the RIT: 50

- Percent of organizations with an increase of three or more points on the CEPF Civil Society Tracking Tool: 45
- Number of small grants that "graduated" to large grants: 11
- Number of networks/partnerships created or strengthened: 77
- Number of new CSOs created: 33

Here we highlight that 85 local organizations received half the available grant funds and that 45 percent of grantees showed a meaningful increase in capacity, creating a future cadre of civil society partners that can carry this work forward.

Human well-being

- Number of projects with community-based conservation actions: 70
- Number of men receiving non-cash benefits from those projects: 102,618
- Number of women receiving non-cash benefits from those projects: 111,109
- Number of people with direct increased income due to CEPF-supported livelihood activities: 26,820

Here we highlight that 70 projects addressed conservation from an approach grounded in sustainable economic development or community-led decision-making.

Enabling conditions

- Number of policies changed or enacted to promote better management of watersheds, protected areas, or KBAs: 74
- Value of state resources, co-financing, in-kind labor, and organizational resources provided as leverage or to support CEPF grantee work: \$27,725,356

5. Implementation

5.1. Collaboration with CEPF Donors and other Funders

CEPF reached out widely to other donors, government partners, and leading NGOs and networks to coordinate the work of the portfolio and leverage its impact. This started with the solicitation of endorsement of the ecosystem profile from GEF Operational Focal Points in each of the 14 eligible countries in the hotspot even prior to the engagement of the RIT. Then, once engaged, over the first 18 months, the RIT connected, or attempted to connect, with CEPF's seven active donors on 83 different occasions via in-person meetings, telephone, electronic mail, or at CEPF or donor-sponsored events. CEPF's donors were formally invited to all trainings, important grantee events, and the mid-term and final assessments and the RIT and Grant Director visited individual donor offices as part of multiple supervision missions. The strongest connections were made, naturally, where the RIT had offices permanent staff: in Ethiopia, Kenya, Mozambique, and Rwanda.

In addition to CEPF's seven donors, the RIT coordinated with the following groups:

- · African Bird Club
- African Development Bank
- Biodiversity and Protected Areas Management Programme (BIOPAMA)
- British High Commission Kigali
- International Tree Foundation
- IUCN Netherlands
- IUCN-PACO Small Initiatives Program
- JRS Foundation

- Canadian International Development Agency - Malawi
- Christenson Fund
- Conservation International (CI) Vital Signs
- CI Women in Healthy Sustainable Societies
- Denver Zoo
- Deutsche Gesellschaft für Internationale Zusammenarbeit (GIZ) - Ethiopia
- Embassy of Norway Rwanda
- Embassy of the Kingdom of the Netherlands Kigali
- Embassy of the Kingdom of the Netherlands - Nairobi
- European Outdoor Conservation Association
- European Union "Larger than Elephants" strategy team
- Fauna & Flora International Conservation Leadership Programme
- Fond Français pour l'Environnement Mondial (FFEM)
- Fondation Franklinia
- Fondation Internationale du Banc d'Arguin
- Ford Foundation
- Ford Wildlife Foundation
- Forested Food Ethiopia
- Gates Foundation
- Government of the Kingdom of Saudi Arabia

- Macquarie Group Foundation
- Mava Foundation
- Mohamed bin Zayed Species Conservation Fund
- Mozambique Biodiversity Trust Fund (BIOFUND)
- The Nature Conservancy
- Oxfam
- Rainforest Trust
- Rotary Club Nairobi
- Royal Norwegian Embassy (Ethiopia)
- Rufford Foundation
- Rwanda Biodiversity Trust Fund (FONERWA)
- Swedish International Development Agency
- Synchronicity Earth
- United Nations Development Programme
- United Nations Environment Programme (UNEP)
- UNEP Convention on Migratory Species
- US Agency for International Development
- Waka Waka Go Solar, Inc.
- WeForest

In each case, CEPF considered what donors were trying to achieve, then encouraged grantees, as part of the proposal process, to complement that donor work or link the grantee directly to the donor. Further, CEPF released complementary calls for proposals with the MacArthur Foundation (on the Great Lakes Programme) in 2013 and 2014, and with the UNDP/GEF Small Grants Programme in Mozambique in 2014.

The RIT attended major regional events, bringing select grantees as well, to promulgate the goals of the ecosystem profile, including: the IUCN World Conservation Congresses in Jeju, Korea and in Sydney, Australia; the Convention on Biological Diversity COP in Hyderabad, India; the UNEP Global NBSAP meeting in Nairobi, Kenya; the IUCN World Conservation Congress in Hawaii, USA; the BirdLife Business and Biodiversity Conference in Accra, Ghana; the MacArthur/TNC Great Lakes of Africa Conference in Entebbe, Uganda; two Africa Mountains Fora in Uganda and Rwanda; and the Embassy of the Netherlands in Rwanda Water for Growth Conference in Kigali. The RIT also facilitated connections between individual grantees and donors, including:

• Wildlife Environment and Conservation Society of Zambia (WECSZ) with the World Bank and local donors, leading to the raising of an additional \$65,000.

- Resilience Now and Ligue pour la Protection des Oiseaux of France, leading to use of an EAM-developed knowledge product—Solutions Worth Sharing—in Madagascar.
- BINCO and Mohamed bin Zayed Species Conservation Fund, Africa Bird Club and the Rufford Foundation, allowing for further research in locations with work started by CEPF.
- Kijabe Environment Volunteers and the Community Development Trust Fund of Kenya.
- Nature Kenya and the World Land Trust.
- The Fauna and Flora International Conservation Leadership Programme and the Arcadia Foundation.
- WEForest of Belgium and Action for Environmental Sustainability (Malawi), BirdLife Zimbabwe, MICAIA (Mozambique), KENVO (Kenya), Forest of Hope Association (Rwanda) and WECSZ.
- Nyakitonto Youth for Development Tanzania and The Nature Conservancy, bringing the former into the latter's Tanganyika regional Tuungane Program with the Jane Goodall Institute.

In many cases, it was not simply a one-way flow of funds from a donor to a CEPF grantee. Instead, there were partnerships that offered the donor something, too. For example, the connections between the RIT and the FFI Capacity Leadership Programme and the work of the Tropical Biology Association led to replication of CEPF's project design methodology; Grant Director Dan Rothberg and Advisory Board Member Julius Arinaitwe sat on the proposal review committee of the MacArthur/TNC grant fund; and the work of the Sustainable Development of Agricultural Resources led to the development of the Environatics database on KBAs in Yemen.

5.2. Resource Allocation

CEPF grant-making formally began with the RIT Grant, split into "programmatic" and "administrative" grants for a combined \$1,500,000. These grants were for the full amount of Strategic Direction 4, which was then increased to \$1,942,105 in December 2016 with the additional funding from the GEF.

The Secretariat and RIT released calls for Letters of Inquiry to solicit applications Strategic Directions 1, 2 and 3, as shown in Table 5. LOIs that were reviewed positively moved on to the "full proposal stage" and eventual award as grants.

No.	Release Date	Due Date	LOIs Re	LOIs Received		
NO.	Release Date	Due Date	Large	Small		
1	September 7, 2012	October 19, 2012	46	4		
2	February 21, 2013	April 1, 2013	66	109		
3	July 10, 2013	August 21, 2013	-	10		
4	September 19, 2013	October 31, 2013	45	45		
5	November 11, 2013	December 16, 2013	99	-		
6	February 14, 2014	April 2, 2014	-	26		
7	July 30, 2014	May 31, 2016*	-	111		
8	August 4, 2014	September 15, 2014	65	77		
9	September 19, 2014	October 14, 2014	10	-		
10	October 1, 2014	November 14, 2014	4	9		
11	May 18, 2015	June 15, 2015	-	3		
12	Sentember 21 2015	October 20, 2015	_	35		

Table 5. EAM Calls for Letters of Inquiry

No.	Release Date	Due Date	LOIs Received			
NO.	Release Date	Due Date	Large	Small		
13	November 20, 2015	January 15, 2016	57	ı		
14	January 8, 2016	February 19, 2016	-	36		
15	January 8, 2016	February 19, 2016	-	13		
16	October 19, 2016	November 23, 2016	-	73		
17	July 24, 2017	September 4, 2017	46	ı		
18	January 29, 2018	March 5, 2018	26	-		
19	April 18, 2018	May 23, 2018	-	82		
			464	633		
	Total 1,097					

^{*} Call 7 was an open call for small grant applications.

Out of 464 large grant applications, 55 (11.9 percent) received awards. Out of 633 small grant applications, 85 (13.6 percent) received awards.

In addition, the Secretariat and the RIT conducted a total of 21 sole-source solicitations, per Table 6. The total value of sole-source awards was \$1.1 million, or 9.4 percent of the total portfolio.

Table 6. Sole-Source Solicitations

No.	Date	Organization	Justification	Grant Type
1	Jul-2014	Ahmed Yelia	Dominant capability	Small
2	Apr-2015	The Nature Conservancy	Co-funding opportunity	Large
3	Apr-2015	Resilience Now	Continuation of small grant	Large
4	Sept- 2015	Nature Uganda	Dominant capability	Small
5	Nov-2015	BirdLIfe Zimbabwe	Continuation of large grant	Large
6	Nov-2015	MICAIA	Continuation of large grant	Large
7	Nov-2015	Movement for Ecological Learning and Community Action Ethiopia	Continuation of large grant	Large
8	Nov-2015	Association pour la Conservation de la Nature au Rwanda	Dominant capability	Large
9	Feb-2016	Enviromatics	Dominant capability	Large
10	Apr-2016	Association Rwandaise des Ecologistes	Continuation of large grant	Large
11	Apr-2016	Wildlife and Environment Conservation Society of Zambia	Follow-on to preparatory small grant	Large
12	Jul-2016	Conservation Lake Tanganyika	Co-funding opportunity	Small
13	Jan-2017	Nyakitono Youth for Development Tanzania	Continuation of small grant	Small
14	Oct-2017	Horizon Nature	Continuation of large grant	Small
15	Feb-2018	Tanzania Botanical Exploration	Dominant capability	Small
16	Feb 2019	Wildlife and Environment Conservation Society of Zambia	Continuation of large grant	Small
17	Mar-2018	BirdWatch Zambia	Dominant capability	Small
18	May-2019	MICAIA	Urgent need	Small
19	Jul-2019	National Museums of Kenya	Dominant capability	Small
20	Aug-2019	SUNARMA	Continuation of large grant (post-assessment)	Small
21	Oct-2019	ZESMAN Consultancy	Dominant capability	Small

As shown in Table 7, in total, the Secretariat and RIT awarded 64 large grants and 97 small grants through competitive and sole-source processes. (See Annex 1 for a figurative representation of this same information. Annex 5 lists all 164 awarded grants.)

Table 7. Grant Awards by Strategic Direction

		Large Grants		Small Grants		Total		
Strategic Direction	Allocation	Count	Obligation	Count	Obligation	Count	Obligation	Percen t
1. Livelihoods / Policy	\$3,400,000	20	\$2,709,479	40	\$775,829	60	\$3,485,308	103%
2. Protect KBAs	\$4,357,805	34	\$3,891,388	41	\$824,007	75	\$4,715,394	108%
3. Sustainable financing	\$2,300,000	10	\$1,546,212	16	\$293,636	26	\$1,839,848	80%
4. RIT	\$1,942,195	3	\$1,934,095	NA	NA	3	\$1,934,095	99.6%
Total	\$12,000,000	67	\$10,081,174	97	\$1,893,471	164	\$11,974,645	99%
Percent (without RIT)		40%	81%	60%	19%			

As will be discussed below, less money was used for Strategic Direction 3 than originally allocated, reflecting over-estimation by the authors of the ecosystem profile of the demand for such activities and the capacity of CEPF's core constituent applicants to implement such work. On the other hand, there were multiple high-quality proposals for Strategic Directions 1 and 2 that presented achievable results in response to important needs.

Not counting the RIT, 81 percent of the funding was disbursed as large grants by the Secretariat (representing 40 percent of all grants awarded) and 19 percent of the funding was disbursed as small grants by the RIT (representing 60 percent of all grants awarded). The median value of awards for the 64 large grants was approximately \$109,000 with a median duration of two years. Small grants were capped at \$20,000 until 2018, when the limit was raised to \$50,000. When the limit of small grants was \$20,000, the majority of grants approached the limit; when the limit was raised to \$50,000, the median award was \$35,000. Small grants, regardless of size, had a median duration of one year. Ultimately, small grants were awarded in the following size ranges.

Table 8. Small Grant Awards by Size Range (USD)

Range	Count
Less than \$10,000	13
\$10,000 to \$15,999	17
\$16,000 to \$20,000	54
\$20,001 to \$35,000	6
Greater than \$49,000	7
Total	97

CEPF did not make formal allocations of funding to each country at the time of the ecosystem profile, maintaining that the transboundary element of biodiversity conservation requires responsiveness to need in relation to species, sites, and corridors. Nonetheless, Table 9 shows how many awards were ultimately made in each country, reflecting the number of KBAs, priority KBAs, and grant-making opportunities existing in each.

Table 9. Grant Awards by Eligible Country

Country	Large G	rants and RIT	Sma	III Grants	Total		
Country	Count	Obligation	Count	Obligation	Count	Obligation	
Burundi	3	\$408,258	3	\$44,427.74	6	\$452,686	
Congo-DRC	3	\$474,582	3	\$48,110.74	6	\$522,693	
Eritrea	0	\$0	0	\$0.00	0	\$0	
Ethiopia*	12	\$1,590,227	21	\$379,505.20	33	\$1,969,732	
Kenya	7	\$709,201	9	\$150,695.23	16	\$859,896	
Malawi	3	\$332,365	3	\$58,964.74	6	\$391,330	
Mozambique	6	\$583,228	11	\$200,264.72	17	\$783,493	
Rwanda	6	\$499,834	9	\$220,178.23	15	\$720,012	
South Sudan	0	\$0	2	\$28,161.49	2	\$28,161	
Tanzania	7	\$1,087,927	14	\$295,398.46	21	\$1,383,325	
Uganda	5	\$520,158	4	\$105,253.99	9	\$625,412	
Yemen	3	\$381,498	2	\$38,192.49	5	\$419,690	
Zambia	1	\$130,000	5	\$81,366.24	6	\$211,366	
Zimbabwe	2	\$194,389	3	\$58,787.74	5	\$253,177	
Multi-country	3	\$343,606	4	\$105,651.99	7	\$449,258	
Regional	4	\$994,695	4	\$78,510.99	8	\$1,073,206	
RIT**	2	\$1,831,207	0	\$0.00	2	\$1,831,207	
Total	67	\$10,081,175	97	\$1,893,470	164	\$11,974,645	

^{*} Ethiopia includes EWNHS, recipient of an RIT grant, but which only worked in one country.

The projects listed as "regional" were truly regional in nature, either capacity building programs, such as those implemented by FFI and the Tropical Biology Association; programs like those of the Albertine Rift Conservation Society, which promoted the use of environmental impact assessments throughout the Great Lakes region; and programs like those of The Nature Conservancy, which promoted improved management of the Great Lakes, themselves. The five "multi-country" projects worked in more than one specific country, such as the grant to the International Gorilla Conservation Programme, which worked specifically in Rwanda and Uganda, and the grant to a group called Pixels on Screen, which documented species and KBAs in Ethiopia, Kenya, and Rwanda.

CEPF also tracked individual grants by the "type" of organization receiving the funds, where type was characterized as *local* (i.e., defined as organizations based in the hotspot countries), or *international* (i.e., defined as organizations based outside the hotspot countries), as shown in Table 10.

Table 10. International and Local Grants by Award Type

Туре	Laı	ge Grants	Sma	all Grants		Total	Percent (without RIT)		
	Count	Obligation	Count	Obligation	Count	Obligation	Count	Obligation	
Local	42	\$4,543,724	73	\$1,383,744	115	\$5,927,468	71%	59%	
International	22	\$3,603,355	24	\$509,727	46	\$4,113,083	29%	41%	
RIT	3	\$1,934,095	0	\$0	3	\$1,934,095			
Total	67	\$10.081.174	97	\$1,893,471	164	\$11.974.645			

^{**} The RIT in this row only includes the two BirdLife International grants.

The columns with "count" in Table 10 may be misleading, however, as these sum the number of grants, as opposed to the number of distinct grantees. CEPF made 164 grant awards to 103 unique organizations. Revising Table 10 by the unique organizational recipients, as opposed to awards, reveals the following.

Table 11. International and Local Grants by Distinct Recipient

Туре	Count	Percent	Obligation (USD)	Percent
Local*	77	74.8%	\$6,030,356	50.3%
International*	26	25.2%	\$5,944,208	49.7%
Total	103		\$11,974,645	

^{*} Local includes EWNHS (RIT); international includes BirdLife International (RIT).

Reflecting CEPF's goal of engaging local civil society in conservation action, 77 organizations from within the hotspot, including EWNHS as one of the members of the RIT, received close to half the available funds. (See Annex 1 for a figurative representation of this same information.)

5.3. Portfolio Investment by Strategic Direction

Strategic Direction 1: mainstream biodiversity into wider development policies, plans and projects to deliver the co-benefits of biodiversity conservation, improved local livelihoods and economic development in priority corridors

This strategic direction had four investment priorities: (1) engage civil society in local government planning processes; (2) leverage donor funding for development activities to address causes of environmental degradation; (3) mainstream conservation into national policies and plans; and (4) facilitate engagement between civil society and private sector to both benefit biodiversity and reduce poverty. As originally conceived, this only applied in Burundi, parts of DRC, Rwanda, Malawi, parts of Tanzania, Zambia, and Ethiopia, but not Yemen, Zimbabwe, Mozambique, South Sudan, or selected parts of DRC or Tanzania. The portfolio evolved to consider this strategic direction relevant throughout the hotspot.

The challenge with this strategic direction was finding grantees to meaningfully "mainstream" biodiversity into national development plans, engage with the private sector, or promote the leveraging of donor funds. Certainly, large international and national NGOs had the ability to do this work, but informed CEPF and the RIT that they could not adequately undertake these tasks within the constraints of the typical CEPF grant. At the same time, CEPF and the RIT were trying to reach a core constituency of grant recipients—locally based, groups that had not necessarily received previous international grants—that did not have the capacity to undertake this work. It is possible that these two investment priorities were inappropriately chosen for this hotspot.

On the other hand, almost all grantees engaged local government or worked to improve local livelihoods, not only in this strategic direction but in Strategic Direction 2 (improved KBA management), as well. In fact, many grants categorized as SD 2 could well be categorized as SD 1. To not address local livelihoods when working in this hotspot was to risk irrelevance.

Strategic Direction 2: improve the protection and management of the KBA network throughout the hotspot

This strategic direction had three Investment Priorities: (1) improve the protection status of KBAs; (2) facilitate the engagement of civil society in environmental impact assessments and other processes meant to protect sites; and (3) identify new KBAs in the hotspot. This strategic direction received the greatest interest from grantees, reflecting their capacity to implement such work. As stated above, the majority of projects in this area include elements of SD 1 to improve local livelihoods.

An interesting aspect of Investment Priority 2 is in the counting of results. This investment priority asked grantees to use EIAs and other processes to protect existing sites from degradation, an important goal. By example, Wildlife Conservation Society in Uganda used a grant from CEPF to protect Murchison Falls National Park from exploration by oil and gas companies. The end result is not "better" management of an existing park and no increase in hectares. The result could be considered as "avoided loss", although this is not a standard CEPF metric.

Strategic Direction 3: initiate and support sustainable financing and related actions for the conservation of priority KBAs and corridors

This strategic direction was meant to support CSOs via four Investment Priorities to develop: (1) forest carbon partnerships and projects; and (2) non-carbon PES schemes and other market mechanisms, particularly for freshwater KBAs. It also supported: (3) CSOs to improve their managerial capacity and ability to fundraise; and (4) the development of civil society sector in Eritrea, South Sudan and Yemen. As originally conceived, these investment priorities did not apply in all parts of the hotspot, but per the mid-term assessment, these investment priorities were applied to the whole region, particularly Kenya and Uganda.

Investment Priority 4 proved over-ambitious. Armed conflict arose or resumed in South Sudan and Yemen, and the government in Eritrea did not release its tight control over civil society, making it difficult for CEPF to find suitable grantees there.

6. Biodiversity Conservation Results

6.1. Globally Threatened Species and CEPF Priority Species

The ecosystem profile identified 677 globally threatened species, including 276 species of plants, 77 species of mammals and 67 species of birds. Noting, however, that the hotspot covers 15 countries, the profile team, with the concurrence of stakeholders, declined to prioritize any species for targeted support. Rather, the strategic directions always put sites— Key Biodiversity Areas—at the center of planned interventions. Nevertheless, the work of many of the 164 grants had species conservation impacts.

Table 12 lists the 27 species—and two sub-species—on which CEPF grants had a direct positive impact. These include:

• **Population assessments**, such as the work by WCS in the Itombwe Mountains, where knowledge of chimp and gorilla breeding and behavior, as well as human threats, is critical to better management of Itombwe as a formal protected area.

- **Species-focused site management**, such as the work by the International Crane Foundation and the Rwanda Wildlife Conservation Association in the Rugezi Marsh of Rwanda, an important breeding and nesting site for grey-crowned crane (*Balearica regulorum*). The two groups entered into formal conservation agreements with the surrounding communities to protect the marsh, planted trees to create nesting sites, mobilized community rangers, and raised awareness in schools.
- **Site-specific, species-specific efforts,** such as Oxford University's Ethiopia Wolf Conservation Programme, which used a small grant to stop a rabies outbreak among the wolves in the Bale Mountains, and Conservation Through Public Health, which used a small grant to educate communities on the edge of Uganda's Bwindi National Park in how to prevent the transmission of human disease to eastern gorilla.
- **Site-based species assessments**, such as the work by the National Museums of Kenya on dragonfly species at Mt. Kenya, where the species serves as an indicator of ecosystem functioning.
- **Species discovery**, understanding that we cannot protect what we do not know. Grantees discovered six new species (identified in Table 12), including amphibians in the DRC and Ethiopia, and new species of plant, fish, amphibian, and arthropod in Mozambique. Of particular note is the arthropod, a spider, which was discovered by Biodiversity Inventory for Conservation (BINCO) on the Njesi Plateau. At the time of this writing, BINCO was awaiting confirmation of publication.

In fact, Table 12 surely undercounts the number of species positively affected. For example, in the Guassa Plateau, home to Ethiopian wolf (*Canis simensis*), there are multiple species of endemic and globally threatened grasses (*Festuca* spp.). Frankfurt Zoological Society, in promoting improved management of the KBA for wolves, simultaneously was protecting the grasslands – and grass species – in which they range. Separately, Table 13 lists the 42 sites where CEPF funded work to explicitly increase species knowledge on the entire KBA. These grants increased knowledge on species presence or increased data on range and occurrence of threatened species, with highlights listed below.

- In Malawi's Dedza Forest Reserve, the Wildlife Action Group identified 28 unique species of orchids during the period of the grant. As part of the grant, Wildlife Action Group trained rangers in species identification. Subsequent to closure of the grant, the rangers, with their training, were able to identify more species. Today, the total is 58 different orchid species in the reserve.
- In Mozambique's Chimanimani Mountains, the goal was to collect site-wide information on plant species to document the KBA, in general, and to present justification to the government for formal protection. The Royal Botanical Gardens of Kew, focused on plants, and to Museu de Historia Natural de Maputo, focused on fishes, produced compendia of documentation on the diversity and range of the respective species, allowing for better delineation of protected area boundaries.
- The South African National Biodiversity Institute collected site-wide information on amphibians and reptiles around Mozambique's Mount Inago and Mount Ribaue, leading to the formal proposal of these sites as new KBAs. Biodiversity Inventory for Conservation performed a similar task around Mozambique's Njesi Plateau, but with a focus on all species. Not only has their work led to the proposal of the site as a new KBA, but they may have identified a new species of spider, with scientific publication expected in late 2020.

Table 12. Globally Threatened Species Addressed by Grant Recipients

No.	Species Name	Common Name	Country (ies)	Site(s) ID	Site name(s)	Grantee(s)	Intervention
1	Artisornis moreaui	Long-billed forest warbler	Tanzania	TZA4	East Usambaras	NT	Species-focused site management
2	Balearica regulorum	Grey-crowned crane	Kenya Rwanda	KEN9 RWA5	Lake Ol' Bolossat; Rugezi Marsh	CCV, ICF, RWCA	Species-focused site management
3	Canis simensis	Ethiopian wolf	Ethiopia	ETH11 ETH36	Bale Mountains, Guassa Plateau	Oxford, FZS	Rabies response, population assessment, species-focused site management
4	Carex monostachya	(Plant)	Ethiopia	ETH3 ETH6 ETH36 ETH76	Aliyu Amba- Dulecha; Ankober-Debre Sina; Guassa Plateau; Wadela (Wadila)	BfDE	Geographical distribution and status studied and documented
5	Commiphora monoica	(Plant)	Ethiopia	ETH73	Sof Omar	BGCI	Assessment, in-situ and ex-situ conservation
6	Empogona jenniferae	(Plant)	Mozambique	MOZ1	Chimanimani	RBG Kew	New species, described
7	Enteromius sp. nov.	(Fish)	Mozambique	MOZ1	Chimanimani	MHN	New species, being described
8	Fukomys hanangensis	Hanang mole-rat	Tanzania	TZA15	Mt Hanang	MBG	Site-based species assessment
9a	Gorilla beringei beringei	Mountain gorilla	Rwanda Uganda	RWA6 UGA4	Volcanos NP; Bwindi NP	IGCP CTPH	Community conservation, prevent human-gorilla disease transmission
9b	Gorilla beringei graueri	Grauer's gorilla	DRC	COD4	Itombwe Mountains	WCS	Population assessment
10	Gyps africanus	White-backed vulture	Kenya	KEN11	Masai Mara	TPF	Species-focused site management, mapping
11	Labeobarbus acutirostris	(Fish)	Ethiopia	fwETH4	Lake Tana	AAU/BDU	Species-focused fisheries and site management
12	Labeobarbus gorguari	(Fish)	Ethiopia	fwETH4	Lake Tana	AAU/BDU	Species-focused fisheries and site management

No.	Species Name	Common Name	Country (ies)	Site(s) ID	Site name(s)	Grantee(s)	Intervention
13	Labeobarbus macrophthalmus	(Fish)	Ethiopia	fwETH4	Lake Tana	AAU/BDU	Species-focused fisheries and site management
14	Labeobarbus osseensis	(Fish)	Ethiopia	fwETH4	Lake Tana	AAU/BDU	Species-focused fisheries and site management
15	Labeobarbus platydorsus	(Fish)	Ethiopia	fwETH4	Lake Tana	AAU/BDU	Species-focused fisheries and site management
16	Lagarosiphon steudneri	(Plant)	Ethiopia	ETH76	Wadela	U. of Gondar	Species-focused site management
17	Leptopelis sp. nov.	(Frog)	Ethiopia	ETH69	Sheka Forest	BINCO	New species, being described
218	Loxodonta Africana	African elephant	Zambia	ZMB4	Sumbu NP and Tondwa GMA	CLT	Species-focused site conservation
19	Nothophryne sp. nov.	(Frog)	Mozambique	MOZ3	Mt Chiperone, also Mt Inago	SANBI	New species description
20	Notogomphus maathalae	Maathai longleg	Kenya	KEN16	Mt. Kenya	NMK	Site-based species assessment, action plan
21a	Pan troglodytes	Chimpanzee	DRC	COD7	Luama-Katanga- Mt. Kabobo	WCS	Population assessment
21b	Pan troglodytes schweinfurthii	Eastern chimpanzee	DRC Rwanda Tanzania	COD4 RWA2 TZA7	Itombwe Mountains; Gishwati; Mahale	WCS FHA/DFGFI FZS	Population assessment and monitoring
22	Platycypha amboniensis	Kenya jewel	Kenya	KEN16	Mt. Kenya	NMK	Site-based species assessment, action plan
23	Pseudagrion bicoelurans	Giant sprite	Kenya	KEN16	Mt. Kenya	NMK	Site-based species assessment, action plan
24	Rhampholeon sp. nov.	(Chameleon)	DRC	COD7	Luama-Katanga- Mt Kabobo	MUSE	New species description
25	Torgos tracheliotos	Lappet-faced vulture	Kenya	KEN11	Masai Mara	TPF	Species-focused site management, mapping
26	Trigonoceps occipitalis	White-headed vulture	Kenya	KEN11	Masai Mara	TPF	Species-focused site management, mapping
27	Xevioso cepfi	(Spider)	Mozambique	New KBA	Njesi plateau	BINCO	New species description

Table 13. Locations with Site-wide Species Inventories, Assessments, and Trigger Species Updates

1 Burundi BD12 Kibira NP 2 DRC COD7 Luama-Katanga-Mt. Kabobo 3 Ethiopia ETH3 Aliyu Amba - Dulecha University of Gondar, BfDE 4 Ethiopia ETH6 Escarpment SUNARMA 5 Ethiopia ETH6 Escarpment SUNARMA 6 Ethiopia ETH6 Sescarpment SUNARMA 6 Ethiopia ETH6 Sescarpment SUNARMA 7 Ethiopia ETH6 Sescarpment SUNARMA 8 Ethiopia ETH75 Wadela (Wadila) BfDE 9 Ethiopia ETH75 Wadela (Wadila) BfDE 10 Kenya KEN4 Kianyaga Valleys Nature Kenya KEN11 Masai Mara The Peregrine Fund 13 Kenya KEN16 Mt Kenya KEN16 Mt Kenya Nature Majawi Nature Nature Majawi Nature Nature Majawi Nature	No.	Country	Site	Site Name	Grantee
DRC COD7	1	_			Painforest Alliance/ARN
A					
4 Ethiopia ETH6 Ankober - Debre Sina Escarpment SUNARMA 5 Ethiopia ETH36 Gussas Plateau University of Gondar, BfDE, SUNARMA 6 Ethiopia ETH69 Sheka Forest Biodiversity Inventory for Conservation Int. BfDE 7 Ethiopia ETH73 Sof Omar Botanic Gardens Conservation Int. BfDE 9 Ethiopia new West of Sheka Forest (Nono Sale and Garba-Dima forests) 10 Kenya KEN14 Kianyaga Valleys Nature Kenya 11 Kenya KEN9 Lake Ol' Bolossat National Museums of Kenya, CCV 12 Kenya KEN16 Mt Kenya Nasi Mara The Peregrine Fund 13 Kenya KEN16 Mt Kenya National Museums of Kenya, CCV 14 Kenya KEN19 Mukurweini Valleys Nature Kenya 15 Malawi MWI Dedza Forest Reserve Wildlife Action Group 16 Malawi MWI2 Misuku Hills FR (including Mugesse) 17 Malawi MS10 Zomba Mountains Gardens 18 Mozambique fwMOZ1 Lake Malawi, Mozambique 19 Mozambique MOZ1 Chimanimani Mountains Museu de Historia Natural de Maputo, Royal Botanic Gardens-Kew 20 Mozambique MOZ3 Mount Chiperone South Africa National Biodiversity Inst. 21 Mozambique MOZ4 Mount Mabu Fauna & Flora International Additive Adventures/Legado 22 Mozambique New Mount Inago South Africa National Biodiversity Inst. 24 Mozambique New Mount Ribaue Biodiversity Inst. 25 Mozambique New Mount Ribaue South Africa National Biodiversity Inst. 26 Rwanda RWA2 Gishwati Dian Fossey Gorilla Foundation Int FHA 27 Rwanda RWA2 Gishwati Sudan South Africa National Biodiversity Inst. 28 Rwanda RWA3 Nyungwe NP Wildlife Conservation Society Sudan South South Africa Plant Red List Authority Sudan South South Rwanda RWA3 Nyungwe NP Wildlife Conservation Society Wi					
Ethiopia ETH36 Guassa Plateau University of Gondar, BfDE				,	
5 Ethiopia ETH36 Guassa Plateau University of Gondar, BfDE 6 Ethiopia ETH69 Sheka Forest Biodiversity Inventory for Conservation 7 Ethiopia ETH73 Sof Omar Botanic Gardens Conservation Int. 8 Ethiopia new West of Sheka Forest (Nono Sale and Garba-Dima forests) Mettu University 10 Kenya KEN4 Kianyaga Valleys Nature Kenya 11 Kenya KEN14 Masayaga Valleys Nature Kenya 12 Kenya KEN11 Masai Mara The Peregrine Fund 13 Kenya KEN16 Mt Kenya National Museums of Kenya, CCV 14 Kenya KEN19 Mukurweini Valleys National Museums of Kenya 15 Malawi MWI MWI Action of Conservation 16 Malawi MWIZ Misuku Hills FR (including Mugesse) Action for Environmental Sustainability 17 Malawi MS110 Zomba Mountains Manda Wilderness Community Trust 18 Mozambique MOZ1	4	Ethiopia	ETH6		
6 Ethiopia ETH69 Sheka Forest Biodiversity Inventory for Conservation 7 Ethiopia ETH73 Sof Omar Botanic Gardens Conservation Int. 8 Ethiopia ETH76 Wadela (Wadila) BfDE 9 Ethiopia new Set of Sheka Forest (Nono Sale and Garba-Dima forests) 10 Kenya KEN4 Kianyaga Valleys Nature Kenya 11 Kenya KEN9 Lake Ol' Bolossat National Museums of Kenya, CCV 12 Kenya KEN11 Masai Mara The Peregrine Fund 13 Kenya KEN11 Masai Mara The Peregrine Fund 14 Kenya KEN16 Mt Kenya National Museums of Kenya Nature Kenya 15 Malawi MWI Dedza Forest Reserve Wildlife Action Group 16 Malawi MSI10 Zomba Mountains Gardens 17 Malawi MSI10 Zomba Mountains Gardens 18 Mozambique fwMOZ1 Lake Malawi, Mozambique Mozambique MOZ1 Chimanimani Mountains Maputo, Royal Botanic Gardens-Kew 20 Mozambique MOZ3 Mount Chiperone South Africa National Biodiversity Inst. 21 Mozambique MOZ4 Mount Mabu Fauna & Flora International Additive Adventures/Legado 23 Mozambique New Mount Inago South Africa National Biodiversity Inst. 24 Mozambique New Mount Ribaue Biodiversity Inst. 25 Mozambique New Mount Ribaue Biodiversity Inst. 26 Rwanda RWA1 Cyamudongo Forest Wildlife Conservation Society 27 Rwanda RWA2 Gishwati FHA 28 Rwanda RWA3 Nyungwe NP Wildlife Conservation Society 30 Royania TZA11 Livingstone Mountains Sulddife Conservation Society 31 Tanzania TZA4 East Usambara Mountains Wildlife Conservation Society 34 Misouri Botanical Garden 35 Wildlife Conservation Society 36 Missouri Botanical Garden 37 Misouri Botanical Garden 38 Misouri Botanical Garden 39 Misouri Botanical Garden 30 South SSD1 Imatong Mountains Sulddife Conservation Society 31 Tanzania TZA41 Nigomba Ergests 31 Tanzania TZA41 Nigomba Ergests	5	Ethiopia	ETH36		
Ethiopia ETHOP Sneka Forest Conservation					
8 Ethiopia ETH76 Wadela (Wadila) BfDE 9 Ethiopia new Sale and Garba-Dima forests) Mettu University 10 Kenya KEN4 Kianyaga Valleys Nature Kenya 11 Kenya KEN91 Lake Ol' Bolossat National Museums of Kenya, CCV 12 Kenya KEN16 Mt Kenya National Museums of Kenya 13 Kenya KEN16 Mt Kenya National Museums of Kenya 14 Kenya KEN16 Mt Kenya National Museums of Kenya 15 Malawi MWI Dedza Forest Reserve Wildlife Action Group 16 Malawi MWIZ Misuku Hills FR (including Mugesse) Action for Environmental Sustainability 17 Malawi MSI10 Zomba Mountains National Herbarium-Botanic Gardens 18 Mozambique MOZ1 Lake Malawi, Mozambique Madawilderness Community 19 Mozambique MOZ3 Mount Chiperone South Africa National Biodiversity 20 Mozambique MOZ4	6	Ethiopia	ETH69	Sheka Forest	
Sethiopia new Sale and Garba-Dima forests	7	Ethiopia	ETH73	Sof Omar	Botanic Gardens Conservation Int.
Sale and Garba-Dima forests Mettu Oniversity	8	Ethiopia	ETH76	Wadela (Wadila)	BfDE
Sale and Garba-Dima Forests) Nature Kenya	۵	Ethionia	now	West of Sheka Forest (Nono	Mottu University
11		Еппоріа	_	Sale and Garba-Dima forests)	,
12		Kenya			
13					
14 Kenya KEN19 Mukurweini Valleys Nature Kenya 15 Malawi MWI Dedza Forest Reserve Wildlife Action Group 16 Malawi MWI2 Misuku Hills FR (including Mugesse) Action for Environmental Sustainability 17 Malawi MSI10 Zomba Mountains National Herbarium-Botanic Gardens 18 Mozambique fwMOZ1 Lake Malawi, Mozambique Manda Wilderness Community Trust 19 Mozambique MOZ1 Chimanimani Mountains Museu de Historia Natural de Maputo, Royal Botanic Gardens-Kew 20 Mozambique MOZ3 Mount Chiperone South Africa National Biodiversity Inst. 21 Mozambique MOZ4 Mount Mabu Fauna & Flora International 22 Mozambique New Mount Inago South Africa National Biodiversity Inst. 24 Mozambique New Njesi Plateau Biodiversity Inventory for Conservation 25 Mozambique New Mount Ribaue South Africa National Biodiversity Inst. 26 Rwanda RWA1 Cyamudongo Forest <td></td> <td></td> <td></td> <td></td> <td></td>					
15					
16 Malawi MWI2 Misuku Hills FR (including Mugesse) Action for Environmental Sustainability 17 Malawi MSI10 Zomba Mountains National Herbarium-Botanic Gardens 18 Mozambique fwMOZ1 Lake Malawi, Mozambique Manda Wilderness Community Trust 19 Mozambique MOZ1 Chimanimani Mountains Museu de Historia Natural de Maputo, Royal Botanic Gardens-Kew 20 Mozambique MOZ3 Mount Chiperone South Africa National Biodiversity Inst. 21 Mozambique MOZ4 Mount Mabu Fauna & Flora International 22 Mozambique New Mount Inago South Africa National Biodiversity Inst. 24 Mozambique New Njesi Plateau Biodiversity Inventory for Conservation 25 Mozambique New Mount Ribaue South Africa National Biodiversity Inst. 26 Rwanda RWA1 Cyamudongo Forest Wildlife Conservation Society 27 Rwanda RWA2 Gishwati Dian Fossey Gorilla Foundation Int FHA 28 Rwanda RWA3 Nyungwe NP Wildlife Conservation Society 29 <t< td=""><td></td><td></td><td></td><td></td><td></td></t<>					
Malawi	15	Malawi	MWI		
Malawi MSI10 Zomba Mountains National Herbarium-Botanic Gardens	16	Malawi	MWI2		
17 Malawi MSI10 Zomba Mountains Gardens 18 Mozambique fwMOZ1 Lake Malawi, Mozambique Trust 19 Mozambique MOZ1 Chimanimani Mountains Maputo, Royal Botanic Gardens-Kew South Africa National Biodiversity Inst. 20 Mozambique MOZ4 Mount Mabu Fauna & Flora International Additive Adventures/Legado 21 Mozambique MOZ6 Mount Namuli Additive Adventures/Legado 23 Mozambique New Mount Inago South Africa National Biodiversity Inst. 24 Mozambique New Njesi Plateau South Africa National Biodiversity Inst. 25 Mozambique New Mount Ribaue South Africa National Biodiversity Inst. 26 Rwanda RWA1 Cyamudongo Forest Wildlife Conservation Society 27 Rwanda RWA2 Gishwati Dian Fossey Gorilla Foundation Int FHA 28 Rwanda RWA3 Nyungwe NP Wildlife Conservation Society 29 Rwanda RWA5 Rugezi Marsh RWCA, ICF 30 South South Sola Imatong Mountains South Sudan Tanzania TZA1 Livingstone Mountains Wildlife Conservation Society 31 Tanzania TZA1 Livingstone Mountains Wildlife Conservation Society 32 Tanzania TZA1 Niombe Forests Wildlife Conservation Society Missouri Botanical Garden Wildlife Conservation Society Wildlife Conservation Society				Mugesse)	
18MozambiquefwMOZ1Lake Malawi, MozambiqueManda Wilderness Community Trust19MozambiqueMOZ1Chimanimani MountainsMuseu de Historia Natural de Maputo, Royal Botanic Gardens-Kew20MozambiqueMOZ3Mount ChiperoneSouth Africa National Biodiversity Inst.21MozambiqueMOZ4Mount MabuFauna & Flora International22MozambiqueMOZ6Mount NamuliAdditive Adventures/Legado23MozambiqueNewMount InagoSouth Africa National Biodiversity Inst.24MozambiqueNewNjesi PlateauBiodiversity Inventory for Conservation25MozambiqueNewMount RibaueSouth Africa National Biodiversity Inst.26RwandaRWA1Cyamudongo ForestWildlife Conservation Society27RwandaRWA2GishwatiDian Fossey Gorilla Foundation Int FHA28RwandaRWA3Nyungwe NPWildlife Conservation Society29RwandaRWA5Rugezi MarshRWCA, ICF30South SudanSSD1Imatong MountainsEast Africa Plant Red List Authority31TanzaniaTZA4East Usambara MountainsNature Tanzania32TanzaniaTZA11Livingstone MountainsWildlife Conservation Society34TanzaniaTZA21Niombe ForestsWildlife Conservation Society,	17	Malawi	MSI10	Zomba Mountains	
18 Mozambique MOZ1 Lake Malawi, Mozambique Trust 19 Mozambique MOZ1 Chimanimani Mountains Museu de Historia Natural de Maputo, Royal Botanic Gardens-Kew South Africa National Biodiversity Inst. 21 Mozambique MOZ4 Mount Mabu Fauna & Flora International 22 Mozambique MOZ6 Mount Namuli Additive Adventures/Legado 23 Mozambique New Mount Inago South Africa National Biodiversity Inst. 24 Mozambique New Njesi Plateau Biodiversity Inventory for Conservation 25 Mozambique New Mount Ribaue South Africa National Biodiversity Inst. 26 Rwanda RWA1 Cyamudongo Forest Wildlife Conservation Society 27 Rwanda RWA2 Gishwati Dian Fossey Gorilla Foundation Int FHA 28 Rwanda RWA3 Nyungwe NP Wildlife Conservation Society 29 Rwanda RWA5 Rugezi Marsh RWCA, ICF 30 South SSD1 Imatong Mountains East Africa Plant Red List Authority 31 Tanzania TZA4 East Usambara Mountains Nature Tanzania 32 Tanzania TZA11 Livingstone Mountains Missouri Botanical Garden 34 Tanzania TZA11 Nigmbe Forests Wildlife Conservation Society Wildlife Conservation Society Wildlife Conservation Society Wildlife Conservation Society Wildlife Conservation Society Wildlife Conservation Society Missouri Botanical Garden Wildlife Conservation Society Wildlife Conservation Society					
Mozambique	18	Mozambique	fwMOZ1	Lake Malawi, Mozambique	,
Mozambique		-			
Mozambique MOZ3 Mount Chiperone South Africa National Biodiversity Inst.	10	Mozambigue	MOZ1	Chimanimani Mountains	
20MozambiqueMOZ3Mount ChiperoneSouth Africa National Biodiversity Inst.21MozambiqueMOZ4Mount MabuFauna & Flora International22MozambiqueMOZ6Mount NamuliAdditive Adventures/Legado23MozambiqueNewMount InagoSouth Africa National Biodiversity Inst.24MozambiqueNewNjesi PlateauBiodiversity Inventory for Conservation25MozambiqueNewMount RibaueSouth Africa National Biodiversity Inst.26RwandaRWA1Cyamudongo ForestWildlife Conservation Society27RwandaRWA2GishwatiDian Fossey Gorilla Foundation Int FHA28RwandaRWA3Nyungwe NPWildlife Conservation Society29RwandaRWA5Rugezi MarshRWCA, ICF30South South SudanSSD1Imatong MountainsEast Africa Plant Red List Authority31TanzaniaTZA4East Usambara MountainsNature Tanzania32TanzaniaTZA11Livingstone MountainsWildlife Conservation Society34TanzaniaTZA15Mount HanangMissouri Botanical Garden34TanzaniaTZA21Niombe ForestsWildlife Conservation Society,	15	Mozambique		Chimaninani Piodricanis	
Mozambique MOZ4 Mount Mabu Fauna & Flora International		_			
21MozambiqueMOZ4Mount MabuFauna & Flora International22MozambiqueMOZ6Mount NamuliAdditive Adventures/Legado23MozambiqueNewMount InagoSouth Africa National Biodiversity Inst.24MozambiqueNewNjesi PlateauBiodiversity Inventory for Conservation25MozambiqueNewMount RibaueSouth Africa National Biodiversity Inst.26RwandaRWA1Cyamudongo ForestWildlife Conservation Society27RwandaRWA2GishwatiDian Fossey Gorilla Foundation Int FHA28RwandaRWA3Nyungwe NPWildlife Conservation Society29RwandaRWA5Rugezi MarshRWCA, ICF30South SudanSSD1Imatong MountainsEast Africa Plant Red List Authority31TanzaniaTZA4East Usambara MountainsNature Tanzania32TanzaniaTZA11Livingstone MountainsWildlife Conservation Society33TanzaniaTZA15Mount HanangMissouri Botanical Garden34TanzaniaTZA21Nigmba ForestsWildlife Conservation Society,	20	Mozambique	MOZ3	Mount Chiperone	=
22MozambiqueMOZ6Mount NamuliAdditive Adventures/Legado23MozambiqueNewMount InagoSouth Africa National Biodiversity Inst.24MozambiqueNewNjesi PlateauBiodiversity Inventory for Conservation25MozambiqueNewMount RibaueSouth Africa National Biodiversity Inst.26RwandaRWA1Cyamudongo ForestWildlife Conservation Society27RwandaRWA2GishwatiDian Fossey Gorilla Foundation Int FHA28RwandaRWA3Nyungwe NPWildlife Conservation Society29RwandaRWA5Rugezi MarshRWCA, ICF30South SudanSSD1Imatong MountainsEast Africa Plant Red List Authority31TanzaniaTZA4East Usambara MountainsNature Tanzania32TanzaniaTZA11Livingstone MountainsWildlife Conservation Society33TanzaniaTZA15Mount HanangMissouri Botanical Garden34TanzaniaTZA21Nigmbe ForestsWildlife Conservation Society	21	Mozambique	MOZ4	Mount Mabu	Fauna & Flora International
23MozambiqueNewMount InagoSouth Africa National Biodiversity Inst.24MozambiqueNewNjesi PlateauBiodiversity Inventory for Conservation25MozambiqueNewMount RibaueSouth Africa National Biodiversity Inst.26RwandaRWA1Cyamudongo ForestWildlife Conservation Society27RwandaRWA2GishwatiDian Fossey Gorilla Foundation Int FHA28RwandaRWA3Nyungwe NPWildlife Conservation Society29RwandaRWA5Rugezi MarshRWCA, ICF30South SudanSSD1Imatong MountainsEast Africa Plant Red List Authority31TanzaniaTZA4East Usambara MountainsNature Tanzania32TanzaniaTZA11Livingstone MountainsWildlife Conservation Society33TanzaniaTZA15Mount HanangMissouri Botanical Garden34TanzaniaTZA21Niombe ForestsWildlife Conservation Society,					
24 Mozambique New Njesi Plateau Biodiversity Inventory for Conservation 25 Mozambique New Mount Ribaue South Africa National Biodiversity Inst. 26 Rwanda RWA1 Cyamudongo Forest Wildlife Conservation Society 27 Rwanda RWA2 Gishwati Dian Fossey Gorilla Foundation Int FHA 28 Rwanda RWA3 Nyungwe NP Wildlife Conservation Society 29 Rwanda RWA5 Rugezi Marsh RWCA, ICF 30 South SSD1 Imatong Mountains East Africa Plant Red List Authority 31 Tanzania TZA4 East Usambara Mountains Nature Tanzania 32 Tanzania TZA11 Livingstone Mountains Wildlife Conservation Society 34 Tanzania TZA21 Nigmbe Forests Wildlife Conservation Society,	22	Mazambiaua	Now	Mount Ingg	
Conservation South Africa National Biodiversity Inst.	23	Mozambique	new	Mount mago	
25 Mozambique New Mount Ribaue South Africa National Biodiversity Inst.	24	Mozambiguo	Now	Niosi Platoau	Biodiversity Inventory for
26 Rwanda RWA1 Cyamudongo Forest Wildlife Conservation Society 27 Rwanda RWA2 Gishwati Dian Fossey Gorilla Foundation Int FHA 28 Rwanda RWA3 Nyungwe NP Wildlife Conservation Society 29 Rwanda RWA5 Rugezi Marsh RWCA, ICF 30 South Sudan SSD1 Imatong Mountains East Africa Plant Red List Authority 31 Tanzania TZA4 East Usambara Mountains Nature Tanzania 32 Tanzania TZA11 Livingstone Mountains Wildlife Conservation Society 33 Tanzania TZA15 Mount Hanang Missouri Botanical Garden 34 Tanzania TZA21 Nigmbe Forests Wildlife Conservation Society,	24	Mozambique	New	Njesi riateau	
26 Rwanda RWA1 Cyamudongo Forest Wildlife Conservation Society 27 Rwanda RWA2 Gishwati Dian Fossey Gorilla Foundation Int FHA 28 Rwanda RWA3 Nyungwe NP Wildlife Conservation Society 29 Rwanda RWA5 Rugezi Marsh RWCA, ICF 30 South Sudan SSD1 Imatong Mountains East Africa Plant Red List Authority 31 Tanzania TZA4 East Usambara Mountains Nature Tanzania 32 Tanzania TZA11 Livingstone Mountains Wildlife Conservation Society 33 Tanzania TZA15 Mount Hanang Missouri Botanical Garden 34 Tanzania TZA21 Nigmbe Forests Wildlife Conservation Society,	25	Mozambique	New	Mount Ribaue	•
27RwandaRWA2GishwatiDian Fossey Gorilla Foundation Int FHA28RwandaRWA3Nyungwe NPWildlife Conservation Society29RwandaRWA5Rugezi MarshRWCA, ICF30South SudanSSD1Imatong MountainsEast Africa Plant Red List Authority31TanzaniaTZA4East Usambara MountainsNature Tanzania32TanzaniaTZA11Livingstone MountainsWildlife Conservation Society33TanzaniaTZA15Mount HanangMissouri Botanical Garden34TanzaniaTZA21Niombe ForestsWildlife Conservation Society,		Mozambique	New	Flouric Ribude	Inst.
27RwandaRWA2GishwatiDian Fossey Gorilla Foundation Int FHA28RwandaRWA3Nyungwe NPWildlife Conservation Society29RwandaRWA5Rugezi MarshRWCA, ICF30South SudanSSD1Imatong MountainsEast Africa Plant Red List Authority31TanzaniaTZA4East Usambara MountainsNature Tanzania32TanzaniaTZA11Livingstone MountainsWildlife Conservation Society33TanzaniaTZA15Mount HanangMissouri Botanical Garden34TanzaniaTZA21Niombe ForestsWildlife Conservation Society,					
27RWandaRWA2GISHWattFHA28RwandaRWA3Nyungwe NPWildlife Conservation Society29RwandaRWA5Rugezi MarshRWCA, ICF30South SudanSSD1Imatong MountainsEast Africa Plant Red List Authority31TanzaniaTZA4East Usambara MountainsNature Tanzania32TanzaniaTZA11Livingstone MountainsWildlife Conservation Society33TanzaniaTZA15Mount HanangMissouri Botanical Garden34TanzaniaTZA21Niembe ForestsWildlife Conservation Society,	26	Rwanda	RWA1	Cyamudongo Forest	
28RwandaRWA3Nyungwe NPWildlife Conservation Society29RwandaRWA5Rugezi MarshRWCA, ICF30South SudanSSD1Imatong MountainsEast Africa Plant Red List Authority31TanzaniaTZA4East Usambara MountainsNature Tanzania32TanzaniaTZA11Livingstone MountainsWildlife Conservation Society33TanzaniaTZA15Mount HanangMissouri Botanical Garden34TanzaniaTZA21Niombe ForestsWildlife Conservation Society,	27	Rwanda	RWA2	Gishwati	·
29RwandaRWA5Rugezi MarshRWCA, ICF30South SudanSSD1Imatong MountainsEast Africa Plant Red List Authority31TanzaniaTZA4East Usambara MountainsNature Tanzania32TanzaniaTZA11Livingstone MountainsWildlife Conservation Society33TanzaniaTZA15Mount HanangMissouri Botanical Garden34TanzaniaTZA21Niombe ForestsWildlife Conservation Society,	20	Dwanda	DWAS	Nyungwo ND	
30South SudanSSD1Imatong MountainsEast Africa Plant Red List Authority31TanzaniaTZA4East Usambara MountainsNature Tanzania32TanzaniaTZA11Livingstone MountainsWildlife Conservation Society33TanzaniaTZA15Mount HanangMissouri Botanical Garden34TanzaniaTZA21Niombe ForestsWildlife Conservation Society,					
Sudan SSD1 Imation Mountains East Africa Plant Red List Authority 31 Tanzania TZA4 East Usambara Mountains Nature Tanzania 32 Tanzania TZA11 Livingstone Mountains Wildlife Conservation Society 33 Tanzania TZA15 Mount Hanang Missouri Botanical Garden 34 Tanzania TZA21 Nigmbe Forests Wildlife Conservation Society,					·
31 Tanzania TZA4 East Usambara Mountains Nature Tanzania 32 Tanzania TZA11 Livingstone Mountains Wildlife Conservation Society 33 Tanzania TZA15 Mount Hanang Missouri Botanical Garden 34 Tanzania TZA21 Niombe Forests Wildlife Conservation Society,	30		SSD1	Imatong Mountains	East Africa Plant Red List Authority
32 Tanzania TZA11 Livingstone Mountains Wildlife Conservation Society 33 Tanzania TZA15 Mount Hanang Missouri Botanical Garden 34 Tanzania TZA21 Niombe Forests Wildlife Conservation Society,	31		TZA4	East Usambara Mountains	Nature Tanzania
33 Tanzania TZA15 Mount Hanang Missouri Botanical Garden 34 Tanzania TZA21 Niombe Forests Wildlife Conservation Society,					
34 Tanzania TZA21 Niombe Forests Wildlife Conservation Society,					
ForConsult, SATAFO	34	Tanzania	TZA21	Njombe Forests	
35 Tanzania New Nou Forest Missouri Botanical Garden	35	Tanzania	New	Nou Forest	

No.	Country	Site No.	Site Name	Grantee
36	Uganda	UGA20	Murchison Falls	Wildlife Conservation Society, Nature Uganda
37	Zambia	ZMB1	Mafinga Hills	BirdWatch Zambia, WECSZ
38	Zimbabwe	ZWE2	Chimanimani Mountains	Natural History Museum of Zimbabwe, BirdLife Zimbabwe
39	Zimbabwe	ZWE3	Chirinda Forest	Natural History Museum of Zimbabwe
40	Zimbabwe	ZWE4	Nyanga Mountains	Natural History Museum of Zimbabwe
41	Zimbabwe	ZWE5	Stapleford Forest	BirdLife Zimbabwe
42			Natural History Museum of Zimbabwe	

6.2. Key Biodiversity Areas

The ecosystem profile identified 310 KBAs in 2011 using an IUCN methodology from 2007¹ (Langhammer *et al.* 2007), which at the time, represented "state of the science" with standards for determining what qualified as a KBA, the documentation required, and determination of boundaries. Understanding that allocated funding would not be sufficient to work in all 310 sites, the Profile team then used a qualitative process to prioritize 47 sites based on criteria such as threat level, number of species, irreplaceability, and availability of funding. Further, Investment Priority 2.3 specifically called for the identification of new KBAs.

Nine years later, a summary of interventions versus intentions shows that CEPF worked in 81 KBAs, per the table below, and that as discussed further, can claim direct influence leading to work in two additional KBAs.

Table 14. Summary of Work in Priority KBAs, Other KBAs, and New KBAs

Priority KBAs	Other KBAs	New KBAs	Total
37/47	37/263	7/0	81

Table 15 shows the originally identified 76 KBAs (out of a total of 310) with either direct support or where CEPF's profile led to work taking place. For transparency and accountability, Table 16 lists the 10 priority KBAs where CEPF did *not* work. Table 17 lists the seven newly identified KBAs.

From 2012 until 2020, there were multiple factors that influenced where CEPF worked. First, CEPF could only work in locations from where it received viable proposals from appropriately qualified and eligible CSOs. Thus, as shown in Table 16, there was no work in five priority KBAs in Yemen due to the inception of armed conflict. The ecosystem profile team could not have predicted this. Grantees themselves, despite plans presented in their proposals, had to respond to the opportunities available to them. Specifically, Bahir Dar University intended to work upstream in the Little Abbai River (KBA ETH 54), but ultimately ended up working in the wetlands area at the mouth of the river as it flowed into Lake Tana (fwETH 4).

¹ Identification and Gap Analysis of Key Biodiversity Areas: Targets for Comprehensive Protected Area Systems. Langhammer, et al. 2007.

Second, the KBA methodology changed in 2016² (IUCN 2016), raising questions about the status of some of the 310 KBAs. Specifically, this applied to the Congolese portion of Lake Tanganyika (fwCOD 4), the Tanzanian portion of Lake Tanganyika (fwTZA 5), and the Malawian portion of Lake Malawi (fwMWI 1). On these large lakes, CEPF decided that: (1) it could not resolve certain questions (e.g., is Lake Tanganyika one management unit or four?); (2) the scope and scale of funding required to make a difference in these lakes vastly exceeded the resources CEPF had available; and (3) the best actors to lead work on these large water bodies were government agencies and lake basin authorities. Thus, instead of attempting to fund work directly intervening in any of these three KBAs, CEPF cofunded overarching efforts, such as a grant to The Nature Conservancy to promote the Great Lakes Basin Initiative.

Simultaneous to not working in nine priority KBAs, for the reasons stated above, CEPF directly supported work in 37 additional KBAs that were not identified as priorities in the ecosystem profile. In this way, CEPF and the RIT adapted to the requests of grantees and new opportunities that presented themselves. In particular, this includes much of the livelihood work of Strategic Direction 1. For example, in Ethiopia, there is strong support for the biosphere reserve concept. The Kaffa-Yayu Coffee Biosphere Reserve corridor encompasses three KBAs, Bonga, Sheka, and Yayu, of which only Sheka was originally prioritized. The grantee, MELCA, initiated closer collaboration between the three Biosphere Reserves/KBAs in the corridor.

Other elements of the investment strategy necessitated grant making outside of the priority KBAs, such as Investment Priority 2.2 on site safeguards, where grantees like the Indigenous Heartland Association responded to imminent threats to the Ngorongoro Conservation Area (TZA19) by using EIA procedures, and Investment Priority 2.3 on KBA identification, where grantees like Botanical Gardens Conservation International went to Sof Omar (ETH73) to do plant surveys.

Over a seven-year program, it is also unsurprising that the priorities, decided in 2011, would change. Most notably, when the profile was written, no KBAs in Kenya or Uganda were prioritized for CEPF support, with the argument being there was already *relatively* enough funding going to the two countries and that collective civil society capacity was already high enough. However, during the mid-term assessment in 2015, the Advisory Board considered the lack of qualified applicants in other hotspot countries, at that time, to implement work on Investment Priorities 3.1 (carbon) and 3.2 (PES). The team recognized that the best opportunities for those Investment Priorities lay in Kenya and Uganda. The Advisory Board further advised that to best make use of the additional funding from the GEF, which highlighted support for co-management agreements for the management of protected areas, grants consolidate around Kenya, Rwanda, Tanzania, and Uganda. This conscious decision led to investment in at least 23 additional sites.

Investment Priority 2.3 allowed for the notion that KBA science in such a large geography was not comprehensive at the time of the ecosystem profile, thereby supporting application of the KBA standard and research into new locations. CEPF grantees identified seven new KBAs (Table 17). The work for six of these was completed directly by science-based institutions: Biodiversity Inventory for Conservation, Mettu University, Missouri Botanical Garden, and the South Africa National Biodiversity Institute. The seventh, in Laikipia County in Kenya, was done by the RIT itself, BirdLife, where the RIT worked with a motivated landowner who had full data justifying the designation of Ol'Are Nyiro as a KBA.

-

² Global Standard for the Identification of Key Biodiversity Areas. IUCN. 2016.

This led to an additional role that the RIT played in relation to the goals of the ecosystem profile. By identifying 310 KBAs at the outset of the investment phase, the ecosystem profile contributed to the global knowledge base and encourage other actors, particularly national government and other donors, to use the list of KBAs as an agenda for action, a signal for the directing of resources. In part due to the list of KBAs in the ecosystem profile and with the coordination of the RIT, Conservation International supported work in two additional KBAs as part of the Women in Healthy Sustainable Societies program. By further argument, there was other government- and donor-funded work taking place in the full list of KBAs with which the RIT coordinated, as possible. For example, the Macarthur Foundation supported work in various "CEPF KBAs" in the Rusizi River basin and Lake Kivu as part of its Climate Resilient Altitudinal Gradient (CRAG) program. The RIT provided broad support to this work and tried to incorporate the landscape management approach embodied by CRAG into the water-based ecosystem services grants of Strategic Direction 3.

Table 15. KBAs with Project Interventions (priority KBAs per the ecosystem profile in gray)

No.	Map No.	Country	KBA Name	Corridor	Area (Ha)	Organization
1	BDI1	Burundi	Bururi Forest Nature Reserve	Itombwe - Nyungwe	1,525	ABN
2	BDI2	Burundi	Kibira National Park	Itombwe - Nyungwe	36,768	RA; ACVE; ODEB; Resilience Now; ARCOS
3	fwBDI2	Burundi	Lake Tanganyika Burundi	Itombwe - Nyungwe	184,775	BNA
4	COD4	DRC	Itombwe Mountains	Itombwe - Nyungwe	820,796	WCS
5	COD5	DRC	Kahuzi-Biega National Park	Itombwe - Nyungwe	561,784	Horizon Nature; ARCOS
6	COD7	DRC	Luama-Katanga-Mt. Kabobo	Kabobo - Margungu	254,423	WCS; MUSE
7	fwCOD9	DRC	Tanganyika Lake Shore / Kabobo Tributaries	Kabobo-Margungu	218,290	WCS
8	ETH3	Ethiopia	Aliyu Amba – Dulecha	None	6,985	Lem; BfDE; Gondar U.
9	ETH6	Ethiopia	Ankober - Debre Sina Escarpment	None	18,518	SUNARMA; BfDE; Gondar U.
10	ETH9	Ethiopia	Awi Zone	None	160,805	BfDE
11	ETH11	Ethiopia	Bale Mountains National Park	Bale Mountain Massif	957,296	Oxford U.
12	ETH15	Ethiopia	Bonga Forest	Kaffa-Yayu Biosphere	164,872	MELCA
13	ETH21	Ethiopia	Choke Mountains	Lake Tana Catchment	108,535	Oxford U.
14	ETH36	Ethiopia	Guassa Plateau	None	31,310	FZS; BfDE
15	ETH61	Ethiopia	Mount Guna	Lake Tana Catchment	20,477	ORDA; Oxford U.; Gondar U.
16	ETH69	Ethiopia	Sheka Forest (Metu-Gore- Tepi)	Kaffa-Yayu Biosphere	369,963	MELCA; OSD; GPRDO; Pixels on Screen
17	ETH73	Ethiopia	Sof Omar	None	18,218	BCGI
18	ETH76	Ethiopia	Wadela (Wadila)	None	234,375	Oxford U.; Gondar U.; BfDE
19	ETH78	Ethiopia	Yayu Coffee Biosphere Reserve	Kaffa-Yayu Biosphere	229,718	MELCA; PHE
20	fwETH4	Ethiopia	Lake Tana	Lake Tana Catchment	305,499	AAU; BDU
21	KEN1	Kenya	Aberdare Mountains	Mt Kenya-Aberdare	185,165	Wetlands International
22	KEN3	Kenya	Chyulu Hills	None	40,747	MWCT; AWF
23	KEN4	Kenya	Kianyaga Valleys	Mt Kenya-Aberdare	60,455	Nature Kenya
24	KEN5	Kenya	Kikuyu Escarpment forest	Mt Kenya-Aberdare	37,451	KENVO
25	KEN8	Kenya	Lake Bogoria National Reserve	Mt Kenya-Aberdare	14,965	Nature Kenya; Pixels on Screen
26	KEN9	Kenya	Lake Ol' Bolossat	Mt Kenya-Aberdare	4,649	EAWLS; CCV; NMK; Pixels on Screen
27	KEN10	Kenya	Marsabit	None	69,767	SAF
28	KEN11	Kenya	Masai Mara	None	525,364	Peregrine Fund
29	KEN12	Kenya	Matthews Range	None	197,981	CI-WHS grantee (FFI)

No.	Map No.	Country	KBA Name	Corridor	Area (Ha)	Organization	
30	KEN16	Kenya	Mount Kenya	Mt Kenya-Aberdare	257,996	Nature Kenya; NMK; Wetlands Int.	
31	KEN19	Kenya	Mukurweini valleys	Mt Kenya-Aberdare	111,738	Nature Kenya	
32	KEN22	Kenya	South Nguruman	None	170,613	CI-WHSS grantee	
33	MWI1	Malawi	Dedza Forest Reserve	None	18,867	WESM; WAG	
34	MWI2	Malawi	Misuku Hills Forest Reserves	Northern Niassa	2,724	MBA; AfES; SRGDI	
35	MWI5	Malawi	Ntichisi Mountain Forest Reserve	None	19,771	WESM	
36	MWI10	Malawi	Zomba Mountains	None	14,651	NHBG	
37	MOZ1	Mozambique	Chimanimani Mountains	Chimanimani-Nyanga	170,750	MICAIA; RBG Kew; E. Mondlane U.; MHN	
38	MOZ3	Mozambique	Mount Chiperone	None	16,257	Verde Azul; SANBI	
39	MOZ4	Mozambique	Mount Mabu	None	6,089	FFI	
40	MOZ6	Mozambique	Mount Namuli	None	161,902	Additive Adv.; Khaiya Editores; LUPA	
41	fwMOZ1	Mozambique	Lake Malawi Mozambique	None	685,997	MWCT; UCA	
42	RWA1	Rwanda	Cyamudongo Forest	Itombwe - Nyungwe	412	ARECO; Resilience Now	
43	RWA2	Rwanda	Gishwati	Virunga - Murchison	27,094	FHA; DFGFI; Nature Rwanda; Pixels on Screen	
44	RWA3	Rwanda	Mukura Reserve	Virunga - Murchison	4,117	FHA	
45	RWA4	Rwanda	Nyungwe National Park	Itombwe - Nyungwe	101,579	WCS; SDS Ltd.	
46	RWA5	Rwanda	Rugezi Marsh	Virunga - Murchison	10,291	EWT; RWCA; ICF	
47	RWA6	Rwanda	Volcans National Park	Virunga - Murchison	15,907	IGCP	
48	fwRWA3	Rwanda	Lake Kivu Rwanda	Itombwe - Nyungwe	97,732	APEIER	
49	SSD1	South Sudan	Imatong mountains	None	572,458	Wetlands International; EAPRLA	
50	TZA4	Tanzania	East Usambara Mountains	Usambara-S. Pare	38,776	Nature Tanzania	
51	TZA7	Tanzania	Greater Mahale	Greater Mahale	1,944,602	FFI; FZS	
52	TZA10	Tanzania	Kitulo Plateau	Northern Niassa	64,996	WCS	
53	TZA11	Tanzania	Livingstone Mountains Forests	Northern Niassa	7,154	WCS	
54	TZA14	Tanzania	Mbeya Range	Northern Niassa	14,767	WCS	
55	TZA15	Tanzania	Mount Hanang	None	5,889	MBG	
56	TZA17	Tanzania	Mount Rungwe	Northern Niassa	45,343	AWF; WCS	
57	TZA19	Tanzania	Ngorongoro Conservation Area	None	810,001	IHO	
58	TZA21	Tanzania	Njombe forests	Northern Niassa	185	Development Impact, SATAFO; Sokoine U.; WCS	
59	TZA23	Tanzania	Poroto Ridge	Northern Niassa	11,175	WCS	
60	TZA26	Tanzania	Udzungwa Mountains	Udzungwa - Uluguru	541,404	TFCG	

No.	Map No.	Country	KBA Name	Corridor	Area (Ha)	Organization
61	fwTZA8	Tanzania	Malagarasi River system	Greater Mahale	356,285	NYDT; WCS; Governance Links
62	UGA2	Uganda	Bugoma Central Forest Reserve	Virunga - Murchison	64,660	CSWCT
63	UGA4	Uganda	Bwindi Impenetrable National Park	Virunga - Murchison	31,933	MUST, IGCP
64	UGA5	Uganda	Echuya Forest Reserve	Virunga - Murchison	3,580	KIWOCEDU
65	UGA20	Uganda	Murchison Falls National Park	Virunga - Murchison	387,315	AWF; WCS; Nature Uganda; Gulu U.
66	YEM3	Yemen	High Mountains of Ibb	Arabian Peninsula	163,266	FEW
67	YEM17	Yemen	Jabal Sumarah	Arabian Peninsula	36,555	FEW
68	YEM23	Yemen	Udayn	Arabian Peninsula	13,408	FEW
69	ZMB1	Zambia	Mafinga Hills	Northern Niassa	18,721	WECSZ; Birdwatch Zambia
70	ZMB4	Zambia	Sumbu Nat. Park / Tondwa GMA	Kabobo - Margungu	271,383	CLT
71	fwZMB2	Zambia	Lake Tanganyika Zambia	Kabobo - Margungu	204,173	CLT
72	ZWE2	Zimbabwe	Chimanimani Mountains Zimbabwe	Chimanimani-Nyanga	21,437	BLZ; MICAIA; Tsuro Trust; NHMZ
73	ZWE3	Zimbabwe	Chirinda Forest	Chimanimani-Nyanga	954	NHMZ; BLZ
74	ZWE4	Zimbabwe	Nyanga Mountains	Chimanimani-Nyanga	28,863	NHMZ; BLZ
75	ZWE5	Zimbabwe	Stapleford Forest	Chimanimani-Nyanga	23,223	BLZ
76	ZWE6	Zimbabwe	Vumba Highlands	Chimanimani-Nyanga	25,385	NHMZ; BLZ
•				Total	13,443,854	

Table 16. Priority KBAs in Which No CEPF-funded Work Took Place

No.	Map No.	Country	KBA Name	Corridor	Area (Ha)	Protection Status	Comment
1	fwCOD3	DRC	Lake Kivu DRC	Itombwe-Nyungwe landscape	97,732	Unprotected	Revised analysis
2	fwCOD4	DRC	Lake Tanganyika DRC	Kabobo - Margungu	149,625	Partial	Revised analysis
3	ETH54	Ethiopia	Little Abbai River	Lake Tana Catchment	86,570	Unprotected	Bahir Dar University project changed location
4	fwMWI1	Malawi	Lake Malawi Malawi	Northern Niassa	2,230,291	Partial	Revised analysis
5	fwTZA5	Tanzania	Lake Tanganyika Tanzania	Greater Mahale	1,327,650	Partial	Revised analysis
6	YEM10	Yemen	Jabal Iraf	Arabian Peninsula	7,679	Unprotected	Armed conflict
7	YEM13	Yemen	Jabal Raymah	Arabian Peninsula	107,371	Unprotected	Armed conflict
8	YEM4	Yemen	Hujjariyah	Arabian Peninsula	56,457	Unprotected	Armed conflict
9	YEM6	Yemen	Jabal al-Nabi Shuayb	Arabian Peninsula	5,699	Unprotected	Armed conflict
10	YEM7	Yemen	Jabal Bura	Arabian Peninsula	15,565	Protected	Armed conflict

Table 17. New KBAs Identified in the Hotspot

No.	Map No.	Country	KBA Name	Corridor	Area (Ha)	Protection Status	Organization
1	n/a	Kenya	Ol'Are Nyiro	Mount Kenya-Aberdare	90,000	Unprotected (private reserve)	BirdLife
2	n/a	Ethiopia	Gura Ferda Forest	Kaffa - Yayu Biosphere	45,000	Unprotected	BINCO
3	n/a	Mozambique	Njesi Plateau	None	30,000	Unprotected	BINCO
4	n/a	Tanzania	Nou Forest	None	32,107	Protected (National Forest reserve)	MBG
5	n/a	Ethiopia	Nono Sale and Garba- Dima Forest (West of Sheka Forest)	Kaffa - Yayu Biosphere	401,000	Unprotected	Mettu University
6	n/a	Mozambique	Mount Inago	None	21,000	Unprotected	SANBI
7	n/a	Mozambique	Mount Ribaue	None	17,500	Unprotected	SANBI
				636,607			

Biological Prioritization of KBAs

The text and tables above discuss *where* CEPF grantees worked, in which KBAs. Additionally, the portfolio addressed why conservation efforts should focus on certain KBAs, what the ecosystem profile refers to as "biological prioritization." The profile identified 47 priority sites and 263 non-priorities. Prioritization was based on factors including threats, availability of funding, and importantly, the status of the trigger species at a site. If the site contained the last remaining population of a species on the planet (i.e., an Alliance for Zero Extinction site) or contained a Critically Endangered trigger species, the profile team gave this site the highest priority (identified as a Priority 1 in the profile), followed, successively by sites with Endangered species (Priority 2) and Vulnerable species (Priority 3). Further, there were sites with no globally threatened species, but that were KBAs because of irreplaceability for restricted range and/or congregatory species, which the profile rated as Priority 4 (i.e., the lowest priority).

The method for biological prioritization was useful—it gave the portfolio a set of 47 places to start work. However, the method had a flaw: If knowledge on a site was poor or incomplete, or if conditions changed for the worse over time, the site might receive a lower priority than it deserved. Investment Priority 2.3 recognized this by making grants to assess the underpinnings of the biological prioritization in the locations identified in the table below.

Table 18. Sites with Reassessment of Biological Prioritization

No.	Map No.	Country	KBA Name	Organization	Result
1	ETH73	Ethiopia	Sof Omar	Botanic Gardens Conservation International	Plants surveys raised priority level from 3 to 1.
2	KEN4	Kenya	Kianyaga Valleys	Nature Kenya	Bird, invertebrate, plant, reptile, amphibian, and mammal surveys raised priority level from 3 to 2.
3	KEN19	Kenya	Mukurweini Valleys	Nature Kenya	Bird, invertebrate, plant, reptile, amphibian, and mammal surveys raised priority level from 3 to 2.
4	MWI1	Malawi	Dedza Forest Reserve	Wildlife Action Group	Plant surveys—on orchids— raised priority level from 2 to 1.
5	MWI10	Malawi	Zomba Mountains	National Herbarium and Botanic Gardens	Plant, bird, amphibian, and mammal surveys revealed nine globally threatened species, raising priority from 4 to 1.
6	TZA15	Tanzania	Mount Hanang	Missouri Botanical Garden	Surveys found 15 plant taxa, eight vertebrate species, and six insect species of high conservation value, raising priority from 4 to 2.

The organizations working in these sites filled gaps in information so that future priority-setting exercises will be based on more complete knowledge. For example, Nature Kenya, working in the Kianyaga Valleys, found three species with Endangered conservation status (Myrianthus holstii, Baphia longipedicellata subsp. keniensis, Phrynobatrachus irangi) and

three species with Vulnerable status (*Turdoides hindei, Phrynobatrachus kinangopensis, Dorstenia thikaensis*), suggesting an increase in priority.

Creation, Expansion, and Improved Management of Protected Areas

There is a difference between working in 83 KBAs and having a demonstrable effect on them. While a KBA is a geographic area of importance for biodiversity, the nomenclature is not a statement on the legal status of the area. Some KBAs are wholly included within formal protected areas, some are partially included, and others are not included within formal protected areas at all. Areas that are not protected can be used for productive purposes, including, among others, agriculture, livelihoods, enterprises, and housing. CEPF terms areas that are not formally protected as "production landscapes."

The creation of protected areas is a lengthy process everywhere in the world, and the Eastern Afromontane is no exception. The decision of a government to declare an area protected—and to thereby somehow limit the citizenry's access to public land or resources—is a weighty one. CEPF's grantees were appropriately deliberative in supporting these processes in 11 new or expanded protected areas.

Table 19. Created and Expanded Protected Areas

	Map No.	Country	KBA or Protected Area Name	Original Protected Area Size*	Creation or Expansion	
No.					Year of Proclamation	Additional Hectares
1	COD4	DRC	Réserve Naturelle d'Itombwe	0	2016	573,200
2	COD7	DRC	Ngandja Reserve (Luama- Katanga-Mount Kabobo)	158,700	2016	286,321
3	COD7	DRC	Reserve de Faune de Kabobo	228,110	2016	150,000
4	ETH3	Ethiopia	Aliyu Amba	0	2018	50
5	ETH61	Ethiopia	Mount Guna	0	2016	4,615
6	ETH76	Ethiopia	Wadela	0	2017	5
7	KEN9	Kenya	Lake Ol'Bolossat	0	2018	4,304
8	RWA2	Rwanda	Gishwati-Mukura National Park	0	2016	1,570
9	TZA7	Tanzania	Tongwe West Forest Reserve and Village Land Forest Reserves of Kasangantongwe, Ikola, and Kagunga	100,965	2014	384,401
10	TZA21	Tanzania	Njombe Forests	0	2019	5,819
11	UGA20	Uganda	Murchison Community Conservancy and River Aswa Wildlife Conservancy One	0?	2019	18,045
	Total					1,428,330

^{*}Original protected area size is shown to understand the relative magnitude of the expansion.

These successes can be understood in different ways:

• The creation of large reserves in the DRC reflects the culmination of years of effort by the government, Wildlife Conservation Society (WCS), and others, where the

CEPF grant provided funds to achieve the final steps of proclamation. These large reserves are home to dense forest and support gorilla populations.

- The examples from Lake Ol'Bolossat (Kenya), Gishwati (Rwanda), and Murchison Falls (Uganda) are notable for their emphasis on co-management. In each case, CEPF funding to the East African Wildlife Society (EAWLS), Forest of Hope Association (FHA), and African Wildlife Foundation (AWF), respectively, allowed communities or civil society organizations to create partnerships with public authorities to jointly manage protected areas.
- Tanzania has a system of village land forest reserves (VLFR) that place forests under local control with the goals of timber production, collection of non-timber forest products, conservation. The forests named in the table above are all part of the Mahale KBA, adjacent to Mahale National Park, creating a large contiguous area of protected habitat. The grants to the Frankfurt Zoological Society (FZS) and Fauna and Flora International (FFI) facilitated collaboration between park authorities and neighboring communities and then the steps needed to declare VLFRs.

In the three cases where expansion of existing protected areas took place (in the DRC and Tanzania), there was also improved management of the "original" protected area. In the DRC, WCS worked with park authorities, and likewise, FZS in Tanzania's Mahale National Park, to ensure that larger boundaries, or contiguous patches of separately administered protected areas, yielded better conservation results.

CEPF grantees also worked in existing protected areas, not to expand them, but to improve their conservation effectiveness, either by changing the management systems from within the area or by reducing threats. Considering the total number of protected areas in which CEPF grantees worked, the list then grows from the 11, above, by an additional 31 locations.

Table 20. Existing Protected Areas with Improved Management or Reduced Threats

No.	Map No.	Country	KBA or Protected Area Name	Hectares
1	BDI1	Burundi	Bururi Forest Nature Reserve	3,300
2	BDI2	Burundi	Kibira National Park	5,794
3	fwETH4	Ethiopia	Lake Tana Biosphere Reserve (core zone)	22,841
4	ETH6	Ethiopia	Ankober-Debre Sina Escarpment; Wof Washa National Forest Priority Area PA	8,906
5	ETH69	Ethiopia	Sheka Biosphere reserve (core zone)	55,255
6	ETH78	Ethiopia	Yayu Coffee Forest Biosphere Reserve (core zone)	27,733
7	KEN1	Kenya	Aberdare Mountains National Park	8,441
8	KEN5	Kenya	Kikuyu Escarpment Forest	4,722
9	KEN8	Kenya	Lake Bogoria National Park	23,700
10	KEN16	Kenya	Mount Kenya National Park	282,872
11	MWI1	Malawi	Dedza Forest Reserve	3,462
12	MWI2	Malawi	Misuku Hills Forest Reserves (including Mugesse)	2,768
13	MWI10	Malawi	Zomba Forest	5,900
14	MOZ1	Mozambique	Chimanimani Mountains Reserve, Mozambique	236,800
15	RWA1	Rwanda	Cyamudongo Forest 412	
16	RWA4	Rwanda	Nyungwe National Park	101,500

No.	Map No.	Country	KBA or Protected Area Name	Hectares
17	RWA5	Rwanda	Rugezi Marsh	6,735
18	TZA11	Tanzania	Livingstone Mountains	11,210
19	TZA17	Tanzania	Mount Rungwe	13,652
20	TZA21	Tanzania	Njombe Forests	810
21	TZA23	Tanzania	Proto Ridge	11,167
22	UGA2	Uganda	Bugoma Central Forest Reserve	41,000
23	UGA4	Uganda	Bwindi Impenetrable National Park	33,100
24	UGA5	Uganda	Echuya Forest Reserve	32
25	UGA20	Uganda	Murchison Falls National Park	389,300
26	ZMB1	Zambia	Mafinga Hills National Forest Reserve	13,028
27	ZMB\$	Zambia Sumbu National Park and Tondwa Game Management Area		271,385
28	ZWE2	Zimbabwe	Chimanimani Mountains, Zimbabwe	17,100
29	ZWE3	Zimbabwe	Chirinda Forest	950
30	ZWE4	Zimbabwe	Nyanga Mountains	40,000
31	ZWE5	Zimbabwe	Stapleford Forest	26,000
			Total	1,669,875 ³

In each case, no new hectares of land were protected. Instead, existing protected areas (that is, KBAs with the status of protection) are better managed due to the work of CEPF grantees, as highlighted here:

- In the Kikuyu Escarpment and Mount Kenya (both in Kenya) and in Uganda's Bugoma Forest, grantees Kijabe Environment Volunteers, Nature Kenya, and the Chimpanzee Sanctuary and Wildlife Conservation Trust all worked to reduce pressure from within protected areas by instituting better watershed management activities by small scale farmers in IUCN Category V and VI areas (i.e., protected landscapes or areas that allow for sustainable use).
- In Rwanda's Cyamudongo Forest, a remnant fragment of the larger Nyungwe National Park, ARECO and Resilience Now promoted the use of high efficiency wood stoves to reduce charcoal wood collection from within the forest. In parallel, WCS worked with poor households along the border of Nyungwe, promoting microenterprises to give people an alternative to exploiting the park.
- BirdLife Zimbabwe (working in the ridgeline and international border-zone forests of Chimanimani, Chirinda, Nyanga, and Stapleford) and MICAIA (working on the Mozambique side of the border) assessed plant biodiversity, created cross-border cooperation between forest-dwelling communities, and foster community-government partnership to better manage a large area. This was in line with Mozambique's World Bank-supported Transfrontier Conservation Area program, which specifically called for CSO engagement to better manage protected areas.
- In Murchison Falls National Park in Uganda, WCS worked with authorities to prevent, or at least mitigate the impacts, of oil and gas exploration within the park. WCS efforts were successful over the life of the grant.

³ The three protected areas listed in Table 19 which were expanded, in the DRC and Tanzania, are not included in this table to avoid double-counting of hectares. However, with the expansion of all three of those protected areas, all can be considered to have improved management.

34

As an additional measurement tool, CEPF encouraged relevant grantees to facilitate the application of the Management Effectiveness Tracking Tool (METT) for protected areas. Ultimately, 44 of the KBAs in which grantees worked had some form of protection over at least part of the area covered by the KBA. In theory, the opportunity existed to collect METTs from 44 protected areas. However, this did not occur universally in practice for various reasons. At a simple level, CEPF did not ask grantees to collect METTs if the grantee worked in an unprotected part of the KBA, with no direct biophysical relationship of its work on the protected area. (For example, Wetlands International worked with farmers on watershed management in the Aberdare Mountains KBA of Kenya, but outside at lower elevations than the protected area boundaries.) Similarly, if a grantee conducted a study inside a protected area, or had a one-time intervention (e.g., the emergency response to a rabies outbreak among wolves in Ethiopia's Bale Mountains National Park), the intervention would not necessarily be expected to change a METT score. At a more complex level, METTs are scorecards on the management of public lands and are reflections on the performance of civil servants or public officials. As such, protected area managers do not necessarily allow CSOs to participate in METT processes, or CSOs are not in a position to make a METT happen. Further, the RIT did not want situations where a grantee controlled the METT process to the point that the validity of the score, or ownership of the results by site authorities, came into doubt. Annex 6 shows the thirteen locations in which grantees ensured that valid METT processes were conducted, establishing a baseline for future comparison.

Improved Management of Production Landscapes

A production landscape is any land or water area that is not formally protected. From a biological standpoint, a production landscape can be split into "production landscapes with high biological significance" (i.e., unprotected zones within KBAs) and "production landscapes with less biological significance" (i.e., areas outside of KBAs). In the Eastern Afromontane, as in much of the world, a major part of conservation necessarily occurs in production landscapes. In fact, the presumption of much of Strategic Direction 1 (to improve livelihoods and promote sustainable agriculture) was that work would occur in unprotected areas.

CEPF supported work in 39 KBAs to strengthen the management of over 1.5 million hectares of production landscape with the goal of conserving biodiversity. This included interventions within KBAs and in areas outside of KBAs but with a direct impact on them. For example, this occurred where lakes or rivers were designated as the KBA, but the grantee work took place in the surrounding catchment, or where management plans were implemented in multiple-use zones (e.g., biosphere reserves).

Table 21. Production Landscapes Strengthened (including KBAs and non-KBAs)

No.	Map No.	Country	КВА	Hectares	Intervention
	DDIO	D d:	Kibina National Doub	6 000	Improved land management in four communities around
T	1 BDI2	Burundi	Kibira National Park	6,089	Teza factory: Matongo, Bukeye 1, Bukeye 2, and Muramvya
2	fwBDI2	Burundi	Lake Tanganyika (Burundi)	120,000	Reforestation and watershed stabilization
3	ETH3	Ethiopia	Aliyu Amba	1,100	Erosion control in critical watershed
4	ETH9	Ethiopia	Awi Zone	47	Sustainable agriculture
5	ETH21	Ethiopia	Choke Mountains	600	High efficiency stoves in forest zone
6	ETH36	Ethiopia	Guassa Plateau	9,800	Reduction in illegal use of natural resources
7	ETH61	Ethiopia	Mount Guna	3,150	High efficiency stoves in forest zone; agroforestry (apples, hops)
8	ETH69	Ethiopia	Sheka Forest (Metu-Gore-Tepi)	183,505	Biosphere reserve management plan implementation; water and soil conservation
9	ETH76	Ethiopia	Wadela (Wadila)	7,005	High efficiency stoves in forest zone
10	ETH78	Ethiopia	Yayu Coffee Forest Biosphere Reserve	21,552	Alternative livelihoods to reduce deforestation
11	fwETH4	Ethiopia	Lake Tana	277,191	Papyrus planting, sustainable fishing
12	KEN1	Kenya	Aberdare Mountains	19,402	Sub-catchment management plan
13	KEN3	Kenya	Chyulu Hills	200,000	Forest and rangeland management for carbon credits
14	KEN5	Kenya	Kikuyu Escarpment Forest	15,500	Indigenous tree planting
15	KEN16	Kenya	Mount Kenya	65	Reforestation
16	MWI2	Malawi	Misuku Hills Forest Reserves	622	Sustainable agriculture and village savings and loans to reduce pressure on protected area
17	MOZ1	Mozambique	Chimanimani Mountains	172,300	Sustainable agriculture
18	MOZ3	Mozambique	Mount Chiperone	36,033	Reforestation and agroforestry
19	MOZ4	Mozambique	Mount Mabu	8,308	Management plan
20	MOZ6	Mozambique	Mount Namuli	1,500	Sustainable agriculture
21	fwMOZ1	Mozambique	Lake Malawi	500	Sustainable agriculture
22	RWA1	Rwanda	Cyamudongo Forest	200	High efficiency stoves in forest zone
23	RWA2	Rwanda	Gishwati	46	Reduced impact from small scale mining
24	TZA4	Tanzania	East Usambara Mountains	2	Indigenous tree planting
25	TZA17	Tanzania	Mount Rungwe	437	Agriculture zone brought under sustainable production
26	TZA21	Tanzania	Njombe Forests	1,603	Project interventions in Madihani village forest (officially unprotected)
27	TZA26	Tanzania	Udzungwa Mountains	64,293	Sustainable charcoal production
28	fwTZA8	Tanzania	Malagarasi River System	12,595	Sustainable agriculture
29	UGA2	Uganda	Bugoma Central Forest Reserve	611	Sustainable agriculture and soil conservation

No.	Map No.	Country	КВА	Hectares	Intervention					
30	UGA4	Uganda	Bwindi National Park	411	Organic farming, sustainable coffee, removal of exotic plants					
31	UGA20	Uganda	Murchison Falls	29,045	Area-wide management plan and implementation					
32	YEM3	Yemen	High Mountains of Ibb	163,266	Draft management plan for this unprotected KBA (already being implemented)					
33	YEM17	Yemen	Jabal Sumarah	36,555	Draft management plan for this unprotected KBA (already being implemented)					
34	YEM23	Yemen	Udayn	13,408	Draft management plan for this unprotected KBA (already being implemented)					
35	ZMB1	Zambia	Mafinga Hills	28	Riparian zone restoration and reforestation					
36	ZMB4	Zambia	Sumbu National Park and Tondwa Game Management Area	100,000	The Community Resource Board operates in communities living in proximity to PAs where there are significant resources under threat, their activities are conducted both within and outside the PAs.					
37	ZWE2	Zimbabwe	Chimanimani Mountains, Zimbabwe	387	Grassland and forest restoration					
38	ZWE5	Zimbabwe	Stapleford Forest	130	Improvement of key forest and grassland habitats outside a protected area, communally owned with SSG and SMAG taking a leading role in their management.					
39	ZWE6	Zimbabwe	Vumba Highlands	3,250	Unprotected area where SSG and SMAG are taking the lead in conservation and management activities					
	Total 1,510,316									

KBAs Under Improved Management

Ultimately, CEPF grants worked in, or touched in some way, 83 KBAs that encompass over 13 million hectares. However, it would be misleading to say that a single grant, often with a geographically delimited remit, improved an entire KBA. Ultimately, CEPF grantees had a direct, positive impact on hectares in 52 KBAs.

Table 22. Hectares of KBA with Strengthened Management and Protection (priority KBAs in grey)

No.	Мар	Country	KBA Name	KBA Total	Area of KBA
-	No.		Dumusi Farrat Natura Dagarra	Area (Ha)	Strengthened
2	BDI1	Burundi	Bururi Forest Nature Reserve	3,300	3,300
	BDI2	Burundi	Kibira National Park	36,768	5,794
3	fwBDI2	Burundi	Lake Tanganyika Burundi	184,775	120,000
4	COD4	DRC	Itombwe Mountains	820,796	508,000
5	COD7	DRC	Luama-Katanga-Mt. Kabobo	536,810	536,810
6	ETH3	Ethiopia	Aliyu Amba – Dulecha	6,985	50
7	ETH6	Ethiopia	Ankober - Debre Sina Escarpment	18,518	8,222
8	ETH9	Ethiopia	Awi Zone	160,805	47
9	ETH36	Ethiopia	Guassa Plateau	31,310	9,800
10	ETH61	Ethiopia	Mount Guna	20,477	6,615
11	ETH69	Ethiopia	Sheka Forest (Metu-Gore-Tepi)	369,963	238,750
12	ETH76	Ethiopia	Wadela (Wadila)	234,375	5,005
13	ETH78	Ethiopia	Yayu Coffee Biosphere Reserve	229,718	49,285
14	fwETH4	Ethiopia	Lake Tana	305,499	300,000
15	KEN1	Kenya	Aberdare Mountains	185,165	8,441
16	KEN3	Kenya	Chyulu Hills	410,000	410,000
17	KEN5	Kenya	Kikuyu Escarpment forest	37,451	4,722
18	KEN8	Kenya	Lake Bogoria National Reserve	23,700	23,700
19	KEN9	Kenya	Lake Ol' Bolossat	4,649	4,304
20	KEN16	Kenya	Mount Kenya	282,872	282,872
21	MWI1	Malawi	Dedza Forest Reserve	18,867	3,462
22	MWI2	Malawi	Misuku Hills Forest Reserves	2,724	2,768
23	MWI10	Malawi	Zomba Mountains	14,651	5,900
24	MOZ1	Mozambique	Chimanimani Mountains	170,750	236,800
25	MOZ3	Mozambique	Mount Chiperone	36,033	36,033
26	MOZ4	Mozambique	Mount Mabu	8,308	8,308
27	fwMOZ1	Mozambique	Lake Malawi Mozambique	685,997	250,500
28	RWA1	Rwanda	Cyamudongo Forest	512	512
29	RWA2	Rwanda	Gishwati	27,094	1,570
30	RWA4	Rwanda	Nyungwe National Park	101,579	101,500
31	RWA5	Rwanda	Rugezi Marsh	10,291	6,735
32	TZA7	Tanzania	Greater Mahale	1,944,602	533,916
33	TZA11	Tanzania	Livingstone Mountains Forests	11,210	11,210
34	TZA17	Tanzania	Mount Rungwe	45,343	13,652
35	TZA21	Tanzania	Njombe forests	7,712	7,712
36	TZA23	Tanzania	Poroto Ridge	11,175	11,167
37	fwTZA8	Tanzania	Malagarasi River system	356,285	12,595
38	UGA2	Uganda	Bugoma Central Forest Reserve	64,660	41,000
39	UGA4	Uganda	Bwindi Impenetrable National Park	33,100	33,100
40	UGA5	Uganda	Echuya Forest Reserve	3,580	32
41	UGA20	Uganda	Murchison Falls National Park	407,345	407,345
42	YEM3	Yemen	High Mountains of Ibb	163,266	163,266
43	YEM17	Yemen	Jabal Sumarah	36,555	36,555

No.	Map No.	Country	KBA Name	KBA Total Area (Ha)	Area of KBA Strengthened
44	YEM23	Yemen	Udayn	13,408	13,408
45	ZMB1	Zambia	Mafinga Hills	18,721	13,028
46	ZMB4	Zambia	Sumbu Nat. Park / Tondwa GMA	271,383	271,385
47	fwZMB2	Zambia	Lake Tanganyika Zambia	204,173	10,000
48	ZWE2	Zimbabwe	Chimanimani Mountains Zimbabwe	21,437	17,107
49	ZWE3	Zimbabwe	Chirinda Forest	954	950
50	ZWE4	Zimbabwe	Nyanga Mountains	40,000	40,000
51	ZWE5	Zimbabwe	Stapleford Forest	26,000	26,000
52	ZWE6	Zimbabwe	Vumba Highlands	25,385	3,250
			Total	8,687,036	4,846,483

6.3. Corridors

CEPF considers "conservation outcomes" to be protection of species, sites (i.e., KBAs), and the connective space between sites, called corridors. In a classic example, a corridor might be a migratory route for large mammals travelling between two KBAs. While the ecosystem profile for this region identified 12 corridors, the concept had limited utility in the region, in theory or in practice. The majority of the hotspot's KBAs are biogeographic islands: isolated mountain tops or forest fragments completely disconnected from one another due to landscape transformation (although a few very large KBAs, like Mahale and Chimanimani, are large enough to have corridor-like functions internally). Further, in practice, the sheer size of the corridors and the level of complexity of activities within them, outstripped the capacity of most CEPF grantees or the size of CEPF grants.

There were no corridor-level interventions in the region. However, work took place within all 12 identified corridors. Further, of the eight corridors prioritized in the profile, there was significant investment and impact in six of these:

- Chimanimani-Nyanga Mountains: conservation work took place in each of the six priority KBAs in this corridor, and specific effort was made to establish working relations between CEPF grantees on both sides of the Chimanimani Mountains, in Zimbabwe and Mozambique, and to create a consortium of grantees, who will continue to work together in the future.
- Greater Mahale Landscape: this corridor included one terrestrial priority KBA, Greater Mahale, and one freshwater priority KBA, the Malagarasi River system.
 CEPF invested in both sites and linked a grantee working at Malagarasi (NYDT) with a program in Mahale (by TNC, PathFinder, and FZS) to create intra-corridor connections. The RIT further linked this program to further investments by IUCN.
- **Itombwe-Nyungwe Landscape:** This corridor involves three countries (Rwanda, Burundi and DRC). The aforementioned Climate Resilient Altitudinal Gradients (CRAGs) program covered terrestrial and freshwater sites across these three countries, demonstrating both the hydrological and political connections between the countries.
- **Kaffa-Yayu Coffee Biosphere Reserve:** CEPF supported the initiative (led by MELCA) to enhance collaboration between the main CSOs, universities and government agencies working between the Kafa, Yayu, and Sheka Biosphere Reserves.
- **Lake Tana Catchment:** Investment occurred in the lake itself (fisheries management, wetland management, policies, species conservation) and in the surrounding mountains (site conservation, creating new protected areas, improving agricultural practices).

Northern Lake Nyassa Catchments: this corridor covers four countries
 (Tanzania, Malawi, Mozambique, and Zambia) and consists of forest patches,
 mountain ranges, and a lake with shores in two countries. Some of these sites
 are connected, some of them are transboundary, and some of them are entirely
 stand-alone. CEPF invested in all priority KBAs in the corridor and supported WCS
 to produce "Touchwood": a book on Tanzanian sites within the Nyassa
 catchment.

7. Civil Society Strengthening Results

7.1. Types of Organizations Supported

As shown in Table 11 (Section 5.2) CEPF supported 103 unique organizations or individuals via 164 grant agreements. This table shows the division of funding of these *direct recipients* (i.e., large grants awarded by the CEPF Secretariat and small grants awarded by the RIT) by international versus local. In addition to those 103 unique recipients, 12 additional groups (one international, 11 local) received sub-grants, bringing the total number of unique recipients of CEPF funds to 115.

Of the various ways to categorize and understand these organizations, the following are noteworthy:

- 85 local groups versus 27 international groups received funding, reflecting the emphasis on working with groups based in the hotspot, to promote capacity building and sustainability.
- 9 universities and 10 research institutes (e.g., museums, herbariums, gardens) received funding, reflecting the role that such groups can play in direct conservation action, engagement of local groups, and training. CEPF purposefully supported the "breaking down of institutional walls," encouraging such groups to be more outward facing.
- 27 groups could be categorized as *economic development* NGOs or groups not otherwise normally associated with programs targeting biodiversity conservation. This reflects the importance of addressing livelihoods and agriculture in Ethiopia, as a whole, and many of the remote locations where grantees worked, certainly the emphasis of Strategic Direction 1.
- 10 groups, including BirdLife as the RIT, conducted purposeful capacity building at an organizational level (as opposed to training of individuals, discussed below), reflecting the emphasis of Investment Priorities 3.3 and 3.4.

7.2. Training

Training of individuals is distinct from capacity building for organizations. Training, the imparting of skills to individuals to approve their ability at a particular task, can be understood in multiple ways.

- Training given by grant recipients to stakeholders; for example: the Misuku
 Beekeepers Association of Malawi trained community members in honey production;
 or the Wildlife Conservation Society trained rangers in SMART patrol techniques in
 Nyungwe National Park in Rwanda. This type of training is captured in Section 8
 (Human Well-Being), but the total is over 34,000 people.
- Training undertaken by any of the 103 grant recipients themselves to improve their own abilities to implement their projects or manage their organizations. For example, KENVO used grant funds to provide additional financial management training to its accountant. This is captured by the organizations themselves in their Civil Society Tracking Tools, discussed in Section 7.3, below.
- Training provided directly by the RIT and other leading groups to grantees and nongrantees over the course of the seven-year program. We discuss this RIT-driven training in detail here.

BirdLife, EWNHS, Fauna & Flora International, Tropical Biology Association, Conservation International, ZESMAN Consultants, and Sustainable Development of Agriculture Resources (Yemen) held a total of 35 separate events between 2012-2020 with the attendance of 374 people.

Table 23. Training Events Held by the RIT and Expert Groups

No.	Date	Location	Topic	Male	Female	Total
1	Oct-14	Bahir Dar, ETH	Project planning and fundraising	14	2	16
2	May-15	Mbeya, TAN	Project design / management	11	5	16
3	Oct-15	Maputo, MOZ	Project planning and fundraising	10	5	15
4	Jun-15	Misuku, MAL	Conservation, livelihoods, beekeeping	1	1	2
5	Jul-15	Nairobi, KEN	Conservation capacity (mid-term assessment)	29	10	39
6	Sep-15	Chimoio, MOZ	1	1	2	
7	Nov-14	Amman, Jordan	Project design / management	12	4	16
8	Nov-15	Musanze, RWA	Project design / management		1	11
9	Dec-15	Bishoftu, ETH	Project design / management	9	1	10
10	Mar-16	Kigali, RWA	Master class: project design and impact	2	2	4
11	Mar-16	Nyeri, KEN	Conservation, livelihoods, beekeeping	4	2	6
12	Jun-16	Kampala, UGA	PES for biodiversity conservation	1	2	3
13	Jun-16	Bishoftu, ETH	Financial management	10	7	17
14	Jul-16	6 Kigali, RWA CRAGs for biodiversity conservation		1	1	2
15	Jul-16	Kijabe, KEN	Sustainable ecotourism enterprises	5	1	6

No.	Date	Location	Торіс	Male	Female	Total
16	Sep-16	Misuku, MAL	Community-based forest management	2	0	2
17	Oct-16	Mbeya, TAN	KBA management	3	2	5
18	Oct-16	Musanze, RWA	Project planning and fundraising	12	4	16
19	Nov-16	Addis Ababa, ETH	Community-based forest management	3	0	3
20	Mar-17	Kigali, RWA	Women in conservation	0	15	15
21	Apr-17	Kijabe, KEN	Effective EIA processes for conservation	4	1	5
22	May-17	Addis Ababa, ETH	Communicating impact	12	3	15
23	May-17	Entebbe, UGA	Integrating social issues in conservation	10	6	16
24	Jun-17	Harare, ZIM Integrating social issues in conservation		7	7	14
25	Nov-17	Dar es Salaam, TAN	Master class: project design and impact	7	6	13
26	May-18	Limuru, KEN	Master class: project design and impact	5	3	8
27	May-18	Musanze, RWA	Conservation agreements		0	8
28	Jul-18	Lake Kivu, RWA	Master class: project design and impact	10	6	16
29	Mar-19	Limuru, KEN	Corporate/government mainstreaming, Gender mainstreaming and Safeguards	11	8	19
30	Apr-19	Dar Es Salaam, TAN	Gender mainstreaming	2	2	4
31	Jul-19	Entebbe, UGA	Portfolio impacts and lessons learned	18	6	24
32	Aug-19	Mbeya, TAN	Biodiversity Information management	2	3	5
33	Sep-19	Nairobi/Rugezi KEN/RWA)	Invertebrates as indicators	1	1	2
34	Sep-19	Nairobi, KEN	lairobi, KEN Organizational strategic planning		3	6
35	Nov-19	Addis Ababa, ETH	Portfolio impacts, lessons learned and KBA training	15	1	16
			Total	252	122	374

Key: Course Site visit / learning exchange Conference Master class Experience sharing Workshop

Of course, some individuals attended more than one training event; thus, are counted more than once in the total of 374 above. Accounting for that, a total of 249 unique people (164 men, 85 women; or roughly a 2:1 split) received expert training broken down as follows:

Table 24. Trainees by Number of Events Attended

Number of Events	Male	Female	Total
Attended 1 event	108	58	166
Attended 2 events	40	20	60
Attended 3 or more events	16	7	23
Total	164	85	249

The figure below further divides the 249 trainees by gender and country of origin.

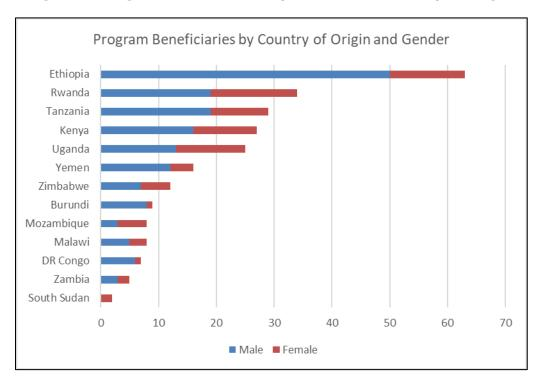


Figure 2. Program Beneficiaries by Gender and Country of Origin

The RIT-driven training was not limited to recipients of CEPF funds, only. Although representatives of 79 funding recipients (via large grants, small grants, and sub-grants) attended these events, the RIT and its partners also reached representatives of 49 additional organizations, including potential applicants/grantees, government representatives, and several other CSOs that were working alongside projects funded by CEPF.

Last, the RIT and Secretariat reviewed the performance of all large and small grants against metrics of timeliness of reporting, quality of reporting, responsiveness, and quality of results. Of the 67 large grants, 60 received a positive rating; of the 97 small grants, 90 received a positive rating. In other words, 92 percent of grants performed well. Certainly, many groups were already high capacity, but for some, their performance reflected the value of the training and mentorship they received.

7.3. Analysis of Civil Society Tracking Tool

CEPF monitors the impact of its investments on the organizational capacity of CSOs by means of the Civil Society Tracking Tool (CSTT): a self-assessment tool completed by organizations for which the tool is relevant at the beginning and end of the period of CEPF support. The CSTT measures strengthening along five dimensions of capacity: human resources, finances, management, strategy, and delivery. Initial (baseline) and final CSTTs were completed by 75 organizations. Reviewing baseline and final CSTT scores from these 75 organizations shows the following.

• 7 organizations (9 percent) saw a decrease in their capacity over the life of CEPF engagement.

- 34 organizations (45 percent) remained relatively stable; no change in their score or an increase of less than three points.
- 34 organizations (45 percent) saw a notable increase in their capacity, a purposeful improvement on the scoring criteria over the period of CEPF engagement, showing a score increase of three or more points. Of those 34, 10 saw an increase of 10 points or more, reflecting improvements throughout the organization.

Figure 3 shows the median baseline and final scores across the five dimensions for the 75 organizations. Median is used instead of average to mute extreme individual increases and decreases.

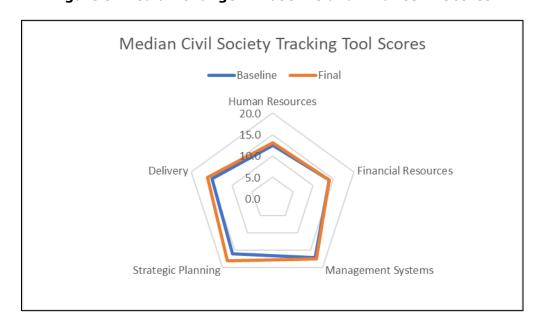


Figure 3. Median Change in Baseline and Final CSTT Scores

The figure reflects, in general, that recipients became stronger in strategic planning and delivery during the period of CEPF engagement, perhaps (but not necessarily) due to the Secretariat and RIT focusing on proposals, logical frameworks, implementation, and results.

Across 75 organizations, reflecting recipients of large grants, small grants, and multiple types of organizations, median changes are difficult to discern. For example, included in the 75 are national organizations with large budgets, sometimes starting with high capacity, for which a CEPF grant would not necessarily register. Conversely, there were groups for which CEPF may have been trajectory-altering, for instance groups:

- Receiving funds like CEPF's for the first time; that is, money with the technical, administrative, and financial requirements of established international donors.
- Receiving funds of a magnitude dramatically greater than they had ever received before, or for a technical scope greater than they had undertaken in the past.

In both such cases, this is an indication that CEPF was willing to take risks to invest in the organizational capacity of these groups. By example, Figure 4 looks at the change in scores for 16 groups that could be characterized as "grassroots organizations," very small and locally oriented, typically being run by people from the area, itself.

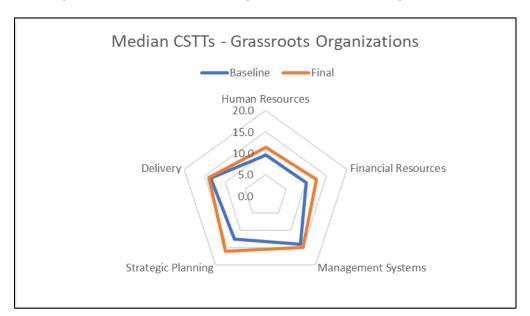


Figure 4. CSTT Score Change for Grassroots Organizations

These groups saw improvement across the all categories of the CSTT. For example:

- Kigezi Initiative for Women and Children Empowerment and Development Uganda (KIWOCEDU), a women's group active in the Echuya Forest, had been working as a "site support group," one that takes an interest in managing its own environment. During the period of CEPF engagement, the group hired an accountant, developed a membership plan, developed a gender plan, professionalized its relationship with local government, and improved its ability to document results.
- Hifadhi Ya Mazingira Na Utalii Rungwe (HIMARU), of Tanzania was a sub-grantee to both the African Wildlife Foundation and the Wildlife Conservation Society, two leading international NGOs. As a sub-grantee, HIMARU's individual personnel became more competent in forestry and biodiversity monitoring, establishing themselves as the primary local partner in the area.
- Groups like Kijabe Environment Volunteers (KENVO) of Kenya and Forest of Hope Association of Rwanda, are now leading providers of services in Kikuyu Escarpment and Gishwati forests, respectively. During the period of CEPF engagement, KENVO moved in a new direction by promoting payment for ecosystem services and corporate social responsibility to improve upper watershed management, while Forest of Hope transitioned from a research base and temporary protected area manager to a critical partner of the Rwandan Development Board (the formal protected area manager).

A different way to look at these data is among those groups that received some form of targeted support suggesting they *should* have an increase in capacity. These include groups that:

- Attended a "master class" in project design and management, led by the RIT and the Tropical Biology Association.
- Received purposeful on-the-job training by the RIT or another organizational mentor.
- Transitioned from a small grant to a large grant.

- Transitioned from being a sub-grantee to a direct recipient of funds.
- Transitioned from another small grant program run by BirdLife at the same time as the RIT, the Women in Healthy Sustainable Societies program.

Figure 5 shows how median scores changed for 33 such organizations.

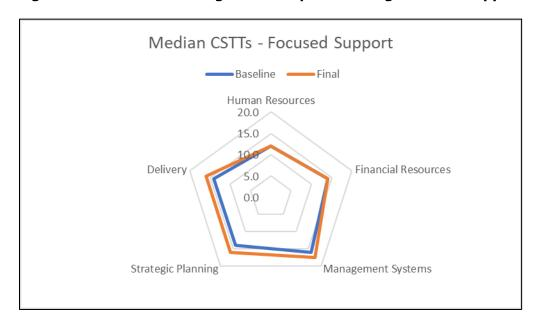


Figure 5. CSTT Score Change for Groups Receiving Focused Support

Among these are local groups like the East African Wildlife Society (EAWLS), working in Lake Ol' Bolossat in Kenya, and the Wildlife Environment and Conservation Society of Zambia (WECSZ), working in the remote Mafinga Hills (1,200 kilometers from Lusaka). With CEPF support and guidance, EAWLS coordinated biodiversity surveys of a threatened wetland, facilitated community partnerships, and led the process of protected area delineation and declaration. Similarly, WECSZ is now better able to manage projects with staff in disparate locations, both in terms of planning (management systems) and in budgeting.

Interestingly, this categorization also includes international groups, like Additive Adventures, working in the Mount Namuli region of Mozambique, and Biodiversity Inventory for Conservation (BINCO), a team of scientists doing survey work in Ethiopian KBAs. Both groups had pre-existing and obvious abilities in donor engagement and fundraising but had never had to manage a program in the professional and transparent manner required by CEPF. BINCO thanked the RIT, saying that before training provided by the RIT, "they did not know what they did not know."

Comparing median changes in baseline-to-final RIT scores between these categories shows:

- 1.0 Median variance in CSTT score increase for all grantees (n=75)
- 2.0 Median variance in CSTT score increase for grassroots NGOs (n=16)
- 3.3 Median variance in CSTT score increase for groups receiving focused support (n=33)

Of course, not every organization showed an increase in capacity. Some large organizations, like MELCA Ethiopia and the Albertine Rift Conservation Society (ARCOS), faced dramatic

downturns in overall funding, even while receiving grants from CEPF, such that they lost staff and concurrent abilities, reflected in the CSTT scores. There were others for which implementing a CEPF project, with its attendant managerial and administrative requirements, proved too challenging. This is inevitable in a grant-making program that targets groups that, by definition, are not accustomed to implementing international donor-funded projects.

On the other hand, there were organizations for which the CEPF grant enabled—or caused or coincided with—a transformational change. By example, prior to CEPF engagement, MICAIA was a local development NGO working in Mozambique's Manica province but not on biodiversity conservation *per se*. With CEPF funding, it began to focus on KBA management, engaged an international research institute (Royal Botanical Gardens - Kew of the United Kingdom) to do plant identification, and formed a cross-border partnership with BirdLife Zimbabwe to work on opposites side of the border in the Chimanimani Mountains. MICAIA's work with communities, and its partnership with BirdLife Zimbabwe, proved a major input, and success, for the vastly larger World Bank-funded Mozambique Trans-frontier Conservation Area (TFCA) program. This work led to \$1,750,000 in additional funding, over three years, from the MozBio Programme, a World Bank-funded project managed by the Mozambique Ministry of Lands, Environment, and Rural Development. The Chimanimani TFCA is one of only four "Parks and Reserves" in the country (out of 11 total) to receive such funding. MICAIA will assist in community development projects in the buffer zone of the TFCA.

8. Human Well-being Results

8.1. Communities Benefiting

Community-based approaches were at the core of all projects on livelihoods, improved KBA management, and protected area creation. CEPF required all such grantees to have letters of endorsement from local authorities and from community-based partners, prior to project award. Grantees were also required to adhere to stakeholder engagement plans or social safeguards. Extensive consultation was critical to secure community understanding, support, and *ownership* of initiatives.

Sixty-three organizations implementing 71 grants worked in 602 communities positively affecting over 3,200,000 people. The challenge with statements such as these, however, is the range in size of a community, which can include something as small as a rural village with a handful of households to an urban settlement with tens of thousands of people. Thus, these results are considered from quantitative and qualitative perspectives, to better understand the nature of grantees' work.

Seven organizations worked with 20 or more communities. Notable examples include: the Misuku Beekeepers Association (MBA), which worked with a total of 6,867 people living in 71 villages in the areas of Lupalang'ombe, Kapiyira, Mwenga, Nangalamu, Chipala, Arthur, and Chiwi. MBA trained people in beekeeping and helped form cooperatives to process and sell honey such that household benefits spread to the entire community. Action for Environmental Sustainability, also from Malawi, which set up village savings and loan associations affecting 41 villages and 43,000 people. The Movement for Ecological Change (MELCA) of Ethiopia worked in the Sheka Biosphere Reserve with over 230,000 people living in 62 *kebeles* (the smallest administrative district in the country) on zoning and sustainable agriculture. Meanwhile, groups like Nature Kenya and KENVO, both promoting improved

upper watershed management as part of payment for ecosystem services programs, engaged 41 communities combined, and the Tanzania Forest Conservation Group, which improved forest management benefiting 22 villages and over 217,000 people.

An additional 13 organizations worked with between 10 to 19 communities, and 16 organizations worked with between five to nine communities. Thirty grantees worked with one to four communities delivering retail-level support in close partnership with their beneficiaries. This included groups like the Kigezi Initiative for Women and Children Empowerment and Development-Uganda (KIWOCEDU), which helped the communities of Rushayu-Bufundi and Rushayu-Muko subcounties (770 people) gain recognition for traditional land management rights and Conservation Lake Tanganyika, which helped a Tanzanian Nsama chiefdom (1,442 people) gain more representation in public decision-making.

The vast majority of communities with which grantees worked were either part of a subsistence economy, small landowners, or otherwise in a disadvantaged economic situation. The benefits received by the 603 communities can be understood as *environmental* (increased access to clean water, energy, food security, resilience to the impacts of climate change, or some other sort of ecosystem service) or *social* (increased access to public services, land tenure, recognition of traditional knowledge, engagement in governance processes). While only six projects dealt directly with land tenure and only 14 improved community access to public services, this reflects the type of work conservation and development NGOs typically undertake (as opposed to groups with expertise in public policy and administration). On the other hand, 39 projects responded to food security issues, reflecting the interests of stakeholders. More broadly, 58 projects responded to some sort of environmental need and 50 responded to a social need.

8.2. Gender

Gender is a factor in CEPF programs in at least three ways: (1) CEPF grants and portfolios can focus on improving the lives of women and girls as the beneficiaries of projects, or in ensuring equity in outcomes across gender; (2) grants can focus on incorporating gender into the design of programs from the outset; and (3) grants can incorporate changing the way grantees, themselves, behave operationally. To varying degrees, EAM grants addressed gender from each of these perspectives.

Between November 2013 and December 2015, BirdLife International's Africa Partnership Secretariat (i.e., the same office housing the RIT) managed a small grants program for Conservation International called Women in Healthy Sustainable Societies' (WHSS). Under this program, three groups in Kenya and two in Uganda received funds to address the nexus of conservation and gender, implementing projects on female-centered decision-making on resource use, benefit sharing, economic development, and empowerment. (For example, one project trained female rangers.) Due to purposeful coordination via the RIT, each WHSS project took place in an Eastern Afromontane KBA, and three of the WHSS grantees—KIWOCEDU and MUST in Uganda; KENVO in Kenya—went on to receive CEPF grants. (Articles about WHSS are available at EAM WHSS.)

CEPF engaged Fauna & Flora International to train our partners at two sets of events:

 Women in Conservation; March 2017 (Kigali). Fifteen women from DRC, Ethiopia, Kenya, Rwanda, South Sudan, Tanzania, Uganda, Zambia, and Zimbabwe developed over 50 practical ways to overcome gender barriers within their organizations and conservation projects. The event was featured by CEPF on International Women's Day 2018 and is described at Women in Conservation.

• Integrating Rights and Social Issues in Conservation (INTRINSIC); May 2017 (Kampala); June 2017 (Harare). Seventeen men and 13 women received training on gender mainstreaming via the INTRINSIC method developed by the Cambridge Conservation Initiative. (Articles about this training are available at INTRINSIC Training.)

Further, the RIT, FFI, and the Tropical Biology Association (TBA) provided the following trainings:

- **Gender Mainstreaming and Safeguards; March 2019 (Kenya).** As part of a broader training on corporate and government mainstreaming, 11 men and eight women received training in gender mainstreaming, leading to 15 organizations having gender action plans. In post-training follow up, 100 percent of trainees reported taking steps to mainstream gender into their projects.
- **Gender exchange; April 2019 (Tanzania).** Grantees Rwanda Wildlife and Conservation Association, Crane Conservation Volunteers (Kenya), and Nature Tanzania, each with limited experience incorporating gender into their projects, visited the more experienced Tanzania Forest Conservation Group.
- Ad hoc training by the RIT and CEPF Secretariat's gender focal point led to multiple discussions and changes by grantees, as documented here: Gender Consideration Leads to Achieving Conservation Goals.

Following CEPF at large, starting in 2017, the RIT systematically incorporated gender into the grant award cycle. This included modules on gender during project-design/proposal-development "master classes" and completion of the Gender Tracking Tool (GTT) by all grantees at the beginning and end of their projects. Between 2017 and 2019, 21 grantees submitted baseline and final GTTs. Of these:

- The 10 small grant recipients that completed the GTT saw mean scores increase from 8.8 (out of 20) to 13.1.
- The 11 large-grant recipients that completed the GTT had mean scores increase from 12.1 at the start to 15.0 at the end.
- Five grantees started, or completed, a gender policy for their organizations due to CEPF initiative.

The range of increase in GTT scores for all 21 grantees is shown in the table below.

Table 25. Number of Grantees with Ranges of Increase in Score in Gender Tracking
Tool

Percent Change in GTT	Number of Grantees
0 – 9 percent	5
10 - 20 percent	2
21 - 50 percent	9
51 - 100 percent	3
100 percent or more	2

During final assessment events in Uganda and Ethiopia in 2019, grantees discussed the many existing barriers to equitable inclusion of women into conservation projects, either as beneficiaries or as CSO staff. At the same time, there is broad acceptance by CEPF grantees that gender is a critical consideration in organizational management and project design/implementation.

8.3. Livelihood Improvements

As reflected in Investment Priorities 1.1 and 1.3 (livelihoods, poverty reduction) and in concert with CEPF's global goal of improving human well-being, this portfolio recognized that conservation *without* local economic development would overlook poverty as a driver of threats to biodiversity. As a result, CEPF made grants that allowed individuals and households to:

- Increase their knowledge, through structured training, such that they were more employable or better able to make a living.
- Increase their income through some form of employment or enterprise.
- Increase their agricultural productivity.
- Increase their efficiency in their use of resources (e.g., fuelwood or charcoal) or time (e.g., to collect resources such as fuelwood or water).

Recognizing that the first of the bullets above, on training, is only an intermediate step to an improved livelihood, it was still a vital component of the grantees' work. Grantees trained beneficiaries, including community members, the staff of partner government agencies (e.g., rangers, park authorities), elected representatives of local government, and students, so they could implement the interventions. For example, several grantees trained community members in sustainable agriculture techniques, such as reduced use of agrochemicals, techniques to reduce soil erosion, permaculture, and intercropping. The results of this training were reflected in the indicators on production landscapes or KBAs under improved management. Further, while some of these trainees, but not all, reported increases in agricultural productivity through adoption of these techniques, all of these trainees were considered to have received a non-cash benefit. By similar example, grantees trained government personnel (e.g., WCS-trained government rangers to conduct patrols using SMART techniques in Nyungwe Forest in Rwanda), who as civil servants, did not see an increase in income because of the training. However, they benefited as professionals in their field. The table below shows a rough typology of the topics in which CEPF grantees trained beneficiaries. In total, not counting the capacity building grants named in Section 7, 113 grants provided some form of stakeholder training.

Table 26. Beneficiaries by Primary Type of Training

Topic	Men	Women	Sex not Specified	Total
Agriculture	1,224	809	324	2,357
Agroforestry	91	149	0	240
Animal husbandry	112	73	0	185
Aquaculture	169	53	0	222
Beekeeping	2,366	2,045	334	4,745
Business planning	504	684	18	1,206
Coffee	461	1,007	0	1,468
Handicrafts	200	48	0	248
Microenterprise	300	190	0	490
Mining (sustainable practice)	25	14	0	39
Patrols / Rangers	235	109	0	344
Tourism	387	215	8	610
Wood stoves	18	33	0	51
General conservation	9,350	5,057	816	15,223
General governance	4,562	2,561	125	7,248
General management	10	2	0	12
Total	20,014	13,049	1,625	34,688

As the table shows, over half the people were trained in some form of general conservation or governance. General conservation includes training in the multitude of topics necessary to improve habitat conservation: mapping, species identification, environmental awareness (and then, techniques for raising awareness), patrols, monitoring, and writing management plans. A prime example of this is from Lem (the Environment and Development Society of Ethiopia), which worked in the Aliyu Amba-Dulecha KBA, training over 1,000 community members in the role of forest management and restoration in the provision of ecosystem services. General governance includes the many skills needed to improve transparency and participation in decision-making: free, prior, and informed consent; holding of public meetings; and community engagement. A prime example of this from the Wildlife and Environment Society of Malawi, which worked in communities surround the Dedza Forest and Ntchisi Mountain Forest Reserves, training over 3,000 people in how to exercise their rights and participate in environmental impact assessment processes.

Grantees also enabled stakeholders to actually increase their incomes through the types of incomes sources listed in the table below. The table reflects the work of 49 grants and includes, under the category "project-related employment," six grants that paid day wages for activities like tree planting and nursery care. Certainly, these wages were important to those people and we do not discount that benefit here. However, even leaving those people aside, CEPF enabled over 27,000 people to enjoy a sustainable marginal increase in income.

Table 27. Beneficiaries Receiving Cash Benefits by Source

Topic	Men	Women	Sex not Specified	Total
Agriculture, Agroforestry, Forestry (charcoal production)	1,566	1,190	12,400	15,156
Beekeeping	1,348	478	0	1,826
Microenterprise	1,072	750	0	1,822
Non-timber forest products	803	961	2,099	3,863
Patrols	156	325	0	481
Tourism	2,470	1,592	80	4,142
Project-related employment	81	34	15	130
Total	7,496	5,330	14,594	27,420

Examples of these grants include:

- Agriculture: Ethiopia's Organization for the Rehabilitation and Development of Amhara (ORDA), working in the Mount Guna region, helped 637 households become better producers of apples, hops, and potatoes. Even while ORDA only trained 454 people directly, the methods they promoted were more widely adopted by the communities.
- **Beekeeping:** Malawi's Misuku Beekeepers Association, working in the Misuku Hills, trained 430 households in beekeeping and honey production, with 350 having a confirmed increase in income.
- Microenterprise: Wildlife Conservation Society in Rwanda, referred to above with
 the SMART patrol training for rangers, also created village savings-and-loan
 associations for poor households living on the edge of Nyungwe National Park. In
 exchange for signing agreements not to illegal enter or otherwise degrade the park,
 people were given access to credit to capitalize small ventures, such as small kiosks
 or canteens, sale of dried mangoes, or production of handicrafts. Ultimately, 163
 people created their own businesses.
- **Non-timber forest products:** Population Health and Environment of Ethiopia, working in the Yayu Coffee Forest Biosphere Reserve, enabled 189 men and 528 women to earn more through improved post-harvest processing of coffee and honey and through fuel briquette production and sale.
- **Patrols:** Ethiopia's Organization for Social Development, working in the Sheka Forest, created partnerships with local companies which supported the wages for 25 men and 185 women to work as forest guards.
- **Tourism:** Uganda's Mbara University of Science and Technology, working with indigenous *Batwa* communities on the edge of Bwindi National Park, enabled 68 men and 30 women to work as guides, entertainers, and caterers as part of a community-based tourism enterprise called the Batwa Forest Experience.

A final group of beneficiaries were those people whose efficiency increased due to a project intervention. They did not earn more; rather, they *spent less*. This includes, by example, the 1,000 households surrounding Rwanda's Cyamudongo Forest that received fuel efficient wood stoves from ARECO. This translates into 1,000 households using less time to collect firewood from the forest and using less of their scarce cash to purchase charcoal.

9. Enabling Conditions Results

9.1. Policies Supporting Biodiversity Conservation

The ecosystem profile identified needs for policy revision at the local, national, and international level. Somewhat expectedly, given that the majority of grantees were local-national NGOs, 35 projects helped lead to the enactment of 71 policies with a local scope, one at a regional (sub-national) level, and three national policies. No grants affected change in policies with an international scope. Each of these projects contributed to the passing of some form of local or national policy, law, regulation, ordinance, implementing rule, or other measure to ensure conservation, demonstrating the importance of civil society in influencing decision-making. As in other hotspots, CSOs gathered data and evidence for policy makers, participated in consultation with alternative propositions, organized citizen consultations, raised awareness of the population to build a constituency in favor or against some regulations, and organized visits and exchanges for elected leaders, among other activities.

The local policies, listed in Table 28 below, most often took the form of:

- Community-targeted forest user agreements
- Forest harvesting plans
- Area-based management plans and conservation action plans
- Protected area designations and forest reserve gazettements
- Village land forest user and conservancy by-laws
- Land-use policies and zoning
- Water policies

Full details on the expected impact of each policy are available in grantee final completion reports on the CEPF website.

In addition to the local policies named above, one grantee, Tanzania Botanical Exploration engaged various civil society groups to contribute to the revision of the Eastern Arc Mountains Overarching Strategic Plan in 2019, affecting an entire region of Tanzania. Further, at a national level, in 2017, the Wildlife Environment Society of Malawi worked with the national Environmental Affairs Department to revise the environmental and social impact assessment guidelines for projects in protected areas, ensuring that developers follow proper procedures and that the Department of Forestry and National Parks had the mandate to monitor and report on those developers. Meanwhile, the work of WCS in Uganda led to the 2019 revisions to that country's National Environment Act (improving environmental impact assessments and regulations on mitigation measures) and Uganda Wildlife Act.

Table 28. Local Policies, Laws and Regulations Affecting Conservation, Passed During Portfolio Period

No.	Country	KBA ID	Grantee	Year	Policy
1	Burundi	BDI1	ABN	2015	Agreement between local community associations and the Burundian environment agency (L'Office Burundais pour la Protection de l'Environnement)
2	Burundi	fwBDI2	BNA	2014	Strategy to reduce pollution in Lake Tanganyika
3	DRC	COD4	WCS	2016	Arrêté provincial du Sud-Kivu n° 16/026/GP/SK du 20 juin 2016 (Gazettal of Itombwe NR)
4	DRC	COD7	WCS	2015	Conservation Action Plan for Kabobo-Luama Landscape
5	DRC	COD7	WCS	2016	Arrêté No. 10/060/CAB.GOUV/TANG/NKR/2016 du 21 Décembre 2016 (Gazettal of Kabobo NR)
6	DRC	COD7	WCS	2016	Arrêté Provincial N°16/032/gp/sk Du 30/07/2016 (Gazettal of Ngandja NR)
7	Ethiopia	ETH6	SUNARMA	2017	Forest User Agreements: kebele of Keyit
8	Ethiopia	ETH6	SUNARMA	2017	Forest User Agreements: kebele of Gudoberet
9	Ethiopia	ETH6	SUNARMA	2017	Forest User Agreements: kebele of Goshuager
10	Ethiopia	ETH6	SUNARMA	2017	Forest User Agreements: kebele of Abamote
11	Ethiopia	ETH6	SUNARMA	2017	Forest User Agreements: kebele of Mescha
12	Ethiopia	ETH6	SUNARMA	2017	Forest User Agreements: kebele of Emmemiret
13	Ethiopia	ETH6	SUNARMA	2017	Forest User Agreements: kebele of Zenbo
14	Ethiopia	ETH6	SUNARMA	2017	Forest User Agreements: kebele of Zego
15	Ethiopia	ETH6	SUNARMA	2017	Forest User Agreements: kebele of Mehalwonz
16	Ethiopia	ETH6	SUNARMA	2017	Forest User Agreements: kebele of Mehalwonz
17	Ethiopia	ETH6	SUNARMA	2017	Forest User Agreements: kebele of Laygorebella
18	Ethiopia	ETH61	ORDA	2016	Amhara National Regional State Regulation 147/2016, Guna Mountain Community Conservation Area Boundary Demarcation and Administrative Determination
19	Ethiopia	ETH69	GPRDO	2014	Forest Management Group Bylaws for community of Becki
20	Ethiopia	ETH69	GPRDO	2014	Forest Management Group Bylaws for community of Emech
21	Ethiopia	ETH69	GPRDO	2014	Forest Management Group Bylaws for community of Gagani
22	Ethiopia	ETH69	GPRDO	2014	Forest Management Group Bylaws for community of Merki
23	Ethiopia	ETH69	GPRDO	2018	Participatory Forest Administration agreement with Yeki Wereds Forest Management Association
24	Ethiopia	ETH69	MELCA	2015	Sheka Forest Biosphere Reserve Management Plan
25	Ethiopia	ETH76	Gullele	2017	Biodiversity Management Plan for Wadela Wetland Ecosystem
26	Ethiopia	ETH78	PHE	2018	Yayu Coffee Forest Biosphere Reserve Management Plan
27	Ethiopia	ETH9	BfDE	2015	Aginta Community Bylaws
28	Ethiopia	fwETH4	AAU	2015	Lake Tana Fisheries Management Plan
29	Kenya	KEN1	Wetlands International	2019	Chania Water Resource User Association Sub-Catchment Management Plan
30	Kenya	KEN1	Wetlands International	2019	County Government of Meru Water and Irrigation Policy

No.	Country	KBA ID	Grantee	Year	Policy
31	Kenya	KEN5	KENVO	2018	Kiambu County Water Policy
32	Kenya	KEN5	KENVO	2018	Kaimbu County watershed buffer zone demarcation
33	Kenya	KEN8	Nature Kenya	2018	Baringo County Government County Integrated Development Plan
34	Kenya	KEN8	Nature Kenya	2018	Government of Baringo County Annual Development Plan for Financial Year 2019-2020
35	Kenya	KEN9	EAWLS	2018	Legal Notice No. 179, Environmental Management and Coordination Act (No. 8 Of 1999) Declaration of Lake Ol Bolossat Protected Area
36	Malawi	MWI2	MBA	2016	Participatory Forest Management Plan for Village Forest Areas in Alther
37	Malawi	MWI2	MBA	2016	Participatory Forest Management Plan for Village Forest Areas in Chiwi
38	Malawi	MWI2	MBA	2016	Participatory Forest Management Plan for Village Forest Areas in Mwenga
39	Malawi	MWI2	MBA	2016	Participatory Forest Management Plan for Village Forest Areas in Nangalamu
40	Rwanda	RWA2	FHA	2015	Nº45/2015 of 15/10/2015 Law establishing the Gishwati-Mukura National Park
41	Tanzania	fwTZA8	NYDT	2017	Malagarasi River fishing by-laws for community of Sheria
42	Tanzania	fwTZA8	NYDT	2017	Malagarasi River fishing by-laws for community of Ndogo-Uvinza-Kigoma
43	Tanzania	TZA17	AWF	2017	Mount Rungwe Nature Reserve Management Plan 2016-2021
44	Tanzania	TZA21	Sokoine U.	2019	Village Land Forest Reserve Bylaws for community of Intake
45	Tanzania	TZA21	Sokoine U.	2019	Village Land Forest Reserve Bylaws for community of Litwang'ata
46	Tanzania	TZA21	SATAFO	2016	Forest management plans and bylaws for Kigoma
47	Tanzania	TZA21	SATAFO	2016	Forest management plans and bylaws for Limapanga
48	Tanzania	TZA21	WCS	2019	Madihani forest management bylaws for community of Madihani
49	Tanzania	TZA21	WCS	2019	Madihani forest management bylaws for community of Lumage
50	Tanzania	TZA21	WCS	2019	Madihani forest management bylaws for community of Iyoka
51	Tanzania	TZA26	TFCG	2018	Kilolo District harvesting plan
52	Tanzania	TZA7	FZS	2017	Management plans and bylaws for village forest of Heremb
53	Tanzania	TZA7	FZS	2017	Management plans and bylaws for village forest of Kaparamsenga
54	Tanzania	TZA7	FZS	2017	Management plans and bylaws for village forest of Mgambazi
55	Tanzania	TZA7	FZS	2017	Management plans and bylaws for village forest of Rukoma
56	Tanzania	TZA7	FZS	2017	Management plans and bylaws for village forest of Lubalisi
57	Tanzania	TZA7	FZS	2017	Management plans and bylaws for village forest of Igalula
58	Tanzania	TZA7	FZS	2017	Management plans and bylaws for village forest of Kashagulu
59	Tanzania	TZA7	FZS	2017	Management plans and bylaws for village forest of Kasangantongwe
60	Tanzania	TZA7	FZS	2017	Management plans and bylaws for village forest of Ikola
61	Tanzania	TZA7	FZS	2017	Management plans and bylaws for village forest of Kagunga
62	Tanzania	TZA7	FZS	2017	Tongwe West Forest Reserve Gazettement
63	Uganda	UGA20	AWF	2018	Murchison Community Conservancy Constitution
64	Uganda	UGA20	AWF	2019	MoU between UWA (MFNP) and Murchison Community Conservancy
65	Uganda	UGA20	AWF	2019	Murchison Community Conservancy General Management Plan
66	Uganda	UGA5	KIWOCEDU	2019	CORB Project Bamboo Conservation By-Laws
67	Zambia	ZMB1	WECSZ	2015	Mafinga Hills Conservation Action Plan (2016 – 2025)

No.	Country	KBA ID	Grantee	Year	Policy
68	Zambia	ZMB4	CLT	2017	Nsama Community Resource Board Constitution
69	Zimbabwe	ZWE2	BLZ	2015	Local Environmental Action Plan, Chirinda Forest
70	Zimbabwe	ZWE2	Tsuro Trust	2017	Chimanimani District Climate Change Response and Watershed Management Policy
71	Zimbabwe	ZWE3	BLZ	2015	Local Environmental Action Plan, Chimanimani Mountains, Zimbabwe

9.2. Companies Adopting Biodiversity-friendly Practices

One goal in this portfolio, as in many CEPF portfolios, is to influence private companies to reform their practices (the way they produce, harvest, manufacture, package, distribute, and sell products) in ways that mitigate their impacts on biodiversity. This is different to the types of financial donations that many companies make within the context of corporate social responsibility (CSR), which can be valuable for conservation but does not necessarily require a change to underlying business practices. For example, Ethiopia's Organization for Social Development (OSD), working in the Sheka Forest Biosphere Reserve, created relationships with 17 different local companies (e.g., various land developers, coffee exporters, and agricultural industry companies), convincing them to donate a percent of their profits to local NGOs to buy and plant seedlings to restore the forest.

On the other hand, reform of practice represents a change in behavior by the company. From the same example in the Sheka Forest, OSD convinced a paint manufacturer, Leule Kelem, to build holding ponds for the safe disposal of effluent that otherwise would have contaminated riparian elements of the KBA. Including Leule Kelem, a total of 19 companies changed their practices in energy production, oil and gas extraction, mineral extraction, land management, or waste management. Examples of these include:

- **Oil and gas extraction:** WCS, working in Uganda's Murchison Falls National Park, engaged Total E&P, Tullow Uganda Oil Production, and Chinese National Offshore Oil Company to ensure that they applied the mitigation hierarchy as they conducted exploration inside the boundaries of the national park.
- Mineral extraction: Forest of Hope Association worked with three small mining companies working (legally) outside the Gishwati Forest. With Forest of Hope's input, these companies (Developpement Minier Kanama Rubavu, Tantalum Mineral Trading, and Munyaneza Mining Company) changed the way they managed run-off from their operations.
- Land management: BirdLife Zimbabwe engaged Border Timbers Limited and Allied Timbers Zimbabwe to change harvest and planting practices in their plantations, which are part of the Chirinda and Stapleford Forest KBAs. This included adhering to BirdLife Zimbabwe input on using indicator bird species to inform management decisions.

9.3. Partnerships and Networks

CEPF's approach posits that collaborative action multiplies the power of civil society. This takes two related forms: (1) creating or strengthening collaborative approaches between organizations at a site level (i.e. "partnerships"); and (2) creating or strengthening more broad reaching "networks" of multiple groups with a common purpose. Collaboration was not only between CSOs but equally often with government partners, communities, and the private sector. These partnerships and networks were sometimes created by design; they were the best or only way to get work done. However, these collaborations also occurred as a byproduct of the work: the result of exchange visits, mentoring, and the recognition that working together created advantages for both parties.

CEPF grantees strengthened six existing partnerships and created 19 new partnerships over the life of the portfolio. Notable examples include partnerships between civil society grantees and:

- The tourism sector, such as the partnership between SUNARMA (Ethiopia) and Tesfa Tours, and between Forest of Hope Association (Rwanda) and Wilderness Safaris. In each case, the grantee created a partnership between themselves, the tour operator, and the community to promote, in Ethiopia, a village-to-village hiking route and, in Rwanda, chimpanzee tracking and forest trekking in an under-visited national park nearby the globally known mountain gorilla site in Volcanoes National Park.
- **National government** agencies, such as that between Mbarara University of Science and Technology (MUST), the Uganda Wildlife Authority, and Batwa communities adjacent to Bwindi National Park. MUST facilitated a partnership such that a Batwa representative joined the management council of the national park.

CEPF grantees strengthened 20 existing networks and helped create 54 new networks. Many of these were between CEPF grantees working in the same country or on the same topic and exist for mutual support, knowledge exchange, and common advocacy. There are also those that are site-based, like the Lake Ol'Bolossat community conservation group (Kenya/East African Wildlife Society), the Greater Mahale Ecosystem steering committee (Tanzania/Frankfurt Zoological Society), the Nyeri County Water Resources User Association umbrella association (Kenya, Wetlands International), and the network of Stapleford Forests site management advisory groups (Zimbabwe/BirdLife Zimbabwe). Then there are those that were topic based, like Addis Ababa University's contribution to the World Fish Migration Network (Ethiopia) and Action for Environmental Sustainability's contribution to the Living Lakes Network (Malawi). Perhaps most heartening is the network of Yemeni conservationists created by that country's Sustainable Development of Agricultural Resources (SDAR). The 23 people, including five women who learned how to apply EIA procedures, and to lead communities to express their voice, are now an important body in their country, able to support one another and work together.

9.4. Leveraging Additional Resources

Annex 7 shows that from the approximately \$11.9 million allocated by CEPF to the region, 106 grantees co-financed or provided in-kind resources worth an additional \$4 million and leveraged over \$20 million, with leveraging defined as contributions from government partners, other donors, and other NGOs. Seventy-six grants reported co-financing and/or in-kind allocations, with a median amount of \$10,000, reflecting that many groups contributed whatever they could: the smallest amount of cash, unusual amounts of volunteer labor (valued at a very low rate), and the use of vehicles and equipment. It is difficult to conceive of CEPF succeeding without this level of partner dedication. Sixty-four grants reported leveraging, with a median amount of \$38,000. In general, the groups that were able to do this were higher capacity, reflecting their knowledge of how donors and government agencies like to "buy in" to initiatives that already have support. In this sense, CEPF served as a powerful signal to others: if CEPF were willing to commit funds to a particular group in a particular place, then others would be more likely to. A prime example is of Additive Adventures, a group that cataloged the flora and fauna of Mozambique's Mount Namuli and then mobilized the surrounding community to better manage the area. On top of two grants for \$170,000, Additive Adventure raised an additional \$2,235,000 from Rainforest Trust, Cool Earth, the BAND Foundation, and the Land Tenure Facility to expand the scope of work and continue beyond the CEPF engagement.

10. Other Impacts

The portfolio's strategic directions and investment priorities (Table 1 and Section 5.3) align well with CEPF's global impact indicators, as discussed in Sections 6, 7, 8, and 9. However, there are other themes and stories that reflect the work and that do not fit so neatly into a CEPF-wide construct. Local impacts that are not captured by the CEPF global indicators are described here.

Partnerships between civil society and the public sector. CEPF's approach assumes that the engagement of civil society makes conservation results better. In the Eastern Afromontane, virtually every grantee formed a partnership with one or more public entities, such as a local administration, a park authority, or the representative of a national government agency. These partnerships began during the proposal process, where CEPF required applicants to submit letters of endorsement from appropriate public bodies, and continued during implementation in concert with grantee stakeholder engagement plans. Such partnerships engendered trust and complementary action. The results took farreaching form. For example, Forest of Hope Association, which began work in the Gishwati forest as the facilitator of US-based primate researchers, eventually became the actual manager of a national park in partnership with the Rwanda Development Board. Similarly, MELCA in Ethiopia (which formed a partnership with the Sheka Zone government to advise on management elements of the Sheka Forest Biosphere Reserve), KENVO in Kenya (which formed a partnership with Kiambu County to promote payment for ecosystem services), and the Tanzania Forest Conservation Group (which worked closely with ministries of agriculture, forestry, and energy to promote better policies on the use of charcoal) all now sit in positions of trusted competence, first providers of expertise and service in response to public need.

University engagement. CEPF made 27 grants to 19 universities or research institutes. In several such cases, an unstated goal was to foster the engagement of universities with communities, "breaking down the academic wall" where these groups focus only on research and teaching. Thus Ethiopia's Addis Ababa University (AAU), Bahir Dar University, Mettu University, and the University of Gondar, Mozambique's Eduardo Mondlane University, Tanzania's Sokoine University of Agriculture, and Uganda's Gulu University and the Mbarara University of Science and Technology all undertook work to build local livelihoods or to train or involve local people in conservation efforts. For example, AAU has nation-leading expertise in fish genetics and the functioning of the Lake Tana ecosystem. Using its CEPF grant, AAU continued its academic research (publishing 14 papers on *Labeobarbus* spp.) while also working with local fisherman on sustainable catch methods, and promoting region-wide public awareness that, with fish as an indicator, a healthy lake equates to a healthy economy.

Local empowerment and local agreements. A member of the Eastern Afromontane Board of Advisors suggested that, perhaps, CEPF should consider linking grantees with financial services, such as micro-finance institutions, to leverage more money from the initial investment. At a local level, grantees across the hotspot have already acted, including Development Impact in Tanzania (which linked forest conservation at Njombe Forest to a women's village banking arrangement) and Action for Environmental Sustainability in Malawi (which established village savings-and-loan associations, or VSLAs). Wildlife Conservation Society in Rwanda worked together with a micro-credit institution to improve the livelihoods of the poorest people in a sector near Nyungwe National Park, after monitoring efforts indicated that that sector had the most poaching incidents of all sectors around the park. Connecting local conservation activities with local financial empowerment

seems to be one way to sustain CEPF's investment provided the link between the financial incentives and the conservation action are, and remain, at the forefront of the initiative.

Similarly, another widely employed tool was the "conservation agreement" model, which establishes a *quid pro quo* between a community or group that provides a conservation service and an NGO (the CEPF grantee), which provides a benefit in exchange for the service. In Rwanda's Rugezi Marsh, for example, the International Crane Foundation (ICF) signed agreements with two separate 50-person cooperatives. The members of the cooperatives were people who used the marsh for livestock grazing and to collect fodder. The signed agreements stating that ICF would provide the cooperatives inputs to grow their own fodder in exchange for the members no longer grazing their animals or cutting grass inside the marsh. The local government provided advice, oversaw the agreements, and monitored compliance on both sides.

Knowledge products. Two grantees developed methods or courses for empowering beneficiaries and increasing the capacity of partners that merit replication. Resilience Now, working outside Rwanda's Cyamudongo Forest and Nyungwe National Park, worked with communities to assemble the conditions they need for resilience through a method called "solutions worth sharing." This included the promotion of local actors, a high level of participation by community members, peer-to-peer training, and dynamic interaction. Ultimately, the 175 people trained by Resilience Now applied their training for the better management of 200 hectares: seemingly, a small amount but now managed in a lasting way. Of specific interest is the science-based methodology developed by Resilience Now to move from awareness raising to actual behavior change: http://resilience.ngo/resources/crash-course/.

Separately, the Tropical Biology Association (TBA), together with the RIT, delivered "master classes" to two sets of CEPF proponents for large grants and one set of proponents for small grants. TBA and the RIT trained the attendees in project design, logical frameworks, gender, safeguards, and other topics typically required for a proposal but, at the same time, created a peer network so that these groups could exchange experience as their projects proceeded on similar timeframes.

Capacity building and gender. The impacts of the 35 training/learning events listed in Table 23 are not easy to measure. Quantifiable impacts often focus on process indicators (e.g., the numbers of organizations/individuals/men/women trained, manuals produced, organizational self-assessment scores submitted). However, two more *qualitative* indicators demonstrate that CEPF's capacity building efforts in the hotspot were successful. One is that the technical, financial, and managerial performance of the grantees improved over the course of each grant. Second, there were consistent personal testimonials from individual grantees stating that they have applied the knowledge they gained, that they are working together with other groups, and that they raised additional funding for their projects or organizations.

As above, quantifying progress in gender mainstreaming (e.g., through a gender tracking tool) may miss important changes that occurred. For instance, many small organizations were leaders, or made huge strides in incorporating gender into implementation, with female professional staff in the organizations, female field-workers, a gender-appropriate engagement of beneficiaries, and a gender-progressive approach where possible (e.g., using female rangers).

Rapid response and flexibility. The RIT used its small grant mechanism to respond to urgent requests in 11 instances. For example, a grant to Oxford University allowed for a rapid response to a rabies outbreak in the wolf population in Ethiopia's Bale Mountain National Park, while a grant to the Indigenous Heartland Organization of Tanzania allowed that group to mobilize communities to stop inappropriate tourism development on the Ngorongoro crater. An additional nine "rapid response fund" projects empowered people to use EIA requirements to protect KBAs that were threatened by infrastructure, mining, and other economic development. The grants allowed CSOs, communities, and even local government bodies to organize, understand issues, and voice an opinion via legally mandated processes such that a pause allowed for mitigation measures to at least be considered.

A further grant to Mozambique's MICAIA Foundation and BirdLife Zimbabwe allowed those two groups to deliver emergency support to communities in the Chimanimani mountains that were devastated by Cyclone Idai in March 2019. CEPF large grants also allowed for flexibility that might not otherwise be available to local groups. For example, peace and stability in Yemen declined throughout the life of the portfolio, limiting not just implementation but even the ability for groups to receive international wire transfers of funds. Enviromatics, based in Jordan, built a database and webpage documenting species and sites in Yemen's Afromontane region, using the expertise of Yemeni scientists who could not leave the country. When political conditions allow, conservation scientists in Yemen will hopefully be able to resume work more rapidly as a result.

A little goes a long way. The total CEPF investment of \$12 million split across 14 countries over seven years works out at \$120,000 per country per year. Of course, as discussed previously on leverage, grantees mobilized significant in-kind, cash, government, and donor resources to extend their work. However, there is a different element to the grantee's work, epitomized by the Wildlife Action Group (WAG) of Malawi. In 2016, the RIT awarded a small grant of barely more than \$18,000 to better understand the biodiversity of Dedza Forest Reserve, a KBA on Malawi's western border with Mozambique. The grant involved training forest guards to identify and survey plant species as part of their patrols, with the idea being that people who better understand local ecology make better managers of the land. As part of that grant, WAG identified 28 different orchid species in an area of 18,000 hectares. After the grant ended in February 2018, the work continued: forest guards continued their patrols and continued their survey work without the support of CEPF. Two years after the grant closed, the guards reported and photographed, with WAG confirmation, 58 species of orchids in the Forest Reserve.

Grants created *ownership* by stakeholders, grants created partnerships between civil society and those stakeholders, and knowledge (in this case, on plant identification) empowered people to work in a better way.

There are a lot of numbers in this report but, behind each number, is a local story like that of WAG. Somebody learned something. Somebody did something. Somebody changed something. A fence was put up, or maybe taken down. A protected area was gazetted. A new species was discovered. A policy was written, or enforced, or amended. All these small stories add up to big numbers but, in the end, small or local changes made the difference.

Two additional sets of impacts, on creating geographic clusters of grants and on implementing payment for ecosystem services schemes, are discussed in Section 12 on Lessons Learned.

11. Progress Toward Long-Term Conservation Goals

CEPF recognizes that its work cannot be completed in the space of five to seven years. Consider the enormity of the effort: conservation of KBAs, and corridors, in 15 countries, through the engagement of civil society, which itself implies both strong individual CSOs and a strong civil society sector in each country. Still, even if this is a long-term effort, one can envision a point in the future when civil society can transition away from CEPF support. In this hotspot, the Secretariat supported an effort to measure progress toward this point.

In early 2015, the Secretariat engaged Future Dialogues International of Kampala, Uganda to convene stakeholders throughout the Albertine Rift and Eastern Arc Mountains countries. This led to what became titled a "Technical Framework for Graduating Civil Society from CEPF Support." The CEPF Donor Council asked BirdLife to revise this document, which ultimately became the December 2017 Iong-term strategic vision for graduating civil society from CEPF support in Kenya, Rwanda, Tanzania and Uganda.

This document outlines five goals, positing that when five criteria are met for each of those goals, civil society will no longer need CEPF donor support. Those goals relate to conservation priorities, civil society capacity, financing, the enabling environment, and monitoring and responsiveness. Five goals with five criteria, each, yields a table with 25 criteria, as shown in Annex 8. With 15 countries in the hotspot, there are 375 measures of achievement. Not only does this present a lot of work over a long period of time, it suggests a significant amount of money. The long-term vision team estimated the cost of meeting all these measures by considering the experience from CEPF; for example, the cost of assessing and protecting a KBA, and the cost of strengthening an NGO. The final number, while surprising, makes sense intuitively. Modestly, assume that \$5 million is needed annually per country to achieve the goals of CEPF and that in some of the 15 countries, much has been already achieved such that donors could depart within a few years (or in the case of Saudi Arabia, donors are not needed), whereas in others, it might require 20 years of engagement. Five million dollars multiplied by an average of 10 years per country by the 14 countries equals \$700 million.

As part of the consultations for the long-term vision, stakeholders attempted to establish a baseline, in particular, for the civil society goal, asking when would CSOs have sufficient human resources capacity, management systems, partnerships, financial resources, and the ability to work beyond national boundaries without donor support. The question was about the "collective" civil society capacity in Kenya, Rwanda, Tanzania, and Uganda, the notion being that, as a whole, do the many groups in each of those countries have the ability to effectively engage in conservation. Somewhat to be expected Kenyan civil society rated itself the highest in 2017, followed by Uganda, Rwanda, and Tanzania, and also somewhat to be expected, there was no change in scoring again in 2019.

Overall, the long-term vision document stands as a useful projection for future measures and as an assessment of trends in 2017 in comparison to the time of the ecosystem profile in 2012. The status of progress toward targets for transition away from CEPF support has not changed appreciably from 2017.

12. Lessons from the Portfolio

CEPF gathered lessons in three ways: (1) from the grantees, themselves, via their Final Completion Reports, surveys, and at the final assessment meetings in Entebbe and Addis Ababa; (2) from a meta-analysis of lessons; and (3) from expert reviews of select case studies.

12.1. Grantee-Reported Lessons

Project design. Grantees recognized that project design needs to be based on science and evidence, that it needs to be inclusive of beneficiaries, and that it needs to be adaptive from the start. Conservation Evidence provides expert assessment of the effectives of conservation interventions.

Research. Grantees realized the importance of establishing socio-economic and environmental baselines, and of documenting the legal status of land (sites), at the start of projects. Many of the baselines may already be available, starting from globally shared databases, like Protected Planet. Critically, research needs to stay embedded in the community—something communities *own* as opposed to information gathered by outsiders who take the information to far-away labs and libraries.

Stakeholder engagement. Grantees emphasized the need to consider culture and gender when agreeing on roles and responsibilities. <u>INTRINSIC</u> helps grantees think about social diversity, social inclusion, and who is required to help a project achieve its goals.

Monitoring. Grantees learned the importance of species monitoring using tools like <u>SMART</u> and <u>Cybertracker</u>, and via methodologies like relative species abundance, and of site monitoring using the <u>METT</u> and the <u>IBA monitoring framework</u>. They also learned about <u>PRISM</u> for evaluating the outcomes and impacts of projects.

Monitoring long-term impacts. Recognizing that impact may be years after project completion, grantees learned of the need for <u>long-term impact evaluations</u> and for relating projects explicitly to NBSAPs, UN Sustainable Development Goals, and the Aichi targets on biodiversity conservation.

Community engagement. To keep communities central to the work, there is the need to connect long-term objectives (e.g., conservation of species, sites, and ecosystems) with short-term expectations (e.g., direct benefits, payments, alternative income-generating activities). *Conservation agreements*, if they include rigorous monitoring and field verification, are a useful way to make these connections, as described by the <u>Conservation Stewards Program</u>.

Fundraising – proposal writing. Grantees learned that their proposals should be realistic and clear, and that they need to convince future donors that supporting civil society is an efficient investment. CEPF has offered the <u>Fundraising Manual</u>, available in five languages, as a useful tool.

Fundraising – donor engagement. Grantees realized the need to speak to their donors before, during, and after project implementation, to ensure good design, to ensure donors get what they need, and to ensure post-project engagement. Grantees were directed to the Terra Viva grant directory to connect with possible future donors.

Fundraising – communications. Grantees learned of the need to understand their audience, use public spaces to showcase their work, and to keep their messages straight, clear, simple, and consistent. CEPF has offered the <u>Communications Toolkit</u> to assist with this.

12.2. Meta-analysis of Grantee-reported Lessons

The RIT reviewed all large and small grant final completion reports to understand, beyond the individual lessons themselves, the *types* of lessons being reported, as shown in the table below.

Table 29. Percent of Grantees Reporting Lessons by Different Themes

Theme	Percent
Project Design	71
Stakeholder Engagement	63
Community Engagement	58
Capacity Building	48
Partnerships and	41
Collaboration	41
Human Resources	23
Livelihood Initiatives	23
Project Sustainability	19
Insufficient Resources	16
Gender Roles	10
Monitoring and Evaluation	10
Political Instability	8
Government Engagement	6
Media	4

The analysis also divided these results by recipients of large grants versus small grants, international versus national, and by country. There were variations, but the general trend was the same: the greatest emphasis was on project design and the similar categories of stakeholder and community engagement. The *lesson-from-the-lessons*, for CEPF, suggests spending more time in pre-award: building grantee capacity, ensuring they are engaged with beneficiaries and partners, and incorporating these and technical elements into project design before the grant is made.

12.3. Expert Reviews

CEPF conducted three sets of post-project reviews by independent experts to glean lessons from different types of grants.

Lessons from grants to support enterprise. A post-project review, two years after project completion, of a community-based tourism grant in Ethiopia (to SUNARMA) and a small enterprise and village savings and loan program in Malawi (to Action for Environmental Sustainability) showed that post-project sustainability was due to:

- NGOs being committed to continued active involvement at the project sites.
- Dynamic and cohesive communities where project benefits were spread widely.
- Use of partnerships, particularly with government agencies tasked with enterprise promotion.
- Community awareness about the value of conservation.

• Matching the intervention to the place (e.g., tourism not beekeeping in Ethiopia, and the converse in Malawi).

Certainly, there were shortcomings, and lessons from these suggest:

- The duration of the grants (32 months in Malawi and 44 in Ethiopia) was already longer than the 26-month average for large grants, but still was not long enough to achieve all the necessary steps.
- Grants lacked in ecosystem health monitoring during and after the projects. The grantees knew that beneficiaries were receiving increased income, that more trees were planted, and that fewer trees were cut, but more subtle indicators (e.g., stream quality, species presence and abundance) were not measured.

Lessons from geographically clustered grants. CEPF made several sets of grants focused around specific KBAs and conducted a post-project review of two of these. The first was targeted at Rwanda's Gishwati Forest, to Forest of Hope Association, Nature Rwanda, Pixels on Screen, and the Dian Fossey Gorilla Fund International; the second around the Chimanimani Mountains on the border of Mozambique and Zimbabwe, to the MICAIA Foundation, Kew Royal Botanical Gardens, Eduardo Mondlane University, Natural History Museum of Maputo, BirdLife Zimbabwe, and the Tsuro Trust. In both cases, grants were purposefully coordinated, variously addressing the complementary issues in the respective regions. Success in these two clusters was due to:

- Grants, and project activities, addressing conservation issues while also addressing community interests of improved agriculture, livelihoods and resource control rights.
- The grantees that addressed each issue were experts in that area: conservation organizations did not attempt to become experts at livelihood promotion, and economic development groups did not attempt to become experts at species identification.
- If clustered grants meant complementary technical skills between organizations, it also meant complementary geography across the Mozambique-Zimbabwe border. It would have been highly challenging for MICAIA to engage Zimbabwean communities and the government, and likewise for BirdLife Zimbabwe to work in Mozambique.
- With multiple groups, there was an economy of scale of RIT and CEPF management, with best management practices quickly replicated among the partners.
- There was a natural growth from small grants and small scopes of work to large grants with larger scopes. Groups did not assume more responsibility than they could handle at first. Moreover, as the projects demonstrated success, there was greater government engagement. For example, Forest of Hope essentially established Gishwati Forest as a functioning protected area that the government of Rwanda has now taken over, providing a measure of sustainability.
- The communities in Gishwati started with complete responsibility for managing the forest, including staffing forest guards and patrols, imbuing a sense of ownership over the area that should continue now that the government is managing the park. Similarly, BirdLife Zimbabwe created stakeholder management advisory groups that fostered positive relationships between the government and communities.

Certainly, there were shortcomings, and lessons from these suggest:

• Community "ownership" of Gishwati Forest needed to be maintained during the transition to government control. For example, Forest of Hope engaged six community members as eco-guards. The Rwanda Development Board (i.e., the agency responsible for managing protected areas), after taking over the

- management of the National Park, engaged 25 rangers but required that these rangers have graduated from high school, which excluded the FHA eco-guards. Fortunately, they have all found jobs as chimpanzee trackers with a tourism company commercially engaged at Gishwati: Wilderness Safaris.
- Tourism is already attracting visitors to Gishwati and Chimanimani, bringing money directly into the parks. Future efforts need to ensure that incoming revenue goes to the community, as well.

Lessons from grants to promote payment for ecosystem services schemes. When the ecosystem profile was written, the stakeholders, and particularly CEPF's donors, hoped that grants would create sustainable financing mechanisms for conservation, with a particular focus on water-based systems, where downstream users would pay upstream communities to maintain watersheds. While this was certainly a valid aspiration, the RIT and Secretariat learned within the first three years that creation of PES schemes requires more time and resources than are provided by a typical CEPF grant, as well as implementers with world-leading technical capacity. Nevertheless, during the Mid-Term Assessment, the RIT Advisory Board asked the team to continue trying, if only to start some pilot efforts from which to build or learn. This led to the award of grants to: Nature Kenya, working in the Mount Kenya region; Kijabe Environment Volunteers (KENVO), working in Kenya's Kikuyu Escarpment; and the Chimpanzee Sanctuary and Wildlife Conservation Trust, working in Uganda's Bugoma Forest. Experience from these grants showed that:

- It takes time to: (1) build the capacity of both sellers and buyers (the PES-specific skillset is very business oriented in terms of valuation and negotiation skills); (2) set biological baselines and conduct feasibility studies that allow for ecological time lags; and (3) create or ensure that the legal/policy enabling environment is in place and that necessary government agencies are supportive.
- Scale matters in relation to cost. The cost and time of putting a PES scheme into
 place is extraordinary. If applied to a KBA or watershed with limited outflows or a
 limited set of potential buyers, the cost of putting the mechanism in place may not
 yield equivalent benefits for conservation. Similarly, the flow of benefits (in the form
 of high quality and quantity water) might not merit a suitably high payment price
 from the buyers, meaning the scheme does not function. In other words, if the scale
 is too small, it may make more sense to fund the desired conservation result in a
 more traditional manner.
- Given the above statement on scale, if CEPF were to support water-based PES schemes in future, it might make more sense to link KBA-focused efforts into a larger market for water services. Thus, the sellers from Mt. Kenya would not sell into a closed market (i.e., one set of sellers from upstream contractually bound to one set of buyers downstream) but would instead sell as part of a cooperative (i.e., sellers from multiple upstream KBAs) to a multiplicity of buyers. In fact, the Nairobi Water Fund presents such a model.
- Given the length of time necessary to make a PES function contractually, let alone have a meaningful biophysical impact, the deliverables/outputs/results of the type of work funded by CEPF (e.g., a pilot study) should not state biophysical impacts in their project design. These are unrealistic and can distract the donor and implementer from the primary institutional tasks. In other words, framing the expected results of the grant via appropriate deliverables and impacts matters.
- Communities need to understand the difference between PES, which is a mechanism
 designed to pay for conservation efforts, as opposed to other funding mechanisms to
 which they may be more accustomed: corporate social responsibility (CSR) grants;
 philanthropic gifts; donor-funded livelihood or site- or species-focused programs.
 These latter are made, to some degree, to ensure community benefit with no

conditionality. PES, if it is to work, is fully conditional (i.e., no payment without service provided).

13. Future Directions and Conclusions

Biodiversity hotspots, by definition, are under threat. The overall threat in the Eastern Afromontane did not abate between 2012 to 2020 and, based on current trends, will only grow worse over time. In response, stakeholders at the final assessment workshops in Entebbe and Addis Ababa, contributors to the long-term vision, senior advisory board members, and leading NGOs and donor partners have all suggested steps for the future.

1. The Eastern Afromontane Biodiversity Hotspot is a geographic amalgamation; a set of places that in combination meet the criteria for a hotspot: an area with over 1,500 endemic vascular plants that has lost 70 percent of its primary native vegetation. As a hotspot, it is an incredibly important place to focus conservation funding. However, it covers 15 countries over a straight-line distance of more than 4,000 kilometers and there is limited, if any, cultural or political link that is common to all the countries. This hotspot may be a conservation priority based on biogeography, but it is not necessarily the best way to organize a grants program from a practical perspective.

Future engagements should consider various alternatives. One would be on the more practical scale of the biogeographic sub-regions in the hotspot: the Arabian Peninsula of Yemen and Saudi Arabia; the Ethiopian Highlands (including Eritrea if the political situation allows); the Albertine Rift covering the Great Lakes countries; the Eastern Arc Mountains of Kenya and Tanzania; and the Southern Montane Islands of Malawi, Mozambique, Tanzania, Zambia, and Zimbabwe. Grants could then more easily be arranged around complementary geographies.

- 2. Future grant programs need to match the methodology with the geography. At least some Eastern Afromontane KBAs are, literally, at the tops of mountains. Places like the Mafinga Hills of Zambia and Mount Namuli in Mozambique are not near many people, or not near many people with the capacity to implement a CEPF grant. Such places may be prioritized exactly because no other funder is willing to work there, but in that case, grant-making needs to allow for, variously: (1) sufficient funding to support travel and relocation of high capacity groups from national capitals to the locations; or (2) sufficient time to allow local groups to grow in capacity to undertake the technical requirements of a project.
- 3. Future grant programs need to match the methodology with the investment priorities. Support for national policy revision, PES schemes, carbon finance promotion, or strengthening of Eritrean and South Sudanese civil society writ large require engagements of a broader scope and longer time frames than is normal for the typical CEPF grantee to undertake. Policy reform projects supported by international donors are often at least three years in duration for over \$1 million, typically initiated under the rubric of a bilateral government agreement. Successful PES and carbon finance programs have taken 10 years, or more, to function as planned. Strengthening of civil society, as a sector, extends beyond the realm of conservation and is often approached as an entire *raison d'etre* for some donors.

- 4. Ethiopia has 83 Afromontane KBAs, over a quarter of the original 310 identified in the region. That would be sufficient to justify a grant program unto itself. CEPF granting focused on Strategic Direction 1 (livelihoods), reflecting the interests and capacity of the applicant NGOs. Building on that work requires more focus on organizational management and linking development work to conservation impact (in that context, raising local KBA awareness is important). Grantees were active in community organizing, especially for farmer and enterprise cooperatives. Building on that requires more focus on partnership between the cooperatives and local government. Focus is needed on local government regulations that allow for community engagement in conservation and that incentivize better land management. Further, of all the countries in the region, Ethiopia is most committed to UNESCO biosphere reserves in Kafa, Yayu, Sheka, and Lake Tana. Future support could build on this commitment, typically for civil society engagement in production zones and in core zone management.
- 5. In Mozambique, which contains parts of the Eastern Afromontane, Coastal Forests of East Africa, and Maputaland-Pondoland-Albany Hotspots, a grant program could be organized at the national level, focusing on the three hotspots inside the country. Civil society and local government capacity beyond Maputo remain low in this Portuguese-speaking country; resolution of land tenure issues is an ongoing concern; enforcement against wildlife trafficking and illegal mining is weak; and, thus far, the BioFund has had limited reach. Further, as demonstrated by the 2019 cyclone, poverty and poor land use place people at great risk to natural disaster. Future programs for biodiversity conservation should be built around these issues while taking advantage of opportunities for cross-border cooperation under the rubric of the Trans-Frontier Conservation Area program.
- 6. Apart from a country-specific program in Mozambique, there is scope to continue the transboundary work in the Chimanimani Mountains. The TFCA program created the space for government-to-government cooperation, with protected area and land management authorities from Mozambique and Zimbabwe having funding and a mandate to work together. CEPF provided the funding that allowed for a parallel track for cross-border civil society engagement: NGO-to-NGO and community-to-community. This parallel track, while smaller in funding and lower in profile, gave greater legitimacy to the government process.
- 7. Conservation of gorilla habitat in the DRC, Rwanda, and Uganda will remain a government focus as long as tourists and researchers continue to pay access fees and as long as the global community demands protection of an iconic animal. CEPF can work with the international and leading national NGOs that work to create corridors linking and expanding the major gorilla reserves, and with local groups to ensure benefit sharing.
- 8. The MacArthur Foundation funded work to identify and better manage *climate* resilient altitudinal gradients (CRAGs) in Burundi, DRC, and Rwanda. CRAGs are ecologically meaningful units that overlap with CEPF KBAs and corridors, and the interventions needed in CRAGs are not inconsistent with the strategic directions in the EAM. Future work could support further research (e.g., on sediment tracing; modeling of climate-related species movement) or support local institutionalization of a single CRAG, via boundary delineation, empowerment of local agencies, and creation of community-government management bodies. This work could continue in the three pilot countries or become the basis of a grant program more broadly.

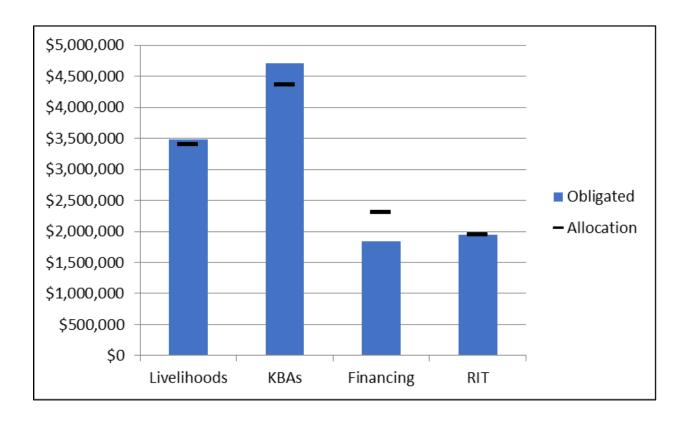
- 9. In parallel to the investment in CEPF, the MacArthur Foundation supported application of high-resolution earth system models to eastern Africa for conservation planning. These models can generate simulations of future environmental conditions on various watershed. To effect use of these models more widely, there is the need for more climate monitoring stations (deployed and managed by civil society) and grant support for local management responses (e.g., within the context of a CRAG).
- 10. CEPF and the MacArthur Foundation supported The Nature Conservancy to create a Great Lakes of Africa initiative for better basin management. Any future grant program could purposefully complement that initiative's data needs or civil society engagement in basin management committees.
- 11. The ecosystem profile identified 310 KBAs and grantees identified seven more during the investment period. The 2016 KBA standard promulgated by the IUCN and the KBA Partnership has greater requirements for documentation and national validation with the goal of formalizing the concept (thereby increasing government and donor acceptance) and providing international transparency (akin to the World Protected Areas Database). Currently, 85 of the original 310 KBAs and all seven of the newly identified ones are in the process of formal review and acceptance by the KBA Partnership. A future grant program could enlist local groups to do more species research and KBA boundary delineation, in the name of more KBAs being formally accepted, while raising local awareness about the importance of the area.
- 12. Many locations supported by CEPF in the region were "orphans", overlooked by the conservation community because they were far from major cities or because they lacked charismatic megafauna or large intact forests. Places like Zambia's Mafinga Hills (a two-day drive from Lusaka), Kenya's Lake Ol'Bolossat (a seemingly unremarkable wetland, but actually a KBA, in a country full of amazing lakes), Malawi's Misuku Hills (with its small remnant forests), and Rwanda's Rugezi Marsh (with no gorillas) all hosted successful grants. There will always be the need for grant programs like CEPF to work in such KBAs.
- 13. As noted previously, water-based PES and carbon finance schemes require years of support. A future grant program could compartmentalize the stages of such projects short of the ultimate goal of a revenue-generating program.
- 14. Three endowment funds currently exist in the region that provide near-term opportunities for support: the Eastern Arc Mountains Conservation Endowment Fund (Kenya and Tanzania); the Mozambique Biofund; and Uganda's Bwindi Mgahinga Conservation Trust. These funds have legal operational structures, but insufficient endowments or mechanisms to ensure regular and meaningful outflow of grants. A grant program like CEPF could engage with each of these to address these limitations.
- 15. Under any future grant program, there would be significant opportunities to continue the work on capacity building begun under the current phase. Based on the experience of working with 115 organizations and 249 trainees, these opportunities include the following:
 - a. Many groups have the motivation and the local commitment but not the necessary skills in biodiversity conservation science. Individuals need to learn how to collect baseline information, do biological surveys, conduct monitoring, and use data to modulate their efforts.

- b. Many groups do great work but cannot communicate it well. They need training in basic communications skills, particularly in writing for a specific audience. They also need training in digital communication (e.g., social media platforms, web presence) to create environmental awareness in a target group and to create brand awareness about their own organizations. African CSOs, as a whole, are also behind their counterparts in Asia in the use of crowdfunding. Finally, groups need skills not just in communication, but in keeping their messages active and present in the minds of their target audience.
- c. For a segment of grantees, especially grassroots and smaller groups, training needs to entail basic skills, such as English/French language, computer literacy, use of common software applications (e.g., Microsoft Excel) and basic accounting.
- d. For a more sophisticated set of grantees, including many national NGOs, training is needed in long-term organizational finance. These groups are very capable of managing grant money for a project today but are less able to plan for the future. They need to learn how to use annual audits to their advantage, to establish indirect cost rate structures, and to build up financial reserves.

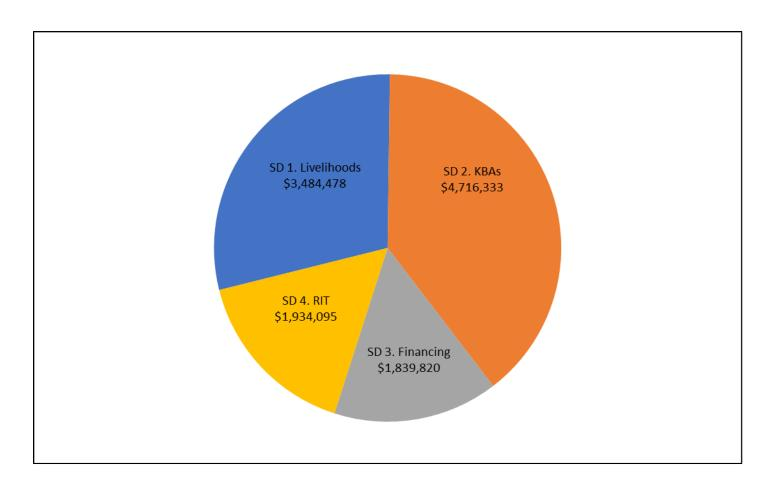
Certainly, these are only suggestions and there are still more options, as outlined in the long-term vision, as summarized at numerous donor-supported events, and as expressed by CEPF's many partners over the nine years between the ecosystem profile and the conclusion of this portfolio. As this portfolio has shown, with a relatively small amount of money, civil society can achieve major results. Engaging CSOs in the Eastern Afromontane on any of the above proposals will be a positive step for biodiversity conservation in the future.

Annex 1. Summary Figures

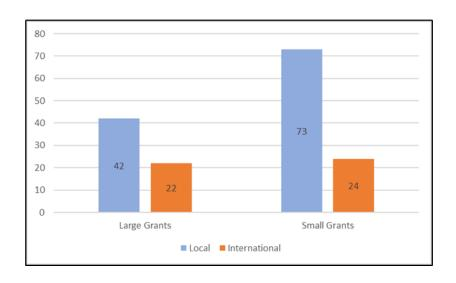
This figure corresponds to Table 7 and shows obligation of funds per strategic direction. The heavy black line shows the allocated amount. The portfolio dedicated more funding to KBAs (Strategic Direction 2), and less to sustainable financing (Strategic Direction 3), than originally planned.



This figure corresponds to Table 7 and shows funding by strategic direction. Roughly 28 percent of funding went to Strategic Direction 1, 36 percent to Strategic Direction 2, 19 percent to Strategic Direction 3, and 16 percent to the regional implementation team (Strategic Direction 4).



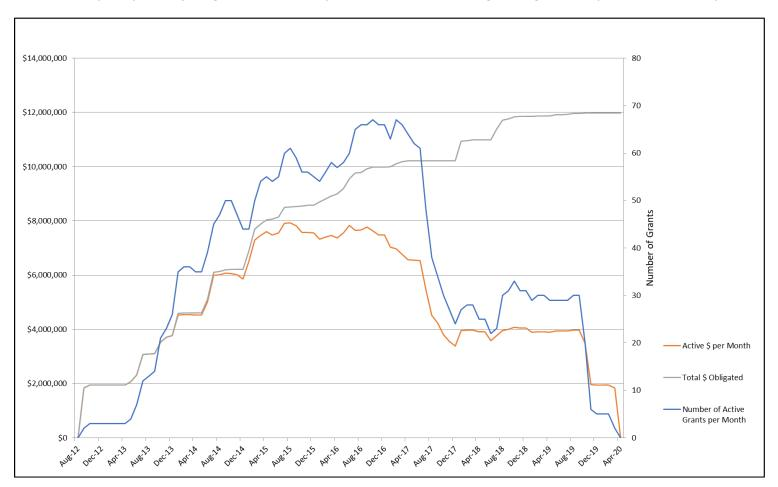
The figure at right corresponds to Table 10, showing the number of large and small grants made to local and international groups (not including the RIT). The figure at right corresponds to Table 11, showing the total dollar value of grants to local (national) organizations versus international organizations at effectively an even split of available funds. (The figure at right accounts for EWNHS, the Ethiopia RIT, as a national organization and BirdLife, the overall RIT, as an international group.)





This figure shows the obligation trend of the portfolio from 2012 to 2020.

The grey line shows the total dollars obligated rising steadily over time, to close to \$12 million, with almost all money obligated by late 2018. The orange line shows the total value of active grants at any time, peaking at close to \$8 million in August 2015. This line reflects risk—the dollar value commitment of ongoing work. The blue line shows the number of active grants at any given time, peaking at 67 grants in October 2016 and again in February 2017. This line reflects workload for the RIT and Secretariat. The steep drop in July-August 2017 corresponds with the close of granting in Ethiopia and Mozambique.



Annex 2. Update on Progress Toward Targets in the Portfolio Logical Framework

Objective	Targets	Results
	At least 60 civil society actors participate in conservation programs guided by the ecosystem profile	Between 2012 and 2020, 164 grants were awarded to 103 unique grantees (this includes 3 grants to the RIT). A further 12 CSOs received CEPF funding as sub-grantees, bringing the total number of CSOs that directly participated in the conservation program to 115.
Strengthening the involvement and effectiveness of civil society in achieving conservation and management of globally important biodiversity in the Eastern Afromontane Hotspot	The conservation community in the Hotspot is better organized, shows improved capacities, and has improved collaboration with development stakeholders	51 of the 75 CSOs with baseline and final CSTTs reported an increase in capacity. 21 trainings and learning events were organized by the RIT, together with FFI, TBA, CLP, ZESMAN and CI. In addition, 14 experience-exchange visits were organized across the hotspot. 249 conservationists were trained through the RIT-led capacity building program (164 male and 85 female) from 128 organizations (including 79 CEPF grantees). In total, 34,802 people benefited from training provided by grantees (over 13,000 of these were female). 54 new networks/partnerships were established, 23 were strengthened, and 33 new CSOs were created.
	At least 25 priority Key Biodiversity Areas with	Projects were implemented at 37 priority KBAs.
	strengthened protection and management, representing at least 1.2 million hectares,	33 priority KBAs have strengthened management, covering 3,131,913 hectares of KBA.
	and including at least 500,000 hectares of new protected areas.	8 protected areas were newly created or expanded, at 7 priority KBAs, covering 1,404,410 hectares.

of pro unde for bi	ast 1.7 million hectares oduction landscapes r improved management iodiversity conservation ecosystem services.	The management of biodiversity was improved within 1,510,535 hectares of production landscapes.
scher one p	sustainable financing mes exist for at least priority site in each of priority corridors.	11 sustainable financing mechanisms were initiated or supported: 4 REDD initiatives, 3 PES initiatives, and 4 sustainable tourism enterprises. Out of the 11 locations, five were in priority sites (COD4/Itombwe, ETH6/Ankober, ETH36/Guassa, MWI2/Misuku Hills, and TZA7/Mahale. The other locations were in Kenya and Uganda, which were not "priorities" at the time of the Ecosystem Profile.

Intermediate Outcomes	Intermediate Indicators	Results
Outcome 1: Biodiversity mainstreamed into wider development policies, plans and projects, delivering the co-benefits of biodiversity conservation, improved local livelihoods and economic development in 4 priority corridors (and associated KBA groups) and 7 countries. \$3,200,000	Number of local and community development plans or other processes in which biodiversity conservation priorities and actions are incorporated through civil society engagement in the process	71 new local development plans (village bylaws, Local Action Plans, etc.) that include conservation considerations were agreed with government and other stakeholders.
	Number of national development plans or other processes in which biodiversity conservation priorities and actions are incorporated through civil society engagement	3 national policies were produced or influenced to include conservation considerations.

Intermediate Outcomes	Intermediate Indicators	Results
	Amount of funding directed at livelihood activities (using CEPF investment as leverage) which also benefit biodiversity conservation in and around KBAs in priority corridors	Twenty grantees generated or raised an additional \$2,919,628 for livelihood activities that benefited biodiversity, including small enterprise activities that reduced human pressure on the resource base.
	Number of private sector ventures which benefit biodiversity and local livelihoods	Grantees engaged in 9 private sector ventures, mainly involving tourism (marketing) and commodities (honey, tea, coffee, fish, drinking water), all of which benefited biodiversity and local livelihoods.
	Number of terrestrial KBAs under enhanced protection status and number of hectares covered.	51 terrestrial KBAs were placed under improved management, covering 4,154,597 hectares. Of those KBAs, 28 (with 1,584,990 hectares) had the status of full protection and 11 (with 1,612,942) had the status of partial protection. Further, within those 51 sites, five protected areas were created with a total of 724,825 hectares.
Outcome 2: Improved protection and management of the KBA network through involvement of civil society \$2,800,000	Number of management plans developed or improved, with enhanced implementation underway, and number of hectares covered.	50 management plans were developed or improved, encompassing 3,268,025 hectares. Each of these 50 management plans covered all or parts of 30 KBAs (15 fully protected, 8 partially protected, 7 not protected).
Ψ2,000,000	Number of engagements of civil society in EIA and site safeguard processes resulting in strengthened implementation at the most urgently threatened sites	CEPF supported 21 engagements by 16 organizations, in EAI and site safeguard processes covering 14 KBAs. This includes EIA training, monitoring, networking, and active community / government / private sector engagement.

Intermediate Outcomes	Intermediate Indicators	Results
	Number of new KBAs identified and changes in KBAs status resulting from an improved knowledge and information (including sites for irreplaceable plant diversity)	7 new KBAs were identified. 1 of them (in Kenya) has already been added to the World Database on KBAs. The remaining 6 are under review. In addition, significant new information of the biodiversity values of 6 under-researched KBAs was generated. Together this makes 13 KBAs with new information.
Outcome 3: Financing mechanisms established in 4 priority	Number of forest carbon partnerships and projects established and achieving biodiversity conservation objectives in each of three priority corridors and in two individual KBAs	3 REDD projects were supported in 3 priority corridors (Itombwe-Nyungwe, Mt Kabobo-Margungu, Greater Mahale). An additional REDD scheme and 3 PES schemes were established outside of priority corridors.
corridors and 2 additional sites ensuring substantial long-term financing for conservation activities in the most important sites, and		Average CSTT scores increased from 71.1 to 74.8. Within those totals, average financial management scores increased from 13.2 to 13.9 and management systems scores increased from 15.7 to 16.5.
conservation community enabled to raise funds and develop similar mechanisms in the Hotspot. \$2,300,000	Increased levels of CSO capacity in all Hotspot countries for conservation fund raising and project management	Training was provided to CSOs in 13 countries (i.e., in all eligible countries apart from Eritrea). 3 regional and 1 national training programs were specifically aimed at fundraising; CEPF also supported the production of a fundraising guide, now available in English, French, Spanish, Arabic and Portuguese. An additional 31 training events including 14 experience-exchange visits were organized to build capacity of civil society in the hotspot in project management (financial, technical, safeguards, gender, ethics etc) and reporting.

Intermediate Outcomes	Intermediate Indicators	Results
	New conservation community developed and playing an effective role in KBA conservation in Eritrea, South Sudan and Yemen	External factors prevented the emergence of a new conservation community to play an effective role in KBA conservation in these three countries. CEPF's work was ultimately limited to capacity needs assessments (all 3 countries), training/networking (Yemen and South Sudan) and the production of a biodiversity data portal (Yemen).
	All groups receiving grants achieve a satisfactory score on final performance scorecard	Of the 67 large grants, 60 received a positive rating, 3 a mixed rating and 4 a negative rating on the final performance scorecard (i.e. 90% positive). Of the 97 small grants: 90 received a positive rating and 7 a negative one (i.e., 93% positive). Overall, 92% of grants received a positive rating on the final performance scorecard.
Outcome 4: Strategic leadership and	RIT performance in fulfilling approved terms of reference	RIT performed all tasks as outlined in the Terms of Reference and per the impacts, components, and deliverables in its grant agreements.
effective coordination of CEPF investment provide, and a broad constituency of civil society groups built across institutional and political boundaries, through a regional implementation team (RIT) \$1,500,000	All civil society groups in investment areas know CEPF and are given equal chance to participate to in call for proposals	The RIT organized 12 launch/outreach events in 9 countries, directly reaching 300+ potential applicants and donors. Calls for proposals were shared widely, including through global on-line funding directories such as fundsforngos.org and terravivagrants.org. A permanent advisory service received and responded to 1,065 inquiries from applicants, mostly within 48 hours. In total, CEPF received 1,097 applications over 19 calls for proposals between 2012 and 2018. The RIT ran a website, a Facebook page with 1,300 followers, and produced a newsletter with a mailing list of more than 1,000 addresses.
	Amount of co-funding (for activities implemented by CEPF grantees) that have been facilitated by the RIT	\$4,016,775 was co-financed by CEPF grantees, including \$500,000 raised by BirdLife as the RIT. An additional \$20,694,194 was leveraged by the grantees. It is not possible to fairly attribute how much was "facilitated by the RIT" as opposed to generated exclusively by the grantees.

Intermediate Outcomes	Intermediate Indicators	Results
	At least 60% of the CEPF grantees have improved management capacities thanks to RIT capacity building activities.	68% of the 75 civil society organizations that submitted a baseline and final CSTT, reported an increase in score over the period of CEPF support.

Annex 3. Contributions to the CEPF Global Indicators

CEPF tracked all grants per multiple measures, including how each grant contributed to CEPF's 16 global indicators. Results can change from the moment this report is released. Nonetheless, as of the close of the portfolio in March 2020, total contributions to CEPF indicators are shown below. Many of these overlap with the Portfolio Indicators (Annex 2) and are elaborated upon elsewhere.

No.	Indicator	Result
	Pillar: Biodiversity	
1	Number of globally threatened species benefiting from conservation action	30
2	Number of hectares of Key Biodiversity Areas with improved management	4,851,995
3	Number of hectares of protected areas created and/or expanded	1,428,329
4	Number of hectares of production landscapes with strengthened management of biodiversity	1,510,535
5	Number of protected areas with improved management (existing + new)	42 (31+11)
	Pillar: Civil Society	
6	Number of CEPF grantees with improved organizational capacity (out of 75)	51
7	Number of CEPF grantees with improved understanding of and commitment to gender issues (out of 21)	19
8	Number of networks and partnerships that have been created and/or strengthened	77
	Pillar: Human Well-Being	
9	Number of people receiving structured training	34,802
10	Number of people receiving non-cash benefits	213,727
11	Number of people receiving cash benefits	26,820
12	Number of projects promoting nature-based solutions to combat climate change	33
13	Amount of carbon dioxide equivalent sequestered in CEPF-supported natural habitats ⁴	Not available
	Pillar: Enabling Conditions	
14	Number of laws, regulations, and policies with conservation provisions that have been enacted or amended	74
15	Number of sustainable financing mechanisms that are delivering funds for conservation	11
16	Number of companies that adopt biodiversity-friendly practices	37

_

⁴ This indicator is monitored by CEPF at the global level rather than at the level of individual portfolios.

Annex 4. Results per Aichi Targets

The following table shows the contributions of the CEPF grant portfolio in the Eastern Afromontane Hotspot towards the targets of the United Nations Convention on Biological Diversity (CBD) 2011-2020 Strategic Plan for Biodiversity, also known as the Aichi Targets.

Aichi Target	Description	Result
1	Awareness of the values of biodiversity	Virtually every grant was engaged in some form of awareness raising activity; grantees worked in 602 communities with over 3.2 million people
2	Biodiversity values have been integrated into national and local development and poverty reduction strategies	74 policies (71 local policies, one sub-national/regional policy, and two national policies) addressed biodiversity in the context of development issues.
4	Plans for sustainable production and consumption	1,510,535 hectares in 48 sites with production landscape under improved management
5	Reduction in loss of natural habitat, fragmentation	4,851,995 hectares in 62 sites "with KBAs with strengthened management and protection"
6	Fish and invertebrate stocks and aquatic plants are managed and harvested sustainably	277,159 of hectares of Lake Tana and surrounding wetlands under improved management
7	Areas under agriculture, aquaculture and forestry are managed sustainably	1,510,535 hectares from 48 sites with production landscape under improved management
8	Pollution, including from excess nutrients, has been brought to levels that are not detrimental	Grant 62575 to Burundi Nature Action led to the creation of a Strategie pour la Limitation de la Pollution du Lac Tanganyika (strategy to reduce pollution in Lake Tanganyika)
9	Invasive alien species and pathways are identified and prioritized, priority species are controlled or eradicated	Grant 109123 to Nature Tanzania helped clear two hectares of invasive plants adjacent to the Amani Nature Reserve (East Usambara Mountains KBA TZA4)
11	Improved management of well-connected systems of protected areas and other effective area-based conservation measures	4,851,995 hectares in 62 sites "with KBAs with strengthened management and protection," understanding that CEPF's focus on KBAs for its conservation outcomes represents an effective area-based conservation measure
12	Prevention of species extinction	27 species (See Table 12 and the associated discussion)

Aichi Target	Description	Result
14	Ecosystems that provide essential services, including services related to water, and contribute to health, livelihoods and well-being, are restored and safeguarded, taking into account the needs of women, indigenous and local communities, and the poor and vulnerable	Grants focused on creation of PES schemes and water flow include Kenya KENVO (66167) in Kikuyu Escarpment; Nature Kenya (103546) in Mount Kenya, Wetlands International-Kenya (103593) in Aberdare Mountains, and Uganda Chimpanzee Trust (66188, 103689) in the Bugoma Central Forest Reserve. These five KBAs had a combined total of 337,035 hectares under improved management. In total, 43 grants report 194 communities receiving benefits in the form of "increased access to clean water"
15	Ecosystem resilience and the contribution of biodiversity to carbon stocks has been enhanced, through conservation and restoration, including restoration of at least 15 per cent of degraded ecosystems, thereby contributing to climate change mitigation and adaptation and to combating desertification	The 410,000 hectare KBA of the Chyulu Hills in Kenya, 200,000 hectares of which are "production landscape," are better managed through a forest carbon sequestration and credit-trading program.
16	Nagoya Protocol on access and benefit sharing consistent with national legislation	50 grants report "improved recognition of traditional knowledge" or "improved decision-making and representation in governance" in 495 communities
18	Respect for traditional knowledge, innovations and practices of indigenous and local communities	23 grants report "improved recognition of traditional knowledge" in 256 communities
19	Improvement, sharing, transfer, and application of knowledge, science, technology	Site-wide species inventories, assessments, and trigger species updates were completed for 42 locations (see Table 13)

Annex 5. All Awarded Grants, by Country and Start Date

CEPF encourages interested parties to review the CEPF <u>project database</u> for details on any grant discussed in this report, including summary descriptions of the projects, final completion reports and other information provided by grantees. The table below includes embedded hyperlinks to CEPF's website for each specific grant.

No.	CEPF ID	Organization	SD	Title	Obligated Amount	Start Date	End Date	
	RIT GRANTS							
1	<u>61681</u>	BirdLife International	4	Eastern Afromontane-2, RIT Programs	\$788,860	1-Sep-12	31-Mar-20	
2	<u>61682</u>	BirdLife International	4	Eastern Afromontane-1, RIT Administration	\$1,042,347	1-Sep-12	31-Mar-20	
3	62242	Ethiopian Wildlife & Natural History Society	4	Regional Implementation Team – Administration and Programs	\$102,888	1-Oct-12	31-Oct-17	
	REGIONAL GRANTS							
4	60814	Gordon, Ian	1	Promoting the Recognition of the Eastern Afromontane Key Biodiversity Areas and Corridors to an International Audience of Ecologists and Climate Change Scientists	\$3,983	1-Aug-13	31-Oct-13	
5	<u>63400</u>	Fauna & Flora International	3	Building Capacity in Project Design and Proposal Writing in the Eastern Afromontane Hotspot	\$157,412	1-Jan-14	30-Jun-17	
6	<u>65701</u>	Fauna & Flora International	3	Systematic Evaluation of CEPF and Capacity Development of CEPF Grantees	\$249,989	1-Jan-15	31-Jul-17	
7	<u>65703</u>	Tropical Biology Association	3	Systematic Evaluation of CEPF and Capacity Development of CEPF Grantees	\$423,294	1-Jan-15	31-Oct-19	
8	<u>65808</u>	The Nature Conservancy	1	The African Great Lakes Summit: Improving Conservation in the African Great Lakes Through Cross-Basin Collaboration	\$164,000	1-Jul-15	30-Jun-17	
9	<u>70727</u>	Nature Uganda	1	Strengthening Civil Society's Engagement with the Private Sector in the Eastern Afromontane	\$16,000	1-Sep-15	29-Feb-16	
10	109125	Fauna & Flora International	3	Capacity Building (Mainstreaming, Gender, Safeguards) of Civil Society Organizations in the Eastern Afromontane Hotspot	\$49,978	1-Oct-18	30-Sep-19	
11	109124	Tropical Biology Association	3	Strengthening Organizational Capacity of Civil Society Organizations in the Eastern Afromontane Hotspot for Improved Conservation and Sustainability	\$8,229	1-Nov-18	30-Sep-19	
				Burundi				
12	<u>63362</u>	Rainforest Alliance, Inc.	1	Conserving Biodiversity Through Sustainable Tea Farming Around Kibira National Park, Burundi	\$157,964	1-Oct-13	31-Dec-15	
13	62575	Burundi Nature Action	2	Restoration and Conservation and Sustainable Use of Biodiversity in Lake Tanganyika	\$74,351	1-Oct-13	30-Sep-15	
14	<u>62879</u>	Resilience Now	1	Awareness and Capacity Development for Neighboring Populations of Kibira National Park to Improve Their Management of Arable Land and Wood Resources	\$18,418	1-Dec-13	31-Jul-14	
15	<u>64264</u>	Action Ceinture Verte pour l'Environnement	1	Conserving the Biodiversity of Kibira National Park by Raising Awareness About its Importance and Promoting Improved Stoves	\$16,000	1-Jan-14	31-Dec-14	

No.	CEPF ID	Organization	SD	Title	Obligated Amount	Start Date	End Date
16	64411	Association Burundaise Pour la Protection de la Nature	2	Integrated Management of Bururi Forest Nature Reserve	\$175,943	1-Jul-14	30-Sep-16
17	<u>66110</u>	Organisation pour la défense de l'environnement au Burundi	3	Improved Protection of Kibira National Park by Increasing Civil Society's Accountability	\$9,769	1-Aug-14	31-Oct-14
				DEMOCRATIC REPUBLIC OF THE CONGO			
18	<u>62610</u>	Wildlife Conservation Society	2	Establishment and Management of the Itombwe Massif and Misotshi-Kabogo as New Protected Areas in the Democratic Republic of Congo	\$187,300	1-Jul-13	31-Dec-15
19	<u>64756</u>	Wildlife Conservation Society	2	Protecting the Ngamikka-Luama Landscape by Establishing Infrastructure and Capacity	\$199,582	1-Jun-14	31-Dec-16
20	64710	Horizon Nature	2	Building a Civil Society Advocacy Alliance to Support Government Agencies in South Kivu	\$87,700	1-Jul-14	31-Dec-16
21	100832	Museo delle Scienze di Trento	2	Using Biodiversity Surveys, Website and Film to Promote the Value of the Kabobo Massif for Conservation Support	\$19,790	1-Feb-17	31-Mar-18
22	100833	World Wildlife Fund for Nature	1	Discovering the Hidden Treasure of Itombwe Natural Reserve	\$20,000	1-Mar-17	30-Jun-18
23	<u>104068</u>	Horizon Nature	2	Consolidation of a Civil Society Advocacy Platform for Biodiversity Protection and Environmental Enforcement in Mining Sites in South Kivu, Democratic Republic of Congo	\$8,080	1-Oct-17	31-Mar-19
				Етніоріа			
24	<u>62562</u>	MELCA	2	Sheka Forest Biosphere Reserve: Strengthening the Management System and Working with Nearby Communities on Bio-Cultural Learning and Livelihoods Development	\$117,229	1-Jun-13	30-Nov-14
25	<u>62876</u>	God for People Relief and Development Organisation	1	Scaling up Alternative Livelihoods and Forest Development and Protection Approaches in Bechi Peasant Association, Sheka Forest, Ethiopia	\$20,000	1-Dec-13	30-Nov-14
26	<u>63341</u>	Addis Ababa University	1	Conserving Fish in Lake Tana and Abay Basin, Ethiopia	\$180,065	1-Jan-14	30-Jun-18
27	63237	Bahir Dar University	1	Empowering Major Stakeholders for Sustainable Utilization and Conservation of Lake Tana Fish Resources, Ethiopia	\$19,994	1-Jan-14	30-Sep-15
28	63370	Frankfurt Zoological Society	1	Improved Community and Ecological Resilience for the Guassa Community Conservation Area	\$149,213	1-Jan-14	31-Dec-16
29	<u>63343</u>	MELCA	1	Fostering Collaboration for Research and Future Common Initiatives Between Biosphere Reserves in the Western Ethiopian Afromontane Forest Corridor	\$8,540	1-Jan-14	31-Dec-14
30	<u>63410</u>	Oxford University	1	Biodiversity-Friendly Futures for Ethiopia's Afroalpine Ecosystem	\$99,626	1-Jan-14	31-Jul-17
31	<u>63406</u>	Sustainable Natural Resources Management Association	1	Wof Washa Community-Based Ecotourism Project	\$164,584	1-Jan-14	30-Sep-17
32	<u>64404</u>	Population Health and Environment Ethiopia Consortium	1	Network Creation and Capacity Building in Yayu Biosphere Reserve	\$214,789	1-Jul-14	30-Jun-17

No.	CEPF ID	Organization	SD	Title	Obligated Amount	Start Date	End Date
33	64747	Gullele Botanic Garden	2	Community Oriented In-situ and Ex-situ Conservation of Plant Species in Ethiopian Hotspot: Sheka Forest, Bonga Forest and Konso-Segen Areas	\$30,029	1-Jul-14	31-Dec-16
34	<u>67646</u>	University of Gondar	1	Strengthen Emerging Conservation Efforts in Mount Guna Through Community-Based Ecotourism and Agroforestry	\$18,663	1-Jan-15	30-Jun-16
35	<u>65707</u>	Bahir Dar University	2	Rehabilitation and Sustainable Utilization of Little Abbai River Mouth Wetlands	\$147,381	1-Feb-15	31-Jul-17
36	<u>65712</u>	Organization for Rehabilitation and Development in Amhara	2	Community Based Biodiversity Conservation in Mount Guna Area	\$145,024	1-Feb-15	30-Jun-17
37	<u>68126</u>	Oxford University	2	Rabies Emergency Response in Ethiopian Wolves	\$9,925	1-Feb-15	31-Oct-15
38	<u>65711</u>	Lem, the Environment & Development Society of Ethiopia	1	Mainstreaming Biodiversity into District Development Planning and Improving Livelihoods in Ethiopia	\$149,399	1-Mar-15	30-Jun-17
39	<u>69105</u>	Bees for Development Ethiopia	1	Modelling Integration of Biodiversity Management and Sustainable Livelihoods in Awi Zone	\$19,997	1-Apr-15	30-Sep-16
40	<u>68957</u>	Biodiversity Inventory for Conservation	1	Filling the Gap: Biodiversity Survey to Increase Long-Term Forest Sustainability in Sheka Forest Key Biodiversity Area, Ethiopia	\$17,464	1-Jul-15	30-Sep-16
41	<u>71673</u>	ZESMAN Consultancy	3	Capacity-Building Workshops in Ethiopia for CEPF Grantees	\$12,793	1-Nov-15	30-Jun-16
42	<u>71760</u>	ZESMAN Consultancy	3	Assisting EWNHS with the strategic roll-out of the CEPF investment in Ethiopia	\$20,000	1-Feb-16	30-Jun-17
43	<u>71661</u>	Bees for Development Ethiopia	1	Institutionalizing Integrated Biodiversity Management and Sustainable Livelihoods Enhancement in Awi Zone, Amhara National Regional State (phase 2: Consolidating and Scaling Up)	\$20,000	1-Mar-16	28-Feb-17
44	<u>71658</u>	God for People Relief and Development Organisation	1	Consolidating and Scaling up Alternative Livelihoods and Forest Development and Protection - Sheka Forest KBA	\$20,000	1-Mar-16	28-Feb-17
45	71669	Organisation for Social Development - Ethiopia	1	Enhancing Public-private Partnership for the conservation of Sheka Biosphere Reserve	\$20,000	1-Mar-16	28-Feb-17
46	<u>71648</u>	University of Gondar	1	Enhancing Ecosystem Conservation and Sustainable Community-Based Ecotourism Development of Mount Guna, Ethiopia	\$20,000	1-Mar-16	28-Feb-17
47	<u>71655</u>	University of Gondar	2	Increasing the protection status of a highly vulnerable Key Biodiversity Area through developing new management plan in Wadela, Ethiopia	\$20,000	1-Mar-16	28-Feb-17
48	65994	MELCA	2	Supporting Implementation of the Sheka Forest Biosphere Reserve Management Plan	\$90,000	1-Apr-16	30-Nov-17
49	<u>72646</u>	Botanic Gardens Conservation International	2	Upgrade Biodiversity Importance Status of Sof Omar Key Biodiversity Area in Ethiopia	\$16,178	1-Jul-16	30-Nov-17
50	<u>75247</u>	Mettu University, Ethiopia	1	Rapid Faunal Assessment (Amphibians, Reptiles, Birds and Mammals) in the Nono-Sale and Garba-Dima Forest Priority Areas, Ilu-Ababor Zone, Southwestern Ethiopia	\$18,901	1-Oct-16	31-Aug-17
51	<u>100839</u>	God for People Relief and Development Organisation	1	Producing Communication Materials on Project Impacts, Sheka Zone, SNNPR, Ethiopia	\$13,612	1-Feb-17	31-Jul-17

No.	CEPF ID	Organization	SD	Title	Obligated Amount	Start Date	End Date
52	100837	Bees for Development Ethiopia	2	Assessing the Value Added of Forest Ecosystems Conservation and Plant species Diversity in Four Key Biodiversity Areas in Ethiopia	\$19,877	1-Feb-17	30-Jun-17
53	100838	University of Gondar	2	Threatened Mammal and Bird species of Key Biodiversity Areas in the Central Highlands of Ethiopia: Biological survey on distribution and conservation status in Three CEPF priority KBAs (Aliyu-Amba, Ankober-Debresina and Guassa plateau)	\$19,710	1-Feb-17	31-Jul-17
54	110113	Sustainable Natural Resources Management Association	1	Wof Washa Community-Based Ecotourism Project - additional support	\$31,559	1-Aug-19	15-Feb-20
55	110275	ZESMAN Consultancy	3	Organizing Workshop in Ethiopia for All Previous CEPF Grantees	\$10,920	1-Oct-19	30-Nov-19
				KENYA	1		
56	61628	African Wildlife Foundation	3	Strengthening Local Organizations' Capacity for Conservation of the Chyulu Hills KBA, Kenya	\$19,980	1-Oct-13	30-Sep-14
57	67110	Nature Kenya	2	Catalyzing the Application of Site Safeguard Policies and Procedures in Kenya: Using Lake Bogoria National Reserve Key Biodiversity Area as a Case Study	\$10,000	1-Mar-15	31-Aug-16
58	<u>69571</u>	Saku Accountability Forum	2	Bridging the Gap: Promoting the Integrity of Mt. Marsabit Forest Ecosystem through Community-Based Advocacy around Environment Safeguards, Kenya	\$9,857	1-Sep-15	31-May-16
59	<u>71701</u>	Peregrine Fund – East Africa Project	2	Mapping Mara's Threatened Raptors: Emergency Action to safeguard sensitive hotspots for threatened raptors in the Masai Mara National Reserve	\$10,000	1-Feb-16	31-Jan-17
60	<u>66205</u>	Maasai Wilderness Conservation Trust	3	Chyulu Hills Landscape REDD+ and Multiple Payment for Ecosystem Services Project	\$100,000	1-May- 16	31-Jul-17
61	66139	Nature Kenya	3	Water Payment for Ecosystem Service Scheme in Mt Kenya	\$100,000	1-May- 16	31-Dec-17
62	<u>66167</u>	Kijabe Environment Volunteers	3	Kikuyu Escarpment Payment for Water Ecosystem Services Initiative	\$100,000	1-Jun-16	31-May-18
63	<u>72661</u>	Nature Kenya	2	Upgrade Biodiversity Importance Status of Mukurwe'ini and Kianyaga Valley Key Biodiversity Areas in Kenya	\$20,000	1-Jul-16	30-Jun-17
64	<u>75289</u>	East African Wildlife Society	2	Enhancing Environmental Regulations in Safeguarding Lake OI Bolossat Key Biodiversity Area in Kenya	\$10,000	1-Oct-16	30-Jun-17
65	103593	Wetlands International Kenya	1	Creating Shared Value Over Water Resources in Upper Tana, Kenya	\$102,400	1-Jan-18	31-Oct-19
66	103577	Kijabe Environment Volunteers	3	Bolstering Payment for Water Ecosystem Services at Kikuyu Escarpment Ecosystem	\$102,900	1-Jan-18	30-Sep-19
67	103546	Nature Kenya	3	Partnering with Business for Mount Kenya Water Ecosystem Services Restoration	\$104,222	1-Jan-18	31-Oct-19
68	<u>108997</u>	East African Wildlife Society	2	Promoting Co-Management of Lake Ol Bolossat, Kenya	\$100,000	1-Jul-18	31-Oct-19
69	109128	Cranes Conservation Volunteers (Kenya)	2	Community Engagement in the Protection of the Grey Crowned Crane at Lake Ol' Bolossat Key Biodiversity Area, Kenya	\$23,160	1-Aug-18	30-Sep-19

No.	CEPF ID	Organization	SD	Title	Obligated Amount	Start Date	End Date
70	109127	National Museums of Kenya	2	Conservation of Dragonflies in Mt Kenya and Aberdare Mountains Key Biodiversity Areas in Kenya	\$32,158	1-Aug-18	15-Feb-20
71	<u>110110</u>	National Museums of Kenya	2	Rapid Biodiversity Assessment for Lake Ol' Bolossat Key Biodiversity Area, Kenya	\$15,000	1-Jul-19	30-Oct-19
				Malawi			
72	<u>64392</u>	Misuku Beekepeers Association	1	Misuku Hills Indigenous Forest Project	\$59,993	1-Jun-14	31-May-16
73	<u>64667</u>	Action for Environmental Sustainability	2	Misuku Hills Biodiversity Conservation	\$123,099	1-Jul-14	31-Mar-17
74	<u>64724</u>	Wildlife and Environmental Society of Malawi- Lilongwe Branch	2	Advocating for Awareness of Forest Degradation and Policies and Procedures in Conducting Environmental Impact Assessments in and around Ntchisi Mountain and Dedza Mountain Forest Reserves	\$149,273	1-Jul-14	30-Sep-17
75	<u>72643</u>	National Herbarium and Botanic Gardens	2	Upgrade Biodiversity Importance Status of Zomba Mountains Key Biodiversity Area in Malawi	\$20,000	1-Jul-16	30-Jun-17
76	<u>72655</u>	Wildlife Action Group	2	Upgrade Biodiversity Importance Status of Dedza Forest Reserve Key Biodiversity Area in Malawi	\$18,724	1-Jul-16	28-Feb-18
77	100831	Sustainable Rural Growth and Development Initiative	1	Misuku Hills Art Challenge in Malawi	\$20,000	1-Feb-17	31-Jul-17
		<u> </u>		MOZAMBIQUE			
78	63512	Royal Botanic Gardens, Kew	2	In From the Cold: Providing The Knowledge Base For Comprehensive Biodiversity Conservation in the Chimanimani Mountains, Mozambique	\$69,415	1-Jun-13	30-Jun-16
79	62584	Fauna & Flora International	2	Mount Mabu Conservation Project	\$79,552	1-Jul-13	31-Mar-16
80	62603	MICAIA	2	In From the Cold: Providing the Knowledge Base for Comprehensive Biodiversity Conservation in the Chimanimani Mountains, Mozambique	\$80,993	1-Jul-13	31-Aug-15
81	61613	Additive Adventure	3	The Lost Mountain: Mt Namuli, Mozambique	\$20,000	1-Sep-13	31-Oct-14
82	61616	Manda Wilderness Community Trust	1	Protecting Biodiversity Through Conservation Agriculture in Lake Niassa, Mozambique	\$19,995	1-Oct-13	30-Nov-14
83	62131	União dos Camponeses e Associações de Lichinga	1	Preservation of the Environment in the Lake Niassa Key Biodiversity Area, Mozambique	\$19,905	1-Nov-13	31-Oct-14
84	<u>65803</u>	Eduardo Mondlane University	1	Reducing Knowledge Gaps for Active Participation of Civil Society in Biodiversity Conservation in the Chimanimani Region	\$16,000	1-Jun-14	30-Nov-15
85	<u>65706</u>	Additive Adventure	1	Lost Mountain Phase III: Scalable Innovative Conservation and Development on Mount Namuli	\$150,000	1-Feb-15	30-Jun-16
86	<u>65714</u>	Manda Wilderness Community Trust	1	Manda Wilderness Biodiversity Project Phase 2	\$139,325	1-Apr-15	31-Oct-17
87	<u>68966</u>	Verde Azul Lda	1	Participatory Process for Conservation: Implementing a Socio-Ecological Baseline in Mt. Chiperone Key Biodiversity Area, Mozambique	\$10,140	1-Jul-15	30-Jun-16

No.	CEPF ID	Organization	SD	Title	Obligated Amount	Start Date	End Date
88	<u>68963</u>	Khaiya Editores & Serviços	1	Study the Perceptions and Management of Customary Practices for Biodiversity in Communities Adjacent to Mount Namuli, Mozambique	\$19,030	1-Nov-15	31-Mar-17
89	65993	MICAIA	2	Transboundary Cooperation in the Chimanimani Mountains of Zimbabwe and Mozambique	\$63,943	1-Jan-16	30-Nov-17
90	<u>72678</u>	LUPA	1	Legado: Phase IV - Survey and Stakeholder Analysis at Mt Namuli KBA, Mozambique	\$20,000	1-Jun-16	31-May-17
91	<u>72671</u>	Museu de Historia Natural de Maputo	2	Fish Inventory in Chimanimani Mountains Key Biodiversity Area, Mozambique	\$19,000	1-Jul-16	31-Oct-18
92	<u>72658</u>	Biodiversity Inventory for Conservation	2	Identify New Eastern Afromontane KBA on the Njesi Plateau in Mozambique	\$19,721	1-Jul-16	31-Jul-17
93	<u>72668</u>	Verde Azul Lda	1	Implementing Adaptive Conservation Strategies at Mt Chiperone KBA, Mozambique	\$15,664	1-Aug-16	30-Jun-17
94	<u>75282</u>	South African National Biodiversity Institute	2	Identify New Eastern Afromontane Key Biodiversity Areas (Ribáuè and Inago) and Update Priority Status of Mount Chiperone Key Biodiversity Area in Mozambique	\$19,927	1-Oct-16	31-Jul-17
				RWANDA		•	
95	<u>64267</u>	Straightforward Development Services Ltd.	1	Feasibility Study on the Value of Honeybees for Sustainable Livelihood and Biodiversity Conservation: Case of Nyungwe Landscape, Rwanda		1-Jan-14	30-Jun-14
96	<u>64733</u>	Forest of Hope Association	2	Strengthening the Conservation of the Gishwati Forest Reserve	\$76,996	1-Jul-14	30-Sep-17
97	<u>64738</u>	Association Rwandaise des Ecologistes	2	Promoting Energy Efficiency for Sustainable Conservation of the Cyamudongo Forest	\$25,000	1-Sep-14	31-Aug-15
98	<u>66118</u>	Endangered Wildlife Trust	3	Building Community and National Partners' Capacity for Sustainable Conservation Financing at Rugezi Marsh KBA, Rwanda	\$19,159	1-Sep-14	31-Oct-15
99	<u>68933</u>	Association Pour la Promotion des Etudes d'Impacts Environnementaux au Rwanda	1	Building Capacity of Farmers' Associations for Land Use Planning and Conservation of Lake Kivu Landscape, Rwanda	\$20,000	1-May- 15	30-Apr-16
100	<u>65807</u>	Resilience Now	1	Civil Society Engagement in and around Cyamudongo Forest and Nyungwe National Park in Rwanda	\$148,750	1-Jul-15	31-Jul-18
101	<u>66314</u>	Association Rwandaise des Ecologistes	2	Promoting Energy-Efficient Stoves for Sustainable Conservation of Cyamudongo Forest, Phase Two	\$40,000	1-Jul-16	30-Sep-17
102	100830	Nature Rwanda	1	Empowering Youth While Raising Awareness for Sustainable Conservation of Gishwati KBA in Rwanda	\$9,514	1-Mar-17	31-Oct-17
103	102085	Dian Fossey Gorilla Fund International	2	Biological surveys of the Gishwati Forest	\$14,874	1-Mar-17	30-Sep-17
104	102084	Forest of Hope Association	2	Enhancing the Understanding of the Gishwati Natural Forest Ecosystem and Local Support to its Conservation	\$20,000	1-Apr-17	31-Mar-18
105	<u>103543</u>	Forest of Hope Association	1	Mainstreaming Biodiversity Conservation into Mining in Gishwati Area, Rwanda	\$109,200	1-Jan-18	31-Oct-19
106	<u>109075</u>	Wildlife Conservation Society	2	Reducing External Pressure and Improving Management of Nyungwe National Park, Rwanda	\$99,976	1-Jul-18	31-Oct-19

No.	CEPF ID	Organization	SD	Title	Obligated Amount	Start Date	End Date
107	109120	International Crane Foundation, Inc.	1	Community Livelihood Development for the Conservation of Rugezi Swamp Key Biodiversity Area in Rwanda	\$31,162	1-Aug-18	30-Sep-19
108	109126	Rwanda Wildlife Conservation Association	2	Supporting Community Rangers at Rugezi Marsh Key Biodiversity Area in Rwanda	\$49,747	1-Aug-18	30-Sep-19
109	<u>109130</u>	Resilience Now	1	Civil Society Engagement in the conservation of Cyamudongo Forest and Nyungwe National Park Key Biodiversity Areas in Rwanda	\$50,000	1-Sep-18	30-Sep-19
				South Sudan		-	
110	<u>64277</u>	Wetlands International Kenya	3	Developing the Capacity of Civil Society Organizations for Biodiversity Conservation and Management in the Imatong Mountains of South Sudan	\$19,173	1-Jan-14	31-Mar-15
111	<u>65797</u>	East African Plant Red List Authority	3	Assessing Plant Conservation Capacity in South Sudan	\$8,828	1-Aug-14	30-Apr-19
			1	TANZANIA			
112	<u>62590</u>	Fauna & Flora International	2	Securing the Ntakata Forest as a Community-Owned Village Land Forest Reserve in Tongweland, Western Tanzania	\$158,026	1-Jul-13	30-Sep-15
113	62598	Frankfurt Zoological Society	2	Protecting Priority Conservation Sites in the Greater Mahale Ecosystem, Tanzania	\$259,385	1-Jul-13	31-Jul-17
114	<u>61620</u>	Development Impact	1	Empowering Women to Become Agents of Change for Conservation in Four Villages Surrounding Njombe Forests KBA, Tanzania	\$20,000	1-Oct-13	30-Apr-15
115	<u>63386</u>	Wildlife Conservation Society	1	Establishing Honey as a Viable Alternative Livelihood Across the Northern Lake Nyasa Mountain Complex, Tanzania	\$149,855	1-Nov-13	31-Oct-16
116	<u>64280</u>	Capacity Building and Leadership Institute	3	Assessing the Capacity of Civil Society in Tanzania to Support Sustainable Financing and Related Actions for the Conservation of Priority Key Biodiversity Areas and Corridors	\$19,857	1-Feb-14	30-Jun-14
117	66115	Save Tanzania Forests	1	Promoting Sustainable Livelihoods for Improved Forest Conservation in Njombe Forests KBA, Tanzania	\$19,485	1-Aug-14	31-Jan-16
118	<u>65713</u>	African Wildlife Foundation	1	Improved Conservation, Agribusiness and Land Use Planning at Mount Rungwe, Tanzania	\$159,432	1-Feb-15	31-Jan-17
119	<u>65708</u>	Wildlife Conservation Society	2	Designing Management and Monitoring Plans for the Livingstone Mountain Forests	\$182,196	1-Feb-15	28-Feb-17
120	<u>68341</u>	Governance Links Tanzania	2	Multi-Stakeholder Partnership for Applying the World Bank Safeguard Policies and Procedures on Natural Habitats in the Malagarasi River System Key Biodiversity Area, Tanzania	\$10,000	1-Mar-15	29-Feb-16
121	<u>68344</u>	Nyakitonto Youth for Development Tanzania	2	Participatory Action to Safeguard Ecosystems and Enforce Environmental Impact Assessments in the Malagarasi River System Key Biodiversity Area, Tanzania	\$10,000	1-Mar-15	29-Feb-16
122	<u>65709</u>	Sokoine University of Agriculture	2	Map the Remaining Unprotected Natural Forests and Assess Their Resources and Threats as a Roadmap to Conserve the Eastern Afromontane Biodiversity Hotspot in Ludewa, Tanzania	\$79,033	1-Jun-15	31-Mar-17

No.	CEPF ID	Organization	SD	Title	Obligated Amount	Start Date	End Date
123	<u>70733</u>	Indigenous Heartland Organization	2	Developing Tools and Methods for Community Participation to Protect the Ngorongoro Crater Rim of Tanzania from Tourism	\$8,000	1-Oct-15	30-Apr-17
124	<u>72652</u>	Missouri Botanical Garden	2	Upgrade Biodiversity Importance Status of Mount Hanang KBA in Tanzania	\$14,758	1-Jul-16	31-Oct-18
125	<u>74267</u>	Missouri Botanical Garden	2	Identifying a New Eastern Afromontane KBA at Nou National Forest Reserve in Tanzania	\$15,726	1-Jul-16	31-Oct-18
126	100826	Nyakitonto Youth for Development Tanzania	2	Strengthening the Capacity of District Multi Stakeholder Teams (DMSTs) for Sustainability in Conservation of the Malagarasi River System	\$10,000	1-Jan-17	31-Dec-17
127	100829	Wildlife Conservation Society	1	'Touchwood' – Raising Global Awareness of the Value of Tanzania's Southern Key Biodiversity Areas	\$19,888	1-Mar-17	31-Mar-18
128	103639	Tanzania Forest Conservation Group	1	Reducing Charcoal's Threat to Biodiversity: Government Mainstreaming of Sustainable Charcoal Production in Energy-Sector Policy Tools	\$100,000	1-Jan-18	31-Oct-19
129	108956	Tanzania Botanical Exploration Consultants Limited	1	Engage Tanzanian Civil Society in Revising the Eastern Arc Mountains Overarching Strategic Plan	\$12,293	1-Feb-18	30-Jun-19
130	109123	Nature Tanzania	2	Sustainable Forest Edge Management for Biodiversity Conservation of the East Usambara Mountains, Tanzania	\$49,268	1-Aug-18	30-Sep-19
131	109119	Sokoine University of Agriculture	2	Establishing Village Land Forest Reserves at Njombe Forests Key Biodiversity Area, Tanzania	\$50,000	1-Aug-18	30-Sep-19
132	109122	Wildlife Conservation Society	2	Engaging Communities in Species Conservation in the Njombe Forests Key Biodiversity Area, Tanzania	\$35,000	1-Oct-18	30-Sep-19
				Uganda			
133	<u>68347</u>	Gulu University	2	Community Information, Education and Communication for Healthy Biodiversity Habitats and Ecosystems Around Murchison Falls National Park Key Biodiversity Area, Uganda	\$9,944	1-Mar-15	30-Sep-15
134	<u>68960</u>	Nature Uganda	2	Guide Biodiversity Conservation in the Oil and Gas Exploration and Production Areas in Uganda's Albertine Graben	\$10,000	1-Aug-15	30-Apr-17
135	66188	Chimpanzee Sanctuary & Wildlife Conservation Trust	3	Developing Payment for Ecosystem Service Scheme in the Bugoma Forest of Uganda	\$99,995	1-Jun-16	31-May-18
136	103663	Wildlife Conservation Society	1	Building National Capacity to Mitigate Industry Impacts in Murchison Falls National Park	\$104,999	1-Jan-18	31-Oct-19
137	103689	Chimpanzee Sanctuary & Wildlife Conservation Trust	3	Piloting a Scalable Payment for Ecosystem Services (PES) Model to Conserve Bugoma Forest Ecosystem	\$108,400	1-Jan-18	31-Oct-19
138	109072	African Wildlife Foundation	2	Protecting Murchison Falls National Park's Buffer Zone through Conservancy Management	\$96,056	1-Jul-18	31-Oct-19
139	109068	Mbarara University of Science and Technology	2	Promoting Batwa Community Development and Park Co- Management in Bwindi National Park, Uganda	\$110,708	1-Jul-18	31-Oct-19
140	109121	Conservation Through Public Health	2	Reducing Human-Related Threats to Mountain Gorillas at Uganda's Bwindi Impenetrable National Park	\$49,992	1-Aug-18	30-Sep-19

No.	CEPF ID	Organization	SD	Title	Obligated Amount	Start Date	End Date
141	109129	Kigezi Initiative for Women and Children Empowerment and Development Uganda	2	Community Restoration of Bamboos in Echuya Forest Reserve Key Biodiversity Area in Uganda	\$34,997	1-Aug-18	31-Oct-19
				YEMEN			
142	<u>62574</u>	Foundation for Endangered Wildlife	2	Building Advocacy and Developing a Management Plan for the High Mountains of Ibb Protected Area	\$108,000	1-Oct-13	31-Mar-16
143	<u>61601</u>	Enviromatics - Amjad and Majdi Salameh Company	3	Capacity Needs Assessment of Civil Society Organizations in Yemen	\$19,825	1-Oct-13	31-Mar-14
144	<u>64766</u>	Sustainable Development of Agricultural Resources (USDWE)	2	Capacity Building on Environmental Safeguards and the Environmental Impact Assessment Process in Yemen	\$146,007	1-Jul-14	30-Jun-16
145	<u>67126</u>	Ali, Ahmed Yehia	3	Training Workshop for Monitoring, Management and Conservation in Yemen	\$18,207	1-Sep-14	28-Feb-15
146	66263	Environatics - Amiad and Dovoloping a Woh-onabled and Goo-referenced Database		\$127,491	1-Jun-16	31-May-18	
				ZAMBIA			
147	<u>67104</u>	Conservation Lake Tanganyika	2	Facilitation of Elections of Village Action Groups for the Nsama Community Resource Board and Subsequent Training at Sumbu National Park and Tondwa Game Management Area KBA, Zambia	\$8,864	1-Oct-14	31-Aug-15
148	<u>68954</u>	Wildlife and Environmental Conservation Society of Zambia	2 Mafinga Hills Conservation Programme, Zambia		\$19,982	1-Jul-15	31-Dec-15
149	<u>66315</u>	Wildlife and Environmental Conservation Society of Zambia	1	Conservation and Forest Management in the Mafinga Hills Priority Key Biodiversity Area of Zambia	\$130,000	1-Sep-16	31-Dec-18
150	<u>74778</u>	Conservation Lake Tanganyika	1	Ensuring the long term sustainability of Nsumbu NP and Tondwa GMA KBA through strengthening the role of village action groups	\$16,000	1-Oct-16	30-Jun-18
151	109041	BirdWatch Zambia	2	Mafinga Biodiversity Survey: Assessment of Avian and Other Vertebrate Populations	\$19,995	1-Mar-18	31-Dec-18
152	109898	Wildlife and Environmental Conservation Society of Zambia	1	Interim Conservation and Forest Management in Zambia's Mafinga Hills Priority Key Biodiversity Area	\$16,124	1-Feb-19	31-Oct-19
				ZIMBABWE	-		
153	<u>62582</u>	BirdLife Zimbabwe	2	Stakeholder Capacity Building for Key Biodiversity Area Management Planning in the Chimanimani–Nyanga Mountains	\$129,390	1-May- 13	30-Apr-15
154	65992	BirdLife Zimbabwe	2	Transboundary Cooperation in the Chimanimani Mountains of Zimbabwe and Mozambique	\$64,999	1-Jan-16	30-Jun-17
155	<u>72665</u>	TSURO Trust	1	Watershed Biodiversity Mainstreaming in Chimanimani Mountains KBA, Zimbabwe	\$20,000	1-Jul-16	31-Aug-17
156	<u>72649</u>	Natural History Museum of Zimbabwe	2	Upgrade biodiversity importance status of Chimanimani, Nyanga, Vumba and Chirinda Forest KBAs in Zimbabwe	\$18,547	1-Jul-16	31-Aug-17

No.	CEPF ID	Organization	SD	Title	Obligated Amount	Start Date	End Date
157	100828	BirdLife Zimbabwe	2	Updating Information on Trigger Species for Stapleford Forest Key Biodiversity Area (KBA)	\$20,000	1-Mar-17	31-Dec-17
				MULTI-COUNTRY PROJECTS			
158	<u>62605</u>	Albertine Rift Conservation Society	2	Civil Society Alliance for Enhanced Implementation of Environmental Impact Assessments in Key Biodiversity Areas of the Albertine Rift Region (Burundi, DRC, Rwanda)	\$57,310	1-Jun-13	31-Dec-13
159	<u>64760</u>	Albertine Rift Conservation Society	2	Civil Society Alliance for Enhanced Implementation of Environmental Impact Assessments in Key Biodiversity Areas of the Albertine Rift Region - Phase II (Burundi, DRC, Rwanda)	\$209,999	1-Jun-14	31-Aug-17
160	<u>65995</u>	Association pour la Conservation de la Nature au Rwanda	Association pour la Finalizing the Kivu-Rusizi Intervention Plan to Enhance Conservation de la Nature au 1 Climate Change Resilience for Biodiversity and Ecosystem		\$76,297	1-Feb-16	30-Jun-17
161	<u>62738</u>	Ukizintambara, Tharcisse	3	Capacity Needs Assessment of Civil Society Organizations in South Sudan, Eritrea and Eastern DRC	\$16,000	1-Dec-13	31-Aug-15
162	100827	Pixels on Screen		Telling Pictures for the Eastern Afromontane Key Biodiversity Areas (Ethiopia, Kenya, Rwanda)	\$20,000	1-Feb-17	31-Dec-17
163	109940	MICAIA	Chimanimani Emergency Response Following Cyclone Idai in Mozambique and Zimbabwe		\$50,000	1-May- 19	15-Feb-20
164	54 61806 International Gorilla Conservation Programme 3		3	Strengthening Local Institutions in the Albertine Rift for Community Development and Conservation of the Mountain Gorilla in Rwanda and Uganda	\$19,710	1-Nov-13	31-Dec-14

Annex 6. Protected Area Management Effectiveness Tracking Tool (METT) Baseline Scores Generated Due to CEPF Grantees

No.	Map No.	Country	KBA or Protected Area Name	Year of Last METT	Score
1	ETH36	Ethiopia	Guassa Plateau	2016	62
2	KEN16	Kenya	Mount Kenya	2019	70
3	MOZ1	Mozambique	Chimanimani Mountains, Mozambique	2017	52
4	RWA2	Rwanda	Gishwati	2019	74
5	RWA4	Rwanda	Nyungwe National Park	2019	80
6	TZA15	Tanzania	Mount Hanang	2018	60
7	TZA26	Tanzania	Udzungwa Mountains	2019	74.5
8	New	Tanzania	Nou Forest	2018	74
9	UGA2	Uganda	Bugoma Central Forest Reserve	2018	72
10	UGA20	Uganda	Murchison Falls	2019	68
11	ZWE2	Zimbabwe	Chimanimani Mountains, Zimbabwe	2014	61
12	ZWE3	Zimbabwe	Chirinda Forest	2014	66
13	ZWE6	Zimbabwe	Vumba Highlands	2014	40

Annex 7. Leverage Data for Applicable Grants

No.	ID	Organization	Award	Co-Financing	Leveraging						
			RIT								
1	61681	BirdLife	\$790,361	\$500,000	\$0						
		F	REGIONAL								
2	60814	Gordon, lan	\$3,983	\$0	\$3,500						
3	63400	FFI	\$157,412	\$5,834	\$7,210,904						
4	65808	TNC	\$164,000	\$501,063	\$20,000						
	Burundi										
5	62575	BNA	\$74,351	\$15,840	\$0						
	DEMOCRATIC REPUBLIC OF THE CONGO										
6	62610	WCS	\$187,300	\$278,286	\$0						
7	64710	Horizon Nature	\$87,700	\$11,400	\$0						
8	100832	Museo Trento	\$19,790	\$39,000	\$0						
9	100833	WWF	\$20,000	\$20,000	\$0						
	Етніоріа										
10	63341	AAU	\$180,065	\$157,000	\$12,500						
11	63237	Bahir Dar	\$19,994	\$6,000	\$0						
12	63370	FZS	\$149,213	\$116,050	\$349,583						
13	63343	MELCA	\$8,540	\$6,928	\$0						
14	63410	Oxford	\$99,626	\$90,247	\$507,500						
15	65707	Bahir Dar	\$147,381	\$29,600	\$0						
16	68126	Oxford	\$9,925	\$61,000	\$0						
17	65711	Lem	\$149,399	\$0	\$120,000						
18	69105	BfD	\$19,997	\$1,560	\$0						
19	68957	BINCO	\$17,464	\$990	\$7,177						
20	71661	BfD	\$20,000	\$3,650	\$0						
21	71658	GPRDO	\$20,000	\$1,590	\$0						
22	71669	OSDE	\$20,000	\$0	\$27,800						
23	71648	Gondar	\$20,000	\$4,000	\$0						
24	71655	Gondar	\$20,000	\$2,000	\$0						
25	72646	BGCI	\$16,178	\$27,000	\$20,000						
26	100839	GPRDO	\$13,612	\$0	\$25,000						

No.	ID	Organization	Award	Co- Financing	Leveraging					
			KENYA							
27	61628	AWF	\$19,980	\$3,560	\$98,000					
28	67110	Nature Kenya	\$10,000	\$982	\$0					
29	69571	Saku	\$9,857	\$0	\$15,800					
30	71701	Peregrine	\$10,000	\$10,000	\$20,000					
31	66205	MWCT	\$100,000	\$300,000	\$237,600					
32	72661	Nature Kenya	\$20,000	\$5,000	\$40,000					
33	75289	EAWLS	\$10,000	\$2,000	\$6,500					
34	103593	Wetlands	\$102,400	\$6,729	\$10,320					
35	103577	KENVO	\$102,900	\$0	\$15,800					
36	103546	Nature Kenya	\$104,222	\$0	\$562,937					
37	108997	EAWLS	\$100,000	\$2,797	\$13,079					
38	109127	NMK	\$32,158	\$0	\$9,800					
	MALAWI									
39	64392	MBA	\$59,993	\$40,000	\$10,000					
40	64667	AfES	\$123,099	\$0	\$223,075					
41	64724	WESM	\$149,273	\$82,397	\$0					
42	72643	NHBG	\$20,000	\$0	\$865,000					
43	100831	SRGDI	\$20,000	\$0	\$127,796					
		IV	lozambique							
44	63512	Kew Gardens	\$69,415	\$54,850	\$481,750					
45	62584	FFI	\$79,552	\$77,212	\$0					
46	61613	Additive	\$20,000	\$60,469	\$35,000					
47	61616	Manda	\$19,995	\$12,000	\$0					
48	62131	UCAL	\$19,905	\$9,050	\$50,000					
49	65803	E. Mondlane	\$16,000	\$18,330	\$0					
50	65706	Additive	\$150,000	\$57,890	\$2,200,000					
51	68966	Verde Azul	\$10,140	\$18,620	\$0					
52	68963	Khaiya	\$19,030	\$115	\$0					
53	65993	MICAIA	\$63,943	\$0	\$1,796,000					
54	72678	LUPA	\$20,000	\$0	\$3,270					

No.	ID	Organization	Award	Co- Financing	Leveraging
		Mo	ZAMBIQUE		
55	72658	BINCO	\$19,721	\$8,620	\$0
56	75282	SANBI	\$19,927	\$5,800	\$0
		R	WANDA		
57	64267	Straightforward	\$5,000	\$0	\$6,000
58	64733	Forest of Hope	\$76,996	\$0	\$153,000
59	64738	ARECO	\$25,000	\$5,147	\$0
60	66118	EWT	\$19,159	\$0	\$425,000
61	65807	Resilience Now	\$148,750	\$0	\$39,000
62	66314	ARECO	\$40,000	\$10,453	\$27,650
63	100830	Nature Rwanda	\$9,514	\$0	\$8,644
64	102085	DFGFI	\$14,874	\$2,285	\$0
65	102084	Forest of Hope	\$20,000	\$0	\$800
66	103543	Forest of Hope	\$109,200	\$0	\$35,044
67	109126	RWCA	\$49,747	\$84,549	\$395,764
		Sou	ITH SUDAN		
68	64277	Wetlands	\$19,173	\$5,000	\$0
		T.	ANZANIA		
69	62590	FFI	\$158,026	\$5,700	\$61,700
70	62598	FZS	\$259,385	\$879,593	\$0
71	61620	Dvlp. Impact	\$20,000	\$960	\$0
72	63386	WCS	\$149,855	\$0	\$130,000
73	64280	CBLI	\$19,857	\$1,025	\$0
74	65713	AWF	\$159,432	\$0	\$500,000
75	65708	WCS	\$182,196	\$54,000	\$0
76	68344	Nyakitono	\$10,000	\$0	\$37,000
77	65709	Sokoine	\$79,033	\$57,000	\$0
78	72652	MBG	\$14,758	\$11,893	\$0
79	74267	MBG	\$15,726	\$5,650	\$0
80	100829	WCS	\$19,888	\$15,575	\$0
81	108956	TBE	\$12,293	\$0	\$20,000
82	109122	WCS	\$35,000	\$0	\$1,855,000

No.	ID	Org.	Award	Co-Financing	Leveraging
Uganda					
83	68347	Gulu	\$9,944	\$5,000	\$0
84	66188	CSWCT	\$99,995	\$0	\$3,400
85	103663	WCS	\$104,999	\$0	\$21,045
86	103689	CSWCT	\$108,400	\$0	\$339,395
87	109068	Mbarara	\$110,708	\$0	\$7,800
88	109121	СТРН	\$49,992	\$29,203	\$45,000
			YEMEN		
89	62574	FEW	\$108,000	\$11,250	\$10,000
			ZAMBIA		
90	67104	CLT	\$8,864	\$0	\$11,000
91	68954	WECSZ	\$19,982	\$585	\$64,496
92	74778	CLT	\$16,000	\$6,000	\$15,000
93	109041	BirdWatch	\$19,995	\$1,000	\$0
94	109898	WECSZ	\$16,124	\$585	\$64,497
			ZIMBABWE		
95	62582	BLZ	\$129,390	\$80,350	\$37,428
96	65992	BLZ	\$64,999	\$14,673	\$66,100
97	72665	TSURO	\$20,000	\$9,400	\$0
98	72649	NHMZ	\$18,547	\$42,520	\$20,000
99	100828	BLZ	\$20,000	\$4,656	\$0
MULTI-COUNTRY PROJECTS					
100	62605	ARCOS	\$57,310	\$6,204	\$0
101	64760	ARCOS	\$209,999	\$20,000	\$0
102	65995	ACNR	\$76,297	\$0	\$400,000
103	100827	Pixels	\$20,000	\$3,000	\$0
104	109940	MICAIA	\$50,000	\$7,170	\$0
105	61806	IGCP	\$19,710	\$11,500	\$165,000
		Total	\$11,974,960	\$4,061,775	\$20,694,194

Annex 8. Progress Toward Long Term-Goals

Stakeholders at the final assessment workshop were pooled by country and asked to assess whether criterion were fully met, partially met, or not met. The table below only includes responses where informants assessed a country as having fully or partially met the criterion. Where nothing is listed below, the implication is that informants believed the criterion was not met or was not applicable.

Goal			Criteria		
	Species	KBAs	Corridors	Conservation Plans	Best Practices
Goal Conservation Priorities	Comprehensive global threat assessments conducted for all terrestrial vertebrates, vascular plants and at least selected freshwater taxa	KBAs KBAs identified in all countries and territories in the region, covering, at minimum, terrestrial, freshwater and coastal ecosystems Fully met: Malawi, Uganda, Zimbabwe		Conservation Plans Global conservation priorities incorporated into national or regional conservation plans or strategies developed with the participation of multiple stakeholders Fully met: Kenya, Malawi, Rwanda, Tanzania, Zimbabwe Burundi: government has made	Best Practices Best practices for managing global conservation priorities (e.g., sustainable livelihoods projects, participatory approaches to park management, invasive species control, etc.) are introduced, institutionalized, and sustained at CEPF priority KBAs and corridors
			notspot		Not met in any country

	Human Resources	Management Systems/Planning	Partnerships	Financial Resources	Transboundary Cooperation
Civil Society	Local and national civil society groups collectively possess technical competencies of critical importance to conservation, on topics that include protected areas management; conservation monitoring and analysis; sustainable financing; policy analysis and influence; environmental education and media outreach; and threats mitigation and adaptation Fully met: Burundi, Kenya, Malawi, Zimbabwe Partially met: Tanzania, Uganda	Local and national civil society groups collectively possess sufficient institutional and operational capacity and structures to raise funds for conservation and to ensure the efficient management of conservation projects and strategies Fully met: Burundi, Kenya, Malawi, Uganda, Zimbabwe Partially met: Zambia	Effective mechanisms exist for conservation- focused civil society groups to work in partnership with one another, and through networks with local communities, governments, the private sector, donors, and other important stakeholders, in pursuit of common conservation and development objectives Fully met: Burundi, Kenya, Malawi, Zimbabwe Partially met: Rwanda, Tanzania, Uganda	Local civil society organizations have access to long-term funding sources to maintain the conservation results achieved via CEPF grants and/or other initiatives, through access to new donor funds, conservation enterprises, memberships, endowments, and/or other funding mechanisms Fully met: Burundi, Kenya Partially met: Rwanda, Tanzania, Uganda	In multi-country hotspots, mechanisms exist for collaboration across political boundaries at site, corridor and/or national scales Fully met: Burundi Partially met: Mozambique, Rwanda

	Public Sector	Civil Society	Donors	Livelihoods	Long Term Mechanisms
Sustainable Financing	Public sector agencies responsible for conservation in the region have a continued public fund allocation or revenuegenerating ability to operate effectively Fully met: Rwanda	Civil society organizations engaged in conservation in the region have access to sufficient funding to continue their work at current levels Not met in any country	Donors other than CEPF have committed to providing sufficient funds to address global conservation priorities in the region Fully met: Kenya	Local stakeholders affecting the conservation of biodiversity in the region have economic alternatives to unsustainable exploitation of natural resources Not met in any country	Financing mechanisms (e.g., trust funds, revenue from the sale of carbon credits, etc.) exist and are of sufficient size to yield continuous long-term returns for at least the next 10 years Not met in any country
	Policy for Conservation	Policy for Civil Society	Education / Training	Transparency	Enforcement
Enabling Environment	Laws exist that provide incentives for desirable conservation behavior and disincentives against undesirable behavior Fully met: Burundi, Kenya, Malawi, Mozambique, Tanzania, Uganda, Zambia, Zimbabwe	Laws exist that allow for civil society to engage in the public policymaking and implementation process Fully met: Ethiopia, Kenya, Malawi, Tanzania, Zambia, Zimbabwe	Domestic programs exist that produce trained environmental managers at secondary, undergraduate, and advanced academic levels Fully met: Kenya, Malawi, Uganda, Zambia, Zimbabwe	Relevant public sector agencies use participatory, accountable, and publicly reviewable process to make decisions regarding use of land and natural resources Fully met: Malawi	Designated authorities are clearly mandated to manage the protected area system(s) in the region and conserve biodiversity outside of them, and are empowered to implement the enforcement continuum of education, prevention, interdiction, arrest, and prosecution Fully met: Kenya

	Biodiversity Monitoring	Threats Monitoring	Ecosystem Services Monitoring	Adaptive Management	Public Sphere
Responsive- ness	Nationwide or region- wide systems are in place to monitor status and trends of the components of biodiversity Fully met: Tanzania	Nationwide or region- wide systems are in place to monitor status and trends of threats to biodiversity Fully met: Rwanda	Nationwide or region- wide systems are in place to monitor status and trends of ecosystem services Not met in any country	Conservation organizations and protected area management authorities demonstrate the ability to respond promptly to emerging issues Not met in any	Conservation issues are regularly discussed in the public sphere, and these discussions influence public policy Fully met: Kenya, Malawi
				country	

Annex 9. List of all communications materials, videos, films, photos, stories, articles produced

Stories posted on RIT News Hub at http://www.birdlife.org/hub/cepf-eam-news

- 1. 61681+61682-One final article [still to come out]
- 2. 61682-KBAs in the EAM hotspot [still to come out]
- 3. CEPF-109125-Mainstreaming lessons [still to come out]
- 4. CEPF-108997 + CEPF-108997 + CEPF-109128 + CEPF-110110-Kenya-Lake Ol' Bolossat
- 5. CEPF-109127-Kenya- Jewel Mountains (dragonflies)
- 6. CEPF-109119-Tanzania- Forests are made beautiful through the establishment of Village Land Forest Reserves in Njombe Forests KBA, Tanzania
- 7. CEPF-109129-Uganda-The Bamboo Liberation Front
- 8. CEPF-103543-Rwanda-Corporate mainstreaming tackling the negative impacts of mining on biodiversity
- 9. CEPF109121-Uganda-From human-wildlife conflicts to a human-gorilla friendship
- 10. CEPF-109027-Rwanda-Community conservation in Rwanda leads to surge in local Crane population
- 11. CEPF-109068-Uganda-Empowerment through Ecotourism
- 12. CEPF-109120-Rwanda-Fodder for conservation a win-win situation in rural Rwanda
- 13. CEPF-109123 -Nature Tanzania's CEPF-funded project at Amani
- 14. CEPF-109072-Uganda-From wildlife artist to wildlife scout the conservation champion of Murchison Community Conservancy
- 15. CEPF 109075-Rwanda-Cyamudongo KBA in Rwanda how to know what is there and what not
- 16.61681-Five ways CEPF grantees in Eastern Africa are considering 'Gender' to help achieve their conservation goals
- 17. CEPF-100829-Tanzania TOUCHWOOD
- 18. CEPF-109041-Zambia Mafinga Mountain Survey birds, bats and other discoveries
- 19. SG 75282-Mozambique_Into the Clouds Surveying the Sky Islands of Mozambique (Part 3)
- 20. SG 75282-Mozambique_Into the Clouds Surveying the Sky Islands of Mozambique (Part 2)
- 21. SG 75282-Mozambique_Into the Clouds Surveying the Sky Islands of Mozambique (Part 1)
- 22. SG 72658-Mozambique_Biodiversity Express Survey in Mozambique
- 23. SG 75289-Kenya_Rapid response turns shrinking Kenyan lake into protected area
- 24. 62582-Zimbabwe_Masangoni Birdlife Group treasure their local forests
- 25.65703-Tanzania_How to design a conservation project masterclass turns ideas into reality
- 26.61681-Five years' success for African mountain hotspot bring on phase two!
- 27. 66314-Rwanda_Fuel efficient stoves reduce tree cutting in Rwanda forest
- 28.63406-Ethiopia Walk the walk
- 29. 61681-Celebrating 5 years of CEPF investment in the Eastern Afromontane Hotspot
- 30.65711-Ethiopia THIS IS OUR LAND
- 31. SG 71658-Ethiopia_SOME LIKE IT HOT
- 32.63341-Ethiopia ...and thanks for all the fish
- 33, 65701-Conservation in a Social Context
- 34.65701-Rwanda Female conservationists agree to bridge gender gap in conservation
- 35. SG 67110-Kenya Volunteer conservationists draw attention to Lake Bogoria
- 36. 64766-Yemen_Biodiversity conservation in Yemen joining forces for the future
- 37. CEPF 100826-Tanzania_Malagarasi river finds favor with local women

- 38. 62598-Tanzania_The Chimpanzee Motorway Connecting Forest Habitats in Western Tanzania
- 39. 65995-Rwanda_Efforts to enhance climate change resilience in the Lake Kivu and Rusizi River Basins
- 40. 65995-Rwanda_Sediment fingerprinting-monitoring erosion in the Lake Kivu-Rusizi River landscape
- 41. SG 68344-Tanzania_New partnership to safeguard Malagarasi River System
- 42.61681-Kenya Women in Conservation de-mystifying the myth of 'the weaker sex'
- 43.61681-Kenya The women are back
- 44. SG 68960-Uganda_CEPF Celebrates Its 2000th Grantee NatureUganda
- 45. SG 67104-Zambia_CEPF's 'rapid response fund' in the Eastern Afromontane Hotspot a first success
- 46. 65714-Mozambique_Manda Wilderness Women turn Earth into Art
- 47. 61682-Key Fundraising Manual now available in Arabic
- 48. SG 61806-Addressing the real issues a local village perspective
- 49. 65706-Mozambique_The Lost Mountain Symposium
- 50. SG 62879-Burundi_The Road to Resilience
- 51.66167-Kenya Drink ForestMist, Save Our Forests
- 52. 61681-Women in Conservation Cherchez les femmes!
- 53.61681-Women in Conservation Can the neck overtake the head
- 54.61681-Women in Conservation Peace, love and mushrooms
- 55. 61681-Women in Conservation A nine-month journey towards more gender equality in Kenya
- 56. 63400-'Fundraising for conservation' training in the Eastern Afromontane hotspot is delivering results
- 57. 61681-Women in Conservation -Let women benefit from ecotourism revenues biodiversity will benefit, too
- 58. 61681-Women in Conservation Songs for the Forest
- 59.61681-Kenya GIRRRRL POWER!
- 60. SG 63343-Ethiopia_Stakeholders Call for Linkage on South-West Ethiopia Biosphere Reserves
- 61. 61681-Buy One, Get One Free Leveraging Conservation Investments in Africa
- 62.61681-Many more threatened species in an East African biodiversity hotspot than thought
- 63. 66167-Kenya Grassroot women groups advocate for change in Kikuyu Escarpment
- 64. 63512-Mozambique_Mountain Gold Conservation in the Chimanimani Mountains, Mozambique
- 65. SG 72661-Kenya_Welcome to Taita Hills, Kenya a guide is now available!
- 66. SG 62876-Ethiopia_Community Based Forest Management in Bechi Peasant Association exceeds expectations
- 67. 61682-Two new CEPF Eastern Afromontane Hotspot calls for Letters of Inquiry
- 68. 63341-Ethiopia_Migratory birds, What about migratory fish
- 69. SG 62879-Burundi_Participation, resilience and sustainability for Kibira National Park in Burundi
- 70.63370-Ethiopia_Conservation management in the Guassa Plateau saves threatened biodiversity and helps disadvantaged groups
- 71. SG 61616-Mozambique_Fuel-efficient stoves, farmer's group initiatives and a Conservation Manual Part 3
- 72. SG 61616-Mozambique_Crop covers, the A-Frame and the 'Gampani' method! A sustainable reality for the Manda Wilderness Agricultural Project Part 2
- 73. SG 61616-Mozambique-Seeds and crop rotation! A sustainable reality for the Manda Wilderness Agricultural Project Part 1

- 74.61682-New small grant opportunity for 'conservation and gender' projects in Kenya, Tanzania and Uganda
- 75. 61681-New website, map and E-bulletin SASA-3 for the Eastern Afromontane Hotspot
- 76. 62242-First small grant agreement in Ethiopia under the CEPF Eastern Afromontane Hotspot investment!
- 77. 61682-5th Call for Letters of Inquiry CEPF Eastern Afromontane Biodiversity Hotspot; Yemen, Ethiopia, Burundi, DRC, Rwanda, Malawi and Zambia
- 78. 61682-4th Call for Letters of Inquiry CEPF Eastern Afromontane Biodiversity Hotspot; Ethiopia, Burundi, DRC, Rwanda, Tanzania, Malawi, Zambia and Zimbabwe
- 79. 61681-New Eastern Afromontane Hotspot e-Bulletin is Out SASA Bulletin 2
- 80. 61682-3rd Call for Letters of Inquiry CEPF Eastern Afromontane Biodiversity Hotspot; Eritrea, South Sudan and Yemen
- 81.61682-First five CEPF projects granted in the Eastern Afromontane hotspot!
- 82.61681-BirdLife Conservation Achievement Awards recognise oustanding work for species, sites and habitats
- 83.62242-1st International Day of Forests celebrated in Ethiopia "Forests our Lives, our Future"
- 84.61682-CEPF, in association with EWNHS, launches the Eastern Afromontane Hotspot Investment in Ethiopia
- 85. 61682-2nd Call for Letters of Inquiry Critical Ecosystem Partnership Fund (CEPF) Eastern Afromontane Biodiversity Hotspot
- 86. 61682-New funds for conservation in the Eastern Afromontane hotspot and the Great Lakes Region of East and Central Africa now open!
- 87.61682-CEPF Eastern Afromontane Hotspot launched in Arabian Peninsula
- 88.61681-Workshop ushers in new collaboration for conservation in the 'Eastern Afromontane Hotspot'
- 89. CEPF 109129 Uganda-KIWOCEDU Stories
- 90. CEPF 109123-Tanzania_New hope for survival of the Long-billed Forest Warbler

BirdLife Africa/Afrique newsletter (2013-2015)

- 91. July 2016: "No one is left out: protecting the environment in Malawi" (about WESM project on EIAs)
- 92. July 2015, cover story: "Capacity development in the Eastern Afromontane hotspot"
- 93. December 2014: "Two years of CEPF investment in the Eastern Afromontane Biodiversity Hotspot: good for biodiversity, good for BirdLife Partners!"
- 94. December 2014: "Women in Healthy Sustainable Societies: empowering women in environmental decision-making"
- 95. July 2014: launch of the French edition of the "Institutional Fundraising for Conservation projects" tool on the CEPF EAM resources page
- 96. December 2013, cover story: "One successful year of CEPF investment in the Eastern Afromontane hotspot: first 25 projects funded!"
- 97. July 2013: "The Eastern Afromontane Regional Implementation Team now on social media!"
- 98. December 2012: "BirdLife to coordinate new funding opportunity for Eastern Afromontane Hotspot"

BirdLife Africa newsletter e-bulletins (2012-2020)

- 99. January 2020: "The Art of Project Sustainability" (cover story on lessons learned by the RIT)
- 100. March 2018: Lake Ol' Bolossat (web story)
- 101. October 2017: "5 Years of CEPF in Afromontane Hotspot, a tale of Success!"

- 102. August 2017: "Some like it hot" and "Thanks for all the fish" (web stories)
- 103. March 2016: "Strengthening Women's Role in Conservation"
- 104. March 2016: BirdLife Europe newsletter how the EU supports conservation in the EAM hotspot
- 105. February 2014: new website, map and SASA-3 for EAM hotspot
- 106. November 2013: call for proposals and other info
- 107. November 2012: BirdLife Africa newsletter nr 31 launch of the CEF EAM programme

Other BirdLife Publications

- 108. State of Africa's birds, 2017: case studies on KBAs, PES (Nature Kenya), Chimanimani cross-border conservation (BirdLife Zimbabwe)
- 109. State of Africa's birds, 2013: "Using IBAs to guide Regional Conservation Strategies" (i.e. the CEPF EAM ecosystem profile)

Articles on CEPF website (2012-2020)

- 110. Third most read story in 2019: https://www.cepf.net/stories/top-10-articles-2019
- 111. November 2019: Lessons learned https://www.cepf.net/stories/15-lessons-learned-east-africa-grantees
- 112. August 2019: the Batwa trail (Uganda) https://www.cepf.net/stories/empowerment-through-ecotourism
- 113. May 2019: Five Tips on gender https://www.cepf.net/stories/five-ways-cepf-grantees-eastern-africa-are-considering-gender
- 114. Fourth most read story in 2018: https://www.cepf.net/stories/top-10-articles-2018
- 115. November 2018: extractive industries (Rwanda) https://www.cepf.net/stories/helping-extractive-companies-help-biodiversity
- 116. September 2018: the story of AfES (Malawi)
 https://www.cepf.net/stories/transforming-community-cepf-grantee-transforms-its-own-organization
- 117. August 2018: indigenous people (Kenya) https://www.cepf.net/stories/indigenous-peoples-and-biodiversity-symbiotic-relationship
- 118. March 2018: gender (EAM women network) https://www.cepf.net/stories/including-women-conservation-conversation
- 119. Ninth most read story in 2016: https://www.cepf.net/stories/top-10-articles-2016
- 120. March 2016: Gishwati https://www.cepf.net/forests-and-fresh-water-reviving-rwanda-gishwati-forest
- 121. March 2016: gender in the EAM hotspot https://www.cepf.net/stories/strengthening-womens-role-conservation
- 122. January 2016: capacity building in the EAM hotspot https://www.cepf.net/node/5412
- 123. January 2014: KBAs in the EAM hotspot (lesson learned)
 https://www.cepf.net/stories/promoting-key-biodiversity-areas-eastern-afromontane-hotspot

Videos on EAM YouTube Channel https://www.youtube.com/c/CEPFEAMRIT

124. Batwa Forest Experience Ecotourism - Mbarara University of Science and Technology = Along the southern border of Uganda's Bwindi Impenetrable National Park, home to almost half of the world's mountain gorillas, a unique partnership has taken hold between CEPF grantee Mbarara University of Science and Technology (MUST) and the indigenous Batwa people.

- 125. Celebrate Sheka Forest KBA (Ethiopia) A film by Fabian Haas, Pixels on Screen, on the unique value of Sheka Forest KBA in Ethiopia, and the impact of the CEPF investment to protect this Key Biodiversity Area. (In English and Amharic.)
- 126. Celebrate Lake Ol' Bolossat KBA (Kenya) A film by Fabian Haas, Pixels on Screen, on the unique value of Lake Ol' Bolossat in Kenya, and the impact of the CEPF investment to protect this Key Biodiversity Area. (In English and kiSwahili.)
- 127. Celebrate Lake Bogoria KBA (Kenya) A film by Fabian Haas, Pixels on Screen, on the unique value of Lake Bogoria, and the impact of the CEPF investment to protect this Key Biodiversity Area. (In English and kiSwahili.)
- 128. Celebrate Gishwati KBA (Rwanda) A film by Fabian Haas, Pixels on Screen, on the unique value of the Gishwati Forest in Rwanda, and the impact of the CEPF investment to protect this KBA. (Interviews and subtitles in Kinyarwanda)
- 129. Biodiversity of the Misuku Hills Explore the beauty of the Misuku Hills Key Biodiversity Area in Malawi! One of various products from a project supported by the Critical Ecosystem Partnership Fund through the Regional Implementation Team (BirdLife International, small grant to the Sustainable Rural Development and Growth Initiative SRDGI)
- 130. The Untapped Misuku Hills KBA Explore the beauty of the Misuku Hills Key Biodiversity Area in Malawi! One of various products from a project supported by the Critical Ecosystem Partnership Fund through the Regional Implementation Team (BirdLife International, small grant to the Sustainable Rural Development and Growth Initiative SRDGI)
- 131. The Last Rare Gem Misuku Hills KBA Explore the beauty of the Misuku Hills Key Biodiversity Area in Malawi! One of various products from a project supported by the Critical Ecosystem Partnership Fund through the Regional Implementation Team (BirdLife International, small grant to the Sustainable Rural Development and Growth Initiative SRDGI)
- 132. Eastern Afromontane Hotspot Song! Facts of the Eastern Afromontane Biodiversity Hotspot and key highlights from the CEPF investment.
- 133. A Guardiã do Namúli
- 134. CEPF réhabilitation forêt Bururi / CEPF forest rehabilitation Bururi la gestion integree de la Reserve Naturelle Forestiere de Bururi, au Burundi, un projet appuye par le CEPF | check out what ABN is achieving toward integrated management of Bururi Forest Reserve in Burundi
- 135. CEPF Funded Project in the DRC, Women Participation With support from the Critical Ecosystem Partnership Fund (CEPF), the Wildlife Conservation Society (WCS) has worked to establish two important protected areas in the eastern Democratic Republic of Congo, in the Itombwe Massif and the Ngamikka Forest. Deo Kujirakwinja, who managed this project, talks about the importance of involving women in conservation projects...
- 136. CSOs Alliance for the EIA Implementation in the Albertine Region Civil Society Alliance for Enhanced Implementation of Environmental Impact Assessments in the Albertine Rift Region is a project that as funded by the Critical Ecosystem Partnership Fund (CEPF) and Implemented by the Albertine Rift Conservation Society (ARCOS).
- 137. Togarasei Fakarayi interview CEPF Eastern Afromontane Hotspot
- 138. Peregrine Fund signs contract to work on Raptors in the Masai Mara
- 139. CEPF Eastern Afromontane grantee exchange July 2015 On 26 July 2015 in Nairobi, Kenya, CEPF hosted a CEPF grantee experience exchange event that brought together 40 managers of 40 CEPF-funded projects, implemented at Key Biodiversity Areas across the Eastern Afromontane hotspot. These CEPF grantees shared knowledge, skills and lessons learned.
- 140. Gishwati Forest 7 years of conservation Forest of Hope Association (FHA) is running a project in the Gishwati Forest Reserve, an Eastern Afromontane KBA in Rwanda.

- 141. Tongwe Trust Eastern Afromontane Hotspot Fauna & Flora International, together with the Tongwe Trust, have secured a total of 48,550ha of forest land in the Greater Mahale Landscape KBA in Tanzania, the Ntakata Forest. This forest, which includes 2,000ha of high conservation value humid forest, is now under community-based protection and management. The project was partly funded by CEPF under the Eastern Afromontane hotspot programme. This is a film about their work.
- 142. WECSZ community consultations Mafinga Hills KBA CEPF, through the Regional Implementation Team, gave a small grant to the Wildlife and Environment Conservation Society of Zambia, to organise a range of community consultation meetings and desk reviews in preparation of a conservation programme to protect the Mafinga Hills KBA. This video shows two of those consultation meetings, in the presence of the two regional Chiefs
- 143. Vincent Kaitano interview CEPF Eastern Afromontane Hotspot Vincent Kaitano of the Wildlife and Environmental Society of Malawi speaks about the CEPF, funded project in Malawi, in the Ntchisi Mountain and Dedza Mountain Forest Reserves KBA.
- 144. Thomas Sberna CEPF Eastern Afromontane Regional Implementation Team Thomas Sberna tells us about himself and his experience being part of the CEPF Regional Implementation Team in the Eastern Afromontane Hotspot. He is currently a Senior Programme Officer for IUCN based in Maputo, Mozambique. [Now removed on his request.]
- 145. Abebe Getahun interview CEPF Eastern Afromontane Hotspot Professor Abebe Getahun of Addis Ababa University in Ethiopia talks about the CEPF funded project at Laka Tana, a Key Biodiversity Area in the Eastern Afromontane Hotspot.
- 146. Thank you from the CEPF Eastern Afromontane Hotspot Regional Implementation Team On this International Thank You Day, 11th January 2016, the CEPF Eastern Afromontane Hotspot Regional Implementation Team would like to say a big THANK YOU to all our supporters, grantees and followers...and HAPPY NEW YEAR!
- 147. International Potato Center at Manda Wilderness "Between the 7th and 8th of September, the Manda Wilderness Community Trust welcolmed the International Potato Center on-site. Within the context of the Manda Wilderness Biodiversity Project sponsored by the Critical Ecosystem Partnership Fund CEPF Eastern Afromontane Hotspot Program, Madagascan Sweet Potato Specialist Benjamin Rakotoarisoa and his Mozambican colleague Mario Jaisse, both based in Lichinga, spent two days with members of Mala and Mbueca villages exchanging ideas on the nutritional and environmental benefits of orange-fleshed sweet potato.
- 148. CEPF Grantee Exchange Event 2015

Eastern Afromontane Conservation Network Newsletters

	163. <u>April 2017</u>
149. <u>February 2016</u>	164. <u>May 2017</u>
150. <u>March 2016</u>	165. <u>June 2017</u>
151. <u>April 2016</u>	166. <u>September 2017</u>
152. <u>May 2016</u>	167. October 2017
153. <u>June 2016</u>	168. <u>November 2017</u>
154. <u>July 2016</u>	169. <u>December 2017</u>
155. <u>August 2016</u>	170. <u>January 2018</u>
156. <u>September 2016</u>	171. <u>February 2018</u>
157. <u>October 2016</u>	172. <u>March 2018</u>
158. <u>November 2016</u>	173. <u>April 2018</u>
159. <u>December 2016</u>	174. <u>May 2018</u>
160. <u>January 2017</u>	175. <u>June 2018</u>
161. <u>February 2017</u>	176. <u>July 2018</u>
162. <u>March 2017</u>	177. August 2018

 178. September 2018
 183. February 2019

 179. October 2018
 184. March 2019

 180. November 2018
 185. April 2019

 181. December 2018
 186. May 2019

 182. January 2019
 187. June 2019

Eastern Afromontane E-Bulletin, From Saudi Arabia to Southern Africa - SASA

188. March 2013 e-bulletin

189. August 2013 e-bulletin

190. January 2014 e-bulletin

191. May 2014 e-bulletin

192. February 2016 e-bulletin

193. October 2016 e-bulletin

Major Campaigns

- 194. "40 days 40 stories" April-June 2015 (ahead of Mid-Term Assessment, featuring 40 projects across the hotspot)
- 195. "12 elevator pitches" August 2019 (after Uganda lessons learned event, featuring 12 grantees across the hotspot)
- 196. "15 lessons learned"- September 2019 (after Uganda lessons learned event, sharing 15 lessons learned and associated tools)
- 197. "best of the hotspot" October-December 2019 (featuring KBAs, grantees, unique sites and species etc)
- 198. "revisiting our videos" March 2020 (featuring our videos from YouTube plus updates)

Twitter

199. @EAM Hotspot

Materials Shared with Grantees and Donors

- 200. Hotspot maps
- 201. Hotspot corridor maps / KBAs
- 202. Summary profile documents in English, French, Portuguese and Arabic
- 203. Fact sheets
- 204. Branded t-shirts
- 205. Branded caps
- 206. Branded towels
- 207. Branded camping cups
- 208. Branded reusable bottles
- 209. Branded recycled bags (using old banners)