# FLORA & VEGETATION ASSESSMENT

## ARROWSMITH CENTRAL SURVEY AREA

## Prepared By



Prepared For VRX Silica Limited

Date

# February 2022



DOCUMENT STATUS							
	DOCUMENT REFERENCE: VRX2102/007/22						
VERSION TYPE		AUTHOR/S	REVIEWER/S	DATE DISTRIBUTED			
V1	Internal review	S. Ruoss	L. Cockram	-			
V2	Draft for client	S. Ruoss	E.M. Mattiske	22/02/2022			
V3	Revision with client comments	S. Ruoss	E.M. Mattiske	25/02/2022			



(ACN 063 507 175, ABN 39 063 507 175)

PO Box 437

Kalamunda WA 6926
Phone: +61 8 9257 1625
Email: admin@mattiske.com.au

#### COPYRIGHT AND DISCLAIMER

#### Copyright

The information contained in this report is the property of Mattiske Consulting Pty Ltd. The use or copying of the whole or any part of this report without the written permission of Mattiske Consulting Pty Ltd is not permitted.

#### Disclaimei

This report has been prepared on behalf of and for the exclusive use of VRX Silica Ltd, and is subject to and issued in accordance with the agreement between VRX Silica Ltd and Mattiske Consulting Pty Ltd. This report is based on the scope of services defined by VRX Silica Ltd, the budgetary and time constraints imposed by VRX Silica Ltd, and the methods consistent with the preceding.

Mattiske Consulting Pty Ltd has utilised information and data supplied by VRX Silica Ltd (and its agents), and sourced from government databases, literature, departments and agencies in the preparation of this report. Mattiske Consulting Pty Ltd has compiled this report on the basis that any supplied or sourced information and data was accurate at the time of publication. Mattiske Consulting Pty Ltd accepts no liability or responsibility whatsoever for the use of, or reliance upon, the whole or any part of this report by any third party.

### **TABLE OF CONTENTS**

		0.11.11.17.7	Page
		SUMMARY	
1.	INTRO	ODUCTION	3
	1.1.	Location and Scope of Project	3
	1.2.	Environmental Legislation and Guidelines	6
2.	OBJE	CTIVES	6
3.	METH	ODS	7
	3.1.	Desktop Assessment	7
	3.1. 3.2.	Field Survey	
	3.3.	Survey Timing	
	3.4.	Analysis of Site Data	
	3.5.	Vegetation Descriptions	
	3.6.	Survey Limitations	
4.	DESK	TOP ASSESSMENT RESULTS	
٦.			
	4.1.	Climate	
	4.2.	Managed Lands	
	4.3.	Geology, Soils and Topography	
	4.4.	Regional Vegetation	
	4.5.	Potential Flora	
	4.6.	Potential Threatened and Priority Flora	
	4.7.	Potential Introduced (Weed) Species and Declared Pest (Plant) Organisms	
	4.8.	Potential Threatened and Priority Ecological Communities	
	4.9.	Kwongan Region Vegetation	
5.	FIELD	SURVEY RESULTS	21
	5.1.	Flora	
	5.1.1.	Threatened and Priority Flora	
	5.1.2.	Flora Range Extensions	
	5.1.3.	Introduced (Weed) Species	
	5.2.	Vegetation	
	5.2.1.	Statistical Analysis	
	5.2.2.	Vegetation Communities	
	5.2.3. 5.2.4.	Threatened and Priority Ecological Communities	
		Vegetation Condition	
6.	DISCU	JSSION	39
	6.1.	General	39
	6.2.	Flora	39
	6.3.	Vegetation	41
<b>7</b> .	CONC	LUSION	42
8.	ACKN	OWLEDGEMENTS	43
9.	PERSO	ONNEL	43
10	DECE	DENICES	11

### **TABLES**

:	Summary of Priority Flora species recorded 2018, 2019 and 2021
l:	Location of Arrowsmith Central survey area
2:	Potential limitations affecting the conclusions made in this report
3:	Extent of land systems intersecting Arrowsmith Central survey area
1:	Extent of pre-European vegetation associations intersecting the Arrowsmith Central survey are
5:	Priority flora species recorded within Arrowsmith Central survey area
<b>ó</b> :	Location of introduced (weed) species within Arrowsmith Central survey area
<b>7</b> :	Area of vegetation communities within Arrowsmith Central survey area
3:	Condition rating of vegetation within Arrowsmith Central survey area
	FIGURES
l:	Arrowsmith Central survey area Locality
2:	Arrowsmith Central survey area Tenements
3:	Rainfall and temperature data for Green Grove and Carnamah
1:	Arrowsmith Central survey area Managed Lands
5:	Arrowsmith Central survey area Land Systems
<b>5</b> :	Arrowsmith Central survey area pre-European Vegetation
<b>7</b> :	Arrowsmith Central survey area Threatened and Priority species
Ва:	Arrowsmith Central survey area Kwongan Region
Bb:	Arrowsmith Central survey area Northern Kwongan Region
<b>9</b> :	Averaged randomised species Accumulation Curve
10a:	Location of vegetation quadrats established in the Arrowsmith Central survey area
10b:	Foot traverses in the Arrowsmith Central survey area
11:	Location of Threatened and Priority Flora locations in the Arrowsmith Central survey area
12:	Dendrogram of vegetation quadrats established in the Arrowsmith Central survey area
13:	Vegetation communities in the Arrowsmith Central survey area
14.	Condition of the vegetation in the Arrowsmith Central survey area



### **APPENDICES**

Threatened and Priority Flora definitions
Threatened and Priority Ecological Community definitions
Categories and Control measures of Declared Pest (plant) Organisms in Western Australia
Other definitions
Definitions of vegetation condition scale for the south west and interzone botanical provinces
NVIS structural formation terminology
Vascular plant species with the potential to occur within the Arrowsmith Central survey area
Assessment of threatened and priority flora potentially present in the Arrowsmith Central survey area
Location of vegetation quadrats established in the Arrowsmith Central survey area, 2018, 2019 and 2021
Summary of vascular plant species recorded from the field survey in the Arrowsmith Central survey area, 2018, 2019 and 2021
Summary of vascular plant species recorded in each vegetation quadrat in Arrowsmith Central survey area, 2018, 2019 and 2021
Location of priority flora recorded in the Arrowsmith Central survey area, 2018, 2019 and 2021
Vascular plant species recorded in each vegetation community in Arrowsmith Central survey area, 2018, 2019 and 2021
Summary of Vegetation Communities recorded in Arrowsmith Central survey area, 2018, 2019 and 2021



#### LIST OF ABBREVIATIONS

BAM Act: Biosecurity and Agriculture Management Act 2007 (WA)

BC Act: Biodiversity Conservation Act 2016 (WA)

**BOM:** Bureau of Meteorology

DAWE: Department of Agriculture, Water and the EnvironmentDBCA: Department of Biodiversity, Conservation and Attractions

EP Act: Environmental Protection Act 1986 (WA)

**EPA:** Environmental Protection Authority

EPBC Act: Environment Protection and Biodiversity Conservation Act 1999 (Commonwealth)

IBRA: Interim Biogeographical Regionalisation for Australia

Mattiske

Mattiske Consulting Pty Ltd

Consulting:
NVIS: National Vegetation Information System

PEC: Priority Ecological Community

**PRIMER:** Plymouth Routines in Multivariate Ecological Research

**SIMPER:** Similarity percentages

**SIMPROF:** Similarity profile

**TEC:** Threatened Ecological Community

VRX: VRX Silica Ltd

WAH: Western Australian Herbarium (PERTH)

**WAOL:** Western Australian Organism List

#### **EXECUTIVE SUMMARY**

Mattiske Consulting was commissioned by VRX Silica Ltd to undertake detailed flora and vegetation surveys of the Arrowsmith Central survey area. Three separate surveys have been conducted in the Arrowsmith Central survey area in 2018, 2019 and 2021. These surveys have amounted to a total of 78 field person days. The Arrowsmith Central survey area occupies an area of approximately 1570 ha in native vegetation, and is located between the towns of Eneabba and Dongara, Western Australia.

A total of 118 vegetation quadrats were established to sample all the apparent vegetation community types with replication, within the Arrowsmith Central survey area. Fifty of these 118 vegetation quadrats were re-monitored in 2021. All surveys have been undertaken to align with the peak flower periods of conservation significant flora. Rainfall preceding the surveys has been mixed, with rainfall in the three months preceding the 2018 and 2021 surveys above average, while rainfall preceding the 2019 survey was well below average. Conservation significant flora have been extensively sampled in the Arrowsmith Central survey area in 2018, 2019 and 2021. Conservation significant flora have been assessed by means of foot traverses between survey sites.

A summary of the three field surveys over 2018, 2019 and 2021 found the following:

- 314 vascular plant taxa, representative of 134 genera and 52 families were recorded within the Arrowsmith Central survey area. The most common families overall, were Myrtaceae, Proteaceae, and Fabaceae.
- 39 annual plant taxa were recorded within the Arrowsmith Central survey area, representing 12.4
   % of all taxa recorded.
- Species accumulation analysis shows that approximately 82.2 % of taxa potentially present in the Arrowsmith Central survey area were recorded during the field surveys.
- No threatened flora species were recorded within the Arrowsmith Central survey area.
- Ten priority flora species were recorded in the Arrowsmith Central survey area (Table i). These are: *Grevillea leptopoda* (P3), *Hemiandra* sp. Eneabba (H. Demarz 3687) (P3), *Hopkinsia anoectocolea* (P3), *Hypocalymma gardneri* (P3), *Persoonia rudis* (P3), *Stylidium torticarpum* (P3), *Styphelia filifolia* (P3), *Banksia elegans* (P4), *Calytrix chrysantha* (P4) and *Schoenus griffinianus* (P4).
- No taxa recorded within the Arrowsmith Central survey area represent extensions to current known distributions.
- Eight introduced (weed) species, \*Aira caryophyllea (Silvery Hairgrass), \*Avellinia festucoides, \*Ehrharta calycina (Perennial Veldt Grass), \*Hypochaeris glabra (Smooth Cats-ear), \*Lysimachia arvensis (Pimpernel), \*Pentameris airoides (False Hairgrass), \*Ursinia anthemoides (Ursinia) and \*Wahlenbergia capensis (Cape Bluebell) were recorded within the Arrowsmith Central survey area. None of these are listed as declared pest organisms or weeds of national significance.
- Seven vegetation communities were mapped across the Arrowsmith Central survey area: consisting of two Heathland communities, three Shrubland communities, one Thicket to Scrub community and one Open Woodland community. The W1 Open Woodland community, made up the majority of the vegetation of the Arrowsmith Central survey area (65.67 %).
- One community (S5) contains high numbers of the priority species Calytrix chrysantha (P4).
- No Threatened or Priority ecological communities were inferred as occurring in the Arrowsmith Central survey area.
- The vegetation of the Arrowsmith Central survey area ranged from Pristine to Very Good. The majority of the Arrowsmith Central survey area was considered to be in Pristine condition due to the absence of disturbance, tracks and weeds. Small sections on the southern, eastern and western boundaries of the survey area were ranked as being in Excellent condition due to the presence of some non-aggressive weed species. A small portion on the boundary of the eastern corridor, adjacent to the Brand Highway was ranked as Very Good due to the increased presence of weeds, evidence of grazing and litter.
- No Malleefowl or Malleefowl mounds were opportunistically recorded during field surveys in the Arrowsmith Central survey area.



Table i: Summary of Priority Flora species recorded 2018, 2019 and 2021

SPECIES	CONSERVATION CODE	TOTAL LOCATIONS	TOTAL PLANTS
Grevillea leptopoda	P3	1	2
Hemiandra sp. Eneabba (H. Demarz 3687)	P3	141	191
Hopkinsia anoectocolea	P3	2	2
Hypocalymma gardneri	P3	4	17
Persoonia rudis	P3	31	35
Stylidium torticarpum	P3	1	3
Styphelia filifolia	P3	1	1
Banksia elegans	P4	6	25
Calytrix chrysantha	P4	204	19278
Schoenus griffinianus	P4	1	1

Overall, the vegetation communities mapped and species recorded in the Arrowsmith Central survey area were consistent with the historical mapping of Beard (1976, 1990). The majority of the survey area is situated on sand plains supporting open woodland to isolated trees of *Eucalyptus todtiana* and *Xylomelum angustifolium* over mixed heath often consisting of *Melaleuca leuropoma* and *Hakea polyanthema*, over mixed understory of Proteaceae, Restionaceae and Myrtaceae species. Most of the vegetation communities are well represented at a local and regional scale, with the exception of one community type, S5, which contains high numbers of the priority species *Calytrix chrysantha* (P4). The presence of conservation significant flora species within the Arrowsmith Central survey area is of local importance with regard to the clearing of vegetation.

#### 1. INTRODUCTION

Mattiske Consulting Pty Ltd (Mattiske Consulting) was commissioned by VRX Silica Ltd (VRX) to undertake detailed flora and vegetation surveys of the Arrowsmith Central survey area. VRX are currently exploring their Arrowsmith tenements for construction sand and high-quality silica sand. Three separate surveys have been conducted in the Arrowsmith Central survey area in 2018, 2019 and 2021. These surveys have amounted to a total of 78 field person days.

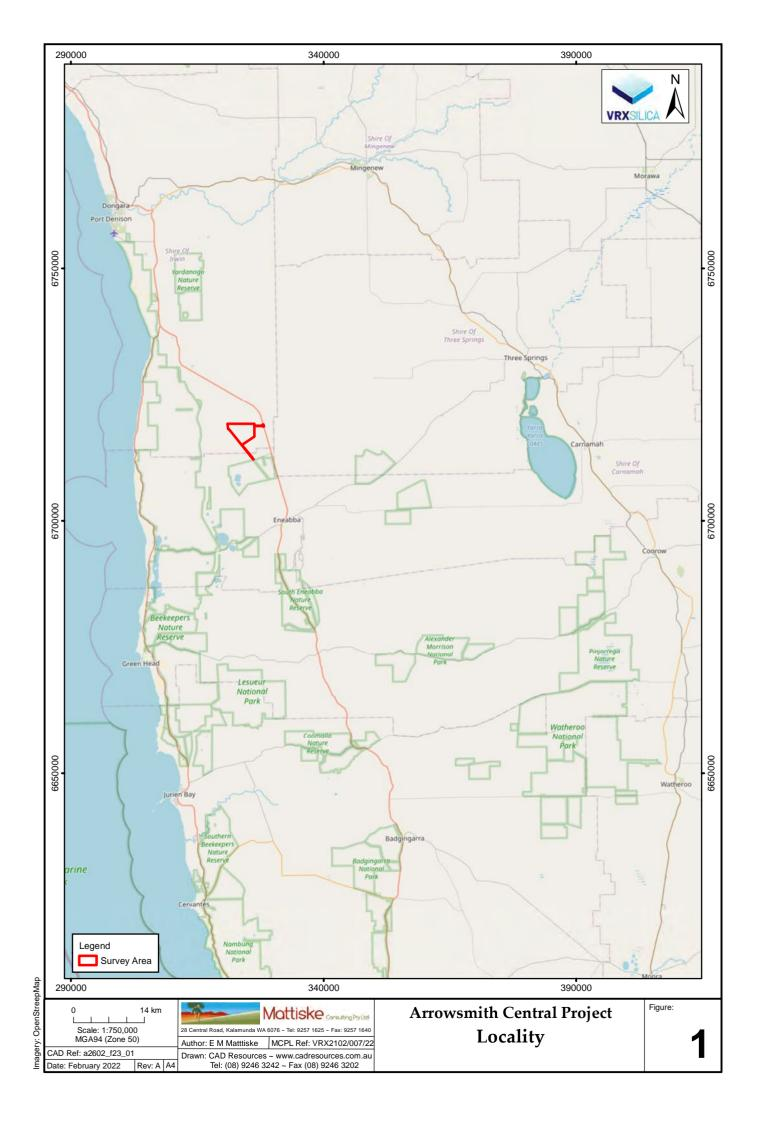
#### 1.1. Location and Scope of Project

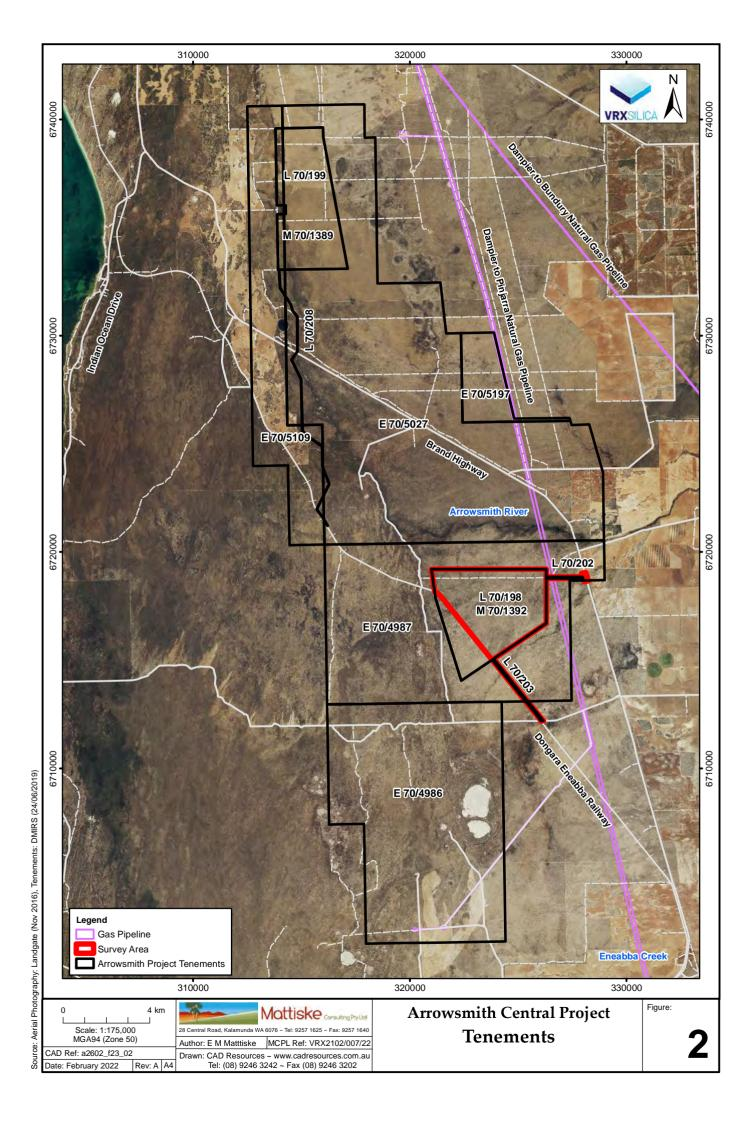
The Arrowsmith Central survey area lies within the Irwin Botanical District of the South-West Botanical Province (Beard 1990), between the towns of Eneabba and Dongara, Western Australia (Figure 1). The Arrowsmith Central survey area assessed in Spring 2018, 2019 and 2021 consists of one polygon located in tenement M70/1392 (Table 1, Figure 2). This report outlines the methodology and results from a detailed flora and vegetation survey carried out in native vegetation in the Arrowsmith Central survey area.

Table 1: Location of Arrowsmith Central survey area

MAYDOINT	GDA94_50J				
WAYPOINT	EASTING mE	NORTHING mN			
1	321000	6719200			
2	326299	6719200			
3	326300	6718862			
4	327974	6718859			
5	327932	6719005			
6	328124	6719060			
7	328234	6718678			
8	328040	6718626			
9	327998	6718773			
10	326303	6718772			
11	326300	6716703			
12	323868	6715055			
13	326166	6712193			
14	326066	6712191			
15	321148	6718178			







#### 1.2. Environmental Legislation and Guidelines

The following key Commonwealth (federal) legislation relevant to this survey is the:

• Environment Protection and Biodiversity Conservation Act 1999 (EPBC Act).

The following key Western Australian (state) legislation relevant to this survey include the:

- Biodiversity Conservation Act 2016 (BC Act);
- Biosecurity and Agriculture Management Act 2007 (BAM Act);
- Environmental Protection Act 1986 (EP Act); and

Furthermore, key Western Australian guidelines relevant to this survey are the:

- Environmental Factor Guideline: Flora and Vegetation (Environmental Protection Authority [EPA] 2016a); and
- Technical Guidance Flora and vegetation surveys for environmental impact assessment (EPA 2016b).

Definitions of flora and vegetation terminology commonly used throughout this report are provided in Appendix A1-6.

#### 2. OBJECTIVES

The objective of this survey was to undertake a flora and vegetation assessment of the Arrowsmith Central survey area including:

- Undertake a desktop study of the flora and vegetation of the Arrowsmith Central survey area, with an emphasis on threatened and priority flora, and threatened and priority ecological communities (TECs and PECs);
- Review the historical literature of the Arrowsmith Central survey area;
- Undertake a detailed survey of the Arrowsmith Central survey area, and collect and identify the vascular plant species present;
- Review the conservation status of the vascular plant species recorded by reference to current literature and listings by the Department of Biodiversity, Conservation and Attractions (DBCA) and plant collections held at the Western Australian State Herbarium (WAH), and listed by the Department of Agriculture, Water and the Environment (DAWE) under the EPBC Act;
- Define and map the vegetation communities in the Arrowsmith Central survey area;
- Define and map the location of any threatened and priority flora located within the Arrowsmith Central survey area;
- Define any management issues related to flora and vegetation values;
- Provide recommendations on the local and regional significance of the vegetation communities;
   and
- Prepare a report summarising the findings.



#### 3. METHODS

#### 3.1. Desktop Assessment

A desktop assessment was conducted using FloraBase (WAH 1998-), NatureMap (Department of Parks and Wildlife 2007-) and the EPBC Act *Protected Matters Search Tool* (DAWE 2013) databases, to identify the possible occurrence of threatened and priority flora and threatened and priority ecological communities within the Arrowsmith Central survey area. A 10 km buffer was applied to the search area; therefore, this area is considerably large than the Arrowsmith Central survey area itself.

The NatureMap search was conducted for the Arrowsmith Central survey area (E70/4987). Search parameters were 'by rectangle' and encompassed the Tenement using the following parameters:

Arrowsmith Central: 115° 5′ 15″ E, 115° 14′ 20″ E, - 29° 42′ 37″ S, - 29° 37′ 29″ S

The aforementioned coordinates were also used in the EPBC Act Protected Matters Search Tool (DAWE 2013).

In addition, historical documentation and vegetation mapping of the region, principally that of Beard (1976, 1990) and Desmond and Chant (2001), that provide extensive resource material for the floristics and vegetation of the Arrowsmith Central survey area, was reviewed.

#### 3.2. Field Survey

A detailed field assessment of the flora and vegetation of the Arrowsmith Central survey area within tenement M70/1392 was undertaken by experienced botanists from Mattiske Consulting, from 29<sup>th</sup> October to 2<sup>nd</sup> November 2018 (4 botanists), 5<sup>th</sup> to 9<sup>th</sup> November 2018 (2 botanists), 21<sup>st</sup> to 25<sup>th</sup> October 2019 (4 botanists), 11<sup>th</sup> to 14<sup>th</sup> November 2019 (3 botanists) and 2<sup>nd</sup> to 5<sup>th</sup> November 2021 (4 botanists), in accordance with methods outlined in *Technical Guidance – Flora and vegetation surveys for environmental impact assessment* (EPA 2016b). All botanists held valid collection licences to collect flora for scientific purposes, issued under the BC Act.

The geographic co-ordinates defining the Arrowsmith Central survey area were supplied by VRX Silica Ltd. High resolution aerial photographic maps of the proposed Arrowsmith survey area were supplied by VRX Silica Ltd and prepared by CAD Resources. Vegetation quadrats for the Arrowsmith survey area were selected using aerial photographic maps and field observations. A total of 41 vegetation quadrats were established in the Arrowsmith Central survey area in 2018, and a further 77 vegetation quadrats were established in 2019. A subset of 50 of these 118 vegetation quadrats were re-monitored in 2021, to pick up seasonal difference. These 118 vegetation quadrats were selected to sample all vegetation communities, with replication (preferably minimum of three per community), within the survey area.

Vegetation quadrats consisted of pegged (NW corner) 10 x 10 metre quadrats. Flora and vegetation were described and sampled systematically at each survey site, and additional opportunistic collections were undertaken wherever previously unrecorded plants were observed. At each vegetation quadrat the following floristic and environmental parameters were recorded:

- GPS location (GDA94 datum, zone 50J);
- Local site topography;
- Soil type and colour;
- Outcropping rocks and their type;
- Percentage litter cover and percentage bare ground;
- Approximate time since fire;



- Vegetation condition (based on Keighery 1994); and
- For each vascular plant species, the average height and the percentage cover (of both alive and dead material) over the survey site.

The methodology for assessing threatened and priority flora consisted of foot traverses within the Arrowsmith Central survey area (Figure 10b). Botanists used handheld Garmin GPS units loaded with the Arrowsmith Central survey area boundary. Botanists walked in a zig-zag fashion between survey sites (approximately at 400-500 m intervals) recording any conservation significant species. If suspected or known conservation significant flora species were encountered, a specimen was collected for subsequent identification, and plant numbers were recorded for the population.

All plant specimens collected during the field surveys were dried and processed in accordance with the requirements of the WAH. The plant species were identified based on taxonomic literature and through comparison with pressed specimens housed at the WAH. Where appropriate, plant taxonomists with specialist skills were consulted. Nomenclature of the species recorded is in accordance with the WAH (1998-).

### 3.3. Survey Timing

According to Table 3 in the *Technical guidance – Flora and vegetation surveys for environmental impact assessment* (EPA 2016b), the primary survey timing for the Irwin Botanical Province is Spring (September-November). As all surveys at Arrowsmith Central were conducted in October and November, it falls within this period. The surveys were timed, where possible, to align with peak flowering periods of conservation significant flora with the potential to occur in the Arrowsmith Central survey area. Rainfall in the three months preceding the 2018 and 2021 surveys was above average, while rainfall preceding the 2019 survey was well below average (Figure 3). To compensate for the below average rainfall in 2019, when the majority of vegetation quadrats were established, a subset of 50 vegetation quadrats were resurveyed in Spring 2021. The aim was to capture any plants (especially ephemeral) that were not present in 2019. It was deemed that this timing was more desirable than an Autumn survey as it would align with the peak flowering period of the flora.

#### 3.4. Analysis of Site Data

A species accumulation curve, based on accumulated species versus sites surveyed was prepared to provide an indication of the level of adequacy of the survey effort (*EstimateS* – Colwell 2013). As the number of survey sites increases, and correspondingly the size of the area surveyed increases, there should be a diminishing number of new species recorded. At some point, the number of new species recorded becomes essentially asymptotic. The asymptotic value was determined using Michaelis-Menten modelling and provided an incidence-based coverage estimator of species richness (Chao 2004). When the number of new species being recorded for survey effort expended approaches this asymptotic value, the survey effort can be considered to be adequate.

Plymouth Routines in Multivariate Ecological Research v7 (PRIMER) statistical analysis software was used to analyse species-by-site data and discriminate survey sites on the basis of their species composition (Clarke and Gorley 2015). To down-weigh the relative contributions of quantitatively dominant species, a fourth root transformation was applied to the data set. Introduced species, annual species, taxa not identified to a species level and singletons (species recorded at a single vegetation quadrat and not forming a dominant structural component i.e. =>5 % cover) were excluded from the data set prior to analysis. Taxa which were identified to more than one subspecies or variety level were revised to the specific level to reduce the tendency to create further statistical variation in the analysis that was considered unwarranted. Computation of similarity matrices was based on the Bray-Curtis similarity measure. Hierarchical Clustering was used in conjunction with Similarity Profile, (SIMPROF), Similarity Percentages (SIMPER), vegetation quadrat descriptions, vegetation quadrat photos and aerial photographs; combining these methods increased the understanding of quadrat inter-relations and thus the ability to accurately delineate those vegetation quadrats based on species composition.



#### 3.5. Vegetation Descriptions

Vegetation descriptions were based on Aplin's (1979) modification of the vegetation classification system of Specht (1970), to align with the National Vegetation Information System (NVIS) (see Appendix A5). Vegetation communities were described at the association level of the NVIS classification framework, as defined by the Executive Steering Committee for Australian Vegetation Information (2003). Vegetation condition of each of the mapping sites was assessed as per the criteria developed by Keighery (1994) (see Appendix A6).

#### 3.6. Survey Limitations

A general assessment was made of the survey against a range of factors that may have limited the outcomes and conclusions of this report (Table 2). Based on this assessment, the present survey has not been subject to constraints which would affect the thoroughness of the survey, and the conclusions which have been formed.

Table 2: Potential limitations affecting the conclusions made in this report

POTENTIAL SURVEY LIMITATION	IMPACT ON CURRENT SURVEY
Availability of contextual information at a regional and local scale	<b>Not a limitation:</b> Reference resources such as Beard's mapping, together with online flora and vegetation information, have provided an appropriate level of information for the current survey. The vegetation of the Dongara area has previously been mapped by Beard (1976).
Resources (i.e. were there adequate resources to complete the survey to the required standard).	Not a constraint: Adequate resources were made available by VRX Silica Ltd to complete the surveys.
Competency/experience of team carrying out survey; experience in the bioregion surveyed	Not a limitation: Botanists had extensive experience working in a range of botanical districts across the state. Two of the botanists have consistently worked within this bioregion for more than 8 years. Botanists were familiar with flora in the area. Any unknown or potential threatened or priority flora species were collected and identified, utilising resources available at the Western Australian Herbarium and consultation with expert taxonomists.
Proportion of flora collected and identification issues	Potential limitation: While many plants were in flower during the survey, a proportion of plants encountered during the survey were sterile and may impact the chance of identification of some specimens to species level. Orchid species may not emerge each year if conditions are not favourable. Although these may affect the completeness of the species list, it is not expected to have a significant effect on mapping reliability, nor on the identification of threatened and priority species in the area as the majority were perennial species. Surveys have taken place over multiple years maximising the opportunity to record the greatest number of taxa. Based on the vegetation quadrat data, it was estimated that approximately 82.2 % of the potential flora species that may be present were recorded (refer to Section 5.1 of this report).
Effort and extent of survey	Potential limitation: The survey area was thoroughly covered. vegetation quadrats were initially selected from high resolution aerial maps, with additional vegetation quadrats selected in situ based on in field observations. Replication of some vegetation communities was unavoidable given their low occurrences within the survey area. The threatened and priority flora search undertaken by botanists by means of foot-traverse between vegetation quadrat sites ensured thorough coverage of the survey area. Flora that was unknown or resembled threatened or priority flora were collected, the location and habitat noted, and the number of plants estimated.



Table 2 (continued): Potential limitations affecting the conclusions made in this report

POTENTIAL SURVEY LIMITATION	IMPACT ON CURRENT SURVEY
Mapping reliability	Not a constraint. Handheld GPS units were used for the survey, which for a majority of field conditions have an accuracy level of $\pm$ 5 m.
Access restrictions with survey area	<b>Not a limitation:</b> Vehicle access to the Arrowsmith Central survey area and foot traverses were sufficient to allow access to the entirety of the survey area.
Survey timing, rainfall, season of survey	Not a limitation: The EPA (2016a) recommends that flora and vegetation surveys in the South – West Botanical Province be conducted in Spring (September-November). All surveys have been conducted in October and November which falls within this period. Rainfall in the three months preceding the 2018 and 2021 surveys was above average, while rainfall preceding the 2019 survey was well below average (Figure 3).
Disturbances (fire/flood/clearing)	Not a limitation: The Arrowsmith Central survey area exhibits minimal levels of disturbance, mainly from past fire events.
Data and statistical analysis	<b>Not a limitation:</b> Introduced species, annual species and singletons were excluded from the data set prior to analysis. Data collected was sufficient for delineation of vegetation communities based on statistical analysis.



#### 4. DESKTOP ASSESSMENT RESULTS

#### 4.1. Climate

The Irwin Botanical District has a typically dry, warm Mediterranean climate, with winter precipitation of 300-500 mm and 7-8 dry months per year (Beard 1990). Rainfall and temperature data for Eneabba is no longer available due to the closure of the Eneabba weather station, therefore rainfall data from Green Grove and long-term temperature data from Carnamah (Bureau of Meteorology [BOM] 2021) are illustrated in Figure 3.

Above average rainfall was received in the three months prior to the 2018 survey (July to September 2018; 284.4 mm cf. 200.8 mm). In contrast in 2019, rainfall in the three months preceding the survey was well below average (July to September 2019; 88.6 mm cf. 200.8 mm). Above average rainfall was received prior to the 2021 survey (September to October 2021; 280.4 mm cf. 200.8 mm).

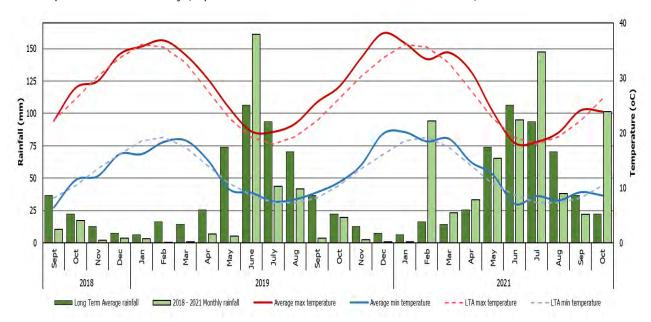


Figure 3: Rainfall and temperature data for Green Grove and Carnamah

**Note:** Long-term average monthly rainfall (1951-2021) and monthly rainfall data from Green Grove. Long-term average temperature data (1940-2021) from Carnamah (BOM 2021).

#### 4.2. Managed Lands

There are a number of Nature Reserves in the area surrounding the Arrowsmith Central survey area, presented in Figure 4. The Beekeepers Nature Reserve (R 24496) is located to the west of the Arrowsmith Central survey area. The Yardanogo Nature Reserve (R 36203) and Nature Reserve R47436 are located north of the Arrowsmith Central survey area. The Lake Logue Nature Reserve (R 29073) and Nature Reserve R 39744 are located to the south of the Arrowsmith Central survey area. Nature Reserve R 25495 is located to the north-east of the Arrowsmith Central survey area (Figure 4).



#### 4.3. Geology, Soils and Topography

The underlying geology of the Irwin Botanical Province is predominantly Permian to Cretaceous sedimentary basins, with horsts of Proterozoic rocks (Beard 1990, Desmond and Chant 2001). The area is characterised by undulating lateritic sandplains with leached sandy soils over laterite in coastal areas; earthy, yellow sands over laterite further inland; and hard-setting loams with red clay subsoils (Beard 1990, Desmond and Chant 2001).

The Department of Primary Industries and Regional Development's (DPIRD) Land Systems present within the Arrowsmith Central survey area (Figure 5, Table 3) includes:

- 1. Correy System (221Cy): Broad sandy alluvial fan of the lower Arrowsmith River. Pale deep sands predominate, with grey shallow sandy duplexes, moderately deep sandy gravels and yellow deep sands less common. Banksia woodlands and heathlands.
- 2. Eneabba Plain System (221En): Level to gently undulating sandplain to the north-west and southwest of Eneabba. Pale deep sands, grey shallow to deep sandy duplexes, moderately deep sandy gravels and yellow deep sands common. Banksia woodlands and heathlands.

-								
			MAPPING	TOTAL	AREA OF	PROPOR		
						05 0115		

Tab	le 3:	Extent of	Land S	ystems	intersecting	Arrowsmith	Central	survey	area

LAND SYSTEM	MAPPING UNIT	TOTAL STATEWIDE EXTENT (ha)	AREA OF INTERSECTION WITH THE SURVEY AREA (ha)	PROPORTION OF CURRENT EXTENT (%)
Correy System	221Cy	28,142.42	1565.08	1.81
Eneabba Plain System	221En	3,8871.91	4.61	0.01

The Arrowsmith Central survey area in tenement E70/4987 consists mainly of the Correy System and a small segment of the Eneabba Plain System (221Cy, Figure 5). The proportion of the Correy System within the state-wide extent is 1.81 % and the proportion of the Eneabba Plain System is 0.01% (Table 3).

#### 4.4. **Regional Vegetation**

Beard (1990) described the vegetation of the Irwin Botanical District as coastal scrub heath on sandplains, with Acacia and Allocasuarina thickets further inland, and hard-setting loams with Acacia scrub and scattered Eucalyptus loxophleba.

The Pre-European vegetation systems present within the Arrowsmith Central survey area (Figure 6, Table 4) include:

- 1. Eridoon System: flat coastal plain with various small rivers and creeks with numerous small lakes and swamps and some limited alluvial flats of heavier soil on the lower Arrowsmith River. Vegetation consists of scattered small trees with an open layer of tall shrubs over a closed layer of small heathlike shrubs, which experiences frequent fires.
  - a. Vegetation Association 378: Shrublands; scrub-heath with scattered Banksia spp., Eucalyptus todtiana and Xylomelum angustifolium on deep sandy flats in the Geraldton Sandplain Region – Beard (1976) code x<sub>5</sub>SZc



Table 4: Extent of pre-European vegetation associations intersecting the Arrowsmith Central survey area

	STATE-WIDE	STATE- WIDE CURRENT EXTENT (ha)	SURVEY AREA	
VEGETATION ASSOCIATION	PRE-EUROPEAN EXTENT (ha)		AREA OF INTERSECTION (ha)	PROPORTION OF CURRENT EXTENT (%)
Vegetation Association 378 (Eridoon)	93,523.98	60,826.66	1569.70	2.58

More recently, the vegetation of Western Australia has been assigned to bioregions and subregions under the Interim Biogeographical Regionalisation for Australia (IBRA). The Arrowsmith Central survey area falls within the Lesueur Sandplain subregion of the Geraldton Sandplain Region (Department of Agriculture, Water and the Environment [DAWE] 2021a). The Geraldton Sandplain 3 (GS3 – Lesueur Sandplain subregion) is described as having high floristic diversity and levels of endemism, with vegetation composed mainly of proteaceous scrub-heaths (Desmond and Chant 2001). Extensive York Gum (*Eucalyptus loxophleba*) and Jam (*Acacia acuminata*) woodlands occur on outwash plains associated with drainage (Desmond and Chant 2001).

#### 4.5. Potential Flora

A total of 230 vascular plant taxa, representative of 104 genera and 46 families, have the potential to occur within the Arrowsmith Central survey area (based on NatureMap search results, included in Appendix B). The most commonly represented families were Myrtaceae (39 taxa), Proteaceae (38 taxa) and Fabaceae (21 taxa). The most commonly represented genera were *Stylidium* (12 taxa), *Banksia* (10 taxa), *Eucalyptus* (nine taxa) and *Hakea* (nine taxa).

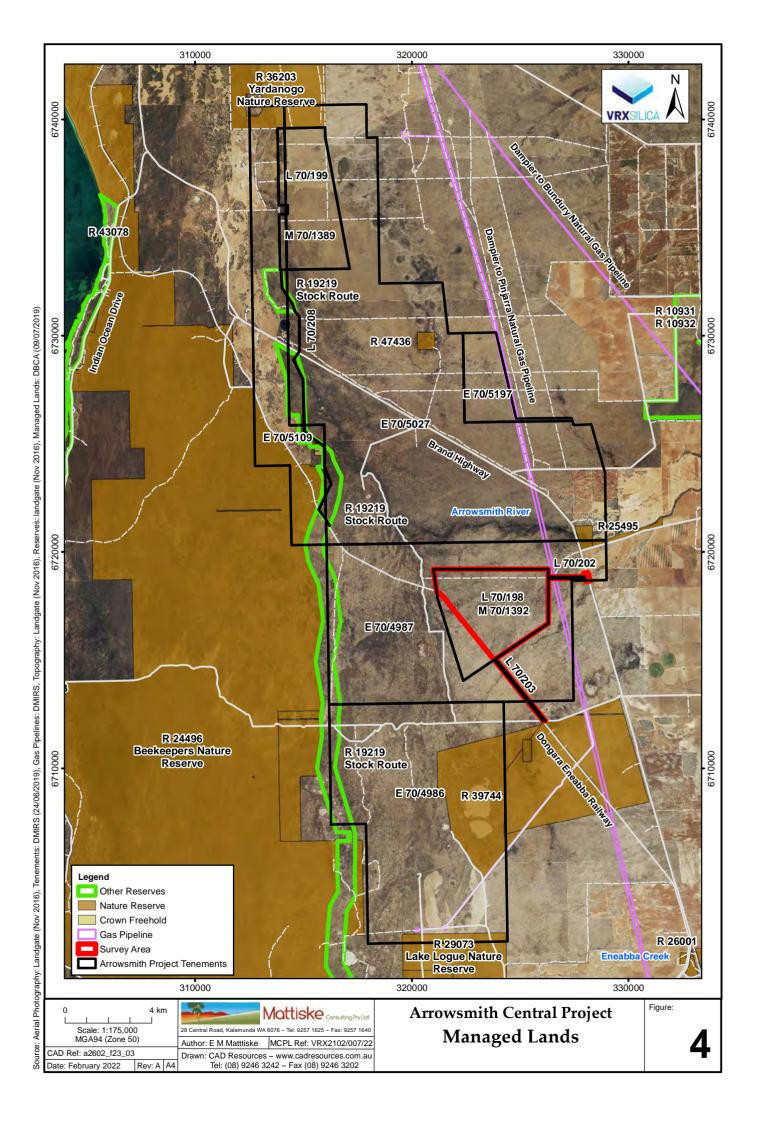
#### 4.6. Potential Threatened and Priority Flora

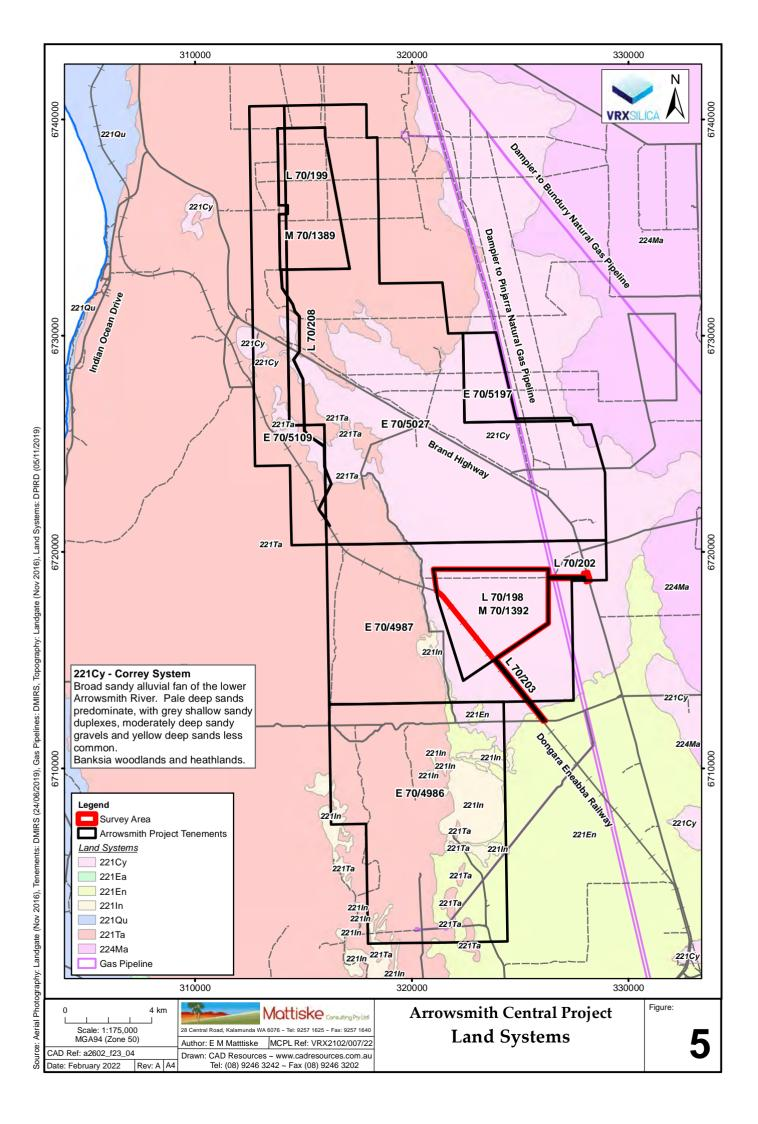
Thirteen threatened flora species, pursuant to Part 2, Division 1, and Subdivision 2 of the BC Act and as listed by the DBCA (2018a) have the possibility of occurring in the Arrowsmith Central survey area. All of these species, are pursuant to section 179 of the EPBC Act or listed by the DAWE (2021b) (Appendices B and C, Figure 7). A total of 18 priority flora species, including two priority one, two priority two, 10 priority three and four priority four flora species as listed by WAH (1998-) have the potential to occur within the Arrowsmith Central survey area (Appendices B and C, Figure 7).

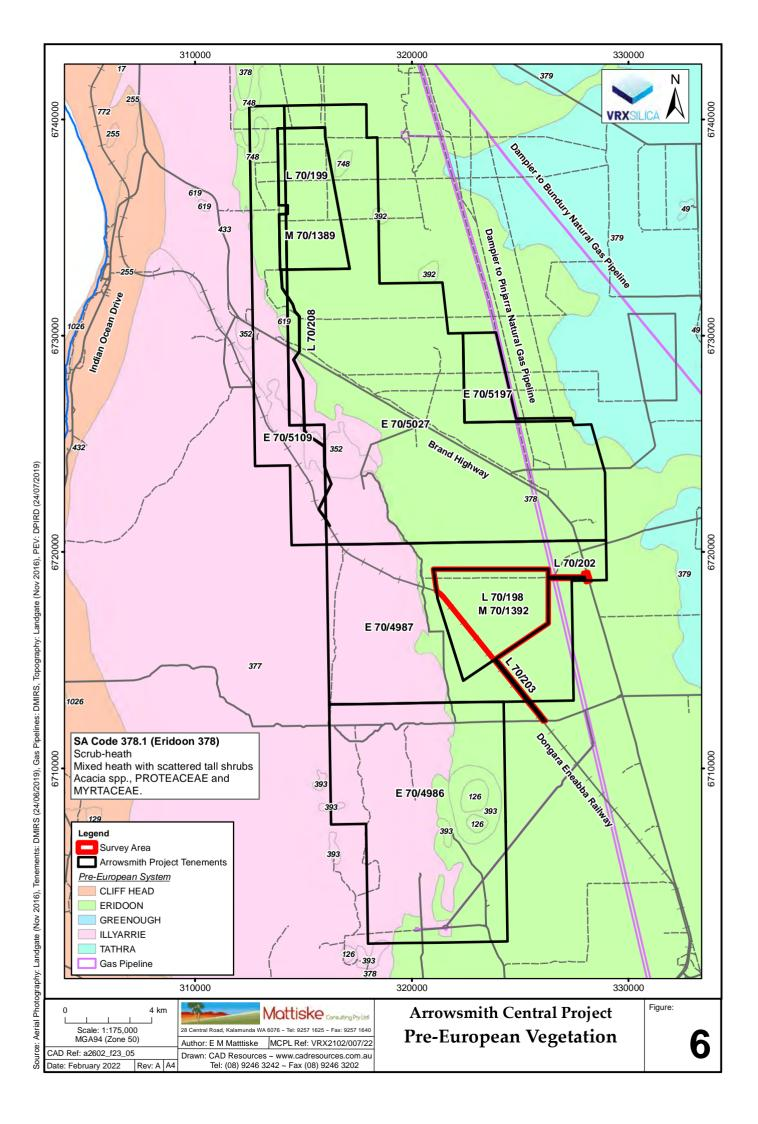
An assessment of the likelihood of recording any of the listed threatened and priority taxa within the Arrowsmith Central survey area based on factors including known soil type, topography and distribution, is set out in Appendix C. Based on this assessment, no threatened flora species had a high likelihood of occurring in the Arrowsmith Central survey area. Five threatened flora species had a moderate likelihood and eight had a low likelihood of occurring in the Arrowsmith Central survey area.

Six priority flora species had a low likelihood of occurring in the Arrowsmith Central survey area and nine had a moderate likelihood. Three priority species, *Poranthera asybosca* (P1), *Banksia elegans* (P4) and *Calytrix chrysantha* (P4) had a high likelihood of occurrence, based on previous records in the area and suitable habitat.









#### 4.7. Potential Introduced (Weed) Species and Declared Pest (Plant) Organisms

Seven introduced species have the potential to occur within the Arrowsmith tenements (based on NatureMap search results, included in Appendix B). Two of these species, \*Asparagus asparagoides and \*Tamarix aphylla, are declared pest organisms pursuant to section 22 of the BAM Act.

\*Asparagus asparagoides and \* Tamarix aphylla both have a declared pest organism keeping category of Exempt for the whole of Western Australia (DPIRD 2021). A declared pest category of Exempt requires no permits or conditions for keeping, although there may be other requirements under the *Biosecurity and Agriculture Management Act 2007*. Organisms in this category may also be regulated by legislation such as the *BC Act* administered by DBCA (DPIRD 2021).

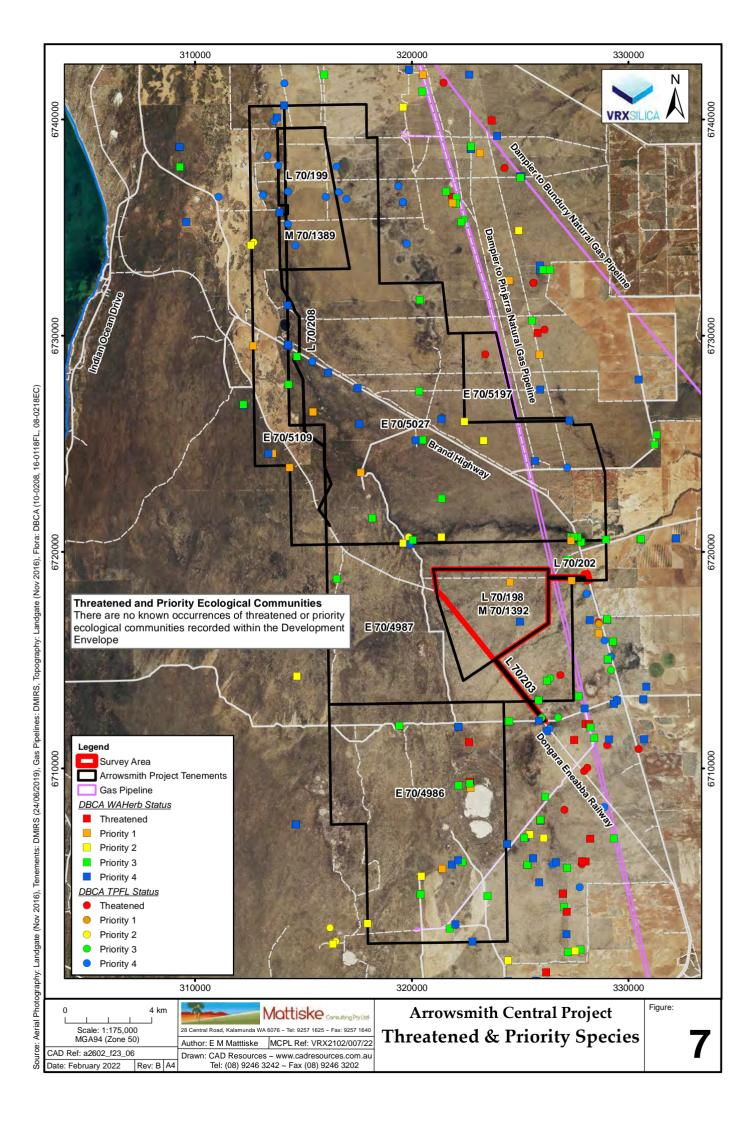
#### 4.8. Potential Threatened and Priority Ecological Communities

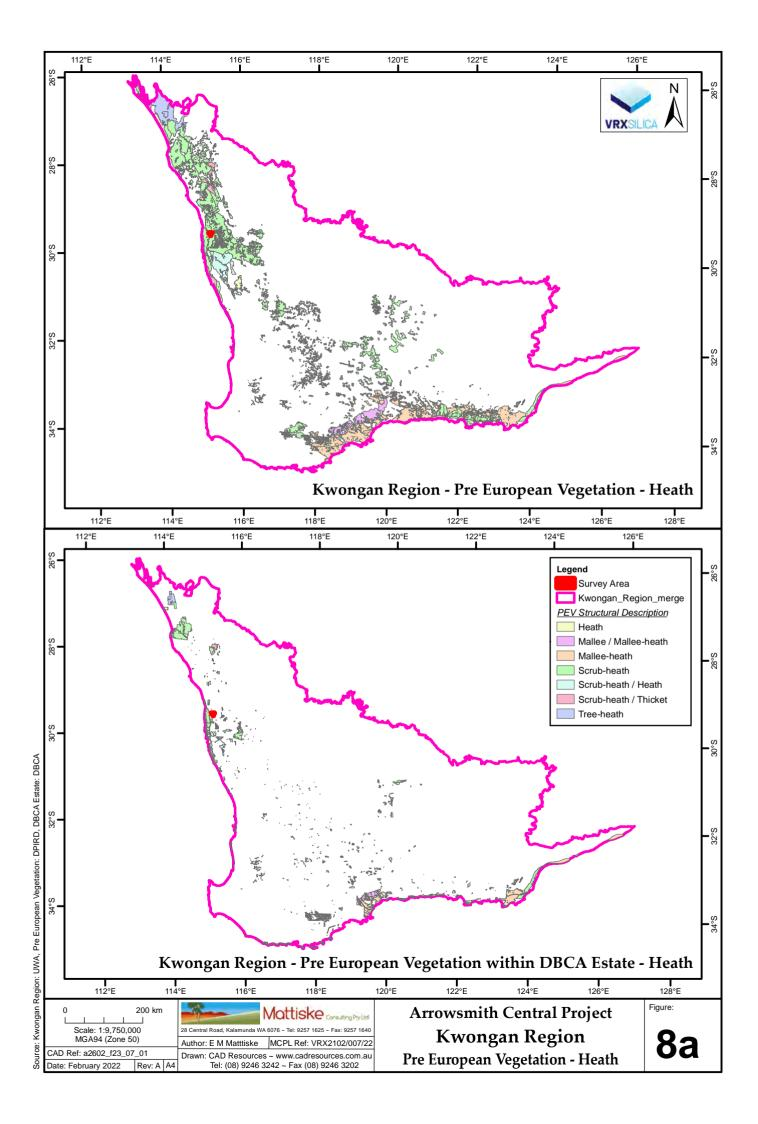
There are no threatened ecological communities (TECs) listed at Commonwealth level pursuant to sections 181 and 182 of the *EPBC Act* and listed by the DAWE (2021d) or at State level pursuant to Part 2 of the BC Act and as listed by DBCA (2018b) and no priority ecological communities (PECs) as listed at State level by DBCA (2021) that potentially occur within the Arrowsmith Central survey area.

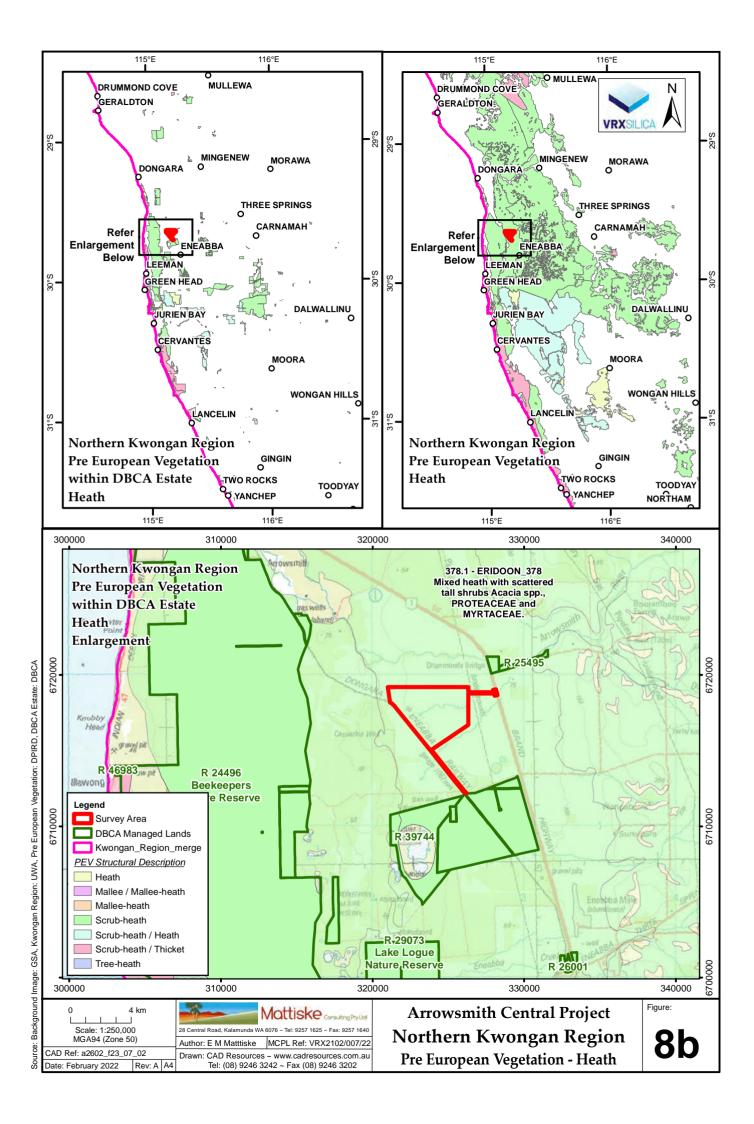
#### 4.9. Kwongan Region Vegetation

Kwongan vegetation occurs on the sandplains of south-western Australia and includes Proteaceae and Myrtaceae dominated scrub-heath and heath, *Banksia* woodlands, health-like scrub in temporary wet depressions and low scrub on coastal slopes (Mucina et al. 2014). The Arrowsmith Central survey area occurs within the Kwongan Region (Figures 8a & 8b) which is recognized as supporting a diverse flora in these heath areas.









#### 5. FIELD SURVEY RESULTS

A total of 118 vegetation quadrats were used to assess the flora and vegetation of the Arrowsmith Central survey area (Figure 10a, Appendix D). Of these 118 vegetation quadrats, 41 were established in 2018 and 77 were established in 2019. During 2021, 50 established vegetation quadrats were re-surveyed. Appendix D contains a list of the geographic locations for each of the vegetation quadrats. The taxa recorded during the surveys are set out in Appendix E. A list of plant taxa recorded at each vegetation quadrat within the Arrowsmith Central survey area is set out in Appendix F.

#### 5.1. Flora

A total of 314 vascular plant taxa, representative of 134 genera and 52 families, were recorded within the vegetation quadrats of the Arrowsmith Central survey area in 2018, 2019 and 2021. The majority of taxa recorded were representative of the Myrtaceae (42 taxa), Proteaceae (36 taxa) and Fabaceae (26 taxa) families (see Appendix E for a complete species list). The 2021 resurveyed vegetation quadrats recorded a total of 245 vascular plant taxa, representative of 121 genera and 48 families. This is compared to the same vegetation quadrats in 2018 and 2019, resulting in 230 vascular plant taxa, representative of 109 genera and 46 families. Species richness increased by an average of  $8.72 \pm 1.0$  taxa per vegetation quadrat in 2021. A total of thirty-nine annual plant species were recorded during all surveys of the Arrowsmith Central survey area, representing 12.42 % of all taxa recorded; eight of these are introduced annual species. A number of plant specimens collected could not be identified accurately to species level due to the absence of sufficient taxonomic characters to enable accurate identification. The principal reasons for not being able to fully identify some of the collected specimens to species level were:

- Plant material was sterile or lacked sufficient taxonomic features to permit accurate identification to species level. In these cases, the species is identified as, for example, *Thysanotus* sp. or *Drosera* sp.; and
- 2. The plant material collected could not be determined to a known taxon. For example, *Lepidosperma* species are currently undergoing taxonomic revision.

A species accumulation curve was used to evaluate the sampling adequacy and is presented in Figure 9. The incidence-based coverage estimator of species richness was 382.14. Based on this value and the total of 314 species recorded (in vegetation mapping sites *only*), approximately 82.2 % of the flora species potentially present within the Arrowsmith Central survey area were recorded.

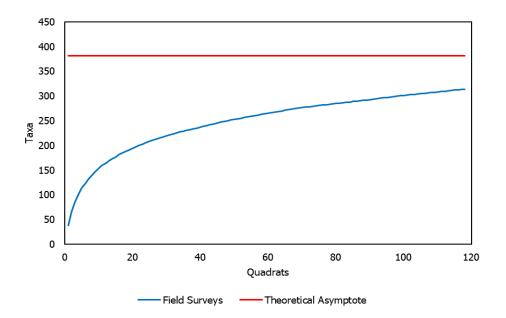
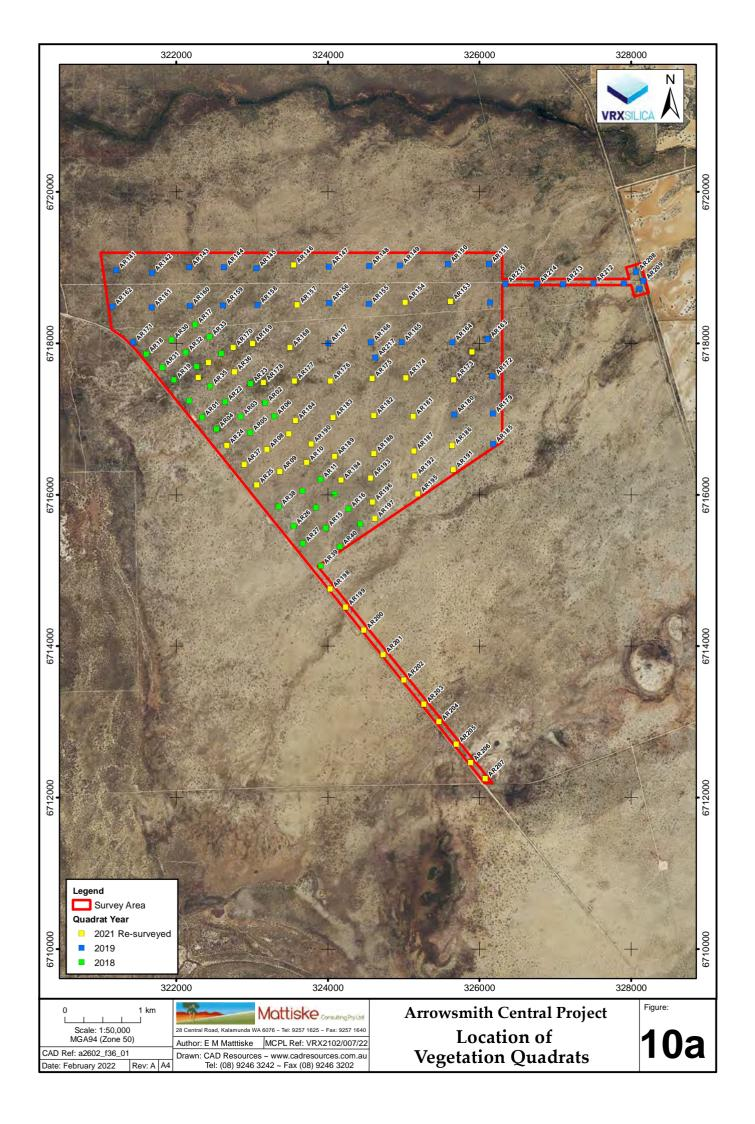
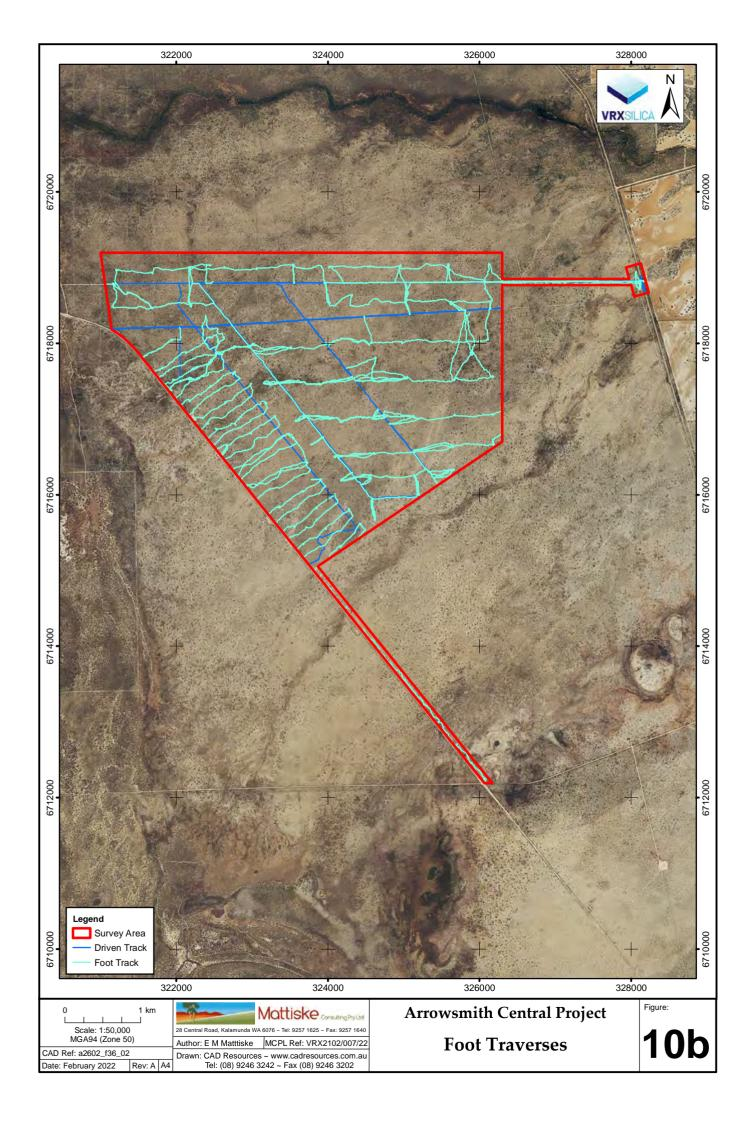


Figure 9: Average randomised species accumulation curve







#### 5.1.1. Threatened and Priority Flora

No threatened flora species pursuant to Part 2, Division 1, and Subdivision 2 of the BC Act and as listed by the DBCA (2018a), or pursuant to section 179 of the EPBC Act or listed by the DAWE (2021b) were recorded within the Arrowsmith Central survey area.

Ten priority flora species, *Grevillea leptopoda* (P3), *Hemiandra* sp. Eneabba (H. Demarz 3687) (P3), *Hopkinsia anoectocolea* (P3), *Hypocalymma gardneri* (P3), *Persoonia rudis* (P3), *Stylidium torticarpum* (P3), *Styphelia filifolia* (P3), *Banksia elegans* (P4), *Calytrix chrysantha* (P4) and *Schoenus griffinianus* (P4), as listed by the WAH (1998-, DBCA 2018a), were recorded within the Arrowsmith Central survey area (Table 5). The geographic locations of priority flora species are presented in Figure 11 and Appendix G. A brief description of the priority species recorded is provided below:

• Grevillea leptopoda (P3) – PROTEACEAE – Spreading to erect shrub, growing from 0.6 to 1.5 m high. White-cream flowers from August to September. Occurring on loam, lateritic gravel, sand and clay. WAH houses 31 records from the Shire of Carnamah, Shire Chapman Valley, Shire of Coorow, Shire of Dandaragan, Shire of Mingenew, Shire of Morawa, Shire of Northampton, Shire of Perenjori and Shire of Three Springs (WAH 1998-). In the Arrowsmith Central survey area, Grevillea leptopoda (P3) was recorded from a single location totalling two plants.





Plate 1a: Grevillea leptopoda (P3) (Photo: S. Ruoss)

• *Hemiandra* sp. Eneabba (H. Demarz 3687) (P3) – LAMIACEAE – Straggly, erect shrub, growing from 0.5 to 0.9 m high. Blue/violet/white flowers from September to February. Occurring on sand. WAH houses 35 records from the Shire of Carnamah, Shire of Coorow, Shire of Irwin and Shire of Three Springs (WAH 1998- ). *Hemiandra* sp. Eneabba (H. Demarz 3687) (P3) was recorded from 141 locations throughout the Arrowsmith Central survey area totalling 191 plants.



Plate 1b: Hemlandra sp. Eneabba (H. Demarz 3687) (P3) (Photo: S. Ruoss)



Hopkinsia anoectocolea (P3) – ANARTHIACEAE – Rhizomatous, tufted perennial herb 0.5 to 1 m tall. Brown flowers from September to December. Occurs in white or grey sand, winter wet depressions, floodplains and salt lakes. WAH houses 50 records from the Shire of Carnamah, Shire of Cunderdin, Shire of Dandaragan, Shire of Irwin and Shire of Tammin (WAH 1998-). Hopkinsia anoectocolea (P3) was recorded from two locations within the Arrowsmith Central survey area totalling two plants.



Plate 1c: Hopkinsia anoectocolea (P3) (Photo: S. Ruoss)

• *Hypocalymma gardneri* (P3) – MYRTACEAE – Shrub, growing to 0.3 m high. Yellow flowers from August to September. Occurring on grey-brown sand, laterite, sandplains and upper slopes. WAH houses 22 records from the Shire of Carnamah, Shire of Coorow, Shire of Dandaragan and Shire of Irwin (WAH 1998-). *Hypocalymma gardneri* (P3) was recorded from four locations within the Arrowsmith Central survey area totalling 17 plants.



Plate 1d: Hypocalymma gardneri (P3) (Photo: S. Ruoss)

Persoonia rudis (P3) – PROTEACEAE – Erect, often spreading shrub, 0.2 to 1 m high. Yellow flowers from September to December or January. Occurring on white, grey or yellow sand, often over laterite. WAH houses 41 records from the Shire of Carnamah, Shire of Coorow, Shire of Dandaragan, Shire of Gingin, Shire of Irwin, City of Swan, Shire of Three Springs and Shire of Victoria Plains (WAH 1998-). Persoonia rudis (P4) was recorded from 31 locations within the Arrowsmith Central survey area totalling 35 plants.



Plate 1e: Persoonia rudis (P4) (Photo: S. Ruoss)

• Stylidium torticarpum (P3) – STYLIDIACEAE – Caespitose perennial herb, 12 cm to 27 cm high. Pink flowers from September to November. Occurring on sandy clay and clay loam over laterite adjacent to creeklines or depressions. WAH houses 49 records from the Shire of Carnamah, Shire of Coorow, Shire of Dandaragan, Shire of Irwin, Shire of Northampton and Shire of Three Springs (WAH 1998-). Stylidium torticarpum (P3) was recorded from a single location within the Arrowsmith Central survey area totalling three plants.





Plate 1f: Stylidium torticarpum (P3) (Photo: S. Ruoss)

• Styphelia filifolia (P3) – ERICACEAE – Erect shrub to 90 cm high. White pendulous flowers between March and May, mature fruit between July and October. WAH houses 37 records from Kemerton in the south to Arrowsmith in the north (WAH 1998-). Styphelia filifolia (P4) was recorded from a single location within the Arrowsmith Central survey area totalling one plant.



Plate 1g: Styphelia filifolia (P3) (Nuytsia 28: 104-107)

• Banksia elegans (P4) – PROTEACEAE – Shrub (with fire-tolerant rootstock, often suckering), growing from 1 to 4 m high. Yellow flowers from October to November. Occurring on yellow, white or red sandplains or low consolidated dunes. WAH houses 44 records distributed from Hill River to Walkaway, from the Shire of Carnamah, Shire of Dandaragan, City of Greater Geraldton, Shire of Irwin and the Shire of Three Springs (WAH 1998-). Banksia elegans (P4) was recorded from six locations within the Arrowsmith Central survey area totalling 25 plants.



Plate 1h: Banksia elegans (P4) (Photo: S. Ruoss)

Calytrix chrysantha (P4) – MYRTACEAE – Shrub 0.3 to 1.3 m high. Yellow flowers from December to February. Occurs on white, grey or yellow/brown sand. WAH houses 38 records from the Shire of Carnamah, Shire of Coorow, City of Dandaragan, Shire of Irwin, Shire of Morawa and the Shire of Three Springs (WAH 1998-). Calytrix chrysantha (P4) was recorded from 204 locations within the Arrowsmith Central survey area totalling 19278 plants.





Plate 1i: Calytrix chrysantha (P4) (Photo: S. Ruoss)

• Schoenus griffinianus (P4) – CYPERACEAE – Small tufted perennial sedge to 10 cm high. Occurs predominantly on white sand, often in disturbed areas. WAH houses 40 records from the Shire of Carnamah, Shire of Chittering, Shire of Coorow, Shire of Dandaragan, Shire of Gingin, City of Greater Geraldton, Shire of Irwin, City of Swan, Shire of Three Springs and Shire of Wongan-Ballidu (WAH 1998-). Schoenus griffinianus (P4) was recorded from a single location within the Arrowsmith Central survey area totalling one plant.



Plate 1j: Schoenus griffinianus (P4) (Photo: S. Ruoss)

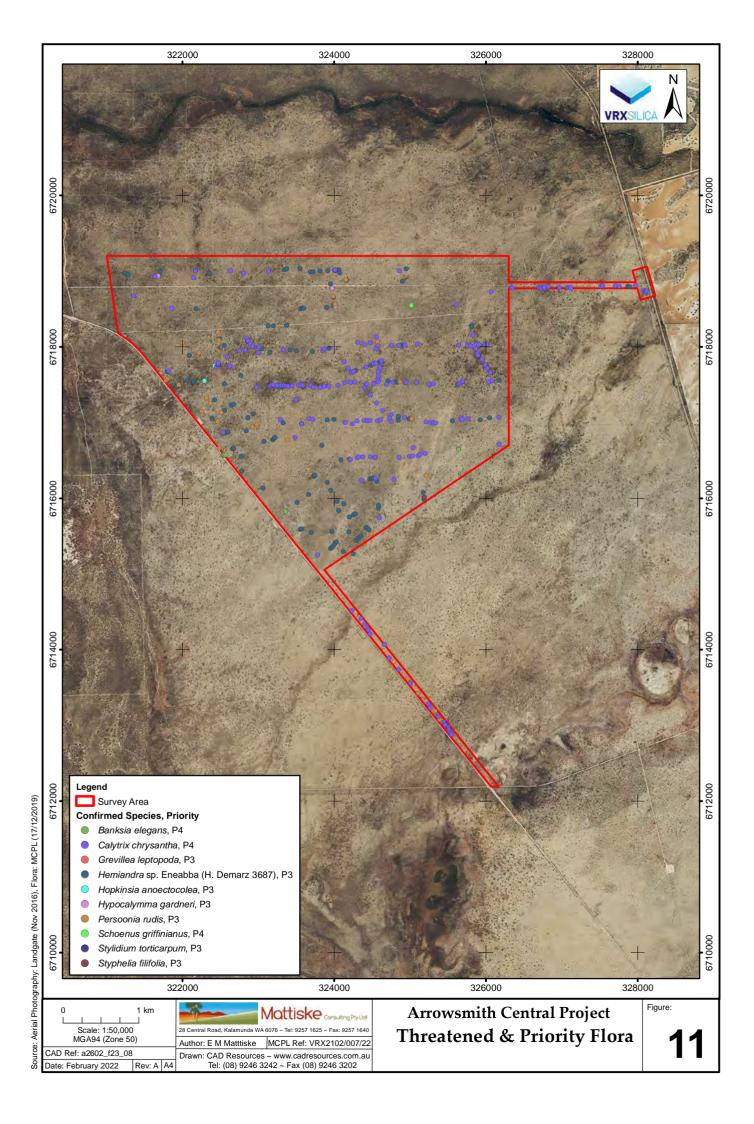


Table 5: Priority flora species recorded within the Arrowsmith Central survey area

Conservation Code	Species	No. Records	No. Plants
P3	Grevillea leptopoda	1	2
	Hemiandra sp. Eneabba (H. Demarz 3687)	141	191
	Hopkinsia anoectocolea	2	2
	Hypocalymma gardneri	4	17
	Persoonia rudis	31	35
	Stylidium torticarpum	1	3
	Styphelia filifolia	1	1
P4	Banksia elegans	6	25
	Calytrix chrysantha	204	19278
	Schoenus griffinianus	1	1

#### 5.1.2. Flora Range Extensions

No species recorded at the Arrowsmith Central survey area represented extensions to their current known distributions. In this report, 100 km has been used as a basis to determine an extension to the currently known range for a species.

#### 5.1.3. Introduced (Weed) Species

A total of eight introduced (weed) species were recorded within the Arrowsmith Central survey area (Table 6). None of these species, \*Aira caryophyllea, \*Avellinia festucoides, \*Ehrharta calycina, \*Hypochaeris glabra, \*Lysimachia arvensis, \*Pentameris airoides, \*Ursinia anthemoides and \*Wahlenbergia capensis are declared pest organisms pursuant to section 22 of the BAM Act. None are listed as Weeds of National Significance (DAWE 2021c). All species recorded are listed in the Midwest region impact and invasiveness ratings (Table 6, DPaW 2013). Four were listed as having high ecological impact and two were listed as being of low ecological impact. The remaining species, \*Pentameris airoides and \*Wahlenbergia capensis, are listed as having unknown ecological impacts (DPaW 2013). All weed species recorded were described as having rapid invasiveness (DPaW 2013).

Table 6: Location of Introduced (Weed) Species within Arrowsmith Central survey area

	DPAW <sup>1</sup>				GDA94_Z50	
Species	Ecological Impact	Invasiveness	WAOL <sup>2</sup>	WONS <sup>3</sup>	Easting	Northing
					321938	6718046
					322250	6718245
					322290	6717549
					322428	6717746
					323198	6716600
					323559	6717501
* A for a series of the dis-			Dameitted at 1	NI-	324032	6714753
*Aira caryophyllea	Н	R	Permitted - s11	No	325661	6717518
					326073	6712249
					326126	6719047
					327503	6718788
					327907	6718787
					328068	6718944
					328111	6718721
					322668	6716652
				No	323060	6716131
					323483	6716804
	н		Permitted - s11		323547	6719034
					324585	6717536
*Avellinia festucoides		D			324606	6717043
"Aveilinia Testucoldes		R			325031	6717546
					325267	6713232
					325466	6713000
					325640	6716645
					325885	6712461
					326073	6712249
*Ehrharta calycina	Н	R	Permitted - s11	No	328163	6718825
				Na	322290	6717549
					322428	6717746
* Umachaeria alabra		R	Dormitted of 1		325640	6716645
*Hypochaeris glabra	L	K	Permitted - s11	No	326073	6712249
					328068	6718944
					328163	6718825
					322290	6717549
*Lysimachia arvensis	L	R	Permitted - s11	No	322428	6717746
					326073	6712249
*Pentameris airoides	U	R	Permitted - s11	No	325128	6717038
	U K		13 weed ranking cated		325466	6713000

**Note:** <sup>1</sup> DPAW - Department of Parks and Wildlife 2013 weed ranking category for the Midwest region; <sup>2</sup> WAOL - Western Australian Organism List (BAM Act 2007; Department of Primary Industries and Regional Development 2019); Ecological Impact Rating: L - Low; M - Medium; H - High; U - Unknown. Invasiveness Rating: S - Slow; M - Moderate; R - Rapid; U - Unknown; <sup>3</sup> WONS - Weeds of National Significance (DAWE 2021c)



Table 6 (continued): Location of Introduced (Weed) Species within Arrowsmith Central survey area

		PAW <sup>1</sup>			GDA94_Z50	
Species	Ecological Impact	Invasiveness	WAOL <sup>2</sup>	WONS <sup>3</sup>	Easting	Northing
					321155	6718487
					321605	6717857
					321816	6717679
					321968	6717520
					322172	6717241
					322290	6717549
					322341	6717023
					322428	6717746
					322534	6716868
					322596	6717865
					323483	6716804
					324090	6716009
*Ursinia anthemoides	Н	R	Permitted - s11	No	324162	6715315
					324585	6717536
					324617	6715683
					324976	6718013
					325640	6716645
					325641	6718015
					325654	6716333
					325661	6717518
					326109	6718057
					326175	6717068
					327503	6718788
					328111	6718721
					328163	6718825
					321968	6717520
				No	322341	6717023
					323177	6717213
*Wahlenbergia capensis	U	R	Permitted - s11		324090	6716009
					325640	6716645
					327907	6718787
Note: 1 DDAW - De			12 wood ranking cato		328163	6718825

**Note:** <sup>1</sup> DPAW - Department of Parks and Wildlife 2013 weed ranking category for the Midwest region; <sup>2</sup> WAOL - Western Australian Organism List (BAM Act 2007; Department of Primary Industries and Regional Development 2019); Ecological Impact Rating: L - Low; M - Medium; H - High; U - Unknown. Invasiveness Rating: S - Slow; M - Moderate; R - Rapid; U - Unknown; <sup>3</sup> WONS - Weeds of National Significance (DAWE 2021c)



## 5.2. Vegetation

### 5.2.1. Statistical Analysis

Several approaches to analysing the foliage cover data were tried in order to define vegetation communities that were both meaningful and not overly complex. SIMPROF analysis of the 118 vegetation quadrats identified 22 significantly associated groups of vegetation quadrats and five outlier vegetation quadrats. Where appropriate, outliers and small groupings were assigned to broader comparative vegetation units based on factors including species composition and vegetation quadrat field descriptions. For the purposes of vegetation mapping (i.e. extrapolating vegetation quadrat data to generalise vegetation communities over broad areas), an inclusive rather than exclusive approach was adopted. Vegetation community S4 had only two representative vegetation quadrats surveyed; due to having a limited occurrence in the survey area. Some of the vegetation quadrats assigned to vegetation communities S5 and S1 were based on species data and field observations rather than SIMPROF analysis. This was due to the vegetation quadrats being located on ecotones.

Based on this approach, seven communities were delineated within the Arrowsmith Central survey area. The dendrogram representing the results of the cluster analysis, and the corresponding seven vegetation communities is illustrated in Figure 12.

### 5.2.2. Vegetation Communities

Based on statistical analysis (Section 5.2.1.), seven vegetation communities were defined and mapped across the Arrowsmith Central survey area. In addition to the statistical analysis, vegetation survey quadrat topographic data and aerial photographic maps were used to delineate the boundaries of the vegetation communities in the Arrowsmith Central survey area. The vegetation map is presented in Figure 13. A list of species recorded within each vegetation community is set out in Appendix H. Vegetation community descriptions, topographic and edaphic information and representative photos are shown in Appendix I. A summary of the vegetation communities is presented below. The area of each of the vegetation communities in Arrowsmith Central survey area is presented in Table 7.

- **H3:** Open heath of *Melaleuca leuropoma, Leptospermum oligandrum* and *Hakea polyanthema, Conospermum triplinervium, Beaufortia elegans* and *Pileanthus filifolius,* with isolated trees of *Banksia attenuata* and *Xylomelum angustifolium* over *Mesomelaena pseudostygia* and *Ecdeiocolea monostachya.*
- **H6:** Heathland of *Banksia attenuata*, *Hakea polyanthema* and *Melaleuca leuropoma*, over isolated *Verticordia grandis* and *Styphelia xerophylla* on white to grey sand.
- **S1:** Isolated trees of *Eucalyptus todtiana*, over shrubland of *Banksia leptophylla* var. *melletica, Acacia blakelyi* and *Melaleuca leuropoma* over mixed understory of Proteaceae and Myrtaceae species on white/grey sand.
- **S4:** Open shrubland of *Calothamnus quadrifidus* subsp. *angustifolius, Melaleuca lateritia, Melaleuca rhaphiophylla* and *Melaleuca concreta* over isolated *Patersonia occidentalis* and *Conostylis candicans* subsp. *procumbens* on grey/white sands.
- **S5:** Open shrubland of *Calytrix chrysantha* (P4), *Banksia leptophylla* var. *melletica* and *Eremaea beaufortioides* var. *beaufortioides*, over *Jacksonia hakeoides* and *Banksia nivea* on white/grey sand.
- **T2:** Thicket to scrub of *Allocasuarina campestris, Melaleuca concreta, Guichenotia macrantha* and *Calothamnus quadrifidus* subsp. *angustifolius*, over sparse *Leptosema aphyllum* on white sand over grey to brown clay/loam.
- **W1:** Open woodland to isolated trees of *Eucalyptus todtiana* and *Xylomelum angustifolium*, over open shrubland of *Melaleuca leuropoma* and *Hakea polyanthema*, over isolated *Mesomelaena pseudostygia* and *Ecdeiocolea monostachya* on cream sand.



Table 7: Area of Vegetation Communities within Arrowsmith Central survey area

Vegetation Community	Arrowsmith Central survey area (ha)	Arrowsmith Central survey area (%)	Number of Quadrats
Н3	121.51	7.74	6
Н6	192.81	12.28	12
S1	160.90	10.25	16
S4	6.24	0.40	2
<b>S</b> 5	37.94	2.42	6
T2	18.55	1.18	5
W1	1030.82	65.67	71
Cleared	0.92	0.06	-
Total	1569.70	100	118

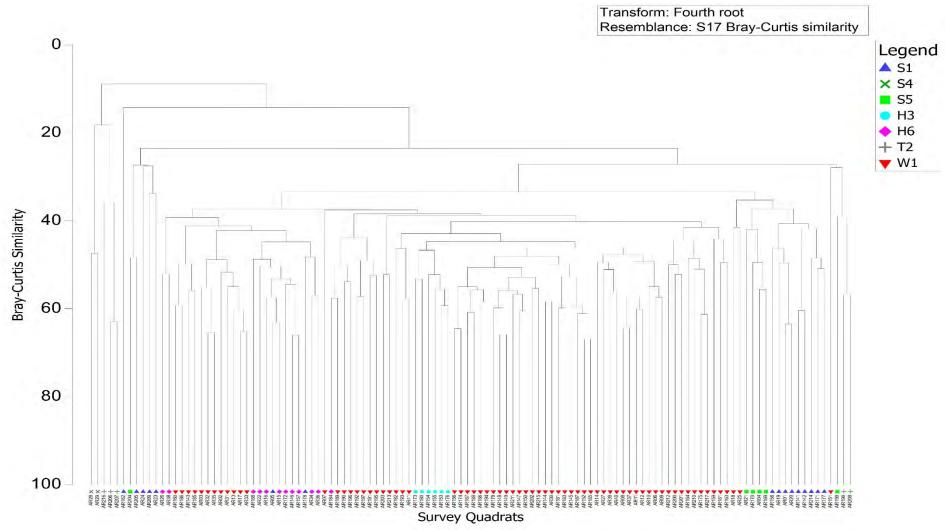
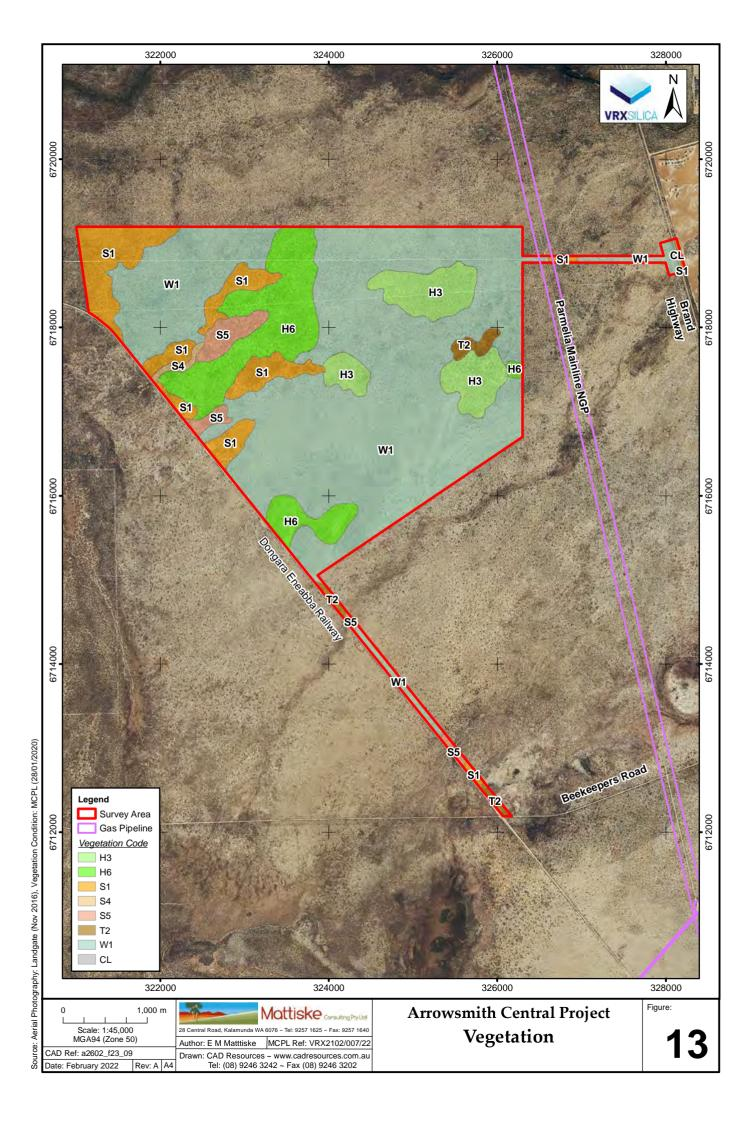


Figure 12: Dendrogram of vegetation quadrats established in the Arrowsmith Central survey area



### 5.2.3. Threatened and Priority Ecological Communities

No TECs pursuant to Part 2, Division 2, and Subdivision 1 of the BC Act and as listed by the DBCA (2018b) or DAWE (2021d) were recorded within the Arrowsmith Central survey area. No PECs as listed by the DBCA (2021) were recorded within the Arrowsmith Central survey area.

### 5.2.4. Vegetation Condition

The condition of the vegetation within the Arrowsmith Central survey area ranged from Pristine to Very Good (Table 8); the majority of the area was considered Pristine according to the Keighery (1994; Appendix A5) scale. Figure 14 shows the vegetation condition of the Arrowsmith Central survey area. Within the Arrowsmith Central survey area these areas can be delineated as follows:

**Pristine:** Majority of the current development envelope, aside from small fragments on

the south eastern and western borders. No disturbance present.

**Excellent:** Small fragments of the survey area to the south, east and west. These areas

contained some weed species, often in very low numbers.

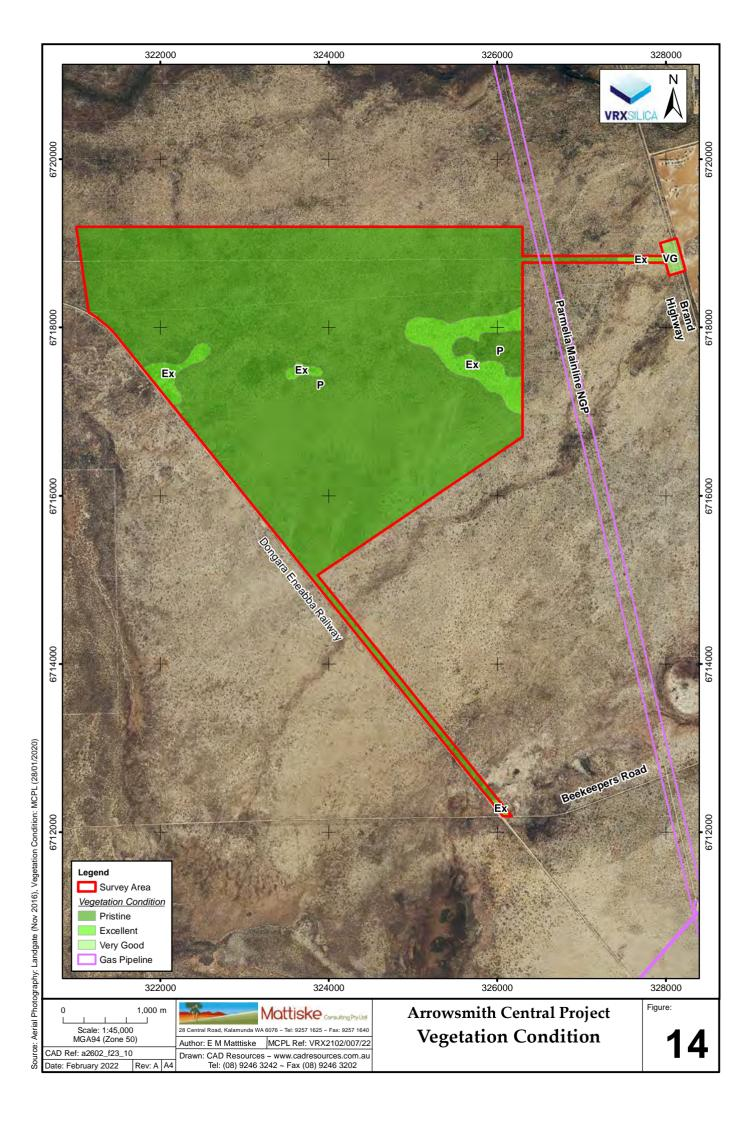
**Very Good:** One small area on the edge of the eastern border of the development envelope.

This area occurred adjacent to Brand Highway and contained weeds, evidence

of grazing and litter.

Table 8: Condition rating of vegetation within Arrowsmith Central survey area

Condition	Within Arrowsmith Central (ha)	Within Arrowsmith Central (%)
Pristine	1458.97	92.95
Excellent	102.68	6.54
Very Good	8.04	0.51
Good	-	-
Degraded	-	-
Completely Degraded	-	-
Total	1569.70	100



### 6. DISCUSSION

#### 6.1. General

Mattiske Consulting was commissioned by VRX Silica Ltd to undertake detailed flora and vegetation surveys of the Arrowsmith Central survey area. Three separate surveys have been conducted in the Arrowsmith Central survey area in 2018, 2019 and 2021. These surveys have amounted to a total of 78 field person days. The Arrowsmith Central survey area occupies an area of approximately 1570 ha in native vegetation, and is located between the towns of Eneabba and Dongara, Western Australia. A total of 118 vegetation quadrats were established to sample all the apparent vegetation community types which were located within the survey area.

All surveys have been undertaken to align with the peak flower periods of conservation significant flora. Rainfall preceding the surveys has been mixed, with rainfall in the three months preceding the 2018 and 2021 surveys above average, while rainfall preceding the 2019 survey was well below average. Overall, based on a range of factors including the proportion of potential flora recorded (estimated at 82.2 %), and vegetation quadrat distribution within the survey area, the survey has not been constrained by factors which would adversely affect the survey outcomes nor the conclusions derived from the data used to support vegetation analysis.

#### 6.2. Flora

A total of 314 vascular plant taxa, representative of 134 genera and 52 families, were recorded within the Arrowsmith Central survey area. The majority of taxa recorded were representative of the Myrtaceae (42 taxa), Proteaceae (36 taxa) and Fabaceae (26 taxa) families (Appendix E). The taxa recorded were widespread both locally and more broadly within the associated biogeographical subregion. The 314 taxa recorded during the survey compares to 230 taxa recorded as being potentially present within the desktop assessment. This larger number of taxa recorded may be attributed to the lack of survey effort in the surrounding area. The was a considerable increase in recorded taxa between the 2018, 2019 and 2021 resurveyed quadrats, with species richness increasing by an average of 8.7 taxa per vegetation quadrat. This increase is likely due to more favourable seasonal conditions in Spring 2021. It also validates the resurveying of quadrats in Spring rather than Autumn to compensate for below average rainfall in 2019 when the majority of vegetation quadrats were established.

#### Conservation significant taxa

Of the 13 threatened flora species and 18 priority taxa identified during the desktop survey, ten priority flora taxa were recorded in the Arrowsmith Central survey area. The larger number of threatened and priority species identified as having the potential to occur within the survey area can be attributed to the larger and more diverse tenement area in which was searched. Many of these species are restricted to specific landscape features, such as lateritic hills and outcrops that do not occur in the Arrowsmith Central survey area.

No threatened flora pursuant to Part 2, Division 1, and Subdivision 2 of the BC Act and as listed by the DBCA (2018a) were recorded in the survey area. Ten priority taxa, as listed by the WAH (1998-, DBCA 2018a) were recorded in the survey area. These were *Grevillea leptopoda* (P3), *Hemiandra* sp. Eneabba (H. Demarz 3687) (P3), *Hopkinsia anoectocolea* (P3), *Hypocalymma gardneri* (P3), *Persoonia rudis* (P3), *Stylidium torticarpum* (P3), *Styphelia filifolia* (P3), *Banksia elegans* (P4), *Calytrix chrysantha* (P4) and *Schoenus griffinianus* (P4), It should be noted that a large number (>19,000) of *Calytrix chrysantha* (P4) plants was recorded in the area.



The following is a summary of the ten priority flora species recorded within the Arrowsmith Central survey area:

Grevillea leptopoda (P3) was recorded in the north-eastern part of the Arrowsmith Central survey area (Figure 11) from one location totalling two plants. The 31 records held at the WAH indicate Grevillea leptopoda (P3) ranges from Badgingarra to Northampton. Grevillea leptopoda (P3) occurs on a wide range of habitats from loam and lateritic gravel to sand and clay. This species was only recorded once within the T2 vegetation community.

Hemiandra sp. Eneabba (H. Demarz 3687) (P3) was recorded scattered throughout the Arrowsmith Central survey area (Figure 11) from 141 locations totalling 191 plants. The 35 records held at the WAH indicates Hemiandra sp. Eneabba (H. Demarz 3687) (P3) ranges from Eneabba to the Yardanogo Nature Reserve near Dongara with a preference for sandplain habitat. This species is not restricted to a unique set of ecological conditions and is present in various vegetation communities within the survey area.

Hopkinsia anoectocolea (P3) was recorded in the north-western part of the Arrowsmith Central survey area (Figure 11) from two locations totalling two plants. The 50 records held at the WAH indicate Hopkinsia anoectocolea (P3) ranges from York to Carnamah. Hopkinsia anoectocolea (P3) occurs on white or grey sand in seasonally wet depressions, floodplains and salt lakes. This species has only been recorded within the S4 community and is most likely restricted to winter wet depressions.

Hypocalymma gardneri (P3) was recorded scattered in the northern part of the Arrowsmith Central survey area (Figure 11) from four locations totalling 17 plants. The 22 records held at the WAH indicate Hypocalymma gardneri (P3) ranges from Dandaragan to Dongara. Hypocalymma gardneri (P3) occurs on a wide range of habitat from grey to brown sand, often over laterite. This species is not restricted to a unique set of ecological conditions and is present in various vegetation communities within the survey area.

Persoonia rudis (P3) was recorded scattered throughout the Arrowsmith Central survey area (Figure 11) from 31 locations totalling 35 plants. The 41 records held at the WAH indicate Persoonia rudis (P3) is a wide-ranging species which occurs from the Bullsbrook Nature Reserve to Three Springs. Persoonia rudis (P3) occurs on a wide range of habitat from white, grey or yellow sand often over laterite. This species is not restricted to a unique set of ecological conditions and is present in various vegetation communities within the survey area.

Stylidium torticarpum (P3) was recorded in the north-eastern part of the Arrowsmith Central survey area (Figure 11) from one location totalling three plants. The 49 records held at the WAH indicate Stylidium torticarpum (P3) occurs from Cataby to Kalbarri. Stylidium torticarpum (P3) occurs on sandy clay and clay loam over laterite adjacent to creeklines or depressions. This species was only recorded once within the T2 vegetation community.

Styphelia filifolia (P3) was recorded in the southern part of the Arrowsmith Central survey area (Figure 11) from a single location totalling one plant. The 37 records held at the WAH indicate Styphelia filifolia (P3) occurs from Kemerton to Arrowsmith. Styphelia filifolia (P3) occurs on sandy soils in Banksia or Jarrah woodland in low-lying situations. This species was only recorded once within the W1 vegetation community.

Banksia elegans (P4) was recorded in the south western portion of the Arrowsmith Central survey area (Figure 11) from six locations totalling 25 plants. The 44 records held at the WAH indicate Banksia elegans (P4) ranges from Moore River to Geraldton. Banksia elegans (P4) occurs on white or red sands, on sandplains and low dunes. This species is not restricted to a unique set of ecological conditions and is present in various vegetation communities within the survey area.



Calytrix chrysantha (P4) was recorded throughout the Arrowsmith Central survey area (Figure 11) from 204 locations totalling 19278 plants. The 38 records held at the WAH indicate Calytrix chrysantha (P4) occurs from the Coomallo Nature Reserve to Dongara. Calytrix chrysantha (P4) occurs on a wide range of habitat from white, grey or yellow/brown sand. This species is not restricted to a unique set of ecological conditions and is present in various vegetation communities within the survey area.

Schoenus griffinianus (P4) was recorded from a single location totalling one plant in the north of the Arrowsmith Central survey area (Figure 11). The 40 records held at the WAH indicate Schoenus griffinianus (P4) occurs from Perth to Geraldton. Schoenus griffinianus (P4) occurs predominantly on white sand, often in disturbed areas. This species was recorded once within the W1 vegetation community.

#### Introduced taxa

Eight introduced species were recorded within the Arrowsmith Central survey area: \*Aira caryophyllea, \*Avellinia festucoides, \*Ehrharta calycina, \*Hypochaeris glabra, \*Lysimachia arvensis, \*Pentameris airoides, \*Ursinia anthemoides and \*Wahlenbergia capensis. None of these species are declared pest organisms or are Weeds of National Significance. All recorded introduced species are well known in the area and are within known distributions.

### Taxa representing range extensions

No species recorded at the Arrowsmith Central survey area represented extensions to their current known distributions. In this report, 100 km has been used as a basis to determine an extension to the currently known range for a species.

## 6.3. Vegetation

No TECs, pursuant to Part 2, Division 2, and Subdivision 1 of the BC Act and as listed by the DBCA (2018b) or DAWE (2020d) were recorded within the Arrowsmith Central survey area. No PECs as listed by the DBCA (2021) were recorded within the Arrowsmith Central survey area.

A total of seven vegetation communities were recorded within the Arrowsmith Central survey area. The vegetation communities present occurred primarily on grey to white sand plains. The survey area had very little topographic variation, however small areas of low-lying depressions occurred in the southern corridor. A second winter wet depression area associated with brown clay loam soils occurred within a small portion of land to the central west of the survey area. The grey to white sand plains were most commonly associated with open woodland to isolated trees of *Eucalyptus todtiana* and *Xylomelum angustifolium* or *Banksia attenuata*, over a mixed understorey often dominated by *Melaleuca leuropoma*, *Leptospermum oligandrum* and *Hakea polyanthema* over *Mesomelaena pseudostygia* and *Ecdeiocolea monostachya*, or occasionally dominated by *Banksia leptophylla* var. *melletica* and *Acacia blakelyi* over a mixed understory of Proteaceae and Myrtaceae species. The depressions were most commonly associated with thicket to scrub of *Allocasuarina campestris*, *Melaleuca concreta*, *Guichenotia macrantha* and *Calothamnus quadrifidus* subsp. *angustifolius*, over sparse *Leptosema aphyllum*.

Most of the vegetation communities are well represented at a local and regional scale, with the exception of one community type, S5, representing an open shrubland of *Calytrix chrysantha* (P4), *Banksia leptophylla* var. *melletica* and *Eremaea beaufortioides* var. *beaufortioides*, over *Jacksonia hakeoides* and *Banksia nivea* on white/grey sand plains. This community typically contains high numbers of the Priority 4 species *Calytrix chrysantha*, with quadrats (AR169 & AR170) containing 145 and 170 individuals respectively.

The vegetation of the Arrowsmith Central survey area ranged from Pristine to Very Good. The majority of the Arrowsmith Central survey area was considered to be in Pristine condition due to the absence of disturbance, tracks and weeds. Small sections on the southern, eastern and western boundaries of the



survey area were ranked as being in Excellent condition due to the presence of some non-aggressive weed species. A small portion on the boundary of the eastern corridor, adjacent to the Brand Highway was ranked as Very Good due to the increased presence of weeds, evidence of grazing and litter.

### 7. CONCLUSION

The Arrowsmith Central survey area lies in a relatively floristically un-surveyed area between Eneabba and Dongara, with a high level of diversity. This survey was undertaken in an area which consisted of native vegetation communities in a near-pristine condition. These vegetation communities provide habitat for numerous conservation significant flora species. The desktop survey identified 13 threatened flora and 18 priority flora that have the potential to occur within the Arrowsmith Central survey area. Of the 13 threatened flora species, none had a high likelihood, five had a moderate likelihood and eight a low likelihood of occurring in the Arrowsmith Central survey area based on preferred soil types.

Overall, the vegetation communities mapped and species recorded in the Arrowsmith Central survey area were consistent with the historical mapping of Beard (1976, 1990). The majority of the survey area is situated on sand plains supporting Open Woodland to Isolated Trees of *Eucalyptus todtiana* and *Xylomelum angustifolium* over mixed Heath often consisting of *Melaleuca leuropoma* and *Hakea polyanthema*, over mixed understory of Proteaceae, Restionaceae and Myrtaceae species. One community type, S5, contains high numbers of the priority species *Calytrix chrysantha* (P4). The vegetation communities recorded within the survey area are not locally or regionally unique and are well represented in the wider area.

As a result of foot traverses, no threatened flora species pursuant to subsection (2) of section 23F of the WC Act and as listed by the DBCA (2018a), or pursuant to section 179 of the EPBC Act and listed by the DAWE (2022c), were recorded within the Arrowsmith Central survey area. A total of ten priority flora species have been recorded within the Arrowsmith Central survey area from the 2018, 2019 and 2021 surveys. Locational details have been supplied in the sections above and should assist in the ongoing management of these species.



# 8. ACKNOWLEDGEMENTS

The authors would like to thank Bruce Maluish from VRX Silica and Chris Greenem, Gavin Edwards and Phil Scott from Preston Consulting for assistance with this project. Taxonomists, particularly Mike Hislop, from the Western Australian Herbarium are thanked for their plant identification support.

# 9. PERSONNEL

The following Mattiske Consulting Pty Ltd personnel were involved in this project:

NAME	POSITION	PROJECT INVOLVEMENT	FLORA COLLECTION PERMITS
Dr EM Mattiske	Managing Director & Principal Ecologist	Planning, managing, reporting	N/A
Dr S Ruoss	Project Leader, Senior Botanist	Planning, fieldwork, plant identification, data analysis, reporting	FB62000031-3; Permit to Take Declared Rare Flora TFL17-1819
Ms L Cockram	Experienced Botanist	Fieldwork, reporting	FB62000266-2
Mr Z Sims	Experienced Botanist	Fieldwork	FB62000025-3
Ms L M <sup>c</sup> Dermott	Botanist	Fieldwork	FB26000367



#### 10. REFERENCES

- Aplin, TEH 1979, 'The flora' in *Environment and Science*, ed. BJ O'Brien, University of Western Australia Perth, Nedlands, pp. 53-76.
- Beard, JS 1976, Vegetation survey of Western Australia: The vegetation of the Dongara area, 1:250,000 series, map and explanatory memoir, Vegmap Publications, Perth, WA.
- Beard, JS 1990, Plant life of Western Australia, Kangaroo Press, Kenthurst, NSW.
- Biodiversity Conservation Act 2016 (WA)
- Biosecurity and Agriculture Management Act 2007 (WA)
- Biosecurity and Agriculture Management Regulations 2013 (WA)
- Bureau of Meteorology 2021, *Climate data online*, Commonwealth of Australia. Available from: http://www.bom.gov.au/climate/data/?ref=ftr. [15 February 2022].
- Chao, A 2004, 'Species richness estimation' in *Encyclopaedia of statistical sciences*, eds. N Balakrishnan, CB Read & B Vidakovic, Wiley, New York.
- Clarke, KR & Gorley, RN 2015, PRIMER v7 User Manual/Tutorial, PRIMER-e, Devon, United Kingdom.
- Colwell, RK 2013, *EstimateS Statistical estimation of species richness and shared species from samples*, Version 9. Available from: viceroy.colorado.edu/estimates.
- Department of Agriculture, Water and the Environment 2013, *EPBC Act: Protected matters search tool*, Commonwealth of Australia. Available from: http://www.environment.gov.au/epbc/protected-matters-search-tool. [15 February 2022].
- Department of Agriculture, Water and the Environment 2021a, *Australia's bioregions (IBRA)*, Commonwealth of Australia. Available from: http://www.environment.gov.au/topics/land/national-reserve-system/science-maps-and-data/australias-bioregions-ibra. [15 February 2022].
- Department of Agriculture, Water and the Environment 2021b, *EPBC Act list of threatened flora*, Commonwealth of Australia. Available from: http://www.environment.gov.au/cgi-bin/sprat/public/publicthreatenedlist.pl?wanted=flora. [15 February 2022].
- Department of Agriculture, Water and the Environment 2021c, *Weeds of National Significance*. Available from: http://www.environment.gov.au/biodiversity/invasive/weeds/weeds/lists/wons.html. [15 April 2021].
- Department of Agriculture, Water and the Environment 2021d, *EPBC Act list of threatened ecological communities*, Commonwealth of Australia. Available from: http://www.environment.gov.au/cgibin/sprat/public/publiclookupcommunities.pl. [15 February 2022].
- Department of Biodiversity, Conservation and Attractions 2018a, *Wildlife conservation (rare flora) notice 2018*, 11 September 2018, Minister for the Environment under section 2 of the BC Act. Available from: http://www.dpaw.wa.gov.au/plants-and-animals/threatened-species-and-communities/threatened-plants. [15 February 2022].
- Department of Biodiversity, Conservation and Attractions 2018b, *List of threatened ecological communities endorsed by the Western Australia Minister for Environment, 28 June 2018*, Species and Communities Branch, Government of Western Australia. Available from: https://www.dpaw.wa.gov.au/plants-and-animals/threatened-species-and-communities/wa-sthreatened-ecological-communities. [15 February 2022].
- Department of Biodiversity, Conservation and Attractions 2019, *Conservation codes for Western Australian flora and fauna, 3 January 2019*, Government of Western Australia. Available from: http://www.dpaw.wa.gov.au/plants-and-animals/threatened-species-and-communities. [15 February 2022].



- Department of Biodiversity, Conservation and Attractions 2021, *Priority ecological communities for Western Australia version 31*, *20 March 2021*, Species and Communities Branch, Department of Biodiversity, Conservation and Attractions. Available from: https://www.dpaw.wa.gov.au/plants-and-animals/threatened-species-and-communities/wa-s-threatened-ecological-communities. [15 February 2022].
- Department of Environment and Conservation 2013, *Definitions, categories and criteria for threatened and priority ecological communities*, Government of Western Australia. Available from: http://www.dpaw.wa.gov.au/plants-and-animals/threatened-species-and-communities/wa-sthreatened-ecological-communities. [15 February 2022].
- Department of Parks and Wildlife 2007-, *NatureMap: Mapping Western Australia's biodiversity*, Government of Western Australia. Available from: https://naturemap.dpaw.wa.gov.au. [15 February 2022].
- Department of Parks and Wildlife 2013, Weed prioritisation process for DPaW (formerly DEC) "An integrated approach to weed management on DPaW-managed lands in WA", November 2013, Government of Western Australia. Available from: https://www.dpaw.wa.gov.au/plants-and-animals/plants/weeds/156-how-does-dpaw-manage-weeds. [15 February 2022].
- Department of Primary Industries and Regional Development 2021, *Western Australian Organism List*, Government of Western Australia. Available from: https://www.agric.wa.gov.au/bam/western-australian-organism-list-waol. [15 February 2022].
- Desmond, A. and Chant, A. 2001, 'Geraldton Sandplain 3 (GS3 Lesueur Sandplain subregion)' in *A biodiversity audit of Western Australia's 53 biogeographical subregions in 2002*, eds. JE May and NL McKenzie, Department of Conservation and Land Management, Western Australia, pp. 293 313.
- Environment Protection and Biodiversity Conservation Act 1999 (Cth)
- Environmental Protection Act 1986 (WA)
- Environmental Protection Authority 2016a, *Environmental Factor Guideline: Flora and Vegetation*, Environmental Protection Authority, Western Australia. http://www.epa.wa.gov.au/policies-guidance/environmental-factor-guideline-flora-and-vegetation. [15 February 2022].
- Environmental Protection Authority 2016b, *Technical Guidance Flora and vegetation surveys for environmental impact assessment*, Environmental Protection Authority, Western Australia. Available from: http://www.epa.wa.gov.au/policies-guidance/technical-guidance-flora-and-vegetation-surveys-environmental-impact-assessment. [15 February 2022].
- Executive Steering Committee for Australian Vegetation Information [ESCAVI] 2003, *Australian vegetation attribute manual: National vegetation information system, version 6.0*, Department of the Environment and Heritage, Canberra.
- Keighery, BJ 1994, *Bushland plant survey: a guide to plant community survey for the community*, Wildflower Society of WA (Inc.), Western Australia.
- Mucina, L, Laliberté, E, Thiele, KR, Dodson, JR, Harvey, J 2014, 'Biogeography of Kwongan: origins, diversity, endemism and vegetation patterns' in *Plant life on the sandplains in southwest Australia*, eds. Lambers, H, pp. 35-80.
- Specht, RL 1970, 'Vegetation' in *Australian Environment*, 4<sup>th</sup> edn., ed. GW Leeper, Melbourne University Press, Melbourne, pp. 44-67.
- Western Australian Herbarium 1998-, *FloraBase the Western Australian Flora,* Department of Parks and Wildlife. Available from: https://florabase.dpaw.wa.gov.au. [15 February 2022].



Appendix A1 A1.

# **APPENDIX A1: THREATENED AND PRIORITY FLORA DEFINITIONS**

Under section 179 of the *Environment Protection and Biodiversity Conservation Act 1999* (EPBC Act), **threatened flora** are categorised as extinct, extinct in the wild, critically endangered, endangered, vulnerable and conservation dependent (Table A1.1).

Table A1.1 Federal definition of Threatened Flora Species

**Note:** Adapted from section 179 of the EPBC Act.

CODE	CATEGORY	DEFINITION
Ex	Extinct	Species which at a particular time if, at that time, there is no reasonable doubt that the last member of the species has died.
ExW	Extinct in the Wild	Species which is known only to survive in cultivation, in captivity or as a naturalised population well outside its past range; or it has not been recorded in its known and/or expected habitat, at appropriate seasons, anywhere in its past range, despite exhaustive surveys over a time frame appropriate to its life cycle and form.
CE	Critically Endangered	Species which at a particular time if, at that time, it is facing an extremely high risk of extinction in the wild in the immediate future, as determined in accordance with the prescribed criteria.
E	Endangered	Species which is not critically endangered and it is facing a very high risk of extinction in the wild in the immediate or near future, as determined in accordance with the prescribed criteria.
V	Vulnerable	Species which is not critically endangered or endangered and is facing a high risk of extinction in the wild in the medium-term future, as determined in accordance with the prescribed criteria.
CD	Conservation Dependent	Species which at a particular time if, at that time, the species is the focus of a specific conservation program, the cessation of which would result in the species becoming vulnerable, endangered or critically endangered within a period of 5 years.

Appendix A1 A2.

The *Biodiversity Conservation Act 2016* (BC Act) provides for (amongst other things) the protection of flora that is facing an extremely high risk of extinction in the wild in the immediate, near or medium-term future in Western Australia under Part 10 (Division 2).

**Threatened flora** are listed in the *Wildlife Conservation (Rare Flora) Notice 2018* (under Part 2, Division 1, Subdivision 2 of the BC Act; Department of Biodiversity, Conservation and Attractions 2018a) and are categorised under Schedules 1-3. A flora species is defined as **threatened** if it is facing an extremely high risk of extinction in the wild in the immediate, near or medium-term future, pursuant to sections 20, 21 and 22 of the BC Act (Department of Biodiversity, Conservation and Attractions 2019). Threatened species are categorised as critically endangered, endangered, and vulnerable (Table A1.2).

Table A1.2 State definition of Threatened Flora Species

**Note:** Adapted from Department of Biodiversity, Conservation and Attractions (2019a).

CODE	CATEGORY	DEFINITION
CR	Critically endangered	Species considered to be facing an extremely high risk of becoming extinct in the wild (listed under Schedule 1 of the <i>Wildlife Conservation (Rare Flora) Notice 2018</i> ).
EN	Endangered	Species considered to be facing a very high risk of becoming extinct in the wild (listed under Schedule 2 of the <i>Wildlife Conservation (Rare Flora) Notice 2018</i> ).
VU	Vulnerable	Species considered to be facing a high risk of becoming extinct in the wild (listed under Schedule 3 of the <i>Wildlife Conservation (Rare Flora) Notice 2018</i> ).

Appendix A1 A3.

**Priority flora** species are defined as "possibly threatened species that do not meet the survey criteria, or are otherwise data deficient" or species that are "adequately known, are rare but not threatened, meet criteria for near threatened or have recently been removed from the threatened species list" for other than taxonomic reasons" (Department of Biodiversity, Conservation and Attractions 2019). Priority species are not afforded additional protection under state or federal legislation, however are considered significant under the Environmental Protection Authority's *Environmental Factor Guideline: Flora and Vegetation* (Environmental Protection Authority 2016a). The Department of Biodiversity, Conservation and Attractions categorises priority flora into four categories: Priority 1; Priority 2, Priority 3 and Priority 4 (Table A1.3).

Table A1.3: State definition of Priority Flora Species

Note: Adapted from Department of Biodiversity, Conservation and Attractions (2019).

CODE	CATEGORY	DEFINITION
P1	Priority 1: Poorly-known species	Known from one or a few locations (< 5) which are potentially at risk.  All occurrences are either: very small; or on lands not managed for conservation; or are otherwise under threat of habitat destruction or degradation.  In urgent need of further survey.
P2	<b>Priority 2:</b> Poorly-known species	Known from one or a few locations (< 5).  Some occurrences are on lands managed primarily for nature conservation.  In urgent need of further survey.
P3	Priority 3: Poorly-known species	Known from several locations and the species does not appear to be under imminent threat; or from few but widespread locations with either a large population size or significant remaining areas of apparently suitable habitat, much of it not under imminent threat.  In need of further survey.
P4	Priority 4: Rare, Near Threatened, and other species in need of monitoring	<ul> <li>a) Rare - Species that are considered to have been adequately surveyed, or for which sufficient knowledge is available, and that are considered not currently threatened or in need of special protection, but could be if present circumstances change. These species are usually represented on conservation lands.</li> <li>b) Near Threatened - Species that are considered to have been adequately surveyed and that do not qualify for Conservation Dependent, but that are close to qualifying for Vulnerable.</li> <li>c) Other - Species that have been removed from the list of threatened species during the past five years for reasons other than taxonomy.</li> </ul>

Appendix A4 A4.

# APPENDIX A2: THREATENED AND PRIORITY ECOLOGICAL COMMUNITY DEFINITIONS

Under section 181 of the EPBC Act, **threatened ecological communities** are categorised as critically endangered, endangered and vulnerable (Table A2.1).

Table A2.1 Federal definition of Threatened Ecological Communities

**Note:** Adapted from section 181 and section 182 of the EPBC Act.

CATEGORY	DEFINITION
Critically Endangered	If, at that time, it is facing an extremely high risk of extinction in the wild in the immediate future.
Endangered	If, at that time, it is not critically endangered and is facing a very high risk of extinction in the wild in the near future.
Vulnerable	If, at that time, it is not critically endangered or endangered, and is facing a high risk of extinction in the wild in the medium-term future.

Appendix A4 A5.

The *Biodiversity Conservation Act 2016* (BC Act) provides for (amongst other things) some protection of ecological communities at risk of collapse in Western Australia under Part 3 (Division 2).

**Threatened ecological communities** (TECs) are listed in the *List of Threatened Ecological Communities endorsed by the Western Australian Minister for Environment (28 June 2018)* (under Part 2, Division 2, Subdivision 1 of the BC Act; Department of Biodiversity, Conservation and Attractions 2018b). An ecological community is defined as **threatened** if it is facing an extremely high risk of collapse in the immediate, near or medium-term future, pursuant to sections 28, 29 and 30 of the BC Act. Threatened ecological communities are categorised as critically endangered, endangered, and vulnerable (Table A2.2). Some of these TECs are also endorsed by the Federal Minister as threatened, and some of these are listed under the EPBC Act and therefore afforded legislative protection at the Commonwealth level.

**Table A2.2** State definition of Threatened Ecological Communities

Note: Adapted from Department of Environment and Conservation (2013).

CODE	CATEGORY	DEFINITION
CR	Critically Endangered	An ecological community will be listed as CR when it has been adequately surveyed and is found to be facing an extremely high risk of total destruction in the immediate future, meeting any one or more of the following criteria:  1. The estimated geographic range and distribution has been reduced by at least 90% and is either continuing to decline with total destruction imminent, or is unlikely to be substantially rehabilitated in the immediate future due to modification;  2. The current distribution is limited i.e. highly restricted, having very few small or isolated occurrences, or covering a small area; or
		3. The ecological community is highly modified with potential of being rehabilitated in the immediate future.
EN	Endangered	An ecological community will be listed as EN when it has been adequately surveyed and is not CR, but is facing a very high risk of total destruction in the near future. The ecological community must meet <b>any one or more of</b> the following criteria:  1. The estimated geographic range and distribution has been reduced by at least 70% and is either continuing to decline with total destruction imminent in the short term future, or is unlikely to be substantially rehabilitated in the short term future due to modification;  2. The current distribution is limited i.e. highly restricted, having very few small or isolated occurrences, or covering a small area; or  3. The ecological community is highly modified with potential of being rehabilitated in the short term future.
VU	Vulnerable	An ecological community will be listed as VU when it has been adequately surveyed and is not Critically Endangered or Endangered but is facing high risk of total destruction in the medium to long term future. The ecological community must meet <b>any one or more of</b> the following criteria:  1. The ecological community exists largely as modified occurrences that are likely to be able to be substantially restored or rehabilitated;  2. The ecological community may already be modified and would be vulnerable to threatening process, and restricted in range or distribution; or  3. The ecological community may be widespread but has potential to move to a higher threat category due to existing or impending threatening processes.

Appendix A4 A6.

Priority ecological communities (PECs) are defined as possible threatened ecological communities that do not meet the stringent survey criteria for the assessment of threatened ecological communities, and are listed by the Department of Biodiversity, Conservation and Attractions (2021) in the *Priority Ecological Communities for Western Australia – Version 31 (20 March 2021).* Similarly to priority flora, PECs are not afforded legislative protection, however are considered significant under the Environmental Protection Authority's (2016a) *Environmental Factor Guideline: Flora and Vegetation.* The Department of Biodiversity, Conservation and Attractions categorises priority ecological communities into five categories: Priority 1; Priority 2, Priority 3, Priority 4 and Priority 5 (Table A2.3).

Table A2.3 State definition of Priority Ecological Communities

Note: Adapted from Department of Environment and Conservation (2013).

CODE	CATEGORY	DEFINITION
P1	Priority 1  (Poorly known ecological communities)	Ecological communities that are known from very few, restricted occurrences (generally $\leq$ 5 occurrences or a total area of $\leq$ 100 ha). Most of these occurrences are not actively managed for conservation (e.g. located within agricultural or pastoral lands, urban areas, or active mineral leases) and for which immediate threats exist.
P2	Priority 2  (Poorly known ecological communities)	Communities that are known from few small occurrences (generally $\leq 10$ occurrences or a total area of $\leq 200$ ha). At least some occurrences are not believed to be under immediate threat of destruction or degradation.
Р3	Priority 3  (Poorly known ecological communities)	<ol> <li>Communities that are known from several to many occurrences, a significant number or area of which are not under threat of habitat destruction or degradation;</li> <li>Communities known from a few widespread occurrences, which are either large or within significant remaining areas of habitat in which other occurrences may occur, much of it not under imminent threat; or</li> <li>Communities made up of large, and/or widespread occurrences, that may or not be represented in the reserve system, but are under threat of modification across much of their range from processes such as grazing and inappropriate fire regimes.</li> </ol>
P4	Priority 4  (Ecological communities that are adequately known, rare but not threatened or meet criteria for Near Threatened, or that have been recently removed from the threatened list. These communities require regular monitoring)	<ol> <li>Rare – Communities known from few occurrences that are considered to have been adequately surveyed, sufficient knowledge is available, and are considered not to be currently threatened.</li> <li>Near Threatened – Communities considered to have been adequately surveyed and do not qualify for Conservation Dependent, but are close to qualifying for Vulnerable.</li> <li>Communities that have been removed from the list of threatened communities during the past five years.</li> </ol>
P5	Priority 5  (Conservation Dependent ecological communities)	Ecological communities that are not threatened but are subject to a specific conservation program, the cessation of which would result in the community becoming threatened within five years.

Appendix A4 A7.

# APPENDIX A3: CATEGORIES AND CONTROL MEASURES OF DECLARED PEST (PLANT) ORGANISMS IN WESTERN AUSTRALIA

Section 22 of Western Australia's *Biosecurity and Agriculture Management Act 2007* (BAM Act) makes provision for a plant taxon to be listed as a declared pest organism in respect to parts of, or the entire State. According to the BAM Act, a declared pest is defined as a prohibited organism (section 12), or an organism for which a declaration under section 22 (2) of the Act is in force.

Under the *Biosecurity and Agriculture Management Regulations 2013* (WA), declared pest plants are placed in one of three control categories, C1 (exclusion), C2 (eradication) or C3 (management), which determines the measures of control which apply to the declared pest (Table A4.1). The current listing of declared pest organisms and their control category is through the Western Australian Organism List (Department of Primary Industries and Regional Development 2021).

Table A3.1 Categories and Control Measures of Declared Pest (Plant) Organisms

**Note:** Adapted from *Biosecurity and Agriculture Management Regulations 2013.* 

CONTROL CATEGORY	CONTROL MEASURES
C1 (Exclusion)  '(a) Category 1 (C1) — Exclusion: if in the opinion of the Minister introduction of the declared pest into an area or part of an area for which it is declared should be prevented.'  Pests will be assigned to this category if they are not established in Western Australia and control measures are to be taken, including border checks, in order to prevent them entering and establishing in the State.	In relation to a category 1 declared pest, the owner or occupier of land in an area for which an organism is a declared pest or a person who is conducting an activity on the land must take such of the control measures specified in subregulation (1) as are reasonable and necessary to destroy, prevent or eradicate the declared pest.
C2 (Eradication)  '(b) Category 2 (C2) — Eradication: if in the opinion of the Minister eradication of the declared pest from an area or part of an area for which it is declared is feasible.'  Pests will be assigned to this category if they are present in Western Australia in low enough numbers or in sufficiently limited areas that their eradication is still a possibility.	In relation to a category 2 declared pest, the owner or occupier of land in an area for which an organism is a declared pest or a person who is conducting an activity on the land must take such of the control measures specified in subregulation (1) as are reasonable and necessary to destroy, prevent or eradicate the declared pest.
C3 (Management)  '(c) Category 3 (C3) — Management: if in the opinion of the Minister eradication of the declared pest from an area or part of an area for which it is declared is not feasible but that it is necessary to:  (i) alleviate the harmful impact of the declared pest in the area; or  (ii) reduce the number or distribution of the declared pest in the area; or  (iii) prevent or contain the spread of the declared pest in the area.'  Pests will be assigned to this category if they are established in Western Australia but it is feasible, or desirable, to manage them in order to limit their damage. Control measures can prevent a C3 pest from increasing in population size or density or moving from an area in which it is established into an area which currently is free of that pest.	In relation to a category 3 declared pest, the owner or occupier of land in an area for which an organism is a declared pest or a person who is conducting an activity on the land must take such of the control measures specified in subregulation (1) as are reasonable and necessary to:  (a) alleviate the harmful impact of the declared pest in the area for which it is declared; or  (b) reduce the number or distribution of the declared pest in the area for which it is declared; or  (c) prevent or contain the spread of the declared pest in the area for which it is declared.

Appendix A4 A8.

### **APPENDIX A4: OTHER DEFINITIONS**

### **Environmentally sensitive areas**

Environmentally sensitive areas are declared by the State Minister under section 51B of the *Environmental Protection Act 1986* (EP Act) and are listed in the *Environmental Protection (Environmentally Sensitive Areas) Notice 2005*, gazetted 8 April 2005. Specific environmentally sensitive areas relevant to this report include: a defined wetland and the area within 50 metres of the wetland; the area covered by vegetation within 50 metres of rare flora; the area covered by a threatened ecological community; a Bush Forever site – further areas and information are described in the *Environmental Protection (Environmentally Sensitive Areas) Notice 2005*.

### Conservation significant flora

Under the *Environmental Factor Guideline: Flora and Vegetation* (Environmental Protection Authority 2016a), flora may be considered significant for a range of reasons, including, but not limited to the following:

- being identified as threatened or priority species;
- locally endemic or associated with a restricted habitat type (e.g. surface water or groundwater dependent ecosystems);
- new species or anomalous features that indicate a potential new species;
- representative of the range of a species (particularly, at the extremes of range, recently discovered range extensions, or isolated outliers of the main range);
- unusual species, including restricted subspecies, varieties or naturally occurring hybrids; or
- relictual status, being representative of taxonomic groups that no longer occur widely in the broader landscape.

#### Conservation significant vegetation

Under the *Environmental Factor Guideline: Flora and Vegetation* (Environmental Protection Authority 2016a), vegetation may be considered significant for a range of reasons, including, but not limited to the following:

- being identified as threatened or priority ecological communities;
- restricted distribution;
- degree of historical impact from threatening processes;
- a role as a refuge; or
- providing an important function required to maintain ecological integrity of a significant ecosystem.

Appendix A5

# APPENDIX A5: DEFINITION OF VEGETATION CONDITION SCALE FOR THE SOUTH WEST AND INTERZONE BOTANICAL PROVINCES

Vegetation condition ratings relate to vegetation structure, level of disturbance at each structural layer and the ability of the vegetation unit to regenerate (Table A5.1). Vegetation condition provides complementary information for assessing the significance of potential impacts.

**Table A5.1** Definition of Vegetation Condition Categories

**Note:** Adapted from Keighery (1994).

CATEGORY	DEFINITION
Pristine	Pristine or nearly so, no obvious sign of disturbance or damage caused by human activities since European settlement.
Excellent	Vegetation structure intact, disturbance affecting individual species, and weeds are non-aggressive species. Damage to trees caused by fire, the presence of non-aggressive weeds and occasional vehicle tracks.
Very Good	Vegetation structure altered obvious signs of disturbance.  For example, disturbance to vegetation structure caused by repeated fires, the presence of some more aggressive weeds, dieback, logging and grazing.
Good	Vegetation structure significantly altered by obvious signs of multiple disturbances. Retains basic vegetation structure or ability to regenerate it.  For example, disturbance to vegetation structure caused by very frequent fires, the presence of very aggressive weeds, partial clearing, dieback and grazing.
Degraded	Basic vegetation structure severely impacted by disturbance. Scope for regeneration but not to a state approaching good condition without intensive management.  For example, disturbance to vegetation structure caused by very frequent fires, the presence of very aggressive weeds at high density, partial clearing, dieback and grazing.
Completely Degraded	The structure of the vegetation is no longer intact and the area is completely or almost completely without native species. These areas are often described as 'parkland cleared' with the flora comprising weed or crop species with isolated native trees or shrubs.

Appendix A6 A10.

# APPENDIX A6: NVIS STRUCTURAL FORMATION TERMINOLOGY

**Note:** Adapted from ESCAVI (2003).

		,							
COVER CHARACTERISTICS									
Foliage cover*	70-100	30-70	10-30	<10	≈0	0-5	unknown		
Crown cover**	>80	50-80	20-50	0.25-20	<0.25	0-5	unknown		
% cover***	>80	50-80	20-50	0.25-20	<0.25	0-5	unknown		
Cover code	d	С	i	r	bi	bc	unknown		

GROWTH FORM	HEIGHT RANGES (m)		STRUCTURAL FORMATION CLASSES									
tree, palm	<10, 10- 30, >30	closed forest	open forest	woodland	open woodland	isolated trees	isolated clumps of trees	trees				
tree mallee	<3, <10, 10-30	closed mallee forest	open mallee forest	mallee woodland	open mallee woodland	isolated mallee trees	isolated clumps of mallee trees	mallee trees				
shrub, cycad, grass-tree, tree-fern	<1, 1-2, >2	closed shrubland	shrubland	open shrubland	sparse shrubland	isolated shrubs	isolated clumps of shrubs	shrubs				
mallee shrub	<3, <10, 10-30	closed mallee shrubland	mallee shrubland	open mallee shrubland	sparse mallee shrubland	isolated mallee shrubs	isolated clumps of mallee shrubs	mallee shrubs				
heath shrub	<1, 1-2, >2	closed heathland	heathland	open heathland	sparse heathland	isolated heath shrubs	isolated clumps of heath shrubs	heath shrubs				
chenopod shrub	<1, 1-2, >2	closed chenopod shrubland	chenopod shrubland	open chenopod shrubland	sparse chenopod shrubland	isolated chenopod shrubs	isolated clumps of chenopod shrubs	chenop od shrubs				
samphire shrub	<0.5, >0.5	closed samphire shrubland	samphire shrubland	open samphire shrubland	spare samphire shrubland	isolated samphire shrubs	isolated clumps of samphire shrubs	samphi re shrubs				
hummock grass	<2, >2	closed hummock grassland	hummock grassland	open hummock grassland	sparse hummock grassland	isolated hummock grasses	isolated clumps of hummock grasses	hummo ck grasses				
tussock grass	<0.5, >0.5	closed tussock grassland	tussock grassland	open tussock grassland	sparse tussock grassland	isolated tussock grassland	isolated clumps of tussock grasses	tussock grasses				
other grass	<0.5, >0.5	closed grassland	grassland	open grassland	sparse grassland	isolated grasses	isolated clumps of grasses	other grasses				
sedge	<0.5, >0.5	closed sedgeland	sedgeland	open sedgeland	sparse sedgeland	isolated sedges	isolated clumps of sedges	sedges				
rush	<0.5, >0.5	closed rushland	rushland	open rushland	sparse rushland	isolated rushes	isolated clumps of rushes	rushes				
forb	<0.5, >0.5	closed forbland	forbland	open forbland	sparse forbland	isolated forbs	isolated clumps of forbs	forbs				
fern	<1, 1-2, >2	closed fernland	fernland	open fernland	sparse fernland	isolated ferns	isolated clumps of ferns	ferns				
bryophyte	<0.5	closed bryophytelan d	bryophytelan d	open bryophytela nd	sparse bryophyteland	isolated bryophytes	isolated clumps of bryophytes	bryoph ytes				
lichen	<0.5	closed lichenland	lichenland	open lichenland	sparse lichenland	isolated lichens	isolated clumps of lichens	lichens				
vine	<10, 10- 30, >30	closed vineland	vineland	open vineland	sparse vineland	isolated vines	isolated clumps of vines	vines				
aquatic	0-0.5, <1	closed aquatic bed	aquatic bed	open aquatic bed	sparse aquatics	isolated aquatics	isolated clumps of aquatics	aquatic s				
seagrass	0-0.5, <1	closed seagrass bed	seagrass bed	open seagrass bed	sparse seagrasses	isolated seagrasses	isolated clumps of seagrasses	seagras ses				

Family	Species	SCC	FCC	EPBC	Nature map
Amaranthaceae	Ptilotus manglesii				Х
	Ptilotus stirlingii subsp. stirlingii				Х
Anarthriaceae	Hopkinsia anoectocolea	P3			х
7 ii lai tii ii laoodo	Lyginia imberbis				Х
Apiaceae	Eryngium pinnatifidum				Х
	Eryngium pinnatifidum subsp. pinnatifidum				Х
Araliaceae	Trachymene coerulea subsp. leucopetala				х
	Trachymene pilosa				Х
Asparagaceae	* Asparagus asparagoides			Х	
	Laxmannia sessiliflora subsp. drummondii				Х
	Thysanotus asper				Х
	Thysanotus rectantherus				Х
	Thysanotus spiniger				Х
Asphodelaceae	Bulbine semibarbata				х
Asteraceae	Gnephosis angianthoides				х
	Gnephosis tenuissima				х
	Myriocephalus occidentalis				х
	Myriocephalus oldfieldii				х
Boryaceae	Borya sphaerocephala				х
Campanulaceae	Lobelia rhytidosperma				х
Casuarinaceae	Allocasuarina humilis				х
Centrolepidaceae	Centrolepis alepyroides				х
	Centrolepis milleri	P3			х
	Centrolepis polygyna				х
Colchicaceae	Wurmbea tubulosa	Т	E	х	
Convolvulaceae	Convolvulus remotus				х
Cyperaceae	Chaetospora curvifolia				х
,	Lepidosperma scabrum				х
	Lepidosperma sp.				х
	Mesomelaena pseudostygia				X
	Morelotia microcarpa				х
	Schoenus grandiflorus				х

Family	Species	SCC	FCC	EPBC	Nature map
Cyperaceae	Schoenus odontocarpus				Х
(cont.)	Schoenus pleiostemoneus				Х
Dilleniaceae	Hibbertia acerosa				х
	Hibbertia hypericoides subsp. hypericoides				х
	Hibbertia racemosa				х
	Hibbertia robur				Х
Droseraceae	Drosera drummondii				х
	Drosera eneabba				х
	Drosera hirsuta				х
	Drosera magna				х
	Drosera spilos				х
Elaeocarpaceae	Tetratheca nephelioides	Т	CE	х	
Ericaceae	Andersonia heterophylla				x
Liteaceae	Brachyloma preissii				X
	Conostephium preissii				X
	Leucopogon inflexus				x
	Leucopogon prolatus				x
	Leucopogon sp. Northern ciliate (R. Davis 3393)				x
	Styphelia insularis				X
	Styphelia filifolia	P3			х
	Styphelia microdonta				х
	Styphelia obtecta	Т	Ε	х	х
	Styphelia planifolia				х
	Styphelia xerophylla				х
	Styphelia sp. Eneabba (N. Marchant s.n. PERTH 012917				х
Euphorbiaceae	Beyeria gardneri	P3			x
•	Monotaxis bracteata				х
	Stachystemon axillaris				х
Fabaceae	Acacia auronitens				х
	Acacia blakelyi				х
	Acacia fagonioides				х
	Acacia lasiocarpa var. lasiocarpa				х
	Acacia latipes subsp. latipes				х
	Acacia latipes subsp. licina	Р3			х
	Acacia saligna subsp. Wheatbelt (B.R. Maslin 8602)				х
	Acacia xanthina				х
	Cristonia stenophylla				х
	Daviesia divaricata subsp. divaricata				х
	Daviesia incrassata subsp. teres				Х
	Daviesia nudiflora subsp. hirtella			I	Х

Family	Species	SCC	FCC	EPBC	Nature map
Fabaceae (Continued)	Daviesia podophylla Daviesia speciosa Gastrolobium polystachyum Gompholobium tomentosum Jacksonia lehmannii Kennedia prostrata Leptosema aphyllum Mirbelia trichocalyx	Т	Е	х	x x x x x x
Gentianaceae	* Cicendia filiformis				х
Goodeniaceae	Dampiera spicigera Dampiera tephrea Goodenia corynocarpa Goodenia reinwardtii Lechenaultia floribunda Scaevola sericophylla	P2			X X X X X
Gyrostemonaceae	Gyrostemon ramulosus Gyrostemon subnudus Tersonia cyathiflora				X X X
Haemodoraceae	Anigozanthos pulcherrimus Conostylis aculeata subsp. breviflora Conostylis aurea Conostylis candicans subsp. candicans Conostylis canteriata Conostylis crassinerva subsp. absens Conostylis dielsii subsp. teres Conostylis micrantha Conostylis tomentosa Haemodorum spicatum Phlebocarya filifolia	T T	E E	x x	x x x x x x
Hemerocallidaceae	Johnsonia pubescens subsp. pubescens Tricoryne humilis				X X
Hypericaceae	Hypericum japonicum				х
Juncaginaceae	Triglochin protuberans Triglochin sp. A Flora of Australia (G.J. Keighery 2477)	Р3			x x
Lamiaceae	Hemiandra gardneri Quoya verbascina	Т	E	х	х
Loganiaceae	Orianthera spermacocea				х

Family	Species	SCC	FCC	EPBC	Nature map
Loranthaceae	Nuytsia floribunda				х
Malvaceae	Guichenotia intermedia				х
	Guichenotia ledifolia				Х
	Guichenotia macrantha				Х
	Guichenotia micrantha	D0			Х
	Guichenotia quasicalva	P2			Х
	Lasiopetalum biloculatum				Х
	Seringia hermanniifolia				Х
	Sida hookeriana				Х
Montiaceae	Calandrinia baccata				х
	Calandrinia calyptrata				х
	Calandrinia corrigioloides				х
	Calandrinia granulifera				Х
Myrtaceae	Beaufortia elegans				х
,	Calothamnus longissimus				х
	Calothamnus sanguineus				х
	Calothamnus torulosus				х
	Calytrix chrysantha	P4			х
	Calytrix cravenii				х
	Calytrix depressa				х
	Calytrix eneabbensis	P4			Х
	Calytrix sapphirina				х
	Calytrix strigosa				х
	Eremaea asterocarpa subsp. histoclada				Х
	Eremaea beaufortioides var. microphylla				Х
	Eremaea violacea subsp. raphiophylla				Х
	Eremaea x phoenicea				Х
	Eucalyptus crispata	T	V	Х	
	Eucalyptus decipiens				Х
	Eucalyptus erythrocorys				Х
	Eucalyptus flocktoniae		_		Х
	Eucalyptus leprophloia	Т	E	Х	
	Eucalyptus rudis				Х
	Eucalyptus todtiana	_	_		Х
	Eucalyptus x balanites	T T	E	Х	
	Eucalyptus x impensa	Т	Е	Х	
	Hypocalymma xanthopetalum				X
	Melaleuca concreta				X
	Melaleuca leuropoma				X
	Melaleuca ryeae Melaleuca systena				X
	Scholtzia laxiflora				X X
	Scholtzia trilocularis				X

Family	Species	scc	FCC	EPBC	Nature map
, <b>,</b>		S	ш.	Ш	Ra
Myrtaceae	Thryptomene hyporhytis				Х
(Continued)	Verticordia blepharophylla				х
	Verticordia densiflora var. cespitosa				х
	Verticordia densiflora var. densiflora				х
	Verticordia fragrans	P3			Х
	Verticordia grandis				х
	Verticordia luteola var. rosea	P1			Х
	Verticordia ovalifolia				Х
	Verticordia pennigera				Х
Orchidaceae	Caladenia crebra				х
	Paracaleana dixonii	Т	Е	х	х
	Thelymitra stellata	Т	Е	Х	
Phyllanthaceae	Poranthera asybosca	P1			х
Pittosporaceae	Billardiera coriacea				х
	Marianthus erubescens				х
Plantaginaceae	* Plantago coronopus subsp. commutata				х
Poaceae	* Cenchrus ciliaris			х	
	* Vulpia myuros				Х
Polygonaceae	Muehlenbeckia adpressa				х
Proteaceae	Adenanthos cygnorum subsp. cygnorum				х
	Banksia dallanneyi				х
	Banksia dallanneyi subsp. media				Х
	Banksia elegans	P4			Х
	Banksia hewardiana				Х
	Banksia hookeriana				Х
	Banksia incana				Х
	Banksia leptophylla				X
	Banksia leptophylla var. melletica				Х
	Banksia menziesii Banksia tridentata				X
	Conospermum crassinervium				X
	Conospermum crassinervium  Conospermum incurvum				X
	Conospermum unilaterale				X X
	Conospermum wycherleyi subsp. glabrum				X X
	Conospermum wycherleyi subsp. wycherleyi				X X
	Grevillea biternata				X X
	Grevillea candelabroides				X
	Grevillea erinacea	P3			X
	Grevillea exposita				x

Family	Species	SCC	FCC	EPBC	Nature map
Proteaceae	Grevillea shuttleworthiana subsp. canarina				Х
(Continued)	Grevillea umbellulata				х
	Hakea candolleana				х
	Hakea costata				х
	Hakea cygnus subsp. cygnus				х
	Hakea eneabba				х
	Hakea incrassata				Х
	Hakea lissocarpha				х
	Hakea marginata				Х
	Hakea polyanthema				х
	Hakea ruscifolia				х
	Petrophile brevifolia				х
	Petrophile drummondii				х
	Petrophile macrostachya				х
	Petrophile scabriuscula				х
	Stirlingia latifolia				х
	Synaphea oulopha	P3			х
Restionaceae	Chordifex sinuosus				х
	Desmocladus semiplanus				х
	Lepidobolus preissianus subsp. preissianus				Х
Selaginellaceae	Selaginella gracillima				х
Solanaceae	Anthocercis littorea				х
	* Lycium ferocissimum			Х	
Stylidiaceae	Levenhookia octomaculata				х
	Stylidium adpressum				Х
	Stylidium crossocephalum				Х
	Stylidium despectum				Х
	Stylidium dichotomum				Х
	Stylidium ecorne				Х
	Stylidium flagellum				Х
	Stylidium longitubum	P4			Х
	Stylidium purpureum				Х
	Stylidium repens				Х
	Stylidium torticarpum	P3			Х
	Stylidium udusicola				Х
	Stylidium sp.				Х
Thymelaeaceae	Pimelea angustifolia				х
	Pimelea rosea				Х
Xanthorrhoeaceae	Xanthorrhoea drummondii				Х

Species	Family	scc	FCC	Description and Habitat	Likelihood of Occurrence
Conostylis dielsii subsp. teres	Haemodoraceae	Т	Endangered	Habit:  Shortly rhizomatous, tufted perennial, grass-like or herb, 0.13-0.33 m high, leaves terete.  Flower colour:  Cream-yellow Flowering period (indicated in green):   J F M A M J J A S O N D  Survey (▲)  Soils:  White, grey or yellow sand, gravel. Low open woodland.  IBRA Distribution:  GES Florabase records:  24	Moderate
Conostylis micrantha	Haemodoraceae	Т	Endangered	Habit:  Rhizomatous, tufted perennial, grass-like or herb, 0.13-0.24 m high.  Flower colour:  yellow-cream/red  Flowering period (indicated in green):  J F M A M J J A S O N D  Survey (▲)  Soils:  White or grey sand. Sandplains.  IBRA Distribution:  AVW, GES  Florabase records:  22	Moderate
Daviesia speciosa	Fabaceae	Т	Endangered	Habit: Many-stemmed shrub, 0.3-0.8 m high. Flower colour: red Flowering period (indicated in green):   J F M A M J J A S O N D  Survey (▲)  Soils: Gravelly lateritic soils. Undulating plains, rises.  IBRA Distribution: AVW, GES Florabase records: 19	Low

Species	Family	scc	FCC	Description and Habitat	Likelihood of Occurrence
Eucalyptus crispata	Myrtaceae	Т	Vulnerable	Habit: (Mallee), 3-7 m high, bark rough on the trunk, in partly decorticated curls.  Flower colour: yellow-cream  Flowering period (indicated in green):    J F M A M J J A S O N D  Survey (▲)  Soils: Sand, loam with lateritic gravel. Lateritic breakaways.  IBRA Distribution: GES  Florabase records: 25	Low
Eucalyptus leprophloia	Myrtaceae	Т	Endangered	Habit: (Mallee), 2-5(-8) m high, bark rough loose & flaky to 1 m.  Flower colour: cream-white Flowering period (indicated in green):    J F M A M J J A S O N D	Low
Eucalyptus x balanites	Myrtaceae	Т	Endangered	Habit: (Mallee), to 5 m high, bark rough, flaky. Flower colour: white Flowering period (indicated in green):   JFMA AMJJA SOND  Survey (▲)  Soils: Sandy soils with lateritic gravel.  IBRA Distribution: GES, SWA Florabase records: 11	Low

Species	Family	scc	FCC	Description and Habitat	Likelihood of Occurrence
Eucalyptus x impensa	Myrtaceae	Т	Endangered	Habit: (Straggly mallee), to 1.5 m high, bark smooth. Flower colour: pink Flowering period (indicated in green):    J F M A M J J A S O N D	Low
				IBRA Distribution: GES Florabase records: 13	
Hemiandra gardneri	Lamiaceae	Т	Endangered	Habit: Prostrate, pungent shrub, 0.1-0.2 m high, to 1 m wide. red/pink-red Flowering period (indicated in green):   J F M A M J J A S O N D  Survey (▲)  Soils: Grey or yellow sand, clayey sand. Sandplains.  IBRA Distribution: AVW, GES Florabase records: 21	Moderate
Paracaleana dixonii	Orchidaceae	Т	Endangered	Habit: Tuberous, perennial, herb, 0.09-0.2 m high. Flower colour: yellow-brown Flowering period (indicated in green):   J F M A M J J A S O N D  Survey (▲)  Soils: Grey sand over granite IBRA Distribution: GES, SWA Florabase records: 20	Moderate

Species	Family	scc	FCC	Description and Habitat	Likelihood of Occurrence
Styphelia obtecta	Ericaceae	Т	Endangered	Habit: Erect shrub, 0.5-1.7 m high. cream-yellow Flowering period (indicated in green):    J F M A M J J A S O N D	Low
				Survey (▲) Soils: Grey sand.  IBRA Distribution: GES Florabase records: 19	
Tetratheca nephelioides	Elaeocarpaceae	Т	Critically Endangered	Habit: Caespitose, dwarf shrub, to 0.3 m high. Flower colour: purple Flowering period (indicated in green):    J F M A M J J A S O N D	Moderate
Thelymitra stellata	Orchidaceae	Т	Endangered	Habit: Tuberous, perennial, herb, 0.15-0.25 m high. Flower colour: yellow & brown Flowering period (indicated in green):    J   F   M   A   M   J   J   A   S   O   N   D	Low

Species	Family	scc	FCC	Description and Habitat	Likelihood of Occurrence
Wurmbea tubulosa	Colchicaceae	Т	Endangered	Habit: Cormous, perennial, herb, 0.01-0.03 m high Flower colour: white-pink Flowering period (indicated in green):   J F M A M J J A S O N D  Survey (▲)  Soils: Clay, loam. River banks, seasonally-wet places.  IBRA Distribution: AVW, GES	Low
Poranthera asybosca	Phyllanthaceae	P1	-	Florabase records: 19  Habit: Erect herb, 0.2-0.45 m high. Flower colour: pink-green Flowering period (indicated in green):  JFMAAMJJJASOND  Survey (A)  Soils: White sand over laterite.  IBRA Distribution: GES Florabase records: 1	High
<i>Verticordia luteola</i> var. <i>rosea</i>	Myrtaceae	P1	-	Habit: Slender shrub, 0.3-2 m high. Flower colour: pink/green-cream-brown Flowering period (indicated in green):   J F M A M J J A S O N D  Survey (▲)  Soils: White sand. Flats.  IBRA Distribution: GES Florabase records: 17	Moderate

Species	Family	scc	FCC	Description and Habitat		Likelihood of Occurrence
				Habit: Ascending to ending high.  Flower colour: blue  Flowering period (indicated in green):	erect perennial, herb or shrub, 0.3-0.6 m	
Dampiera tephrea	Dampiera tephrea Goodeniaceae	P2	-	Soils: Sand, gravelly	Survey (♠)	Low
				IBRA Distribution: GES, SWA Florabase records: 28		
Guichenotia quasicalva	Malvaceae	P2	-	Flower colour: blue-purple Flowering period (indicated in green):  J F M	A M J J A S O N D  Survey (A)  rer laterite. Drainage line.	Moderate
Acacia latipes subsp. licina	Fabaceae	P3	-	Flower colour: yellow Flowering period (indicated in green):  J F M	b, 0.4-1.2 m high.  A M J J A S O N D  Survey (A)  granitic soils. Limestone hills, sandplains.	Moderate

Species	Family	scc	FCC	Description and Habitat  Likelihood of Occurrence
				Habit: Shrub, 0.25-0.5 m high. Flower colour: yellow Flowering period (indicated in green):  J F M A M J J A S O N D
Beyeria gardneri	Beyeria gardneri Euphorbiaceae	P3	-	Survey (A)
				Soils: Yellow sand.  IBRA Distribution: AVW, GES, SWA, YAL  Florabase records: 37
Centrolepis milleri	Centrolepidaceae	P3	-	Habit: Annual, to 6 cm tall Flower colour: - Flowering period: - Flowering period (indicated in green): *Flowering period unknown    J F M A M J J A S O N D
Grevillea erinacea	Proteaceae	P3	-	Habit: Spindly, prickly, sparingly branched shrub, (0.3-) 0.6-1.8 m high.  Flower colour: green-white-cream  Flowering period (indicated in green):    J F M A M J J A S O N D

Species	Family	scc	FCC	Description and Habi	Ditat Likelihood of Occurrence
				Habit: Flower colour: Flowering period (indicated	Rhizomatous, tufted perennial, herb, 0.5-1 m high, to 1 m in diameter. brown ed in green):
					J F M A M J J A S O N D
Hopkinsia anoectocolea	Anarthriaceae	Р3	-		
				Soils:  IBRA Distribution: Florabase records:	Survey (▲) White or grey sand, often saline. Winter-wet depressions, floodplains, salt-lakes. AVW, GES, SWA 50
				Habit: Flower colour: Flowering period (indicated	Caespitose perennial, herb, 0.12-0.27 m high.  pink ed in green):
Stylidium torticarpum	Stylidium torticarpum Stylidiaceae	P3	-		J F M A M J J A S O N D  Low  Survey (A)
				Soils:  IBRA Distribution: Florabase records:	Sandy clay and clay loam over laterite. Adjacent to creeklines, depressions, and beneath breakaways.  AVW, GES, SWA  49

Species	Family	scc	FCC	Description and Habi	at Likelihood of Occurrence
				Habit:	Shrub, to 0.7 m high, to 0.9 m wide.
				Flower colour:	white, cream
			Flowering period (indicated	in green):	
					J F M A M J J A S O N D
Styphelia filifolia	Ericaceae	P3	_		Low
Stypnena mnona	Stypnella IIIIIOIIa Encateae	'			Survey (▲)
			Soils:	Sand, sandy soil. Swamp, seasonally wet area, drainage line, flat, slopes.	
				IBRA Distribution:	GES, SWA
				Florabase records:	37
				Habit:	Compact shrub, ca 0.2 m high.
				Flower colour:	yellow
				Flowering period (indicated	in green):
					J F M A M J J A S O N D
Synaphea oulopha	Proteaceae	P3	_		Low
eynapnea carepna	Trotodocac				Survey (▲)
			Soils:	Grey sand, gravelly loam, clay. Lateritic breakaways & rises.	
				IBRA Distribution:	GES
				Florabase records:	16

Species	Family	scc	FCC	Description and Habi	Description and Habitat											Likelihood of Occurrence					
				Habit:	Annual, h	erb,	0.03	-0.13	3 m ł	nigh.											
				Flower colour:	-																
				Flowering period (indicated	l in green):																
					J F	М	Α	М	J	J	Α	S	0	N	D						
Triglochin	Juncaginaceae	P3	_										<b>A</b>	<b>A</b>		Low					
protuberans	Juneaginaceae	13			L L								Su	rvey	<b>(\( \)</b>	LOW					
				Soils:	Red loam, grey mud over clay. Winter-wet sites, claypans, near salt lakes, margins of pools.								` ,								
				IBRA Distribution:	AVW, GES, MUR, YAL																
				Florabase records:	10																
				Habit:	Openly b	ranch	ned s	hrub	, 1-3	3 m h	igh.										
				Flower colour:	pink-whit	е															
				Flowering period (indicated	l in green):																
					J F	М	Α	М	J	J	Α	S	0	N	D						
Verticordia fragrans	Myrtaceae	P3	_										<b>A</b>	<b>A</b>		Moderate					
verticordia magrans	verticordia tragrans inspiraceae	'	_	Survey (▲)							<b>(\Lambda)</b>	Woderate									
				Soils:	white, grey or yellow sand, clay loam. Low-lying areas, sandplains.																
				IBRA Distribution:	GES																
				Florabase records:	30																

Species	Family	scc	FCC	Description and Habitat	Likelihood of Occurrence
Banksia elegans	Proteaceae	P4	-	Habit: Shrub (with fire-tolerant rootstock, often suckering), 1-4 m high.  Flower colour: yellow/green-yellow  Flowering period (indicated in green):   J F M A M J J A S O N D  Survey (▲)  Soils: Yellow, white or red sand. Sandplains, low consolidated dunes.  IBRA Distribution: AVW, GES  Florabase records: 44	High
Calytrix chrysantha	Myrtaceae	P4	-	Habit: Shrub, 0.3-1.3 m high. Flower colour: yellow Flowering period (indicated in green):     J F M A M J J A S O N D	High
Calytrix eneabbensis	Myrtaceae	P4	-	Habit: Shrub, 0.3-1 m high. Flower colour: purple & pink & yellow Flowering period (indicated in green):    J F M A M J J A S O N D	Moderate

Species	Family	scc	FCC	Description and Hab	Description and Habitat					Likelihood of Occurrence							
				Habit: Flower colour:	Erect annual (ephemeral), herb, 0.05-0.12 m high. pink												
			Flowering period (indicated in green):														
					J	F	М	Α	М	J	J	Α	S	0	N	D	
Stylidium longitubum	Stylidiaceae	P4	-											<b>A</b>	<b>A</b>		Low
														Su	rvey	<b>(\</b>	
				Soils:	oils: Sandy clay, clay. Seasonal wetlands												
				IBRA Distribution:	GES, JAF, SWA												
				Florabase records:	47												

APPENDIX D: LOCATION OF VEGETATION SURVEY QUADRATS ESTABLISHED AND MONITORED IN THE ARROWSMITH CENTRAL SURVEY AREA, 2018, 2019 AND 2021

CUARRAT	LOCATION (GI	DA94, Zone 50)	2010	2010	2024
QUADRAT	EASTING (mE)	NORTHING (mN)	2018	2019	2021
ARO1	322341	6717023	х		
AR01 AR02	323177	6717213	×		
AR02 AR03	322848	6717034	×		
AR04	322534	6716868	×		
AR05	322976	6716821	×		
AR06	323295	6717038	X		
AR07	323273	6716804	x		х
AR08	323198	6716600	X		X
AR09	323366	6716306	X		X
AR10	323722	6716428	X		X
AR11	323722	6716202	X		^
AR12	323667	6716048	X		
AR13	324090	6716009	X		
AR14	323846	6715830	x		
AR15	323040	6715560	X		
AR16	324273	6715814	x		
AR17	322250	6718245	x		
AR18	321605	6717857	×		
AR19	321968	6717520	×		
AR20	322272	6717692	x		
AR20 AR21	322576	6717865			
AR21 AR22	322646	6717225	X		
AR22 AR23	322979	6717467	X		
AR23 AR24	322979	6716652	X		v
AR24 AR25	323060	6716131	X		X
			X		Х
AR26	323550	6715585	X		
AR27 AR28	323671	6715356	X		.,
-	322290	6717549	X		Х
AR29	322428	6717746	Х		Х
AR30	321938	6718046	Х		
AR31	321816	6717679	Х		
AR32	322127	6717881	Х		
AR33	322440	6718084	Х		
AR34	322172	6717241	Х		
AR35	322448	6717436	Х		
AR36	322770	6717623	Х		Х
AR37	322895	6716397	Х		Х
AR38	323354	6715842	Х		
AR39	323906	6715060	Х		
AR40	324162	6715315	Х		
AR41	324427	6715616	Х		
AR141	321209	6718968		Х	
AR142	321681	6718934		Х	
AR143	322172	6719006		Х	
AR144	322631	6719004		Х	
AR145	323059	6718990		Х	
AR146	323547	6719034		Х	Х
AR147	324014	6719013		Х	
AR148	324545	6719020		Х	
AR149	324952	6719029		Х	
AR150	325584	6719046		Х	
AR151	326126	6719047		Х	
AR152	326143	6718537		Х	
AR153	325617	6718552		Х	х
AR154	325020	6718542		Х	Х
AR155	324543	6718516		Х	
AR156	324016	6718536		Х	
AR157	323596	6718507		Х	х
AR158	323076	6718505	I	х	

## APPENDIX D: LOCATION OF VEGETATION SURVEY QUADRATS ESTABLISHED AND MONITORED IN THE ARROWSMITH CENTRAL SURVEY AREA, 2018, 2019 AND 2021

	LOCATION (G	DA94, Zone 50)			
QUADRAT	EASTING (mE)	NORTHING (mN)	2018	2019	2021
AR159	322619	6718499		V	
AR160	322182	6718498		X X	
AR161	321676	6718474		X	
AR162	321155	6718487		X	
AR163	326109	6718057		X	
AR164	325641	6718015		x	
AR165	324976	6718013		x	
AR166	324567	6718014		х	
AR167	324005	6717999		х	
AR168	323502	6717944		х	Х
AR169	323005	6717997		х	Х
AR170	322752	6717947		х	Х
AR171	321431	6718014		х	
AR172	326174	6717564		х	
AR173	325661	6717518		х	Х
AR174	325031	6717546		х	Х
AR175	324585	6717536		х	Х
AR176	324035	6717500		Х	Х
AR177	323559	6717501		х	Х
AR178	323152	6717481		х	Х
AR179	326175	6717068		х	
AR180	325669	6717058		х	
AR181	325128	6717038		х	Х
AR182	324606	6717043		х	Х
AR183	324068	6717018		х	Х
AR184	323573	6716980		х	Х
AR185	326182	6716668		х	
AR186	325640	6716645		х	Х
AR187	325133	6716575		х	Х
AR188	324607	6716547		х	Х
AR189	324089	6716505		Х	Х
AR190	323780	6716670		х	Х
AR191	325654	6716333		х	Х
AR192	325145	6716247		х	Х
AR193	324563	6716220		Х	Х
AR194	324176	6716193		Х	Х
AR195	325188	6716011		Х	Х
AR196	324589	6715904		Х	Х
AR197	324617	6715683		Х	Х
AR198	324032	6714753		Х	Х
AR199	324234	6714515		х	Х
AR200	324473	6714207		Х	Х
AR201	324727	6713888		Х	Х
AR202	325006	6713555		х	Х
AR203	325267	6713232		х	Х
AR204	325466	6713000		Х	Х
AR205	325693	6712704		х	Х
AR206	325885	6712461		х	Х
AR207	326073	6712249		X	Х
AR208	328068	6718944		X	
AR209	328163	6718825		X	
AR210	328111	6718721		X	
AR211	327907	6718787		X	
AR212	327503	6718788		X	
AR213	327104	6718779		Х	
AR214	326761	6718782		Х	
AR215	326341	6718782		Х	
AR216	325901	6717885		X	Х
AR217	324626	6717812		Х	<u> </u>

Family	Species
Aizoaceae	Carpobrotus sp.
Amaranthaceae	Ptilotus manglesii Ptilotus polystachyus Ptilotus stirlingii subsp. stirlingii
Anarthriaceae	Hopkinsia anoectocolea (P3) Lyginia imberbis
Apiaceae	Actinotus leucocephalus Xanthosia fruticulosa Xanthosia huegelii
Araliaceae	Hydrocotyle alata Trachymene pilosa Araliaceae sp.
Asparagaceae	Laxmannia sessiliflora subsp. drummondii Lomandra collina Lomandra hastilis Lomandra sp. Thysanotus multiflorus Thysanotus rectantherus Thysanotus spiniger Thysanotus sp. Thysanotus sp. Thysanotus sp. Thysanotus sp. (Climbing)
Asteraceae	Blennospora drummondii Gnephosis drummondii Gnephosis tenuissima Hyalosperma cotula  * Hypochaeris glabra Panaetia lessonii Podotheca angustifolia Podotheca gnaphalioides Pogonolepis stricta Pterochaeta paniculata Siemssenia capillaris Siloxerus humifusus  * Ursinia anthemoides Waitzia acuminata var. acuminata Waitzia acuminata var. albicans
Boryaceae	<i>Borya sphaerocephala Borya</i> sp.
Campanulaceae	Isotoma hypocrateriformis Lobelia rhytidosperma * Wahlenbergia capensis Wahlenbergia gracilenta
Casuarinaceae	Allocasuarina campestris Allocasuarina humilis Allocasuarina microstachya Allocasuarina sp.
Celastraceae	Stackhousia monogyna Tripterococcus brunonis

Family	Species
Centrolepidaceae	Centrolepis pilosa Centrolepis polygyna
Colchicaceae	Burchardia congesta
Crassulaceae	Crassula colorata Crassula colorata var. colorata
Cyperaceae	Ammothryon grandiflorum Caustis dioica Chaetospora curvifolia Lepidosperma apricola sens. lat. Lepidosperma scabrum sens. lat. Lepidosperma squamatum sens. lat. Lepidosperma tenue sens. lat. Lepidosperma sp. Mesomelaena pseudostygia Mesomelaena tetragona Morelotia octandra Schoenus brevisetis Schoenus clandestinus Schoenus griffinianus (P4)
	Schoenus latitans Schoenus nanus Schoenus pleiostemoneus Schoenus sp.
Dasypogonaceae	Calectasia narragara
Dilleniaceae	Hibbertia acerosa Hibbertia aurea Hibbertia crassifolia Hibbertia hypericoides subsp. hypericoides Hibbertia spicata Hibbertia subvaginata Hibbertia sp.
Droseraceae	Drosera eneabba Drosera erythrorhiza Drosera sp. Drosera sp. (climbing)
Ecdeiocoleaceae	Ecdeiocolea monostachya Georgeantha hexandra
Ericaceae	Andersonia heterophylla Conostephium preissii Leucopogon inflexus Leucopogon oldfieldii Leucopogon prolatus Leucopogon sp. Northern ciliate (R. Davis 3393) Leucopogon sp. Lysinema pentapetalum Styphelia conostephioides Styphelia filifolia (P3) Styphelia insularis Styphelia microdonta

Note: \* denotes introduced species; T denotes threatened flora and P1-P4 denote priority flora species (DBCA 2019)

Family	Species
Ericaceae	Styphelia xerophylla
(cont.)	Styphelia sp.
	Ericaceae sp.
Euphorbiaceae	Monotaxis bracteata
	Monotaxis grandiflora
	Stachystemon axillaris
Fabaceae	Acacia blakelyi
	Acacia dilatata
	Acacia lasiocarpa
	Acacia latipes subsp. latipes
	Acacia pulchella
	Acacia spathylifolia
	Acacia spathulifolia Acacia stenoptera
	Acacia sp.
	Bossiaea eriocarpa
	Daviesia decurrens subsp. decurrens
	Daviesia divaricata subsp. divaricata
	Daviesia ?hakeoides
	Daviesia nudiflora
	Daviesia pedunculata
	Daviesia podophylla
	Daviesia triflora
	Gompholobium tomentosum Isotropis cuneifolia
	Isotropis sp.
	Jacksonia floribunda
	Jacksonia hakeoides
	Jacksonia ?nutans
	Jacksonia sp.
	Leptosema aphyllum
	Fabaceae sp.
Goodeniaceae	Dampiera carinata
	Dampiera lindleyi
	Dampiera oligophylla
	Dampiera spicigera
	Dampiera sp. Goodenia coerulea
	Goodenia pulchella
	Goodenia pulchella subsp. Coastal Plain A (M. Hislop 634)
	Goodenia reinwardtii
	Lechenaultia linarioides
	Scaevola canescens
	Scaevola phlebopetala
	Scaevola repens subsp. Northern Sandplains (R.J. Cranfield & P.J. Spencer 8445)
	Scaevola sericophylla Scaevola sp.
	<i>Scaevola</i> sp.
Gyrostemonaceae	Gyrostemon ?subnudus
Haemodoraceae	Anigozanthos humilis
	Conostylis aculeata
	Conostylis aculeata subsp. bromelioides
	Conostylis aurea
	Conostylis candicans subsp. calcicola

Family	Species
Haemodoraceae (cont.)	Conostylis candicans subsp. candicans Conostylis candicans subsp. procumbens Conostylis canteriata Conostylis resinosa Conostylis sp. Haemodorum spicatum
Haloragaceae	Gonocarpus pithyoides
Hemerocallidaceae	Arnocrinum preissii Corynotheca micrantha Dianella revoluta Johnsonia pubescens Johnsonia pubescens subsp. pubescens Tricoryne humilis Tricoryne sp.
Iridaceae	Patersonia occidentalis
Lamiaceae	Hemiandra sp. Eneabba (H. Demarz 3687) (P3) Quoya verbascina
Lauraceae	Cassytha flava Cassytha glabella forma bicallosa Cassytha pomiformis Cassytha sp.
Loganiaceae	Orianthera spermacocea Phyllangium divergens
Loranthaceae	Amyema miquelii Nuytsia floribunda
Malvaceae	Guichenotia macrantha Guichenotia micrantha Guichenotia sp. Lasiopetalum biloculatum
Montiaceae	Calandrinia eremaea Calandrinia sp.
Myrtaceae	Babingtonia camphorosmae Babingtonia grandiflora Beaufortia elegans Calothamnus quadrifidus subsp. angustifolius Calothamnus sanguineus Calytrix ?angulata Calytrix chrysantha (P4) Calytrix depressa Calytrix sapphirina Calytrix strigosa Calytrix sp. Darwinia sanguinea Darwinia speciosa Eremaea asterocarpa Eremaea beaufortioides var. beaufortioides Eremaea beaufortioides var. lachnosanthe

Note: \* denotes introduced species; T denotes threatened flora and P1-P4 denote priority flora species (DBCA 2019)

Family	Species
Myrtaceae	Eremaea beaufortioides var. microphylla
(cont.)	Eremaea ectadioclada
	Eremaea fimbriata
	Eremaea violacea subsp. violacea Eremaea sp.
	Eucalyptus todtiana
	Hypocalymma gardneri (P3)
	Leptospermum oligandrum
	Leptospermum spinescens
	Melaleuca acutifolia
	Melaleuca concreta Melaleuca lateritia
	Melaleuca leuropoma
	Melaleuca platycalyx
	Melaleuca rhaphiophylla
	Melaleuca ryeae
	Melaleuca trichophylla
	Melaleuca sp.
	Pileanthus filifolius Scholtzia laxiflora
	Verticordia densiflora var. densiflora
	Verticordia grandis
	Verticordia nobilis
	Verticordia ovalifolia
	Verticordia sp.
Olacaceae	Olax benthamiana
Orchidaceae	Caladenia sp.
	Orchidaceae sp.
Phyllanthaceae	Poranthera microphylla
Poaceae	* Aira caryophyllea
	Amphipogon turbinatus
	Austrostipa ?crinita
	Austrostipa elegantissima
	Austrostipa hemipogon Austrostipa macalpinei
	Austrostipa macaipinei Austrostipa sp.
	* Avellinia festucoides
	* Ehrharta calycina
	Neurachne alopecuroidea
	* Pentameris airoides
	Poa porphyroclados
	Rytidosperma caespitosum Poaceae sp.
Polygalaceae	Comesperma volubile
Primulaceae	* Lysimachia arvensis
Proteaceae	Adenanthos cygnorum
	Banksia attenuata Banksia candolleana
	Banksia elegans (P4)
	Banksia hookeriana
	Banksia leptophylla var. melletica

Note: \* denotes introduced species; T denotes threatened flora and P1-P4 denote priority flora species (DBCA 2019)

Family	Species
Proteaceae	Banksia menziesii
(cont.)	Banksia nivea
	Banksia prionotes
	Banksia sessilis
	Banksia shuttleworthiana
	Banksia sp. Conospermum triplinervium
	Conospermum unilaterale
	Grevillea eriostachya
	Grevillea leptopoda (P3)
	Grevillea ?umbellulata
	Hakea candolleana
	Hakea costata Hakea eneabba
	Hakea incrassata
	Hakea lissocarpha
	Hakea polyanthema
	Hakea prostrata
	Hakea psilorrhyncha
	Hakea ruscifolia Hakea trifurcata
	Persoonia rudis (P3)
	Petrophile brevifolia
	Petrophile drummondii
	Petrophile macrostachya
	Petrophile scabriuscula
	Stirlingia latifolia Synaphea spinulosa subsp. spinulosa
	Synaphea sp. Spinulosa subsp. spinulosa Synaphea sp.
	Xylomelum angustifolium
Restionaceae	Alexgeorgea nitens
	Chordifex sinuosus
	Desmocladus parthenicus
	Desmocladus semiplanus
	Lepidobolus preissianus subsp. preissianus Lepidobolus sp.
	Restionaceae sp.
Discourse	
Rhamnaceae	Cryptandra myriantha Cryptandra sp.
	Stenanthemum notiale subsp. notiale
Dukissas	
Rubiaceae	Opercularia vaginata
Rutaceae	Cyanothamnus ramosus subsp. anethifolius
Santalaceae	Santalum acuminatum
Sapindaceae	Dodonaea pinifolia
Stylidiaceae	Levenhookia octomaculata
	Levenhookia pusilla
	Levenhookia stipitata
	Stylidium adpressum Stylidium burbidgeanum
	Stylidium crossocephalum
	Stylidium dichotomum

Note: \* denotes introduced species; T denotes threatened flora and P1-P4 denote priority flora species (DBCA 2019)

Family	Species
Stylidiaceae (cont.)	Stylidium diuroides subsp. paucifoliatum Stylidium kalbarriense Stylidium maitlandianum Stylidium ponticulus Stylidium purpureum Stylidium repens Stylidium torticarpum (P3) Stylidium sp.
Thymelaeaceae	Pimelea angustifolia Pimelea leucantha Pimelea sp.
Xanthorrhoeaceae	Xanthorrhoea drummondii
Zamiaceae	Macrozamia fraseri

SPECIES	AR01	AR02	AR03	AR04	AR05	AR06	AR07	AR08	AR09	AR10	AR11	AR12	AR13	AR14	AR15	AR16	AR17	AR18	AR19	AR20	AR21	AR23	AR24	AR25	AR26	AR27	AR28	AR29	AR30	AR31	AR32	AR33	AR34	AR35	AR36	AR37	AR38	AR39	AR40
Acacia blakelyi	х		х	х								$\neg$	х		$\neg$			$\neg$	х	х	x x	СХ	х	Х	х		$\neg$		$\neg$	х	Х	х	х	х	Х		$\neg$		Х
Acacia dilatata			Х											- 1					- 1		х																Х		
Acacia lasiocarpa														- 1					- 1					Х												Х			
Acacia latipes subsp. latipes			х	х				х	х	Х	х	х	х	х			х	х	- 1		,	(				Х	Х		х	х		Х				Х		Х	Х
Acacia pulchella														х					- 1					Х	х	Х													Х
Acacia saligna														- 1					- 1								Х												
Acacia spathulifolia			х											- 1					- 1																				
Acacia stenoptera														- 1					- 1																				
Acacia sp.														- 1					- 1																				
Actinotus leucocephalus	Х						х							- 1					- 1	х	х						х	х											
Adenanthos cygnorum														- 1					- 1														х						
* Aira caryophyllea								х						- 1			х		- 1								х	х	х										
Alexgeorgea nitens		х	х		х	х				х				х	х				- 1		x   ;		х		х			х			х			х	х		х		
Allocasuarina campestris										х	х			- 1		х		х	- 1		x l					х													х
Allocasuarina humilis		х	х	х	х								х	- 1	х		х		х		,	( x			х					х		х							
Allocasuarina microstachya								х			х	х		- 1								.			l " l											х			
Allocasuarina sp.											"			I																									
Ammothryon grandiflorum														- 1					- 1																				
Amphipogon turbinatus		х			х	х	х		х	х				- 1		х			x I		,	,			х										х				
Amyema miquelii		^			^	^	^		^	^				- 1		^			^		'	`			^										^				
Angerna miquem Andersonia heterophylla														- 1	х				- 1																				
Anigozanthos humilis	х		х	x	х		х		х					- 1	x I		х	х	х			x		l x	х							х	х		х				Х
Arigozantrios ridinins Araliaceae sp.	^		^	^	^		^		^					- 1	^		^	^	^			^		^	^		v	x				^	^		^				^
Arnocrinum preissii														- 1					- 1								х	^						v					
Austrostipa ?crinita														- 1					- 1															Х					
Austrostipa elegantissima													x	- 1					- 1								,												
													^	- 1					- 1								Х												
Austrostina manalainai							,				.,	.		- 1					.		.,		١.,	l , l				.,	.,			.							.,
Austrostina macalpinei		Х		X			X	L.,			Х	Х		- 1					Х	Х	х	.	Х	Х				Х	Х			Х							Х
Austrostipa sp.		Х	Х	Х			Х	Х	Х	Х	Х	Х	Х	- 1			Х	х	- 1		,	X			х		Х		Х	Х	Х		Х	Х	Х	Х		Х	Х
* Avellinia festucoides							Х							- 1					- 1				Х	Х															
Babingtonia camphorosmae														- 1					- 1																				
Babingtonia grandiflora										Х				- 1					- 1							Х													
Banksia attenuata		Х			Х	Х				Х			Х	- 1	Х	Х	Х		- 1		,	( X		Х	Х	Х			Х	Х	Х	Х	Х	Х	Х		Х		
Banksia candolleana			Х				Х		Х					- 1					- 1													Х							
Banksia elegans (P4)														- 1					- 1																		Х		
Banksia hookeriana														- 1					- 1			Х																	
Banksia leptophylla var. melletica	Х		Х	Х	Х									- 1	Х			Х	Х	Х	х	Х	Х	Х						Х	Х	Х	Х		Х				
Banksia menziesii										Х				- 1					- 1														Х		Х		Х		
Banksia nivea	Х			Х	Х	Х			Х	Х		Х		Х		Х		Х	- 1		х			Х		Х										Х		Х	Х
Banksia prionotes														- 1	Х				- 1							Х			Х	Х	Х			Х					
Banksia sessilis														- 1					- 1																				
Banksia shuttleworthiana														- 1					- 1							Х												Х	
<i>Banksia</i> sp.														- 1					- 1																				
Beaufortia elegans											Х			х		х		х	х											Х			х					Х	
Blennospora drummondii														- 1				Х	- 1																				
Borya sphaerocephala								х						- 1					- 1																				
<i>Borya</i> sp.														- 1					- 1																				
Bossiaea eriocarpa														I																									
Burchardia congesta		х					х	х	х	х		х		х				х						х	х			х	х		х	х		х		х			
Caladenia sp.														I																									
Calandrinia eremaea														I					- 1								х												
Calandrinia sp.														I													х												
Calectasia narragara										х		- 1	- 1	- 1		- 1	- 1									l	- [		- 1		l	- 1	J		- 1				
Calothamnus quadrifidus subsp. angustifolius			х					х	х	x	х	х		х								х		х		х	х	х	х		х			х		х		х	Х
Calothamnus sanguineus	х	х	l ^`	ı	ı	1	ıl	· · ·	x	х			- 1	x	- 1	- 1	- 1	- 1	- 1	- 1	- 1	1 ^	1	x x	1 1		[	**						[	- 1		- 1	х	Х

SPECIES	AR01	AR02	AR03	AR04	AR05	AR06	AR07	AR08	AR09	AR10	AR11	AR12	AR13	AR14	AR15	AR16	AR17	AR18	AR19	AR20 AR21	AR22	AR23	AR24	AR25	AR26	AR28	AR 29	AR30	AR31	AR32	AR33	AR34	AR35	AR36	AR37	AR38	AR39
Calytrix ?angulata																																					$\Box$
Calytrix chrysantha (P4)				Х		Х	Х				- 1									Х		Х							Х					- 1			
Calytrix depressa							Х	Х			- 1											х						Х	Х					- 1	Х		
Calytrix sapphirina					Х					х	- 1										Х	1 1	Х	х								Х		Х		Х	
Calytrix strigosa	Х	Х	Х		х		ll				- 1	х					х			x I	х	1 1						Х	х	х	Х		Х	- 1			
Calytrix sp.							ll				- 1											1 1												- 1			
Carpobrotus sp.							ll				- 1											1 1												- 1			
			l				l l															l l			.									- 1			
Cassytha flava	Х	Х	Х		Х	Х	х	Х	Х	Х	Х	Х	Х	Х	Х				Х	х х	Х	Х	Х		X >	-								- 1	Х	Х	Х
Cassytha glabella forma bicallosa							ll	- 1			- 1											1 1							1 1					- 1			
Cassytha pomiformis							ll	- 1			- 1											1 1							1 1					- 1			
Cassytha sp.				Х			ll	- 1			- 1						х	х				1 1					х	Х	х	х	Х	Х	Х	х			
Caustis dioica				х			ll	- 1	х		х											1 1					l x		1 1					- 1	х		
	l	l		^			l l		^		^									- I	l	1 1	l l		Ι.		- 1		l l					- 1			
Centrolepis pilosa	Х	Х					Х	Х			- 1		Х					Х		Х		1 1	Х		)	: X			Х		Х	Х	Х	- 1	Х		
Centrolepis polygyna							ll				- 1						Х			Х		1 1												- 1			
Chaetospora curvifolia							ll				- 1											1 1		х										- 1			
Chordifex sinuosus					х	Х	ll	- 1	Х		х			х	х						х	1 1							1 1				х	- 1		Х	
Comesperma volubile							ll	- 1			- 1											1 1							1 1					- 1			
		١.,	١.,			.,	,	.,	.,	.,	- 1		, l	.		.	.,	.		.,   .,		1 1			Ι.	.		l ,,	,	, I	.,		.,	- 1	.,		.,
Conospermum triplinervium	Х	Х	Х	Х		Х	Х	Х	Х	Х	- 1		Х	Х		Х	Х	Х		х х	Х	1 1			>	·		Х	Х	Х	Х		Х	- 1	Х		Х
Conospermum unilaterale							ll				- 1											1 1			Х									- 1			
Conostephium preissii							ll	- 1			- 1					Х						1 1							1 1					- 1			
Conostylis aculeata							ll	- 1			- 1											1 1					х		1 1					- 1			
Conostylis aculeata subsp. bromelioides							ll	- 1			- 1									l x		1 1							1 1					- 1			
						.,	,	.,	.,	.,	- 1		, l	.	.	.				^		,			.,   ,	.			1 1					- 1	.,		
Conostylis aurea	Х				Х	Х	Х	Х	Х	Х	- 1		Х	Х	Х	х					Х	Х	Х		x >	·			1 1					- 1	Х		
Conostylis candicans subsp. calcicola		Х		Х	Х		ll	- 1			- 1				Х							1 1		х				Х	Х		Х	Х	Х	Х			
Conostylis candicans subsp. candicans							ll				- 1											1 1												- 1			
Conostylis candicans subsp. procumbens	х					Х	ll				- 1						х		х	x	х	1 1				Х								- 1			
Conostylis canteriata							ll				- 1											1 1												- 1			
			х				,	v. I			x I						, l	,				1 1						<b>.</b> .	,	, l	. v	.,	.,		, l		
Conostylis resinosa			X				Х	Х			×						Х	х				1 1						Х	Х	Х	Х	Х	Х	Х	Х		
Conostylis sp.							ll	- 1			- 1											1 1							1 1					- 1			
Corynotheca micrantha							ll	- 1			- 1											1 1							1 1					- 1			
Crassula colorata		Х					ll	- 1			- 1								х			1 1			х	Х	l x		1 1			Х		- 1			
Crassula colorata var. colorata							ll	- 1			- 1											1 1				x			1 1					- 1			
							,	- 1			- 1											1 1		.,		^			1 1					- 1			
Cryptandra myriantha							Х	- 1			- 1											1 1		Х					1 1					- 1			
<i>Cryptandra</i> sp.							ll	- 1			- 1											Х							1 1					- 1			
Cyanothamnus ramosus subsp. anethifolius	Х	Х		Х			х	х			- 1		Х				Х		Х	х	Х	1 1		х	х				1 1					- 1		Х	
Dampiera carinata							ll	- 1			- 1											1 1							1 1					- 1			
Dampiera lindleyi							ll	- 1			- 1			х								1 1							1 1					- 1			
							ll				- 1			^								1 1												- 1			
Dampiera oligophylla							ll	Х		Х	- 1											1 1							1 1					- 1			
Dampiera spicigera					Х	Х	ll	х	Х	х	- 1											1 1						Х						- 1	Х		
<i>Dampiera</i> sp.							ll	- 1			- 1									х 🛮 х		1 1	х						1 1					- 1			
Darwinia sanguinea							ll				- 1											1 1												- 1			
Darwinia speciosa							ll	- 1			- 1											1 1							1 1					- 1			
							ll				- 1											1 1												- 1			
Daviesia decurrens subsp. decurrens							ll	- 1			- 1											1 1							1 1					- 1			
Daviesia divaricata subsp. divaricata		Х	1		Х	Х	ll	Х	Х		Х		- 1		х	Х	х					1 1	Х	Х				Х	Х	Х	Х			- 1	Х		Х
Daviesia ?hakeoides							ll	- 1			- 1											1 1							1 1					- 1			
Daviesia nudiflora			1			х	ll	- 1	х	х	х	х	- 1		х	х	х				х	1 1							l 1					- 1	х		х
						^	ll	- 1	^ I	^	^	^			^	^	^ I				1 ^	1 1							1 1					- 1	^		^
Daviesia pedunculata			1				ll	- 1			- 1		- 1		- 1							1 1							l 1					- 1			
Daviesia podophylla							ll	- 1	Х	Х	- 1	Х			Х							1 1			Х				1 1					- 1		Х	
Daviesia triflora		Х	Х	1	Х	Х		х		I	-		х	х	х	х	х			- 1	Х				x >	: [	1			х	Х	Х	х	х		Х	- 1
Desmocladus parthenicus			1				ll	- 1			- 1		- 1		- 1							1 1		х					l 1					- 1			
•		1	1	1	,					I	- [		- 1		, l	,						1 1			,									, I	- 1		- 1
Desmocladus semiplanus		1	1	1	Х					I	-		- 1		Х	х				Х					х		1							Х			- 1
Dianella revoluta		1	1	1				J	- 1	I	Х	- 1	- 1				Х			- 1							1				l	I	1	- 1	- 1		1
Dodonaea pinifolia		1	1	1						I	-		- 1							- 1							Х							- 1			- 1
Drosera eneabba	х	х	1	1	х	х			х	х	-		- 1		х	х	х			x				х	)			1	х	х	х		- 1	х		х	- 1

SPECIES	AR01	AR02	AR03	AR04	AR05	AR06	AR07	AR08	AR09	AR10	AR11	AR12	AR13	AR14	AR15	AR16	AR17	AR18	AR19	AR20	AR21	AR23	AR24	AR25	AR26	AR27	AR28	AR29	AR30	AR31	AR32	AR33	AR34	AR35	AR36	AR37	AR38	AR39	AR40
Drosera sp.	Х				П				一	T	$\neg$	T	一	┪	┪	$\neg$	Х								П				$\neg$	$\neg$									
Drosera sp. (climbing)							Х			Х							Х					Х		Х		Х										Х			
Ecdeiocolea monostachya	Х	Х	Х			Х		Х	Х	х	Х	Х		Х										Х		Х			Х		Х	Х		Х		Х		Х	
* Ehrharta calycina																																							
Eremaea asterocarpa																			Х																				
Eremaea atala																																							
Eremaea beaufortioides var. beaufortioides		х	х	х	х		х		х		х		х		х	х	х		х	х	x x		х	х	х	х			х	х	х	Х	х	х		х	х	х	Х
Eremaea beaufortioides var. lachnosanthe																																							
Eremaea beaufortioides var. microphylla																																							
Eremaea ectadioclada		х			х				х	х			х		х	х	х				,				х							х	х		х		х		х
Eremaea fimbriata		l ^			^				^	^			^			^					'	`			^							^	^				^		
Eremaea violacea subsp. violacea	х		х			х	х	х	х		х				х	х	х				,	,			х	х			х	х					х	х	х		х
Eremaea sp.	^		^			^	^	^	^		^				^	^	^				'	`			^	^			^	^					^	^	^		Λ.
Ericaceae sp.																																							
Eucalyptus todtiana	, I	l ,				v	v	V	v I	, I	v I		v I				v		v		, l				,	x				v		v	v						v
	Х	Х				Х	Х	Х	Х	Х	х		Х				Х	-	Х		X		Х		Х	^				Х		Х	Х						Х
Fabaceae sp.						I	J										l	I			Х		1				J	J		J	l		J	J					
Georgeantha hexandra																																							
Gnephosis drummondii																																							
Gnephosis tenuissima						Х	Х					Х						Х										Х								Х			
Gompholobium tomentosum										Х			Х				Х					Х			Х	Х													Х
Gonocarpus pithyoides																							Х																
Goodenia coerulea							Х	Х																															
Goodenia pulchella																																							
Goodenia pulchella subsp. Coastal Plain A (M. Hislop	634)																										Х	Х											
Goodenia reinwardtii																		Х		Х		Х		Х							Х								
Grevillea eriostachya						Х																																	
Grevillea leptopoda (P4)																																							
Grevillea ?umbellulata																												Х											
Guichenotia macrantha																																							
Guichenotia micrantha																																							
Guichenotia sp.																																							
Gyrostemon ?subnudus									х																														
Haemodorum spicatum									^																										х				
Hakea candolleana						х					х																							х				х	
Hakea costata						^					^											l x				х								^				^	
Hakea eneabba																						^				x													
Hakea incrassata								х				х														^										х			
Hakea lissocarpha								^				- 1																								^			
	, l					.	,		,	,		X	,	, l	,	,	.	V	, l	,	Ι,	,		, l		, l			,		v	, l		.,		, l		,	<b>V</b>
Hakea polyanthema	Х		Х	Х	Х	Х	Х		х	Х	х	Х	Х	Х	х	х	Х	Х	Х	Х	,	`		Х		Х			Х		Х	Х		Х	Х	Х		Х	Х
Hakea prostrata																							۱															Х	
Hakea psilorrhyncha																Х							Х			Х				Х									
Hakea ruscifolia																																							
Hakea trifurcata																																							
Hemiandra sp. Eneabba (H. Demarz 3687) (P3)															Х						)	(	Х		х										Х				
Hibbertia acerosa				Х			Х																1	Х															
Hibbertia aurea		l		l			- 1									- 1		I					1				- 1	- 1		- 1									
Hibbertia crassifolia			Х		Х	Х			Х	х					х	Х	Х	-					1	Х	х				х						Х	Х			Х
Hibbertia hypericoides subsp. hypericoides		Х		l		х	х	х	х	х	х	х	х	х	х	х	х	х	Х				1	х		х	- 1	- 1	х	Х		Х	х		Х	Х		Х	Х
Hibbertia spicata	х									х							I	х				х	1	х															
Hibbertia subvaginata																	I	-	х		)		х		х										Х				
Hibbertia sp.																	I	-					1																
Hopkinsia anoectocolea (P3)						I	J										l	I					1				х	х		J	l		J	J					
Hyalosperma cotula						х	х	х	х								I	-		х		х	1	х			х	х								х			
Hydrocotyle alata		l		l			-	·								- 1		I				1 ^	1					x		- 1						^			
Hypocalymma gardneri (P3)	I	I	1	l	ıl			- 1	- 1			- 1		- 1	- 1	- 1	- 1				- 1	- 1	1	1	1 1	- 1		^	- 1	- 1			- 1						

SPECIES	AR01	AR02	AR03	AR04	AR05	AR06	AR07	AR08	AR09	AR10	AR11	AR12	AR13	AR14	AR15	AR16	AR17	AR18	AR19	AR20 AR21	AR22	AR23	AR24	AR25	AR26	AR27	AR28	AR 29	AR30	ARS	AR32	AR33	AR34	AR35	AR36	AR37	AR 38	AR39
Hypochaeris glabra																										1	x 2	х			1						寸	
Isotoma hypocrateriformis			Х			Х	Х	Х	Х		- 1	х					х	Х			1	Х		х			x 2	x   :	х х	ĸ		х		Х	- 1	Х		Х
Isotropis cuneifolia	Х		Х	Х		Х	Х	Х	Х	Х	Х		Х				х	Х		х 🛮 х	1	Х	Х	х	х	Х			х		Х				- 1	Х	Х	Х
Isotropis sp.											- 1										1	1													- 1			
Jacksonia ?nutans									х		- 1										1	1		х		х									- 1			
Jacksonia floribunda									- 1		- 1									- 1	1	1			- 1													
Jacksonia hakeoides	х	х	х	х		х		х	х	х	х			х	х	х		х	х	x   x	Х	1			х		x   ;	x	l x	ĸ l	х	х	х	х	х	х	х	
Jacksonia sp.	"	"	"	"																.	1	1					·					.	·	.				
Johnsonia pubescens									х		- 1									- 1	1	1			- 1										х			
Johnsonia pubescens subsp. pubescens					х				^		- 1				х						1	x													^			
					^				- 1		- 1				^					- 1	1	^			- 1													
Lasiopetalum biloculatum									- 1		- 1									- 1	1	1			- 1													
Laxmannia sessiliflora subsp. drummondii	Х						Х		Х	Х	- 1					Х		Х		х   х	1	Х		Х	- 1				X	K	Х	Х				Х		
Lechenaultia linarioides									- 1		- 1									- 1	1	1			- 1													
Lepidobolus preissianus subsp. preissianus	Х					Х	Х	Х	Х	Х	Х	Х					Х	Х		x	Х	Х		Х	- 1	Х			x						Х		Х	Χ
Lepidobolus sp.		Х	Х	Х				Х	- 1		- 1									- 1	1	1			- 1						Х	Х		Х		Х		
Lepidosperma apricola sens. lat.									- 1		- 1									- 1	1	1			- 1										х			
Lepidosperma scabrum sens. lat.									- 1		- 1			х						- 1	1	1			- 1													
Lepidosperma squamatum sens. lat.									- 1		- 1									- 1	1	1			- 1													
Lepidosperma tenue sens. lat.			х						- 1		- 1		х				х			- 1	1	1			- 1		х		l <sub>v</sub>	ĸ l		х						
<i>Lepidosperma</i> sp.			^				х	х	- 1		х		x I				^			- 1	1	1			- 1		^		- I ^	`		^						
							^	^	- 1		^		^							- 1	1	1			- 1		Ι.	,										
Leptosema aphyllum		l	l		l																1	1						Х										
Leptospermum oligandrum		Х	Х		Х	Х		Х	Х	Х	Х	Х		Х	Х	Х				- 1	1	1				Х	- 1 '	х		- 1	Х				Х	Х	Х	Χ
Leptospermum spinescens		Х	Х		Х	Х	Х		Х		- 1	Х		Х	Х					- 1	1	1	Х	Х		Х					Х		Х					Х
Leucopogon inflexus					Х		Х		- 1		Х					Х	Х			- 1	1	1		Х	х	Х									Х			Х
Leucopogon oldfieldii									- 1		- 1									- 1	1	1			- 1													
Leucopogon prolatus									- 1		- 1									- 1	1	1			- 1													
Leucopogon sp. Northern ciliate (R. Davis 3393)	х				Х	х			- 1		- 1					х			х	- 1	х	1		х	- 1	х										х		
Leucopogon sp.						х			х		- 1									- 1	1	1	х		- 1													
Levenhookia octomaculata							х	х	х		- 1									- 1	1	1		х	- 1		Ι,	x								х		
Levenhookia pusilla		х				х	^	x	^	х	- 1						х			- 1	1	х		x	- 1	х	- 1 1	- 1	x							^		
	l ,,						,	- 1	,		, l	.	,	,					,	,   ,	1			- 1	- 1	- 1	Ι,					,		,	- 1			
Levenhookia stipitata	Х	Х	Х	Х		Х	Х	Х	Х	Х	Х	Х	х	Х			х		Х	x   x		Х		Х	- 1	Х	- 1	- 1	х			Х		Х				Χ
Lobelia rhytidosperma			Х			Х	Х	Х	Х		Х						Х			Х	1	1		Х	- 1		Х		х			Х				Х		
Lomandra collina									- 1		- 1									- 1	1	1			- 1													
Lomandra hastilis		Х			Х				- 1		- 1		Х							- 1	1	1	Х		Х													
Lomandra sp.									- 1		- 1									- 1	1	1			- 1													
Lyginia imberbis		Х			Х			х	Х	Х	- 1									х	1	1			- 1							х		Х		Х		
Lysimachia arvensis											- 1										1	1					x z	x							- 1			
Lysinema pentapetalum										х	- 1				х	х	х				1	1		x		x I									х			
Macrozamia fraseri	х		х							^	- 1				^ l	^	^		v I		1	1		^		^ I			l v	,	х		х		^ l			
Melaleuca acutifolia	^		^								- 1								^		1	1							^	`	^		^		- 1			
											- 1										1	1					Ι.	,							- 1			
Melaleuca concreta											- 1									- 1	1	1			- 1			x										
Melaleuca lateritia											- 1										1	1					X	x							- 1			
Melaleuca leuropoma	Х	Х	Х	Х	Х	Х	Х	Х	Х	Х	Х	Х	Х	Х	х	х	х	х	Х	х	х	Х	х	Х	х	Х			х х	K	Х	Х	х	Х	Х	Х	Х	Х
Melaleuca platycalyx											- 1									- 1	1	1			- 1													
Melaleuca rhaphiophylla											- 1									- 1	1	1			- 1		х											
Melaleuca ryeae											- 1									- 1	1	1			- 1													
Melaleuca trichophylla											- 1			х						- 1	1	1		х	- 1													
<i>Melaleuca</i> sp.											- 1									- 1	1	1			- 1													
Mesomelaena pseudostygia	l x	l x	l x	l x	,	х	х	х	х	Ţ	х	, I	Ţ		- 1	х	x	х	x	x	х	x		x I	х	<sub>x</sub>		- [ .	x   x		x	, I	х	, I	νI	νI	х	
	X	×	×	×	Х	^	^	^	^	Х	^	Х	х		- 1	^	^	^	^	^	×	×		^	^	^		-   '	^   X	`	^	Х	^	Х	Х	Х	^	
Mesomelaena tetragona	1	1	1	1					- 1		-				- 1					- [		1															- 1	
Monotaxis bracteata	1	1	1	1					- 1		-				- 1					- [		1															- 1	
Monotaxis grandiflora	1	Х	1	1		Х		Х	Х		Х	Х	- 1									1				х	- 1		Х	ĸ	- 1	х					- 1	
Morelotia octandra	1	1	1	1			I		- 1		- 1	- 1		- 1								1															J	
Neurachne alopecuroidea	Х	1	х	х	х	х	х	х	х	Х	- 1	J	х	х	- 1	х	х	х	х	х 🛮 х	Х	х	х	х		х			Х	ĸ	х	х	х	х	х	х	- 1	Х
Nuytsia floribunda	1	1	1	1	1	ıl	ı I				- 1	- 1	- 1	- 1	- 1	- 1	- 1		- 1	- 1	1	1	ıl			- 1	- 1	- 1	- 1	- 1	- 1	- 1	- 1		- 1		ı	

SPECIES	AR01	AR02	AR03	AR04	AR05	AR06	AR07	AR08	AR09	AR10	AR11	AR12	AR13	AR14	AR15	AR16	AR17	AR18	AR19	AR20	AR21	AR22	AR23	AR24 AR25	AR26	AR27	AR28	AR29	AR30	AR31	AR32	AR33	AR34	AR35	AR36	AR37	AR38	AR39	AR40
Olax benthamiana																																							
Opercularia vaginata						х	Х	Х		Х	Х	х	х							- 1				- 1	х			х								Х			
Orchidaceae sp.														х						- 1																			
Orianthera spermacocea											х			х						- 1																			
Panaetia lessonii	х						х													- 1	х						х												
Patersonia occidentalis																				- 1							х	х											
* Pentameris airoides																				- 1								1											
Persoonia rudis (P3)																				- 1								1											
Petrophile brevifolia		х	Х			х	х	Х	х	Х	х	х		х	х	х	х			- 1	х			х	Х				Х		Х	х				х		Х	х
Petrophile drummondii					х										х					- 1		х						l											
Petrophile macrostachya	Х	х	Х		Х	Х		Х	Х	Х	х		х		х	х	х	х		х		х		х х		Х				х	Х	х	Х		Х	Х			х
Petrophile scabriuscula																		х		- 1				х															
Phyllangium divergens					х								х							- 1				х х	Х			х											
Pileanthus filifolius	х	х	Х		х	Х	х	Х	Х	Х	х	х	х		х		х			х		х		х х	х			l	Х	х	Х	х	х	х	х	х	х		х
Pimelea angustifolia			х		х			х		Х	х	х	х				х			- 1					х	Х		1								х			
Pimelea leucantha																				- 1																			
Pimelea sp.																				- 1								1											
Poa porphyroclados							х													- 1								1											
Poaceae sp.																				- 1																			
Podotheca angustifolia																				- 1																			
Podotheca gnaphalioides	х						х				х	х	х				х	х	х	- 1	х	х		x			х		х	х		х	х						
Pogonolepis stricta																				- 1								1											
Poranthera microphylla		х	Х								х		х				х			х	х	х	x I					l	х	х	х								
Pterochaeta paniculata								х				х					х			- 1									х		х			х		х			
Ptilotus manglesii																				- 1	x I							x											
Ptilotus polystachyus																				- 1							х												
Ptilotus stirlingii subsp. stirlingii																				- 1							'												
Quoya verbascina																				- 1								l											
Restionaceae sp.																				- 1								x											
Rytidosperma caespitosum							х													- 1								''											
Santalum acuminatum																				- 1																			
Scaevola canescens						х			х	х				х	х					- 1				х		l x		l											
Scaevola phlebopetala						^			~	^					^					- 1				^		^					х			х				х	
Scaevola repens subsp. Northern Sandplains (R.J. Crai	nfiel	x	х					х			х	х					х	х		- 1		х							х	х	Х	х	х	х		х		Х	х
Scaevola sericophylla		^	^					^			l ^	^					^	^		- 1		^						l	^	l ^	^	_ ^	^	^		^		, ^ l	^
Scaevola sp.								х	х	х										- 1																			
Schoenus brevisetis							х	x	^	^										- 1								l								х			
Schoenus clandestinus	х					х	x	х	х				х	х				х		- 1			x	l x		х		1				х		х		x			
Schoenus griffinianus (P4)	^					^	^	^	^				^	^				^		- 1			^	^		^						_ ^		_ ^		^			
Schoenus latitans		х	х				х	х			х	х								- 1																х			
Schoenus nanus	х	^	Х	х		х	x	^		Х	x	x	х	х			х	х	х	х	х		x	х		x		1	х	х		х				x		х	
Schoenus pleiostemoneus	^		^	^		^	^		х	Х	^	^	^	^			x	^	^	^			x	X		X			_ ^	_ ^		_ ^			х	^		^	
Schoenus sp.									^	^							^			- 1	^	^	^	^		^					х				^				
Scholtzia laxiflora	х	x	х	х	х	х	х			х		х	х	х	х	х	х			х					l x	l x					X	х	х	х		х		х	
Siemssenia capillaris	^	^	^	^	^	^	^			^		^	^	^	^	_ ^	^			^					1 ^	^	х	x			^	_ ^	_ ^	^		^		^	
Siloxerus humifusus	I																			l	x I						X	l ^										, [	
Stachystemon axillaris	I																				^						*											, J	
Stackhousia monogyna	I			v			,													l																		, [	
	I			Х			X			v	L									J										,	v					,		ı l	
Stenanthemum notiale subsp. notiale	I				,	Х	Х			X	Х		Х			,,	Х			Ţ									Х	Х	X	Х	,		,	Х	,	, [	
Stirlingia latifolia		X			Х					X					Х	Х				Х				х	Х						Х		Х		Х		Х		
Stylidium adpressum	Х	Х	Х			Х	Х	Х		Х							Х			х		Х							Х			Х						Х	
Stylidium burbidgeanum	I													_ l						J																		ı l	
Stylidium crossocephalum	I					Х			Х	Х			Х	х	Х					l						Х						Х			Х			, [	Х
Stylidium dichotomum	I																																					, J	
Stylidium diuroides subsp. paucifoliatum																																							

SPECIES	AR01	AR02	AR03	AR04	AROS	AR06	AR07	AR08	AR09	AR10	AR11	AR12	AR13	AR14	AR15	AR16	AR17	AR18	AR 19	AR20	AR21	AR22	AR23	AR24	AR25	AR26	AR27	AR28	AR29	AR30	AR31	AR32	AR33	AR34	AR35	AR36	AR37	AR38	AR39	AR40
	₹			₹	₹		₹	₹	-				A	A	A	₹			A		₹	₹	₹	Ā				₹	₹	₹			A	₹		Ā	A		Ā	
Stylidium kalbarriense Stylidium maitlandianum		Х	Х			Х			X	Х	Х	Х		х			Х	Х		Х					Х	Х	Х				Х	Х			Х			Х		х
Stylidium ponticulus									^				l	^																										
Stylidium purpureum	х	х				х	х		х					l			х								х	х				х	х		х		х	х	х			
Stylidium repens				х	х	х	х		х	х	х	х	l	х	х	х	х	х	х	х			х	х	х	х	х				х	х		х		х	х	х	х	х
Stylidium torticarpum (P3)														l												- 1														.
Stylidium sp.													l	l												- 1										Х				.
Styphelia conostephioides													l	l										х		- 1														.
Styphelia filifolia (P3)														l												- 1														
Styphelia insularis														l												- 1														
Styphelia microdonta			Х						Х	Х				l												- 1											Х			
Styphelia planifolia													l	l												- 1													Х	
Styphelia xerophylla					Х								Х	l	Х		Х		Х	Х		Х		Х		Х	Х				Х		Х	Х		Х	Х	Х		
Styphelia sp.														l												- 1														
Synaphea spinulosa subsp. spinulosa			Х		Х	Х								l											Х	- 1				Х	Х			Х			Х			
Synaphea sp.										l				l												- 1														.
Thysanotus multiflorus										Х			۱	۱		۱	۱									- 1						١١								
Thysanotus rectantherus Thysanotus spiniger						X X		l ,,	,	х	,		Х	Х		Х	Х					Х				- 1					Х	Х	Х	Х		Х	X X			.
Thysanotus spirilger Thysanotus sp.						*	Х	Х	Х	×	Х	Х		l												- 1				х	Х						X			.
Thysanotus sp. (Climbing)							х	х	х					l			х				х			х	х	- 1			х	^	^						х			.
Trachymene pilosa	х	x	х	х			x	^	x			х	l <sub>x</sub>	l			x	х	х	х	x	х		x	x	х		х	x	x	х			х			x			х
Tricoryne humilis	_ ^	^	^	^	х		_ ^		x	х		^	^	l			^	^	_ ^	^	^	^		^	^	^		^	^	^	^			^			x			. ^ I
Tricoryne sp.					<u> </u>				^	^				l												- 1											^			
Tripterococcus brunonis														l											х	- 1														
* Ursinia anthemoides	х			х			х						х	l				х	х		х					- 1		х	х		х			х						х
Verticordia densiflora var. densiflora	х		х		х		х		х	х	х	х	х	х	х	х	х	х		х	х			х		х	х			х	х	х	х	х	х		х		х	х
Verticordia grandis		х			х	х		х	х	х			х	l	х	х	х					х				- 1	х			х		х	х	х		Х				х
Verticordia nobilis									х				l	l											х	- 1														
Verticordia ovalifolia														l												х												Х		.
Verticordia sp.														l												- 1														
* Wahlenbergia capensis	Х	Х											Х	l					х							- 1														
Wahlenbergia gracilenta		Х		Х			Х							l										Х		Х								Х						
Waitzia acuminata var. acuminata									1	1			1	1																										. [
Waitzia acuminata var. albicans		Х		Х			Х	Х	1	1	Х	Х	1	1				Х	Х						Х			Х	Х		Х						Х			Х
Xanthorrhoea drummondii		Х	Х					х				Х	l	l			Х		Х								Х		Х		Х		Х	Х						, [
Xanthosia fruticulosa				Х					1	1	Х	Х	1	1																										. [
Xanthosia huegelii					Х		X		Х				1	l												Х	Ţ,	Х								χ.				
Xylomelum angustifolium	<u> </u>	<u> </u>	<u> </u>	<u> </u>		Ш	Х	<u> </u>	1	1	l				Х	Х	1	Х								Χ	Х									Х				Х

Accordisational Accordisational Recognisional Recognisiona	SPECIES	AR41	AR141	AR142	AR143	AR144	AR145	AR146	AR147	AR148	AR149	AR150	AR151	AR152	AR153	AR154	AR155	AR156	AR157	AR158	AR159	AR160	AR161	AR162	AR163	AR164	AR165	AK 166 AR 167	AD168	AR169	AR170	AP171	AR172	AR173	AR174	AR175	AR176	AR177	AR178
Access designed and a set of the control of the con			Х	Х													Х			Х			Х		Х	х	х :	х	$\top$		Т	Х		х		Х		Х	Х
Activishes stating sta														- 1															1	Х	Х								.
Access englanding Access engla	Acacia lasiocarpa							Х	Х					- 1	Х			Х											Х										.
Access springfields Access			Х	Х		Х	Х					Х	х	Х			Х				Х				х	Х	х	Х	1										.
Access semplemen Access	Acacia pulchella	Х					х							х													х		Х		х	( x	. x						
Acade appropriate Acade acade appropriate Acade appropriate Acade appropriate Acade	Acacia saligna													- 1												Х			1										.
Acade appropriate Acade acade appropriate Acade appropriate Acade appropriate Acade	Acacia spathulifolia													- 1															1										.
Actividate intercompositions Alternative improvement A														- 1															1										
Actionate successphases Actionates successphases Alternative successional successio														- 1															1										ı
Advisional components of the component o														- 1															1									х	
**** *********************************														- 1										x I					1									^	.
Alexangerian from the control of the													v I	- 1										^					1					<sub>v</sub>				v	
Allocassarina campiestris    X		l ,						<b>.</b> .	v				^	- 1		v		v I	v I										Ι,					^					
Allocassaries of the ministrophy								_ x	X					- 1		^		×	^										'	\					×	, x		Х	.
Alkicessaarina microsaachyo Alkicessaarina microsaachyo Amondryso graciillorum Ampiegogan Microsaachino Microsaach		l x															Х												Ι.						l				
Althouseparting grandificum Ampelyagen furbination Ampelyagen furbination Ampelyagen furbination Ampelyagen furbination Ampelyagen furbination Amply and provided in the furbination of			X	X	X		Х	Х	Х		Х	Х		Х	X	X			×			Х				X	- 1	x	×			l ×	X		X			Х	Х
Amerikapong panditikansan Markapanian halikangangkilahan Markapanian M														- 1															1										ı
Amprimanipagne nutrinatus Amprima minguogii Arubesconii heleteophylia Ambrimanii Arub														- 1	Х														1										ı
Amperanishe Materoaphylia Aniseroanish eteracphylia Aniseroanish etera														- 1															1										ı
Andescants heterophylia Analyseamth of Marilia Analyseamth of Marili														- 1					Х									Х	X						Х				Х
Anispacame suming Anispacame s	Amyema miquelii													- 1															1						Х				ı
Aralacaes esp.  Armocrimum preissi  Austrostipa Terinta  Austrostipa Armocrimum preissi  Austrostipa Armocrimum preissi Austrostipa Armocrimum pr	Andersonia heterophylla													- 1															1										ı
Aralacaes esp.  Armocrimum preissi  Austrostipa Terinta  Austrostipa Armocrimum preissi  Austrostipa Armocrimum preissi Austrostipa Armocrimum pr								х						- 1	х			х											1									Х	Х
Arnocrium preissii  Austrostipa elegantissima Austrostipa elegantisima														- 1																									
Austrostipa deganisisma Austrostipa deganisisma Austrostipa deganisisma Austrostipa deganisisma Austrostipa demandina Austrostipa deminogon Austrostipa de														- 1															1										.
Austrastijas elegantisma Austrastijas eleganti														- 1						x				x I					1										.
Austrostipa menipogon														- 1						^				^					1										.
Austrostipa macalpinel														- 1															1										.
Austrostipos po,		l ,,	l ,,				, l			, ,		,		- 1	,														Ι,	.		Ι.,	.				, l	.,	, ,
* Avelinia festuccides Babingtonia grandiflora Babingtonia grandiflora Banksia attenuata Banksia elegians (P4) Banksia lepicophylia var. melletica Banksia inventiana Banksia inventiana Banksia inventiana Banksia shuttleworthiana Banksia potentiala Banksia shuttleworthiana Banksia shuttleworthiana Banksia shuttleworthiana Banksia potentiala Banksia		1	_ x			X	_ x			X		×		- 1	^														'	١ ا		^	·	×			^	Х	.
Babingtonia camphorosmae Babingtonia grandiflora Banksia candolleana Banksia potentia Banksia potentia Banksia potentia Banksia potentia Banksia potentia Banksia merziesii Banksia mirea Banksia sessilis		X												- 1															1						l	l			,
Babingtonia grandfillora Banksia attenuata  8								Х						- 1															1						X	Х			.
Banksia cantonleana Banksia priority var. melletica Banksia priority var. melletic													Х	- 1															1										.
Banksia candolleana Banksia elegans (P4) Banksia legans (P4) Banksia legans (P4) Banksia legans (P5) Banksia legans (P5) Banksia legans (P6) Banksia prinortes Banksia prinortes Banksia shuttleworthiana Banksia sp. Beaufortia elegans Bilennospora drummondii Boyra sphaeorcephala Boyra sphaeorcephala Boyra sphaeorcephala Bossiaea erlocarpa Burchardia congesta Caladdrinia eremaea Caladdrinia eremaea Caladdrinia eremaea Caladdrinia sp. Calectasia narragara Calothamus quadrifidus subsp. angustifolius  x														- 1															1		Х								.
Banksia elegans (P4) Banksia hookeriana Banksia hookeriana Banksia nivea Banksia nivea Banksia sprionotes Banksia nivea  x x x x x x x x x x x x x x x x x x x		Х		Х	Х	Х		Х						- 1	Х				Х			Х			Х				1				Х			Х			Х
Banksia hookeriana Banksia leptophylla var. melletica Banksia leptophylla var. melletica Banksia leptophylla var. melletica Banksia nivea Banksia prinontes Banksia prinontes Banksia sessilis Banksia sessilis Banksia spinontes Ba														- 1	Х	Х	Х									Х		х	1						Х	Х			.
Banksia heptophylla var. melletica	Banksia elegans (P4)													- 1															1										.
Banksia menziesii Banksia nivea Banksia nivea Banksia prionotes Banksia sp. Ba	Banksia hookeriana					Х								- 1															1										
Banksia menziesii Banksia nivea Banksia nivea Banksia prionotes Banksia sp. Ba	Banksia leptophylla var. melletica	Х	Х		Х			х				х		- 1					х	х			х	х					Х	x x	х	( x	: Х		Х			Х	Х
Banksia nivea  Banksia prionotes  Banksia sessilis  Banksia sp.  Beaufortia elegans  Biennospora drummondii  Borya sphaerocephala  Borya sp.  Bossicae eriocarpa  Burchardia congesta  Caladadrinia eremaea  Caladadrinia sp.  Caladadadrinia sp.  Caladadrinia sp.  Cal					х			х						- 1					х										1										
Banksia prionotes Banksia sessilis Banksia sp. Beaufortia elegans Beaufortia elegans Blennospora drummondii Borya sphaerocephala Borya sp. Bossiaea eriocarpa Burchardia congesta Caladrinia sp. Calandrinia eremaea Calandrinia sp. Calectasia narragara Calothamnus quadrifidus subsp. angustifolius  X X X X X X X X X X X X X X X X X X X			x				x			х	x	х		x	x		х	х		x							x	x I x	l,	ı I x	l x	ι I χ	l x		l x				.
Banksia sessilis Banksia shuttleworthiana Banksia shuttleworthiana Banksia sp. Beaufortia elegans Beaufortia elegans Bennospora drummondii Borya sp. Calandrinia eremaea Calandrinia eremaea Calandrinia eremaea Calandrinia sp. Calectasia narragara Calothamnus quadrifidus subsp. angustifolius  X X X X X X X X X X X X X X X X X X X				l <sub>x</sub>			''																		x						"			1	1				x
Banksia shuttleworthiana Banksia sp. Beaufortia elegans Borya sp. Bossiaea eriocarpa Burchardia congesta Calandrinia eremaea Calandrinia sp. Calectasia narragara Calothamnus quadrifidus subsp. angustifolius    X				^										- 1											^		^		1					^					^
Banksia sp. Beaufortia elegans Beaufortia elegans Beaufortia elegans Borya sphaerocephala Borya sphaerocephala Borya sp. Bossiaea eriocarpa Burchardia congesta Calandrinia eremaea Calandrinia sp. Calectasia narragara Calothamnus quadrifidus subsp. angustifolius   X									v	v	v			- 1		v	v											, I ,	Ι,	.									ı
Beaufortia elegans Blennospora drummondii Borya sphaerocephala Borya sp. Bossiaea eriocarpa Burchardia congesta Caladerinia eremaea Calandrinia eremaea Calandrinia eremaea Calothamnus quadrifidus subsp. angustifolius  x									X	X	X			- 1		^	X										- 1 '	*   *	'   ^	١ ا									
Blennospora drummondii Borya sphaerocephala Borya sp. Bossiaea eriocarpa Burchardia congesta Caladenia sp. Calandrinia eremaea Calandrinia sp. Calectasia narragara Calothamnus quadrifidus subsp. angustifolius  x			l																													Ι.			۱				
Borya sphaerocephala Borya sp. Bossiaea eriocarpa Burchardia congesta Caladenia sp. Calandrinia eremaea Calandrinia sp. Calectasia narragara Calothamnus quadrifidus subsp. angustifolius  X X X X X X X X X X X X X X X X X X X			Х			Х					Х	Х		X				X	× I					X				x   x	1			l ×			l x				
Borya sp. Bossiaea eriocarpa Burchardia congesta Caladenia sp. Calandrinia eremaea Calandrinia sp. Calectasia narragara Calothamnus quadrifidus subsp. angustifolius  x x x x x x x x x x x x x x x x x x x														- 1																									
Bossiaea eriocarpa Burchardia congesta Caladenia sp. Calandrinia eremaea Calandrinia sp. Calectasia narragara Calothamnus quadrifidus subsp. angustifolius  X X X X X X X X X X X X X X X X X X X														- 1															1							Х			.
Burchardia congesta Caladenia sp. Calandrinia eremaea Calandrinia sp. Calectasia narragara Calothamnus quadrifidus subsp. angustifolius  X X X X X X X X X X X X X X X X X X X														- 1															1										ı
Caladenia sp. Calandrinia eremaea Calandrinia sp. Calectasia narragara Calothamnus quadrifidus subsp. angustifolius  X  X  X  X  X  X  X  X  X  X  X  X  X		1		1	1									- 1	- 1								- 1						1	1	1			1	1				.
Caladenia sp. Calandrinia eremaea Calandrinia sp. Calectasia narragara Calothamnus quadrifidus subsp. angustifolius  X  X  X  X  X  X  X  X  X  X  X  X  X	Burchardia congesta	1				х	х			Х			х	- 1	х	х								- 1					Х	x .	х	(   x		х	Х	х	х	Х	Х
Calandrinia eremaea Calandrinia sp. Calectasia narragara Calothamnus quadrifidus subsp. angustifolius  X  X  X  X  X  X  X  X  X  X  X  X  X		1												- 1	J			l		J			- 1	- 1															
Calandrinia sp. Calectasia narragara Calothamnus quadrifidus subsp. angustifolius  X  X  X  X  X  X  X  X  X  X  X  X  X		1												- 1	J			l		J			- 1	- 1															
Calectasia narragara Calothamnus quadrifidus subsp. angustifolius  X X X X X X X X X X X X X X X X X X X					1									- 1										- 1					1										ı
Calothamnus quadrifidus subsp. angustifolius		[		1	1			<sub>v</sub>						- 1	- 1	y I							- 1						1	1	1			1	1				
		1		1	v			^						νĺ	- 1	^					, I		, I				νI.	, I ,	1	1	1			_	1				
Calothamnus sanguineus   x   x   x   x         x   x   x   x	Calothamnus sanguineus  Calothamnus sanguineus	,	х	l ,	l ^			,	х	х			Ţ	×	, I	, l	,	Ţ			^		^						1		1			1 .	,	X	, I		Х

SPECIES	AR41	AR141	AR142	AR143	AR144	AR145	AR146	AR147	AR148	AR149	AR150	AR151	AR152	AR153	AR154	AR155	AR156	AR157	AR158	AR159	AR160	AR161	AR162	AR163	AR 104	AR166	AR167	AR168	AR169	AR170	AR171	AR172	AR173	AR174	AR175	AR176	AR177	AR178
Calytrix ?angulata																																						
Calytrix chrysantha (P4)				Х	Х			Х			l			Х							- 1			-   -	K		1		Х	Х			Х		Х		Х	Х
Calytrix depressa																					- 1					Х	1		Х	Х								
Calytrix sapphirina	Х		Х				Х				l										- 1						1			Х		Х						Χ
Calytrix strigosa					Х							Х							Х	Х					Х		1				Х				Х		Х	Х
Calytrix sp.																	Х				- 1						1											
Carpobrotus sp.																					Х						1											
Cassytha flava	Х						х																				1											
Cassytha glabella forma bicallosa			х	х	х	х		х			х		х	х	х	х	х	х	х		х				x x		Х	х		х	х	Х	х	х		х		Х
Cassytha pomiformis		х	х	х			х														- 1					х	1		х									
Cassytha sp.		'						х		х	х			х	х	х	х				- 1					"	1		"									
Caustis dioica								_ ^		_ ^	l ^			^	^	^	^				- 1						1			х								
									١												- 1						1			_ ^								
Centrolepis pilosa									Х			Х									- 1						1											
Centrolepis polygyna																					- 1						1											
Chaetospora curvifolia	1								l		l			I				Х			- 1						1	I		l	1	1						
Chordifex sinuosus	1					х	Х	х	l	Х	l			I	Х		х	х			- 1						Х	х	Х	l	1	х		х	Х			Χ
Comesperma volubile	1								l		l			I				I	- 1		- 1						1	I		l	1	1						
Conospermum triplinervium	Х			х	х		Х	х	Х	Х			х	х	х	х	х	х	Х		х	х		x i	ĸ	х	Х	х	Х		Х	Х		х	Х	х	х	
Conospermum unilaterale	х																				- 1						1											
Conostephium preissii	"																				- 1						1											
Conostylis aculeata								х													- 1						1			х								
								^													- 1						1			_ ^								
Conostylis aculeata subsp. bromelioides																											1											
Conostylis aurea						Х	Х						Х		Х		Х	Х			- 1			-   -	x x	Х	1	Х		Х		Х			Х			
Conostylis candicans subsp. calcicola				Х				Х										Х			- 1						1											
Conostylis candicans subsp. candicans		Х	Х				Х				Х			Х		Х	Х		Х		Х						Х	Х					Х	Х				Х
Conostylis candicans subsp. procumbens																					- 1						1											
Conostylis canteriata														х													1											
Conostylis resinosa	х						х								х			х			- 1						1	х										
Conostylis sp.														х							- 1						1											
Corynotheca micrantha														^							- 1						1											
Crassula colorata																					- 1						1											
							Х														- 1						1											
Crassula colorata var. colorata																					- 1						1											
Cryptandra myriantha														Х													1											
Cryptandra sp.																											1											
Cyanothamnus ramosus subsp. anethifolius		Х												Х													1						Х					
Dampiera carinata		Х								Х																	Х											
Dampiera lindleyi																					- 1						1											
Dampiera oligophylla																					- 1						1											
Dampiera spicigera												х									- 1						х											
Dampiera sp.: Dampiera sp.:												^		v													^											
														Х							- 1						1							l l				
Darwinia sanguinea																					- 1						1							Х				
Darwinia speciosa																		Х									1							Х				
Daviesia decurrens subsp. decurrens																					- 1						1											
Daviesia divaricata subsp. divaricata	Х			Х	Х											Х		Х		Х	Х	Х				х	1					Х			Х	Х	Х	Х
Daviesia ?hakeoides		Х	Х				Х														- 1	Х					Х	Х							Х			
Daviesia nudiflora	х			х		х	х	х	х	х	х	х	х	х	х	х	х	х		х	- 1					Х	1	х	х					х	х		Х	
Daviesia pedunculata								х		х	х			х	х																							
Daviesia podophylla	х							<u> </u>		_ ^	^				^				х									х	х				х					
	^										۱								^ I										^				^					
Daviesia triflora								Х			Х						Х					х						Х										
Desmocladus parthenicus	1								l		l			I				I	- 1		- 1		Х				1	I		l	1	1						
Desmocladus semiplanus	1						Х		l		l			I	Х		Х	Х	- 1		- 1						1	Х		l	1	1		Х				Х
Dianella revoluta	1								l		l			I				I	- 1		- 1						1	I		l	1	1			Х			
Dodonaea pinifolia	1								l		l			I				I			- 1						1	I		l	1	1						
Drosera eneabba	1						х		l		l		х	х	х			х			- 1	х					х	I		l	1	х		х			х	Х
Drosera erythrorhiza	1	1	1	ı	ı	I	I "	i	ı	ı	ı	ı	ı 1	·		ı <b>I</b>		· 1	- 1	- 1	- 1		- 1	- 1	- 1	1	1	I	1	ı	1	1		ı '	1 1		· 1	-

SPECIES	AR41	AR141	AR142	AR143	AR144	AR145	AR146	AR147	AR148	AR149	AR150	AR151	AR152	AR153	AR154	AR155	AR156	AR157	AR158	AR159	AR160	AR161	AR162	AR163	AR165	AR166	AR167	AR168	AR169	AR170	AR171	AR172	AR173	AR174	AR175	AR176	AR177	AR178
Drosera sp.	Х							Х			Х																											
Drosera sp. (climbing)							Х						- 1			Х		Х			- 1				- 1		1		Х					Х				. /
Ecdeiocolea monostachya					Х	х		Х	Х	Х	х	х	х	х	х	х				х	- 1	х		x   >	( x		Х			Х		Х	Х		Х	Х		, ,
* Ehrharta calycina													- 1								- 1				- 1		1											. /
Eremaea asterocarpa													- 1								- 1				- 1		1											. /
Eremaea atala													- 1								- 1				- 1		1										х	. /
Eremaea beaufortioides var. beaufortioides			х				х	х									х	x I	х	х	х						1		х	х	х		х		х		x	х
Eremaea beaufortioides var. lachnosanthe	Х		^				_ ^	^									^	^	^	^	^						1		_ ^	^	x		^		^		^	^
Eremaea beaufortioides var. microphylla	^																				- 1						1			х	^		v		х		х	х
Eremaea ectadioclada		١.,	١.,				,	.,						.			.	.,			- 1					١.,	١.,	١.,		^		,,	X	.,	^			^
Eremaea fimbriata		Х	Х				Х	Х			Х		- 1	х			Х	Х			- 1				- 1	Х	Х	Х				Х	Х	Х			Х	
			l																								l									Х		, ,
Eremaea violacea subsp. violacea	Х	Х	Х	Х	Х	Х		Х	Х	Х		Х	Х	Х	Х	Х	Х	Х	Х		Х	Х		)	X	Х	Х				Х	Х				Х		. !
Eremaea sp.																					- 1						1											. /
Ericaceae sp.																					- 1						1											, ,
Eucalyptus todtiana		Х							Х		Х		- 1	Х		Х	Х		Х		Х	Х		)			1				Х	Х	Х	Х		Х	Х	Х
Fabaceae sp.																					- 1						1											
Georgeantha hexandra																					- 1						1											. !
Gnephosis drummondii																					- 1						1											. !
Gnephosis tenuissima												х									- 1						1											. !
Gompholobium tomentosum					Х		х							х			х				х						1					х	Х					.
Gonocarpus pithyoides																					- 1						1											
Goodenia coerulea						х															- 1						1											
Goodenia pulchella																					- 1						1											
Goodenia pulchella subsp. Coastal Plain A (M. Hislop	634)																				- 1						1											
Goodenia reinwardtii	l .,																				- 1		х				1				х							, ,
Grevillea eriostachya																					- 1		^				1				^			х				, ,
Grevillea leptopoda (P4)																					- 1						1							^				. /
Grevillea ?umbellulata																					- 1						1											, ,
Guichenotia macrantha																					- 1						1											, ,
																					- 1						1											. /
Guichenotia micrantha																					- 1						1											. !
Guichenotia sp.																					- 1						1											. !
Gyrostemon ?subnudus																					- 1						1											, ,
Haemodorum spicatum																		Х			- 1						1											. !
Hakea candolleana										Х		Х									- 1						1			Х								. !
Hakea costata						Х															- 1		Х				1			Х	Х	Х					Х	. !
Hakea eneabba														х							- 1			)			1			Х								
Hakea incrassata																					- 1						1											
Hakea lissocarpha																					- 1				Х		1											
Hakea polyanthema	Х	х	Х	х	Х	х	х	х	х	Х	х		х	х	х	х	х	х		х	х	х		x   >	x x	х	Х	х	х	Х	х	Х	Х	Х	Х	Х	х	
Hakea prostrata																					- 1						1											
Hakea psilorrhyncha																	х		х		- 1						1											. !
Hakea ruscifolia																					- 1						1	х										
Hakea trifurcata																					- 1						1	^									х	. !
Hemiandra sp. Eneabba (H. Demarz 3687) (P3)	х		х	х			х	х		х								х			х						1	x									ı,	. !
Hibbertia acerosa	^		^	^			^	^		^								^			^						1	_ ^									х	. !
Hibbertia aurea																					- 1						1										^	. !
	.,			١.,	l ,					.,				.	.	.,		.,			.	.,					١.,	١.,		.,				.,				
Hibbertia crassifolia	Х	l	1	Х	Х					Х			_	Х	Х	Х		Х			х	Х			.   .		Х	Х	Х	Х	.			Х				Х
Hibbertia hypericoides subsp. hypericoides	Х	Х	Х	1	Х	Х		Х	Х	Х	Х		Х	х	Х		Х	Х	J	Х	-			Ι,	X	Х	Х	Х		Х	Х	Х	Х	Х	Х	Х	Х	Х
Hibbertia spicata		1	1	1									- 1	- 1	- 1			I			- 1				1		1	l										
Hibbertia subvaginata		1	1	1									- 1	- 1	- 1	Х		I			- 1		Х		1		1	l										Х
Hibbertia sp.		1	1	1														I			- 1						1											
Hopkinsia anoectocolea (P3)		1	1	1														I			- 1						1											
Hyalosperma cotula		1	1	1		х			Х	Х	Х	Х	х					I		х	- 1	х		x )	( x		1								х		Х	
Hydrocotyle alata		1	1	1														I			- 1						1											
Hypocalymma gardneri (P3)	I	1	1	1	1	ı	ı l		ıl				- 1		- 1	- 1		- 1	- 1	- 1	- 1		- 1	- 1	- 1	1	I	ı	ı		ı <b>I</b>	ı I	i 1					

SPECIES	AR41	AR141	AR142	AR143	AR144	AR145	AR146	AR147	AR148	AR149	AR150	AR151	AR152	AR153	AR154	AR155	AR156	AR157	AR158	AR159	AR160 AR161	AR162	AR163	AR164	AR165	AR166	AR167	AR168	AR169	AR170	AR171	AR172	AR173	AR174	AR175	AR176	AR177	AR178
* Hypochaeris glabra					-						,																			_								
Isotoma hypocrateriformis												Х		х									1												Х	Х	Х	Х
Isotropis cuneifolia														х	Х						Х		Х					Х	Х				Х	Х	Х		х	Х
Isotropis sp.																							1															ĺ
Jacksonia ?nutans																							1															ĺ
Jacksonia floribunda																							1									Х						ĺ
Jacksonia hakeoides	Х	Х		Х	Х	Х		Х			Х		Х		Х		Х		Х	Х	Х		Х	Х	Х	Х	Х		Х	Х	Х			Х	Х			Х
Jacksonia sp.										Х													1															ĺ
Johnsonia pubescens																							1															ĺ
Johnsonia pubescens subsp. pubescens																							1															ĺ
Lasiopetalum biloculatum																							1															ĺ
Laxmannia sessiliflora subsp. drummondii					Х	Х	х								Х			Х					1							Х			Х			Х		Х
Lechenaultia linarioides																					х х		х															ĺ
Lepidobolus preissianus subsp. preissianus		х	х		Х	Х	х				х		х		х								х		Х	Х	Х						Х		х		Х	Х
Lepidobolus sp.				х					х	х		х		х	х	х			х	х			1	х											х	х		ĺ
Lepidosperma apricola sens. lat.												х		х	х	х			- 1				1													х		ĺ
Lepidosperma scabrum sens. lat.																			- 1				1															ĺ
Lepidosperma squamatum sens. lat.																			- 1				1											х		х		ĺ
Lepidosperma tenue sens. lat.																							1											^		^		ĺ
Lepidosperma sp.				х																			1															ĺ
Leptosema aphyllum				^															- 1				1															ĺ
Leptosema apriyildin Leptospermum oligandrum	v								<b>.</b> .	, ,	, l		v I	, l		,	, l	,		,	,   ,		,			, l		, l	ν,			.,	, l	· ·	,	.,		,
	Х					Х			Х	Х	Х		Х	Х	- 1	Х	Х	Х	- 1	х	х х		Х			Х		Х	Х			Х	Х	Х	Х	Х	Х	Х
Leptospermum spinescens	Х		Х		Х		Х	Х		Х	Х			Х	Х		Х				Х	Х	1				Х						Х		Х	Х		ĺ
Leucopogon inflexus	Х		Х			Х		Х	Х					Х	Х								1				Х			Х		Х		Х				ĺ
Leucopogon oldfieldii													Х		Х								1								Х							ĺ
Leucopogon prolatus																							1															ĺ
Leucopogon sp. Northern ciliate (R. Davis 3393)															Х				- 1				1							Х								ĺ
Leucopogon sp.																			- 1				1															ĺ
Levenhookia octomaculata															Х								1											Х	Х	Х	Х	ĺ
Levenhookia pusilla														Х									Х														Х	ĺ
Levenhookia stipitata						Х			х					х		Х							Х											Х			Х	ĺ
Lobelia rhytidosperma																			- 1				1															ĺ
Lomandra collina																							1															ĺ
Lomandra hastilis																х	х		- 1				1					х						х				ĺ
Lomandra sp.																							1															ĺ
Lyginia imberbis							х																1					х										ĺ
* Lysimachia arvensis																			- 1				1															ĺ
Lysinema pentapetalum							х						х		х		х	х					1					х				х		х				х
Macrozamia fraseri							X						^		^		^	^	х		х		1					^			х	^		^				ı ^
Melaleuca acutifolia							^												^		^		1								^							ĺ
Melaleuca concreta																							1															ĺ
Melaleuca lateritia																			- 1				1															ĺ
	.,	١.,	١.,	١.,	.,	١.,	.		х	х		х	х	.	.	.,	.	.,	.	.	.   .	x	x	,	.,	x	х	x	х	.,	.,	.,	,	,,	,	.,	ا ا	
Melaleuca leuropoma	Х	Х	Х	Х	Х	Х	Х	Х	Х	Х	Х	X	X	х	х	Х	х	X	Х	х	х	l x	l x	X	Х	Х	X	Х	X	Х	Х	Х	Х	Х	Х	Х	Х	Х
Melaleuca platycalyx																			- 1				1															ĺ
Melaleuca rhaphiophylla																			- 1				1															ĺ
Melaleuca ryeae																			- 1				1															ĺ
Melaleuca trichophylla		1										- [											1														1	1
Melaleuca sp.		1										- [											1														1	1
Mesomelaena pseudostygia	Х	Х	Х	х	х	Х	Х	Х	х	Х	Х	х	х	х	х	х	х	х		х	х		х	х	Х	Х	Х	х		Х	Х	Х	Х	Х		Х	Х	х
Mesomelaena tetragona		1										I	- 1	х		J	- 1	J					1														1	1
Monotaxis bracteata		1										- [											1														1	ĺ
Monotaxis grandiflora		1										- [											1			х									х		1	ĺ
Morelotia octandra		1										- [											1												Х		1	ĺ
Neurachne alopecuroidea	Х						х	х		х			- 1	х	х	x I	х		х	х			1	х		х		х		х	х	х	х	х	x	х	х	х

SPECIES	AR41	AR141	AR142	AR143	AR144	AR145	AR146	AR147	AR148	AR149	AR150	AR151	AR152	AR153	AR154	AR155	AR156	AR157	AR158	AR159	AR160	AR161	AR162	AR164	AR165	AR166	AR167	AR168	AR169	AR170	AR171	AR172	AR173	AR174	AR175	AR176	AR177	AR178
Olax benthamiana						_	_	'	_	_	•						_	_		_																		
Opercularia vaginata									Х		Х	Х		Х	Х								>		1									Х	Х			Х
Orchidaceae sp.																									1												i '	1
Orianthera spermacocea					Х																				1												ĺ	1
Panaetia lessonii																									1												ĺ	1
Patersonia occidentalis																									1			х	х								ĺ	1
Pentameris airoides																									1												ĺ	1
Persoonia rudis (P3)																									1												ĺ	1
Petrophile brevifolia				Х		Х			х	Х	Х		х	х	Х		Х		Х		Х	Х	)	( x	Х	х	х	х		Х			Х	Х			<b>i</b>	ı
Petrophile drummondii	х						х	х											х						1		х	х	х			х					ĺ	l
Petrophile macrostachya		х	х	х	х		х	Х	х	х	х		х	х			х	х	х		х				х	х	х	х						х		х	<b>i</b>	ı
Petrophile scabriuscula	l x	^	^	^	^		^	^	^	^	^		х		х		^	^	^		^		х		^	X	^							х		^	ĺ	1
Phyllangium divergens	^												^		^								^		1	^								^			<b>i</b>	ı
Pileanthus filifolius	l x		х	١,	х	v	х	v	,	v	х	v	х	v	v	\ <sub>v</sub>	v	v			х						х	x I				v	v	v	v	v	<b>i</b>	x
	1	1	^	X	^	X	^	Х	Х	Х	^	Х	^	Х	X	Х	Х	Х			^			1	Х		^	^				Х	Х	Х	X	Х	l '	X
Pimelea angustifolia	Х	1	1	Х		Х							- [		Х	1									1								х		Х		1	l l
Pimelea leucantha																									1												<b>i</b>	ı
Pimelea sp.	1	1	1	Х									- [			1								Х	1												1	l l
Poa porphyroclados																								- 1	1	1 1											ĺ	ı
Poaceae sp.	1	1	1	1									- [	Х		1							х		1											Х	1	l l
Podotheca angustifolia							Х																		1												<b>i</b>	1
Podotheca gnaphalioides														Х											Х								Х				<b>i</b>	1
Pogonolepis stricta																									1												<b>i</b>	1
Poranthera microphylla																									1			х								х	<b>i</b>	1
Pterochaeta paniculata					х									х										х	1										х		<b>i</b>	ı
Ptilotus manglesii																									1												<b>i</b>	ı
Ptilotus polystachyus																									1												<b>i</b>	ı
Ptilotus stirlingii subsp. stirlingii																									1												<b>i</b>	ı
Quoya verbascina											х														1												<b>i</b>	ı
											^														1												<b>i</b>	ı
Restionaceae sp.																									1												<b>i</b>	ı
Rytidosperma caespitosum																									1												<b>i</b>	ı
Santalum acuminatum																									1												<b>i</b>	ı
Scaevola canescens		Х		Х	Х	Х							Х								Х	Х		Х	Х	Х					Х		Х		Х		ĺ	ı
Scaevola phlebopetala																									1			Х									<b>i</b>	ı
Scaevola repens subsp. Northern Sandplains (R.J. Ci	ranfie	ld & F	J. Sp	pence	r 844	5)		Х	Х		Х			Х	Х		Х		Х	Х					1											Х	<b>i</b>	ı
Scaevola sericophylla																									1												<b>i</b>	ı
Scaevola sp.																									1												<b>i</b>	ı
Schoenus brevisetis	х						х																		1												<b>i</b>	ı
Schoenus clandestinus											х			х	Х										1									х	х	х	х	ı
Schoenus griffinianus (P4)															х										1												<b>i</b>	ı
Schoenus latitans	х				х	х								х	^			х							1		х	х						х			<b>i</b>	>
Schoenus nanus	^				^	^					х			x	х			^							1		^	^						^			<b>i</b>	,
Schoenus pleiostemoneus											^			^	^									- 1	1	1 1									х		ĺ	ľ
																									1										X		<b>i</b>	١.
Schoenus sp.								Х																	1												<b>i</b>	Х
Scholtzia laxiflora	Х	Х	Х		Х	Х	Х	Х		Х	Х			Х		Х		Х		Х	Х	Х	,		1				Х	Х			Х	Х		Х	<b>i</b>	ı
Siemssenia capillaris	1	1	1	1									I			l									1												<b>i</b> '	l l
Siloxerus humifusus	1												- [			l					[			1	1		- 1					- [	- 1				i '	ı
Stachystemon axillaris	1	1	1	1									I			1									1												1	ı
Stackhousia monogyna	1	1	1	1			Х						I			1									1												1	ı
Stenanthemum notiale subsp. notiale	1	1	1	х	х								I	х	х	1									1												1	ı
Stirlingia latifolia	1	1	1	Х			х						I			1							х		1		J				- [	J	J	l			1	ı
Stylidium adpressum	1	1	1	1 ~	х		``	х		х			I			l							·		1								х			х	х	ı
Stylidium burbidgeanum	1	1	1	1	^			^		^			I			1									1		J				- [	J	^	l		^	Ŷ	ı
	,,	1	1	1				l ,					I	Ų,		1	,								1	,	J	Ų.			- [	J	J	Ų,			1	ı
Stylidium crossocephalum	Х						Х	Х					I	Х	Х	l	Х	Х			[			1	1	Х	- 1	Х				- [	- 1	х			i '	ı
Stylidium dichotomum	1	1	1	1									I			l									1										Х		<b>i</b> '	l l
Stylidium diuroides subsp. paucifoliatum	1	1	1	1	1		1	1	ıl	1			- 1	- 1		ı	1					- 1	- 1	- 1	1	ı 1	- 1	- 1	ı <b>I</b>		- 1		- 1			ı I	4	4

SPECIES	AR41	AR141	AR142	AR143	AR144	AR145	AR146	AR147	AR148	AR149	AR150	AR151	AR152	AR153	AR154	AR155	AR156	AR157	AR158	AR159	AR160	AR161	AR162	AR163	AR164	AR165	AR166	AR167	AR168	AR169	AR170	AR171	AR172	AR173	AR174	AR175	AR176	AR177	AR178
	A	AR	AR	AR	AR		AR	AR	AR	AR	AR		AR		_	AR	AR		AR	AR	AR	AR	AR		AR	AR	AR	AR	AR	AR	AR								
Stylidium kalbarriense						Х		l			l	Х	l	Х	Х			Х						Х															Х
Stylidium maitlandianum								l			l		l																										1
Stylidium ponticulus								l			l		l																										1
Stylidium purpureum					Х		Х	Х			l		Х			Х	Х											Х	Х		Х				Х		Х		Х
Stylidium repens			Х		Х	Х	Х	Х	Х	Х	Х	Х	х	Х	Х		Х	Х			Х				Х	Х	Х	Х	Х	Х	Х		Х	Х	Х	Х	Х		Х
Stylidium torticarpum (P3)								l			l		l																										
<i>Stylidium</i> sp.								l			l		l	Х		Х	Х																						1
Styphelia conostephioides							Х	l			l		l																										1
Styphelia filifolia (P3)								l			l		l																										1
Styphelia insularis								l			l		l																										1
Styphelia microdonta	Х							l			l		l	Х																									
Styphelia planifolia								l			l		l																										1
Styphelia xerophylla							Х	l			Х		l				х	Х			х		х				х		Х				Х						Х
Styphelia sp.								l	Х		l		l																										1
Synaphea spinulosa subsp. spinulosa								l			l		l		х		х	Х			х						Х		Х										Х
<i>Synaphea</i> sp.								l			l		l																		Х								1
Thysanotus multiflorus								l			l		l																										1
Thysanotus rectantherus	Х				х			l			l		l		Х			Х										Х	х								Х		х
Thysanotus spiniger								l			l		l																										1
Thysanotus sp.								х			l		l												Х														1
Thysanotus sp. (Climbing)								l			l		Х											Х								Х		Х	Х	Х			1
Trachymene pilosa								l	Х		l		l												Х							Х		Х		Х		Х	1
Tricoryne humilis								l			l		l																										1 1
<i>Tricoryne</i> sp.								l			l		l																										1
Tripterococcus brunonis								l			l		l																		х								1
* Ursinia anthemoides								l			l		l										х	Х	х	Х								х		х			1
Verticordia densiflora var. densiflora	х	х	х	х	х	х		х	х		х	х	х	х	х	х	х	Х		Х	х	х				Х	х	х	х	х	х	х	х	х	х	х	х		1
Verticordia grandis				х	х		х	х		х	х		l			х	х	х			х	х		х	х		х	Х	Х				Х		х		х		х
Verticordia nobilis								l			l		l																										1 1
Verticordia ovalifolia								l			l		l																										1 1
Verticordia sp.								l			l		l																										1 1
* Wahlenbergia capensis								l			l		l																										1 1
Wahlenbergia gracilenta								l			l		l																										1
Waitzia acuminata var. acuminata	1		1					l			l		l	l	1																								
Waitzia acuminata var. albicans	l		l					l			l		l	l																		х							
Xanthorrhoea drummondii	l		l			х		l			l		l	х		х					х				х									х		х	х	х	
Xanthosia fruticulosa	l		l			^		l			l		l	l ^		^					^				^									"		.	^	^	
Xanthosia huegelii	х		l					l			l		l	l																									
Xylomelum angustifolium	l x		l	l <sub>x</sub> l				l			l <sub>x</sub>		l	l x						x			x	х	х	х						<sub>x</sub>	x	x		х	х		

SPECIES	AR179	AR180	AR181	AR182	AR183	AR184	AR185	AR186	AR187	AR188	AR 109	AR191	AR192	AR193	AR194	AR195	AR196	AR197	AR 198 AR 199	AR200	AR201	AR202	AR203	AR205	AR206	AR207	AR208	AR209	AR210	AR211	AR212	AR213 AR214	AR215	AR216	AR217
Acacia blakelyi				Х		Х	Х	Х	_	х	)	_	_			Х	_	x >		_			( )		_	_		Х	Х			x			Х
Acacia dilatata			1		1		ll				- 1																								
Acacia lasiocarpa			1				ll	х			- 1	х	Х																			x	Х		
Acacia latipes subsp. latipes		х	х				ll		х		- 1							x >	x	х	х	х					х		Х		х	х		Х	х
Acacia pulchella			1	х			ll	х			x	(   x	х	х																					
Acacia saligna			1				ll				- 1															х									
Acacia spathulifolia			1				ll				- 1																								
Acacia stenoptera			1				ll				- 1												,	x x											
Acacia sp.			1				ll				- 1	l <sub>x</sub>											'	`   ^											
Actinotus leucocephalus			1				ll		х		- 1	^						Ι,	x								х								
Adenanthos cygnorum			1				ll		^		- 1							'	^					x			_ ^								
			1				ll				- 1							Ι,	,					^		١,,			· ·	,	,				
* Aira caryophyllea			1	۱		١	ll					.	١	١١				)	- 1							Х	Х		Х	Х	Х				
Alexgeorgea nitens			1	Х		Х	ll	Х			X X	`	Х	Х		Х			Х	1						l									
Allocasuarina campestris			1				ll				K							)	х	Х			(   )	X	Х	Х	Х			Х				Х	
Allocasuarina humilis		Х	Х				ll	Х		)	x   x	<b>(</b>	Х		Х	Х	Х	Х													X	х			
Allocasuarina microstachya			1				ll				- 1																								
Allocasuarina sp.			1				ll				- 1											- 1 :	<	Х											
Ammothryon grandiflorum			1				ll				- 1													Х											
Amphipogon turbinatus			1	Х	Х		ll			)	x	Х	Х			Х	х			Х															
Amyema miquelii			1				ll				- 1																								
Andersonia heterophylla			1				ll			)	ĸ		Х			х	х																		
Anigozanthos humilis			1		х	Х	х			x >	x x	(	Х	Х	Х	х	х	х	х			x							Х	х	х				
Araliaceae sp.			1				ll				- 1																								
Arnocrinum preissii			1				ll				- 1																								
Austrostipa ?crinita			1				ll				- 1												١,	,			х	х							
Austrostipa elegantissima			1				ll				- 1												'				^	Х							
Austrostipa hemipogon			1				ll	х			- 1							)	, I									^							
Austrostipa macalpinei	х		X		x		ll	^	х		,	,		x				'	`   x									х		х	х	х	х	x	
	^		^		^		ll		^		-   ^	`		^					^									^		^ I	^	^	^	_ ^	
Austrostipa sp.			1	۱			ll				- 1											- 1.		.	١	۱									
* Avellinia festucoides			1	Х			ll	Х			- 1											- 1	·   ·	`	Х	Х									
Babingtonia camphorosmae			1				ll				- 1																								
Babingtonia grandiflora			1				ll		Х	Х	- 1																								
Banksia attenuata			1	Х		Х	ll	Х		)	x X	(	Х			Х	Х		Х		Х												Х		Х
Banksia candolleana	Х		1			Х	ll				- 1																		Х	х		х			
Banksia elegans (P4)			1				ll	Х			- 1																								
Banksia hookeriana			1				ll				- 1																								
Banksia leptophylla var. melletica			1				ll				- 1			Х				)	x					Х				Х				х			
Banksia menziesii			1				ll	х			- 1																								
Banksia nivea	х	х	1	х	х	х	х		х	x >	ĸ	х		х				x >	x											х		x			
Banksia prionotes			1			l x	ll				- 1							x I																	
Banksia sessilis			1				ll				- 1													х											
Banksia shuttleworthiana			1				ll				- 1							)	x x	х				^											
Banksia sp.			1				ll				- 1							- 1 ′	`   x	^															
Beaufortia elegans	x	x	1				ll			x	x	(   x		х	х			Ι,	x   ^	x	х	x :		,							Ι,	x x			
Blennospora drummondii	^	^	1				ll			^	- 1 ′	` ^		^	^			- 1 ′	^	^	^	^	`   ′	`							- 1 '	^   ^			
			1				ll				- 1																							l	
Borya sphaerocephala			1				ll		Х		- 1																							Х	
Borya sp.			1				ll				- 1																							Х	
Bossiaea eriocarpa			1		1	1		Х			- 1															1								1	
Burchardia congesta			Х	Х	Х	1		I	Х	х	X	۲		Х	Х		Х	X )	х	Х	Х					1		Х		Х				1	Х
Caladenia sp.			1	х	1	1		I			- [										- 1		- [			1								1	
Calandrinia eremaea			1		1	1					- 1															1								1	
Calandrinia sp.			1		1	1					- 1															1								1	
Calectasia narragara			1		1	1				)	x															1								1	
Calothamnus quadrifidus subsp. angustifolius			1		1	1		I	х	'	- 1	x		х	х			,	x x	х	х			x x	х	х	х	х		х		x I		х	
Calothamnus sanguineus	1	1	1	1	1	1	. 1	- 1	- 1		- 1	1 ^		ı " l	1	- 1	- 1	1 1	1 "	1	- 1		1 1	1 ''	1	1					1 1	1	1	1 "	Х

SPECIES	AR179	AR180	AR181	AR182	AR183	AR184	AR185	AR186	AR187	AR188	AR189	AR190	AR191	AR192	AR193	AR 194	AR 196	AR197	AR198	AR199	AR200	AR201	AR203	AR204	AR205	AR206	AR207	AR208	AR209	AR211	AR212	AR213	AR214	AR215	AR216	AR217
Calytrix ?angulata	+	<b> </b>	<del> `</del>	Х	<del> `</del>	<del> `</del>	_		$\dashv$	+	`	+	_	X	`+`	_	(	┿	<b> </b>		+	+	<del>``</del>	<b> </b>	<b> </b>	1		`	`		+	,	_	1	$\stackrel{\boldsymbol{\cdot}}{\vdash}$	F
Calytrix chrysantha (P4)	х	х	1		1	х			х									1		х	х	$X \rightarrow$	x	х					)	(		Х	х	х	Х	х
Calytrix depressa					1											х		1					- 1												Х	1
Calytrix sapphirina			1		х						х			х	х	,		х					- 1												1 /	1
Calytrix strigosa			1		"				х		·				·			"		x	х		x	х											1 /	1
Calytrix sp.					1				^									1		^	^	1	`   ^`	^											1 1	1
Carpobrotus sp.					1													1					- 1												1 1	1
Cassytha flava					1											,	,	1				Ι,													1 1	1
	<b>\</b>	l ,,	١,,	١,,	١,,				,	,	,		,	,	,	-   '		,		,		- 1 ′	·						Ι,	,   ,					1 1	1
Cassytha glabella forma bicallosa	Х	Х	Х	Х	Х	1	l l		Х	Х	Х	- 1	Х	Х	х		Х	Х		Х			- 1						'	X	Х				1 1	١
Cassytha pomiformis					1	Х	Х					Х						1					- 1												1 1	Х
Cassytha sp.					1											- 1		1	Х	Х		'	X							Х		Х		Х	1 1	1
Caustis dioica					1										Х	Х		1					- 1												1 1	1
Centrolepis pilosa					1													1		х	Х		- 1							Х					1 1	1
Centrolepis polygyna					1													1					- 1												1 1	1
Chaetospora curvifolia					1											)	(	1					- 1												1 1	1
Chordifex sinuosus		1	х	х	1	1		х		х	х			х	х	x 2	( x	х	1					1											х	1
Comesperma volubile					1													1					- 1				х								1 1	1
Conospermum triplinervium	х	х	х		х	х	х		х	х	х	х	х	х	х	x 2	( x	1	х	х	х	x >	. x		х				١,	( χ	х			х	1 1	х
Conospermum unilaterale	^	^	^		l ^	^	^		^		х			x	^	^   ,		x	^	^	^	^   ′	`   ^`		^				'	`   ^	^			^	1 1	l ^
Conostephium preissii					1						^		^	^			` x					х	- 1												1 1	1
					1											^   <i>'</i>	`   ^	1					.								1				1 1	1
Conostylis aculeata					1													1				<b>)</b>	۱ ۱								1				1 1	1
Conostylis aculeata subsp. bromelioides					1													1					- 1												1 1	1
Conostylis aurea			Х	Х	Х	Х			Х		х	Х	Х	Х		,	( X	Х			Х	x >	·		Х				X >	X	1				1 1	1
Conostylis candicans subsp. calcicola					1													1					- 1												1 1	1
Conostylis candicans subsp. candicans				Х	1			Х					Х					1		х			- 1											Х	1 1	1
Conostylis candicans subsp. procumbens					1													1					- 1												1 1	1
Conostylis canteriata					1													1					- 1									х			1 1	1
Conostylis resinosa					1						х		х	х		x   x		1					- 1								1				1 1	1
Conostylis sp.					1													1					- 1							х	1				1 1	1
Corynotheca micrantha					1													1		l <sub>x</sub> l			- 1							"	1				1 1	1
Crassula colorata					1													1		^			- 1			х									1 1	1
Crassula colorata var. colorata					1			х										1	х				- 1			X	х								1 1	1
Cryptandra myriantha					1			^										1	^		х	x I	- 1			^	^			x	х				1 1	1
					1													1			x	^	- 1							X	X				1 1	1
Cryptandra sp.					1													1					- 1												1 1	1
Cyanothamnus ramosus subsp. anethifolius		Х			1			Х				Х		Х		,	(	1				Х	- 1	Х	Х										1 1	1
Dampiera carinata				Х	1						Х							1					- 1								1				1 1	1
Dampiera lindleyi					1													1					- 1												1 1	1
Dampiera oligophylla					1	Х												1					- 1								1				1 1	1
Dampiera spicigera					1											х		1	Х		Х		- 1					Х			1			Х	1 1	1
Dampiera sp.					1													1		х		<b>)</b>	:	Х					>	(					1 1	1
Darwinia sanguinea					1													1					- 1												1 1	1
Darwinia speciosa					1													1					- 1											Х	1 1	1
Daviesia decurrens subsp. decurrens		1		1	1	1		I										1	1			х		1											1 1	1
Daviesia divaricata subsp. divaricata	х	1	х	х	х	1	x	х	х		х		х				l x	x	1		х	^   <sub>&gt;</sub>		1											1 1	1
Daviesia ?hakeoides	<b> </b> ^	1	l ^	x	<b> </b> ^	х	^	^	^			х		х	- [	Ι,	,   ^	^			<u> </u>	'	1												1 1	х
Daviesia nudiflora	x	l ,	х		х			I			x	^			х			1	х											x			x		1 1	^
	×	Х	l x	×	X	l x		I		х	<b>^</b>				^	-   '	( X	1	×					1						l ×		Х	X		1 1	1
Daviesia pedunculata		1		1	1	1		I										1	1					1											1 1	1
Daviesia podophylla		Х		1	1	1	Х	I	- 1			- 1			х			1	1					1											1 1	1
Daviesia triflora		1		1	1	Х		I	- 1		Х	Х		х		)	( x	1	1			<b>)</b>		1											1 1	1
Desmocladus parthenicus		1	1	1	1	1	х		- 1									1	1					1	Х										ı 1	1
Desmocladus semiplanus		1	1	1	1	1			- 1		х		х		х	x 2	( x	х	1					1											ı 1	1
Dianella revoluta		1	1	1	1	1			- 1									1	1					1					х						ı 1	1
Dodonaea pinifolia		1	1	1	1	1			- 1									1	1					1											ı 1	1
Drosera eneabba	1	1	1	х	1	х		I			х				- [	x   ;	(   x	1					х												1 1	1
		1		. ^			. 1		- 1							/																			. ,	1

SPECIES	AR179	AR180	AR181	AR182	AR183	AR184	AR185	AR186	AR187	AR 189	AR190	AR191	AR192	AR193	AR194	AR 196	AR197	AR198	AR199	AR200	AR 201	AR203	AR204	AR205	AR206	AR207	AR 209	AR210	AR211	AR212	AR213	AR214	AR216	AD217
Drosera sp.																						Х									х	Х		╈
Drosera sp. (climbing)						Х			х		Х							1			x	Х						Х			Х		Х	
Ecdeiocolea monostachya	Х		Х			Х			Х		Х			Х				Х	X	X Z	х х	Х					х х	X	Х	Х	Х	Х	Х	·   >
* Ehrharta calycina																		1									Х							
Eremaea asterocarpa																		1																
Eremaea atala																		1																
Eremaea beaufortioides var. beaufortioides			Х		х			х	х				Х	Х			х	1		X Z	х х	Х						Х			х			>
Eremaea beaufortioides var. lachnosanthe									х									1																
Eremaea beaufortioides var. microphylla			Х		х			х	х	Х	Х		Х	Х	x >	( x	х	1																
Eremaea ectadioclada				х		х		х		x x		х	x		)			1	l x l															
Eremaea fimbriata																		1																
Eremaea violacea subsp. violacea	х		х	х	х	х			х	x		х		х	х	X		1			х								х	х		x x	,	
Eremaea sp.	^		_ ^		^	^				`		^		^	^	^		1			^			х					^	^		^   ^	`	
Ericaceae sp.																		1		Ι,	x x		х	^										
Eucalyptus todtiana		x	l ,					v I			١,					l <sub>x</sub>				- 1	^   ^		x	х			l x			х	x			
		×	Х					Х			Х					^		Х		Х				×			^			Х	×			
Fabaceae sp.																		1																
Georgeantha hexandra																		1		X	×								Х	Х				
Gnephosis drummondii																		1															Х	
Gnephosis tenuissima																		1		Х						X	х		Х	Х				
Gompholobium tomentosum		Х						Х		Х		Х	Х		)		Х	1			x		Х	Х						Х				
Gonocarpus pithyoides																		1																
Goodenia coerulea																		1																
Goodenia pulchella																		1								х								
Goodenia pulchella subsp. Coastal Plain A (M. Hislop 634)																		1																
Goodenia reinwardtii																		1						х										
Grevillea eriostachya																		1			х													
Grevillea leptopoda (P4)																		1															l x	
Grevillea ?umbellulata																		1																
Guichenotia macrantha																		1					х	х	х	х								
Guichenotia micrantha																		1					X	^	^	^								
																		1					x											
Guichenotia sp.																		1																
Gyrostemon ?subnudus															Ι.			1																
Haemodorum spicatum															)	- 1		1																
Hakea candolleana					Х					x					Х	Х		1		-   '								Х		Х				
Hakea costata				Х								Х					Х	1			х	Х	Х									Х		
Hakea eneabba										к					х	Х		1																
Hakea incrassata		Х																1		х														
Hakea lissocarpha																		1				Х			Х		Х			Х			Х	
Hakea polyanthema		Х		Х	х	Х	х		х	х 🛮 х	Х	Х	Х	Х	x >	( x	х	Х	х	x z	х х			Х					х	Х	х	х х	(	>
Hakea prostrata																		1					х											
Hakea psilorrhyncha														х				1						х										
Hakea ruscifolia																		1																
Hakea trifurcata																		1							х									
Hemiandra sp. Eneabba (H. Demarz 3687) (P3)						х				l x				х	Ι,	x x		1			х				^									
Hibbertia acerosa						^				^				^	- 1 ′	`   ^		1			^			х										
Hibbertia aurea																		1						^										
Hibbertia crassifolia			.	.,			.,	.,		,   ,	١.,	١.,	,	.,	.,   .	.   .,		1			.   .	١.,	,						Х		.,			
	l		Х	Х		Х	Х	Х		x x		Х		Х		Х					х								l		Х			
Hibbertia hypericoides subsp. hypericoides	Х	Х	Х	Х	Х	Х		Х	Х	x x	Х	Х	Х	Х	Х	Х	Х	1		X	х	Х	Х				Х		Х	Х		х	X	·   >
Hibbertia spicata	1	1										1				1		1																
Hibbertia subvaginata	1	1										х			)		Х	1						Х	Х									
Hibbertia sp.	1	1										1		Х		1		1																
Hopkinsia anoectocolea (P3)	1	1										1						1				1												
Hyalosperma cotula	1	1	х				- 1	х	х		х	1		- 1				1	х	х		х		J		;	x	х				х		<b>)</b>
Hydrocotyle alata	1	1										1				1		1																
Hypocalymma gardneri (P3)	1	1	l l		ı		- 1	- 1	- 1	- 1	1	1	ıl	- 1	- 1	- 1	1	1	1 1	- 1	1	1	ıl	- 1	- 1	- 1	- 1	1	1 1			- 1	- 1	- 1

SPECIES	AR179	AR180	AR181	AR182	AR183	AR184	AR185	AR186	AR187	AR188	AR189	AR190	AR191	AR 192	AR194	AR195	AR196	AR197	AR198	AR199	AR201	AR202	AR203	AR204	AR205	AR206	AR207	AR 209	AR210	AR211	AR212	AR213	AR214	AR215	AR216
* Hypochaeris glabra				+				Х	$\dashv$			+			+	+	_				+	+				_	х	_		+					$\dashv$
Isotoma hypocrateriformis			х	х	х				х	х		х			х				х	х х		х					х	(		х					х
Isotropis cuneifolia			х		х	х		х			х	х	x z	x x				х		x x	:										х			х	
Isotropis sp.											- 1	x I																							
Jacksonia ?nutans											^	^																							
Jacksonia floribunda	х							х							1																				
Jacksonia hakeoides	^			<b>\</b> ,		l ,		^	,	V	, I		Ι,	,   ,			, I		.,	,   ,				,				,		<b>\</b> ,	, l		,,	,	
		Х		Х		Х			Х	Х	х		- 1 '	K X	Х		Х		х	x x	X	Х		Х			Х	`	Х	Х	Х		Х	Х	
Jacksonia sp.															1																				
Johnsonia pubescens														Х	1																				
Johnsonia pubescens subsp. pubescens															1																			Х	
Lasiopetalum biloculatum															1										х										
Laxmannia sessiliflora subsp. drummondii						х	х						х	х	1	х	х	х		х			Х	х											Х
Lechenaultia linarioides																												Ιx							
Lepidobolus preissianus subsp. preissianus			х		х	х			х				Ι,	,	1			х			х	х	х					^	l x						х
Lepidobolus sp.			^	1	^	^			^		, I		- 1 '	`	1	l ,,	, I	^		,   ,		x	^	,					^	<b>\</b> ,	, l		.,		
				Х		١					Х				Ι	Х	Х			x x	1	^		Х						Х	Х	Х	Х	Х	
Lepidosperma apricola sens. lat.				1		Х					Х	Х	- 1		Х									Х											
Lepidosperma scabrum sens. lat.															1																				
Lepidosperma squamatum sens. lat.															1																				
Lepidosperma tenue sens. lat.															1																				
Lepidosperma sp.															1																				
Leptosema aphyllum															1											х	x								х
Leptospermum oligandrum	х	x	х	х	х	х	x		х	х	х	х	x   2	,	x				х		х	х	х		х	.	·				х	х	х	х	
Leptospermum spinescens	X	l ^	l ^	X	X		^	х	^					x x		х	х	х	^		x	^	x		^					х	^	x	^	^	
	^		١.,					^													- 1	,								^	١.,	1 1			
Leucopogon inflexus			Х		х	Х				х	х	Х	X 2	x x	Х	Х	Х	Х			Х	Х	Х								Х	Х			
Leucopogon oldfieldii															1																				
Leucopogon prolatus															1						Х		Х												
Leucopogon sp. Northern ciliate (R. Davis 3393)															1						Х														
Leucopogon sp.				1									- 1		1																				
Levenhookia octomaculata			х	х					х						1							х													
Levenhookia pusilla										х		х			1				х																
Levenhookia stipitata			х		х				х	- 1	- 1	х		x	1		х			x x	.	х	х			х			x		х			х	
Lobelia rhytidosperma			^	х	x				x	^	^	^		^	1		_ ^			^   ^		^	^			^			^		_ ^			^	
				^	^				^						1								.,												
Lomandra collina															1								Х												
Lomandra hastilis								Х				Х			1		Х							Х	Х									Х	
Lomandra sp.				Х									Х		1																				
Lyginia imberbis					Х										1	Х				х															
* Lysimachia arvensis															1												х								
Lysinema pentapetalum										х	х		х	х	х	Х	х															х			
Macrozamia fraseri								х												х				х	х										
Melaleuca acutifolia																				·							х								
Melaleuca concreta															1												x								х
Melaleuca lateritia															1											^	^								^
															1																				
Melaleuca leuropoma	Х	Х	Х	Х	Х	Х	Х	Х	Х	Х	Х	Х	x 2	K X	Х	X	х	Х	х	x x	X	Х	Х	Х	х		- 1	( x	Х	Х	Х	Х	Х	Х	Х
Melaleuca platycalyx				1									- 1		1											Х	х								
Melaleuca rhaphiophylla				1									- 1		1																				
Melaleuca ryeae				1									- 1		1									х	х	х									
Melaleuca trichophylla															1																				
Melaleuca sp.				1									- 1		1												х		х						
Mesomelaena pseudostygia	l x	l x	x	l x	l x	l x	x	x	х	х	x	х	x   ;	χ I χ	x	x	х	х	х		x	x	х	x			"	l x			х	х	х	х	
	^	^	l ^	1 ^	^	^	^	^	^ I	^ I	^	^	^   '	`   ^	^	1 ^	_ ^	^	^	^	^	^	^	^ I				^	^	^	^	^	^	^	
Mesomelaena tetragona	1	1	1	1	1	1									1	1														1					
Monotaxis bracteata	1	1	1	1	1	1									1	1														1			Х		
Monotaxis grandiflora	1	1	Х		Х	Х						Х			1	Х	Х			x x	Х	Х					- 1								
Morelotia octandra	1	1			1										1	1				ı							- 1								
Neurachne alopecuroidea	х	1	х	х	х	х		х		х	х	х	x z	κ	х	1	х	х		Х	Х	х	х	х	х			х		х	х				х
Nuytsia floribunda	1	1	ı	1	ı	I	ıl		- 1	- 1	- 1	- 1	- 1	- 1	1	1	ı	1 1			- 1	1 1			- 1			- 1	1	1	1	I I			

SPECIES	AR179	AR180	AR181	AR182	AR183	AR184	AR185	AR186	AR187	AR188	AR189	AR190	AR191	AR192	AR193	AR194 AR195	AR196	AR197	AR198	AR199	AR200 AR201	AR202	AR203	AR204	AR205	AR206	AR207 AR208	AR209	AR210	AR211	AR212	AR213	AR214	AR215	AR216
Olax benthamiana	+	+	┢	┿	+	_	_	_	_	+	<del>`</del>	<del>`</del>	+	+	<del>`</del>	+	+	┢	`				_	_	+	+		+	+	Х	'			`	$\dashv$
Opercularia vaginata			х	х	l x			х	х	х	- 1	х				х		х			x	1								х	х				х
Orchidaceae sp.			"	"							- 1					·		"				1								"					
Orianthera spermacocea	х			1					х		- 1	- 1									x	1		х											
Panaetia lessonii	^			1					^		- 1	- 1									^	1		^											
Patersonia occidentalis			1	1					- 1		- 1	- 1										1													
* Pentameris airoides			x	1					- 1		- 1	- 1										1		х											
			^	1		١.,			- 1		- 1	- 1										1		^											
Persoonia rudis (P3)	۱	۱	1	۱		X	١										۱					1	١١						١	۱		l l			
Petrophile brevifolia	Х	Х	1	Х		Х	Х	Х	Х	- 1	Х	Х	- 1	Х	Х	x x					х	1	Х	Х	Х	Х			Х	Х		Х		Х	
Petrophile drummondii			1	1		Х		Х	- 1	х	- 1	Х	Х			Х						1													
Petrophile macrostachya	Х	Х	1	1	Х	Х		Х	- 1		Х	- 1	Х			х х		Х			х	Х							Х	Х				Х	
Petrophile scabriuscula			1	1					- 1		- 1	Х			Х	х		Х				1		Х										Х	
Phyllangium divergens			1	1					- 1			Х										1													
Pileanthus filifolius	Х	Х	Х	Х	Х	Х	Х	Х	Х	х	х	Х	х	Х	х	x x	Х	х	Х		х х	х								Х				Х	
Pimelea angustifolia		х	1	х	х	х	х		- 1	х	- 1	х		х	х		Х				x	х	х						Х						
Pimelea leucantha			1	1					- 1			- 1										1			х										
Pimelea sp.			1	1					- 1		- 1	- 1										1			^										
Poa porphyroclados			1	1					- 1			- 1										1													
			1	1					- 1			- 1										1					, ,		\ ,						
Poaceae sp.			1	1					- 1													1	١١				Х	- 1	Х						
Podotheca angustifolia			1	1					- 1		- 1	Х										1	Х				Х								
Podotheca gnaphalioides			1	1					- 1		- 1	- 1								Х		1					Х								
Pogonolepis stricta			1	1					- 1			- 1										1					Х								
Poranthera microphylla			1	1	Х				- 1			Х			Х	х						1													
Pterochaeta paniculata		Х	1	1	Х				Х			- 1									х	1		х		Х									
Ptilotus manglesii			1	1					- 1		- 1	- 1										1													
Ptilotus polystachyus			1	1					- 1		- 1	- 1										1													
Ptilotus stirlingii subsp. stirlingii			1	1					- 1		- 1	- 1	х									1													
Quoya verbascina			1	1					- 1			- 1	·									1													
Restionaceae sp.			1	1					- 1			- 1										1													
Rytidosperma caespitosum			1	1					- 1			- 1										1													
			1	1					- 1		- 1	- 1										1													
Santalum acuminatum			1	1					- 1		- 1	- 1										1					Х								
Scaevola canescens	Х	Х	1	1	Х		Х		- 1		- 1	- 1				Х			Х			1													
Scaevola phlebopetala			1	1					- 1			- 1										1													
Scaevola repens subsp. Northern Sandplains (R.J. Cranfield & P.J. Spencer 8445)	)		1	1					- 1			- 1								Х	х х	Х		Х	Х				Х	Х	Х	Х		Х	
Scaevola sericophylla			1	1					- 1			- 1										1			Х		х								
Scaevola sp.			1	1					- 1		- 1	- 1										1													
Schoenus brevisetis			1	1	х				- 1		х	- 1										1													
Schoenus clandestinus			х	1		х			- 1	х	х	х					Х			х	x	1	х							l x					х
Schoenus griffinianus (P4)			1	1					- 1			- 1										1													
Schoenus latitans	х		1	l x		l <sub>v</sub>			- 1	х	х	- 1			v I	х		х				1													
Schoenus nanus	^		1	^	х	X			х	^	^	- 1			X X	^		1 ^	х		, I	1		х		х				х				v	
			1	1	1	×			×		- 1	- 1			<b>^</b>	- I			, x		х	1		×		*				*				Х	
Schoenus pleiostemoneus			1	1	Х				- 1		- 1	- 1		х		х						1													
Schoenus sp.			1	1					- 1		Х	- 1									х	1	Х					Х	Х					Х	
Scholtzia laxiflora	Х		Х	1	х				- 1		- 1	Х	Х	Х	Х	х	Х		Х		х х	Х					Х			Х			Х		
Siemssenia capillaris			1	1					- 1			- 1										1													
Siloxerus humifusus			1	1					- 1			- 1										1													
Stachystemon axillaris		1			1			х	- 1									1											1	1					
Stackhousia monogyna		1			1				- 1									1											1	1					
Stenanthemum notiale subsp. notiale	1	1	1	1		х			- 1		- [					х		1			x x	х						1	1		х	l <sub>x</sub> l			
Stirlingia latifolia		1		l x	1	x	х	х	- 1			- 1		х		^   x	l v	х			^   ^	^			х				1	1	^	^			
		1			1		^	^	- 1		Ţ.	u l				X		X		,		l	,		^				1	1					
Stylidium adpressum		1	х	1	Х	l			- 1	Х	Х	х			х		Х	1		х		Х	Х						1	1				Х	
Stylidium burbidgeanum		1		1	1	l			- 1			- 1						1								Х			1	1					
Stylidium crossocephalum	1	1	1	1		Х			- 1	х	х		Х	х	Х	х х		Х			Х							1	1			Х			
Stylidium dichotomum		1	Х	1	1	l			х			- 1						1											1	1					
Stylidium diuroides subsp. paucifoliatum	1	1	1	1	1	ı	ıl		- 1	- 1	- 1	- 1		- 1	- 1	- 1	1	1	1		- 1	1	ıl				- 1	1	1	l v	1	1 1			1

SPECIES	AR179	AR180	AR181	AR182	AR183	AR184	AR185	AR186	AR187	AR188	AR189	AR190	AR191	AR192	AR193	AR194	AR195	AR196	AR197	AR198	AR199	AR200	AR201	AR202	AR203	AR204	AR205	AR206	AR207	AR208	AR209	AR210	AR212	AR213	AR214	AR215	216	AR217
	AR	AR S	AR	AR S	2 2	7 A A	AR	AR	AR	AP	AR																											
Stylidium kalbarriense			х		х				х	х					х				х	х	х									х		)	<					
Stylidium maitlandianum															Х	Х									- 1													
Stylidium ponticulus					Х										Х									- 1	Х													
Stylidium purpureum			Х	Х	Х					Х		Х			Х		Х								Х													
Stylidium repens	Х		х	Х	Х	Х				х	Х	Х	Х	Х	х	Х	х	х	Х			Х	Х	х	Х	Х					)		<   x	Х	Х	Х		
Stylidium torticarpum (P3)																									- 1												Х	
Stylidium sp.																									- 1													
Styphelia conostephioides						1																			- 1													
Styphelia filifolia (P3)																	х								- 1													
Styphelia insularis																									Х													
Styphelia microdonta				Х				Х		Х					Х	Х							Х		Х													
Styphelia planifolia																									- 1													
Styphelia xerophylla								Х					Х	Х	Х	Х	Х	х							- 1													
Styphelia sp.																									- 1													
Synaphea spinulosa subsp. spinulosa										Х						Х			Х			Х	Х	Х	Х													
Synaphea sp.																									- 1													
Thysanotus multiflorus						1							Х	Х											- 1													
Thysanotus rectantherus			Х		Х							Х			Х										- 1													
Thysanotus spiniger						Х				х	Х														- 1													
Thysanotus sp.						1																			- 1		х			Х					Х			
Thysanotus sp. (Climbing)			Х			1		Х		Х		Х	Х			Х		Х	Х		Х		Х		- 1		х	- 1	Х			)	<b>(  </b>					
Trachymene pilosa						1		Х	Х			Х									Х				Х	Х		Х		Х	Х							Х
Tricoryne humilis						1																																
<i>Tricoryne</i> sp.																									- 1													Х
Tripterococcus brunonis														х											- 1			Х										
* Ursinia anthemoides	Х							Х					Х						Х						- 1						X >	- 1						
Verticordia densiflora var. densiflora	Х		Х	Х	Х		Х	Х	Х	Х	Х	Х	Х		Х	Х		Х				Х	Х	Х	Х						)	- 1				Х		Х
Verticordia grandis	Х				Х	Х	Х	Х		Х	Х		Х			Х		Х			Х	Х										)	<   x	X		Х		
Verticordia nobilis						Х					Х														Х	Х												
Verticordia ovalifolia																									- 1													
Verticordia sp.																				Х		Х			- 1													
* Wahlenbergia capensis								Х																	- 1						Х	)	<b>(</b>					
Wahlenbergia gracilenta								Х																	- 1				Х									
Waitzia acuminata var. acuminata				Х			Х	1																						х								
Waitzia acuminata var. albicans								l	Х										Х																			
Xanthorrhoea drummondii								1				Х						х					Х		Х	Х						)	( X	х			Х	
Xanthosia fruticulosa								1																														
Xanthosia huegelii								Х						Х					Х	- 1	- 1	- 1															1	1 )
Xylomelum angustifolium		Х	Χ	Х		Х	Х	Х					Χ	Х			Х	Х	Х			Х		Х											Х			لــــــــــــــــــــــــــــــــــــــ

# APPENDIX G: LOCATION OF PRIORITY FLORA RECORDED WITHIN THE ARROWSMITH CENTRAL SURVEY AREA, 2018, 2019 AND 2021

		GDA9	4_Z50	N'-
Species	Conservation Code	Easting	Northing	No.
·		(mE)	(mN)	Plants
Grevillea leptopoda	P3	325901	6717885	2
		321237	6718973	1
		321242	6718967	1
		321285	6718960	1
		321681	6718934	1
		321708	6718991	2
		321801	6717667	1
		321803	6717573	1
		321921	6717476	1
		322062	6717560	1
		322092	6717887	1
		322147	6717534	1
		322172	6719006	3
		322182	6718498	1
		322349	6718973	1
		322393	6717054	1
		322420	6717298	1
		322489	6718104	1
		322542	6716566	1
		322548	6718021	1
		322555	6717507	1
		322559	6717157	1
		322598	6716874	1
		322646	6717225	1
		322668	6716652	1
		322674	6716655	1
		322674	6717238	2
		322770	6717623	1
Hemiandra sp. Eneabba (H. Demarz 3687)	P3	322774	6716553	1
,		322782	6716355	1
		322839	6716886	2
		322860	6717058	1
		322866	6718074	1
		322932	6717110	1
		323045	6717974	1
		323060	6716131	1
		323076	6716752	1
		323133	6718274	<u>4</u> 1
		323153	6717927	
		323170	6717496	2 1
		323190 323200	6716766 6718276	1
		323200	6716790	1
		323206	6716799	1
		323221	6717464	2
		323269	6717464	1
		323344	6719012	1
		323369	6719012	2
		323375	6718283	1
		323422	6717955	3
		323502	6717944	1
		323502 323512	6717944 6715944	1 1
		323502 323512 323547	6717944 6715944 6719034	1 1 5
		323502 323512 323547 323550	6717944 6715944 6719034 6715585	1 1 5 1
		323502 323512 323547	6717944 6715944 6719034	1 1 5

# APPENDIX G: LOCATION OF PRIORITY FLORA RECORDED WITHIN THE ARROWSMITH CENTRAL SURVEY AREA, 2018, 2019 AND 2021

		GDA9	4_Z50	NI-
Species	Conservation Code	Easting	Northing	No.
орожие -		(mE)	(mN)	Plants
		323586	6718516	3
				1
		323596	6718507	
		323667	6716048	1
		323687	6718990	1
		323698	6715544	1
		323711	6717938	1
		323725	6718986	1
		323734	6716288	1
		323746	6716302	1
		323813	6719007	1
		323838	6716697	1
		323903	6718522	1
		323909	6716203	1
		323913	6717034	2
		323916	6719005	1
		323937	6717980	1
		323954	6715332	1
		323954	6718832	4
		323957	6716101	1
		323970	6715349	1
		323971	6715560	2
		323973	6718772	1
		323986	6715366	1
		323986	6718541	2
		323992	6718653	1
		323998	6717036	1
		324011	6715405	1
Hemiandra sp. Eneabba (H. Demarz 3687)		324014	6719013	2
(cont.)	P3	324014	6719001	1
(cont.)		324028	6715422	1
		324036	6715961	1
		324060	6715842	1
		324062	6719018	4
		324073	6718975	1
		324089	6716505	1
		324120	6715297	1
		324126	6715921	1
		324165	6718876	2
		324196	6715554	1
		324200	6715753	2
				1
		324207 324230	6716514 6717665	2
		02 .200	0717000	
		324252	6715776	1
		324254	6715260	1
		324256	6717676	1
		324280	6715789	1
		324289	6717684	1
		324293	6715437	3
		324322	6715473	2
		324352	6715503	4
		324427	6715616	4
		324430	6715604	1
		324457	6715580	1
		324474	6716254	2
		324482	6717751	2
		324499	6716262	2
		324520	6716266	1
		02 TU2U	0710200	

		GDA9	No.	
Species	Conservation Code	Easting	Northing	Plants
		(mE)	(mN)	Piaiits
		324540	6716539	1
		324563	6716220	1
		324583	6715870	1
		324589	6715904	1
		324594	6717795	1
		324712	6717548	1
		324797	6717537	2
		324831	6717529	1
		324848	6717034	11
		324849	6717082	1
		324901	6718867	1
		324905	6718025	1
		324952	6719029	1
Hemiandra sp. Eneabba (H. Demarz 3687)	P3	324989	6717047	1
(cont.)		325006	6713555	1
		325174	6716076	1
		325185	6715985	2
		325188	6716011	1
		325560	6717019	1
		325628	6717502	1
		325641	6716647	2
		325813	6718282	2
		325816	6718263	1
		325931	6717033	1
		326051	6717059	1
		326173	6717560	1
		327871	6718798	1
		327895	6718793	1
Hankbarta ana aka asta	D2	322290	6717549	1
Hopkinsia anoectocolea	P3	322428	6717746	1
		321681	6718934	1
I hun a cali una una a mandura sui	Da	323973	6718772	1
Hypocalymma gardneri	P3	324005	6717999	6
		324016	6718536	9
		321781	6717556	1
		321804	6717575	1
		321951	6717499	1
		321999	6718050	1
		322217	6717923	<u> </u>
		322253	6717147	<del>.</del>
		322315	6717323	1
		322367	6717254	1
		322465	6717014	<u> </u>
		322469	6718190	1
		322479	6718083	<del>.</del> 1
Persoonia rudis	P3	322485	6716657	1
. 5.555 4410		322510	6717133	1
		322920	6716940	1
		322983	6716976	3
		323387	6716770	<u>3</u> 1
		323573	6716980	<u> </u> 1
		323373	6717952	<u></u>
		323987	6718663	1 1
		324012	6718561	
		324156	6718886	1 1
		324196	6715217	11
		324492	6715527	1

		GDA9	No.	
Species	Conservation Code	Easting	Northing	Plants
		(mE)	(mN)	Piaiits
		324570	6718067	1
		324867	6717539	1
		324974	6713617	1
Persoonia rudis	P3	325025	6717048	1
(cont.)	13	325108	6713426	2
		325213	6716300	2
		325333	6713186	1
		325390	6713073	1
Stylidium torticarpum	P3	325901	6717885	3
Styphelia filifolia	P3	325188	6716011	1
		322541	6716568	11
		322555	6716573	1
Banksia elegans	P4	322575	6716573	18
Dariksia elegaris	1 7	323354	6715842	1
		323361	6715827	1
		325640	6716645	3
		321354	6718675	12
		321638	6718929	55
		321816	6717679	1
		321858	6718504	50
		322145	6718910	1
		322172	6719006	1
		322448	6717737	2
		322469	6717760	1
		322469	6717763	8
		322470	6717769	60
		322473	6717766	12
		322473	6717788	100
		322534	6716868	1
		322596	6717865	1
		322618	6717732	40
		322627	6717750	40
		322631	6719004	3
		322752	6717947	170
		322807	6718972	85
		322827	6717959	200
Calytrix chrysantha	P4	322850	6718106	115
		322866	6718074	1
		322897	6718040	1500
		322926	6718002	1500
		322979	6717467	11
		322997	6717924	1500
		323005	6717997	145
		323136	6718996	40
		323152	6717481	82
		323170	6717496	23
		323202	6717501	26
		323249	6717488	50
		323295	6717038	1
		323303	6717487	55
		323335	6717485	45
		323335	6717956	1
		323362	6717481	45
		323394	6717478	85
		323450	6717484	90
		323483	6716804	11
		323500	6717301	2000

		GDA9		
Species	Conservation Code	Easting	Northing	No.
openies .		(mE)	(mN)	Plants
		323536	6717487	48
		323559	6717501	11
		323577	6716980	66
		323588	6717487	150
		323676	6717045	55
		323690	6717491	220
		323720	6717491	160
		323720	6717464	
				150
		323780	6715252	50
		323818	6717465	200
		323856	6717951	250
		323874	6717472	100
		323879	6717968	250
		323933	6717475	60
		324012	6719008	11
		324014	6719013	1
		324050	6717485	40
		324130	6717798	100
		324145	6717519	200
		324148	6716998	10
		324191	6717716	100
		324216	6717527	40
		324217	6716515	85
		324230	6717665	16
		324234	6714515	49
		324241	6716982	30
		324256	6717676	22
Calytrix chrysantha		324276	6717531	70
	P4	324303	6716531	100
(cont.)		324303	6717021	35
		324312	6718056	30
		324324	6716541	5
		324356	6714411	30
		324365	6716235	28
		324380	6716545	57
		324396	6717031	70
		324400	6717456	300
		324401	6714339	40
		324404	6718031	150
		324422	6717730	16
		324433	6717508	150
		324438	6714283	20
		324438	6717030	50
		324451	6714260	15
		324473	6714207	22
		324473	6717028	50
		324477	6717363	150
		324477	6716543	1
		324479	6718049	30
		324519	6717778	14
		324525	6717509	120
		324525	6717509	15
		324540		
			6716265	250
		324548	6717782	75
		324552	6717974	11
		324559	6717256	40
		324560	6718131	15

		GDA9	GDA94_Z50			
Species	Conservation Code	Easting	Northing	No.		
		(mE)	(mN)	Plants		
		324577	6717022	30		
		324578	6717566	90		
		324579	6718012	6		
		324582	6717614	40		
		324582	6717667	35		
		324585	6717536	3		
		324595	6715739	110		
		324609	6717033	16		
		324609	6717719	450		
		324625	6717719	128		
		324626	6717812	23		
		324638	6717160	200		
		324666	6717160	45		
		324695	6717502	35		
		324727	6717302	44		
		324727		18		
		324752	6717056 6717107	140		
		324753 324757	6717011 6718013	50 500		
		324773 324789	6717530	60		
			6716248	3		
		324849	6713739			
		324855	6718016	150		
		324859	6716538	4		
		324862	6719003	40		
		324928	6717068	48		
		324933	6718021	55		
Calytrix chrysantha	P4	324945	6717526	20		
(cont.)	F4	324949	6717530	1 150		
		324993	6716553	28		
		325006	6713555			
		325034	6716554	50		
		325040	6716666	250		
		325088	6717528	70		
		325094	6718038	70		
		325107	6716559	70		
		325133	6716575	1		
		325200	6716588	<u>1</u>		
		325214	6717008			
		325244	6713279	150		
		325249	6717503 6713232	35		
		325267	0710202	3		
		325278	6717000	120		
		325309	6717511	2		
		325312	6716992	250		
		325343	6716990	130		
		325376	6713117	150		
		325451	6713045	150		
		325461	6713011	150		
		325466	6713000	35		
		325504	6712977	17		
		325512	6712961	45		
		325516	6712932	12		
		325523	6712913	35		
		325530	6712897	37		
		325538	6712882	45		
		325550	6712876	35		

		GDA9	No.	
Species	Conservation Code	Easting	Northing	Plants
		(mE)	(mN)	Pialits
		325617	6718552	1
		325641	6718015	6
		325641	6718015	6
		325646	6717510	55
		325661	6717518	1
		325669	6717058	2
		325688	6717043	8
		325692	6717542	100
		325760	6718021	36
		325770	6717045	1
		325798	6718012	40
		325831	6718157	6
		325869	6717968	350
		325876	6718029	8
		325887	6717912	300
		325901	6717885	1
		325912	6718025	13
		325951	6717833	150
		325989	6718031	16
		325997	6717758	30
		326015	6718034	120
		326020	6717716	2
		326037	6717539	250
Calytrix chrysantha		326061	6717657	85
(cont.)	P4	326072	6718720	60
(cont.)		326087	6717544	45
		326175	6717068	5
		326176	6716708	2
		326341	6718782	2
		326353	6718778	37
		326698	6718783	20
		326722	6718777	50
		326736	6718769	6
		326761	6718782	24
		326777	6718782	27
		326829	6718789	11
		326968	6718785	10
		327077	6718784	40
		327104	6718779	13
		327120	6718775	45
		327516	6718797	1
		327541	6718802	200
		327712	6718802	10
		327761	6718798	5
		327978	6718809	4
		328079	6718749	5
		328102	6718729	15
		328111	6718721	23
0.1	F .	328119	6718738	11
Schoenus griffinianus	P4	325020	6718542	1

SPECIES		VEGE					
	Н3	H6	<b>S1</b>	S4	<b>S</b> 5	T2	W1
Acacia blakelyi	Х	Х	Х		Х	Х	Х
Acacia dilatata		Х			Х		Х
Acacia lasiocarpa	Х	Х					Х
Acacia latipes subsp. latipes	Х	Х	Х	Х	Х	Х	Х
Acacia pulchella		Х	Х		Х		Х
Acacia saligna				Х		Х	Х
Acacia spathulifolia							Х
Acacia stenoptera			Х		Х		
Acacia sp.							Х
Actinotus leucocephalus			Х	Х	Х	Х	Х
Adenanthos cygnorum		Х	Х				
* Aira caryophyllea	Х		Х	Х		Х	Х
Alexgeorgea nitens	Х	Х	Х	Х	Х		Х
Allocasuarina campestris	Х	х	Х		Х	Х	Х
Allocasuarina humilis	Х	х	Х		х		х
Allocasuarina microstachya							х
<i>Allocasuarina</i> sp.	х		Х				х
Ammothryon grandiflorum			Х				
Amphipogon turbinatus		х	Х				х
Amyema miquelii							х
Andersonia heterophylla		х					х
Anigozanthos humilis	х	х	Х		х		х
Araliaceae sp.				х			
Arnocrinum preissii		х					
Austrostipa ?crinita			Х		х		х
Austrostipa elegantissima			х	х			х
Austrostipa hemipogon						х	х
Austrostipa macalpinei	х	х	Х	х	х	х	х
<i>Austrostipa</i> sp.		х	Х	х	х		х
* Avellinia festucoides		х	х		х	х	х
Babingtonia camphorosmae							х
Babingtonia grandiflora					х		х
Banksia attenuata	х	х	Х		х		х
Banksia candolleana	х		х				х
Banksia elegans (P4)		х					х
Banksia hookeriana			х				х
Banksia leptophylla var. melletica		х	х		х	х	х
Banksia menziesii		х					х
Banksia nivea	х	х	х		х	х	х
Banksia prionotes	х	х	х				х
Banksia sessilis			х				
Banksia shuttleworthiana	х	х			х	х	х
Banksia sp.					х		
Beaufortia elegans	х	х	х		х	х	х
Blennospora drummondii			-		'	'	Х

SPECIES		VEGE	TATIO	ON CO	DMMC	TINU	1
	Н3	H6	<b>S</b> 1	S4	<b>S</b> 5	T2	W1
Borya sphaerocephala						Х	Х
<i>Borya</i> sp.						Х	
Bossiaea eriocarpa							Х
Burchardia congesta	Х	Х	Х	Х	Х	Х	Х
Caladenia sp.							Х
Calandrinia eremaea				Х			
<i>Calandrinia</i> sp.				Х			
Calectasia narragara	Х	Х					Х
Calothamnus quadrifidus subsp. angustifolius	Х	Х	Х	Х	Х	Х	Х
Calothamnus sanguineus	Х	х	Х		Х	Х	Х
Calytrix ?angulata							Х
Calytrix chrysantha (P4)	Х		Х		Х	х	х
Calytrix depressa			Х		Х	Х	х
Calytrix sapphirina		х	Х		Х		х
Calytrix strigosa		х	Х		Х		х
Calytrix sp.							х
Carpobrotus sp.							х
Cassytha flava		х	Х		Х		х
Cassytha glabella forma bicallosa	х	х	Х		х		х
Cassytha pomiformis		х	Х		Х		х
Cassytha sp.	х	х		х	х	х	х
Caustis dioica				х	х		х
Centrolepis pilosa		х	х	х	х		х
Centrolepis polygyna					х		х
Chaetospora curvifolia		х					х
Chordifex sinuosus	х	х	х		х	х	х
Comesperma volubile						х	
Conospermum triplinervium	х	х	х		х	х	х
Conospermum unilaterale		х					х
Conostephium preissii		х					х
Conostylis aculeata				х	х		х
Conostylis aculeata subsp. bromelioides					х		
Conostylis aurea	х	х	х		х		х
Conostylis candicans subsp. calcicola		х	х		х		х
Conostylis candicans subsp. candicans	х	х	х		х		х
Conostylis candicans subsp. procumbens		х	х	х			х
Conostylis canteriata	х						х
Conostylis resinosa	х	х					х
Conostylis sp.	x						х
Corynotheca micrantha					Х		
Crassula colorata		х	Х	х	^	х	х
Crassula colorata var. colorata			'`	x		X	Х
Cryptandra myriantha	x					^	X
Cryptandra sp.			Х				<b> </b> ^
Cyanothamnus ramosus subsp. anethifolius	х	х	X		Х		х

SPECIES	,	VEGE	TATIO		DMMC	JNITY	1
	Н3	Н6	<b>S1</b>	<b>S4</b>	S5	T2	W1
Dampiera carinata			Х				Х
Dampiera lindleyi							Х
Dampiera oligophylla							Х
Dampiera spicigera			Х			Х	Х
<i>Dampiera</i> sp.	Х		Х		Х		Х
Darwinia sanguinea							Х
Darwinia speciosa		Х					Х
Daviesia decurrens subsp. decurrens							Х
Daviesia divaricata subsp. divaricata	Х	Х	Х				Х
Daviesia ?hakeoides		Х	Х				Х
Daviesia nudiflora	Х	Х	Х		Х	Х	Х
Daviesia pedunculata	Х						Х
Daviesia podophylla	Х	Х	Х		Х		Х
Daviesia triflora		Х	Х				Х
Desmocladus parthenicus			Х				Х
Desmocladus semiplanus	Х	Х	Х		Х		Х
Dianella revoluta			Х				Х
Dodonaea pinifolia				Х			
Drosera eneabba	х	х	Х				Х
Drosera erythrorhiza		х	Х		Х		Х
<i>Drosera</i> sp.			Х				Х
Drosera sp. (climbing)	Х	х	Х		Х	Х	Х
Ecdeiocolea monostachya	Х	х	Х		Х	Х	Х
* Ehrharta calycina			Х				
Eremaea asterocarpa			х				
Eremaea atala			х				
Eremaea beaufortioides var. beaufortioides	х	х	х		Х		Х
Eremaea beaufortioides var. lachnosanthe			х				Х
Eremaea beaufortioides var. microphylla	х		х		Х		Х
Eremaea ectadioclada	х	х	х		Х		х
Eremaea fimbriata	х						
Eremaea violacea subsp. violacea	х	х	Х				Х
Eremaea sp.			Х				
Ericaceae sp.					х		Х
Eucalyptus todtiana	х	х	х		Х	Х	Х
Fabaceae sp.					х		
Georgeantha hexandra							х
Gnephosis drummondii						х	
Gnephosis tenuissima				Х		Х	х
Gompholobium tomentosum	х	х	х		х		х
Gonocarpus pithyoides			х				
Goodenia coerulea							х
Goodenia pulchella						х	
Goodenia pulchella subsp. Coastal Plain A (M. Hislop 634)				х			
Goodenia reinwardtii			х				х

SPECIES		VEGE		_			
	H3	H6	S1	S4	<b>S</b> 5	T2	W1
Grevillea eriostachya							Х
Grevillea leptopoda (P3) Grevillea ?umbellulata						Х	
				Х			
Guichenotia macrantha			Х		Х	Х	
Guichenotia micrantha					Х		
Guichenotia sp.					Х		
Gyrostemon ?subnudus							Х
Haemodorum spicatum		Х					Х
Hakea candolleana		Х			Х		Х
Hakea costata		Х	Х		Х		Х
Hakea eneabba	x				Х		Х
Hakea incrassata	х						Х
Hakea lissocarpha			Х			Х	Х
Hakea polyanthema	х	Х	Х		Х	Х	Х
Hakea prostrata					Х		Х
Hakea psilorrhyncha		Х	Х				Х
Hakea ruscifolia		Х					
Hakea trifurcata			Х			Х	
Hemiandra sp. Eneabba (H. Demarz 3687) (P3)		Х	Х				Х
Hibbertia acerosa			Х		Х		Х
Hibbertia aurea							х
Hibbertia crassifolia	х	х	Х		Х		х
Hibbertia hypericoides subsp. hypericoides	х	х	Х		Х	Х	х
Hibbertia spicata			Х				х
Hibbertia subvaginata	х	х	Х			Х	х
Hibbertia sp.							х
Hopkinsia anoectocolea (P3)				х			
Hyalosperma cotula			Х	Х	Х		х
Hydrocotyle alata				Х			
Hypocalymma gardneri (P3)			х				х
* Hypochaeris glabra			х	х		Х	х
Isotoma hypocrateriformis	x	х	х	х	х	Х	х
Isotropis cuneifolia	x	х	х		х	х	х
Isotropis sp.							х
Jacksonia ?nutans							х
Jacksonia floribunda		х					Х
Jacksonia hakeoides	X	x	х	х	Х	х	х
Jacksonia sp.	"		'`		'	1	х
Johnsonia pubescens		х					X
Johnsonia pubescens subsp. pubescens		x	Х				X
Lasiopetalum biloculatum		^	X				^
Laxmannia sessiliflora subsp. drummondii	x	х	X		Х	Х	х
Lechenaultia linarioides	\ \ \ \ \ \ \ \ \ \ \ \ \ \ \ \ \ \ \	_ ^			^		
Lecrienauma imanoides Lepidobolus preissianus subsp. preissianus	.,	v	X			v	X
Lepidobolus sp.	X	X	X		,,	Х	X
<i>Εσρισομοία</i> ς sp.	Х	Х	Х		Χ		Х

SPECIES		VEGETATION COMMUN				_	
	H3	H6	S1	S4	<b>S</b> 5	T2	W1
Lepidosperma apricola sens. lat.	х	Х			Х		Х
Lepidosperma scabrum sens. lat.							Х
Lepidosperma squamatum sens. lat.	х						х
Lepidosperma tenue sens. lat.				Х			х
Lepidosperma sp.							Х
Leptosema aphyllum				Х		Х	
Leptospermum oligandrum	х	Х	Х	Х	Х	Х	х
Leptospermum spinescens	x	х	Х				Х
Leucopogon inflexus	x	Х	х		х		Х
Leucopogon oldfieldii	х		Х				Х
Leucopogon prolatus							Х
Leucopogon sp. Northern ciliate (R. Davis 3393)	х	х	х		Х		Х
Leucopogon sp.			х				х
Levenhookia octomaculata	x		х	х			х
Levenhookia pusilla	x		х			х	Х
Levenhookia stipitata	x	х	х	х	х	х	Х
Lobelia rhytidosperma				Х	Х		Х
Lomandra collina							Х
Lomandra hastilis	x	х	х		х		Х
Lomandra sp.							Х
Lyginia imberbis		х	х		х		Х
* Lysimachia arvensis				х		х	
Lysinema pentapetalum	x	х	х	,			Х
Macrozamia fraseri		X	X		х		Х
Melaleuca acutifolia						х	
Melaleuca concreta				х		X	
Melaleuca lateritia				x			
Melaleuca leuropoma	×	х	х	^	Х	Х	х
Melaleuca platycalyx	^	^	^		^	X	^
Melaleuca rhaphiophylla				х		^	
			v	^	v	v	
Melaleuca ryeae Melaleuca trichophylla			Х		Х	Х	,,
Melaleuca sp.						V	X
			١.,		.,	X	X
Mesomelaena pseudostygia	X	Х	Х		Х	Х	Х
Mesomelaena tetragona	Х						
Monotaxis bracteata			Х				
Monotaxis grandiflora					Х		Х
Morelotia octandra							Х
Neurachne alopecuroidea	х	Х	Х		Х	Х	Х
Nuytsia floribunda			Х				
Olax benthamiana							Х
Opercularia vaginata	х	Х	Х	Х		Х	Х
Orchidaceae sp.							Х
Orianthera spermacocea					Х		Х
Panaetia lessonii		Ī	Х	Х	Х		Х

SPECIES		VEGE					_
	H3	H6	<b>S</b> 1	S4	<b>S</b> 5	T2	W1
Patersonia occidentalis		Х		Х	Х		
* Pentameris airoides					Х		Х
Persoonia rudis (P3)							Х
Petrophile brevifolia	Х	Х	Х		Х	Х	Х
Petrophile drummondii		Х	Х		Х		Х
Petrophile macrostachya	Х	Х	Х				Х
Petrophile scabriuscula	Х		Х		Х		Х
Phyllangium divergens		Х	Х	Х			Х
Pileanthus filifolius	Х	Х	Х			Х	Х
Pimelea angustifolia	Х	Х	Х				Х
Pimelea leucantha			Х				
<i>Pimelea</i> sp.							Х
Poa porphyroclados							Х
Poaceae sp.	Х		Х			Х	Х
Podotheca angustifolia		Х					Х
Podotheca gnaphalioides	Х	Х	Х	Х	Х	Х	Х
Pogonolepis stricta						Х	
Poranthera microphylla	Х	Х	Х		Х		Х
Pterochaeta paniculata	Х	Х			Х	Х	Х
Ptilotus manglesii				Х	Х		
Ptilotus polystachyus				х			
Ptilotus stirlingii subsp. stirlingii							х
Quoya verbascina							х
Restionaceae sp.				х			
Rytidosperma caespitosum							х
Santalum acuminatum						Х	
Scaevola canescens	х	х	Х			Х	х
Scaevola phlebopetala		х					х
Scaevola repens subsp. Northern Sandplains (R.J. Cranfield & P.J. Spencer 8	х	х	Х		Х		х
Scaevola sericophylla			Х			Х	
Scaevola sp.							х
Schoenus brevisetis		х					х
Schoenus clandestinus	х	х	х		х	Х	х
Schoenus griffinianus (P4)	х						
Schoenus latitans	х	х	х				х
Schoenus nanus	х		х		х	х	х
Schoenus pleiostemoneus		х	Х		Х		х
Schoenus sp.			х		х		х
Scholtzia laxiflora	х	х	х		х	х	х
Siemssenia capillaris		<b>.</b> .		х			
Siloxerus humifusus				х	х		
Stachystemon axillaris					-		Х
Stackhousia monogyna		x			х		Х
Stenanthemum notiale subsp. notiale	х	^			^		X
Stirlingia latifolia	^	х	Х				X

SPECIES		VEGE	TATIO	ON C	<u>DMM</u> U	JNIT	<u> </u>
	Н3	H6	<b>S</b> 1	S4	<b>S</b> 5	T2	W1
Stylidium adpressum	Х	Х	Х		Х		Х
Stylidium burbidgeanum						Х	
Stylidium crossocephalum	Х	Х					х
Stylidium dichotomum							Х
Stylidium diuroides subsp. paucifoliatum							Х
Stylidium kalbarriense	Х	Х	Х		Х	Х	Х
Stylidium maitlandianum							х
Stylidium ponticulus							х
Stylidium purpureum	х	х	Х		Х		х
Stylidium repens	х	х	Х		Х		х
Stylidium torticarpum (P3)						Х	
<i>Stylidium</i> sp.	х	х					х
Styphelia conostephioides		х	Х				
Styphelia filifolia (P3)							х
Styphelia insularis							х
Styphelia microdonta	х						х
Styphelia planifolia							х
Styphelia xerophylla		х	Х				х
Styphelia sp.							х
Synaphea spinulosa subsp. spinulosa	x	х	х				х
Synaphea sp.					х		
Thysanotus multiflorus							х
Thysanotus rectantherus	х	х	х				х
Thysanotus spiniger							х
Thysanotus sp.			х				х
Thysanotus sp. (Climbing)	х		х	х	х	х	х
Trachymene pilosa	X	х	x	Х	x	Х	Х
Tricoryne humilis			X				х
Tricoryne sp.							Х
Tripterococcus brunonis					Х	Х	Х
* Ursinia anthemoides	х	х	Х	х	X	^	X
Verticordia densiflora var. densiflora	X	x	x		x	х	X
Verticordia grandis	X	X	X		X	^	X
Verticordia grandis Verticordia nobilis	^	^	^		X		
Verticordia riobilis Verticordia ovalifolia		v			^		Х
<i>Verticordia ovalifolia</i> <i>Verticordia</i> sp.		Х					,,
·			.,			Х	X
* Wahlenbergia capensis			X				X
Wahlenbergia gracilenta Waitzia acuminata yar acuminata		Х	Х		Х	Х	X
<i>Waitzia acuminata</i> var. <i>acuminata</i> <i>Waitzia acuminata</i> var. <i>albicans</i>							X
			Х	Х	Х		Х
Xanthorrhoea drummondii	Х	Х	Х	Х	Х	Х	Х
Xanthosia fruticulosa					Х		Х
Xanthosia huegelii		Х	Х	Х			Х
Xylomelum angustifolium	Х	Х	Х				Х

### **Vegetation Community Description**

Vegetation map code: W1

#### **Structural**

Open woodland to isolated trees of *Eucalyptus todtiana* and *Xylomelum angustifolium*, over open shrubland of *Melaleuca leuropoma* and *Hakea polyanthema*, over isolated *Mesomelaena pseudostygia* and *Ecdeiocolea monostachya*.

### **Associated species**

Pileanthus filifolius, Petrophile macrostachya, Hibbertia hypericoides subsp. hypericoides, Jacksonia hakeoides

Soils and Landforms: Flats, cream sandy soil

Outcropping: Absent

Condition: Pristine to very good

Area: 1030.8 ha Proportion of survey area: 65.7 % Number of Quadrats 2018-2019: 72 Species richness:  $37.6 \pm 1.1 \text{ (SE)}$  Number of Quadrats 2021: 28 Species richness:  $46.6 \pm 1.0 \text{ (SE)}$ 



Site AR033

### **Vegetation Community Description**

Vegetation map code: S1

#### **Structural**

Isolated trees of *Eucalyptus todtiana*, over shrubland of *Banksia leptophylla* var. *melletica*, *Acacia blakelyi* and *Melaleuca leuropoma* over mixed understory of Proteaceae and Myrtaceae species.

#### **Associated species**

Jacksonia hakeoides, Conostylis candicans, Hakea polyanthema, Hibbertia hypericoides subsp. hypericoides

Soils and Landforms: Flats, grey and white sandy soil

Outcropping: Absent

Condition: Very good to pristine

Area: 160.9 ha Proportion of survey area: 10.3 % Number of Quadrats 2018-2019: 16 Species richness:  $30.4 \pm 1.9$  (SE) Number of Quadrats 2021: 4 Species richness:  $34.0 \pm 3.0$  (SE)



Site AR178

### **Vegetation Community Description**

Vegetation map code: \$4

#### **Structural**

Open shrubland of *Calothamnus quadrifidus* subsp. *angustifolius*, *Melaleuca lateritia*, *Melaleuca rhaphiophylla* and *Melaleuca concreta* over isolated *Patersonia occidentalis* and *Conostylis candicans* subsp. *procumbens*.

#### **Associated species**

Jacksonia hakeoides, Acacia latipes subsp. latipes, Hopkinsia anoectocolea (P3)

Soils and Landforms: White/grey sand plains

Outcropping: Absent
Condition: Excellent

Area: 6.2 ha Proportion of survey area: 0.4 % Number of Quadrats 2018: 2 Species richness:  $28.5 \pm 2.5 \text{ (SE)}$  Number of Quadrats 2021: 2 Species richness:  $29.0 \pm 0.0 \text{ (SE)}$ 



Site AR029

### **Vegetation Community Description**

Vegetation map code: S5

#### **Structural**

Open shrubland of *Calytrix chrysantha* (P4), *Banksia leptophylla* var. *melletica* and *Eremaea beaufortioides* var. *beaufortioides*, over *Jacksonia hakeoides* and *Banksia nivea*.

#### **Associated species**

Melaleuca leuropoma, Conospermum triplinervium, Hakea polyanthema

Soils and Landforms: White/grey sand plains

Outcropping: Absent Condition: Pristine

Area: 37.9 ha Proportion of survey area: 2.4 % Number of Quadrats 2018-2019: 6 Species richness:  $31.3 \pm 2.5 \text{ (SE)}$  Number of Quadrats 2021: 4 Species richness:  $32.5 \pm 3.4 \text{ (SE)}$ 



Site AR169

### **Vegetation Community Description**

Vegetation map code: T2

**Structural** 

Thicket to scrub of Allocasuarina campestris, Melaleuca concreta, Guichenotia macrantha and Calothamnus quadrifidus subsp. angustifolius, over sparse Leptosema aphyllum.

**Associated species** 

Acacia latipes subsp. latipes, Ecdeiocolea monostachya, Acacia blakelyi

Soils and Landforms: White sand over grey to brown clay/loam

Outcropping: Absent

Condition: Excellent to pristine

Area: 18.6 ha Proportion of survey area: 1.2 % Number of Quadrats 2019: 4 Species richness:  $17.5 \pm 1.6$  (SE) Number of Quadrats 2021: 4 Species richness:  $23.8 \pm 2.7$  (SE)



Site AR207

### **Vegetation Community Description**

Vegetation map code: H3

#### **Structural**

Open heath of *Melaleuca leuropoma, Leptospermum oligandrum* and *Hakea polyanthema, Conospermum triplinervium, Beaufortia elegans* and *Pileanthus filifolius*, with isolated trees of *Banksia attenuata* and *Xylomelum angustifolium* over *Mesomelaena pseudostygia* and *Ecdeiocolea monostachya*.

#### **Associated species**

Eucalyptus todtiana, Calothamnus sanguineus, Cassytha glabella forma bicallosa

Soils and Landforms: White/grey sand plains

Outcropping: Absent

**Condition:** Excellent to pristine

Area: 121.5 ha Proportion of survey area: 7.7 % Number of Quadrats 2019: 6 Species richness:  $30.8 \pm 1.8 \text{ (SE)}$  Number of Quadrats 2021: 4 Species richness:  $45.0 \pm 5.4 \text{ (SE)}$ 



Site AR154

### **Vegetation Community Description**

Vegetation map code: H6

#### **Structural**

Heathland of *Banksia attenuata, Hakea polyanthema* and *Melaleuca leuropoma,* over isolated *Verticordia grandis* and *Styphelia xerophylla* on white to grey sand.

#### **Associated species**

Mesomelaena pseudostygia, Eremaea ectadioclada, Petrophile macrostachya, Eremaea beaufortioides var. beaufortioides, Jacksonia hakeoides, Stirlingia latifolia

Soils and Landforms: White/grey sand plains

Outcropping: Absent

Condition: Excellent to pristine

Area: 192.8 ha Proportion of survey area: 12.3 % Number of Quadrats 2018-2019: 12 Species richness:  $37.3 \pm 1.7$  (SE) Number of Quadrats 2021: 4 Species richness:  $45.0 \pm 1.2$  (SE)



Site AR038