

# THE SOUTH AUSTRALIAN GOVERNMENT GAZETTE

### **PUBLISHED BY AUTHORITY**

# Adelaide, Tuesday, 30 January 2018

### **CONTENTS**

Appointments, Resignations, Etc.	406
Aquaculture Act 2001—Notice	406
Corporations and District Councils-Notices	586
Criminal Law (Forensic Procedures) Regulations 2007-	
Notice	408
Development Act 1993-Notices	408
Environment Protection Act 1993—	
Notice	520
Policy	521
Fisheries Management Act 2007-Notices	409
Housing Improvement Act 2016-Notice	
Justices of the Peace Act 2005-Notice	410
Livestock Act 1997—Notice	410
Mining Act 1971—Notices	413
National Parks and Wildlife (National Parks)	
Regulations 2016—Notices	511
Petroleum and Geothermal Energy Act 2000-Notices	512

Port Augusta Circuit Court—Notice	513
Proclamations	
Professional Standards Act 2004—Notices	514
REGULATIONS	
Tobacco Products Regulation Act 1997—	
(No. 11 of 2018)	575
Co-operatives National Law (South Australia)	
Act 2013—(No. 12 of 2018)	578
Environment Protection Act 1993-(No. 13 of 2018)	580
Primary Industry Funding Schemes Act 1998—	
(No. 14 of 2018)	582
South Australian Civil and Administrative Tribunal	
Act 2013—(No. 15 of 2018)	584
Frustee Act 1936—Administration of Estates	588
Water Mains and Sewers—Mains Laid, Replaced Etc.	
Unclaimed Moneys Act 1891—Notices	
inclumed moneys net roy i modeles	

All public Acts appearing in this gazette are to be considered official, and obeyed as such

Printed and published weekly by authority of the Government Printer, South Australia \$7.35 per issue (plus postage), \$370.00 per annual subscription—GST inclusive Online publications: <u>www.governmentgazette.sa.gov.au</u>

Department of the Premier and Cabinet Adelaide, 30 January 2018

His Excellency the Governor in Executive Council has been pleased to appoint Hugh Douglas Borrowman as Acting Official Secretary to the Governor of South Australia for a term commencing on 1 February 2018 and expiring on 30 September 2018 - pursuant to the provisions of the Constitution Act 1934.

By command,

IAN KEITH HUNTER for Premier

Department of the Premier and Cabinet Adelaide, 30 January 2018

His Excellency the Governor in Executive Council has been pleased to appoint Snezana Savic to the position of Deputy Registrar of the South Australian Civil and Administrative Tribunal for a term of 5 years commencing on 30 January 2018 and expiring on 29 January 2023 - pursuant to the provisions of the South Australian Civil and Administrative Tribunal Act 2013.

By command,

IAN KEITH HUNTER for Premier

Department of the Premier and Cabinet Adelaide, 30 January 2018

His Excellency the Governor in Executive Council has been pleased to issue a Notice declaring the Environment Protection (Water Quality) Amendment Policy 2018, approved by the Minister for Sustainability, Environment and Conservation, to be an authorised environment protection policy and fixing 30 January 2018 as the day on which it will come into operation - pursuant to the provisions of the Environment Protection Act 1993.

By command,

IAN KEITH HUNTER for Premier

18MSECCS003

### AQUACULTURE ACT 2001

AQUACULTURE TENURE ALLOCATION BOARD (ATAB)

Public Call on Available Hectares in the Fitzgerald Bay Aquaculture Zone of the Aquaculture (Zones – Fitzgerald Bay) Policy 2008 – Open 23/01/2018 to 28/02/2018

ATAB CRITERIA AND MINISTER'S ASSESSMENT GUIDELINES

The Aquaculture Tenure Allocation Board (**ATAB**) will assess applications and make recommendations to the Minister for Agriculture, Food and Fisheries or delegate as to any applications that should not be granted and as to the order of merit of the other applications. The key objective of the tenure allocation process under the *Aquaculture Act 2001* (**Act**) is to ensure an equitable and transparent process is followed to allocate tenure to operators who will use the marine resource at an optimum level (in terms of the quality and quantity of output relative to the capacity of the environment).

ATAB assesses all applications for new leases within aquaculture zones (in State waters), together with the proposed activity to be licensed to ensure fairness in the tenure release process. Under section 35 (5) the ATAB must assess each of the applications received in accordance with a public call for applications taking into account—

- (a) the objects of the Act; and
- (b) any prescribed criteria or other relevant provisions of the applicable aquaculture policy;

(c) any applicable criteria and weightings for the public call; and

make a recommendation to the Minister as to whether or not the lease and corresponding licence should be granted. The Objects of the Act are:

- to promote the ecologically sustainable development of marine and inland aquaculture;
- to maximise the benefits to the community from the State's aquaculture resources; and
- to ensure the efficient and effective regulation of the aquaculture industry.

#### Part A - ATAB criteria and weightings

The ATAB will assess applications and apply the following criteria established in accordance with section 35(2)(b) of the Act:

- That the intended purpose is within the objects of the Act.
- That the application is consistent with the applicable zone policy.
- That the lease area to which the application relates must be located within the applicable zone area of the applicable zone policy and be for the farming of the permitted species.
- That the size of the applicant's proposed lease site or sites does not exceed the available hectares within the applicable zone area of the applicable zone policy.
- The previous knowledge and experience of the applicant in the farming of the permitted species including in conditions comparable to those in the applicable zone area.
- That the applicant shows a high level of commitment to ensuring that the proposed aquaculture operations will be managed in an environmentally sustainable manner and operations will be compliant with the requirements of the Act.

AGO0010/18CS

DPC18/005CS

- That the applicant has the financial capacity (including the business capacity of the applicant) to establish and operate the proposed site as a viable enterprise.
- That the applicant is ready to develop and commence operations on the site immediately or as soon as possible.
- That the applicant shows a high level of commitment to ecologically sustainable development of the site and to the long-term growth and development of the aquaculture industry and its contribution to, and links with, the regional economy.

#### Part B - Minister's Assessment Guidelines

The assessment of applications received by the ATAB as part of this public call must be carried out in accordance with the Minister's assessment guidelines (section 35 (6) of the Act). These are as follows;

Capability	Description
Nature of the proposal	• ATAB will ensure that the proposed activity is located within the Fitzgerald Bay aquaculture zone, is the farming of supplementary fed species and that the proposed site does not exceed 123 hectares.
	• ATAB will evaluate the nature of the proposal including proposed farming practices and processes.
	• ATAB will evaluate the proposed stages and timeframes of development to ensure they are realistic and achievable.
Technical and Environmental Capacity	• ATAB will evaluate the level of previous experience the applicant has in the farming of supplementary fed species including in conditions comparable to those in the Fitzgerald Bay aquaculture zone.
	• ATAB will evaluate the applicant's level of commitment in relation to ensuring the proposed operations are managed in an environmentally sustainable manner and that the intended farming activity will be compliant with the requirements of, or obligations under, the Act.
	• ATAB will evaluate the applicant's readiness to develop and commence operations on the site immediately or as soon as possible.
	• ATAB will evaluate the applicant's level of commitment to ecologically sustainable development of the site and to the long-term growth and development of the aquaculture industry in the region.
Business capacity	• ATAB will evaluate the information provided regarding the business capacity of the applicant to undertake the proposed farming activities.
	<ul> <li>To assist ATAB in evaluating business capacity the applicant should provide information including:</li> <li>Three year financial projections for establishing and operating the site. To better inform ATAB, these projections may include a summary of establishment costs for the site including:</li> </ul>
	<ul> <li>Proof of the applicant's financial capacity to establish and operate the proposed enterprise;</li> <li>Supporting infrastructure development costs (e.g. processing shed, boats and vehicles, equipment storage site, dive equipment);</li> </ul>
	<ul> <li>Site development costs (moorings, farming structures);</li> </ul>
	- Cost of spat/juveniles;
	- Cost of feed;
	- Labour costs (including the number of staff);
	- Processing costs;
	- Fuel/Electricity costs;
	- Regulatory fees;
	- Operational/administrative costs;
	- Selling/Distribution costs;
	- Costs of ongoing environmental monitoring.
	• The applicant should provide the estimated level of capital investment required to establish the site or sites and details of the level of finance required, and proof of the funds available, to establish and operate the enterprise over a three year period. This proof of funds can take the form of a letter or Certification of Financial Adequacy from a financial institution of note, indicating that the applicant has the funds required.
	<ul> <li>ATAB will consider whether the applicant has illustrated that they have access to appropriate markets and/or a strategy in place to access those markets.</li> </ul>
Regional and social benefits/ Economic	• ATAB will evaluate information provided by the applicant outlining how the proposal will benefit the region. This information may relate to:
benefits to the state	- Improvements in the infrastructure of the region enhancing its overall capacity in aquaculture, food production or food distribution;
	- Increases in regional employment from aquaculture;
	- Introduction of new technology; and
	- Any specific social and/or regional benefits of the proposal.

The ATAB provides a recommendation to the Minister as to successful (and non-successful) applications in accordance with section 35(7) of the Act. One or more applicants may be offered leases provided that the total area granted as a result of this call for applications does not exceed the hectares released within the zone. The period of any lease issued to a successful applicant(s) as a result of this ATAB process will be for a period of one year only.

\*For example - Applicants should ensure that they are able to meet conditions of the lease, licence and *Aquaculture Regulations 2016*. Therefore, applicants should refer to examples of lease and licence conditions which are available on the aquaculture public register www.pir.sa.gov.au/aquaculturepublicregister.

A successful applicant recommended by the ATAB will be eligible to submit a licence application to PIRSA which will be assessed in accordance with the objectives of the Act. A recommendation by the ATAB to grant tenure to an applicant does not guarantee success in obtaining an aquaculture licence. PIRSA and the Environment Protection Authority (EPA) will use additional information to determine any specific licence conditions required. The first renewal period of any lease issued to a successful applicant(s) as a result of this ATAB process will be for a period of one year only thereafter the period of renewal is in the discretion of the Minister in accordance with the Act.

Lease and licence conditions provided on the public register are for guidance only. Conditions may vary between sites, and it is the responsibility of the operator to ensure they are familiar with their lease and licence conditions, once the lease and licence are granted.

In addition, operators are required to comply with the requirements of all statutes, regulations, by-laws, ordinances, rules or other forms of statutory instruments or delegated legislation applicable to the licensed site or to the use of the licensed site by the licensee, including but not limited to the Act, *Aquaculture Regulations 2016* and the *Livestock Act 1997*. It is the responsibility of applicants to understand the relevant pieces of legislation. Further information on South Australian legislation can be found on the South Australian Legislation website (http://www.legislation.sa.gov.au).

Lease/licence holders also must make themselves familiar with other policies of PIRSA as they relate to the operations of the aquaculture farm. These policies are available on the PIRSA web site (<u>http://www.pir.sa.gov.au/aquaculture/policies</u>).

### CRIMINAL LAW (FORENSIC PROCEDURES) REGULATIONS 2007

REGULATION 5(1)(C)

Approval of Training Courses in Carrying Out a Forensic Procedure

I, John Robert Rau MP, Attorney-General, pursuant to regulation 5(1)(c) of the *Criminal Law (Forensic Procedures) Regulations 2007*, and for the purposes of ss 24(1)(b) and 55(5) of the *Criminal Law (Forensic Procedures) Act 2007*, hereby approve the following training courses for the purpose of carrying out a forensic procedure of the relevant type:

- "Forensic Procedures Sample Collection Course CRIM011" as described in South Australia Police, Curriculum Document, dated August 2017, conducted by the Forensic Services Branch, South Australia Police
- "Forensic Procedures Finger-Prick Course CRIM022" as described in South Australia Police, Curriculum Document, dated August 2017, conducted by the Forensic Services Branch, South Australia Police
- "Forensic Procedures Buccal Swab Course CRIM010" as described in South Australia Police, Curriculum Document, dated August 2017, conducted by the Forensic Services Branch, South Australia Police

Dated: 23 January 2018

JOHN ROBERT RAU MP Attorney-General

### DEVELOPMENT ACT 1993 NOTICE UNDER SECTION 25(17) City of Charles Sturt

Privately Funded Seaton Mixed Use (Residential and Commercial) Development Plan Amendment

### Preamble

- 1. The Privately Funded Seaton Mixed Use (Residential and Commercial) Development Plan Amendment (the Amendment) by the City of Charles Sturt has been finalised in accordance with the provisions of the *Development Act 1993*.
- 2. The Minister for Planning has decided to approve the Amendment.

PURSUANT to section 25 of the Development Act 1993, I -

- a. approve the Amendment; and
- b. fix the day on which this notice is published in the Gazette as the day on which the Amendment will come into operation.

Dated: 22 January 2018

JOHN RAU Deputy Premier Minister for Planning

### DEVELOPMENT ACT 1993

NOTICE UNDER SECTION 25 (21A)

City of Marion and City of Holdfast Bay

Seacliff Park Mixed Density Residential and Neighbourhood Activity Centre Development Plan Amendment

Preamble

- the Development Plan Amendment entitled 'Seacliff Park Mixed Density Residential and Neighbourhood Activity Centre Development Plan Amendment' (the Amendment) was commenced on 31 July 2012, when agreement between the Minister responsible for the administration of the *Development Act 1993* and the Cities of Marion and Holdfast Bay was reached on the Statement of Intent for the proposed Amendment.
- 2. pursuant to section 25(21a) of the Development Act 1993, the DPA will lapse if not exempted by the Minister for Planning.
- 3. the Minister for Planning has decided to exempt this Amendment from lapsing by force as follows:

PURSUANT to section 25(21a) of the *Development Act 1993*, I exempt the Amendment from lapsing by force on the condition that the Amendment be completed by 31 December 2018.

Dated: 26 December 2017

JOHN RAU Deputy Premier Minister for Planning

#### FISHERIES MANAGEMENT ACT 2007

#### Items Seized

Notice is hereby given pursuant to Section 90 (2) of the *Fisheries Management Act, 2007*, that the following items have been seized by Officers of the Department of Primary Industries and Regions SA, Fisheries and Aquaculture.

at ST KILDA on 10/12/2017

### 1) 1 x drop net with clear cordial bottle float

The above items were suspected to have been used, or intended to be used, in contravention of the *Fisheries Management Act, 2007*, and were taken into possession at:

#### ST KILDA

After the expiration of one month from the date of this notice the items listed above shall, on the order of the Minister for Agriculture, Food and Fisheries, be forfeited to the Crown and shall be either disposed of by sale or destruction.

The above items may be viewed at the Largs North office of the Department of Primary Industries and Regions SA, Fisheries and Aquaculture.

Dated: 19 January 2018

BREE BALMER Prosecutions Coordinator

#### FISHERIES MANAGEMENT ACT 2007

SECTION 115

Ministerial Exemption ME9902983

TAKE NOTICE that pursuant to Section 115 of the *Fisheries Management Act 2007*, Garry Goldsmith of Wiri Miya Aboriginal Corporation, 2/14 Bradbury Street, Parafield Gardens SA (the 'exemption holder') or a person acting as his agent, is exempt from the provisions of Sections 72(2)(c) and 73 of the *Fisheries Management Act 2007*, and Regulation 7 and clause 116 of Schedule 6 of the *Fisheries Management (General) Regulations 2017* but only insofar as he may use the gear specified in Schedule 1 to take fish (the 'exempted activity') in the waters described in Schedule 2, subject to the conditions set out in Schedule 3, from 21 January 2018 until 24 January 2018, unless varied or revoked earlier.

SCHEDULE 1

- 4 x Hand fish spear or spear gun
- 4 x Abalone knife

### SCHEDULE 2

Coastal waters of South Australia in the following locations:

- Green Island
- Dead Man's Island
- Tiparra Reef

### SCHEDULE 3

- 1. The exempted activity must conclude on or before 24 January 2018.
- 2. The exempted activity is for the purpose of providing fish for consumption at the community cultural event Gynburra 2018. Fish taken pursuant to this exemption cannot be sold.
- 3. Species, quantities, and minimum sizes that may be retained are:
  - Green Lip Abalone (Haliotis laevigata) x 100 individuals, minimum size 13 cm.
  - Turbo Shell (*Turbo undulatus*) x 300 individuals, minimum size 3 cm.
  - Dusky Morwong (Dactylophora nigricans) x 40 individuals, minimum size 33 cm.
- 4. The exemption holder or his agents must have a copy of this notice when undertaking the exempted activity, and must be able to produce that notice to a Fisheries Officer upon request.
- 5. The exemption holder may be assisted by up to 4 agents. Prior to undertaking the exempted activity the exemption holder must contact Senior Fisheries Officer James Sheppard on 88521861 or 0408 086 245 to nominate the names of each agent.
- 6. The exemption holder must not contravene or fail to comply with the *Fisheries Management Act 2007* or any regulations made under that Act, except where specifically exempted by this notice.

This notice does not purport to override the provisions or operation of any other Act including, but not limited to, the *Marine Parks Act 2007*. The exemption holder and his agents must comply with any relevant regulations, permits, requirements and directions from the Department of Environment, Water and Natural Resources when undertaking activities within a marine park.

Dated: 23 January 2018

SEAN SLOAN Executive Director Fisheries and Aquaculture Delegate of the Minister for Agriculture, Food and Fisheries

### HOUSING IMPROVEMENT ACT 2016

Rent Control

The Minister for Social Housing Delegate in the exercise of the powers conferred by the *Housing Improvement Act 2016*, does hereby fix the maximum rental per week which shall be payable subject to Section 55 of the *Residential Tenancies Act 1995*, in respect of each house described in the following table. The amount shown in the said table shall come into force on the date of this publication in the Gazette.

30 January 2018

Address of Premises	Allotment Section	<u>Certificate of Title</u> Volume/Folio	Maximum Rental per week payable
23 Castle Road, Christies Beach SA 5165	Allotment 272 Deposited Plan 7106 Hundred of Noarlunga	CT5245/27	\$0.00 Unfit for Human Habitation
Dated: 30 January 2018			JOHN HERRMANN busing Regulator and Registrar Office of Housing Regulation of Minister for Social Housing
	JUSTICES OF THE PEACE AC	Г 2005	
	SECTION 4		
Ap	pointment of Justices of the Peace for S	South Australia	
	Notice by the Commissioner for Consu	ımer Affairs	
I, Dini Soulio, Commissioner for Consume Act 2005, do hereby appoint the people list	er Affairs, delegate of the Attorney-Ge ed as Justices of the Peace for South At	neral, pursuant to section ustralia as set out below:	n 4 of the Justices of the Peace
Scott Glen Adkin Susan Bell Helen Joan Bowering Janet Fay Bowman Edi Vittorino Carlesso Eve Marjorie Carlin Belinda Jane Gore Louise Mary Pullman Alfred Frank Wildman			
For a period of ten years for a term comr Jodie Anne Barratt Patricia May Casey Tina Palma Dichiera Robert James Ellis Rosalinda Fieg Janet Hannaford Patricia Kathleen Dawn McKay David Michael Murada	nencing on 14 February 2018 and expi	ting on 13 February 2028	5:
For a period of ten years for a term comm Tina Caruso William James Cobbledick Helene Constantinou Julie Patricia Davenport Lesley Louise Gilling Samir Hasic Mary Catherine Hewett Karol Paul Klepczynski Bronwyn Leanne Lethborg Abbie Lillecrapp Rik Scott Morris	nencing on 21 February 2018 and expir	ing on 20 February 2028	3
For a period of ten years for a term comm Alex J Coates Bill Gonis Kenneth Richard Green Penelope Gregory Anthea Robin Lorenz Peter Michael Macklin-Shaw James Darren Materne Helen Marie Nagel Jason Ngatokorua Lee-Ann Oliver Cecilia Alice Schutz	nencing on 20 March 2018 and expirin	g on 19 March 2028:	
Dated: 23 January 2018			DINI SOULIO
			nissioner for Consumer Affairs elegate of the Attorney-Genera

### LIVESTOCK ACT 1997

SECTION 37

Declaration of a Livestock Standstill in Relation to

Decapod Crustaceans (Order Decapoda) and Polychaete Worms (Class Polychaeta)

Notice under the Livestock Act 1997 for the purpose of controlling or eradicating White Spot Disease.

This notice revokes the notice made by the Minister for Agriculture, Food and Fisheries on 14 February 2017 and published on 16 February 2017.

Notice by the Minister for Agriculture, Food and Fisheries.

By virtue of the provisions of the *Livestock Act 1997*, and for the purpose of controlling or eradicating the declared exotic disease White Spot Disease within the State of South Australia, I do hereby:

#### Part A

Prohibit the entry or importation into South Australia of:

- (1) live or dead crustaceans of the Order Decapoda, including but not limited to prawns, shrimps, crabs and yabbies, and live or dead polychaete worms of the Class Polychaeta, including and not limited to bristle worms, originating from
  - a. the Queensland infected area as described in Schedule 1 of this Notice, or
  - b. any commercial aquaculture crustacean farm within the Queensland infected area.
- (2) fittings used in connection with cultivation or commercial catch of live or dead crustaceans or polychaete worms described in subclause (1) unless such fittings have been cleaned and disinfected to remove all traces of crustacean and polychaete worms or crustacean and polychaete worm product. A record of the cleaning date, made in accordance with requirements imposed by the Queensland Department of Agriculture and Fisheries must be made available to an inspector upon request;
- (3) live or dead crustaceans and polychaete worms that have been in contact with either of the following:
  - (a) water that has held live or dead crustaceans or polychaete worms described in subclause (1); or
  - (b) fittings that have previously been used in connection with live or dead crustaceans or polychaete worms described in subclause (1) unless such fittings have been cleaned and disinfected to remove all traces of crustaceans and polychaete worms or crustacean and polychaete worm product. A record of the cleaning date, made in accordance with requirements imposed by the Queensland Department of Agriculture and Fisheries must be made available to an inspector upon request.

#### Part B

Exempt from Part A above, and permit the entry of, decapod crustaceans taken from the Queensland infected area, provided that:

- (a) they have first been processed as cooked product; and
- (b) they are securely packaged; and
- (c) they are transported directly to a point of sale in South Australia.

#### Part C

Exempt from Part A above, and permit the entry of, uncooked decapod crustaceans which have moved through (into, within and out of, including the loading and unloading of product into or from vehicles whilst in transit) the Queensland infected area may enter or be imported into South Australia if all of the following requirements in (a) to (d) are satisfied:

- (a) the uncooked decapod crustaceans originated from outside of the Queensland infected area; and
- (b) any bins or packaging or coverings containing uncooked decapod crustaceans remained intact and secured throughout the period of transit and are still intact and secured; and
- (c) the name, address, postcode and the State or Territory of the grower and/or the commercial fisher and the packer is clearly displayed on the outer covering of any bins or packaging; and
- (d) the uncooked decapod crustaceans are transported directly to a point of sale in South Australia for human consumption.

#### Part D

Exempt from Part A above, and permit the entry of, uncooked decapod crustaceans and polychaete worms that have been subject to gamma irradiation treatment within the Queensland infected area ('the product') may be moved to a destination in South Australia for the purpose of processing and/or on-selling for use as fishing bait if all of the following requirements in (a) to (d) are satisfied:

- (a) An inspector is notified no less than 48 business hours prior to the planned time of arrival of the product at the destination in South Australia of:
  - i. the name, address and contact details (telephone and email) of the person importing the product into South Australia; and
  - ii. the description of the product including species, weight, type of packaging and number of packages; and
  - iii. the estimated date and time of arrival of the product; and
- (b) the product must not come into contact with any untreated decapod crustaceans and polychaete worms sourced from within the Queensland infected area, after the gamma irradiation treatment; and
- (c) the product is moved into South Australia:
  - i. in refrigerated transport; and
  - ii. in sealed containers that only contain individually sealed packets of gamma irradiated product that are labelled with:
    - (1) date of capture, and
    - (2) origin of capture, and
    - (3) the symbols "50kGy" to indicated the product was irradiated with this dose, and
    - (4) the relevant gamma irradiation lot number,
  - iii. and the outer boxes are clearly marked as containing gamma irradiated product; and
  - iv. accompanied by a copy of the relevant Certificate of Irradiation; and
  - v. the SA Chief Inspector of Stock is informed in writing via email by the first person receiving the product in South Australia of the date and time of the arrival of the product at its destination, as soon as possible after it arrives (email details of SA Chief Inspector of Stock: pirsa.biosecuritysa@sa.gov.au).
- (d) the product is accompanied at all times by documentation that contains a statement to the effect that the product originated from the Queensland infected area and as a result, must be dealt with in accordance with the requirements in Part D, (a) to (d) of this Notice.

Part E

The decapod crustaceans or polychaete worms that have been subject to gamma irradiation treatment within the Queensland infected area (the product) and are intended for further processing or distribution in South Australia may be unloaded at the destination in South

Australia and processed or distributed for the purpose of use as fishing bait as required. It may then be further transported to a point of sale in South Australia for the purpose of use as fishing bait if all of the following requirements are met with respect to the product:

- (d) it is stored in a separate part of the processing facility to other products being processed; and
- (e) it remains identifiable with appropriate marks on containers and boxes with the lot number allocated to the product by the Treatment Facility and with the name of the Treatment Facility; and
- (f) a copy of the Certificate of Irradiation is kept with the product at all times prior to it being processed into final packaging; and
- (g) each individual container into which the processed product is finally packaged is clearly labelled with:
  - i. the name of the Treatment Facility; and
  - ii. the relevant lot number; and
  - iii. the details of the volume of product that was irradiated in that lot; and
  - iv. the symbols "50kGy" to indicate that the product was irradiated with this dose; and
- (e) any waste product produced during processing (for example, water or organic matter) is disposed of to either the public sewer (for water) or to a Waste Depot (for waste other than water); and
- (f) the product is accompanied at all times by documentation that contains a statement to the effect that the product originated from the Queensland infected area and as a result, must be dealt with in accordance with requirements Part E (a) to (f) of this Notice.

#### Part F

Exempt from Part A above, uncooked decapod crustaceans taken from the Queensland infected area that are defined as an excluded carrier in this Control Order may be imported into South Australia if all of the following requirements in (a) to (e) below are satisfied:

- (a) the excluded carriers are intended to be cooked for human consumption; and
- (b) any of the excluded carriers that are alive must not be returned to waters to which the SA Fisheries Management Act 2007 applies; and
- (c) any water used from holding or transporting of the live excluded carriers must be disposed of through the public sewer; and
- (d) any waste from holding, transporting and processing the excluded carriers (excluding the water described at (c) above) is disposed of to a Waste Depot.
- Note: any decapod crustaceans or polychaete worms originating from the Queensland infected area are likely to be subject to a permit or other regulatory requirement under Queensland law. The requirements in this Notice apply within South Australia and are separate and additional to any regulatory requirements under Queensland law.

This Notice shall remain in force until 31 January 2019 unless amended or revoked by subsequent Notice.

Dated: 17 January 2018

LEON BIGNELL MP Minister for Agriculture, Food and Fisheries

#### Definitions

In this Notice:

Certificate of irradiation means a certificate that:

- (a) Certifies that gamma irradiation treatment was applied to the product at the Treatment Facility on the date stated on the Certificate; and
- (b) Bears an individual lot number assigned by the Treatment Facility; and
- (c) Describes the product that was treated including the species and total weight of the product; and
- (d) Is signed by an employee of the Treatment Facility who is authorised to sign the certificate on behalf of the Treatment facility.

Clean and disinfect means cleaning and disinfection in accordance with the Queensland Biosecurity Act 2014, the Queensland Biosecurity Regulation 2016 and any guidelines or requirements imposed by the Queensland Department of Agriculture and Fisheries regarding the White spot disease of crustaceans.

Cooked product means product that have been cooked in premises approved by and under the control of the relevant state government agency that regulates food safety, to a minimum time and temperature standard where all the protein in the decapod crustaceans and polychaete worms is coagulated and no uncooked meat remains.

Decapod crustacean means any crustacean of the Order Decapoda and includes, but is not limited to: school, tiger and banana prawns, yabbies or pink nippers, shrimp, slipper lobsters, crabs and hermit crabs.

Excluded carrier means a white spot syndrome virus carrier that is:

- (a) a blue swimmer crab (Portunus armatus); or
- (b) a bug (lbacus spp. and Thenus spp.); or
- (c) a mud crab (Scylla spp.); or
- (d) a red champagne lobster (Linuparus trigonus); or
- (e) a slipper lobster (Scyllarides spp.); or
- (f) a spanner crab (Ranina ranina); or
- (g) a three-spotted crab (Portunus sanguinolentus); or
- (h) a tropical rock lobster (family Palinuridae).

Gamma irradiation treatment means treatment by irradiation at a gamma irradiation dose of at least 50 kilo Gray (kGy).

Inspector means an inspector appointed under the Livestock Act 1997.

Polychaete worm means any worm of the Class Polychaeta.

**Public sewer** means a sewer operated by a council or any other authority established under the Local Government Act 1999, a water supply authority (within the meaning of the Water Industry Act 2012), a State owned corporation (SA Water Corporation Act 1994 or a subsidiary of such a corporation) or any other public or local authority.

Treatment Facility means a treatment facility that applies gamma irradiation treatment to the decapod crustaceans.

Waste Depot means a place at which waste may be treated or stored in accordance with an approval under the Local Government Act 1999 or a place approved as a waste depot or waste facility under any other Act.

Waters to which the Fisheries Management Act 2007 applies has the same meaning as in section 5 of the Fisheries Management Act 2007.

White Spot disease of crustaceans means the disease that is caused by the virus Whispovirus (Family Nimaviridae), also known as infection with white spot syndrome virus.

#### SCHEDULE 1

The Queensland White spot disease of crustaceans infected area (hereto known as the Queensland infected area) comprises that portion of the State of Queensland, as follows:-

- (a) The local government areas of Redland City Council, Moreton Bay Regional Council, Logan City Council, Brisbane City Council, Ipswich City Council, Gold Coat City Council and the following localities from Sunshine Coast Regional Council: Bells Creek, Beerburrum, Booroobin, Bribie Island, Caloundra, Caloundra West, Coochin Creek, Crohamhurst, Kings Beach, Glass House Mountains, Golden Beach, Mount Mellum, Moffat Beach, Landsborough, Peachester, Pelican Waters and Shelly Beach; and
- (b) The waters of Morton Bay Marine Park bounded by Redland City Council, Brisbane City Council, Moreton Bay Regional Council and a line running generally north westerly from Amity Point on North Stradbroke Island to the southernmost point of Moreton Island and a line running generally westerly from Comboyuro Point Moreton Island to Skirmish Point on Bribie Island

A map of the above-described zones can be found at www.pir.sa.gov.au

### MINING ACT 1971

#### Determination of Statutory Forms under the Mining Act 1971

Notice is hereby given, of the determined manner and form of the statutory forms for use pursuant to the relevant sections of the *Mining* Act 1971.

Forms pursuant to the Mining Act 1971 and Mining Regulations 2011				
FORM NUMBER	TITLE	PART	SECTION	
5	Mineral claim: application for registration	Part 4	21(6)	
6	Mineral claim: surrender of registered claim	Part 4	26(4)	
7	Access claim: application for registration	Part 9A	63C(1)	
8	Access claim: application for renewal	Part 9A	63E(1a)	
9	Access claim: surrender of registered claim	Part 9A	63E(3)	
10	Mining Lease: application	Part 6	35(1)	
12	Retention lease: application	Part 6A	41B(1)	
13	Lease or licence: instrument of transfer	Part 12	83	
14	Lease or licence: surrender (or partial surrender)	Part 12	82	
15	Lease or licence: application for renewal	Parts 6, 6A, 8	38(3), 41D(2), 55(2)	
17	Miscellaneous Purposes Licence: Application	Part 8	53(1)	
21	Notice of entry on land	Part 9	58A	
22	Notice of use of declared equipment	Part 9	59(1a)	
23	Waiver of exemption: request	Part 1	9AA(1)	
24	Caveat against a mining tenement	Part 11A	73A(2)	
25	Caveat by consent	Part 11A	73A(2)	
27	Notice initiating negotiations with Native Title parties - section 63M	Part 9B	63M	
28	Private mine: royalty liability	Part 11B	73E	
29	Mineral exploration licence: application/renewal	Part 5	29(1), 30A(4)	
29ERA	Mineral Exploration Release Area (ERA): application	Part 5	29(1)	
30	Private mine: notice of application to vary of revoke the declaration of an area	Part 11B	73M	
31	Tenement Returns e-Lodgement (TReL) application	Part 12	76	
32	Application: 17A Reduced royalty for new mines	Part 3	17A(4)	
33	Private mine (PM): Notification of 'relevant event'	Part 11B	73EA(2)	

These forms become effective from 2 February 2018. Copies of these forms can be downloaded from <a href="https://www.dpc.minerals@sa.gov.au">www.dpc.minerals@sa.gov.au</a> or by contacting Mineral Tenements on 08 8463 3103.

PRU FREEMAN Deputy Executive Director Mineral Resources

FORM 05 MINERAL CLAIM: AF	Mining Act 1971 ("the Act") -		(		Government of South Australia	
USE THIS FORM TO:	Apply to register a mineral claim that	t you have pegged.				
Section A:	Applicant(s)					
	NAME OF COMPANY or INDIVIDUAL % SHARE				<b>O</b> List all	
Applicant 1	[]		[]	%	applicants and percentage share in the	
Applicant 2	[]	[] [] <b>%</b>				
Note: Each party must c	complete a separate copy of the	'applicant details' page at	ttached to this	s form.		
Section B:	Location of Claim					
Section, Hundred					Clearly define the area of the claim with	
Pastoral block					as much detail as possible.	
Land Title Reference	[]					
Local Council area	[]					
Area plan Section C:	The plan must show – • dimensions and coordinates/bearin • bearings and distances from land l • the proposed means of access fro All measurements taken for the p or other survey equipment on the Minerals Sought	ooundaries or other known poir n a public road. urposes of the plan must be		<sup>o</sup> S unit	taken from Google maps or other software are not sufficient.	
					OTick one box only.	
Mineral type	Mineral	Extractive Miner	als			
Mineral(s) sought				Specify the mineral name, not just the symbol e.g.		
					"Gold" not "Au".	
A list of minerals is found on list. <u>http://minerals.statedevel</u>	the SA commodity lopment.sa.gov.au/ data/assets/pdf	iile/0018/244224/Commodity_L	.ist.pdf			
Section D:	Pegging of Claim					
Pegging date	[]				Can be pegged by an agent of the	
Pegged by					applicant.	
Section E:	Shape of Claim					
ls the claim pegged in a regular shape	T Yes	I No			Shape of a regular claim is an	
If no, explain why the claim has not been pegged in a regular shape	[]				approximate rectangle. Length of the longest side must be <2kms.	

legener energe	-
If no, explain why the claim has not been pegged in a regular shape	[]

FORM 05 MINING ACT 1971		Version 1.4 January 2018	Page 1 of 5
	10 A		

#### Native title land Section F:

Does 'native title land' exist within the claim area?	T Yes	∏ No	Part 9B of the Act
	Native Title land means land where native title does or might exist, but does not include land where native title has been extinguished (as found or declared by an appropriate court). Land held under certain titles (including freehold and some perpetual leases) is <u>not</u> native title		procedures must be undertaken prior to the conduct of mining activities on 'native title land'.
	Act. The Minister may refuse an applicati	comply with the provisions of Part 9B of the on for a lease over native title land if the nable diligence to obtain the necessary	

### Section G:

### Owners of Land and Notice of Entry

Provide details of the land
owner(s) within the claim
area and date the Notice of
Entry (Form 21) was
served in accordance with
section 58A of the Act.

#### OR

Provide details agreements wi of land to auth lieu of a Notice

of the land the claim	Land Title Reference	Owner of land	Date Notice of Entry served on owner or agreement	OA copy of each land title (less than 3
the Notice of 1) was ordance with	[]	11	.[1]	months old), proving land ownership,
the Act.		[]	II	must be attached.
s of any ith owner(s) iorise entry in e of Entry.	0.			Copy of Form 21 and proof of service or a negotiated agreement <b>must be</b> <b>attached</b> .

Note: A Notice of Entry must have been served on all relevant owners of land e.g. pastoral leasee, native title party and/or petroleum exploration licence holder.

### Section H:

.

### Exempt Land

Does 'exempt land' exist within the claim area?	T Yes		∏ No		Section 9 of the Act sets out all
	If no, please proceed to Section I.				
	Certain land is exempt from exploration or mining, and cannot be explored or mined without permission from the landowner.			Oldentify exempt land in the area plans provided.	
	Owner of land	Details of	exempt land	Feature(s) giving rise to exempt status	CLand may be considered exempt
Provide details of any		[]		11	even if the mining operations are not on
'exempt land' within the claim area and identify the	[]	Π		[]	that land (e.g. the mining operations are on a
feature(s) giving rise to the exempt status.	[]	[]		[]	neighbouring property, but within
	[]	[]		[]	400 metres of a home).
		birs.			0
Provide details of any	0				A copy of the each waiver <b>must be</b>
waiver of exemption(s) that	[]				attached.
has been negotiated.	[]				

FORM 05 MINING ACT 1971		Version 1.4 January 2018	Page 2 of 5

### Section I:

### Application Checklist

Ensure the following	
items are included with	
your application (where	
applicable) in order for it	Ł
to be valid.	

Section	Item	Applications
A. Applicant Details	A separate copy of the 'Applicant details' page has been completed and attached for each applicant	must contain these items (as applicable) in order to be
B. Location of Claim	$\hfill \square$ A detailed plan show ing the location of the claim and the coordinates of the pegs	valid.
	A copy of each title, less than 3 months old, evidencing ow nership of the land	information may be requested before
G. Owners of Land & Notice of Entry	$\hfill\square$ A copy of each Notice of Entry to land and proof of service	application is accepted for registration.
	A copy of any agreement w aiving Notice of Entry, signed by all parties	
H. Exempt Land	A copy of any Waiver of Exemption that has been completed. These must be submitted before mining operations can begin.	
K. Payment Details	Payment details below are complete, including the correct fee amount	

### Section J: Declaration that application is complete and accurate

I declare the information provided in this application is complete and accurate, and meets the requirements of section 21(7) of the Act and regulation 13(1) of the Mining Regulations 2011.

APPLICANT 1	Indiv	idual or Company Representative 1	Indivi	dual's Witness or Company Representative 1	<b>O</b> Ensure that
Print Name	1.	11	2.		applicants sign in the order listed in Section A.
Signature	1.	[]	2.	[]	
APPLICANT 2	Indiv	idual or Company Representative 2	Indivi	dual's Witness or Company Representative 2	
Print Name	1.	Π	2.		
Signature	1.	Π.	2.	[]	

COMPANY: Sign in accordance with the Corporations Act 2001. If agent, written authority must be provided.

INDIVIDUAL: Signature must be witnessed by a person who is not a beneficiary of the application (e.g. not a joint applicant).

Note: A mineral claim may only be registered if the process required under the *Mining Act 1971* has been undertaken. An application to register a Mineral Claim that has not been validly established cannot be registered.

Please refer to Section K on page 4 for Payment Details

FORM 05	MINING ACT 1971	Version 1.4 January 2018	Page 3 of 5
---------	-----------------	--------------------------	-------------

Section K:	Payment Details		
Fee	Mineral claim – application for registration	\$ []	Refer to the
Payment method	<ul> <li>Cash - in person only. Do not post.</li> <li>Cheque - made out to 'DSD'</li> <li>Money Order</li> <li>Credit Card - DSD to contact applicant for card details</li> <li>Credit Card - details below - Visa / MasterCard (circle one)</li> </ul>	OFFICE USE ONLY RECEIPT	schedule for the applicable fee.
Card number	П		
Expiry MM/YYYY	[] CVV security code	CVV Code is the last 3 digits	
Cardholder name	[]	printed in the signature block on the back of	
Cardholder signature			the credit card.

FORM	05	MINING ACT 1971	Version 1.4 January 2018	Page 4 of 5	ĺ.
------	----	-----------------	--------------------------	-------------	----

FORM 05	Mining Act 1971 ("the Act"	') - Part 4		Government of		
MINERAL CLAIM: AP	PLICANT DETAILS		TRAN	South Australia		
USE THIS FORM TO:	Provide the details of a new clier One company or one invidual pe	nt, or provide updated details for a er page only. No joint names.	an existing client.			
This applicant's percentage share	[] %	Applicant number	[] of []	Provide the total number of applicants.		
Applicant type:	🗖 Company					
Company name	[]	Ølf				
ABN	[]	ACN	[]	'Company', provide <b>registered</b>		
Registered address line 1	Π		17-	business street		
Registered address line 2	[]			address, and either an ABN		
Suburb / Locality	Π		[ State Postc	or ACN.		
	🗖 Individual			clients need to attach a copy of their certificate		
Surname	[]	Given names	[]	of business registration.		
Applicant Contac	t Details 🛛 Postal addre	ss is the same as company regis	stered address above			
Postal Address Line 1	[]			Provide a		
Postal Address Line 2	[]	postal address if it is different to the				
Suburb / Locality	1Ĵ		State Postc	ode registered business street address.		
Email	[]		<u>,</u>	audress.		
Website	[]					
Telephone	[]	Mobile	[]			
Contact Person f	or Queries					
Contact Name	[]	Position title	[]	CA contact person must		
Email	[]			be nominated for each client.		
Telephone	[]	Mobile	[]			
Do you consent to receiving the Department regarding to	electronic correspondence from enement matters?	T Yes	∏ No			
Certified Correct						
Name						
Signature	[]			certified by any appropriate person.		

FORM 05	MINING ACT 1971	Version 1.4 January 2018	Page 5 of 5
---------	-----------------	--------------------------	-------------

FORM 06	Mining Act 1971 ("the Act") - I		overnment of				
MINERAL CLAIM: S	URRENDER OF REGISTERED	Ser Se	outh Australia				
USE THIS FORM TO:	0: Surrender a mineral claim that is currently registered.						
Section A:	Applicant(s)						
	NAME OF COMPANY	or INDIVIDUAL	% SI	HARE	<b>O</b> List all		
Applicant 1	[]		[]	%	applicants and percentage		
Applicant 2			[]	%	share in the application.		
Note: Each party mus	t complete a separate copy of the	'applicant details' page af	tached to th	nis form.			
Section B:	Claim details						
Mineral claim number		Expiry date					
Claim location	[]	[]					
Holder name(s) and	[1.] %						
percentage share	[2.]						
Section C:	Removal of pegs (not re	quired if claim identified in a	alternate ma	nner)			
Pegs removal date	[]				Pegs must be removed before		
Pegs removed by	[]				surrender of claim.		
Section D:	Contact person						
Contact name	[]	Position title []			Contact person must be nominated		
Email	11				for any queries.		

# **Section E:** Declaration that application is complete and accurate

I declare the information provided in this application is complete and accurate.

Do you consent to receiving electronic correspondence from the Department regarding tenement matters?

Telephone

APPLICANT 1	Indiv	idual or Company Representative 1	Indivi	dual's Witness or Company Representative 1	CEnsure that
Print Name	1.		2.		applicants sign in the correct order listed in Section A.
Signature	1.	Π	2.	[]	
					1
APPLICANT 2	Indiv	idual or Company Representative 2	Individual's Witness or Company Representative 2		]
Print Name	1.	Π	2.	[]	
Signature	1.	[]	2.	[]	

Mobile

T Yes

∏ No

COMPANY: Sign in accordance with the Corporations Act 2001. If agent, written authority must be provided.

INDIVIDUAL: Signature must be witnessed by a person who is not a beneficiary of the application (e.g. not a joint applicant).

FORM 06	MINING ACT 1971	Version 1.3 – January 2018	Page 1 of 2

FORM 06	Mining Act 1971 ("the Act"	) - Part 4	Gov Gov	ernment of		
MINERAL CLAIM: AP	MINERAL CLAIM: APPLICANT DETAILS South Australia					
USE THIS FORM TO:	Provide the details of a new clier One company or one invidual pe		an existing client.			
This applicant's percentage share	[] %	Applicant number		Provide the total ber of applicants.		
Applicant type:	Company					
Company name	[]			Ølf 'Company',		
ABN	[]	ACN	11	provide registered		
Registered address line 1	[]			business street		
Registered address line 2	[]			address, and either an ABN or ACN.		
Suburb / Locality	[]		[] [] State Postcode	New company		
	🗖 Individual			clients need to attach a copy of their		
Surname	[]	Given names	11.	certificate of business registration.		
Applicant Contac	t Details 🛛 🗖 Postal addre	ss is the same as company regis	stered address above			
Postal Address Line 1	[]			Provide a postal address		
Postal Address Line 2	[]			if it is different		
Suburb / Locality	[]		State Postcode	registered business street		
Email	[]		1 1 1 1 1 1 1 1 1 1 1 1 1 1 1 1 1 1 1 1	address.		
Website	[]					
Telephone	[]	Mobile	11			
Contact Person f	or Queries					
Contact Name	[]	Position title	11	OA contact person must		
Email	[[.]]			be nominated for each client.		
Telephone	[]	Mobile	IT			
Do you consent to receiving the Department regarding to	electronic correspondence from enement matters?	T Yes	□ No			
Certified Correct						
Name	fl			May be certified by any		
Signature	[]			appropriate person.		

FORM 06	MINING ACT 1971	Version 1.3 – January 2018	Page 2 of 2
---------	-----------------	----------------------------	-------------

FORM 07	Mining Act 1971 ("the Act") - Pa	art 9A	C		Government of
ACCESS CLAIM: AP	South Australia				
USE THIS FORM TO:	Apply to register an access claim that	you have pegged.			
Section A:	Applicant(s)				
	NAME OF COMPANY or	INDIVIDUAL	% SHA	RE	OList all
Applicant 1	[]		[]	%	applicants and percentage share in the
Applicant 2	[]		[]	%	application.
Note: Each party must c	omplete a separate copy of the 'ap	oplicant details' page	attached to this	form.	
Section B:	Details of tenement				
Existing sub-surface stratum tenement number	[]				OThe existing sub- surface tenement
Section	0	Hundred	[]		must be immediately below the area of the
Pastoral block	[]				access claim.
Land Title reference	[]				
Local Council area	[]				
Area plan	A detailed plan of the location of the claim must be attached. The plan must show – • dimensions and coordinates/bearings of claim boundaries; and • bearings and distances from land boundaries or other known points; and • the proposed means of access from a public road. All measurements taken for the purposes of the plan must be taken with a GPS unit or other survey equipment on the ground from each post.			Co-ordinates taken from Google maps or other software are not sufficient.	

### Section C: Pegging of Claim

Pegging date	Π	Can be pegged by an agent of the
Pegged by		applicant.

### Section D: Declaration that application is complete and accurate

I declare the information provided in this application is complete and accurate, and meets the requirements of section 63C(1) of the Act .

APPLICANT 1	Indiv	idual or Company Representative 1	Indivi	dual's Witness or Company Representative 1	CEnsure that
Print Name	1.		2.		applicants sign in the correct order, as listed in Section A.
Signature	1.	11	2.	0	
-					]
APPLICANT 2	Indiv	idual or Company Representative 2	Indivi	dual's Witness or Company Representative 2	
Print Name	1.	[]	2.	[]	
Signature	1.	11	2.	Π	

COMPANY: Sign in accordance with the Corporations Act 2001. If agent, written authority must be provided.

INDIVIDUAL: Signature must be witnessed by a person who is not a beneficiary of the application (e.g. not a joint applicant).

#### Please refer to Section E on page 2 for Payment Details

FORM 07	MINING ACT 1971	Version 1.4 January 2018	Page 1 of 3
		,	~

nent details			
claim – application for renewal	\$]	Refer to the current fee	
Cash - in person only. Do not post.       OFFICE USE ONLY         Cheque - made out to 'DSD'       RECEIPT         Money Order       Credit Card - DSD to contact applicant for card details         Credit Card - details below - Visa / MasterCard (circle one)       Circle one)			
CVV Security Code	[[	CVV Code is the last 3 digits printed in the signature block on the back of the credit card.	

422

FORM 07

MINING ACT 1971

FORM 07	Mining Act 1971 ("the Act"	') - Part 9A	Gov	ernment of
ACCESS CLAIM: API			TRA	th Australia
USE THIS FORM TO:	Provide the details of a new clier One company or one invidual pe		r an existing client.	
This applicant's percentage share	[] %	Applicant number	[] of [] Or nur	Provide the total nber of applicants.
Applicant type:	🗖 Company			
Company name	Π			<b>Ø</b> lf
ABN	[]	ACN		'Company', provide <b>registered</b>
Registered address line 1	[]			business street
Registered address line 2	[]			address, and either an ABN or ACN.
Suburb / Locality	[]		[] [] State Postcode	New company
	🗖 Individual			clients need to attach a copy of their
Surname	[]	Given names	II.	certificate of business registration.
Applicant Contac	t Details 🛛 🗖 Postal addre	ss is the same as company reg	istered address above	
Postal Address Line 1	[]			Provide a
Postal Address Line 2	[]			if it is different to the
Suburb / Locality			State Postcode	registered business street address.
Email	[]			address.
Website	[]			
Telephone	[]	Mobile	11	
Contact Person f	or Queries	-		
Contact Name	[]	Position title	[]	A contact
Email	[]	1		person <b>must</b> be nominated for each client.
Telephone	11	Mobile	T	
Do you consent to receiving electronic correspondence from the Department regarding tenement matters?				
Certified Correct				
Name	[]			May be certified by any
Signature	[]			appropriate person.

FORM 07	MINING ACT 1971	Version 1.4 January 2018	Page 3 of 3

FORM 08	Mining Act 1971 ("the Act") - Part 9A			Government of
ACCESS CLAIM: A	South Australia			
USE THIS FORM	To apply to renew an access claim that is currently registered.			
Section A:	Applicant(s)			
	NAME OF COMPANY or INDIVIDUAL	% SH	IARE	OList all
Applicant 1	[]	[]	%	applicants and percentage share in the
Applicant 2	[]	[]	%	application.
Note: Each party must	t complete a separate copy of the 'applicant details' pag	e attached to th	is form.	
Section B:	Claim details			
Access claim number	[]			Multiple claims may be listed.
Location of claim	Π			<b>O</b>

Access claim number		Multiple claims may be listed.	
Location of claim	[]		Attach additional
Holder name(s) and	[1.]	%	information as
percentage share	[2.]	%	necessary.
Access claim number			
Location of claim	1		
Holder name(s) and	[1.]	%	
percentage sháre	[2.]	%	

### Section C: Contact person

Contact name	[]	Position title	[]	Contact person must be nominated
Email	[]			for any queries.
Telephone	[]	Mobile	[]	
Do you consent to receiving electronic correspondence from the Department regarding tenement matters?		T Yes	∏ No	

### Section D: Declaration that application is complete and correct

I declare the information provided in this application is complete and accurate, and meets the requirements of regulations 27(1) and 27(3) of the Mining Regulations 2011.

APPLICANT 1	Indiv	idual or Company Representative 1	Individual's Witness or Company Representative 1		@Ensure that
Print Name	1.		2.	Π	applicants sign in the correct order, as listed in Section A.
Signature	1.	П	2.	[]	
APPLICANT 2	Indiv	idual or Company Representative 2	Indivi	dual's Witness or Company Representative 2	
Print Name	1.		2.	[]	
Signature	1.	Π	2.	[]	

COMPANY: Sign in accordance with the Corporations Act 2001. If agent, written authority must be provided.

INDIVIDUAL: Signature must be witnessed by a person who is not a beneficiary of the application (e.g. not a joint applicant).

#### Please refer to Section E on page 2 for Payment Details

FORM 08	MINING ACT 1971	Version 1.3 – January 2018	Page 1 of 3

Section E:	Payment details			
Fee	Access claim – application for rer	newal	<b>(\$</b> ]	Refer to the
Payment Method	Cash - in person only. Do no Cheque - made out to 'DSD' Money Order Credit Card - DSD to contact Credit Card - details below -		OFFICE USE ONLY RECEIPT	schedule for the applicable fee.
Card Number	[]			
Expiry MM/YYYY	[] cv	V Security Code	11	CVV Code is the last 3 digits printed in the
Cardholder Name Cardholder Signature	u U			signature block on the back of the credit card.

Page 2 of 3

FORM 08	Mining Act 1971 ("the Act	.") - Part 9A	Gov	ernment of
ACCESS CLAIM: APP	PLICANT DETAILS		Sou Sou	th Australia
USE THIS FORM TO:	Provide the details of a new clie One company or one invidual p	ent, or provide updated details for er page only. No joint names.	an existing client.	
This applicant's percentage share	[] %		[] of [] Or nur	Provide the total nber of applicants.
Applicant type:	Company			
Company name	11			<b>O</b> lf
ABN	[]	ACN	[]	'Company', provide <b>registered</b>
Registered address line 1			~	business street
Registered address line 2	11			address, and either an ABN or ACN.
Suburb / Locality	11		] [] State Postcode	New company
	🗖 Individual			clients need to attach a copy of their certificate
Surname	11	Given names	[]	of business registration.
Applicant Contac	t Details 🛛 🗖 Postal addre	ess is the same as company regi	stered address above	
Postal Address Line 1	11			Provide a postal address if
Postal Address Line 2	[]			it is different to the registered
Suburb / Locality	11		] [] State Postcode	business street address.
Email	[]			
Website	11			
Telephone	11	Mobile	[]	
Contact Person f	or Queries			
Contact Name		Position title	[]	A contact person must be
Email	[]			nominated for each client.
Telephone	11	Mobile	Π	
Do you consent to receivin from the Department rega	ng electronic correspondence rding tenement matters?	T Yes	□ No	
Certified Correct				
Name	[]			May be certified by any
Signature	11			appropriate person.

PORMIOS MINING ACT 1971 Version 1.5 – January 2016 Page 3 615	FORM 08	MINING ACT 1971	Version 1.3 – January 2018	Page 3 of 3
---	---------	-----------------	----------------------------	-------------

FORM 09	Mining Act 1971 ("the Act") -			ļ	G S	overnment of outh Australia
USE THIS FORM TO:	Surrender an access claim that is cu				TRN	
Section A:	Applicant(s)					
	NAME OF COMPANY	or INDIVIDUAL		% SH	IARE	OList all
Applicant 1	[]			[]	%	applicants and percentage share in the
Applicant 2	[]			[]	%	application.
Note: Each party must	t complete a separate copy of the	applicant details'	' page attacl	ned to thi	s form.	
Section B:	Claim details					
Access claim number	[]	Expiry date	e []			Attach additional
Location of claim	Π					required.
Holder name(s) and percentage share	[1.]				[%	
polocinage chare	[2.]				%	
Section C:	Removal of pegs (Not re	equired if claim wa	s identified ir	n an alterr	nate manner	)
Pegs removal date	Π					Pegs must be
Pegs removed by	[]					surrender of claim.
Section D:	Contact person					
Contact name	D	Position title	[]			Contact person must be nominated
Email	[]	·				for any queries.
Telephone	[]	Mobile				
Do you consent to receivi Department regarding ter	ng electronic correspondence from the mement matters?	T Yes	∏ No			

#### Declaration that application is complete and accurate Section E:

I declare the information provided in this application is complete and accurate.

APPLICANT 1	Indivi	idual or Company Representative 1	Indivi	dual's Witness or Company Representative 1	CEnsure that
Print Name	1.	[]	2.		applicants sign in the correct order, as listed in Section A.
Signature	1.	Π	2.	Π	
APPLICANT 2	Indivi	idual or Company Representative 2	ual or Company Representative 2 Individual's Witness or Company Representative 2		
Print Name	1.	[]	2.	[]	
Signature	1.	[]	2.		

COMPANY: Sign in accordance with the Corporations Act 2001. If agent, written authority must be provided.

INDIVIDUAL: Signature must be witnessed by a person who is not a beneficiary of the application (e.g. not a joint applicant).

FORM 09	MINING ACT 1971	Version 1.3 – January 2018	Page 1 of 2
---------	-----------------	----------------------------	-------------

FORM 09 ACCESS CLAIM: AF	Mining Act 1971 ("the A	ct") - Part 4		vernment of th Australia
USE THIS FORM TO:	Provide the details of a new cl One company or one individua			
This applicant's percentage share	[] %	Applicant number		Provide the total umber of applicants
Applicant type:	Company			
Company name	[]			Ølf
ABN	[]	ACN	[]	'Company', provide <b>registered</b>
Registered address line 1	[]		·	business street
Registered address line 2	[]			address, and either an ABN or ACN.
Suburb / Locality	[]		]    State Postcode	New company
	🗌 Individual		otate rostoode.	clients need to attach a copy o
Surname		Given names	U	their certificate of business registration.
Applicant Contac	t Details Postal addre	ess is the same as company	registered address above	
Postal Address Line 1	[]			Provide a
Postal Address Line 2	[]			<ul> <li>postal address it is different to the registered</li> </ul>
Suburb / Locality	[]		]    State Postcode	business street address.
Email	[]		State Postcode	-
Website	[]			-
Telephone	[]	Mobile		-
Contact Person f	or Queries	1		
Contact Name	[]	Position title		ØA contact
Email	[]	1		<ul> <li>person must b nominated for each client.</li> </ul>
Telephone	[]	Mobile	[]	
Do you consent to receivi from the Department rega	L ng electronic correspondence rding tenement matters?	T Yes	□ No	
	applicant's details ar	e correct	1	
Name	[]			May be
Signature				certified by any appropriate person

FORM 09 MINING ACT 1971	Version 1.3 – January 2018	Page 2 of 2
-------------------------	----------------------------	-------------

FORM 10 MINING LEASE: APP	Mining Act 1971 ("the Act") - Part 6 PLICATION		ļ		Government of South Australia		
USE THIS FORM TO:	Apply for a mining lease for minerals or extr	active minerals.					
Section A:	Applicant(s)						
	NAME OF COMPANY or IND	VIDUAL	% S⊦	IARE	<b>O</b> List all		
Applicant 1	[]		[]	%	applicants and percentage		
Applicant 2	[]		LI	%	share in the application.		
Note: Each party must	complete a separate copy of the 'applic	cant details' page atta	ched to th	is form.			
Section B:	Project Name						
	NAM	E OF PROJECT			Nominate a name for your project.		
Section C:	Class of mining lease sou	ght					
Mineral type	Mineral Lease (ML)	Extractive Minerals	Lease (EM	_)	Information provided in this		
Mineral(s) sought	[]				section must be consistent with that		
					provided in the mining proposal.		
	[]				0		
	[]				Undicate whether you intend to seek		
Section 39 Authorisation	TYes INO				Section 39 authorisation.		
A list of minerals is found on list: http://minerals.statedeve	the SA commodity lopment.sa.gov.au/ data/assets/pdf_file/0018	/244224/Commodity List.	pdf				
	plying for Section 39 Authorisation, which may lineral Lease, is contained in Appendix A.	(if approved) allow you to	recover mir	nerals on ar	n Extractive Minerals Lese		
Section D:	Lease area						
The w hole of the land of lease (RL) number(s):	comprised in mineral claim (MC) or retention	Π			Provide all MC and RL numbers for the application area.		
The portion of the land or RL number(s):	show n on the attached plan, comprised in MC	[]					
Local Council area		ω.			Co-ordinates		
Local Council area For applications over a portion of the MC or RL area, a detailed plan of the location of the lease must be attached. The plan must show – • dimensions and coordinates/bearings of claim boundaries; and • bearings and distances from land boundaries or other known points; and • the proposed means of access from a public road. All measurements taken for the purposes of the plan must be taken with a GPS unit or other survey equipment on the ground from each post.					<ul> <li>taken from Google maps or other software are not sufficient.</li> </ul>		

	-		
FORM 10	MINING ACT 1971	Version 1.1 – January 2018	Page 1 of 9

### Section E: Native title land

Does 'native title land' exist within the claim area?	T Yes	No No	Part 9B of the Act
	Native Title land means land where native title does or might exist, but does not include land where native title has been extinguished (as found or declared by an appropriate court). I Land held under certain titles (including freehold and some perpetual leases) is <u>not</u> native title		procedures must be undertaken prior to the conduct of mining activities on 'native title land'.
	Act. The Minister may refuse an applicati	comply with the provisions of Part 9B of the on for a lease over native title land if the nable diligence to obtain the necessary	

### Section F:

### Owners of Land and Notice of Entry

Provide details of the land owner(s) within the claim area and date the Notice of Entry (Form 21) was served in accordance with section 58A of the Act.	Land Title Reference	Owner of land	Date Notice of Entry served on owner or agreement	CA copy of each land title (less than 3
	[]	П	.[1]	months old), proving land ownership, must be attached.
	[]	П	[]	
OR				Copy of Form 21 and proof of service
Provide details of any agreements with owner(s) of land to authorise entry in lieu of a Notice of Entry.	[]			or a negotiated agreement <b>must be attached</b> .

Note: A Notice of Entry must have been served on <u>all</u> relevant owners of land e.g. pastoral leasee, native title party and/or petroleum exploration licence holder.

### Section G:

### Exempt Land

Does 'exempt land' exist within the claim area?	T Yes	OSection 9 of the Act sets out all				
	If no, please proceed to Section	n I.			categories of exempt land.	
	Certain land is exempt from exp permission from the landowner. Note: Exempt land categories - Lawfully and genuine orchard or vineyard; - Situated within 400 m residence; or - Situated within 150 m	Oldentify exempt land in the area plans provided.				
	Owner of land	Details of	exempt land	Feature(s) giving rise to exempt status	QLand may be considered exempt	
Provide details of any	[] []	1		11	even if the mining operations are not on	
'exempt land' within the claim area and identify the	[] []	]		T	that land (e.g. the mining operations	
feature(s) giving rise to the exempt status.	[] [	]			are on a neighbouring property, but within	
	[] [			[]	400 metres of a home).	
	[]				• A copy of the each waiver <b>must be</b>	
Provide details of any waiver of exemption(s) that has been negotiated.	[]				attached.	
	[]					

FORM 10 MINI	NG ACT 1971 Ver	ersion 1.1 – January 2018	Page 2 of 9
--------------	-----------------	---------------------------	-------------

Ensure the	Section	Item	Applications
following items are included with your application (where applicable) in order for it to be valid.	A. Applicant Details	A separate copy of the 'Applicant details' page has been completed and attached for each applicant	must contain these items (as applicable) in order to be
	D. Lease Area	A plan show ing the MC/RL area and proposed lease area (if applicable)	valid.
	F. Owners of Land & Notice of Entry	<ul> <li>A copy of each Notice of Entry to land and proof of service</li> <li>A copy of any agreement waiving Notice of Entry, signed by both</li> </ul>	Further information may be requested before application is
	G. Exempt Land F. Calculation of Fees	A copy of any Waiver of Exemption that has been completed. These must be submitted before mining operations can begin.	accepted for registration.
		Capital cost declaration	
	H. Payment Details	Payment details below are complete, including the correct fee amount	
	Mining Proposal	A mining proposal document that meets the requirements of section 35(1)of the Act The relevant Ministerial determination	

431

### Section E: Attachments

### Section F: Calculation of Fees Payable

				FEES	CRefer to the
All Lease Applications	Application for a mining lease - Base Component			11	current fee schedule for the applicable
	Application for a mining lease – Advertising Com	nponent	\$	11	Annual production
Extractive Minerals Lease Applications (Tick One Only)	Annual production of less than 100,000 tonnes			11	as estimated in the mining proposal document or attach information.
OR Mineral Lease Applications (Tick One Only)	Within the area of a council or a reserve - capital cost of < \$1,000,000 Within the area of a council or a reserve - capital cost of >= \$1,000,000 Outside the area of a council or a reserve - capital cost of < \$1,000,000	Capital Cost Declaration	\$	11	Attach <b>Capital cost</b> calculation. Refer to Appendix below.
	Utside the area of a council or a reserve - capital cost of >= \$1,000,000				

### Section G: Declaration that application is complete and accurate

I declare the information provided in this application and the attached mining proposal is complete and accurate, and meets the requirements of section 35(1) of the Act and regulations 30(1) and 30(2) (and the relevant published Ministerial determination under regulation 30(3)) of the Mining Regulations 2011.

APPLICANT 1	Indiv	idual or Company Representative 1	Indivi	dual's Witness or Company Representative 1	CEnsure that
Print Name	1.		2.	[]	applicants sign in the order listed in Section A.
Signature	1.	11	2.	Ū	
APPLICANT 2	Indiv	idual or Company Representative 2	Indivi	dual's Witness or Company Representative 2	-
Print Name	1.		2.		
Signature	1.	11	2.		

#### COMPANY: Sign in accordance with the Corporations Act 2001. If agent, written authority must be provided.

 INDIVIDUAL: Signature must be witnessed by a person who is not a beneficiary of the application (e.g. not a joint applicant).

 FORM 10
 MINING ACT 1971
 Version 1.1 – January 2018
 Page 3 of 9

30 January 2018
-----------------


Section H:	Payment Details				
Fee	Total of Fees from Section F	\$ []		ORefer to the current fee schedule	
Payment method	Cash - in person only. Do no Cheque - made out to 'DSD' Money Order Credit Card - DSD to contact Credit Card - details below		OFFICE USE ONLY RECEIPT	for the applicable fee.	
Card number	Π				
Expiry MM/YYYY	Π	CVV Security Code	[]	CVV Code is the last 3 digits printed in	
Cardholder name Cardholder signature	п п			last 3 digits printed in the signature block on the back of the credit card.	

FORM 10	MINING ACT 1971	Version 1.1 – January 2018	Page 4 of 9

### 30 January 2018 THE SOUTH AUSTRALIAN GOVERNMENT GAZETTE

FORM 10	Mining Act 1971 ("the Act	.") - Part 6		vernment of		
MINING LEASE: APPLICANT DETAILS South Australia						
USE THIS FORM TO:	Provide the details of a new clie One company or one invidual p		or an existing client.			
This applicant's percentage share	[] %	Applicant number		Provide the total umber of applicants.		
Applicant type:	Company					
Company name	[]			Ølf		
ABN	[]	ACN	[]	'Company', provide <b>registered</b>		
Registered address line 1	[]			business street		
Registered address line 2	[]			address, and either an ABN or ACN.		
Suburb / Locality	[]		]    State Postcode	New company		
	🗖 Individual			clients need to attach a copy of their certificate		
Surname	[]	Given names	[]	of business registration.		
Applicant Contac	t Details Postal addre	ess is the same as company re	gistered address above			
Postal Address Line 1	[]			Provide a		
Postal Address Line 2	[]			<ul> <li>postal address if it is different to the registered</li> </ul>		
Suburb / Locality	[]		]    State Postcode	business street address.		
Email	[]			-		
Website	[]					
Telephone	[]	Mobile	[]			
Contact Person f	for Queries					
Contact Name	[]	Position title	[]	A contact person must be		
Email	[]	-		nominated for each client.		
Telephone	[]	Mobile	11			
Do you consent to receivi from the Department rega	ng electronic correspondence arding tenement matters?	T Yes	☐ No			
Certified Correct						
Name	[]			May be certified by any		
Signature				appropriate person.		

FORM 10	MINING ACT 1971	Version 1.1 – January 2018	Page 5 of 9





#### APPENDIX A: SECTION 39 AUTHORISATION

- Applicants who wish to recover, use and sell, or dispose of:
  - (a) extractive minerals produced as a result of mining operations on a mineral lease; or
  - (b) minerals produced as a result of mining operations on an extractive minerals lease

may apply to the Minister under section 39(2) and 39(7) of the Act respectively for authorisation to do so ("Section 39 Authorisation").

Applicants who wish to seek Section 39 Authorisation must demonstrate that the secondary material (being the extractive mineral produced as a result of mining operations on a mineral lease, or the mineral produced as a result of mining operations on an extractive minerals lease) is produced during the recovery or processing stage of the primary mining operations.

Please note section 39(3) of the Act requires the Minister, in considering an application detailed under (a), to consult with relevant owners of land. This may result in the refusal of the application, or grant subject to specific conditions.

For more information about applying for Section 39 Authorisation, contact Mineral Resources on (08) 8463 3103.

#### APPENDIX B: MINING LEASE AND MISCELLANEOUS PURPOSES LICENCE ASSESSMENT FEE

The following information is provided as a guide only.

#### EXTRACTIVE MINERALS LEASE APPLICATIONS:

The calculation of the assessment fee for an Extractive Minerals Lease application is based on the estimated annual production for the proposed operation.

The declared *estimated annual production* will be assessed in accordance with the Mining Lease Proposal lodged with the application for the Extractive Minerals Lease.

Please refer to the current Schedule of fees under the Mining Act 1971 for the fee payable.

#### MINERAL LEASE AND MISCELLANEOUS PURPOSES LICENCE APPLICATIONS:

The calculation of the assessment fee for a Mineral Lease and a Miscellaneous Purposes Licence application is now based on the *capital cost* and location of the proposed lease and/or licence. *Capital cost* has been defined in the Regulations to provide clarity on what costs applicants are required to consider when calculating and declaring the total *capital cost*. It only includes costs incurred or reasonably expected to be incurred prior to operations commencing.

Applicants who require a combination of several mining tenements for a single project, i.e. a combination of a Mineral Lease and one or more Miscellaneous Purposes Licences, should discuss this requirement with the Department prior to submitting their applications. Applicants will be encouraged to submit a consolidated package of applications as the Department has the discretion to waive multiple assessment fees ensuring the total cost of the fee is capped and commensurate with the complexity of the applications.

#### Mining Regulations 2011 – regulation 3 – Interpretation capital cost means—

- (c) in relation to a mining lease, the aggregate of the costs incurred or reasonably expected to be incurred before operations constituting the mining or recovery of minerals commence under the lease; or
- (d) in relation to a miscellaneous purposes licence, the aggregate of the capital costs incurred or reasonably expected to be incurred under or in connection with the licence, including costs associated with any of the following:
- (e) engineering, planning or design work;
- f) works associated with open pit development or underground working development;
- (e) constructing or installing infrastructure for the operations including-
- (i) pit and underground infrastructure; and
- (ii) fixed plant; and
- (iii) rock and tailings waste storage facilities; and
- (iv) buildings, powerlines, bores and roads;
- (f) constructing or installing structures, or undertaking earthworks, to prevent, or limit, damage to or impairment of, the environment by the operations;

(g) measures associated with the assessment, management, limitation and remediation of the environmental impacts of the operations;

|--|

(h) making provision for contingencies, excluding any costs incurred or reasonably expected to be incurred in acquiring land or constructing or installing infrastructure outside the area of the mining lease or miscellaneous purposes licence (as the case may be).

#### CAPITAL COST DECLARATION AND CALCULATION:

An applicant for a Mineral Lease and/or a Miscellaneous Purposes Licence is now required to declare the *capital* cost of the proposed project on the application form (see Calculation of Fees Payable).

The Applicant is required to provide specific information to support the *capital cost* declaration as an attachment to the application. The Department will assess the information provided with the application to ensure it meets the requirements of the Mining Regulations and that it is consistent with any public information.

Please refer to the examples below of the information that may be provided to support a capital cost calculation:

#### Example 1 – Open Pit Mine

Capital Cost breakdown	Cost \$(AUD)
Open Pit Pre-strip	
Mobile Equipment	
Mine related Infrastructure	
Processing Plant	
Process Plant related infrastructure	
Ancillary Buildings	
Engineering Design	
Project Management Costs	
Environmental Monitoring	
Contingency	
Total	

#### Example 2 – Underground Mine

Capital Cost breakdown	Cost \$(AUD)
Underground Mining	
Underground Infrastructure	
Process infrastructure	
Onsite infrastructure and utilities	
Freight and Logistics	
Project Costs	
Owners Costs	
Contingency	
Total	

### Example 3 – Direct/Indirect Cost Model

	Capital Cos	st breakdown	Cost \$(AUD)		
	Direct Cost	ts			
	Overall Site	e			
	Mining				
	ROM Pad				
	Crushing				
		re Stockpile			
		nd Flotation			
	Tailings				
	¥	es and Utilities			
	Ancillary B				
		le Equipment			
	Indirect Co				
	Constructio	on Indirect costs			
	Spares				
	First Fills				
	Freight and	Logistics			
	Commissio	0			
	EPCM	<u>v</u>			
	Owners Co	osts			
	Contingend				
	Total	~}			
FORM 40	L		A	l B	Г
FORM 10		MINING ACT 1971	Appendix A and	В	

### ASSESSMENT FEE PAYABLE:

#### Capital Cost less than \$1,000,000

For a Mineral Lease and/or Miscellaneous Purposes Licence application where the expected *capital cost* is less than \$1,000,000 the assessment fee is as per Schedule of Fees.

#### Capital Cost more than \$1,000,000

For a Mineral Lease and/or Miscellaneous Purposes Licence application where the expected capital cost is more than \$1,000,000 the assessment fee varies depending on where the proposed project is to be located and the expected *capital cost*. The assessment fee is calculated as a percentage of the expected *capital cost* up to a maximum capped fee of \$200,000\*.

The percentage payable is dependent on the location of the proposed lease or licence. Where a proposed project is outside the area of a council and outside the area of a reserve (within the meaning of the <u>National</u> <u>Parks and Wildlife Act 1972</u>), the fee is calculated as **0.125%**<sup>\*</sup> of the expected capital cost. Please refer to Example 4.

Where a proposed project is within the area of a council or a reserve, the fee is calculated at **0.25%**\* of the expected *capital cost*. Please refer to Example 5.

# Example 4 – Assessment fee for Mineral Lease and/or Miscellaneous Purposes Licence Application outside the area of a council and outside the area of a reserve:

For an application where the location of the proposed project is outside the area of a council and is also outside a reserve the assessment fee is calculated at **0.125%**\* of the *expected capital* cost up to a maximum capped fee of \$200,000\*.

Capital Cost	Percentage of Capital Cost*	Calculated Assessment Fee	Set Assessment Fee
<\$1,000,000			\$1,000
\$2,000,000	0.125%	\$2,500	
\$5,000,000	0.125%	\$6,250	
\$10,000,000	0.125%	\$12,500	
\$25,000,000	0.125%	\$31,250	
\$50,000,000	0.125%	\$62,500	
\$75,000,000	0.125%	\$93,750	
\$80,000,000	0.125%	\$100,000	
\$100,000,000	0.125%	\$125,000	
\$150,000,000	0.125%	\$187,500	
\$160,000,000	0.125%	\$200,000	
>\$160,000,000			\$200,000

\*Percentage of Capital Cost correct as at 19 January 2015

# Example 5 – Assessment fee for Mineral Lease and/or Miscellaneous Purposes Licence Application within the area of a council or within the area of a reserve:

For an application where the whole or any part of the proposed project is *within the area of a council* or *within a reserve* the assessment fee is calculated at **0.25**%<sup>\*</sup> of the expected *capital cost* up to a maximum capped fee of \$200,000<sup>\*</sup>.

FORM 10 MINING ACT 1971	Appendix A and B	Page 8 of 9
-------------------------	------------------	-------------

Capital Cost	Percentage of Capital Cost*	Calculated Assessment Fee	Set Assessment Fee
<\$1,000,000			\$1,000
\$2,000,000	0.25%	\$5,000	
\$3,000,000	0.25%	\$7,500	
\$4,000,000	0.25%	\$10,000	
\$5,000,000	0.25%	\$12,500	
\$10,000,000	0.25%	\$25,000	
\$25,000,000	0.25%	\$62,500	
\$50,000,000	0.25%	\$125,000	11
\$75,000,000	0.25%	\$187,500	
\$80,000,000	0.25%	\$200,000	
>\$80,000,000			\$200,000

\* Percentage of Capital Cost correct as at 19 January 2015

Please refer to the current Schedule of fees under the Mining Act 1971 for the fee payable.

	FORM 10	MINING ACT 1971	Appendix A and B	Page 9 of 9	l
--	---------	-----------------	------------------	-------------	---

FORM 12 RETENTION LEASE:	Mining Act 1971 ("the Act") - Part 6A APPLICATION		(		Government of South Australia			
USE THIS FORM TO: Apply for a retention lease over all or part of a mineral claim.								
Section A:	Section A: Applicant(s)							
	NAME OF COMPANY or INDIVIDUAL % SHARE							
Applicant 1	[]		[]	%	applicants and their percentage share in the			
Applicant 2	[]		[]	%	application.			
Note: Each party must	complete a separate copy of the 'applicar	nt details' page attac	hed to thi:	is form.				
Section B:	Lease area							
The whole of the land o	comprised in mineral claim (MC) number(s)	[]			Provide all MC			
The portion of the land a number(s):	show n on the attached plan, comprised in MC	Π			application area.			
Local Council area	Local Council area			term.				
Section C:	Purpose of retention lease							
Provide justification for the grant of a retention lease (RL).					See section 41A(2) of the Act for instances where a RL may be granted.			
	[]							
Section D:	Minerals sought	×						
Mineral type	Mineral	Extractive Minera	als		Tick one box only.			
Mineral(s) sought	[]				Specify mineral name, not just the			
	[]				symbol e.g. "Gold" not "Au".			
Please refer to the SA Commodity list for information on mineral commodity types: <u>http://minerals.statedevelopment.sa.gov.au/data/assets/pdf_file/0018/244224/Commodity_List.pdf.</u>								

### Section E: Native title land

Does 'native title land' exist within the lease area?	T Yes	□ No	Part 9B of the Act
	Native Title land means land where native title does or might exist, but does not include land where native title has been extinguished (as found or declared by an appropriate court). Land held under certain titles (including freehold and some perpetual leases) is <u>not</u> native title land.		procedures must be undertaken prior to the conduct of mining activities on 'native title land'.
	Act. The Minister may refuse an applicat	comply with the provisions of Part 9B of the ion for a lease over native title land if the nable diligence to obtain the necessary	

FORM 12	MINING ACT 1971	Version 1.4 – January 2018	Page 1 of 5

### Section F:

Owners of Land and Notice of Entry

Provide details of the land owner(s) within the claim	Land Title Reference	Owner of land	Date Notice of Entry served on owner or agreement	A copy of each land title (less than 3	
area and date the Notice of Entry (Form 21) was served in accordance with	[]	[]	11	months old), proving land ownership, <b>must be attached</b> .	
section 58A of the Act.	[]	11	11		
OR		in .	а <sup>д</sup>	Copy of Form 21 and proof of service	
Provide details of any agreements with owner(s) of land to authorise entry in lieu of a Notice of Entry.	[]			or a negotiated agreement <b>must be attached</b> .	

Note: A Notice of Entry must have been served on <u>all</u> relevant owners of land e.g. pastoral leasee, native title party and/or petroleum exploration licence holder.

### Section G:

### Exempt Land

Does 'exempt land' exist within the lease area?	☐ Yes		No No		Section 9 of the
	If no, please proceed to Section	on I.			categories of exempt land.
	orchard or vineyard	s include, for e hely used as a ; metres of a bu	example, land that yard, garden, cu ilding or structu	at is: Itivated field, plantation, re used as a place of	Oldentify exempt land in the area plans provided.
	Owner of land	Details of	exempt land	Feature(s) giving rise to exempt status	Cand may be considered exempt
Provide details of any	[]	[]		.11	even if the mining operations are not on
'exempt land' within the claim area and identify the	[]	[]		11	that land (e.g. the mining operations are on a
feature(s) giving rise to the exempt status.	[]	[]		[]	neighbouring property, but within
	[]	[]		[]	400 metres of a home).
	Π				A copy of the each waiver <b>must be</b>
Provide details of any waiver of exemption(s) that has been negotiated.	[]				attached.
nas seen negotialeu.	[]				

### Section H:

## Operations on the land

Provide details of the activities or operations already conducted on the land.

AND

FORM 12

Provide details of the activities or operations proposed to be conducted on the land.

A proposal document is attached in support of this section	OTick one box only.
Details of the operations are provided below. The department may request a proposal document at a later date.	
Π	
Ц	
U	
[]	

	MINING ACT 1971	Version 1.4 – January 2018	Page
--	-----------------	----------------------------	------

### Section I:

Ensure the following items are included with your application (where applicable) in order for it to be valid.

Attachments
-------------

Section	Item	Applications
A. Applicant Details	A separate copy of the 'Applicant details' page has been completed and attached for each applicant	must contain these items (as applicable) in order to be
B. Location of Claim	$\hfill \square$ A plan showing the area of the mineral claim(s) and the area of the proposed retention lease	valid. Further
<ul> <li>E. Native Title</li> <li>F. Owners of Land &amp; Notice of Entry</li> <li>G. Exempt Land</li> </ul>	Any notices or agreements reference in sections E, F or G above that have not been submitted to the Mining Registrar previously, or have changed or expired since last submitted	information may be requested before application is accepted for registration.
H. Operations on Land	A proposal document, if Section H is not complete	
K. Payment Details	Payment details below are completed, including the correct fee amount	

### Section J: Declaration that application is complete and accurate

APPLICANT 1	Indiv	idual or Company Representative 1	1 Individual's Witness or Company Representative 1		CEnsure that
Print Name	1.	[]	2.	[]	applicants sign in the order listed in Section A.
Signature	1.	11	2.	[]	
APPLICANT 2	Individual or Company Representative 2		Individual's Witness or Company Representative 2		-
		and the second		11	
Print Name	1.		2.		

I declare the information provided in this application is complete and accurate

COMPANY: Sign in accordance with the Corporations Act 2001. If agent, written authority must be provided.

INDIVIDUAL: Signature must be witnessed by a person who is not a beneficiary of the application (e.g. not a joint applicant).

Please refer to Section K on page 4 for Payment Details

Page 3 of 5

Section K:	Payment details			
Fee	Application for a retention lease		<b> \$</b> ]	Refer to the current fee
Payment Method	<ul> <li>Cash - in person only. Do not post.</li> <li>Cheque - made out to 'DSD'</li> <li>Money Order</li> <li>Credit Card - DSD to contact applicant for card details</li> <li>Credit Card - details below - Visa / MasterCard (circle one)</li> </ul>		OFFICE USE ONLY RECEIPT	schedule for the applicable fee.
Card Number	Ω.			
Expiry MM/YYYY Cardholder Name		CVV Security Code	[[	CVV Code is the last 3 digits printed in the signature block on the back of
Cardholder Signature	Π			the credit card.

FORM 12

MINING ACT 1971

Version 1.4 – January 2018

Page 4 of 5

USE THIS FORM TO:	Provide the details of a new cl One company or one individua			
This applicant's percentage share	[] %	Applicant number		Provide the tota mber of applicar
Applicant type:	🗌 Company			
Company name	[]			<b>O</b> If
ABN		ACN	11	'Company', provide <b>registered</b>
Registered address line 1	[]			business street
Registered address line 2	[]			address, and either an ABN or ACN.
Suburb / Locality	[]		 State Postcode	New company
	🗖 Individual			clients need to attach a copy their certificate
Surname	Ĩ	Given names	l.	of business registration.
Applicant Contac	t Details 🗖 Postal addre	ess is the same as company r	registered address above	±s.
Postal Address Line 1	[]			Provide a postal addres
Postal Address Line 2	[]			it is different t the registered
Suburb / Locality	[]		]    State Postcode	business stree address.
Email	[]			-
Website	[]			-
Telephone	[]	Mobile	[]	
Contact Person f	or Queries			
Contact Name	[]	Position title		@A contact
Email	[]			<ul> <li>person must nominated for each client.</li> </ul>
Telephone	П	Mobile	1	
Do you consent to receiving from the Department regard	electronic correspondence	T Yes	☐ No	
	0.228	L		
Certified Correct				May be
1.7 A. 1.5 Th	[]			certified by an

FORM 12 MINING ACT 1971	Version 1.4 – January 2018	Page 5 of 5
-------------------------	----------------------------	-------------

FORM 13	Mining Act 197	1 ("the Act") - Part 12		Government of
LEASE OR LICENCE	: INSTRUMENT	OF TRANSFER	ESTRAT S	South Australia
USE THIS FORM TO:	Apply to transfer ov	wnership of your share of a lease or licence .		
Section A:	Tenement [	Details		
List the tenement(s)	TENEMENT No.	LOCATION		OYou may list
affected by the transfer and their location.	[]			multiple leases ONLY IF the
This form applies to: EL, ML, EML, MPL, RL	[]	[]		parties involved and the percentage share
	[]	[]		being transferred from/to are
	[]			exactly the same.

# Section B: Current Tenement Holder(s)

	NAME OF COMPANY OR INDIVIDUAL	CURRENT % HELD	CList the current
Holder	Π	[%	tenement holder(s) and
Holder	Π	[%	percentage share held.
	TOTAL	100%	

# Section C: Transferor – Existing tenement holder transferring interest in tenement(s)

11.403	5	TENEMENT HOLDER NAME	CURRENT % HELD	% TO BE TRANSFERED	NEW TOTAL % HELD	Enter the proposed
Trans	sferor	[]	[%]	[%]	[%	ownership percentage.

# Section D: Transferee - proposed tenement holder following transfer

_	NAME OF COMPANY OR INDIVIDUAL	CURRENT % HELD	% TO BE TRANSFERED	NEW TOTAL % HELD	@Enter the proposed
Transferee (1)	Π	[%]	[%]	[%	ownership percentage. *
Transferee (2)	[]	[%]	1%	[%]	@Attach an
		TOTAL	[%]		Applicant Details form for each transferee.

Note: Total % to be transferred MUST equal the % transferred stated in section C.

# Section E: Conditions of transfer

Consideration paid to transferor(s) in respect of this transfer	\$ []	Consideration amount <b>must</b> be
Specify conditions of transfer		provided. ©Attach related documents (e.g. Sales Agreement).

	FORM 13	MINING ACT 1971	Version 1.3 – January 2018	Page 1 of 5
--	---------	-----------------	----------------------------	-------------

# 30 January 2018

# Section F: Transferee – Information to verify capabilities

Financial	TRANSFEREE TO PROVIDE A STATEMENT OF THE FOLLOWING CAPABILITIES:	Information should be provided in accordance with
Technical	[]	regulation 89.
Management	TI	information if required.


# Section G:

# Transferee - Intention regarding lease or licence

Provide details regarding intentions for the lease or licence

[]

(Note: this section does not apply to ELs)



# Section H: TRANSFEROR

## Contact details

Contact name	[]	Position	[]		ONominate one contact
Company name	[]	ABN/ACN	[]		person for all queries and
Email address	[]				correspondence regarding this transfer, on
Postal address line 1	[]				behalf of the current holder.
Postal address line 2			1940 - AA		
Suburb/Locality	[]		State	[Postcode ]	
Telephone	[]	Mobile	[]		
Do you consent to receivin Department regarding tene	g electronic correspondence from the ment matters?	T Yes	∏ No		

### TRANSFEREE/S (one only)

# Same as contact for transferor

Contact name	[]	Position	[]		ONominate one contact person
Company name	Π	ABN/ACN	11		for all queries and
Email address			~		correspondence regarding this transfer, on
Postal address line 1					behalf of the proposed
Postal address line 2					holder(s).
Suburb/Locality	[]		State	Postcode ]	
Telephone		Mobile	[]		
Do you consent to receiving electronic correspondence from the Department regarding tenement matters?		T Yes	∏ No		

### Note: Correspondence regarding this application may be sent to the transferor and/or transferee.

FORM 13	MINING ACT 1971	Version 1.3 – January 2018	Page 2 of 5

Attachments	
The original lease/licence document of the tenement to be transferred. If the document has been lost, a copy can be purchased from the Department	ØApplications must contain these items in
Criginal or certified copy of the relevant agreement	order to be valid.
Evidence of stampy duty registration (if paid)	
Statement of financial, technical and management capabilities	
	The original lease/licence document of the tenement to be transferred. If the document has been lost, a copy can be purchased from the Department Original or certified copy of the relevant agreement Evidence of stampy duty registration (if paid)

# Section J: Transferor Declaration and Certification

 Companies –
 Form must be signed by authorised officer/s in accordance with your company's structure under the *Corporations Act*, eg Director/Secretary, Sole Director etc.

 Individuals –
 Individual must sign as signatory 1, and a witness who is not a beneficiary of the transfer must sign as signatory 2.

 Couples –
 Couples who are joint holders must both sign this form.

### The transferor agrees:

Subject to the consent of the Minister under the Act, I/we agree to the total/partial transfer ownership of the tenements listed to the nominated transferees.

### The transferor declares:

I understand that responsibility for the tenements remains with the transferor until Ministerial Consent (under delegation) is given and the transfer is registered on the Mining Register. This includes compliance with reporting obligations and payment of monies due to Crown.

I declare there are no outstanding monies due to Crown (i.e. royalties, rents or fees) applicable to the tenements related to this transfer.

I declare there are no outstanding reports (i.e. compliance reports, mining returns) applicable to the tenements.

APPLICANT 1	Indiv	idual or Company Representative 1	Indivi	dual's Witness or Company Representative 1	CEnsure that
Print Name	1.	[]	2.		applicants sign in the correct order, as listed on page 1.
Signature	1.	Π	2.		
APPLICANT 2	Indiv	idual or Company Representative 2	Indivi	dual's Witness or Company Representative 2	-
Print Name	1.	[]	2.	[]	
Signature	1.	11	2.	[]	

COMPANY: Sign in accordance with the Corporations Act 2001. If agent, written authority must be provided.

INDIVIDUAL: Signature must be witnessed by a person who is not a beneficiary of the application (e.g. not a joint applicant).

### Please refer to Section K on page 4 for Transferee Declaration and Certification

FORM 13	MINING ACT 1971	Version 1.3 – January 2018	Page 3 of 5
---------	-----------------	----------------------------	-------------

## 30 January 2018

# Section K: Transferee Declaration and Certification

# The transferee(s) (including existing joint holders with increased percentage ownership) agrees that:

Subject to the consent of the Minister under the Act;

I agree to hold, and adhere to the conditions of, the licence/lease(s) listed in Section A.

I accept the conditions of transfer described in Section E.

I agree to accept full responsibility for all existing rehabilitation liability of the licence/lease(s) listed in Section A.

I agree to take full responsibility for the lease for any existing workings and compliance issues relating the

licence/lease(s) listed in Section A.

I agree to lodge a bond if requested to do so.

I agree to submit the reports required under the Act.

I understand responsibility for the licence/lease(s) is not transferred until I receive notification that the transfer has been registered in the Mining Register.

I understand that upon transfer of the tenement, mining operations must be undertaken in accordance with an approved Program for Environment Protection and Rehabilitation (PEPR). An existing PEPR may be subject to review in accordance with section 70(c) of the Mining Act.

APPLICANT 1	Individual or Company Representative	1 Individual's Witness or Company Representative 1	@Ensure that
Print Name	1. []	2. []	applicants sign in the correct order, as listed on page 1.
Signature	1. []	2. []	
APPLICANT 2	Individual or Company Representative	2 Individual's Witness or Company Representative 2	
Print Name	1. []	2. []	
Signature	1. []	2. []	

COMPANY: Sign in accordance with the Corporations Act 2001. If agent, written authority must be provided.

INDIVIDUAL: Signature must be witnessed by a person who is not a beneficiary of the application (e.g. not a joint applicant).

# OFFICE USE ONLY

Section L:

## Consent is given to this transfer

Signature of the Minister or delegate under the Act	Date signed	OFFICE USE ONLY
--	-------------	--------------------

FORM 13

MINING ACT 1971

Version 1.3 – January 2018

Page 4 of 5

# 30 January 2018 THE SOUTH AUSTRALIAN GOVERNMENT GAZETTE

FORM 13	Mining Act 1971 ("the Act	") - Part 12	Go Go	vernment of
LEASE OR LICENCE	: APPLICANT DETAILS		Sol	uth Australia
USE THIS FORM TO:	Provide the details of a new clie One company or one invidual pe		or an existing client.	
This applicant's percentage share	[] %	Applicant number	[] of [] n	Provide the total umber of applicants.
Applicant type:	🗖 Company			
Company name	[]			Ølf
ABN	[]	ACN		'Company', provide <b>registered</b>
Registered address line 1	[]	<b>L</b>	<u>k</u>	business street
Registered address line 2	[]			address, and either an ABN
Suburb / Locality	[]		]    State Postcode	or ACN. New company
	🗖 Individual		State Postcode	clients need to attach a copy of
Surname	[]	Given names	[]	their certificate of business registration.
Applicant Contac	t Details	ess is the same as company re	gistered address above	
Postal Address Line 1				Provide a
Postal Address Line 2	0			postal address if it is different to
Suburb / Locality	<u> </u>			the registered business street address.
Email			State Postcode	
Website				
Telephone	[]	Mobile	[]	-
Contact Person f	or Queries		1	
Contact Name	[]	Position title	[]	A contact
Email				person <b>must</b> be nominated for each client.
Telephone	[]	Mobile	П	each chent.
Do you consent to receivi from the Department rega	L ng electronic correspondence arding tenement matters?	T Yes	∏ No	-
Certified Correct		L	1	
Name	[]			May be
Signature	[]			certified by any appropriate person.

FORM 13	MINING ACT 1971	Version 1.3 – January 2018	Page 5 of 5

areas.

A contact person **must** be nominated and should have good knowledge of the application.

FORM 14	Mining Act 1971 ("the Act") - Part 12	(	Gov Gov	ernment of
LEASE OR LICENCE	SURRENDER OR PARTIAL SURRENDER	Ň	Sou Sou	th Australia
USE THIS FORM TO:	Apply to surrender all of one or more tenements, or part of one teneme	ent.	-	
Section A:	Applicant(s)			
	NAME OF COMPANY or INDIVIDUAL	% SI	HARE	<b>U</b> List all
Applicant 1	[]	[]	%	applicants and percentage
Applicant 2	[]	[]	%	share in the application.
Note: Each party must o	complete a separate copy of the 'applicant details' page attac	ched to this	s form.	
Section B:	Tenement details			
Holder name(s) and percentage share	[t. ]		%	Attach any
	[2.]		%	information as required.
List the tenement(s) to be surrendered and their	[]			Multiple
location	Π			tenements may only be listed if
This form applies to: EL, ML, EML, MPL, RL	[1]			all are <b>full</b> surrenders.
Section C:	Surrender details			
Select the type of surrender being requested	I surrender the full tenement/s and the lands comprised within, an under the tenement	d all my right	s and title	OTick one box only. Attach a plan of
	I surrender the portion of the lands comprised in the tenement deli	neated in the	e attached	partial surrender

I surrender the portion of the lands comprised in the tenement delineated in the attached plan, and all my rights and title under the tenement to the extent of the surrender

Position title

Mobile

[]

□ No

# Do you consent to receiving electronic correspondence from the Department regarding tenement matters?

Contact person

Section D:

Contact name

Email Telephone

#### Section E: Rehabilitation

Have mining operations been undertaken on the proposed surrender area?	T Yes	I No	If mining operations have
If yes, has the area been rehabilitated in accordance with the approved Program for Environment Protection and Rehabilitation (PEPR)?	T Yes	■ No	not occurred on the proposed surrender area,
If yes, is the landowner satisfied with the rehabilitation?	T Yes	I No	proceed to Section F.
Landowner name and contact telephone, mobile and/or email	[]		
	[]		

T Yes

Note: If mining operations have occurred on the proposed surrender area, landowner contact details must be provided for the purpose of verifying the information in this section.

	FORM 14	MINING ACT 1971	Version 1.3 – January 2018	Page 1 of 3
--	---------	-----------------	----------------------------	-------------

The information provided in this a			applicat	ion is complete and accurate	Check items to confirm your
l the configuration lines in the second se			e or licence holder) continue to hold, and be responsible for, sed by the lease or licence until such time as the surrender onsent		understanding of the surrender application process.
		□ I have met, and will continue to as the surrender or partial surrende	meet, ar ender re	ny applicable reporting requirements until such time ceives consent	
APPLICANT 1	Indiv	idual or Company Representative 1	Indivi		CEnsure that
Print Name	1.		2.		applicants sign in the correct order, as
Signature	1.	П	2.	П	listed on page 1.
APPLICANT 2	Indiv	idual or Company Representative 2	Indivi	dual's Witness or Company Representative 2	
Print Name	1.	Π	2.	Π	
Signature	1.	Π	2.	Ũ	

# OFFICE USE ONLY

Section G:

# Consent is given to this surrender

Signature of the Minister or delegate under the Act	Date signed	OFFICE USE ONLY
---	-------------	--------------------

FORM 14	MINING ACT 1971	Version 1.3 – January 2018	Page 2 of 3

FORM 14	Mining Act 1971 ("the Act	") - Part 12	Gov Gov	vernment of
LEASE OR LICENCE	: APPLICANT DETAILS		Sou	ith Australia
USE THIS FORM TO:	Provide the details of a new clie One company or one invidual p		or an existing client.	
This applicant's percentage share	%	Applicant number	[] of [] nu	Provide the total imber of applicants.
Applicant type:	🗖 Company			
Company name	П	24	75	<b>O</b> If
ABN		ACN		<ul> <li>'Company',</li> <li>provide</li> <li>registered</li> </ul>
Registered address line 1	11			business street
Registered address line 2	11			address, and either an ABN or ACN.
Suburb / Locality	11		 State Postcode	New company
	🗖 Individual			clients need to attach a copy of their certificate
Surname		Given names	[]	of business registration.
Applicant Contac	t Details 🛛 Postal addre	ess is the same as company re	egistered address above	
Postal Address Line 1	11			Provide a
Postal Address Line 2				<ul> <li>postal address if it is different to the registered</li> </ul>
Suburb / Locality	11		] [] State Postcode	business street address.
Email	[]			
Website	11			-
Telephone	11	Fax		-
Contact Person f	or Queries			
Contact Name		Position title		@A contact
Email	11			<ul> <li>person must be nominated for each client.</li> </ul>
Telephone	Π	Mobile		
Do you consent to receiving from the Department regard	g electronic correspondence ding tenement matters?	☐ Yes	□ No	
Certified Correct				
Name	II			May be certified by any
Signature	Π			appropriate person.
oignature	11			person.

FORM 14 M	/INING ACT 1971	Version 1.3 – January 2018	Page 3 of 3
-----------	-----------------	----------------------------	-------------

FORM 15       Mining Act 1971 ("the Act") – Parts 6, 6A, 8       Government of         LEASE OR LICENCE: RENEWAL       South Australia					
USE THIS FORM TO:	Apply to renew one or more active tenements. This form applies to M	Ls, EMI	Ls, MPLs and RI	_S.	
Section A:	Applicant(s)				
	NAME OF COMPANY or INDIVIDUAL		% SHARE		<b>U</b> List all
Applicant 1	[]	[]	%	)	applicants and percentage
Applicant 2	[]	[]	%	)	share in the application.
Note: Each party must c	omplete a separate copy of the 'applicant details' page atta	iched t	to this form.		
Section B:	Tenement details				
Holder name(s) and percentage share	[1. ]			[%	<ul> <li>Attach additional</li> </ul>
	[2.]			[%	information as necessary.
List the tenement(s) to be renewed and their location	Π		L		necessary.
	[]				
Section C:	Renewal details				
Tenement term requested	Years, from the current experiment	kpiry da	te(s)		@EL – term >5 years.
Retention Lease <u>only</u> : Provide reasons for application, noting there is	[]				ML/EML/MPL – term >21 years.
no right of renewal					RL – term >5 years.

# Section D:

Contact person

Contact name	[]	Position title	[]	OA contact person must be
Email	[]			nominated and should have
Telephone	[]	Mobile	[]	good knowledge of the application.
Do you consent to receiving electronic correspondence from the Department regarding tenement matters?		T Yes	∏ No	

# Section E: Declaration that application is complete and accurate

I declare the information provided on this form is complete and accurate.

APPLICANT 1	Indiv	idual or Company Representative 1	Indivi	dual's Witness or Company Representative 1	CEnsure that
Print Name	1.	[]	2.	[]	applicants sign in the correct order, as listed in Section A.
Signature	1.	[]	2.	[]	
APPLICANT 2	Indiv	idual or Company Representative 2	Indivi	dual's Witness or Company Representative 2	
Print Name	1.	[]	2.		-
Signature	1.	П	2.	Π	

COMPANY: Sign in accordance with the Corporations Act 2001. If agent, written authority must be provided.

INDIVIDUAL: Signature must be witnessed by a person who is not a beneficiary of the application (e.g. not a joint applicant).

FORM 15	MINING ACT 1971	Version 1.3 – January 2018	Page 1 of 2
---------	-----------------	----------------------------	-------------

FORM 15	Mining Act 1971 ("the Act	t") - Part 12	Go Go	vernment of
LEASE OR LICENCE:	APPLICANT DETAILS	uth Australia		
USE THIS FORM TO:	Provide the details of a new clie One company or one invidual p		for an existing client.	
This applicant's percentage share	[] %	Applicant number	[] of [] n	Provide the total umber of applicants.
Applicant type:	🗖 Company			
Company name	[]			<b>O</b> If
ABN	[]	ACN	[]]	'Company', provide registered
Registered address line 1	II			business street
Registered address line 2	ĨĪ.			address, and either an ABN or ACN.
Suburb / Locality	11		] [] State Postcode	New company
	🗆 Individual			clients need to attach a copy of their certificate
Surname	11	Given names	[]	of business registration.
Applicant Contac	t Details 🛛 Postal addre	ess is the same as company r	registered address above	
Postal Address Line 1	П			Provide a postal address if
Postal Address Line 2	П			it is different to the registered
Suburb / Locality	1]		] [] State Postcode	business street address.
Email	11			1
Website	11			
Telephone	П	Mobile		
Contact Person f	or Queries			
Contact Name	U	Position title	U	A contact person must be
Email	11			nominated for each client.
Telephone		Mobile		
Do you consent to receivir from the Department rega	ng electronic correspondence rding tenement matters?	🗖 Yes		
Certified Correct				
Name	U			May be certified by any
Signature	11			appropriate person.

FORM 15	MINING ACT 1971	Version 1.3 – January 2018	Page 2 of 2

FORM 17 MISCELLANEOUS F	Mining Act 1971 ("the Ac PURPOSES LICENCE: API				overnment of outh Australia		
USE THIS FORM TO:	Apply for a miscellaneous purp	ooses licence relating to the condu	ct of mining operat	ions.			
Section A:	Applicant(s)						
	NAME OF COM	PANY or INDIVIDUAL	% SHA	RE	<b>O</b> List all		
Applicant 1	[]		[]	%	applicants and their percentage		
Applicant 2	[]		E.I.	%	share in the application.		
Note: Each party must	complete a separate copy o	f the 'applicant details' page	attached to this	s form.			
Section B:	Project name						
	[]	NAME OF PROJECT			Nominate a name for your project.		
Section C:	Related application	ns / mining operatio	ns				
Provide details of any					0		
mining operations and/or applications to which the proposed licence (MPL) relates.					Provide tenement reference(s), if available.		
Section D:	Location of propos	ed licence					
Section, Hundred	[]				Clearly define the MPL area with as		
Pastoral block	[]				much detail as possible.		
Land Title reference	[]				possible.		
Local Council area					_		
Area plan	The plan must show – • dimensions and coordinates/I	n of the claim must be attached. bearings of claim boundaries; and land boundaries or other known po s from a public road.			Co-ordinates taken from Google maps or other software are not sufficient.		
		the purposes of the plan must be n the ground from each post.	e taken with a GP	S unit			
Section E:	Purpose of propos	ed licence					
Provide reasons for the	[]				OMPL may be granted for the		
application of an MPL.	[]]				carrying on of any business that is		
	[]				conducive to the effective conduct of		
					mining operations, or for other purposes		
					detailed in s.52 of the Act (e.g. drainage		
	[]				from a mine).		
Section F:	Pegging of propos	ed licence area					
Pegging date	[]				Can be pegged		
Pegged by	[]				by an agent of the applicant.		
FORM 17	MINING ACT 1971	Version 1.3 -	- January 2018		Page 1 of 9		

### Section G: Native title land

Does 'native title land' exist within the proposed licence area?	T Yes	∏ No	Part 9B of the Act sets out what procedures must be	
	where native title has been extinguished (as	e does or might exist, but does not include land s found or declared by an appropriate court). Id and some perpetual leases) is <u>not</u> native title	undertaken prior to the conduct of mining activities on 'native title land'.	
	Act. The Minister may refuse an applicat	comply with the provisions of Part 9B of the ion for a lease over native title land if the nable diligence to obtain the necessary		

## Section H:

# Owners of Land and Notice of Entry

Provide details of the land	d
owner(s) within the	
proposed licence area an	d
date the Notice of Entry	
(Form 21) was served in	
accordance with section	
58A of the Act.	

### OR

Provide details of any agreements with owner(s) of land to authorise entry in lieu of a Notice of Entry.

Land Title Reference	Owner of land	Date Notice of Entry served on owner or agreement	OA copy of each land title (less than 3
[]	[]	[1]	months old), proving land ownership,
[]	[]	11	must be attached.
[]			Copy of Form 21 and proof of service or a negotiated agreement must be attached.

Note: A Notice of Entry must have been served on all relevant owners of land e.g. pastoral leasee, native title party and/or petroleum exploration licence holder.

### Section I: Exempt Land

Does 'exempt land' exist within the proposed licence area?	If no, please proceed to Secti Certain land is exempt from ex permission from the landowner Note: Exempt land categorie - Lawfully and genuin orchard or vineyard	xploration or min es include, for e nely used as a l; metres of a bu	example, land that yard, garden, cu ilding or structu	at is: Itivated field, plantation, re used as a place of	Section 9 of the Act sets out all categories of exempt land. Identify exempt land in the area plans provided.
	Owner of land	Details of	exempt land	Feature(s) giving rise to exempt status	Land may be considered exempt
Provide details of any	[]	[]		[]	even if the mining operations are not on
'exempt land' within the proposed licence area and identify the feature(s)	[]	[]		TI	that land (e.g. the mining operations are on a
giving rise to the exempt status.	11	[]		11	neighbouring property, but within
	[]	[]		II	400 metres of a home).
	1				OA copy of the
Provide details of any waiver of exemption(s) that	n N				each waiver must be attached.
has been negotiated.					
	11				
FORM 17	MINING ACT 1971		Version 1.3	– January 2018	Page 2 of 9

### Section J: Attachments Ensure the following items A detailed plan (labelled Plan 1) of the location of the land Attach two clearly are included with your application in order for it to labelled plans containing the The plan must show the land sought to be included in the licence, and also dimensions and coordinates/bearings of licence boundaries; and bearings and distances from land boundaries or other known points; and be valid. required components. the proposed means of access from a public road. 🗌 A detailed plan (labelled Plan 2) of the physical features of the land This plan must show, with reasonable accuracy the physical features of the area including high and low ground, the location of creeks, drainage channels, dams, roads, houses, fences, power lines, existing workings, dumps and tailing dams, standing trees and shrubs and any other relevant features within or adjacent to the licence area; and the location of proposed buildings, treatment plant, tailings or other disposal areas, roads and tracks and other features of the proposal. All measurements taken for the purposes of the plans must be taken with a GPS unit or other survey equipment. A management plan for the licence area CAttach a The management plan must do the following management plan specify the nature and extent of the proposed operations or activities; and set out an assessment of the environmental impacts of the proposed operations or that addresses each of the criteria listed. activities; and set out an outline of the measures proposed to manage, limit or remedy those environmental impacts; and set out a statement of the environmental outcomes that are expected to occur; and include a draft statement of the criteria to be used to measure the expected environmental outcomes; and include the results of any consultation undertaken in connection with the proposed

# Section K:

Ensure that the following items are included with
your application (where relevant) in order for it to
be valid.

100 B 100 C 100 C	and a second	the second s
Δn	nlication	chocklict
	UllCallOIT	checklist

operations or activities.

Sect	tion	Item	OInvalid
	Owner of Land & Notice of Entry	<ul> <li>A copy of each title evidencing ow nership of the land, less than 3 months old</li> <li>A copy of each notice of entry to land and proof of service</li> <li>A copy of any agreement w aiving notice of entry, signed by both parties</li> </ul>	applications may be refused or further information may be requested before the application is
L	Exempt Land	A copy of any Waiver of Exemption agreement that has been finalised	accepted for processing.
J.	Attachments	<ul> <li>Plan 1 - location of the land</li> <li>Plan 2 - physical features of the land</li> <li>Management plan for the licence area</li> <li>A separate 'applicant details' page for each applicant</li> </ul>	Ī
N.	Payment Details	Payment details below are complete, including fee amount	

#### Section L: Calculation of Fees Payable

			FEES	ØRefer to the
Application for a MPL – Base Component		\$	П	current fee schedule for the applicable fees.
Application for a MPL – Advertising Component		\$	П	
Within the area of a council or a reserve - capital cost of < \$1,000,000				Attach Capital Cost calculation. Refer to Appendix below.
Cutside the area of a council or a reserve - capital cost of >= \$1,000,000 Cutside the area of a council or a reserve - capital cost of < \$1,000,000 Cutside the area of a council or a	Capital Cost Declaration	\$	П	
	Application for a MPL – Advertising Component Within the area of a council or a reserve - capital cost of < \$1,000,000 Within the area of a council or a reserve - capital cost of >= \$1,000,000 Outside the area of a council or a reserve - capital cost of < \$1,000,000	Application for a MPL – Advertising Component         Image: Within the area of a council or a reserve - capital cost of < \$1,000,000	Application for a MPL – Advertising Component       \$         Image: Within the area of a council or a reserve - capital cost of < \$1,000,000	Application for a MPL – Base Component       \$            Application for a MPL – Advertising Component       \$            Application for a MPL – Advertising Component       \$            Within the area of a council or a reserve - capital cost of <\$1,000,000

FORM 17	MINING ACT 1971	Version 1.3 – January 2018	Page 3 of 9
---------	-----------------	----------------------------	-------------

# 30 January 2018

# **Section M:** Declaration that application is complete and accurate

l declare the information provided on this form is complete and accurate and meets the requirements of section 53(1) of the Act and regulations 49(1) and 49(2) of the *Mining Regulations 2011*.

APPLICANT 1	Indiv	idual or Company Representative 1	Indivi	dual's Witness or Company Representative 1	CEnsure that
Print Name	1.	11	2.	[]	applicants sign in the correct order, as listed on page 1.
Signature	1.	П	2.	[]	
APPLICANT 2	Indiv	idual or Company Representative 2	Indivi	dual's Witness or Company Representative 2	
Print Name	1.	Π	2.	Π	
Signature	1.	П	2.	ũ	

COMPANY: Sign in accordance with the Corporations Act 2001. If agent, written authority must be provided.

INDIVIDUAL: Signature must be witnessed by a person who is not a beneficiary of the application (e.g. not a joint applicant).

Please refer to Section N on page 5 for Payment Details

	4.000	
RM	17	
	RM	RM 17

Fee       Miscellaneous Purposes Licence - application       \$ ]       Image: Cash - in person only. Do not post.       OFFICE USE ONLY       Image: Cash - in person only. Do not post.       Image: Cash - in person only.	Section N:	Payment details		
Payment Method       Cash - in person only. Do not post.       OFFICE USE ONLY       schedule for the applicable fee.         Payment Method       Cheque - made out to 'DSD'       RECEIPT       schedule for the applicable fee.         Money Order       Credit Card - DSD to contact applicant for card details       credit Card - details below - Visa / MasterCard (circle one)       certain the last 3 digits printed in the last 3 digits printed in the last 3 digits printed in the signature block	Fee	Miscellaneous Purposes Licence - application	\$	
Payment Method       Image out to DSD       Image out to DSD         Payment Method       Image out to DSD to contact applicant for card details       Image out to DSD to contact applicant for card details         Credit Card - DSD to contact applicant for card details       Image out card - details below - Visa / MasterCard (circle one)         Card Number       Image out card - details below - Visa / MasterCard (circle one)         Expiry MM/YYYY       Image out card - details below - Visa / MasterCard (circle one)         Cardholder Name       Image out card - details below - Visa / MasterCard (circle one)		Cash - in person only. Do not post.	OFFICE USE ONLY	
Card Number       Credit Card - DSD to contact applicant for card details         Card Number       I         Expiry MM/YYYY       CVV Security Code         Cardholder Name       I		Cheque - made out to 'DSD'	RECEIPT	applicable fee.
Card Number       Cvrdit Card - details below - Visa / MasterCard (circle one)       Image: Constraint of the last 3 digits printed in the signature block         Expiry MM/YYYY       Image: Cvrdit of the last 3 digits printed in the signature block       Image: Cvrdit of the last 3 digits printed in the signature block	Payment Method	Money Order		
Card Number     I     Image: CVV Security Code     Image: CVV Se		Credit Card - DSD to contact applicant for card details		
Expiry MM/YYYY     []     CVV Security Code        It least 3 digits printed in the signature block		Credit Card - details below - Visa / MasterCard (circle one)		
Expiry MM/YYYY     the last 3 digits       Cardholder Name     i	Card Number	Ω		_
Cardholder Name signature block	Expiry MM/YYYY	[] CVV Security Code		the last 3 digits
on the back of	Cardholder Name	[]		
Cardholder Signature	Cardholder Signature	Π		the credit card.

FORM 17	MINING ACT 1971	Version 1.3 – January 2018	Page 5 of 9

FORM 17	Mining Act 1971 ("the Act	") - Part 8	Go Go	vernment of
MINERAL CLAIM: AP	PLICANT DETAILS		Sol	uth Australia
USE THIS FORM TO:	Provide the details of a new clie One company or one invidual pe	nt, or provide updated details for er page only. No joint names.	an existing client.	
This applicant's percentage share	[] %	Applicant number		Provide the total umber of applicants.
Applicant type:	🗖 Company			
Company name	[]			Ølf
ABN	[]	ACN		'Company', provide <b>registered</b>
Registered address line 1	П			business street
Registered address line 2	11			address, and either an ABN or ACN.
Suburb / Locality	1]		] [] State Postcode	New company
	🗖 Individual			clients need to attach a copy of their certificate
Surname	Π	Given names	[]	of business registration.
Applicant Contac	t Details 🛛 Postal addre	ess is the same as company reg	istered address above	
Postal Address Line 1	П			Provide a
Postal Address Line 2	[]			<ul> <li>postal address if it is different to the registered</li> </ul>
Suburb / Locality	11		] [] State Postcode	business street address.
Email	П			-
Website	П			
Telephone	[]	Mobile	Π	
Contact Person f	or Queries			
Contact Name		Position title		A contact person must be
Email	[]			nominated for each client.
Telephone	П	Mobile	П	
Do you consent to receiving from the Department rega	ng electronic correspondence rding tenement matters?	T Yes	I No	
Certified Correct				
Name	[]			May be certified by any
Signature				appropriate person.

FORM	17

MINING ACT 1971

Version 1.3 – January 2018

Page 6 of 9

# FORM 17 Mining Act 1971 ("the Act") - Part 8

MISCELLANEOUS PURPOSES LICENCE: APPLICATION



## APPENDIX A: MINING LEASE AND MISCELLANEOUS PURPOSES LICENCE ASSESSMENT FEE

@ The following information is provided as a guide only.

### MINERAL LEASE AND MISCELLANEOUS PURPOSES LICENCE APPLICATIONS:

The calculation of the assessment fee for a Mineral Lease and a Miscellaneous Purposes Licence application is now based on the *capital cost* and location of the proposed lease and/or licence. *Capital cost* has been defined in the Regulations to provide clarity on what costs applicants are required to consider when calculating and declaring the total *capital cost*. It only includes costs incurred or reasonably expected to be incurred prior to operations commencing.

Applicants who require a combination of several mining tenements for a single project, i.e. a combination of a Mineral Lease and one or more Miscellaneous Purposes Licences, should discuss this requirement with the Department prior to submitting their applications. Applicants will be encouraged to submit a consolidated package of applications as the Department has the discretion to waive multiple assessment fees ensuring the total cost of the fee is capped and commensurate with the complexity of the applications.

### Mining Regulations 2011 - regulation 3 - Interpretation capital cost means-

- (a) in relation to a mining lease, the aggregate of the costs incurred or reasonably expected to be incurred before operations constituting the mining or recovery of minerals commence under the lease; or
- (b) in relation to a miscellaneous purposes licence, the aggregate of the capital costs incurred or reasonably expected to be incurred under or in connection with the licence, including costs associated with any of the following:
- (c) engineering, planning or design work;

(d) works associated with open pit development or underground working development;

- (e) constructing or installing infrastructure for the operations including-
  - (i) pit and underground infrastructure; and
  - (ii) fixed plant; and

(iii) rock and tailings waste storage facilities; and

(iv) buildings, powerlines, bores and roads;

(f) constructing or installing structures, or undertaking earthworks, to prevent, or limit, damage to or impairment of, the environment by the operations;

(g) measures associated with the assessment, management, limitation and remediation of the environmental impacts of the operations;

(h) making provision for contingencies, excluding any costs incurred or reasonably expected to be incurred in acquiring land or constructing or installing infrastructure outside the area of the mining lease or miscellaneous purposes licence (as the case may be).

### CAPITAL COST DECLARATION AND CALCULATION:

An applicant for a Mineral Lease and/or a Miscellaneous Purposes Licence is now required to declare the *capital* cost of the proposed project on the application form (see Calculation of Fees Payable).

The Applicant is required to provide specific information to support the *capital cost* declaration as an attachment to the application. The Department will assess the information provided with the application to ensure it meets the requirements of the Mining Regulations and that it is consistent with any public information.

Please refer to the examples below of the information that may be provided to support a *capital cost* calculation:

Capital Cost breakdown	Cost \$(AUD
Open Pit Pre-strip	
Mobile Equipment	
Mine related Infrastructure	
Processing Plant	
Process Plant related infrastructure	
Ancillary Buildings	
Engineering Design	
Project Management Costs	
Environmental Monitoring	
Contingency	
Total	

	FORM 17	MINING ACT 1971	Version 1.3 – January 2018	Page 7 of 9	
--	---------	-----------------	----------------------------	-------------	--

Example 2 – Underground Mine

Capital Cost breakdown	Cost \$(AUD)
Underground Mining	
Underground Infrastructure	
Process infrastructure	
Onsite infrastructure and utilities	
Freight and Logistics	
Project Costs	
Owners Costs	
Contingency	
Total	

### Example 3 - Direct/Indirect Cost Model

Capital Cost breakdown	Cost \$(AUD)
Direct Costs	
Overall Site	
Mining	
ROM Pad	
Crushing	
Crushed Ore Stockpile	
Grinding and Flotation	
Tailings	
Site Services and Utilities	
Ancillary Buildings	
Plant Mobile Equipment	
Indirect Costs	
Construction Indirect costs	
Spares	
First Fills	
Freight and Logistics	
Commissioning	
EPCM	
Owners Costs	
Contingency	
Total	

### ASSESSMENT FEE PAYABLE:

### Capital Cost less than \$1,000,000

For a Mineral Lease and/or Miscellaneous Purposes Licence application where the expected *capital cost* is less than \$1,000,000 the assessment fee is as per Schedule of Fees.

## Capital Cost more than \$1,000,000

For a Mineral Lease and/or Miscellaneous Purposes Licence application where the expected capital cost is more than \$1,000,000 the assessment fee varies depending on where the proposed project is to be located and the expected *capital cost*. The assessment fee is calculated as a percentage of the expected *capital cost* up to a maximum capped fee of \$200,000\*.

The percentage payable is dependent on the location of the proposed lease or licence. Where a proposed project is outside the area of a council and outside the area of a reserve (within the meaning of the <u>National</u> <u>Parks and Wildlife Act 1972</u>), the fee is calculated as **0.125%**\* of the expected *capital cost*. Please refer to Example 4.

Where a proposed project is within the area of a council or a reserve, the fee is calculated at **0.25%**\* of the expected *capital cost*. Please refer to Example 5.

# Example 4 – Assessment fee for Mineral Lease and/or Miscellaneous Purposes Licence Application outside the area of a council and outside the area of a reserve:

For an application where the location of the proposed project is outside the area of a council and is also outside a reserve the assessment fee is calculated at **0.125%**\* of the *expected capital* cost up to a maximum capped fee of \$200,000\*.

FORM 17 MINING ACT 1971	Version 1.3 – January 2018	Page 8 of 9
-------------------------	----------------------------	-------------

Capital Cost	Percentage of Capital Cost*	Calculated Assessment Fee	Set Assessment Fee
<\$1,000,000			\$1,000
\$2,000,000	0.125%	\$2,500	
\$5,000,000	0.125%	\$6,250	
\$10,000,000	0.125%	\$12,500	
\$25,000,000	0.125%	\$31,250	
\$50,000,000	0.125%	\$62,500	
\$75,000,000	0.125%	\$93,750	
\$80,000,000	0.125%	\$100,000	
\$100,000,000	0.125%	\$125,000	
\$150,000,000	0.125%	\$187,500	
\$160,000,000	0.125%	\$200,000	7
>\$160,000,000			\$200,000

\*Percentage of Capital Cost correct as at 19 January 2015

# Example 5 – Assessment fee for Mineral Lease and/or Miscellaneous Purposes Licence Application within the area of a council or within the area of a reserve:

For an application where the whole or any part of the proposed project is *within the area of a council* or *within a reserve* the assessment fee is calculated at **0.25%**<sup>\*</sup> of the expected *capital cost* up to a maximum capped fee of \$200,000<sup>\*</sup>.

Capital Cost	Percentage of Capital Cost*	Calculated Assessment Fee	Set Assessment Fee
<\$1,000,000			\$1,000
\$2,000,000	0.25%	\$5,000	
\$3,000,000	0.25%	\$7,500	
\$4,000,000	0.25%	\$10,000	
\$5,000,000	0.25%	\$12,500	
\$10,000,000	0.25%	\$25,000	
\$25,000,000	0.25%	\$62,500	
\$50,000,000	0.25%	\$125,000	-
\$75,000,000	0.25%	\$187,500	
\$80,000,000	0.25%	\$200,000	
>\$80,000,000			\$200,000

\* Percentage of Capital Cost correct as at 19 January 2015

Please refer to the current <u>Schedule of fees under the Mining Act 1971</u> for the fee payable.

FOF	RM 17	MINING ACT 1971	Version 1.3 – January 2018	Page 9 of 9	
-----	-------	-----------------	----------------------------	-------------	--

FORM 21	Mining Act 1971 ("the Act") -	Part 9		Government of South Australia
USE THIS FORM TO:	To notify the owner of land of an inte	ention to enter land.		
Section A:	For the attention of th	e Owner of La	and <sup>1</sup> -	
Owner of land names(s)				Owner of land' has several definitions – see notes below.
Address	[]		1	
Suburb/Locality	[]		[]     []       State     Postcode	_
Type of owner	[]			
<ul> <li>a freehold landowner; o</li> <li>a native title holder; or</li> <li>a person who controls o</li> <li>a person who is lawfully</li> </ul>		• • of land.	Notice of Entry must also be serve native title claimants registered of SA Native Title Services (in the as per section 58A(2) of the Act) the holder of a current licence un Petroleum and Geothermal Ener- r the land described	under law; and case of native title land ; and tder the rgy Act 2000.
	below, 21 days from t			
	Individual		Company	If 'Company', provide ABN/ACN.
Name				_
Postal address	[]		11 11	_
Suburb/Locality	[]		State Postcode	
ABN	[]	ACN	[]	
Section C:	Contact person			
Contact name	[]	Position title	[]	Contact person must be nominated
Email	Ц			for any queries.
Telephone	[]	Mobile	[]	
Section D:	Reason for seeking e	ntry on land		
Please indicate why you wish to enter the land.	As the holder of a tenement(s) g be listed below ); and/or	granted under the Minin	ng Act 1971 (tenement(s) must	Attach further information if required.
	[]			
	[]			
	To peg a mineral claim or miscell	laneous purposes licen	nce; and/or	
	To prospect.			

r			
FORM 21	MINING ACT 1971	Version 1.2 – January 2018	Page 1 of 3

# Section E:

Proposed activities

Describe in detail the
activities proposed to be
carried out on the land.

### AND

Describe the process by which the owner of land will be kept informed about the activities

# Section F:

# Location, timing and duration of proposed activities on the land

Section, Hundred	[]	OAddress all requirements.
Pastoral block	Π	Oldentify the land
Land Title reference	Π	with as much detail as possible (a plan may be attached).
Identify the place(s) where activities are to be carried out on the land, and indicate the proposed timing and duration of the activities.		nicy be diabhed).
AND		
Describe the process by which the owner of land will be kept informed about these matters.		

# Section G:

# Management of proposed activities on the land


events and their
consequences on the land
and the proposed actions
to manage and address
them.

[]

This includes strategies to minimise and rehabilitate the impacts of mining operations (including exploration).

### AND

Describe the process by which the owner of land will be kept informed about these matters.



The operations and activities to which this notice relates are conducted under the Mining Act 1971. Any concerns or issues associated with the conduct of those operations may be raised with the Department.

FORM 21	MINING ACT 1971	Version 1.4 – January 2018	Page 2 of 3
---------	-----------------	----------------------------	-------------

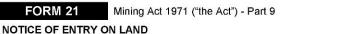
Address both requirements

Attach further information if required.

				complete and accurate and meets the and regulations 60 and 107 of the Mining	Check that these items are complete.
I, the applicant, de	dare:	the Act		Ow ner of Land) is attached, including Part 9B of	_
		I have kept a duplicate copy of t information on my copy only (Ap	his com opendix	oleted notice and completed the 'Proof of Servce' B)	
APPLICANT 1	Indivi	dual or Company Representative 1	Indivi	dual's Witness or Company Representative 1	CEnsure that
Print Name	1.		2.	[]	applicants sign in the correct order, as listed in Section A.
Signature	1.		2.	П	
	Indivi	dual or Company Representative 2	Indivi	dual's Witness or Company Representative 2	
APPLICANT 2		FT.	2	D1	
APPLICANT 2 Print Name	1.				-

INDIVIDUAL: Signature must be witnessed by a person who is not a beneficiary of the application (e.g. not a joint applicant).

FORM 21	MINING ACT 1971	Version 1.4 – January 2018	Page 3 of 3
---------	-----------------	----------------------------	-------------





APPENDIX A: FURTHER INFORMATION FOR THE OWNER OF LAND The following information is provided as a guide only. You may wish to seek further advice on this notice.

### Glossary of terms used in this document

The Act –	the current version of the <i>Mining Act</i> 1971
Mining operator –	the party who served the notice. They may already hold, or be applying for, a mining tenement under the Act (including exploration licence or mineral claim)
Mining operations –	any operations carried out in the course of prospecting, exploring or mining for minerals
Owner of Land –	see Section A of this form for a definition
Tenement -	A tenement is a mining tenement granted under the Act. A mining tenement can be:
	Exploration Licence (EL)
	Mineral Claim (MC)
	<ul> <li>Mining Lease (Extractive Minerals Lease – EML or Mineral Lease - ML)</li> </ul>
	Retention Lease (RL)

- Retention Lease (RL)
- Miscellaneous Purposes Licence (MPL)

### Scheme of the Act

Under the Act, all minerals in South Australia belong to the State of South Australia (the State). The Act regulates and controls exploration for minerals and their recovery by mining.

### Purpose of this form

You have received *Form 21: Notice of Entry* (NOE) because the mining operator intends to enter your land to undertake the mining operations described in Sections E and F of the notice.

A person or a party may serve a NOE for the following reasons:

- The party has been granted a tenement under the Act, and seeks to enter the land to undertake mining operations.
- The party wishes to enter to establish (peg) a mineral claim. A registered mineral claim gives the holder the right
  to prospect and explore in the area of the claim and to apply for a mining lease or a retention lease over the
  whole or part of the land within the claim.
- The party wishes to enter to prospect for minerals. Prospecting means operations conducting in the course of
  exploring for minerals, but does not include the disturbance of land or water by machinery or explosives.

The notice is intended to provide you with sufficient information about the proposed mining operations, to ensure that you as the owner of land can make informed decisions regarding entry on the land.

After receiving this notice, you have a number of options-

- If you are agreeable to the mining operations described on the notice, no action is required. The mining operator
  must wait 21 days after the date of service before entering your land. Retain this notice for your records.
- If you require further information about the mining operations, contact the mining operator via the person named in Section C to discuss this notice.
- You may negotiate specific conditions to entry on the land (such as the timing or location of mining operations) by entering into an agreement with the mining operator.
- Some owners of land may have the right to object to entry on the land under section 58A of the Act (see 'Rights of objection' below).
- If you feel that the mining operations may cause you loss, hardship or inconvenience, you may be entitled to seek compensation from the mining operator under section 61 of the Act (see 'Rights of compensation' below).

Some land is exempt from mining operations under section 9 of the Act (see 'Land exempt from mining operations' and 'Waiver of exemption' below), but does not prevent entry on exempt land for the purpose of pegging out or otherwise identifying a mineral claim.

### Rights of objection – holders of exclusive possession of the land

An owner of land's rights of objection are set out in section 58A(3) of the Act. A copy of section 58A is attached. These rights may be summarised as follows:

- If you are landowner with a right of objection, you have 3 months in which to lodge your objection in the
  appropriate court;
- A person who holds a licence under the *Petroleum and Geothermal Energy Act 2000*, or a person who holds the land under a pastoral lease, do not have a right of objection. Excluding those two groups, all other people who hold the land under a form of title that gives them a right of exclusive possession have a right of objection.

	FORM 21	MINING ACT 1971	APPENDIX A	Page 1 of 2
--	---------	-----------------	------------	-------------

- The appropriate court can be the Warden's Court if the proceedings do not involve a monetary claim or a claim
  of more than \$250,000, the Environment Resources and Development Court or the Supreme Court.
  - For details of how to lodge an objection, contact the registry of the court that you have decided is the appropriate court.
  - Registry contact information is available on the Courts Administration Authority website at <u>www.courts.sa.gov.au</u>.
- The objection right is the right to object to entry on the land by the mining operator or to the use, or the unconditional use, of the land, or a portion of the land, for mining operations.
- If the court is satisfied that the conduct of the mining operations on the land would be likely to result in substantial hardship or substantial damage to the land, the court may-
  - determine that the land, or a particular part of the land, should not be used by the mining operator for the purpose of mining operations; or
  - determine conditions on which operations may be carried out on the land by the mining operator with least detriment to the interest of the owner and least damage to the land.

### Rights to compensation

Rights to compensation are set out in section 61 of the Act. A copy of section 61 is attached. The main points are:

- . An owner of land has a right to compensation even if they do not have a right of objection;
  - A right to compensation is based upon any economic loss, hardship and inconvenience that a landowner suffers as a result of the mining operations;
  - Compensation may include an additional component to cover reasonable costs reasonably incurred by a landowner in connection with any negotiation or dispute relating to:
    - o the mining operator gaining access to the land;
      - the activities to be carried out on the land;
    - the compensation paid under subsection 61(1).
  - If the amount of compensation cannot be agreed between the landowner and mining operator, an appropriate court can determine it;
  - A landowner may also have a right, under section 62A of the Act, to apply to the Land and Valuation Court to require the mining operator to acquire the land (applies to mining leases only).

### Land exempt from mining operations

A mining operator may enter exempt land to peg a mineral claim. Under section 9 of the Act the following land is exempt from mining operations-

- (a) land that is lawfully and genuinely used -
  - (i) as a yard, garden, cultivated field, plantation, orchard or vineyard;
  - (ii) as an airfield, railway or tramway;
  - (iii) as the grounds of a church, chapel, school, hospital or institution; or
- (b) land that constitutes any parklands or recreation grounds under the control of a council; or
- (ba) land -
  - (i) that is dedicated or reserved, pursuant to statute, for the purpose of waterworks; or
  - (ii) that is vested in the Minister of Public Works for the purpose of waterworks; or
  - (iii) that is comprised within an easement in favour of the Minister of Public Works, of
- (bb) land that constitutes a forest reserve under the Forestry Act 1950; or
- (c) any separate parcel of land of less than 2 000 square metres within any city, town or township; or
- (d) land that is situated -
  - within 400 metres of a building or structure used as a place of residence (except a building or structure of a class excluded by regulation from the ambit of this paragraph); or
  - (ii) within 150 metres of -
    - (A) a building or structure, with a value of \$200 or more, used for an industrial or commercial purpose; or
       (B) a spring, well, reservoir or dam,
- The land is not exempt land if a mining tenement (claim, lease or licence) is pegged or granted <u>before</u> the land falls into one of the above categories. For example, land will not be classed as exempt land if a dwelling or structure is built after a mining tenement is pegged or granted.

### Waiver of exemption

The benefit of an exemption under the Act may be waived by written agreement between the mining operator and the benefit holder or by an ERD Court order if an agreement cannot be reached.

Mining operations cannot commence until after the exemption has been waived (through an agreement or court order).

Refer to Form 23: Waiver of Exemption - Request for further information.

FORM 21	MINING ACT 1971	APPENDIX A	Page 2 of 2

1

## 1.7.2011—Mining Act 1971 Entry upon land, compensation and restoration—Part 9

# Part 9-Entry upon land, compensation and restoration

### 57-Entry on land

- Subject to this Part, a person authorised to prospect, explore or mine for minerals under this  ${\rm Act}{-\!\!\!-\!\!\!-}$
- (a) may enter any mineral land (except exempt land) for the purpose of prospecting, exploring or mining for minerals in accordance with the authorisation, and
- (b) may enter exempt land for the purpose of pegging out or otherwise identifying a claim.

### 58-How entry on land may be authorised

- A mining operator may enter land to carry out mining operations on the land-
- (a) if the mining operator has an agreement<sup>1</sup> with the owner of the land authorising the mining operator to enter the land to carry out mining operations on the land; or
- (b) if the mining operator is authorised by a native title mining determination to enter the land to carry out mining operations on the land; or
- (ba) if the mining operator is authorised by an indigenous land use agreement registered under the *Native Title Act 1993* (Cwth) to enter the land to carry out mining operations on the land; or
- (c) if--
  - (i) the mining operator has given the prescribed notice of entry; and
  - (ii) the mining operations will not affect native title in the land; and
  - (iii) the mining operator complies with any determination made on objection to entry on the land, or the use or unconditional use of the land, or portion of the land, for mining operations,<sup>2</sup> or
- (d) if the land to be entered is in a precious stones field and the mining operations will not affect native title in the land; or
- (e) if the mining operator enters the land to continue mining operations that had been lawfully commenced on the land before the commencement of this section.

### Explanatory note-

A mining operator's right to enter land to carry out mining operations on the land is contingent on the operator holding the relevant mining tenement.

### Notes-

If the land is native title land, the agreement is to be negotiated under Part 9B.
 See section 58A(5).

Mining Act 1971—1.7.2011 Part 9—Entry upon land, compensation and restoration

### 58A-Notice of entry

- (1) A mining operator must, at least 21 days before first entering land to carry out mining operations. serve on the owner of the land notice of intention to enter the land (the prescribed notice of entry) describing the nature of the operations to be carried out on the land.
- (2) The notice must be served-
  - (a) in the case of native title land—as prescribed by the Native Title (South Australia) Act 1994; or
  - (b) in other cases-personally or by post.
- (2a) If the land is subject to a licence under the *Petroleum and Geothermal Energy Act 2000*, a copy of the notice must also be served (within the time required under subsection (1)) on the holder of that licence.
- (3) If the land is held under a form of title (other than a pastoral lease or a licence under the Petroleum and Geothermal Energy Act 2000) that confers a right to exclusive possession of the land—
  - (a) the notice must contain a statement of the owner's rights of objection and compensation under this Act; and
  - (b) the owner may, within three months after service of the notice, lodge a notice of objection with the appropriate court objecting—
    - (i) to entry on the land by the mining operator; or
    - (ii) to the use, or the unconditional use, of the land, or a portion of the land, for mining operations.
- (4) The court must send a copy of a notice of objection received under subsection (3) to the mining operator.
- (5) If the court is satisfied on the hearing of an objection that the conduct of the mining operations on the land would be likely to result in substantial hardship or substantial damage to the land, the court may—
  - (a) determine that the land, or a particular part of the land, should not be used by the mining operator for the purpose of mining operations; or
  - (b) determine conditions on which operations may be carried out on the land by the mining operator with least detriment to the interests of the owner and least damage to the land.
- (6) A mining operator who contravenes or fails to comply with a determination under this section is guilty of an offence.
- Maximum penalty: \$50 000. (7) The prescribed notice of entry is not required if
  - the prescribed nonce of entry is not required it—
  - (a) the land to be entered is in a precious stones field; or
  - (b) the mining operator is authorised to enter the land by agreement with the owner of the land; or
  - (c) the mining operator is authorised to enter the land under a native title mining determination; or

[1.7.2011] This version is not published under the Legislation Revision and Publication Act 2002

2 This version is not published under the Legislation Revision and Publication Act 2002 [1.7.2011]

30 January 2018

- (ca) the mining operator is authorised to enter the land under an indigenous land use agreement registered under the *Native Title Act 1993* (Cwth); or
- (d) the mining operator enters the land to continue mining operations that had been lawfully commenced on the land before the commencement of this section.
- (8) A notice is not required under subsection (2a) if the holder of the licence under the Petroleum and Geothermal Energy Act 2000 has waived the requirement for notice to be given under that subsection.
- (9) A notice under this section must be in a form determined or approved by the Minister.

### 59-Use of declared equipment

- (1) Subject to this section, a mining operator shall not use declared equipment in the course of mining operations under this Act except—
  - (a) upon land subject to a lease or licence granted under this Act; or
  - (b) in pursuance of an authorisation granted by the Minister under a program under Part 10A; or
  - (c) in pursuance of an authorisation granted by the Director of Mines under subsection (1a).
  - Maximum penalty: \$120 000.
- (1aaa) An authorisation under subsection (1)(b) may be given subject to conditions (if any) specified in the authorisation.
- (1a) The Director of Mines may, upon the application of the holder of a claim, authorise him, subject to the provisions of this section and the conditions (if any) specified in the authorisation, to use declared equipment upon land comprised in the claim.
- (1aa) If an application for an authorisation to use declared equipment relates to an area within the Muray-Darling Basin the Director of Mines must, in considering the application, take into account the objects of the River Murray Act 2003 and the Objectives for a Healthy River Murray under that Act.
- (1ab) If an application for an authorisation to use declared equipment relates to an area within or adjacent to a specially protected area, the Director of Mines must, before making his or her decision on the application, refer the application to the relevant Minister and consult with the relevant Minister in relation to the matter.
- (1ac) If an application for an authorisation is referred to a relevant Minister and the Minister to whom the administration of this Act is committed and the relevant Minister cannot agree—
  - (a) on whether an authorisation should be granted; or
  - (b) if an authorisation is granted, on the conditions to which the authorisation should be subject,

the Minister to whom the administration of this Act is committed and the relevant Minister must take steps to refer the matter to the Governor and the Governor will determine the matter (and any decision taken by the Governor will be taken to be a decision of the Director of Mines under this Act).

[1.7.2011] This version is not published under the Legislation Revision and Publication Act 2002

Mining Act 1971—1.7.2011 Part 9—Entry upon land, compensation and restoration

- (1b) A mining operator shall not use declared equipment in the course of mining operations upon land comprised in a registered access claim within a precious stones field unless he has first served on the Director of Mines—
  - (a) notice, in a manner and form determined by the Minister, of his intention to use that equipment; and
  - (b) prescribed particulars of the equipment and where it will be used. Maximum penalty: \$50 000.
- (2) A mining operator shall, at least 21 days before he uses declared equipment upon land (not being land comprised in a mining lease), serve personally or by post on the owner of the land, written notice, in a manner and form determined by the Minister, of his intention to use declared equipment in the course of mining operations on the land.
- (2a) If the land is subject to a licence under the *Petroleum and Geothermal Energy Act 2000*, a copy of any notice required under subsection (2) must also be served (within the time required under that subsection) on the holder of that licence.
- (3) The owner may, at any time within 3 months after the service of a notice under subsection (2), by notice in writing lodged with the Warden's Court, object to the use, or the unconditional use, of doclared equipment upon his land.
- (4) A copy of a notice of objection under subsection (3) must, within 7 days after lodgment with the Warden's Court, be served on the mining operator.
- Subject to subsection (6), the Warden's Court may, upon the hearing of an objection under this section—
  - determine that declared equipment should not be used in the course of mining operations upon the land to which the objection relates or any part of that land;
  - (b) determine upon what conditions declared equipment may be used upon the land with least detriment to the interests of the owner and least injury to the land.
- (6) In any proceedings under this section, the objector must establish that the use of declared equipment upon the land would be likely to result in severe or unjustified hardship or substantial damage to the land.
- (7) If a mining operator-

(8)

3

- (aa) fails to comply with any condition of an authorisation under this section; or
   (a) uses declared equipment upon land without prior service of a notice as
- (a) uses declared equipment upon land without prior service of a notice as required by subsection (2); or
   (b) fills to comply with a determination, or any condition contained in a
- (b) fails to comply with a determination, or any condition contained in a determination, under this section,
- he shall be guilty of an offence.
- Maximum penalty: \$50 000. Subsections (2) to (7) (other than subsection (2a)) do not apply to the use of declared equipment on land if—
- equipment on land if— (a) the land is a precious stones field; or
- 4 This version is not published under the Legislation Revision and Publication Act 2002 [1.7.2011]

<sup>1.7.2011—</sup>Mining Act 1971 Entry upon land, compensation and restoration—Part 9

## THE SOUTH AUSTRALIAN GOVERNMENT GAZETTE

#### 1.7.2011—Mining Act 1971 Entry upon land, compensation and restoration—Part 9

- (b) there is an agreement between the mining operator and the owner of the land about the use of declared equipment on the land and the mining operator complies with the terms of the agreement; or
- (c) the Warden's Court or the ERD Court has determined conditions on which declared equipment may be used on the land and the mining operator complies with the terms of the determination.
- (9) A notice is not required under subsection (2a) if the holder of the licence under the Petroleum and Geothermal Energy Act 2000 has waived the requirement for notice to be given under that subsection.

### 61-Compensation

- (1) The owner of any land upon which mining operations are carried out in pursuance of this Act shall be entitled to receive compensation for any economic loss, hardship and inconvenience suffered by him in consequence of mining operations.
- (2) In determining the compensation payable under this section, the following matters shall be considered:
  - (a) any damage caused to the land by the person carrying out the mining
  - operations; and
  - (b) any loss of productivity or profits as a result of the mining operations; and
  - (c) any other relevant matters.
- (2a) The compensation may include an additional component to cover reasonable costs reasonably incurred by an owner of land in connection with any negotiation or dispute related to—
  - (a) the licensee gaining access to the land; and
  - (b) the activities to be carried out on the land; and
  - (c) the compensation to be paid under subsection (1).
- (3) The amount of the compensation shall be an amount determined by agreement between the owner and the mining operator or, in default of agreement, an amount determined, upon application by an interested party, by the appropriate court.
- (4) The appropriate court, in determining compensation under this section, shall take into consideration any work that the mining operator has carried out, or undertakes to carry out, to rehabilitate the land.
- (5) Upon the hearing of an application for compensation under this section, the appropriate court may order a mining operator to carry out such work to rehabilitate the land as the Court thinks fit.
- (5a) In assessing compensation under subsection (2a), costs in connection with any negotiation or dispute will not be taken to be reasonably incurred if they arise during any period when a reasonable offer of compensation is open to be accepted by the relevant owner of land.
- (6) For the purposes of this section-
  - (a) a reference to mining operations will be taken to include a reference to any investigation or survey under section 15; and

[1.7.2011] This version is not published under the Legislation Revision and Publication Act 2002 5

Mining Act 1971—1.7.2011 Part 9—Entry upon land, compensation and restoration

> (b) a reference to a mining operator will be taken to include a reference to the Director (in relation to any investigation or survey under section 15).

### 62-Bond and security

- (1) The Minister may, by notice in writing served on an applicant for, or the holder of, a mining tenement, require him to enter into a bond in such sum and subject to such terms and conditions as ensure, in the opinion of the Minister, that
  - erms and conditions as ensure, in the opinion of the Minister, that—

    (a) any civil or statutory liability likely to be incurred by that person in the course
  - of carrying out mining operations; and (b) the present and future obligations of that person in relation to the
  - (b) the present and future obligations of that person in relation to the rehabilitation of land disturbed by mining operations,
  - will be satisfied.
- (2) The Minister may require such security for the satisfaction of the bond as the Minister thinks fit.
- (3) If the holder of a mining tenement fails to comply with a requirement under this section—
  - (a) the Minister may, if the requirement has not been complied with at the expiration of one month from the end of the time allowed for compliance, prohibit mining operations in the area of the tenement; and
  - (b) the Minister may, if the requirement has not been complied with at the expiration of three months from the end of the time allowed for compliance, cancel the tenement.
- (4) If a person conducts mining operations in contravention of a prohibition under subsection (3), he shall be guilty of an offence. Maximum penalty: \$120 000.
- (5) Where the Minister holds, or is entitled to, any money under a bond entered into by a mining operator, the Minister may, in his discretion, expend any portion of that money in compensating any person who has suffered, or is likely to suffer, financial loss as a result of mining operations carried out by that mining operator or in rehabilitating any land disturbed by any such operations.
- (6) No action shall lie against the Minister in respect of the expenditure of money under this section.
- 62A-Right to require acquisition of land
- If the activities of a mining operator on land substantially impair the owner's use and enjoyment of the land, the owner may apply to the Land and Valuation Court for an order under this section.
- (2) The Court may, on an application under this section, if the Court considers it to be just and appropriate in the circumstances of the particular case—

  (a) make an order transferring the owner's land to the holder of the relevant mining tenement; and

This version is not published under the Legislation Revision and Publication Act 2002 [1.7.2011]

### 1.7.2011—Mining Act 1971 Entry upon land, compensation and restoration—Part 9

- (b) order the holder of the relevant mining tenement to pay to the owner, by way of compensation, after taking into account (to such extent as the Court considers appropriate) any compensation or other amounts that have been paid to the owner under the other provisions of this Act—
  - (i) an amount equivalent to the market value of the land; and
    - (ii) a further amount the Court considers just by way of compensation for disturbance; and
- (c) make such other ancillary or related orders as the Court thinks fit.
- (3) This section does not apply in relation to an exploration licence.

### 63—Extractive Areas Rehabilitation Fund

- The Minister shall establish a fund entitled the "Extractive Areas Rehabilitation Fund".
- (2) From the royalty received or recovered by the Minister on extractive minerals, the Minister will pay the prescribed rate into the fund.
- (3) Subject to subsection (4), the Minister may expend any portion of the fund for any of the following purposes:
  - (a) the rehabilitation of land disturbed by mining operations for the recovery of extractive minerals (or any costs associated with ensuring that such land is rehabilitated in accordance with the requirements under this Act); and
  - (b) the implementation of measures designed to prevent, or limit, damage to or impairment of, any aspect of the environment by mining operations for the recovery of extractive minerals (or any costs associated with ensuring that such measures are implemented or with monitoring such measures); and
  - (c) the promotion of research into methods of mining engineering and practice by which environmental damage or impairment resulting from mining operations for the recovery of extractive minerals may be reduced.
- (4) The total expenditure in a single financial year of costs associated with ensuring that—
  - (a) the land referred to in subsection (3)(a) is rehabilitated in accordance with the requirements under this Act;

must not exceed an amount equal to 4 cents per tonne for each tonne of extractive minerals on which royalty is payable into the fund for the financial year preceding that year.

(5) In this section-

prescribed rate means 25 cents per tonne of extractive minerals, or such lesser amount as may be prescribed by the regulations.

[1.7.2011] This version is not published under the Legislation Revision and Publication Act 2002 7

FORM 21	Silverson -		1 ("the Act") - Pa	rt 9		Gov Gov	vernment of
NOTICE OF ENTRY O	DN LA	AND				Sou Sou	th Australia
APPENDIX B:	PRC	OF OF SER	VICE – MINING	OPERATO	OR TO RETAIN TH	IIS PAGE	
Name(s) of owner of land			11 11				Record this information on your duplicate copy of the Notice of Entry.
Date original notice served	on ow	ner of land	11				Do not provide
Person responsible for serv	vice of	notice	11				this page to the owner of land.
Method of service	[]						Notice must be served in a method that complies with regulation 106 of the <i>Mining</i> <i>Regulations</i> 2011.
Print Name	1.	[]		2.	11		Notices in a company name must be signed
Role	1.	[]		2.	П		by appropriate representative/s.
Date Signed	1.	[]		2.			Signatory may be an agent of the party named in
Signature	1.	11		2.	11		Section A.

FORM 21	MINING ACT 1971	APPENDIX B	Page 1 of 1

FORM 22	Mining Act 1971 ("the Act") - Part 9			Gen Ge	overnment of
NOTICE OF USE OF	DECLARED EQUIPMENT			Score Score	outh Australia
USE THIS FORM TO:	Advise an owner of land of an intention to use speci	fic equipr	ment on their lar	nd.	
Section A:	For the attention of the Owner	of La	ind <sup>1</sup> -		
Owner of land name/s	[]				Owner of land' has several
	Π				definitions – see notes below.
Address line 1	[]				
Address line 2	[]				
Suburb/Locality	Π		[] State	[] Postcode	
Type of owner	[]	in)			
<ul> <li>a freehold landowner; o</li> <li>a native title holder; or</li> <li>a person who controls</li> <li>a person who is lawfull</li> </ul>	<i>1</i> , <b>owner of land i</b> ncludes (but is not limited to) – or or manages the land; or y in occupation of the land. f the Act for the full definition of <b>owner of land</b> .	lice 20	ence under the <i>l</i>	be served on the h Petroleum and Geot greement has been	
Section B:	I give notice of an intention, aft service of this notice, to use <b>de</b> tenements listed in Section C I	eclar	ed equip		
Client type		Jeiow	Ι.		1
2000	Individual		/. Company		Provide a
Name					postal address that the owner of land can use to
Tel.					postal address that the owner of land can use to contact you.
Name	Individual				postal address that the owner of land can use to
Name Address Line 1	Individual			[] Postcode	<ul> <li>postal address that the owner of land can use to contact you.</li> <li>If 'Company', provide</li> </ul>
Name Address Line 1 Address Line 2	Individual		Company	[] Postcode	<ul> <li>postal address that the owner of land can use to contact you.</li> <li>If 'Company', provide</li> </ul>
Name Address Line 1 Address Line 2 Suburb/Locality	Individual		Company	[] Postcode	postal address that the owner of land can use to contact you. If 'Company', provide ABN/ACN.
Name Address Line 1 Address Line 2 Suburb/Locality ABN	Individual		Company	[] Postcode	postal address that the owner of land can use to contact you. If 'Company', provide ABN/ACN.
Name Address Line 1 Address Line 2 Suburb/Locality ABN Contact Name			Company	[] Postcode	postal address that the owner of land can use to contact you. If 'Company', provide ABN/ACN.
Name Address Line 1 Address Line 2 Suburb/Locality ABN Contact Name Email		CN	Company	[] Postcode	postal address that the owner of land can use to contact you. If 'Company', provide ABN/ACN.

- <sup>2</sup> Declared equipment includes –

   a trench digger or excavator; or
   mechanically driven machinery that is capable of drilling to depths greater than 2.5 metres below the ground; or
   mechanically driven equipment, equipped with a blade or bucket of a width exceeding 750mm; or
- equipment that is capable of digging, boring or tunnelling underground, with a cross sectional dimension greater than 750mm.
   Refer to Part 1, section 6 of the Act for the definition of declared equipment.

FORM 22 MINING ACT 1971	Version 1.3 – January 2018	Page 1 of 2
-------------------------	----------------------------	-------------

# Section C:

# Tenements

Provide the details of the current tenements (and	
their locations) that relate to this notice.	
Tenements include:	

EL – exploration licence MC – mineral claim RL – retention lease

	ODetail specific     Iccations within
LI	the land, using directions,
[]	coordinates etc. and/or
[]	A plan may be attached.
[1]	

# Section D: Declaration that notice is complete and accurate

I declare the information provided in this application is complete and accurate, and Appendix A: Further information for the owner of land is attached.

APPLICANT 1	Indiv	idual or Company Representative 1	Individ	lual's Witness or Company Representative 1	CEnsure that
Print Name	1.	[]	2.	[]	applicants sign in the correct order, as listed in Section A.
Signature	1.	11	2.	[]	
APPLICANT 2	Individual or Company Representative 2 Individual's Witness or Company Representative 2				
Print Name	1.	11	2.	11	
Signature	1.	11	2.	[]	

COMPANY: Sign in accordance with the Corporations Act 2001. If agent, written authority must be provided.

INDIVIDUAL: Signature must be witnessed by a person who is not a beneficiary of the application (e.g. not a joint applicant).

FORM 22 MINING ACT 1971	Version 1.3 – January 2018	Page 2 of 2
-------------------------	----------------------------	-------------

# FORM 22 Mining Act 1971 ("the Act") - Part 9

## NOTICE OF USE OF DECLARED EQUIPMENT

### APPENDIX A: FURTHER INFORMATION FOR THE OWNER OF LAND

🕑 The following information is provided as a guide only. You may wish to seek further advice on this matter.

### Glossary of terms used in this document

The Act –	the current version of the Mining Act 1971
Declared equipment	<ul> <li>see Section B of this form for a definition</li> </ul>
Mining operator –	the proponent who served the notice to you. They may already hold, or be applying for, a
	tenement (including exploration licence or mineral claim)
Mining operations –	any operations carried out in the course of prospecting, exploring or mining for minerals
Owner of Land –	see Section A of this form for a definition

### Purpose of this form

You have received Form 22 (Notice of Use of Declared Equipment) because the mining operator intends to use equipment on your land that is classed as *declared equipment* under the Act.

The notice is intended to provide you with sufficient information about the proposed use of declared equipment, to ensure that you as the owner of land can make informed decisions about operations conducted on your land.

After receiving this notice, you have a number of options-

- If you are agreeable to the use of declared equipment described on the notice, no action is required. The mining
  operator must wait 21 days after the date of service before using the equipment. Retain this notice for your
  records.
- If you require further information about the use of declared equipment, contact the mining operator via the person named in Section B to discuss this notice.
- You may negotiate specific conditions to the use of declared equipment (such as the timing or location of use) by entering into an agreement with the mining operator.
- Some owners of land may have the right to object to use of declared equipment under section 59 of the Act (see 'Rights of objection' below).
- If you feel that the use of declared equipment may cause you loss, hardship or damage to land, you may be entitled to seek compensation from the mining operator under section 61 of the Act (see 'Rights of compensation' below).

### Rights of objection – all owners of land

You as the owner of land (including the holder of a pastoral lease, or a licence under the *Petroleum and Geothermal Energy Act 2000*) have the right to object to the use of declared equipment on the land under section 59 of the Act, by lodging a notice of objection.

You must establish to the court that the use of declared equipment on the land would be likely to result in substantial hardship or substantial damage to the land.

Within 3 months after service of the notice, you may lodge a notice of objection with the Warden's Court objecting-

- to the use of declared equipment by the mining operator; or
- to the unconditional use of declared equipment by the mining operator.

Further information about lodging an objection is available from the Warden's Court.

If the court is satisfied that the use of declared equipment on the land would be likely to result in substantial hardship or substantial damage to the land, the court may-

- determine that declared equipment should not be used by the mining operator in the course of mining operations; or
- determine conditions upon which declared equipment may be used on the land by the mining operator with least detriment to the interest of the owner and least damage to the land.

FORM 22	MINING ACT 1971	APPENDIX A	Page 1 of 2
---------	-----------------	------------	-------------



### **Rights of compensation**

Under section 61 of the Act, as the owner of land (including a pastoral lease holder) you may have the right to compensation for any economic loss, hardship and inconvenience suffered as a result of mining operations.

In determining the compensation payable, the following matters are considered:

- any damage caused to the land by the mining operator; and
- any loss of productivity or profits as a result of the mining operations; and
- any other relevant matters.

The compensation may include an additional component to cover costs reasonably incurred by the owner of land in connection with negotiations or dispute related to –

- the mining operator gaining access to the land
- the activities to be carried out on the land
- the compensation to be paid

The compensation can be negotiated between the owner of land and the mining operator, or determined by the appropriate court (upon application by the owner of land or the mining operator).

In determining compensation, the court will take the rehabilitation of the land into consideration. The court may order a mining operator to carry out any work to rehabilitate the land that the court thinks fit.

In assessing compensation for costs in connection with any negotiation or dispute, the court will not consider costs that arise during a period where a reasonable offer of compensation is open to the owner of land.

FORM 22 MINING ACT 1971 APPENDIX A Page 2 of	FORM 22
--	---------

FORM 23 WAIVER OF EXEMP	Mining Act 1971 ("the Act") - Part 1 FION - REQUEST			Government of South Australia	
USE THIS FORM TO:	Request that a person who has the benefit of an exemption under into an agreement with a mining operator to allow exploration and for details).				
Section A:	Applicant(s)				
	NAME OF COMPANY or INDIVIDUAL		% SHARE	OList all	
Applicant 1	[]	[]	%	applicants and percentage share in the	
Applicant 2	[]	11	%	application.	
Note: Each party must c	omplete a separate copy of the 'applicant details' page a	ttached 1	to this form.		
Section B:	For the attention of the person who ha under section 9 of the Act.	s the l	penefit of	an exemption <sup>1</sup>	
Owner of land	D			Please refer to note below for	
	[]			information on who may be considered to be the holder of	
Address line 1	Π			the benefit of exempt land.	
Address line 2	<u> </u>				
Suburb/Locality		[] ate	[] Postcode		
Type of owner	Ū				
having the benefit of ar a) The owner of the b) In the case of lar	1, the following persons shall be regarded as exemption under section 9:       building, struction owner of that         exempt land; and       owner of that         id that is exempt from mining operations under y reason of its proximity to other land on which a       owner of that			ir or dam is situated – the	
Section C:	Location, timing and duration of propos	sed ac	tivities o	n the land	
Section, Hundred	Π			Oldentify the land with as much detail	
Pastoral block	LI.			as possible.	
Land Title reference	[]				
Describe why the land is classified as 'exempt land' under section 9 of the Act.	CT.			Address at least one requirement. Additional information (including a plan) may be	
Describe the place(s) where activities are to be carried out on the land; the nature of the operations; and the proposed timing and duration of the activities.				attached.	

FORM 23	MINING ACT 1971	Version 1.3 – January 2018	Page 1 of 2

# Section D: I, the mining operator, request that you, the person who has the benefit of an exemption identified in Section C, enter into an agreement to waive the benefit of the exemption for the operations listed in Section C.

Туре	🔲 Individual	Γ	Company		OProvide a postal address
Name					that can be used to contact you
Address line 1					regarding this notice.
Address line 2					Ølf 'Company',
Suburb/Locality	Ū		[State ]	[Postcode ]	provide ABN/ACN.
ABN		ACN	[]		
Contact Name	[]				A contact person <b>must</b> be nominated.
Email					
Telephone		Mobile	[]		

# Section E: Declaration that application is complete and accurate

I declare the information provided in this request is complete and accurate and meets the requirements of section 9AA of the Act and regulation 6 of the Mining Regulations 2011, and that Appendix A: Further information for the owner of land is attached.

APPLICANT 1	Indiv	idual or Company Representative 1	Indivi	dual's Witness or Company Representative 1	CEnsure that
Print Name	1.		2.		applicants sign in the correct order, as listed on page 1.
Signature	1.	П	2.	[]	
			-		
APPLICANT 2	Indiv	idual or Company Representative 2	Indivi	dual's Witness or Company Representative 2	
Print Name	1.	Π	2.		
Signature	1.	[]	2.	0	

COMPANY: Sign in accordance with the Corporations Act 2001. If agent, written authority must be provided.

INDIVIDUAL: Signature must be witnessed by a person who is not a beneficiary of the application (e.g. not a joint applicant).

FORM 23 MINING ACT 1971	Version 1.3 – January 2018	Page 2 of 2
-------------------------	----------------------------	-------------

FORM 23	Mining Act 1971 ("the Act") - Part 1	SUTA	Government of
WAIVER OF EXEMP	TION - REQUEST		South Australia
APPENDIX A:	FURTHER INFORMATION FOR THE PERS	SON WHO HAS THE BENEF	IT OF AN
The following information	nation is provided as a guide only. You may wi	sh to seek your own advice o	n this notice.
Glossary of terms us	ed in this document		
The Act – Mining operator – Mining operations – Owner of land –	the current version of the <i>Mining Act</i> 1971 the party who served the notice to you. The tenement under the Act (including exploration any operations carried out in the course of pro- a person who:	licence or mineral claim)	
	<ul> <li>a) Holds a registered estate or interest i possession of the land; or</li> <li>b) Holds native title in the land; or</li> <li>c) Has, by statute, the care, control or n Is lawfully in occupation of the land.</li> </ul>		o immediate
Holder of benefit of e	xemption –		
	<ul> <li>a) the owner of the exempt land</li> <li>b) in the case of land that is exempt a reason of its proximity to other la reservoir or dam is situated – the owner.</li> </ul>	and on which a building, s	r subsection (1)(d) b tructure, spring, we
	orm 23A (Waiver of Exemption – Request) be nt to allow mining operations on your land, and	ecause the mining operator i	
Exempt land Under section 9 of the	Act the following land is exempt from mining o	perations-	
(i) as a (ii) as ar (iii) as th	wfully and genuinely used – yard, garden, cultivated field, plantation, orchan n airfield, railway or tramway; e grounds of a church, chapel, school, hospital	l or institution; or	
(b) land that con	stitutes any parklands or recreation grounds ur	ider the control of a council; of	or

- (ba) land
  - (i) that is dedicated or reserved, pursuant to statute, for the purpose of waterworks; or
  - (ii) that is vested in the Minister of Public Works for the purpose of waterworks; or
  - (iii) that is comprised within an easement in favour of the Minister of Public Works;
  - or
- (bb) land that constitutes a forest reserve under the Forestry Act 1950; or
- (c) any separate parcel of land of less than 2 000 square metres within any city, town or township; or
- (d) land that is situated -
  - within 400 metres of a building or structure used as a place of residence (except a building or structure of a class excluded by regulation from the ambit of this paragraph); or
  - (ii) within 150 metres of -
    - (A) a building or structure, with a value of \$200 or more, used for an industrial or commercial purpose; or
    - (B) a spring, well, reservoir or dam

The land is not exempt land if a mining tenement (claim, lease or licence) is pegged or granted <u>before</u> the land falls into one of the above categories. For example, land will not be classed as exempt land if a dwelling or structure is built after a mining tenement is pegged or granted.

#### Waiver of exemption agreement

The benefit of an exemption under the Act may be waived by a written agreement between the mining operator and the person who has the benefit of the exemption or by an ERD Court order if an agreement cannot be reached.

Mining operations cannot commence until after the exemption has been waived (through an agreement or court order), however the mining operator may enter the exempt land and/or peg a claim before the exemption has been waived.

Section 9AA of the Act outlines a two-step process whereby the operator first serves a *Form 23: Waiver of Exemption – Request* (Form 23) on the person who has the benefit of the exemption, and also enters into an agreement with that person to waive the exemption.

FORM 23	MINING ACT 1971	Version 1.3 – January 2018	Page 1 of 2
---------	-----------------	----------------------------	-------------

If the person who has the benefit of the exemption consents to enter into an agreement, the Waiver of Exemption agreement document must comply with section 9AA of the Act and regulation 6(1) of the *Mining Regulations 2011*.

Form 23 and an agreement to waive the benefit of an exemption, once negotiated, will meet these requirements and may be lodged together for registration with the Mining Registrar.

In accordance with section 9AA of the Act, a person who has the benefit of the exemption may rescind the Waiver of Exemption agreement, by giving the mining operator written notice before the expiration of the cooling off period (five clear business days after the day on which the agreement is made).

If an agreement cannot be reached between the mining operator and the person who has the benefit of the exemption, the mining operator may apply to the Environment, Resource and Development (ERD) Court for an order waiving the benefit of the exemption.

If the mining operator satisfies the ERD Court that adverse effects from mining operations can be addressed by imposing conditions, the Court may make an order waiving the benefit of the exemption (including conditions and compensation). If the Court is not satisfied it may refuse the application.

The Court may not make an order for costs against the person who has the benefit of the exemption unless the person has obstructed or delayed the proceedings or the person has failed to attend any proceedings or failed to comply with a rule, order or direction of the Court.

If the benefit of an exemption is waived by agreement or Court order, the land ceases to be exempt land until mining operations have been completed, or such time as stipulated in the agreement or Court order, whichever comes first.

An agreement or order to waive the benefit of exemption under the Act is binding on and carries forward to -

- (a) successors in title to those owners of the land who had the benefit of the former exemption; and
- (b) the holders from time to time of any mining tenement under which mining operations are carried out.

The mining operator who gives notice under this section is liable to pay to the person who has the benefit of the exemption reasonable costs of obtaining legal assistance up to \$500, or some other amount as prescribed. The person who has the benefit of the exemption must provide a copy of an account or other reasonable evidence relating to the cost of obtaining that assistance.

MINING ACT 1971

Version 1.3 – January 2018

Page 2 of 2

FORM 24       Mining Act 1971 ("the Act") - Part 11A       Govern         CAVEAT AGAINST A MINING TENEMENT       South A							
USE THIS FORM TO:	Claim a legal or proprietary interest in a mi	ining tenement an	d forbid further de	alings on that	tenement.		
Section A:	Applicant lodging the cav	eat					
Applicant type	Company	ſ	Individual		ØAll applicants must complete		
Applicant name	[]				this section.		
Postal address line 1	Π				These contact details will be used for all		
Postal address line 2	[]	[]					
Suburb/Locality	[] [] [] State Postcode				relation to this caveat.		
Email	[]						
Telephone	[]	Mobile	[1]				
Do you consent to receiving Department regarding tenem	electronic correspondence from the nent matters?	T Yes	∏ No				
	COMPANY APPLICANTS - ADDI	TIONAL INFO	RMATION				
ABN		ACN			Conly		
Registered address line 1	[]				applicants must complete this		
Registered address line 2	[]				section. Tick if		
Suburb/Locality	[]		[] State	[] Postcode	registered		
Website	[]				the same as postal		
Contact person name	Π				address above.		
Contact position	[1]						

# Section B:

# Mining tenements affected

	Tenement number	Tenement holder(s)	Ø <sub>Multiple</sub>
Provide the total number of tenements affected:	[]		tenements may be listed on this form. Attach
Π	[]	[]	additional information as
			necessary. The lodgement
	[]		fee is charged <b>per tenement</b> .

# Section C:

# Nature of interest

Provide the nature of the legal or proprietary interest claimed in the tenement(s), and the grounds on which the claim is founded			Attach any documents supporting your claim.
FORM 24	MINING ACT 1971	Version 1.3 – January 2018	Page 1 of 3

# **Section D:** Declaration that application is complete and correct

I declare the information provided on this form is complete and accurate and meets the requirements of section 73A(2) of the Act.

APPLICANT 1	Individual or Company Representative 1		Indivi	dual's Witness or Company Representative 1	CEnsure that
Print Name	1.	П	2.	П	applicants sign in the correct order, as listed in Section A.
Signature	1.	Π	2.	Π	
APPLICANT 2	Indiv	idual or Company Representative 2	Indivi	dual's Witness or Company Representative 2	-
Print Name	1.	11	2.		
Signature	1.	Ш	2.	[]	

COMPANY: Sign in accordance with the Corporations Act 2001. If agent, written authority must be provided.

INDIVIDUAL: Signature must be witnessed by a person who is not a beneficiary of the application (e.g. not a joint applicant).

Please refer to Section E on page 3 for Payment Details

FORM 24	MINING ACT 1971	Version 1.3 – January 2018	Page 2 of 3	

Section E:	Payment d	letails			
Fee	Total number of tenements	[]	Lodgement of caveat – per tenement	\$	Refer to the current fee
	Total fee payable	- total numb	er of tenements X fee	\$	schedule for the applicable fee.
Payment Method		nde out to 'DS r - DSD to cont	•	OFFICE USE ONLY RECEIPT	
Card Number	[]				
Expiry MM/YYYY	[]	CVV Code is the last 3 digits			
Cardholder Name	[]	printed in the signature block on the back of			
Cardholder Signature	[]	the credit card.			

FORM 25 CAVEAT BY CONSE	Mining Act 1971	("the Act") -	Part 11A		George Ge	overnment of outh Australia			
USE THIS FORM TO:	Lodge a tenement sal on that tenement duri				her dealings.				
Section A:	Current tener	ment hol	der						
Applicant type	Individual		□ a	ompany		OTick one box only.			
Applicant name	[]					only.			
Postal address	[]								
Suburb/Locality	Π			[] State	[] Postcode				
Email	[]								
Telephone	[]		Mobile	[]					
Do you consent to receiving Department regarding tene		nce from the	T Yes	I No					
	COMPANY APPL	ICANTS - /	ADDITIONAL INF	ORMATION					
ABN			ACN	[]		Only company			
Contact person name	[]					applicants must complete this			
Contact position	[]					section.			
	B 41 - 1								
Section B:	Mining tenem								
Provide the total number	Tenement number	Tenement h	older/s			Multiple     tenements may			
of tenements affected:		11				be listed on this form.			
		<u>Ll</u>				The lodgement fee is charged			
	[]	11				per tenement.			
		11							
Section C:	Purchaser								
Applicant type	Individual		□ a	ompany		Tick one box only.			
Applicant name									
Postal address	[]								
Suburb/Locality	[]			[] State	[] Postcode				
Email	[]								
Telephone			Mobile	[]					
Do you consent to receiving Department regarding tene		nce from the	T Yes	I No					
	COMPANY APPL	ICANTS -		ORMATION					
ABN			ACN	[]		Only company			
Contact person name			1			applicants must complete this			
Contract modifier	1								

FORM 25	MINING ACT 1971	Version 1.3 – January 2018	Page 1 of 3

[]

Contact position

#### 30 January 2018

#### Section D: Declaration and Consent – current tenement holder

The purchaser named in Section C has agreed to purchase the right, title and interest of the current tenement holder named in Section A in and to the tenement(s) named in Section B, on the terms stated in the attached agreement.

IT IS AGREED between the parties that, pending the completion of the purchase and final registration of the transfer of the tenement to the purchaser, this caveat will in effect forbid the transfer or assignment of the tenement/s during that period (and no longer).

I declare that the information provided on this form is complete and accurate, and a copy of the relevant agreement is attached.

APPLICANT 1	Individual or Company Representative 1 Individual's Witness or Company Representative 1		CEnsure that		
Print Name	1.		2.		tenement holders sign in the correct order, as listed on
Signature	1.	П	2.	U	page 1.
APPLICANT 2	Indiv	idual or Company Representative 2	Indivi	dual's Witness or Company Representative 2	
Print Name	1.	II	2.	[]	
Signature	1.	Π	2.	[]	

#### Section E: Declaration and Consent – purchaser

The purchaser named in Section C has agreed to purchase the right, title and interest of the current tenement holder named in Section A in and to the tenement(s) named in Section B, on the terms stated in the attached agreement.

IT IS AGREED between the parties that, pending the completion of the purchase and final registration of the transfer of the tenement to the purchaser, this caveat will in effect forbid the transfer or assignment of the tenement/s during that period (and no longer).

I declare that the information provided on this form is complete and accurate, and a copy of the relevant agreement is attached.

APPLICANT 1	Indiv	idual or Company Representative 1	Individ	lual's Witness or Company Representative 1	@Ensure that	
Print Name	1.	11	2.	П	purchasers sign in the correct order, as listed on page 1.	
Signature	Ĭ.	П	2.	[]		
APPLICANT 2	Indiv	idual or Company Representative 2	Individ	lual's Witness or Company Representative 2	-	
Print Name	1.		2.	11		
Signature	1.	П	2.	11		

COMPANY: Sign in accordance with the Corporations Act 2001. If agent, written authority must be provided.

INDIVIDUAL: Signature must be witnessed by a person who is not a beneficiary of the application (e.g. not a joint applicant).

#### Please refer to Section F on page 3 for Payment Details

FORM 25         MINING ACT 1971         Version 1.3 – January 2018         Page 2 of 3	of 3
--	------

Section F:	Payment	details				
Fee	Total number of tenements	[]	Lodgement of caveat – per tenement	<b>(\$</b> ]	Refer to the current fee	
	Total fee payabl	e – total number o	ftenements X fee	\$	schedule for the applicable fee.	
	Cash - in p	erson only. Do not	post.	OFFICE USE ONLY		
	Cheque - m	ade out to 'DSD'		RECEIPT		
Payment Method	Money Ord	er				
	Credit Card	- DSD to contact a	applicant for card details		8	
	Credit Card					
Card Number	[]					
Expiry MM/YYYY	[]	CVV Code is the last 3 digits printed in the				
Cardholder Name	[]	0				
Cardholder Signature	[]				the credit card.	

# OFFICE USE ONLY Section G: Rec

# Receipt of caveat

This caveat was received at this time/date	am/pm,	Ι	/ 20	Mining Registrar	OFFICE USE ONLY
--	--------	---	------	---------------------	-----------------

FORM 27	Mining Act 1971 ("the Act") - Part 9B	overnment of
SECTION 63M	EGOTIATIONS WITH NATIVE TITLE PARTIES -	outh Australia
USE THIS FORM TO:	Notify native title parties of an intention to seek a native title mining agreement under Part 9B of	the Act.
Section A:	For the attention of –	
Native title parties		Provide the name(s) of the
		native title parties.
	SA Native Title Services	Notice must be served on all
Other parties	Minister under the Mining Act 1971	relevant parties.
	Environment, Resources and Development (ERD) Court	Appendix A for further
	The Attorney General of South Australia	information.
Native title parties include:	established by a native title declaration: or Proponent: Refer to Appendix A for further infor	mation

- ٠
- Native title claimants resistentiative title dec Native title claimants registered under law; or SA Native Title Services (the registered Aboriginal representative body in South Australia).

on native title parties.

Note: notice only needs to be served on the Attorney General of South Australia when native title has <u>not</u> been determined.

Туре	🗖 Individual	Compa	any		OProvide a postal address
Name	Π				that can be used to contact you
Address line 1	[1]				regarding this notice.
Address line 2	[]				lf 'Company', provide
Suburb/Locality			[ ] [State ]	[] [Postcode]	ABN/ACN.
ABN	[]	ACN	[]		

Note: The proponent must be the mining operator who holds the tenement(s).

#### Section C: Contact person

Contact name	[]	Position title	[]	OA contact person <b>must</b> be		
Email	[]					
Telephone	[]	Mobile	[]	good knowledge of the application.		

#### Section D: Authorisation(s) under the Act

The proposed activities are (or will be) authorised by the following exploration or mining tenements under the Act. Provide the tenement reference number and general location.	Π	Authorisations must be current.

FORM 27	MINING ACT 1971	Version 1.5 – January 2018	Page 1 of 2

Section E:	I/we, the proponent, propose to carry out mining operatio land identified below	ns on the
Section, Hundred	[]	Clearly define the area of the
Pastoral Block		land with as much detail as possible. A
Land Title Reference		map/plan can be attached.
Section F:	Details of proposed operations	
Describe the operations and activities that the proponent intends to carry out on the land.	Π	Additional information can be attached.
Section G:	Intended process for approval	
ldentify the process the proponent intends to follow.	I seek to negotiate a native title mining agreement under Part 9B of the Mining Act 1971.	CTick one box only.
	<b>Note:</b> If, two months after this notice is given as required by the <i>Mining Act 1971</i> , there are no persons registered under the law of the State or the Commonwealth as the holders of, or claimants to, native title in the land, I may apply <i>ex parte</i> to the Environment, Resources and Development Court for a summary determination authorising entry to the land for the purpose of carrying out mining operations on the land, and the conduct of mining operations on the land.	
	$\Box$   propose to rely on section 63O of the Mining Act 1971 (Expedited procedure w here impact of operations is minimal) on the grounds that the mining operations -	
	<ul> <li>will not directly interfere with the community life of the holders of native title in the land on which the operations are to be carried out; and</li> <li>will not interfere with areas or sites of particular significance, in accordance with their traditions, to the holders of native title in the land on which the operations are to be carried out; and</li> <li>will not involve major disturbance to the land on which the operations are to be carried out.</li> </ul>	
	Note: I may apply <i>ex parte</i> to the Environment, Resources and Development Court for a summary determination authorising mining operations in accordance with the proposals made in this notice. If, within two months after this notice is given, a written objection to my reliance on section 630 is given by the Minister, or a person who holds, or claims to hold, native title in the land, the Court must not make the determination unless satisfied, after giving the objectors an opportunity to be heard, that the operations are in fact operations to which section 630 applies.	

# Section H: Declaration that information is complete and accurate

I declare the information provided on this form is complete and accurate, and meets the requirements of section 63M(1) of the Act and regulation 105 of the Mining Regulations 2011.

APPLICANT 1	Individual or Company Represent	tive 1 Individual's Witness or Company Representative 1	©Ensure that
Print Name	1. []	2.	applicants sign in the correct order, as listed on page 1.
Signature	1. []	2. []	
APPLICANT 2	Individual or Company Represent	tive 2 Individual's Witness or Company Representative 2	
Print Name	1. []	2. []	
Signature	1. []	2.	

#### COMPANY: Sign in accordance with the Corporations Act 2001. If agent, written authority must be provided.

INDIVIDUAL: Signature must be witnessed by a person who is not a beneficiary of the application (e.g. not a joint applicant).

FORM 27	MINING ACT 1971	Version 1.5 – January 2018	Page 2 of 2

# FORM 27 Mining Act 1971 ("the Act") - Part 9B

# NOTICE INITIATING NEGOTIATIONS WITH NATIVE TITLE PARTIES - SECTION 63M



APPENDIX A: FURTHER INFORMATION FOR THE PROPONENT

A proponent must initiate negotiations for a native title mining agreement, or a summary determination from the ERD Court, that authorises mining operations on native title land by giving notice under section 63M of the Act.

The proponent must be the mining operator who seeks the authorisation to conduct mining operations on native title land.

The notice must be given to the ERD Court, the Minister under the Act and to the relevant native title parties as described below:

#### 1. Where there is a declaration that establishes who are the holders of native title in the area-

The notice must be given to the registered representative of the native title holders, and the registered Aboriginal representative body in South Australia (currently South Australia Native Title Services).

#### 2. Where native title may exist but there has not yet been a determination of native title-

The notice must be given to all who hold or may hold native title in the land, in accordance with the method set out in Part 5 of the *Native Title (South Australia) Act 1994* and Section 17 of the *Native Title (South Australia) Regulations 2001* as follows:

- This notice must be served personally or by post to
  - All registered representatives of claimants to or holders of native title in the land
  - The registered Aboriginal representative body in South Australia
  - (currently South Australia Native Title Services)
  - The Attorney General of South Australia
- A notice must also be published as follows
  - By advertisement in one or more newspapers that circulate generally throughout the area to which the notice relates
  - In a relevant special interest publication
  - The notice to be published must comply with section 63M(4)(b) of the Act

Please note that in accordance with the provisions of Section 58A of the Act, Notice of Entry (Form 21) is also required to be served on native title parties. Giving notice under Section 63M of the Act with Notice Initiating Negotiations with Native Title Parties (Form 27) does not satisfy the Notice of Entry requirements under the Act.

To find out if there is a native title holder or claim group in your area of interest and/or the contact the details of a native title holder or claim group please contact the National Native Title Tribunal on freecall 1800 640 501 or visit <u>www.nntt.gov.au</u>.

ORM 27
--------

FORM 28	Mining Act 1971 ("the Act") -	Part 11B			Government of
PRIVATE MINE – RO	YALTY LIABILITY			FRAT	South Australia
USE THIS FORM TO:	Notify the Minister that another part and is to assume liability for the pay				e mine
Section A:	Private Mine (PM)				
List the private mine number(s) and location.	[] []				Multiple private mines may be listed.
Section B:	Proprietor				
Proprietor name	[]				OProvide the details of the
Contact name		Position title	[]		current proprietor.
Postal address					If a company, contact person
Suburb/Locality	[]		[] State	[] Postcode	must be nominated for
Email	<u>[]</u>				any queries.
Telephone	[]	Mobile	[]		
Do you consent to receiving Department regarding tener	electronic correspondence from the nent matters?	T Yes	No No		

# Section C:

# Party carrying out mining operations and liable for royalty

Party name	[]				OProvide the details of the
Contact name	[]	Position title	[]		party that is carrying out
Postal address	[]	ė			mining operations and
Suburb/Locality	[]		[] State	 Postcode	accepting liability for royalty.
Email	[]	~			If party is a company, contact person
Telephone	[]	Mobile	[]		must be nominated for
Do you consent to receiving Department regarding tenen	electronic correspondence from the nent matters?	T Yes	∏ No		any queries.

# Section D: Declaration that notification is complete and accurate

I declare the information provided in this notification is complete and accurate.

APPLICANT 1	Indiv	idual or Company Representative 1	Individ	dual's Witness or Company Representative 1	CEnsure that
Print Name	1.		2.	[]	applicants sign in the correct order, as listed in Section A.
Signature	1.	Π	2.	[]	
					1
APPLICANT 2	Indiv	idual or Company Representative 2	Individ	dual's Witness or Company Representative 2	
Print Name	1.		2.	[]	
Signature	1.	[]	2.	Π	

COMPANY: Sign in accordance with the Corporations Act 2001. If agent, written authority must be provided.

INDIVIDUAL: Signature must be witnessed by a person who is not a beneficiary of the application (e.g. not a joint applicant).

FORM 28 MINING ACT 1971	Version 1.3 – January 2018	Page 1 of 1
-------------------------	----------------------------	-------------

MINERAL EXPLO	DRATION LICENCE: APP	'the Act") - Part				S	overnment of outh Australia
USE THIS FORM T	O: Apply for a new or sub	sequent exploration	licence, d	or renew an active e	exploration lic	ence	
Section A:	Applicant(s)						
	NAME OF	COMPANY or INDIV	/IDUAL		% SH.	ARE	CList all applicants
Applicant 1	[]				11	%	and their percentage share in the
Applicant 2					11	%	application.
Note: Each party mu	st complete a separate cop	y of the 'applicaı	nt details	s' page attached	to this for	n.	
Section B:	Application Typ	е					
Select one application type							Tick one box only, and complete all
	Renew an existing Explor	ation Licence (EL)		EL Number:	[]		information requested.
	Subsequent Exploration I over an existing licence (a					Attach relevant trust or holding	
Requested Licence Term	[] Ye		vrea ize:	[]	ĸ	m²	company documentation.
	TYes - Provide Trust name	: []					Explain difference
	Yes - Provide holding con	npany name []					between new, subsequent and renewal. Signal relevant parts of form depending on type.
Section C:	Location and si	ze					
Location	[]						Clearly define the
Size	Π						<ul> <li>area of the land with as much detail as possible.</li> </ul>
conforming to a north-sou	/or description for defining the th, east-west grid (defined in AG nly attach a plan if the licence are	iD66).					of latitude and longitude,
Section D:	Exploration Tar	get & Geolo	ogical	Model			
Major mineral(s) sought	11						Specify mineral name, i.e. "Gold"
Provide details of the exploration model for the mineral(s) sought, together with geoscientific reasoning for targeting the area, and an indication of the priority target areas based on existing geoscientific data	T						Information may be entered here or attached separately. Max 1000 words (~2 pages) plus any necessary map/s.

All sections are mandatory unless otherwise stipulated						
FORM 29	MINING ACT 1971	Version 3.1 – January 2018	Page 1 of 6			

#### Section E: Proposed Exploration Program

State the <b>proposed</b> total expenditure for the requested licence term	Proposed total expenditure for requested term	A\$	[]	Ensure that amounts provided meet the minimum expenditure requirement.
and a stand of the	diture requirement is: <u>\$30,000 plus \$97 per km<sup>2</sup>, rou</u>		NC 2655 W/ 01 199307 24	
A Subsequ	ent ELA will be double the prevailing rate for the current lice	nce, un	less otherwise agreed with th	e Delegate
Provide a phased program of exploration with a breakdown of activities and expenditure proposed for the requested term. Proposed expenditure must meet the minimum expenditure requirements. At renewal, programs must meet the minimum expenditure requirements plus any shortfall from the previous term.				<ul> <li>Information may be entered here or attached separately.</li> <li>Max 1000 words (~2 pages).</li> </ul>

#### Section F:

#### **Financial Capability/Resources**

Attach evidence of the financial resources available to the applicant to fund the proposed exploration program.

The information provided in this section must be attached to this application and be in accordance with the published policy found in Earth Resources Information Sheet M05: Mineral Exploration Licences – General conditions, procedures and information.

# Technical and Operational Capability/Resources

The information provided in this section may be attached to this application and must be in accordance with the published policy found in Earth Resources Information Sheet MOS: Mineral Exploration Licences – General conditions, procedures and information.

Section G:

#### Oinformation may be entered here or attached separately.

Max 1000 words (~2 pages).

### Section H:

### Current expenditure obligations on exploration licences in South Australia and Amalgamated Expenditure Arrangements

Provide a summary of	Туре	Total Number			Total annual expenditure commitment/requirement		<b></b> Fill in all	
expenditure obligations in South Australia, list	ELs	[]	11	km <sup>2</sup>	A\$	[]	fields of the table.	
ELs and/or ELAs	ELAs	П	11	km²	A\$	1]	Attach additional information if required.	
Is the EL being managed under an	Yes - (Complete AEA details then skip to section J)		AEA Project Name		[]		If this application is part of an AEA	
Amalgamated			AEA Expiry Date		11		then complete these details and skip to	
Expenditure Arrangement (AEA)?	I No		Go to Section	Go to Section H			section J.	

All sections are mandatory unless otherwise stipulated						
FORM 29	MINING ACT 1971	Version 3.1 – January 2018	Page 2 of 6			

0

Section I:	Past performance	and regula	atory con	npliand	ce		
List any currently overdue EL reports.	[]						Attach additional information if required.
List any current or previo these and rectification tim	us (within the last 5 years) non-con elines.	npliance in relatior	n to Departmer	tal Instruc	tions/ Dire	ections/ Orders	s. Indicate the status o
Section J:	EL renewal/subse	quent ELA	only – re	eview	of cur	rent lice	nce term
Current EL number	Π	Term start date	[]				Provide information regardin
		Term expiry date	• []	_			the current EL, to assist with the
Expenditure commitment (as per Schedule B licenc	e conditions or current memorandum	n of renewal)	A\$	[]			assessment of your application.
	Summary of explo	pration und	ertaken				
Exploration conducted this period							<ul> <li>Provide a summary of work undertaken during the current term of the licence.</li> <li>Only EL renewals or subsequent ELAs that are not part of a AEA must complete this section.</li> <li>Attach additional information if required</li> </ul>
Actual Expenditure	<b>A\$</b> []	Expenditure Sho	ortfall	A\$	[]		- required.
Reasons for any expenditure shortfall	LT.			<i>.</i>			
	Area Reductions						
Does an area reduction of expenditure commitment	ondition apply to the current term if is not met?	T Yes	∏ No	C 25 Other		<b>50%</b>	Refer to Schedule B licence conditions or
		Current Area		[]		km <sup>2</sup>	current memorandum of
	☐ Yes (please attach a map)	New Area		[]		km <sup>2</sup>	renewal. Boundaries of the
Do you wish to reduce		Percentage Area	Reduction	[]		%	reduced area must not be internally isolated within the
the licence area?	No	Provide justification for deferral of area reduction below		low	EL, and coincide with whole minutes of latitude and longitude.		
	202						Attach additional information if

All sections are mandatory unless otherwise stipulated						
NING ACT 1971	Version 3.1 – January 2018	Page 3 of 6				

# 30 January 2018 THE SOUTH AUSTRALIAN GOVERNMENT GAZETTE

Section K:	Contact person				
Contact name	[]	Position title			Nominate one
Company name	[]				contact person for this application. May be an
Postal address	[]				authorised agent or tenement manager
Suburb/Locality			 State	[] Postcode	if written authority is provided.
Email	[1]		20 <sup>2</sup>		Provide one postal address for all
Telephone					correspondence regarding this
Do you consent to receive Department regarding ter	ing electronic correspondence from the nement matters?	T Yes	∏ No		<ul> <li>application.</li> </ul>

# **Section L:** Declaration that application is complete and accurate

I declare the information provided in this application is complete and accurate.

APPLICANT 1	Indiv	idual or Company Representative 1	Individ	lual's Witness or Company Representative 1	@Ensure that
Print Name	1.	[]	2.	[]	applicants sign in the correct order, as listed in Section A.
Signature	1.	[]	2.	[]	
APPLICANT 2	Indiv	idual or Company Representative 2	Individ	lual's Witness or Company Representative 2	
Print Name	1.		2.		
Signature	1.	[]	2.	11	

COMPANY: Sign in accordance with the Corporations Act 2001. If agent, written authority must be provided.

INDIVIDUAL: Signature must be witnessed by a person who is not a beneficiary of the application (e.g. not a joint applicant).

Please refer to Section M on page 5 for Payment Details

All sections are mandatory unless otherwise stipulated						
FORM 29	MINING ACT 1971	Version 3.1 – January 2018	Page 4 of 6			

Section M:	New or subsequent ELA – payment	deta	ails	
Fee	Exploration Licence – Application Fee	A\$	[]	@Refer to the
Payment Method	Cash - in person only. Do not post. Cheque - made out to 'DSD' Money Order Credit Card - DSD to contact applicant for card details Credit Card - details below		OFFICE USE ONLY RECIEPT	current <u>fee</u> schedule for the <u>applicable fee</u> . There is no fee to renew an EL.
Card Number	П			
Expiry MM/YYYY	[] CVV Security cod	ə []		CVV Code is the last 3 digits printed in
Cardholder Name	[]			the signature block on the back of the
Cardholder Signature	П			credit card.

All sections are mandatory unless otherwise stipulated						
FORM 29	MINING ACT 1971	Version 3.1 – January 2018	Page 5 of 6			

MINERAL EXPLORATION LICENCE: APPLICATION/RENEWAL	usuana
MINERAL EXPLORATION LICENCE: APPLICATION/RENEWAL       South Au         USE THIS FORM TO:       Provide the details of a new client, or provide updated details for an existing client.       South Au         One company or one invidual per page only.       No joint names.       South Au	astrana
NOTE: Existing clients – only complete this page if any of your details have changed.	
New Client     O Tic       Existing Client – details have changed     Comp	Tick one box only. nplete <b>ALL</b> fields ow.
is rec	Ministerial consent equired for Trust
Is the client acting on behalf of a trust?	olications.
Client type: Company	
Company name	lf 'Company',
ABN II ACN II busin	vide <b>registered</b> siness street dress, and either
Registered address an At	ABN or ACN.
Suburb / Locality     I     II     need       State     Postcode     of the	w company clients ed to attach a copy heir certificate of
Ludividual presidential preside	siness registration.
Surname   ] Given names [	
Client Contact Details	
Postal Address	Provide a postal
Suburb / Locality     I     differ       State     Postcode     regist	tress if it is erent to the istered business
Email  ] street	eet address.
Website   ]	
Telephone [] Mobile []	
Contact Person for Inquiries	
Contact Name	A contact person st be nominated
	each client.
Telephone [] Mobile []	
Do you consent to receiving electronic correspondence from the Department regarding tenement matters?	
Certified Correct	
Name [] Oma	May be certified by appropriate
Signature II perso	

All sections are mandatory unless otherwise stipulated							
MINING ACT 1971	Version 3.1 – January 2018	Page 6 of 6					

FORM 29ERA	Mining Act 1971 ("the Act")	) - Part 5			SOUTA	Gov	vernment of
	TION RELEASE AREA (ERA Act as a Corresponding Licence)	A): APPLICATION			<b>EFR</b>	Sou	th Australia
USE THIS FORM TO:	Apply for a published Exploration F	Release Area (ERA) within the a	llocate	d timefra	ame.		
Section A:	Applicant(s)						
	NAME OF COMPA	NY or INDIVIDUAL		% \$	SHARE	C	List all
Applicant 1	[]			[]	%	ap pe	plicants and ercentage
Applicant 2	[]			[]	%		are in the plication
	Application details						
Provide ERA Details	Exploration Release Area (ERA)	-reference number *	ER	A	[]		Complete all
	Opening date for applications *		[]				requested.
	Closing date for applications *		[]				
Licence term	2 Years (fixed)	Area size		[]	1	km²	
Section B:	Location of applicatio	n					
Location description	[]						©Provide location
250k Map Sheet/s							description (as published with the ERA).
Plan *	Attach a plan of the ERA area - re and/or SARIG.	fer to the Public Notices section	n of the	e Departr	nent's website	9	
				150 10-805		1000 M	
Section C:	Exploration target and	d geological and mi	nera	lisatio	on mode	l(s)	
Major mineral(s) sought *	Π						Specify mineral name, ie "Gold" not "Au".
Provide details of the exploration model for the mineral(s) sought, together with geoscientific reasoning for targeting the area, and an indication of the priority target areas based on							Information may be entered here or attached separately. Max 1000 words
<ul> <li>arget areas based on existing geoscientific data.</li> <li>Specific criteria to be assessed:</li> <li>Documented regional and local geological context and deposit model</li> <li>Sufficient discussion/review of currently available geoscientific data</li> <li>Immediate drill targets identified</li> </ul>							(~2 pages) plus any necessary map/s.

# Section D:

# Proposed exploration program (2 years) \*

State the <b>minimum</b> expenditure requirement and the <b>proposed</b> total	Minimum expenditure requirement for 2 year term *		<b>\\$</b> []	@Ensure amounts	
and the <b>proposed</b> total expenditure for the initial <b>2-year</b> term.	Proposed total expenditure for 2	year term * A	<b>\\$</b> []	\$	
* MANDATORY II	NFORMATION - must	be supplied for the ap	plication to	o be valid	
FORM 29ERA	MINING ACT 1971	Version 1.4 – J	lanuary 2018	Page 1	l of 6

#### Minimum expenditure

# requirement for 2 years is: (\$30,000 plus \$97 per km<sup>2</sup>, rounded to the nearest \$5,000), MULTIPLIED BY 2. \*

Provide a phased program of exploration with a breakdown of activities and	OProvide a reasonable level
expenditure proposed for	of detail.
the first 2 years of tenure.	Information may
Proposed expenditure must	be entered here
meet the minimum expenditure requirement	or attached
for the 2-year term.	separately.
Specific criteria to be	Max 1000 words
assessed:	(~2 pages).
<ul> <li>Program is clear</li> </ul>	
<ul> <li>logical and achievable</li> </ul>	
with a phased and	
costed breakdown of	
<ul> <li>Program is consistent</li> </ul>	
with, and will	
effectively test the	
geological model	
<ul> <li>Total expenditure commitment for the 2-</li> </ul>	
year period	
<ul> <li>Area of ERA covered</li> </ul>	
by proposed	
exploration plan	

# Section E: Financial Capability/Resources

Attach evidence of the financial resources available to the applicant to fund the proposed exploration program.

The information provided in this section must be attached to this application and be in accordance with the published policy found in <u>Earth Resources Information Sheet M05</u>: Mineral Exploration Licences – General conditions, procedures and information.

* MANDATORY INFORMATION – must be supplied for the application to be valid				
FORM 29ERA	MINING ACT 1971	Version 1.4 – January 2018	Page 2 of 6	

Section F:	Technical and operational capability/resources *	
Provide a statement, and details, of the technical and operational resources available to the applicant to undertake the proposed exploration program and satisfy technical reporting and environmental requirements. Include the names, qualifications and prior experience of personnel managing and implementing the exploration program. Specific oriteria to be assessed:	[]	Provide a reasonable level of detail. Information may be entered here or attached separately. Max 1000 words (~2 pages).
<ul> <li>Expertise – appropriately qualified and knowledgeable resources to implement the proposed program, including geoscientific, environmental, and social aspects</li> <li>Experience – relevant operational experience</li> </ul>		

# Section G:

# Current SA exploration licences and applications

Provide a summary of the ELs and EL Applications held or being explored by the applicant within South Australia.	Туре	Total Number	Total Area km <sup>2</sup>		l annual expenditure mitment/requirement	Geven Series of the table.
	ELs	[]	[]	A\$	[]	Attach additional information if
	ELAs	[]		A\$	[]	required.

Provide information on the location of the ERA in relation to existing EL/ELA's held (ie adjacency), and major project areas. Specific criteria to be assessed:	CAttach an appropriate map if required.
<ul> <li>Tenements and/or major project areas close to or adjacent to the ERA</li> <li>Manageability of tenement package, considering current financial and technical capability/resources</li> </ul>	

* MANDATORY INFORMATION – must be supplied for the application to be valid				
FORM 29ERA	MINING ACT 1971	Version 1.4 – January 2018	Page 3 of 6	

(wi	t any current or previous thin the last 5 years)	OProvide a reasonable level
	n-compliance in relation ERAs or Departmental	of detail.
Ins Or of t	tructions/ Directions/ ders. Indicate the status these and rectification	Attach additional information if required.
	elines. List any currently erdue EL reports.	
	ecific criteria to be sessed:	
•	ERA compliance – any Departmental enforcement actions undertaken as a result of the applicant not meeting the financial commitment of a previously successful ERA bid	
•	Departmental Instructions / Directions/ Orders – any previous (last 5 years) or current	
•	Rectification - timely and efficient rectification of previous non- compliances	
•	Reporting – any currently overdue reports (including exploration annual technical, surrender or rehabilitation/ compliance reports)	

# Section I:

ERA specific criteria

For certain ERAs, the Department may request that additional aspects be specifically addressed as part of the ERA application. For example, this may relate to the location of the ERA in a Park, Aboriginal Land or artesian groundwater basin, or a specific technical aspect considered important by the Department.

The requirement for any ERA specific criteria to be addressed will be indicated at the time of ERA publication.

	Provide a reasonable level of detail if applicable.
	Attach additional information if required.
1	

* MANDATORY INFORMATION – must be supplied for the application to be valid				
FORM 29ERA	MINING ACT 1971	Version 1.4 – January 2018	Page 4 of 6	

# 30 January 2018

#### Other considerations/comments

Provide any other considerations or comments that may support the application.	[]	Provide a reasonable level of detail if applicable. Attach additional information if required.

# Section K:

Section J:

#### Contact person

Contact name	[]	Position title	[]		ONominate one contact person
Company name	[				for this application. May
Postal address	[]				be an authorised agent or tenement
Suburb/Locality	[]		[] State	[] Postcode	manager if written authority
Email	[]				is provided.
Telephone	[]	Mobile	[]		
Do you consent to receiving Department regarding tenem	electronic correspondence from the ent matters?	T Yes	∏ No		

# Section L: Declaration that application is complete and correct \*

I declare the information provided in this application is complete and accurate

APPLICANT 1	Indiv	idual or Company Representative 1	Indivi	dual's Witness or Company Representative 1	CEnsure that
Print Name	1.		2.		applicants sign in the correct order, as listed in Section A.
Signature	1.	[]	2.	[]	
APPLICANT 2	Indiv	idual or Company Representative 2	Indivi	dual's Witness or Company Representative 2	
Print Name	1,		2.	[]	
Signature	1.	П	2.	Ш	

COMPANY: Sign in accordance with the Corporations Act 2001. If agent, written authority must be provided.

INDIVIDUAL: Signature must be witnessed by a person who is not a beneficiary of the application (e.g. not a joint applicant).

#### Please refer to Section M on page 6 for Payment Details

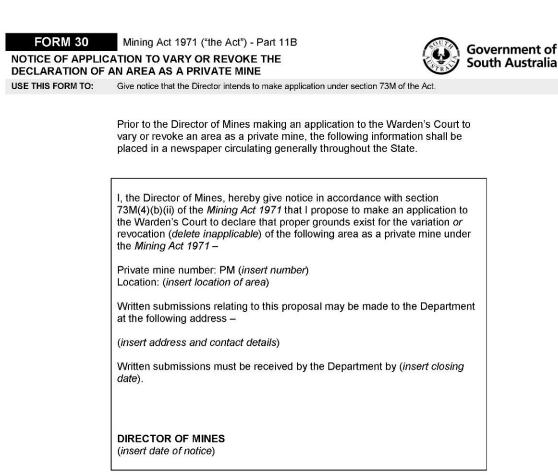
* MANDATORY INFORMATION – must be supplied for the application to be valid					
FORM 29ERA	MINING ACT 1971	Version 1.4 – January 2018	Page 5 of 6		

Section M:	ERA payment detail	ls *			
Fee	Exploration Licence – application	on fee	A\$	[]	Refer to the current fee
Payment Method	Cash - in person only. Do not post.      Cheque - made out to 'DSD'      Money Order      Credit Card - DSD to contact applicant for card details      Credit Card - details below - Visa / MasterCard (circle one)				schedule for the applicable fee.
Card number	[]				
Expiry MM/YYYY	[]	CVV security code	[]		CVV Code is the last 3 digits
Cardholder name	[]		Ċ		printed in the signature block
Cardholder signature	Π				on the back of the credit card.

* MANDATORY INFORMATION – must be supplied for the application to be valid				
FORM 29ERA	MINING ACT 1971	Version 1.4 – January 2018	Page 6 of 6	

	ORATION RELEASE AREA (ERA) : A	APPLICATION		Government of South Australia
USE THIS FORM TO	One company or one invidual per page			
NOTE: Existing	clients – only complete this page if a	any of your de	etails have changed.	
	New Client			OTick one box only. Complete all fields below.
Is the client a subsidiary company?	Yes - Provide holding company name	11		Ministerial consent is required for Trust
Is the client acting on behalf of a trust?	TYes - Provide Trust name:	[]		applications.
Client type:	🗖 Company			
Company name	11			If 'Company',
ABN	[]	ACN	П	provide registered business street address, and either
Registered address	[]		1	an ABN or ACN.
Suburb / Locality	[]		[] [] State Postcode	New company clients need to attach a copy of their certificate of
	🗖 Individual		otore roacoue	business registration.
Surname	11	Given names	11	-
Client Contact D	Details Postal address is the same as	company registe	red address above	
Postal Address				Provide a postal
Suburb / Locality	[]		[]    State Postcode	<ul> <li>address if it is different to the registered business</li> </ul>
Email	[]		0.000 1.000000	street address.
Website	[]			
Telephone	[]	Mobile	П	
Contact Person	for Inquiries	•	1	
Contact Name	[]	Position		A contact person
Email	[]			must be nominated for each client.
Telephone	[]	Mobile	11	
Do you consent to receivir Department regarding ten	ng electronic correspondence from the ement matters?	☐ Yes	□ No	
Certified Correc		3		
Name	11			OMay be certified by
Signature				any appropriate person.

* MANDATORY INFORMATION – must be supplied for the application to be considered valid					
ATTACHMENT	MINING ACT 1971	Version 1.4 – January 2018	Page 1 of 1		



FORM 30 MINING ACT 1971	Version 1.3 – September 2017	Page 1 of 1
-------------------------	------------------------------	-------------

FORM 31 TENEMENT RETURN	Mining Act 1971 ("the Act") - IS e-LODGEMENT (TReL) AF			Go So	overnment of outh Australia
USE THIS FORM TO:	Apply for a new user account for the	e TReL application, or r	nodify/delete an e>	isting account.	
Section A:	Account User (must I	oe an individu	al)		
Title / Name			38		Account user
Postal address					<ul> <li>must be an individual, but a business postal</li> </ul>
Suburb/Locality	[]		[]	[] Postcode	address may be supplied.
Position	0		State	Posicode	Position may be
Email address	[]				holder, operator, director, accountant etc.
Telephone	[]	Mobile			Email address is
Do you consent to receiving Department regarding tener	electronic correspondence from the nent matters?	T Yes	I No		required for a TReL account.
Place of birth (City, state, country)					<b>O</b> Required for
Date of birth (dd/mm/yyyy)	[]				account validation, if password is
Mother's maiden name	[]				forgotten.
CCOUNT REQUEST	L				1
CCOUNT REQUEST	Create a new user				OTick one box
	Modify existing account				only.
	Delete existing account	Existing Usernam	ə: [	]	
Section B:	Client Details	enements in my ow	n name (skip to	Section C)	OTick one box only.
OR Company	□ I am a representative of a tenements (complete all f	business/entity tha fields below)	at holds/operate	es/manages*	*Strike out any that do not apply.
Business name	[]				Provide the business's
Address Line 1	[]				Registered Address if
Address Line 2					different to postal address given
Suburb/Locality			[]		above.
ABN	[]	ACN	State	Postcode	
COMPANY AUTHORIS	SED OFFICER I certify that the individual nar represent this company for m				uthorised to
Print name	[]				@Ensure that
Position	[]				the named officer has appropriate
Date signed					authority to certify this application.
Signature	[]				
FORM 31	MINING ACT 1971	Versio	n 1.3 – January 20	18	Page 1 of 2

# Section C: Ter

#### Tenements

Specify the mining tenements that you wish to assign to your TReL account. You may specify tenements held by other parties if a tenement operator/manager arrangement exists. DSD may seek authorisation from the holder before assigning the tenement/s to your account.

Tenement number/s		Please specify each tenement, do not
	Π	tenement, do not write "all
		tenements".

# Section D: Account user certification

I certify that I am aware of my obligations under the Act regarding the submission of mining returns and royalty payments to DSD for the tenements listed on the attached page.

I acknowledge that I must read and accept the terms and conditions set out in the TReL application in order to use it.

Print name	CEnsure the account user
Date signed	named in Section A completes this
Signature	section.

Under the Act, penalties apply for the late submission of a mining return (including a nil return), and also for the late payment of royalty owed.

Return the completed form:

via Post to:

DSD Resource Royalties Team GPO Box 320 ADELAIDE SA 5001

Ph: (08) 8463 3095 Fax: (08) 8463 3229 via Email to:

DSD.Royalty@sa.gov.au

#### ACCOUNT APPROVED

Name	OFFICE USE
Position	
Date	
Signature	

FORM 31	MINING ACT 1971	Version 1.3 – January 2018	Page 2 of 2

FORM 32	Mining Act 1971 ("the Act") - Part 3				vernment of
APPLICATION: 17A -	REDUCED ROYALTY FOR NEW MINES	5		Sol	uth Australia
USE THIS FORM TO:	Make an application to the Minister by the person I to be declared a <b>new mine</b> for the purposes of sec			an on extractive mi	nerals) for a mine
Section A:	Applicant				
Applicant type	COMPANY		• INDIVI	DUAL	Tick one box only.
Applicant name					Applicant is the
Postal address line 1					person liable to pay royalty.
Postal address line 2					
Suburb/Locality			State	Postcode	
Email					
Telephone		Mobile			
ABN		ACN			©Only company
Contact person name					applicants must complete this
Contact position					section.

Section B:	Description of Location of Mine	
		Clearly define the area of the land with as much detail as possible.

Section C:	Mining tenement(s)
------------	--------------------

Tenement number	Tenement grant date	Tenement holder/s	Multiple     tenements may
			be listed on this form. May include
			Mineral Lease of Miscellaneous
			Purposes Licence

Major mineral(s) produced	C Specify mineral name,
	not just symbol, e.g. "Gold" not
	"Au".

Provide details of the	Provide a
roject, include information is to timeframes for first	reasonable leve
roduction and life of mine,	of detail.
expected production rates.	Attach addition
Also include the expected	information if required.
apital expenditure issociated with the "set-up"	
hase of the mine.	Include any relevant ASX
Provide details of any	releases and a
revious mining operations	copy of your latest annual
hat may have been	report (if
onducted at the site.	applicable)
low does the operation	
ompare to other perations in the vicinity of	
he mine?	
Disclose any relationships	
he applicant may have	
with any other person conducting mining	
perations within the	
icinity.	
Provide any other relevant	
letail to support your opplication.	
•••	
nclude details of how and where the minerals are to	
e processed.	

# Section E: Contact person for queries

Contact Name		() A contact person <b>must</b> be nominated.
Position		nominated.
Email		
Telephone	Fax	

#### OFFICE USE ONLY

Has all relevant material been provided?

DATE OF RECEIPT

Is any additional detail required?

Acknowledgement letter sent

•

Page 2 of 2

USE THIS FORM TO:	Notify the De	enartment	of a chance in the	proprietor of a PM or	the right to carry out mining operati	ons at a PM
					the fight to carry out finning operation	
Section A:	New Pi	ropriet	or or Oper	ator		
	11					C A company
- Individual name						must nominate
- Company name	11					a contact person for any
						queries.
- ABN / ACN - Contact person &						-
Role						_
Postal address	[]					Contact details
Suburb/Locality	[]				[] [] State Postcode	must be completed for
Email	[]			Mobile		<ul> <li>individuals and companies.</li> </ul>
L Do you consent to receivin			nce from the	T Yes	□ No	
Department regarding tene	ement matters?	?		100	1	
Section B:	Private	Mine	details			
occion D.						
List the Private Mine	PM No.		LOCATION			Complete a separate form fo
affected by the relevant event, and its location.	[]					each PM.
Section C: Date of Event	Releva		nt details			
Date of Event				120 VV		George must be
		D [	1 1 1	/ 20 YY	isted above.	Form must be submitted by the
Select Event type/s		I have b	ecome a proprieto M	r of the Private Mine li share of the Propriet	orship is now:	submitted by the new proprietor of new operator
Select Event type/s		I have b	ecome a proprieto M	r of the Private Mine li y share of the Propriet right to carry out min	orship is now:	submitted by the new proprietor of
Select Event type/s		I have b I have a at the P	ecome a proprieto Mi cquired the <b>whole</b> rivate Mine listed a	r of the Private Mine Ii y share of the Propriet right to carry out min above e right to carry out mi	orship is now:	<ul> <li>submitted by the new proprietor of new operator within 30 days of</li> </ul>
Select Event type/s Authority		I have a at the P	ecome a proprieto M cquired the whole rivate Mine listed a cquired part of th rivate Mine listed a y for the change o	r of the Private Mine li y share of the Propriet right to carry out min above e right to carry out mi above	orship is now: 10 76	submitted by the new proprietor oi new operator within 30 days of the Event.
		I have a at the P I have a at the P I have a at the P Authorit docume	ecome a proprieto Mi cquired the whole rivate Mine listed a cquired part of th rivate Mine listed a y for the change o ntation, e.g. agree	r of the Private Mine Ii y share of the Propriet right to carry out min above e right to carry out mi above f proprietorship or righ	orship is now: 1 7	submitted by the new proprietor oi new operator within 30 days of the Event.
Authority		I have a at the P I have a at the P Authorit docume	ecome a proprieto Mi cquired the whole rivate Mine listed a cquired <b>part of th</b> rivate Mine listed a y for the change o ntation, e.g. agree y is provided by th	r of the Private Mine li y share of the Propriet right to carry out min above e right to carry out mi above f proprietorship or righ ment, contract, estate	orship is now: 1 7	submitted by the new proprietor of new operator within 30 days of the Event.
	Existing	I have a at the P I have a at the P Authorit docume	ecome a proprieto Mi cquired the whole rivate Mine listed a cquired <b>part of th</b> rivate Mine listed a y for the change o ntation, e.g. agree y is provided by th	r of the Private Mine li y share of the Propriet right to carry out min above e right to carry out mi above f proprietorship or righ ment, contract, estate	orship is now: 1 7	submitted by the new proprietor of new operator within 30 days of the Event.
Authority Section D:		I have a at the P I have a at the P Authorit docume	ecome a proprieto Mi cquired the whole rivate Mine listed a cquired <b>part of th</b> rivate Mine listed a y for the change o ntation, e.g. agree y is provided by th	r of the Private Mine li y share of the Propriet right to carry out min above e right to carry out mi above f proprietorship or righ ment, contract, estate	orship is now: 1 7	submitted by the new proprietor o new operator within 30 days o the Event.
Authority Section D: INDIVIDUAL - Individual name		I have a at the P I have a at the P Authorit docume	ecome a proprieto Mi cquired the whole rivate Mine listed a cquired <b>part of th</b> rivate Mine listed a y for the change o ntation, e.g. agree y is provided by th	r of the Private Mine li y share of the Propriet right to carry out min above e right to carry out mi above f proprietorship or righ ment, contract, estate	orship is now: 1 7	submitted by the new proprietor o new operator within 30 days o the Event.
Authority Section D: INDIVIDUAL - Individual name		I have a at the P I have a at the P Authorit docume	ecome a proprieto Mi cquired the whole rivate Mine listed a cquired <b>part of th</b> rivate Mine listed a y for the change o ntation, e.g. agree y is provided by th	r of the Private Mine li y share of the Propriet right to carry out min above e right to carry out mi above f proprietorship or righ ment, contract, estate	orship is now: 1 7	Submitted by the new proprietor o new operator within 30 days o the Event.
Authority Section D: INDIVIDUAL - Individual name -OR- COMPANY	[]	I have a at the P I have a at the P Authorit docume	ecome a proprieto Mi cquired the whole rivate Mine listed a cquired <b>part of th</b> rivate Mine listed a y for the change o ntation, e.g. agree y is provided by th	r of the Private Mine li y share of the Propriet right to carry out min above e right to carry out mi above f proprietorship or righ ment, contract, estate	orship is now: 1 7	submitted by the new proprietor o new operator within 30 days o the Event.
Authority Section D: INDIVIDUAL - Individual name -OR- COMPANY - Company name		I have a at the P I have a at the P Authorit docume	ecome a proprieto Mi cquired the whole rivate Mine listed a cquired <b>part of th</b> rivate Mine listed a y for the change o ntation, e.g. agree y is provided by th	r of the Private Mine li y share of the Propriet right to carry out min above e right to carry out mi above f proprietorship or righ ment, contract, estate	orship is now: 1 7	submitted by the new proprietor o new operator within 30 days o the Event.
Authority Section D: INDIVIDUAL - Individual name -OR- COMPANY - Company name - ABN / ACN		I have a at the P I have a at the P Authorit docume	ecome a proprieto Mi cquired the whole rivate Mine listed a cquired <b>part of th</b> rivate Mine listed a y for the change o ntation, e.g. agree y is provided by th	r of the Private Mine li y share of the Propriet right to carry out min above e right to carry out mi above f proprietorship or righ ment, contract, estate	orship is now: 1 7	Submitted by the new proprietor o new operator within 30 days o the Event.     Attach any relevant documents.     ØA company must nominate a contact person for any queries.     Contact details
Authority Section D: INDIVIDUAL - Individual name - OR- COMPANY - Company name - ABN / ACN - Contact person & Role		I have a at the P I have a at the P Authorit docume	ecome a proprieto Mi cquired the whole rivate Mine listed a cquired <b>part of th</b> rivate Mine listed a y for the change o ntation, e.g. agree y is provided by th	r of the Private Mine li y share of the Propriet right to carry out min above e right to carry out mi above f proprietorship or righ ment, contract, estate	orship is now: 1 7	submitted by the onew proprietor onew operator within 30 days of the Event.            Attach any relevant documents.             A company must nominate a contact person for any queries.

Postal address			
Suburb/Locality	[]		[] State
Email	[]	Mobile	[]
B		a second	

			1.2
Do you consent to receiving Department regarding tener	electronic correspondence from the nent matters?	T Yes	∏ No

FORM 33	MINING ACT 1971	Version 1.1 – January 2018	Page 1 of 2

Section E:	Parties involved in the Private Mine after the Event				
	NAME OF COMPANY OR INDIVIDUAL	PROPRIETOR SHARE	<sup>%</sup> OPERATOR	Party may be Proprietor,	
List - (1) ALL proprietors, <u>and</u> (2) ALL parties with a right to carry out mining operations, after the Event.		<b>[</b> ]    %		Operator or both. Specify	
		<b>[</b> ]    %		percentage share for joint proprietors.	
	Ш	<b>[</b> ]    %		Attach extra	
	U	<b>[</b> ]    %		information if required.	
	TOTAL	100	%	2	

#### Section F:

SIGNATORIES:

Companies -Form must be signed by authorised officer/s in accordance with your company's

> COMPANY SIGNATORY 1 or INDIVIDUAL

structure under the Corporations Act, eg Director/Secretary, Sole Director etc. Individuals -Individual must sign as signatory 1, and a witness who is not a beneficiary of the change must sign as signatory 2.

2.

2.

COMPANY SIGNATORY 2 or INDIVIDUAL'S WITNESS

EXISTING PROPRIETOR (if authority not attached separately)

l hereby assign my [proprietorship / rights] as listed in Section C, on the PM listed Section B, to the listed in Section

as listed in Section C, on the PM listed in	Date signed	1.	Π	2.	II
Section B, to the party listed in Section A.	Signature	1.	[]	2.	Π
			COMPANY SIGNATORY 1 or INDIVIDUAL		COMPANY SIGNATORY 2 or INDIVIDUAL'S WITNESS
NEW PROPRIETOR	Company name				
AND/OR OPERATOR	Signatory name	1.	П	2.	
I hereby accept the [proprietorship / rights] as listed in Section C, on the PM listed in Section B, from the party listed in	Position / Role	1.		2.	
	Date signed	1.	11	2.	
Section D.	Signature	1.	11	2.	
			12	-	

# Section G:

# Glossary

Authorisations

1.

1.

Company

Position /

Role

name Signatory name

Relevant Event: occurs if, on or after 19 June 2014, there is a change in a) The proprietor of the private mine; or

b) the whole or any part of the right to carry out mining operations at the private mine.

Proprietor, in relation to a Private Mine: a person who was, on the commencement of this Act, divested of property in the minerals for the recovery of which the mine is operated, or a person lawfully claiming under that person.

Operator: a person other than the proprietor who has the right to carry out mining operations at a private mine.

Department records updated	Date	OFFICE USE ONLY

FORM 33	MINING ACT 1971	Version 1.1 – January 2018	Page 2 of 2
	fe di seconda di second		

#### MINING ACT 1971

#### Notice pursuant to section 28(5) of the Mining Act 1971

Notice is hereby given in accordance with Section 28(5) of the *Mining Act 1971* that the delegate of the Minister for Mineral Resources and Energy intends to grant an Exploration Licence over the area described below

Applicant:	Murray Zircon Pty Ltd
Location:	Woolpunda area – approx. 160 km northeast of Adelaide
Term:	Two years
Area in km <sup>2</sup> :	249
Reference number:	2017/00087

Plan and co-ordinates can be found on the Department of the Premier and Cabinet website:

http://www.minerals.dpc.sa.gov.au/exploration/public\_notices or by contacting Mineral Tenements on 08 8463 3103.

Community information on mineral exploration licence processes and requirements under the *Mining Act 1971* is available from: <u>http://www.minerals.dpc.sa.gov.au/land\_access/community\_information</u> or hard copy on request to Mineral Tenements.

> J MARTIN Mining Registrar Department of the Premier and Cabinet Delegate of the Minister for Mineral Resources and Energy

#### MINING ACT 1971

Notice pursuant to section 28(5) of the Mining Act 1971

Notice is hereby given in accordance with Section 28(5) of the *Mining Act 1971* that the delegate of the Minister for Mineral Resources and Energy intends to grant an Exploration Licence over the area described below

Applicant:	Ausmex Mining Pty Limited
Location:	Apoinga area - approx. 110 km north-northeast of Adelaide
Term:	Two years
Area in km <sup>2</sup> :	128
Reference number:	2017/00170

Plan and co-ordinates can be found on the Department of the Premier and Cabinet website:

http://www.minerals.dpc.sa.gov.au/exploration/public\_notices or by contacting Mineral Tenements on 08 8463 3103.

Community information on mineral exploration licence processes and requirements under the *Mining Act 1971* is available from: <u>http://www.minerals.dpc.sa.gov.au/land\_access/community\_information</u> or hard copy on request to Mineral Tenements.

J MARTIN Mining Registrar Department of the Premier and Cabinet Delegate of the Minister for Mineral Resources and Energy

#### MINING ACT 1971

Notice pursuant to section 28(5) of the Mining Act 1971

Notice is hereby given in accordance with Section 28(5) of the *Mining Act 1971* that the delegate of the Minister for Mineral Resources and Energy intends to grant an Exploration Licence over the area described below

Applicant:	Menninnie Metals Pty Ltd
Location:	Peltabinna Hill area – approx. 125 km northeast of Streaky Bay
Pastoral Leases:	Hiltaba, Yardea
Term:	Two years
Area in km <sup>2</sup> :	637
Reference number:	2017/00174

Plan and co-ordinates can be found on the Department of the Premier and Cabinet website:

http://www.minerals.dpc.sa.gov.au/exploration/public\_notices or by contacting Mineral Tenements on 08 8463 3103.

Community information on mineral exploration licence processes and requirements under the *Mining Act 1971* is available from: <u>http://www.minerals.dpc.sa.gov.au/land\_access/community\_information</u> or hard copy on request to Mineral Tenements.

J MARTIN Mining Registrar Department of the Premier and Cabinet Delegate of the Minister for Mineral Resources and Energy

#### MINING ACT 1971

Notice pursuant to section 28(5) of the Mining Act 1971

Notice is hereby given in accordance with Section 28(5) of the *Mining Act 1971* that the delegate of the Minister for Mineral Resources and Energy intends to grant an Exploration Licence over the area described below

Applicant:	Resource Holdings Pty Ltd
Location:	Flinders Ranges area - approx. 35 km south east of Blinman
Pastoral Leases:	Angorichina, Martins Well, Willow Springs & Wirrealpa

Term:	Two years
Area in km <sup>2</sup> :	190
Reference number:	2017/00206

30 January 2018

Plan and co-ordinates can be found on the Department of the Premier and Cabinet website:

http://www.minerals.dpc.sa.gov.au/exploration/public\_notices or by contacting Mineral Tenements on 08 8463 3103.

Community information on mineral exploration licence processes and requirements under the *Mining Act 1971* is available from: <u>http://www.minerals.dpc.sa.gov.au/land\_access/community\_information</u> or hard copy on request to Mineral Tenements.

> J MARTIN Mining Registrar Department of the Premier and Cabinet Delegate of the Minister for Mineral Resources and Energy

#### MINING ACT 1971

#### Notice pursuant to section 28(5) of the Mining Act 1971

Notice is hereby given in accordance with Section 28(5) of the *Mining Act 1971* that the delegate of the Minister for Mineral Resources and Energy intends to grant an Exploration Licence over the area described below

Applicant:	Boston Minerals Pty Ltd
Location:	Kalanbi area – approx. 20 km north of Ceduna
Pastoral Leases:	Angorichina, Martins Well, Willow Springs & Wirrealpa
Term:	Two years
Area in km <sup>2</sup> :	925
Reference number:	2017/00235

Plan and co-ordinates can be found on the Department of the Premier and Cabinet website:

http://www.minerals.dpc.sa.gov.au/exploration/public\_notices or by contacting Mineral Tenements on 08 8463 3103.

Community information on mineral exploration licence processes and requirements under the *Mining Act 1971* is available from: <u>http://www.minerals.dpc.sa.gov.au/land\_access/community\_information</u> or hard copy on request to Mineral Tenements.

J MARTIN Mining Registrar Department of the Premier and Cabinet Delegate of the Minister for Mineral Resources and Energy

#### NATIONAL PARKS AND WILDLIFE (NATIONAL PARKS) REGULATIONS 2016

Partial Closure of Coorong National Park

PURSUANT to Regulations 7(3) (*a*) and 7(3) (*d*) of the National Parks and Wildlife (National Parks) Regulations 2016, I, Grant Anthony Pelton, Director, Regional Programs Branch, Parks and Regions, authorised delegate of the Director of National Parks and Wildlife, close to the public, part of Coorong National Park from:

6pm on Monday 19 March 2018 until 6am on Friday 23 March 2018.

This closure applies to the whole of the park south of a line transecting the park east to west at Parnka Point,  $35^{\circ}$  54<sup>/</sup> 40.7" South,  $139^{\circ}$  23<sup>/</sup> 42.9" East.

The area impacted includes, but is not limited to:

- Ocean Beach
- Coorong Southern Lagoon
- Stony Well
- Jack Point
- Policemans Point
- Loop Road and Campgrounds
- Tea Tree Crossing and Campground
- Chinaman Well
- 42 Mile Crossing and Campground
- 32 Mile Crossing
- Wreck Crossing and Campground
- 28 Mile Crossing and Campground.

Parnka Point Campgrounds will remain open to the public during this period.

The purpose of the closure is to ensure the safety of the public during a pest control program within the reserve during the period indicated.

This closure is additional to the current partial closure of the Coorong National Park which has been in place since Friday 19 December 2014, the purpose of which is to ensure the safety of the public during dredging operations.

Dated: 23 January 2018

G. A. PELTON Director, Regional Programs Branch, Parks and Regions Department of Environment, Water and Natural Resources

30 January 2018

#### NATIONAL PARKS AND WILDLIFE (NATIONAL PARKS) REGULATIONS 2016

Closure of Gum Lagoon Conservation Park, Hanson Scrub Conservation Park,

Jip Jip Conservation Park, Martin Washpool Conservation Park, Messent Conservation Park,

Mount Boothby Conservation Park and Tilley Swamp Conservation Park

PURSUANT to Regulations 7(3) (*a*) and 7(3) (*d*) of the National Parks and Wildlife (National Parks) Regulations 2016, I, Grant Anthony Pelton, Director, Regional Programs Branch, Parks and Regions, authorised delegate of the Director of National Parks and Wildlife, close to the public, the whole of Gum Lagoon Conservation Park, the whole of Hanson Scrub Conservation Park, the whole of Jip Jip Conservation Park, the whole of Martin Washpool Conservation Park, the whole of Messent Conservation Park, the whole of Mount Boothby Conservation Park, and the whole of Tilley Swamp Conservation Park from:

6pm on Sunday 18 March 2018 until 6am on Saturday 24 March 2018.

The purpose of the closure is to ensure the safety of the public during a pest control program within the reserves during the period indicated.

Dated: 23 January 2018

G. A. PELTON
Director, Regional Programs Branch, Parks and Regions
Department of Environment, Water and Natural Resources

#### PETROLEUM AND GEOTHERMAL ENERGY ACT 2000

GRANT OF ASSOCIATED ACTIVITIES LICENCE AAL 253

(Adjunct to Petroleum Exploration Licence PEL 516)

Notice is hereby given that the undermentioned Associated Activities Licence has been granted with effect from 19 January 2018, under the provisions of the *Petroleum and Geothermal Energy Act 2000*, pursuant to delegated powers dated 31 March 2017.

No of Licence	Licensees	Area Km <sup>2</sup>	Locality	Reference
AAL 253	Stuart Petroleum Pty Ltd	1.66	Cooper Basin	MER-2017/0806

#### Description of Area

All that part of the State of South Australia, bounded as follows:

Commencing at a point being the intersection of latitude 28°21'50" S AGD66 and longitude 140°05'35" E GDA94, thence east to longitude 140°05'50" E GDA94,

south to latitude 28°22'15" S GDA94, west to longitude 140°05'40" E GDA94, south to latitude 28°22'40" S AGD66, west to longitude 140°05'35" E GDA94, south to latitude 28°23'05" S GDA94, east to longitude 140°05'40" E GDA94, south to latitude 28°23'15" S GDA94, east to longitude 140°05'40" E GDA94, south to latitude 28°23'15" S GDA94, east to longitude 140°05'50" E GDA94, south to latitude 28°23'50" S GDA94, west to longitude 140°05'50" E GDA94, south to latitude 28°23'0" S GDA94, west to longitude 140°05'25" E GDA94, north to latitude 28°23'40" S GDA94, west to longitude 140°05'25" E GDA94, north to latitude 28°22'05" S GDA94, east to longitude 140°05'25" E GDA94,

AREA: 1.66 square kilometres approximately

Dated: 19 January 2018

BARRY A. GOLDSTEIN Executive Director Energy Resources Division Department of the Premier and Cabinet Delegate of the Minister for Mineral Resources and Energy

#### PETROLEUM AND GEOTHERMAL ENERGY ACT 2000

GRANT OF ASSOCIATED ACTIVITIES LICENCE AAL 254

(Adjunct to Petroleum Production Licence PPL 239)

Notice is hereby given that the undermentioned Associated Activities Licence has been granted with effect from 24 January 2018, under the provisions of the *Petroleum and Geothermal Energy Act 2000*, pursuant to delegated powers dated 31 March 2017.

No of Licence	Licensees	Area Km <sup>2</sup>	Locality	Reference
AAL 254	Beach Energy Limited Great Artesian Oil and Gas Pty Ltd	0.70	Cooper Basin	MER-2017/0865

#### **Description** of Area

All that part of the State of South Australia, bounded as follows:

All coordinates in GDA94, Zone 54

381628.00mE	6900911.00mN
381539.00mE	6900802.00mN
381467.00mE	6900877.00mN
381351.00mE	6901044.00mN
381084.00mE	6901111.00mN
374779.33mE	6901206.00mN
374778.37mE	6901298.00mN
381666.00mE	6901194.00mN
381663.00mE	6901034.00mN
381628.00mE	6900911.00mN

AREA: 0.70 square kilometres approximately Dated: 23 January 2018

BARRY A. GOLDSTEIN Executive Director Energy Resources Division Department of the Premier and Cabinet Delegate of the Minister for Mineral Resources and Energy

#### PETROLEUM AND GEOTHERMAL ENERGY ACT 2000

GRANT OF PETROLEUM RETENTION LICENCES

PRLs 231, 232, 233 and 237

Notice is hereby given that the undermentioned Petroleum Retention Licences have been granted under the provisions of the Petroleum and Geothermal Energy Act 2000.

No of Licence	Licensees	Locality	Expiry
PRL 231			
PRL 232	Stuart Petroleum Pty Ltd	Cooper Basin	18 January 2023
PRL 233	Cooper Energy Limited	Cooper Basin	18 January 2025
PRL 237			

Further information about the licences including descriptions of the licence areas is available for viewing on the Department of the Premier and Cabinet's Petroleum website via the following link:

http://www.petroleum.dpc.sa.gov.au/licensing\_and\_land\_access/registers

Dated: 19 January 2018

BARRY GOLDSTEIN Executive Director Energy Resources Division Department of the Premier and Cabinet Delegate of the Minister for Mineral Resources and Energy

#### THE DISTRICT COURT OF SOUTH AUSTRALIA

PORT AUGUSTA CIRCUIT COURT

Sheriff's Office, Adelaide, 5 February 2018

In pursuance of a precept from the District Court to me directed, I do hereby give notice that the said Court will sit as a Court of Oyer and Terminer and General Gaol Delivery at the Courthouse at Port Augusta on the day and time undermentioned and all parties bound to prosecute and give evidence and all jurors summoned and all others having business at the said Court are required to attend the sittings thereof and the order of such business will be unless a Judge otherwise orders as follows:

Tuesday 5 February 2018 at 10 a.m. on the first day of the sittings the only business taken will be the arraignment of prisoners in gaol and the passing of sentences on prisoners in gaol committed for sentence; the surrender of prisoners on bail committed for sentence; the surrender of persons in response to *ex officio informations* or of persons on bail and committed for trial who have signified their intentions to plead guilty and the passing of sentences for all matters listed for disposition by the District Court.

Juries will be summoned for 5 February 2018 and persons will be tried on this and subsequent days of the sittings.

Prisoners in H.M. Gaol and on bail for sentence and for trial at the sittings

	of the Port Augusta Courthouse, commencing 5 February 2018.	
Attard. Jess Sparks, Shane Jason	Aggravated serious criminal trespass; aggravated assault (3); dishonestly take property without owner's consent	In gaol In gaol
Averis, Tylah Clifford	Unlawfully on premises/ damage property; dishonestly take property	In gaol
Barnes, Hayden Kyle Dudley	Aggravated serious criminal trespass in a place of residence; aggravated robbery; aggravated assault causing harm	On bail
Benbolt, Sean Walter	Aggravated serious criminal trespass in a place of residence; aggravated assault	On bail
Bendessi, Korrin Devan	Contravene term of intervention order	On bail
Biele, Caitlin Marie Van Veen, Heydar Emanuel	Traffic in a large commercial quantity of a controlled drug; cultivate a controlled plant; possess prescribed equipment	On bail On bail
Brady, Damien John	Aggravated cause harm	In gaol
Burgoyne, Aileen Gertrude	Aggravated serious criminal trespass in a place of residence; aggravated assault	On bail
Clarke, Jarvis William	Aggravated drive dangerously to escape police pursuit; endanger life	In gaol
Coleman, Bronwyn Stevens, Emma-Marie	Aggravated theft	On bail On bail
Coulthard, Grant Clement	Contravene term of Intervention Order; fail to comply with bail; aggravated serious criminal trespass; aggravated assault	On bail
Coutlthard, Troy Wapala	Arson	In gaol
Crossman, Nigel Colin	Application for enforcement of a breached bond	In gaol
Dickinson, Robert	Aggravated theft	In gaol
Dunstan, Andrew Thomas	Cultivate a commercial quantity of a controlled plant	On bail
Farrugia, Jason Emmanuel Clayton, Luke Anthony James	Aggravated serious criminal trespass; dishonestly take property; aggravated assault; false imprisonment; threaten to kill; possess firearm without licence; fail to comply with bail	On bail In gaol
Faull, Guy Nathan	Aggravated serious criminal trespass in a place of residence; dishonestly receive property without owner's consent	On bail
Gilchrist, Brian Allen Cutter, Rebecca	Possess firearm without licence (5); acquire firearm without permit (5); traffic in a controlled drug	In gaol On bail
Harrison, Reggae Soul	Harbour or employ person unlawfully at large; assist person to remain unlawfully at large; aggravated threaten to cause harm (2); assault police	On bail

Hatches, Franklin	Commit assault other by use of offensive weapon (3); damage building or motor vehicle (not graffiti or unknown ); serious criminal trespass - residence occupied – aggravated; commit	On bail	
Here Der Micheel	assault - basic	0 1 1 1	
Hayes, Ben Michael	Dishonestly take property without consent (2)	On bail	
Hayes, Ben Michael	Application for enforcement of a breached bond	On bail	
Hill, Paul	Contravene term of intervention order; aggravated serious criminal trespass in a place of residence; damaging property; assault causing harm	On bail	
Jalloul, Ahmed Wellgreen, Aaron Stephen	Damaging property	In gaol On bail	
Jameson, Scott Thomas	Make a child amenable to sexual activity	On bail	
Jenkin, Adam John	Assault causing harm; threatening to cause harm; aggravated threatening life	On bail	
Johnson, Braydon Shane Lee	Fail to comply with bail; aggravated serious criminal trespass; dishonestly take property; drive or use motor vehicle without consent	In gaol	
Jolly, Jaimie Lee	Dishonestly take property without consent	On bail	
Jolly, Jaimie Lee	Application for enforcement of breached bond	On bail	
Low, Kevin Alfred	Application for a breached bond; cultivate up to a prescribed number of cannabis plants; possessing a controlled substance	On bail	
Mason, David	Aggravated make child amenable to sexual activity (2); aggravated attempted cause or induce child to expose body; aggravated cause or induce child to expose body (2); have sexual intercourse with person under 14 (2); aggravated produce child exploitation material	eOn bail	
McLeod, Kelly Elizabeth	Supply or administrator controlled drug to child (2)	On bail	
Newchurch, Steven	Damage property	In gaol	
Newport, Dwayne Anthony	Unlawful sexual intercourse (2); contravene term of intervention order (2)	In gaol	
O'toole Shannon Justin Lee	Aggravated serious criminal trespass in a place of residence; aggravated robbery	In gaol	
Ryan, Jaron	Aggravated serious criminal trespass; dishonestly take property	In gaol	
Scarce-Foster, James	Aggravated intentionally cause harm	On bail	
Sexton, Darren	Aggravated serious criminal trespass; aggravated assault; contravene term of intervention order	In gaol	
Smith, Paul Raymond	Aggravated serious criminal trespass; aggravated assault; damage building or motor vehicle	On bail	
Stewart, Neville	Serious criminal trespass; dishonestly take property without owner's consent (2); serious criminal trespass in a place of residence	On bail	
Taubers, Joshua Paul	Traffic in a controlled drug	On bail	
Taylor, Kenny James	Aggravated serious criminal trespass; aggravated assault; contravene term of intervention	In gaol	
	order	On bail	
T, E Trott Willie Leoholt Clements	Unlawful sexual intercourse with a person under 14; aggravated indecently assault a person	On bail	
Trott, Willis Leebolt Clements, Whitney	Trafficking in a controlled drug		
Vanhoren, Elfreeda Samantha	Aggravated cause serious harm to another; aggravated intentionally cause harm	On bail	
Varcoe, Gordon Cedric	Dishonestly take property without owner's consent (2); assault; commit theft using force	In gaol	
Watkins, Robin Kyle	Contravening a term of an intervention order; aggravated serious criminal trespass in a place of residence; aggravated assault causing harm; possess dangerous article (2)	In gaol	
Waye, Kym	Contravene term of intervention order; aggravated assault (2); aggravated serious criminal trespass; damage property	In gaol	
W, P G L	Indecent assault (6); unlawful sexual intercourse with a person under 17 (2); prevent person from attending as a witness	On bail	
Prisoners on bail must surrender at 10 a.m. of the day appointed for their respective trials. If they do not appear when called upon their			

Prisoners on bail must surrender at 10 a.m. of the day appointed for their respective trials. If they do not appear when called upon their recognizances and those of their bail will be estreated and a bench warrant will be issued for thwith.

By order of the Court,

S. FERGUSON A/Sheriff

#### PROFESSIONAL STANDARDS ACT 2004

Australian Property Institute Valuers Limited Scheme

PURSUANT to section 14 of the *Professional Standards Act 2004*, I authorise the publication in the *Gazette* of the Australian Property Institute Valuers Limited Scheme.

Pursuant to section 15 (1) (a) of the Professional Standards Act 2004, I specify 31 January 2018 as the date of commencement of the Professional Standards Scheme.

Dated: 24 January 2018

JOHN RAU Attorney-General

#### PROFESSIONAL STANDARDS ACT 2004

CPA Australia Ltd Professional Standards (Accountants) Scheme

PURSUANT to section 14 of *Professional Standards Act 2004*, I authorise the publication in the *Gazette* of the CPA Australia Ltd Professional Standards (Accountants) Scheme.

Pursuant to section 15 (1) (a) of the *Professional Standards Act 2004*, I specify 31 January 2018 as the date of commencement of the Professional Standards Scheme.

Dated: 24 January 2018

JOHN RAU Attorney-General

### THE CPA AUSTRALIA LTD PROFESSIONAL STANDARDS (ACCOUNTANTS) SCHEME

Professional Standards Act 1994 (NSW)

#### PREAMBLE

- A. CPA Australia Ltd ("CPA Australia") is a national occupational association.
- B. CPA Australia has made an application to the Professional Standards Council, appointed under the *Professional Standards Act* 1994 (NSW) ("the Act") for approval of a scheme under the Act.
- C. The Scheme is prepared by CPA Australia for the purposes of limiting Occupational Liability to the extent to which such liability may be limited under the Act.
- D. The Scheme propounded by CPA Australia is to apply to all participating members referred to in clause 2 of the Scheme and as otherwise stated in that clause.
- E. CPA Australia has furnished the Council with a detailed list of the risk management strategies intended to be implemented in respect of its members and the means by which those strategies are intended to be implemented.
- F. All participating members referred to in clause 2 of the Scheme are subject to disciplinary measures under the Constitution and By-Laws of CPA Australia and are also subject to the professional indemnity insurance requirements under the By-Laws of CPA Australia.
- G. The Scheme is intended to remain in force for a period of two (2) years from the date of commencement in each jurisdiction for which it is in force unless it is revoked, extended or ceases in accordance with section 32 of the Act.
- H. This Scheme is not intended to apply to holders of an Australian Financial Services Licence under Chapter 7 of the Corporations Act 2001 (Cth) other than those who hold a Limited Licence.

#### THE CPA AUSTRALIA LTD PROFESSIONAL STANDARDS (ACCOUNTANTS) SCHEME

#### 1. Occupational Association

2.

- 1.1. The CPA Australia Ltd Professional Standards (Accountants) Scheme (the "Scheme") is a scheme under "the Act" of CPA Australia, Level 20, 28 Freshwater Place, Southbank Victoria 3006.
- 1.2.Definitions of terms used in the Scheme appear in the Scheme, including in Part 4.

#### Persons to Whom the Scheme Applies

- 2.1.This Scheme applies to:
  - (a) all CPA Australia members who hold a current Public Practice Certificate issued by CPA Australia other than:
    - such members who also hold an Australian Financial Services Licence granted in accordance with section 913B of the Corporations Act 2001 (Cth), not being a Limited Licence; and
    - (ii) Representatives of licensees under section 913B of the Corporations Act 2001 (Cth), not being a Limited Licence;

And

- (b) all persons to whom the Scheme applies, by virtue of the Act<sup>1</sup> and the corresponding provisions of the Acts<sup>2</sup> of other jurisdictions in which the Scheme applies.
- Each such participating member and person is referred to in the Scheme as a "participant".
- <sup>1</sup> Sections 18 and 19 of the Act provide that if the Scheme applies to a body corporate, the Scheme also applies to each officer of the body corporate and if the Scheme applies to a person, the Scheme also applies to each partner of a person, and if the Scheme applies to a person, the Scheme also applies to each employee of that person, provided that if such officer of the corporation or partner of the person or employee of the person is entitled to be a member of the same occupational association, such officer, partner or employee is a member of the occupational association. Section 20 provides that the Scheme may also apply to other persons as specified in that section. Section 20A extends the limitation of liability of persons to whom the scheme applies by virtue of sections 18 to 20.
- <sup>2</sup> Professional Standards Act 2003 (Vic); Professional Standards Act 2004 (Qld); Professional Standards Act 2004 (SA); Professional Standards Act 1997 (WA); Professional Standards Act 2005 (Tas); Professional Standards Act 2004 (NT); Civil Law (Wrongs) Act 2002 (ACT)
  - 2.2. No participant to whom the Scheme applies may choose not to be subject to the Scheme, however CPA Australia may, on written application by a participant referred to in clause 2.1(a), exempt the participant from the Scheme if CPA Australia is satisfied that he or she would suffer financial hardship in obtaining professional indemnity insurance to the levels set out in clause 3 below.
  - 2.3.All participating members referred to in this clause 2 of the Scheme are subject to disciplinary measures under the Constitution and By-Laws of CPA Australia and are also subject to the professional indemnity insurance requirements under the By-Laws of CPA Australia.

#### 3. Limitation of Liability

- 3.1 This Scheme only affects the Occupational Liability of a participant for damages<sup>3</sup> arising from a Cause of Action to the extent to which the liability results in damages exceeding \$2 million.
- <sup>3</sup> Damages as defined in section 4 of the Act means:
  - (a) damages awarded in respect of a claim or counter-claim or by way of set-off; and
  - (b) costs in or in relation to the proceedings ordered to be paid in connection with such an award (other than costs incurred in enforcing a judgment or incurred on an appeal made by a defendant); and
  - (c) any interest payable on the amount of those damages or costs.
    - 3.2. Where a participant against whom a proceeding is brought relating to Occupational Liability in connection with Category 1 services is able to satisfy the court that the participant has the benefit of an Insurance Policy insuring the participant against

the Occupational Liability and the amount payable under the Insurance Policy in respect of the Occupational Liability relating to the Cause of Action (including any amount payable by the person by way of excess under or in relation to the Policy) is not less than the Category 1 monetary ceiling determined in accordance with the table in clause 3.3, then the participant is not liable in damages in relation to that Cause of Action above the Category 1 monetary ceiling specified in clause 3.3.

3.3. The Category 1 monetary ceiling is an amount specified in the table below:

Gr	oups	Monetary ceiling
1.	Participants who at the Relevant Time were in an Accounting Practice which generated total annual fee income, for the financial year immediately preceding the Relevant Time, of less than \$10 million.	
2.	Participants other than those in Groups 1 and 3.	\$10 million
3.	Participants who at the Relevant Time were in an Accounting Practice which generated total annual fee income, for the financial year immediately preceding the Relevant Time, greater than \$20 million.	

- 3.4. Where a participant against whom a proceeding is brought relating to Occupational Liability in connection with Category 2 services is able to satisfy the court that the participant has the benefit of an Insurance Policy insuring the participant against the Occupational Liability, and the amount payable under the insurance policy in respect of the Occupational Liability relating to that Cause of Action (including any amount payable by the person by way of excess under or in relation to the policy) is not less than the Category 2 monetary ceiling determined in accordance with the table in clause 3.5 below, then the participant is not liable in damages in relation to that Cause of Action above the Category 2 monetary ceiling specified in clause 3.5.
- 3.5. The Category 2 monetary ceiling is the amount specified in the table below.

Gre	oups	Monetary ceiling
1.	Participants who at the Relevant Time were in an Accounting Practice which generated total annual fee income, for the financial year immediately preceding the Relevant Time, of less than \$10 million.	
2.	Participants other than those in Groups 1 and 3.	\$10 million
3.	Participants who at the Relevant Time were in an Accounting Practice which generated total annual fee income, for the financial year immediately preceding the Relevant Time, greater than \$20 million.	

- 3.6. Where a participant against whom a proceeding is brought relating to Occupational Liability in connection with Category 3 services is able to satisfy the court that the participant has the benefit of an Insurance Policy insuring the participant against the Occupational Liability, and the amount payable under the Insurance Policy in respect of the Occupational Liability relating to that Cause of Action (including any amount payable by the person by way of excess under or in relation to the Policy) is not less than the amount of the Category 3 monetary ceiling determined in accordance with the table in clause 3.7 below, then the participant is not liable in damages in relation to that Cause of Action above the Category 3 monetary ceiling specified in clause 3.7.
- 3.7. The Category 3 monetary ceiling is the amount specified in the table below.

Gre	pups	Monetary ceiling
1.	Participants who at the Relevant Time were in an Accounting Practice which generated total annual fee income, for the financial year immediately preceding the Relevant Time, of less than \$10 million.	
2.	Participants other than those in Groups 1 and 3.	\$10 million
3.	Participants who at the Relevant Time were in an Accounting Practice which generated total annual fee income, for the financial year immediately preceding the Relevant Time, greater than \$20 million.	

- 3.8. Pursuant to section 24 of the Act, this Scheme confers on CPA Australia a discretionary authority to specify, on application by a participant member, a higher maximum amount of liability not exceeding \$75 million than would otherwise apply under the Scheme in respect of any specified case or class of case of Category 2 services or Category 3 services.
- 3.9. In circumstances where the services provided by a participant comprise a combination of Category 1 services and any of:
  - (a) Category 2 services;
  - (b) Category 3 services;
  - (c) Category 2 services and Category 3 services,

the participant's liability under this Scheme for damages in respect of a proceeding in relation to Occupational Liability in excess of the applicable amount specified in clause 3.1 will be determined in accordance with those provisions of the Scheme relating to Category 1 services only.

3.10. In circumstances where the services provided by a participant comprise a combination of Category 2 services and Category 3 services, the participant's liability under this Scheme for damages in respect of a proceeding in relation to Occupational Liability in excess of the applicable amount specified in clause 3.1 will be determined (subject to clause 3.9) in accordance with those provisions of the Scheme relating to Category 2 services only.

- 3.11. Nothing in this scheme is intended to increase, or has the effect of increasing, a participant's liability for damages to a person beyond the amount that, other than for the existence of this Scheme, the participant would be liable in law.
- 3.12. This Scheme only limits the amount of damages for which a participant is liable if and to the extent that it exceeds the amount specified in clause 3.1. Where the amount of damages in relation to a Cause of Action exceeds the amount specified in clause 3.1 liability for those damages will instead be limited to the amount specified in the applicable other provision of this clause 3.
- 3.13. Notwithstanding anything to the contrary contained in this scheme, if in particular circumstances giving rise to Occupational Liability, the liability of any participant should be capped both by this scheme and also by any other scheme under Professional Standards legislation (whether of this jurisdiction or under the law of any other Australian state or territory) and, if the amount of such caps should differ, then the cap which is higher shall be the applicable cap.

#### 4. Definitions

4.1. In this Scheme, the following words and phrases have the following meanings:

"Accounting Practice" means the activities of a member including those who provide Public Accounting Services through an Approved Practice Entity (in accordance with the requirements of By-Law 9.3 of the By-Laws).

- "Act" means Professional Standards Act 1994 (NSW)
- "Acts" means state and territory legislation other than the Act, including:
  - (a) Professional Standards Act 2003 (Vic);
  - (b) Professional Standards Act 2004 (Qld);
  - (c) Professional Standards Act 2004 (SA);
  - (d) Professional Standards Act 1997 (WA);
  - (e) Professional Standards Act 2005 (Tas);
  - (f) Professional Standards Act 2004 (NT); and
- (g) Civil Law (Wrongs) Act 2002 (ACT)

"Approved Practice Entity" means such entities as defined as Approved Practice Entity in By-Law 9.3 of the By-Laws. "By – Laws" means the By-Laws of CPA Australia Limited.

"Category 1 services" means:

- (a) all services required by Australian law to be provided only by a registered company auditor;
- (b) all other services provided by a registered company auditor in his or her capacity as auditor;
- (c) all services the deliverables from which:
  - (i) will be used in determining the nature, timing and extent of audit procedures in the context of an audit of a financial report; or
  - (ii) will be incorporated into the financial report of an entity; or
  - (iii) are required by law or regulation to be filed with a regulator (excluding returns signed by a registered tax agent).

#### "Category 2 services" means:

- (a) services to which Chapter 5 or Chapter 5A of the Corporations Act 2001 (Cth) applies;
- (b) services provided pursuant to section 233(2) of the Corporations Act;
- (c) services to which the Bankruptcy Act 1966 (Cth) applies; or
- (d) services arising out of any court appointed liquidation or receivership.

"Category 3 services" means any services provided by a participant in the performance of his, her or its occupation, which are not Category 1 or Category 2 services.

"Cause of Action" means and includes all causes of action arising from the same source or originating cause.

**"Financial Services"** means financial services as described in Chapter 7 of the Corporations Act 2001 (Cth) and the Regulations made under it, as amended from time to time but does not include those provided under a Limited Licence. **"Insurance Policy"** means an insurance policy that complies with By-Law 9.8 of the By-Laws and section 27 of the Act.

"Limited Licence" means a licence to provide only limited financial services as defined in Regulations 7.8.12A and 7.8.14B of the Corporations Regulations 2001 (Cth).

"Occupational Liability" has the same meaning as is ascribed to that term in the Act<sup>4</sup> and Acts.

"Public Accounting Services" means those services defined as public accounting services in the By-Laws.

**"Principal(s)**" for the purposes of clauses 3.3, 3.5, and 3.7 means a person(s) in a Public Accounting Practice who is affiliated with the Controlled Person within the meaning of By-Law 1.2(c) of the By-Laws.

"Public Practice Certificate" means a Public Practice Certificate issued by CPA Australia Ltd, permitting a Member to provide Public Accounting Services.

**"Relevant Time"** means, in respect of a liability potentially limited by the Scheme, the period from the time(s) of the act(s) or omission(s) giving rise to the liability until the date that is seven years after the last such act or omission took place.

<sup>4</sup> Occupational liability is defined in the Act as meaning "civil liability arising (in tort, contract or otherwise) directly or vicariously from anything done or omitted by a member of an occupational association acting in the performance of his or her occupation".

#### 5. Jurisdiction

5.1. This Scheme is intended to operate in New South Wales. This Scheme is also intended to operate in the Australian Capital Territory, the Northern Territory of Australia, Victoria, Queensland, South Australia, Tasmania and Western Australia by way of mutual recognition under the professional standards legislation.

#### 6. Commencement date and duration

- 6.1.1. This Scheme will commence on the day after the date of Gazettal in each of the following jurisdictions respectively: New South Wales, the Australian Capital Territory, the Northern Territory of Australia, Queensland, South Australia and Western Australia; and
- 6.1.2. In the event the Scheme or a notice relating to the Scheme is published in the Gazette in each of Victoria and Tasmania, on such day that is two (2) months after the date of its publication in each of those jurisdictions respectively.
- 6.2. The Scheme will operate for and is intended to remain in force for a period of two (2) years from the date of commencement in each jurisdiction for which it is in force unless it is revoked, extended or ceases in accordance with section 32 of the Act.

#### WATER MAINS AND SEWERS

Office of the South Australian Water Corporation

#### WATER MAINS LAID

Notice is hereby given that the following main pipes or parts of main pipes have been laid down by the South Australian Water Corporation in or near the undermentioned water districts and are now available for a constant supply of water to adjacent land.

#### ADELAIDE WATER DISTRICT

ADELAIDE HILLS COUNCIL Public road north of allotment piece 81 in LTRO FP 218134, Mount Torrens. p8 and 9 CITY OF PLAYFORD Easements in lot 1001 in LTRO DP 115984 (proposed roads Woodbridge Drive and Dana Street, and road shown as Road E, in Land Division number 292/D073/15), Ashwin Street, Angle Vale. p2-5 Greenview Place, Blakeview. p6 and 7

CAMPBELLTOWN CITY COUNCIL Morialta Road, Rostrevor. p32 Stradbroke Road, Rostrevor. p32

CITY OF PORT ADELAIDE ENFIELD Port Wakefield Road, Gepps Cross. p22

#### BAROSSA COUNTRY LANDS WATER DISTRICT THE BAROSSA COUNCIL

Balmoral Road, Cockatoo Valley. p11 and 12

#### **TOWNSHIP OF CLARE WATER DISTRICT** CLARE AND GILBERT VALLEYS COUNCIL Archer Street, Clare. p1

#### GOOLWA WATER DISTRICT ALEXANDRINA COUNCIL

Bryant Crescent, Goolwa Beach. p38

#### MAITLAND WATER DISTRICT YORKE PENINSULA DISTRICT COUNCIL Jarrett Street, Maitland. p21

**PORT LINCOLN WATER DISTRICT** CITY OF PORT LINCOLN Yardea Street, Port Lincoln. p36

Sarah Crescent, Port Lincoln. p37

SEWERS LAID

Notice is hereby given that the following sewers have been laid down by the South Australian Water Corporation in the undermentioned drainage areas and are now available for house connections.

#### ADELAIDE DRAINAGE AREA

ADELAIDE CITY COUNCIL King William Street, Adelaide. FB 1271 p10 CITY OF BURNSIDE Sunntside Road, Glen Osmond. FB 1271 p5 CAMPBELLTOWN CITY COUNCIL Koonunga Avenue, Rostrevor. FB 1271 p7 CITY OF CHARLES STURT Cudmore Terrace, Henley Beach. FB 1271 p11 Lawrence Street, Albert Park. FB 1271 p16 Leslie Street, St Clair. FB 1271 p21 CITY OF HOLDFAST BAY George Street, South Brighton. FB 1271 p18 CITY OF MARION Adams Road, Trott Park. FB 1271 p1

Buckingham Avenue, Warradale. FB 1271 p12 CITY OF NORWOOD PAYNEHAM AND ST PETERS Hampden Street, Firle. FB 1271 p6 CITY OF ONKAPARINGA Easements in lot 3270 in LTRO DP 115484 (proposed roads Vista Parade, Cotterell Road, Nicholls Road, Sawter Lane and Edmonds Road in Land Division number 145/D215/12), Vista Parade, Seaford Heights. FB 1274 p1-6 Easement in lot 2 in LTRO FP 995, Third Avenue, Moana. FB 1271 p14 CITY OF PLAYFORD Easements in lot 1001 in LTRO DP 115984 (proposed roads Woodbridge Drive and Dana Street, and road shown as Road E, in Land Division number 292/D073/15), Ashwin Street, Angle Vale. FB 1270 p57-60 Greenview Place, Blakeview. FB 1272 p54-56 Easement in lot 335 in LTRO DP 9308, Warminster Road, Elizabeth Park. FB 1271 p2 CITY OF PORT ADELAIDE ENFIELD Across Exeter Terrace, Devon Park. FB 1271 p8 Belford Avenue, Devon Park. FB 1271 p8 Across and in Inglis Circuit, Gillman. FB 1272 p7-9, 14 and 18 Across and in Newhaven Road, Gillman. FB 1272 p7-9 and 14 Easement in lot 1 in LTRO DP 90479, Grand Trunkway, Gillman. FB 1272 p7-9 and 14 Stroud Street, Clearview. FB 1271 p20 Hanna Avenue, Windsor Gardens. FB 1271 p40 CITY OF SALISBURY Tarana Avenue, Ingle Farm. FB 1271 p3 Across Coogee Avenue, Paralowie. FB 1272 p48-50 Walkway between Coogee Avenue and Rita Drive (lot 101 in LTRO DP 116954), Paralowie. FB 1272 p48-50 In and across Rita Drive, Paralowie. FB 1272 p48-50 Louis Court, Paralowie. FB 1272 p48-50 CITY OF TEA TREE GULLY Fairleigh Avenue, Modbury North. FB 1271 p13 Vizard Road, Tea Tree Gully. FB 1271 p15 STIRLING COUNTRY DRAINAGE AREA ADELAIDE HILLS COUNCIL Willow Lane, Stirling. FB 1271 p19 Dated: 31 January 2018

> ROCH CHEROUX Chief Executive Officer South Australian Water Corporation

#### 30 January 2018

# South Australia

# **Environment Protection (Water Quality) Notice 2018**

under section 28 of the Environment Protection Act 1993

## **1—Short title**

This notice may be cited as the Environment Protection (Water Quality) Notice 2018.

### 2—Declaration of environment protection policy

- (1) The draft amendment to the *Environment Protection (Water Quality) Policy 2015* known as the *Environment Protection (Water Quality) Amendment Policy 2018* and referred to the Governor by the Minister under section 28 of the *Environment Protection Act 1993* is declared to be an authorised environment protection policy under that Act.
- (2) The policy will come into operation on the day on which this notice is published in the Gazette.

### Made by the Governor

with the advice and consent of the Executive Council on 30 January 2018

18MSECCS003

# South Australia

# **Environment Protection (Water Quality) Amendment Policy 2018**

under section 28 of the Environment Protection Act 1993

# Contents

Part 1—Preliminary

1 Short title

2 Amendment provision

Part 2—Amendment of Environment Protection (Water Quality) Policy 2015

3 Insertion of clause 13A 13A Prohibited firefighting foam and foam products

# Part 1—Preliminary

#### **1—Short title**

This policy may be cited as the *Environment Protection (Water Quality) Amendment Policy 2018.* 

#### 2—Amendment provision

In this policy, a provision under a heading referring to the amendment of a specified policy under the *Environment Protection Act 1993* amends the policy so specified.

# Part 2—Amendment of *Environment Protection (Water Quality)* Policy 2015

#### 3—Insertion of clause 13A

After clause 13 insert:

#### 13A—Prohibited firefighting foam and foam products

(1) A person must not use, or cause or permit the use of, a prohibited firefighting foam.

Mandatory provision: Category A offence.

(2) A person must not fill, or cause or permit the filling of, a fire extinguisher with a prohibited firefighting foam product.

Mandatory provision: Category B offence.

- (3) A person who refills, or causes or permits the refilling of, a fire extinguisher must ensure that, before transitioning the fire extinguisher from a prohibited firefighting foam product to a firefighting foam product that is fluorine-free—
  - (a) the fire extinguisher is thoroughly cleaned so as to remove, as far as reasonably practicable, any residual prohibited firefighting foam product or prohibited firefighting foam; and
  - (b) any prohibited firefighting foam product, prohibited firefighting foam or wastewater produced in the cleaning process is collected, securely contained and disposed of to a facility, or stored in a manner, approved by the Authority.

Mandatory provision: Category B offence.

(4) A person must not supply a firefighting foam product unless the producer's certification of its fluorine content is clearly displayed on a label or document provided with the product.

Mandatory provision: Category B offence.

- (5) Subclause (1) does not apply until the relevant day in relation to the use of a prohibited firefighting foam by means of—
  - (a) a large fire extinguisher; or
  - (b) a small fire extinguisher, provided that the firefighting foam product used to produce the prohibited firefighting foam was in the fire extinguisher before the commencement of this clause.
- (6) Subclause (2) does not apply until the relevant day in relation to the filling or refilling of a large fire extinguisher.
- (7) In this clause—

*class A fire* means a fire involving ordinary combustible material (other than liquids or gases) including wood, paper, cloth, plastics, rubber or other material comprised of organic carbon based compounds;

*class B fire* means a fire involving flammable or combustible liquids (and their fumes) including gasoline, petroleum, grease, oils, paints or other material with a low flashpoint;

*fire extinguisher* means a small fire extinguisher or large fire extinguisher;

*firefighting foam* means foam for preventing, controlling or extinguishing a class A or class B fire;

*firefighting foam product* means a concentrate or aqueous solution for use in a fire extinguisher for the production of firefighting foam;

*large fire extinguisher* means a fire extinguisher with a capacity of 90L or more, and includes—

- (a) a fire extinguishing system on a fire truck; and
- (b) an on-site fixed fire extinguishing system; and
- (c) any pumps, pipes, hoses, nozzles, sprinklers, storage containers and any other equipment associated with such systems;

*prohibited firefighting foam* means firefighting foam produced from a prohibited firefighting foam product;

*prohibited firefighting foam product* means a firefighting foam product that contains a fluorinated organic compound or compounds, but does not include a firefighting foam product that is fluorine-free;

*relevant day* means the second anniversary following the day fixed by the Governor for this clause to come into operation;

*small fire extinguisher* means a fire extinguisher with a capacity of less than 90L, and includes a hand-held or mobile fire extinguisher.

### Made by the Governor

with the advice and consent of the Executive Council on 30 January 2018 18MSECCS003

# South Australia

# **Statutes Amendment (SACAT No 2) Act (Commencement) Proclamation 2018**

#### **1—Short title**

This proclamation may be cited as the *Statutes Amendment (SACAT No 2) Act (Commencement) Proclamation 2018.* 

#### 2—Commencement of suspended provisions

The following provisions of the *Statutes Amendment* (*SACAT No 2*) *Act 2017* (No 51 of 2017) will come into operation on 22 February 2018:

- (a) Part 4;
- (b) Part 7;
- (c) Part 10;
- (d) Parts 14 and 15;
- (e) Parts 34 and 35;
- (f) Part 38.

#### Made by the Governor

with the advice and consent of the Executive Council on 30 January 2018

AGO0001/18CS

### South Australia

# Mining (Revocation of Private Mine) Proclamation 2018

under section 73N of the Mining Act 1971

# Preamble

1 The following area was declared to be a private mine by a proclamation made pursuant to the *Mining Act 1971* on 22 March 1973 (*Gazette 22.3.1973 p1001*):

Those portions of section 6323, hundred of Talunga, county of Adelaide, described in certificate of title, register book, volume 3458, folio 70.

2 The Warden's Court has declared (on 13 December 2017 in Action No 1382 of 2017) that proper grounds exist for revoking the declaration referred to in clause 1.

#### **1—Short title**

This proclamation may be cited as the *Mining (Revocation of Private Mine) Proclamation 2018.* 

### 2—Commencement

This proclamation comes into operation on the day on which it is made.

#### **3**—Revocation of private mine

The declaration referred to in clause 1 of the preamble is revoked.

#### Made by the Governor

on the basis of the declaration of the Warden's Court referred to in clause 2 of the preamble and with the advice and consent of the Executive Council on 30 January 2018

AGO0013/18CS

## South Australia

# Mining (Variation of Private Mine) Proclamation 2018

under section 73N of the Mining Act 1971

# Preamble

1 The following area was declared to be a private mine by a proclamation made pursuant to the *Mining Act 1971* on 14 September 1972 (*Gazette 14.9.1972 p1486*):

Sections 3093, 3094, 3098, 3099, 3268, 3270, 3271 and 3272 and portion of sections 3095, 3273, 3274 and 3275, hundred of Munno Para, county of Adelaide, and being the whole of the land comprised and described in certificate of title Register Book volume 3528 folio 135.

### 2 The Warden's Court has declared (on 1 November 2017 in Action No 1308 of 2017) that proper grounds exist for varying the declaration referred to in clause 1 by excising from the area of the private mine the land comprised in the following Certificates of Title:

Certificate of Title Register Book Volume 6103 Folio 60;

Certificate of Title Register Book Volume 6103 Folio 61;

Certificate of Title Register Book Volume 6103 Folio 56;

Certificate of Title Register Book Volume 5402 Folio 965;

Certificate of Title Register Book Volume 5942 Folio 372;

Certificate of Title Register Book Volume 5340 Folio 218.

## 1—Short title

This proclamation may be cited as the *Mining (Variation of Private Mine) Proclamation 2018.* 

## 2—Commencement

This proclamation comes into operation on the day on which it is made.

## 3—Variation of private mine

The declaration referred to in clause 1 of the preamble is varied by excising from the area of the private mine the land described in clause 2 of the preamble.

## Made by the Governor

on the basis of the declaration of the Warden's Court referred to in clause 2 of the preamble and with the advice and consent of the Executive Council on 30 January 2018

AGO0013/18CS

South Australia

# **Recreational Greenways (Declaration of Greenways) Proclamation 2018**

under section 5(1) of the Recreational Greenways Act 2000

## **1—Short title**

This proclamation may be cited as the *Recreational Greenways* (Declaration of Greenways) *Proclamation 2018*.

## 2—Commencement

This proclamation comes into operation on the day on which it is made.

### **3**—Declaration of greenways

- (1) Land identified in a Schedule to this proclamation is declared to be a greenway set aside for the purpose or purposes specified in the Schedule.
- (2) A greenway declared under subclause (1) in relation to land identified in a Schedule is assigned the name specified in that Schedule.

### 4—References to coordinates

Geographical coordinates referred to in a Schedule are referenced to the Geocentric Datum of Australia 1994 (GDA94) in decimal degrees.

# Schedule 1—Bundaleer Heysen Greenway

### 1—Identification of land

The whole of the following land:

(a) the land that lies between 2 lines parallel to and 10.06 metres either side of a line commencing at the point of intersection of the eastern boundary of Section 165, Hundred of Yangya (being a western boundary of Springs Road) with Latitude 33.322571° South; then generally westerly, south westerly and westerly traversing Sections 165 and 347, Hundred of Yangya; then generally north easterly, north easterly, westerly, north easterly, north easterly, north easterly, north easterly and easterly traversing Section 347 Hundred of Yangya and Section 285 Hundred of Belalie until the point of intersection of an eastern boundary of Section 285 (being a western boundary of Neindorf Road) with Latitude 33.281264° South, in straight lines through the following coordinate points—

Longitude East	Latitude South	
138.556713	33.322571	
138.555899	33.322551	
138.555419	33.322584	
138.554986	33.322591	
138.554587	33.322706	
138.554215	33.322900	
138.553338	33.323374	
138.553088	33.323545	
138.552614	33.323925	
138.551996	33.324309	
138.551753	33.324505	
138.551639	33.324652	
138.551556	33.324806	
138.551503	33.324870	
138.551440	33.324912	
138.551366	33.324936	
138.551295	33.324945	
138.551183	33.324941	
138.551111	33.324924	
138.551028	33.324888	
138.550859	33.324811	
138.550672	33.324776	
138.550293	33.324792	
138.549797	33.324808	
138.549350	33.324816	

33.324773           138.548719         33.324657           138.54897         33.324579           138.549313         33.324579           138.549654         33.324497           138.549958         33.324145           138.550208         33.324145           138.550208         33.32404           138.550208         33.32404           138.550208         33.32404           138.550352         33.324014           138.550424         33.323901           138.550470         33.323801           138.550513         33.323685           138.550610         33.323104           138.550687         33.322193           138.550687         33.322193           138.550893         33.322193           138.550927         33.321678           138.551026         33.320949           138.551351         33.319072           138.55143         33.31972           138.55143         33.317249           138.55143         33.317279           138.551919         33.315867           138.551919         33.315867           138.551919         33.31480           138.551925         33.31907		
33.324657           33.324579           138.549513           33.324579           138.54954           33.324497           138.54958           33.32404           138.550208           33.324145           138.550208           33.324014           138.550208           33.32301           138.550424           33.323801           138.55013           33.323801           138.550513           33.323085           138.550600           33.323104           138.550687           33.32104           138.550687           33.322193           138.550893           33.322193           138.550927           33.321678           138.55121           33.31972           138.55131           33.31972           138.55143           33.31972           138.55143           33.31972           138.55143           33.31972           138.55143           33.315527           138.551874           33.315527	138.549082	33.324810
138.549313         33.324579           138.549654         33.324497           138.549654         33.324304           138.550208         33.324145           138.550208         33.324014           138.550208         33.323901           138.550208         33.323901           138.550424         33.323901           138.550424         33.323801           138.550513         33.323685           138.550610         33.3223801           138.550610         33.3223104           138.55067         33.322193           138.550687         33.322573           138.55084         33.322573           138.550854         33.322193           138.550893         33.322193           138.550927         33.321078           138.551026         33.320949           138.55121         33.319072           138.55131         33.31972           138.55143         33.317279           138.55144         33.316055           138.55145         33.315867           138.551874         33.316055           138.55187         33.314938           138.552015         33.314938           138.55213         33.31	138.548719	33.324773
38.549654         33.324497           38.549958         33.324145           38.550208         33.324145           38.550208         33.324014           38.550208         33.324014           38.550208         33.324014           38.55021         33.323901           38.550424         33.323901           38.550513         33.323685           38.550610         33.322414           38.550610         33.322854           38.550610         33.322854           38.550610         33.322854           38.550610         33.322854           38.550610         33.322854           38.550610         33.322854           38.550610         33.322854           38.55083         33.322854           38.55083         33.322854           38.55083         33.322854           38.55083         33.322854           38.55083         33.322854           38.55083         33.322854           38.55121         33.319072           38.55143         33.317279           38.55144         33.316055           38.55145         33.315867           38.551874         33.316055	138.548897	33.324657
138.549958       33.324304         138.550208       33.324145         138.550208       33.324014         138.550352       33.324014         138.550424       33.323901         138.550470       33.323801         138.550513       33.323685         138.550610       33.323104         138.550687       33.322854         138.550687       33.322854         138.550854       33.32273         138.550893       33.322193         138.550927       33.321678         138.551026       33.320949         138.55121       33.31972         138.551351       33.31972         138.551417       33.318715         138.55143       33.31729         138.55144       33.315527         138.551919       33.315527         138.551919       33.314938         138.552111       33.313907         138.552213       33.313907         138.55223       33.313907         138.552463       33.312055         138.552523       33.31197         138.552463       33.312055         138.552709       33.310461         138.552864       3.30978 <td>138.549313</td> <td>33.324579</td>	138.549313	33.324579
33.324145           138.550208         33.324014           138.550352         33.323001           138.550424         33.323801           138.550470         33.323801           138.550513         33.323685           138.550610         33.323104           138.550610         33.322854           138.550687         33.322854           138.550854         33.322573           138.550854         33.322193           138.550893         33.322193           138.550927         33.321678           138.551026         33.320949           138.551026         33.31972           138.551351         33.31972           138.551417         33.318715           138.55143         33.31729           138.55143         33.31729           138.55144         33.315527           138.551919         33.315527           138.55211         33.314938           138.552213         33.313907           138.552213         33.313907           138.55223         33.313197           138.552463         33.312055           138.552463         33.312055           138.552523         33.311902	138.549654	33.324497
138.550352       33.324014         138.550424       33.323901         138.550470       33.323801         138.550470       33.323801         138.550513       33.323685         138.550610       33.323414         138.550687       33.322104         138.550746       33.322854         138.550854       33.322193         138.550893       33.322193         138.551026       33.320949         138.551026       33.319072         138.55121       33.319072         138.551417       33.318715         138.55143       33.317944         138.55144       33.318715         138.55143       33.317944         138.55144       33.318715         138.55199       33.31867         138.551919       33.31867         138.551919       33.31892         138.552015       33.314938         138.55213       33.313907         138.552213       33.312583         138.552401       33.312583         138.552463       33.31076         138.552463       33.31076         138.552463       33.31076         138.552463       3.310955 <td< td=""><td>138.549958</td><td>33.324304</td></td<>	138.549958	33.324304
138.550424       33.323901         138.550470       33.323801         138.550470       33.323801         138.550513       33.323685         138.550610       33.323104         138.550687       33.323104         138.550687       33.322854         138.550746       33.322573         138.550854       33.322193         138.550893       33.322193         138.550927       33.321678         138.551026       33.320949         138.55121       33.319792         138.55121       33.319072         138.551417       33.318715         138.55143       33.317944         138.55144       33.316055         138.551919       33.318867         138.551919       33.31867         138.551919       33.314938         138.552015       33.314938         138.552213       33.313907         138.552401       33.31255         138.552523       33.31197         138.552523       33.31197         138.552599       33.310461         138.552804       33.30971	138.550208	33.324145
138.550470         33.323801           138.550513         33.323801           138.550513         33.323685           138.550687         33.323104           138.550687         33.322854           138.550687         33.322854           138.550854         33.32273           138.550893         33.322193           138.550893         33.322193           138.550927         33.321678           138.551026         33.320949           138.55121         33.319792           138.55121         33.319072           138.551417         33.31729           138.551417         33.31729           138.551417         33.31729           138.551417         33.31867           138.55141         33.31867           138.551919         33.315527           138.551919         33.314938           138.552015         33.314938           138.55211         33.313907           138.552213         33.31255           138.552401         33.31255           138.552523         33.311076           138.55269         33.310461           138.552709         33.310461           138.55284         33.309798 </td <td>138.550352</td> <td>33.324014</td>	138.550352	33.324014
138.550513       33.323685         138.550610       33.323414         138.550687       33.323104         138.550687       33.322854         138.550746       33.322573         138.550854       33.322573         138.550893       33.322193         138.550927       33.321678         138.551026       33.320949         138.55121       33.319792         138.55121       33.319072         138.551351       33.319072         138.551417       33.318715         138.551417       33.319072         138.551543       33.317279         138.551874       33.318075         138.551919       33.315867         138.551919       33.314480         138.552213       33.313907         138.552213       33.313907         138.552213       33.313907         138.552213       33.312583         138.552201       33.312583         138.55223       33.310461         138.552599       33.310461         138.552817       33.309951         138.55284       33.309798	138.550424	33.323901
138.550610       33.323414         138.550687       33.322104         138.550687       33.322854         138.550854       33.322854         138.550893       33.322193         138.550893       33.322193         138.550927       33.320949         138.551026       33.320949         138.55121       33.319792         138.55121       33.319072         138.551351       33.319072         138.551417       33.31794         138.551447       33.316055         138.551874       33.316055         138.551919       33.315867         138.551985       33.315527         138.551985       33.314938         138.552015       33.314938         138.552213       33.31907         138.552213       33.312583         138.552401       33.312583         138.552523       33.311076         138.55259       33.310461         138.552817       33.309951         138.552817       33.309798	138.550470	33.323801
138.550687       33.323104         138.550687       33.322854         138.550854       33.322854         138.550893       33.322193         138.550893       33.322193         138.550927       33.321678         138.551026       33.320949         138.551026       33.319792         138.55121       33.319792         138.551351       33.319072         138.551417       33.318715         138.551447       33.317279         138.551640       33.317279         138.551874       33.316055         138.551919       33.315867         138.551919       33.314938         138.552015       33.314938         138.552213       33.313907         138.552213       33.313907         138.552213       33.313907         138.55223       33.313197         138.552463       33.312055         138.55259       33.311076         138.552817       33.309951         138.552817       33.309798	138.550513	33.323685
138.550746       33.322854         138.550854       33.322573         138.550893       33.322193         138.550893       33.321678         138.550927       33.32049         138.551026       33.320949         138.55121       33.319792         138.551351       33.319072         138.551417       33.318715         138.5514417       33.317944         138.551640       33.317279         138.551874       33.316055         138.551919       33.315867         138.551919       33.31480         138.552015       33.314938         138.552213       33.3131907         138.55224       33.31255         138.55223       33.312055         138.552523       33.311076         138.552817       33.309951         138.552817       33.309798	138.550610	33.323414
138.550854       33.322573         138.550893       33.322193         138.550927       33.321678         138.551026       33.32049         138.551221       33.319792         138.551351       33.319072         138.551417       33.319072         138.551417       33.319072         138.55143       33.31724         138.551640       33.317279         138.551874       33.316055         138.551919       33.315867         138.551919       33.314938         138.552015       33.314938         138.552213       33.313907         138.55224       33.312055         138.552523       33.31197         138.552463       33.312055         138.552599       33.310461         138.552817       33.309951         138.552864       33.309798	138.550687	33.323104
138.550893       33.322193         138.550927       33.321678         138.551026       33.320949         138.551221       33.319792         138.551351       33.31972         138.551417       33.318715         138.55143       33.31794         138.551640       33.317279         138.551874       33.316055         138.551919       33.315867         138.551919       33.315867         138.551919       33.314938         138.552111       33.314938         138.552213       33.313197         138.552401       33.312583         138.55223       33.311592         138.552529       33.31076         138.552817       33.309798	138.550746	33.322854
138.550927       33.321678         138.551026       33.320949         138.551026       33.319792         138.551221       33.319792         138.551351       33.319792         138.551417       33.31972         138.551417       33.317279         138.551640       33.317279         138.551874       33.316055         138.551919       33.315867         138.551919       33.315527         138.551919       33.314938         138.552111       33.314938         138.552213       33.3131907         138.552401       33.312583         138.552401       33.311076         138.552523       33.310461         138.552817       33.309798	138.550854	33.322573
138.551026       33.320949         138.551221       33.319792         138.551351       33.319072         138.551417       33.318715         138.551417       33.317944         138.551543       33.317279         138.551640       33.316055         138.551874       33.316055         138.551919       33.315867         138.551919       33.315867         138.551919       33.314938         138.552015       33.314938         138.552111       33.313907         138.552213       33.313907         138.552401       33.312583         138.552523       33.311592         138.552599       33.311076         138.552817       33.309951         138.552817       33.309798	138.550893	33.322193
138.551221       33.319792         138.551351       33.319072         138.551351       33.319072         138.551417       33.318715         138.551543       33.317944         138.551640       33.317279         138.551874       33.316055         138.551919       33.315867         138.551919       33.315867         138.551919       33.314938         138.552015       33.314938         138.552111       33.313907         138.552213       33.313907         138.55224       33.312583         138.552401       33.31255         138.552523       33.311076         138.552709       33.310461         138.552817       33.309798	138.550927	33.321678
138.551351       33.319072         138.551351       33.319072         138.551417       33.318715         138.551543       33.317279         138.551640       33.317279         138.551640       33.317279         138.551874       33.316055         138.551919       33.315867         138.551985       33.315527         138.552015       33.314938         138.55211       33.314480         138.552213       33.313907         138.55224       33.313907         138.552401       33.312583         138.552523       33.311076         138.552709       33.310461         138.552817       33.309798	138.551026	33.320949
138.551417       33.318715         138.551543       33.317944         138.551640       33.317279         138.551640       33.317279         138.551874       33.316055         138.551919       33.315867         138.551985       33.315527         138.552015       33.314938         138.55211       33.313907         138.552213       33.313907         138.552463       33.312583         138.552523       33.311592         138.552599       33.310461         138.552817       33.309798	138.551221	33.319792
138.551543       33.317944         138.551640       33.317279         138.551874       33.316055         138.551919       33.315867         138.551985       33.315527         138.551985       33.314938         138.552015       33.314480         138.552111       33.313907         138.552213       33.313907         138.552463       33.312583         138.552523       33.311592         138.552599       33.310461         138.552817       33.309798	138.551351	33.319072
138.551640       33.317279         138.551874       33.316055         138.551919       33.315867         138.551985       33.315527         138.552015       33.314938         138.55211       33.314938         138.552213       33.313197         138.55224       33.312583         138.552401       33.312583         138.552523       33.311076         138.552709       33.310461         138.552817       33.309798	138.551417	33.318715
138.551874       33.316055         138.551919       33.315867         138.551985       33.315527         138.552015       33.314938         138.552111       33.314480         138.552213       33.313907         138.552324       33.312583         138.552463       33.312055         138.552523       33.311076         138.552709       33.310461         138.552817       33.309798	138.551543	33.317944
138.551919       33.315867         138.551985       33.315527         138.552015       33.314938         138.552111       33.314480         138.552213       33.313907         138.552213       33.313197         138.552401       33.312583         138.552463       33.312583         138.552523       33.311592         138.552599       33.310461         138.552817       33.309798	138.551640	33.317279
138.551985       33.315527         138.552015       33.314938         138.552111       33.314938         138.552111       33.313907         138.552213       33.313907         138.552324       33.313197         138.552401       33.312583         138.552463       33.312055         138.552523       33.311592         138.552599       33.31076         138.552709       33.310461         138.552817       33.309798	138.551874	33.316055
138.552015       33.314938         138.552111       33.314480         138.552213       33.313907         138.552324       33.313197         138.552401       33.312583         138.552463       33.312055         138.552523       33.311592         138.552599       33.31076         138.552817       33.309951         138.552864       33.309798	138.551919	33.315867
138.552111       33.314480         138.552213       33.313907         138.552324       33.313197         138.552401       33.312583         138.552463       33.312055         138.552523       33.311592         138.552599       33.31076         138.552817       33.309951         138.552864       33.309798	138.551985	33.315527
138.552213       33.313907         138.552324       33.313197         138.552301       33.312583         138.552463       33.312055         138.552523       33.311592         138.552599       33.311076         138.552817       33.309951         138.552864       33.309798	138.552015	33.314938
138.552324       33.313197         138.552401       33.312583         138.552463       33.312055         138.552523       33.311592         138.552599       33.311076         138.552709       33.310461         138.552817       33.309951         138.552864       33.309798	138.552111	33.314480
138.552401       33.312583         138.552463       33.312055         138.552523       33.311592         138.552599       33.311076         138.552709       33.310461         138.552817       33.309951         138.552864       33.309798	138.552213	33.313907
138.552463       33.312055         138.552523       33.311592         138.552599       33.311076         138.552709       33.310461         138.552817       33.309951         138.552864       33.309798	138.552324	33.313197
138.552523       33.311592         138.552599       33.311076         138.552709       33.310461         138.552817       33.309951         138.552864       33.309798	138.552401	33.312583
138.552599       33.311076         138.552709       33.310461         138.552817       33.309951         138.552864       33.309798	138.552463	33.312055
138.552709       33.310461         138.552817       33.309951         138.552864       33.309798	138.552523	33.311592
138.552817     33.309951       138.552864     33.309798	138.552599	33.311076
138.552864 33.309798	138.552709	33.310461
	138.552817	33.309951
33.309583	138.552864	33.309798
	138.553010	33.309583

138.55328         33.308950           138.553654         33.30844           138.553654         33.308729           138.554078         33.308623           138.554078         33.30835           138.554078         33.308135           138.554567         33.30818           138.55552         33.30760           138.55552         33.30753           138.55552         33.30753           138.555703         33.307675           138.555703         33.307041           138.55556         33.30601           138.55556         33.30601           138.555625         33.30507           138.556120         33.30507           138.556625         33.30507           138.556625         33.30530           138.557472         33.304526           138.557472         33.304992           138.557817         33.304663           138.557609         33.304663           138.557609         33.304660           138.557609         33.304660           138.557609         33.304660           138.557602         33.304660           138.557783         33.303090           138.55702         33.304610		1
138.553654         33.30844           138.553012         33.308729           138.554078         33.308623           138.554078         33.30835           138.554335         33.30835           138.554567         33.308118           138.555052         33.307800           138.555052         33.307675           138.555547         33.307531           138.555547         33.307041           138.555956         33.30601           138.555956         33.30601           138.555120         33.305907           138.556120         33.305907           138.556625         33.305526           138.557472         33.305133           138.557472         33.304992           138.557817         33.304663           138.557609         33.304663           138.55764         33.304663           138.557609         33.304663           138.557609         33.304663           138.55702         33.304660           138.55703         33.304663           138.55704         33.304663           138.55702         33.304610           138.55702         33.304518           138.55702         33.304518	138.553278	33.309248
138.553912         33.308729           138.554078         33.308623           138.554078         33.308335           138.554078         33.308335           138.554335         33.308335           138.554567         33.307800           138.55552         33.307800           138.55552         33.307675           138.55552         33.30731           138.555547         33.30731           138.555547         33.307041           138.55556         33.306014           138.55556         33.306014           138.555610         33.305907           138.556120         33.305526           138.556625         33.305526           138.556625         33.305309           138.557472         33.305309           138.557472         33.304992           138.557817         33.304663           138.557817         33.304663           138.557609         33.304663           138.55661         33.304628           138.556601         33.304628           138.556601         33.304610           138.556601         33.304610           138.556601         33.304610           138.556601         33.30	138.553528	33.308950
138.554078         33.308623           138.554078         33.308335           138.554335         33.308335           138.554567         33.308118           138.555052         33.307800           138.555052         33.307800           138.555547         33.307531           138.555547         33.30731           138.555703         33.30731           138.555703         33.30601           138.55556         33.30601           138.555610         33.306014           138.556120         33.305907           138.556176         33.305907           138.556625         33.305526           138.556625         33.305309           138.55741         33.305133           138.557817         33.30463           138.557817         33.304663           138.557834         33.304663           138.557609         33.304663           138.557609         33.304663           138.556809         33.304628           138.556801         33.304610           138.556801         33.304628           138.556702         33.304205           138.557071         33.303090           138.557084         33.3	138.553654	33.308844
138.554335         33.308335           138.554367         33.307800           138.555052         33.307800           138.555052         33.307675           138.555283         33.307675           138.555547         33.307391           138.555547         33.307041           138.55556         33.306601           138.55556         33.306014           138.555610         33.305907           138.556176         33.305907           138.556347         33.305526           138.556347         33.305526           138.556625         33.305907           138.556176         33.305907           138.55625         33.305907           138.55625         33.30590           138.55625         33.30590           138.556176         33.30590           138.55741         33.304513           138.557817         33.304663           138.557834         33.304663           138.557609         33.304660           138.556601         33.304660           138.556601         33.304660           138.556601         33.304610           138.556601         33.304628           138.556601         33.304	138.553912	33.308729
138.554567         33.308118           138.555570         33.307800           138.555523         33.307675           138.555583         33.307675           138.555583         33.307531           138.555703         33.307391           138.555703         33.307041           138.555703         33.307041           138.555703         33.306014           138.55566         33.306014           138.556120         33.305907           138.556120         33.305526           138.55647         33.305526           138.556625         33.305309           138.55647         33.305133           138.55741         33.304992           138.557817         33.304663           138.557609         33.304663           138.55764         33.304663           138.55769         33.304660           138.55601         33.304628           138.55601         33.304628           138.556702         33.304518           138.55701         33.302695           138.55707         33.302695           138.55709         33.301739           138.55709         33.301739           138.557621         33.30167<	138.554078	33.308623
138.555052         33.307800           138.555052         33.307675           138.555283         33.307675           138.555547         33.307531           138.555703         33.307391           138.555703         33.307041           138.555956         33.306601           138.555956         33.306014           138.555956         33.305907           138.556120         33.305750           138.556625         33.305526           138.556625         33.305309           138.55741         33.305133           138.55741         33.30463           138.557817         33.304663           138.557834         33.304663           138.557609         33.304663           138.557609         33.304660           138.556601         33.304628           138.556601         33.304628           138.556702         33.304628           138.556702         33.304205           138.55701         33.302695           138.557071         33.302695           138.55709         33.301739           138.557621         33.30167           138.55783         33.300861           138.557875         33.3	138.554335	33.308335
138.555283       33.307675         138.555547       33.307531         138.555703       33.307391         138.555703       33.307391         138.555703       33.307041         138.555834       33.307041         138.555956       33.306014         138.555956       33.305907         138.556176       33.305907         138.556625       33.305526         138.556625       33.305309         138.557241       33.304526         138.557472       33.304992         138.557817       33.304663         138.557609       33.304663         138.55764       33.304663         138.55764       33.304660         138.55764       33.304663         138.557609       33.304660         138.557609       33.304660         138.557609       33.304610         138.55601       33.304610         138.556702       33.304025         138.557071       33.302695         138.55709       33.301739         138.557621       33.30167         138.557783       33.300861         138.557783       33.300556	138.554567	33.308118
138.555547       33.307531         138.555703       33.307391         138.555703       33.307391         138.555834       33.307041         138.555834       33.30601         138.555956       33.306014         138.555956       33.305907         138.556176       33.305907         138.556625       33.305526         138.556625       33.305526         138.557241       33.30452         138.557472       33.304992         138.557817       33.304663         138.557834       33.304663         138.557609       33.304660         138.55764       33.304660         138.55764       33.30468         138.55764       33.304610         138.55702       33.304628         138.55601       33.304010         138.55702       33.304010         138.55702       33.302695         138.55703       33.302695         138.55704       33.302695         138.55709       33.30167         138.55709       33.30167         138.557783       33.300861         138.557783       33.30056	138.555052	33.307800
138.555703       33.307391         138.555834       33.307041         138.555834       33.307041         138.555956       33.306014         138.555956       33.305907         138.556176       33.305907         138.556625       33.305526         138.556625       33.305309         138.556930       33.305309         138.557241       33.304733         138.557472       33.304992         138.557817       33.304663         138.55730       33.304663         138.557609       33.304663         138.557264       33.304688         138.55601       33.30425         138.55601       33.30425         138.556601       33.30425         138.55702       33.30425         138.55701       33.302695         138.557071       33.302695         138.557509       33.301367         138.557509       33.301367         138.557621       33.300861         138.557783       33.300556	138.555283	33.307675
138.555834       33.307041         138.555956       33.306601         138.555956       33.306014         138.556120       33.305907         138.556176       33.305750         138.556347       33.305750         138.556625       33.305526         138.556930       33.305309         138.557241       33.304513         138.557472       33.304992         138.557817       33.304663         138.557834       33.304663         138.557609       33.304660         138.55764       33.304660         138.55764       33.304663         138.556601       33.304610         138.556601       33.304628         138.556601       33.304518         138.55702       33.304205         138.557071       33.30200         138.557207       33.30230         138.557509       33.301715         138.557621       33.301367         138.557621       33.300861         138.557783       33.300556	138.555547	33.307531
138.555956       33.306601         138.556120       33.306014         138.556120       33.305907         138.556176       33.305907         138.556347       33.305750         138.556625       33.305526         138.556930       33.305309         138.557241       33.305133         138.557472       33.304992         138.557817       33.304663         138.557930       33.304663         138.55764       33.304663         138.55764       33.304660         138.55764       33.304648         138.55764       33.304628         138.55601       33.304518         138.556702       33.304205         138.557071       33.302695         138.557207       33.302230         138.557509       33.301739         138.557621       33.300861         138.557783       33.300556	138.555703	33.307391
138.556120       33.306014         138.556120       33.305907         138.556176       33.305907         138.556347       33.305750         138.556625       33.305526         138.556625       33.305309         138.55741       33.304992         138.557472       33.304992         138.557472       33.304663         138.557817       33.304663         138.557834       33.304660         138.557609       33.304660         138.55764       33.304660         138.557609       33.304660         138.557669       33.304628         138.556601       33.304518         138.556601       33.304205         138.557071       33.302695         138.557071       33.302695         138.557509       33.301715         138.557621       33.30167         138.557621       33.300561         138.557783       33.300561	138.555834	33.307041
138.556176       33.305907         138.556347       33.305750         138.556625       33.305526         138.556930       33.305309         138.55741       33.305133         138.557472       33.304992         138.557472       33.304992         138.557817       33.30463         138.557834       33.304663         138.557609       33.304660         138.557609       33.304660         138.557609       33.304660         138.557609       33.304610         138.556801       33.304518         138.556702       33.304205         138.55701       33.302695         138.557207       33.302230         138.557509       33.30167         138.557621       33.300861         138.557783       33.300556	138.555956	33.306601
138.556347       33.305750         138.556625       33.305526         138.556930       33.305309         138.557472       33.305133         138.557472       33.304992         138.557472       33.304773         138.557817       33.304663         138.557834       33.304663         138.557609       33.304660         138.557609       33.304660         138.557609       33.304648         138.557609       33.304610         138.556601       33.304518         138.556601       33.304518         138.556702       33.304205         138.557071       33.302695         138.557347       33.302230         138.557509       33.301739         138.557621       33.300861         138.557783       33.300556	138.556120	33.306014
138.556625       33.305526         138.556930       33.305309         138.557930       33.305133         138.557472       33.304992         138.557817       33.304773         138.557817       33.304663         138.557834       33.3046657         138.557609       33.304660         138.557264       33.304648         138.557264       33.304648         138.556869       33.304610         138.556601       33.304518         138.556702       33.304518         138.55701       33.30255         138.557071       33.302695         138.557347       33.302230         138.557509       33.301739         138.557621       33.300861         138.557783       33.300556	138.556176	33.305907
138.556930       33.305309         138.557241       33.305133         138.557241       33.304992         138.557472       33.304992         138.557817       33.304773         138.557817       33.30463         138.557834       33.304663         138.557609       33.304660         138.557609       33.304660         138.557609       33.304660         138.557609       33.304628         138.556601       33.304610         138.556601       33.304205         138.556601       33.303715         138.55702       33.302695         138.557347       33.302230         138.557509       33.301739         138.557621       33.300861         138.557783       33.300556	138.556347	33.305750
138.557241       33.305133         138.557472       33.304992         138.557817       33.304773         138.557930       33.304663         138.557930       33.304663         138.557930       33.304663         138.557834       33.304660         138.557609       33.304660         138.557609       33.304648         138.55764       33.304628         138.556601       33.304610         138.556601       33.304518         138.556601       33.304205         138.556864       33.303715         138.557071       33.302695         138.557347       33.302230         138.557509       33.301739         138.557621       33.300861         138.557783       33.300556	138.556625	33.305526
138.557472       33.304992         138.557817       33.304773         138.557930       33.304663         138.557930       33.304663         138.557834       33.304657         138.557609       33.304660         138.557264       33.304648         138.557264       33.304628         138.556609       33.304610         138.556601       33.304518         138.556601       33.304518         138.556601       33.304518         138.556601       33.304518         138.556601       33.304518         138.55664       33.303715         138.557071       33.302695         138.557509       33.301739         138.557509       33.301739         138.557621       33.300861         138.557783       33.300556	138.556930	33.305309
138.557817       33.304773         138.557930       33.304663         138.557930       33.304663         138.557834       33.304657         138.557609       33.304660         138.557264       33.304648         138.557264       33.304628         138.556869       33.304610         138.556601       33.304518         138.556601       33.304205         138.556864       33.303715         138.557071       33.302695         138.557207       33.302230         138.557621       33.301367         138.557621       33.300861         138.557875       33.300556	138.557241	33.305133
138.557930       33.304663         138.557834       33.304657         138.557609       33.304660         138.55764       33.304648         138.556869       33.304628         138.556601       33.304518         138.556601       33.304205         138.556864       33.303715         138.557207       33.302695         138.557347       33.302230         138.557621       33.301367         138.557783       33.300556	138.557472	33.304992
138.557834       33.304657         138.557609       33.304660         138.557264       33.304648         138.557264       33.304628         138.556869       33.304610         138.556601       33.304518         138.556702       33.304205         138.556864       33.303715         138.557071       33.302695         138.557207       33.302230         138.557509       33.301739         138.557621       33.300861         138.557875       33.300556	138.557817	33.304773
138.557609       33.304660         138.557264       33.304648         138.557264       33.304628         138.556869       33.304610         138.556590       33.304610         138.556601       33.304518         138.556702       33.304205         138.556864       33.303715         138.557071       33.302695         138.557207       33.302695         138.557347       33.301739         138.557621       33.301367         138.557783       33.300861         138.557875       33.300556	138.557930	33.304663
138.557264       33.304648         138.556869       33.304628         138.556590       33.304610         138.556601       33.304518         138.556702       33.304205         138.556864       33.303715         138.557071       33.302695         138.557207       33.302695         138.557509       33.301739         138.557621       33.300861         138.557783       33.300556	138.557834	33.304657
138.556869       33.304628         138.556590       33.304610         138.556601       33.304518         138.556702       33.304205         138.556864       33.303715         138.557071       33.302695         138.557207       33.302695         138.557509       33.301739         138.557621       33.301367         138.557783       33.300556	138.557609	33.304660
138.556590       33.304610         138.556601       33.304518         138.556702       33.304205         138.556864       33.303715         138.557071       33.303090         138.557207       33.302695         138.557347       33.301230         138.557621       33.301367         138.557783       33.300556	138.557264	33.304648
138.556601       33.304518         138.556702       33.304205         138.556864       33.303715         138.557071       33.303090         138.557207       33.302695         138.557347       33.302230         138.557621       33.301367         138.557783       33.300861         138.557875       33.300556	138.556869	33.304628
138.556702       33.304205         138.556864       33.303715         138.557071       33.303090         138.557207       33.302695         138.557347       33.302230         138.557509       33.301739         138.557621       33.300861         138.557875       33.300556	138.556590	33.304610
138.556864       33.303715         138.557071       33.303090         138.557207       33.302695         138.557347       33.302230         138.557509       33.301739         138.557621       33.301367         138.557783       33.300861         138.557875       33.300556	138.556601	33.304518
138.557071       33.303090         138.557207       33.302695         138.557347       33.302230         138.557509       33.301739         138.557621       33.301367         138.557783       33.300861         138.557875       33.300556	138.556702	33.304205
138.557207       33.302695         138.557347       33.302230         138.557509       33.301739         138.557621       33.301367         138.557783       33.300861         138.557875       33.300556	138.556864	33.303715
138.557347       33.302230         138.557509       33.301739         138.557621       33.301367         138.557783       33.300861         138.557875       33.300556	138.557071	33.303090
138.557509       33.301739         138.557621       33.301367         138.557783       33.300861         138.557875       33.300556	138.557207	33.302695
138.557621       33.301367         138.557783       33.300861         138.557875       33.300556	138.557347	33.302230
138.557783     33.300861       138.557875     33.300556	138.557509	33.301739
33.300556	138.557621	33.301367
	138.557783	33.300861
33.300203	138.557875	33.300556
	138.557986	33.300203

138.558183	33.299612
138.558327	33.299236
138.558375	33.299136
138.558412	33.299053
138.558470	33.298874
138.558513	33.298689
138.558557	33.298093
138.558602	33.297539
138.558661	33.296770
138.558749	33.296344
138.558956	33.295532
138.559069	33.294678
138.559172	33.294174
138.559237	33.293921
138.559381	33.293481
138.559445	33.293354
138.559583	33.292950
138.559677	33.292436
138.559733	33.291982
138.559737	33.291637
138.559748	33.291384
138.559776	33.291109
138.559858	33.290753
138.559939	33.290505
138.560002	33.290117
138.560060	33.289745
138.560125	33.289407
138.560160	33.289300
138.560164	33.289225
138.560074	33.289188
138.559657	33.289086
138.559039	33.288925
138.558586	33.288805
138.558009	33.288651
138.557510	33.288518
138.556984	33.288371
138.556222	
150.550222	33.288153

33.287866         138.55224       33.287764         138.554778       33.287597         138.554200       33.287597         138.553898       33.287528         138.553621       33.287438         138.553621       33.287337         138.55317       33.287330         138.553168       33.287330         138.552918       33.287339         138.55168       33.287339         138.55144       33.287499         138.551914       33.287512         138.55101       33.287556         138.550427       33.287566         138.549470       33.287606         138.549132       33.287928         138.549132       33.287928         138.549132       33.287981         138.54929       33.28874         138.549132       33.288074         138.549132       33.288134         138.54561       33.288395         138.545755       33.28834         138.545765       33.28834         138.545765       33.28834         138.545765       33.28814         138.545765       33.28834         138.545765       33.28834         138.545765 <td< th=""><th>Γ</th><th>[]</th></td<>	Γ	[]
33.554778       33.287764         138.554778       33.287597         138.554200       33.287528         138.553898       33.287438         138.553621       33.287438         138.553621       33.287337         138.55317       33.287330         138.553168       33.287330         138.552018       33.287339         138.552018       33.28739         138.551448       33.287499         138.551201       33.287512         138.551201       33.287556         138.554970       33.287666         138.554970       33.287666         138.554970       33.287928         138.554970       33.28874         138.548729       33.288074         138.548729       33.288074         138.54561       33.288074         138.545765       33.288134         138.545765       33.288395         138.545765       33.288314         138.545765       33.288314         138.546682       33.287758         138.546694       33.287758         138.546697       33.28778         138.546697       33.28666         138.546694       33.286476	138.555433	33.287921
33.287597         138.554200       33.287528         138.553898       33.287528         138.553621       33.287438         138.553621       33.287438         138.55317       33.287337         138.553168       33.287330         138.553168       33.287330         138.552918       33.287339         138.552918       33.28739         138.551448       33.287596         138.551944       33.287512         138.551201       33.287556         138.554970       33.287566         138.554970       33.287666         138.554970       33.287928         138.549132       33.287928         138.54970       33.288074         138.548084       33.288074         138.548084       33.288074         138.545561       33.288134         138.545651       33.288395         138.545765       33.288396         138.545765       33.288314         138.54581       33.287903         138.546682       33.28778         138.546694       33.28668         138.546597       33.28668         138.546597       33.286476         138.546694	138.555224	33.287866
33.287528         33.287528         33.8553621       33.287438         33.553621       33.287438         33.55317       33.287337         33.553168       33.287330         33.555168       33.287339         33.555168       33.287339         33.555168       33.287339         33.555168       33.287339         33.5552918       33.28739         33.555497       33.287596         33.8551201       33.287512         33.5556       33.287556         33.5556       33.287556         33.5556       33.287566         33.55407       33.287666         33.58756       33.287928         33.58792       33.287928         33.584070       33.287928         33.548729       33.287928         33.548729       33.288074         33.548752       33.28814         33.54804       33.28824         33.54561       33.288395         33.545765       33.288314         33.545765       33.28814         33.545778       33.28778         33.545697       33.28778         33.546694       33.28666         33.546767 </td <td>138.554778</td> <td>33.287764</td>	138.554778	33.287764
33.287438         138.553621       33.287431         138.553491       33.287337         138.55317       33.287337         138.553168       33.287330         138.552918       33.287339         138.552918       33.28739         138.552918       33.287296         138.552918       33.287499         138.551944       33.287512         138.551201       33.287512         138.55201       33.287566         138.55497       33.287566         138.55497       33.287606         138.55497       33.287928         138.549132       33.287928         138.54970       33.287928         138.54979       33.287928         138.54979       33.287928         138.54979       33.287928         138.54804       33.288074         138.545782       33.28814         138.545661       33.28814         138.545651       33.28836         138.545655       33.288314         138.545765       33.28818         138.545651       33.28778         138.546697       33.28778         138.546597       32.28668         138.546597       32.	138.554200	33.287597
138.553491       33.287401         138.553317       33.287337         138.553168       33.287330         138.55218       33.287339         138.55218       33.28739         138.55218       33.287296         138.552497       33.287296         138.551944       33.287499         138.551944       33.287512         138.55101       33.287512         138.550899       33.28756         138.550427       33.287606         138.549120       33.287928         138.549132       33.287981         138.549132       33.287981         138.548084       33.288074         138.548084       33.288074         138.54561       33.288395         138.54561       33.288395         138.54561       33.288395         138.54565       32.288314         138.545738       33.287578         138.546343       33.287578         138.546597       33.287578         138.546597       33.28666         138.547181       33.286476         138.547627       33.28646         138.547627       33.28546         138.54627       33.28546	138.553898	33.287528
138.55317       33.287337         138.553168       33.287330         138.553168       33.287339         138.55218       33.287339         138.552497       33.287296         138.551944       33.287499         138.551944       33.287512         138.55101       33.287512         138.550809       33.28756         138.550427       33.28756         138.549470       33.28756         138.549470       32.287866         138.549132       33.287981         138.548084       33.288074         138.548084       33.288074         138.548084       33.288074         138.54561       33.288395         138.545561       33.288395         138.545561       33.288395         138.545738       33.28814         138.54565       33.28814         138.546682       33.287578         138.546597       33.287578         138.546597       33.286476         138.54765       33.286476         138.547627       33.286476         138.547627       33.28646         138.547627       33.28546         138.548086       3.285314 <td< td=""><td>138.553621</td><td>33.287438</td></td<>	138.553621	33.287438
138.553168       33.287330         138.55218       33.287339         138.55218       33.287339         138.55218       33.287339         138.551944       33.28759         138.551944       33.287512         138.551201       33.28756         138.550899       33.28756         138.55427       33.287666         138.549470       33.287866         138.549132       33.287928         138.548729       33.287981         138.548084       33.288074         138.548084       33.288074         138.54551       33.288395         138.54551       33.288395         138.54556       33.288396         138.545765       33.28814         138.545765       33.287903         138.546692       33.28778         138.546597       33.28668         138.547181       33.286260         138.54727       33.286260         138.547627       33.28514         138.547910       33.28514         138.5478212       33.28514	138.553491	33.287401
138.552918       33.287339         138.552497       33.287296         138.551944       33.287499         138.551944       33.287512         138.551201       33.287512         138.550899       33.287566         138.55447       33.287606         138.55427       33.287666         138.549470       33.287866         138.549470       33.287928         138.549132       33.287928         138.548084       33.288074         138.545804       33.288074         138.54561       33.288284         138.545765       33.288395         138.545765       33.288396         138.545765       33.28814         138.545765       33.28814         138.545765       33.287903         138.54581       33.287578         138.546692       33.287578         138.546597       33.28668         138.547181       33.286260         138.547427       33.286260         138.547910       33.285714         138.548086       33.28514         138.548086       33.28514	138.553317	33.287337
138.552497       33.287296         138.551944       33.287499         138.551488       33.287512         138.551201       33.28756         138.550899       33.28756         138.550427       33.287666         138.549470       33.287866         138.549132       33.287986         138.549132       33.287981         138.548084       33.288074         138.548084       33.288074         138.548084       33.288074         138.548084       33.288074         138.548084       33.288074         138.548084       33.288074         138.548084       33.288074         138.54561       33.288074         138.54561       33.28806         138.545765       33.288134         138.54581       33.288168         138.546082       33.287903         138.546682       33.287578         138.546597       33.287243         138.546597       33.28666         138.547627       33.286476         138.547627       33.286144         138.547627       33.285714         138.548086       33.285714         138.548086       33.28514	138.553168	33.287330
138.551944       33.287499         138.551944       33.287512         138.551488       33.287512         138.551201       33.287556         138.550899       33.287606         138.55427       33.287606         138.549470       33.287928         138.549132       33.287928         138.549132       33.287981         138.548729       33.287981         138.548084       33.288074         138.548084       33.288074         138.54561       33.288134         138.54561       33.288134         138.545765       33.288396         138.545765       33.28814         138.545765       33.287903         138.546082       33.287903         138.546343       33.287578         138.546597       33.287578         138.546597       33.287578         138.546684       33.286476         138.547627       33.286476         138.547627       33.285476         138.547627       33.28514         138.548086       33.285714         138.548086       33.28514         138.548086       33.28514	138.552918	33.287339
138.551488       33.287512         138.551201       33.287512         138.551201       33.287556         138.550899       33.287606         138.550427       33.287666         138.549470       33.287928         138.549132       33.287928         138.548729       33.287981         138.548084       33.288074         138.548084       33.288074         138.545561       33.288395         138.545561       33.288395         138.545765       33.288396         138.545765       33.288396         138.545765       33.287903         138.546082       33.287758         138.546597       33.28778         138.546597       33.287243         138.546894       33.286868         138.547627       33.286476         138.547627       33.286476         138.547627       33.28514         138.548086       33.285714         138.548086       33.285314	138.552497	33.287296
138.551201       33.287512         138.550899       33.287556         138.550427       33.287606         138.549470       33.287866         138.549132       33.287981         138.548729       33.287981         138.548084       33.288074         138.548084       33.288074         138.545582       33.28814         138.545661       33.288395         138.545738       33.288396         138.545755       33.288314         138.545765       33.28818         138.545765       33.287903         138.546597       33.287578         138.546597       33.286260         138.54778       33.286476         138.547627       33.286476         138.547627       33.28514         138.547627       33.28514         138.548086       33.28514         138.548086       33.28514	138.551944	33.287499
138.550899       33.287556         138.550427       33.287606         138.549470       33.287866         138.549132       33.287928         138.549132       33.287981         138.548729       33.287981         138.548084       33.288074         138.548084       33.288074         138.545501       33.288284         138.545561       33.288395         138.545738       33.288396         138.545755       33.288396         138.545765       33.28814         138.54581       33.287903         138.546682       33.287578         138.546597       33.287578         138.546597       33.286476         138.547627       33.286476         138.547627       33.286144         138.547627       33.285314         138.548086       33.285314         138.548086       33.285314	138.551488	33.287512
138.550427       33.287606         138.549470       33.287866         138.549132       33.287928         138.549132       33.287928         138.548729       33.287981         138.548084       33.288074         138.548084       33.288074         138.547582       33.288134         138.545651       33.288284         138.545765       33.288395         138.545765       33.288396         138.545765       33.288314         138.545781       33.287903         138.546343       33.287578         138.546597       33.287243         138.547627       33.286476         138.547627       33.286144         138.547627       33.285946         138.547627       33.28514         138.548086       33.285714         138.548212       33.284886	138.551201	33.287512
138.549470       33.287866         138.549132       33.287928         138.549132       33.287928         138.548729       33.287981         138.548084       33.288074         138.547582       33.288134         138.545762       33.288134         138.545761       33.288284         138.545738       33.288395         138.545765       33.288396         138.545765       33.288314         138.545765       33.288168         138.545781       33.287903         138.546343       33.287578         138.546597       33.287578         138.546597       33.286468         138.547627       33.286476         138.547627       33.286144         138.547627       33.285714         138.548086       33.285314         138.548212       33.284886	138.550899	33.287556
138.549132       33.287928         138.548729       33.287981         138.548729       33.288074         138.548084       33.288074         138.547582       33.288134         138.545761       33.288284         138.545704       33.288395         138.545705       33.288396         138.545765       33.288314         138.545765       33.288168         138.54581       33.287903         138.546343       33.287578         138.546597       33.28668         138.547181       33.286476         138.547627       33.286144         138.547627       33.285946         138.548212       33.285314	138.550427	33.287606
138.548729       33.287981         138.548084       33.288074         138.547582       33.288074         138.547582       33.288134         138.546561       33.288284         138.545701       33.288395         138.545738       33.288396         138.545765       33.288314         138.545765       33.288314         138.545765       33.288168         138.546082       33.287903         138.546343       33.287578         138.546343       33.286476         138.546894       33.286476         138.547181       33.286476         138.547627       33.285946         138.547627       33.285946         138.548086       33.285714         138.548212       33.284886	138.549470	33.287866
138.548084       33.288074         138.547582       33.288134         138.547582       33.288284         138.54561       33.288395         138.545804       33.288395         138.545738       33.288396         138.545765       33.288314         138.545765       33.288168         138.545881       33.2887903         138.546082       33.287578         138.546343       33.287578         138.546597       33.286688         138.547657       33.286476         138.547181       33.286476         138.547627       33.285946         138.547910       33.285714         138.548212       33.284886	138.549132	33.287928
138.547582       33.288134         138.545561       33.288284         138.545804       33.288395         138.545705       33.288396         138.545765       33.288314         138.545765       33.288168         138.546082       33.287903         138.546343       33.287578         138.546597       33.286868         138.547427       33.286476         138.547427       33.28644         138.547910       33.285946         138.548086       33.285714         138.548212       33.285314	138.548729	33.287981
138.546561       33.288284         138.545804       33.288395         138.545738       33.288396         138.545765       33.288314         138.545881       33.288168         138.546082       33.287903         138.546343       33.287578         138.546597       33.286868         138.546894       33.286476         138.547181       33.286144         138.547627       33.285946         138.548086       33.285714         138.548212       33.284886	138.548084	33.288074
138.545804       33.288395         138.545738       33.288396         138.545765       33.288314         138.545765       33.288168         138.545881       33.287903         138.546082       33.287903         138.546082       33.287578         138.546597       33.287243         138.546894       33.286668         138.547181       33.286476         138.54727       33.286260         138.547627       33.285946         138.548086       33.285714         138.548086       33.285314         138.548212       33.284886	138.547582	33.288134
138.545738       33.288396         138.545765       33.288314         138.545765       33.288168         138.545881       33.287903         138.546082       33.287903         138.546343       33.287578         138.546597       33.287243         138.546894       33.286868         138.547181       33.286476         138.547427       33.286260         138.547627       33.285946         138.548086       33.285946         138.548086       33.28514         138.548212       33.284886	138.546561	33.288284
138.545765       33.288314         138.545765       33.288168         138.545881       33.287903         138.546082       33.287903         138.546343       33.287578         138.546597       33.287243         138.546894       33.286868         138.547181       33.286476         138.547427       33.286260         138.547627       33.286144         138.548086       33.285946         138.548086       33.28514         138.548212       33.285314	138.545804	33.288395
138.545881       33.288168         138.546082       33.287903         138.546343       33.287578         138.546597       33.287243         138.546894       33.286868         138.547181       33.286476         138.54727       33.286260         138.547627       33.286144         138.547910       33.285946         138.548086       33.285714         138.548212       33.285314         138.548232       33.284886	138.545738	33.288396
138.546082       33.287903         138.546343       33.287578         138.546597       33.287243         138.546894       33.286868         138.547181       33.286476         138.547427       33.286260         138.547627       33.286144         138.547910       33.285946         138.548086       33.285714         138.548212       33.285314         138.548232       33.284886	138.545765	33.288314
138.546343       33.287578         138.546597       33.287243         138.546894       33.286868         138.547181       33.286476         138.547427       33.286260         138.547627       33.286144         138.547910       33.285946         138.548086       33.285714         138.548212       33.285314         138.548232       33.284886	138.545881	33.288168
138.546597       33.287243         138.546894       33.286868         138.547181       33.286476         138.547427       33.286260         138.547627       33.286144         138.547910       33.285946         138.548086       33.285714         138.548212       33.285314         138.548232       33.284886	138.546082	33.287903
138.546894       33.286868         138.547181       33.286476         138.547427       33.286260         138.547627       33.286144         138.547910       33.285946         138.548086       33.285714         138.548212       33.285314         138.548232       33.284886	138.546343	33.287578
138.547181       33.286476         138.547427       33.286260         138.547627       33.286144         138.547910       33.285946         138.548086       33.285714         138.548212       33.285314         138.548232       33.284886	138.546597	33.287243
138.547427       33.286260         138.547627       33.286144         138.547910       33.285946         138.548086       33.285714         138.548212       33.285314         138.548232       33.284886	138.546894	33.286868
138.547627       33.286144         138.547910       33.285946         138.548086       33.285714         138.548212       33.285314         138.548232       33.284886	138.547181	33.286476
138.547910       33.285946         138.548086       33.285714         138.548212       33.285314         138.548232       33.284886	138.547427	33.286260
138.548086       33.285714         138.548212       33.285314         138.548232       33.284886	138.547627	33.286144
138.548212     33.285314       138.548232     33.284886	138.547910	33.285946
33.284886	138.548086	33.285714
	138.548212	33.285314
33.284835	138.548232	33.284886
	138.548213	33.284835

138.548138         33.284794           138.547907         33.284816           138.54707         33.284837           138.54707         33.284898           138.54707         33.28498           138.54518         33.284998           138.545518         33.284968           138.545512         33.284969           138.54556         33.284669           138.543725         33.284669           138.543725         33.284664           138.54305         33.284664           138.54305         33.284664           138.542781         3.284480           138.54283         33.284401           138.542577         3.284424           138.542567         3.284354           138.542571         3.284354           138.542571         3.284050           138.542433         3.284050           138.542571         3.283513           138.542609         3.282321           138.54255         3.282155           138.542609         3.282321           138.542855         3.282422           138.542855         3.282182           138.542855         3.282182           138.542855         3.282422 </th <th></th> <th></th>		
138.547907         33.284816           138.547638         33.284837           138.547638         33.284898           138.547207         33.284988           138.545162         33.284968           138.545162         33.284969           138.545162         33.28469           138.54556         33.284640           138.543725         33.284640           138.543725         33.284664           138.543725         33.284664           138.543725         33.284664           138.543725         33.284664           138.543781         33.284588           138.542781         33.284450           138.542597         33.284424           138.542571         33.284401           138.542567         33.28450           138.542571         33.28450           138.542609         33.283513           138.542609         33.283513           138.542609         33.281513           138.542824         33.282128           138.542855         33.281583           138.542855         33.281583           138.542860         33.281583           138.542860         33.281583           138.542860         3	138.548216	33.284798
138.547638         33.284837           138.547638         33.284898           138.547207         33.284988           138.545162         33.284968           138.545162         33.284969           138.545162         33.28469           138.545162         33.28460           138.54556         33.284640           138.543725         33.284647           138.543725         33.284664           138.543725         33.284664           138.543781         33.284460           138.542781         33.284461           138.542597         33.284424           138.542597         33.284424           138.542571         33.28454           138.542571         33.284050           138.54260         33.283513           138.542609         33.283513           138.542609         33.281513           138.542824         33.282128           138.542855         33.281893           138.542855         33.281893           138.542860         33.281583           138.542860         33.28193           138.542860         33.28101           138.542860         33.280060           138.543188         33.2	138.548138	33.284794
138.547207         33.284898           138.54207         33.28498           138.54518         33.284968           138.545512         33.284969           138.545162         33.284969           138.545162         33.284669           138.54556         33.284669           138.54356         33.284664           138.54356         33.284664           138.54311         33.284588           138.54257         33.284460           138.542571         33.28442           138.542567         33.28442           138.542571         33.284354           138.542567         33.28401           138.542571         33.284050           138.542571         33.284050           138.542571         33.284050           138.542433         33.284050           138.542433         33.284050           138.542433         33.284050           138.542433         33.284050           138.542433         33.284050           138.542433         33.284050           138.542433         33.281301           138.542427         33.283513           138.542609         33.281301           138.542855         33.28193	138.547907	33.284816
138.546518       33.284948         138.545972       33.284968         138.545162       33.284969         138.545162       33.284969         138.545162       33.284640         138.54356       33.284640         138.54356       33.284647         138.54356       33.284664         138.54305       33.284664         138.543111       33.284588         138.542781       33.284424         138.542597       33.284424         138.542567       33.284424         138.542567       33.28451         138.542571       33.28401         138.542571       33.284050         138.54233       33.284050         138.542433       33.284050         138.542433       33.284050         138.542427       33.283513         138.542427       33.283513         138.542609       33.28121         138.542824       33.282755         138.542855       33.28128         138.542855       33.28128         138.542859       33.28193         138.542860       33.281301         138.542860       33.281301         138.542860       33.281301	138.547638	33.284837
138.545972       33.284968         138.545162       33.284969         138.545162       33.284869         138.54356       33.284640         138.543725       33.284647         138.543725       33.284647         138.543725       33.284647         138.543725       33.284647         138.543725       33.284647         138.543705       33.284664         138.543705       33.284664         138.54371       33.284480         138.542597       33.284480         138.542571       33.284354         138.542571       33.284050         138.542571       33.284050         138.542571       33.284050         138.542609       33.283513         138.542609       33.28211         138.542609       33.28212         138.542855       33.281583         138.542855       33.281893         138.542863       33.281583         138.542860       33.28101         138.542860       33.280974         138.543188       33.280060         138.543188       33.280078         138.543188       33.28016         138.544453       33.28012	138.547207	33.284898
138.545162       33.284969         138.545162       33.284969         138.54356       33.284640         138.543725       33.284640         138.543725       33.284647         138.543725       33.284647         138.543725       33.284647         138.543725       33.284647         138.543705       33.284644         138.543705       33.284664         138.543705       33.284640         138.542781       33.284480         138.542597       33.284424         138.542567       33.284354         138.542571       33.284050         138.542571       33.284050         138.542571       33.284050         138.542609       33.283513         138.542609       33.28211         138.542609       33.282755         138.542824       33.282422         138.542855       33.281893         138.542855       33.281983         138.542863       33.281981         138.542860       33.281981         138.542860       33.280974         138.542877       33.280078         138.543188       33.280060         138.543188       33.280060 <t< td=""><td>138.546518</td><td>33.284948</td></t<>	138.546518	33.284948
138.544556       33.284869         138.543725       33.284640         138.543586       33.284647         138.543586       33.284664         138.543405       33.284664         138.543111       33.284588         138.542781       33.284480         138.542597       33.284424         138.542597       33.284424         138.542567       33.28454         138.542567       33.28454         138.542571       33.28460         138.542571       33.28460         138.54260       33.283513         138.542609       33.283513         138.542609       33.28211         138.54280       33.28211         138.54280       33.281583         138.54285       33.28128         138.54285       33.28128         138.542860       33.281583         138.542860       33.281583         138.542860       33.28014         138.542860       33.280060         138.542861       33.280078         138.542861       33.28016         138.544453       33.28016         138.544453       33.28012         138.544453       33.28012         138	138.545972	33.284968
138.543725       33.284640         138.543586       33.284647         138.543586       33.284664         138.543405       33.284664         138.543111       33.284588         138.542781       33.284480         138.542597       33.284424         138.542597       33.284424         138.542567       33.284424         138.542567       33.28454         138.542571       33.28454         138.54233       33.284050         138.542433       33.284050         138.542433       33.283513         138.542609       33.283513         138.542609       33.283211         138.542609       33.28215         138.542855       33.281583         138.542855       33.28128         138.542855       33.281583         138.542855       33.281583         138.542860       33.281583         138.542860       33.28014         138.542877       33.280078         138.542877       33.280078         138.543188       33.28016         138.54451       33.28016         138.544651       33.280124         138.544783       33.280124	138.545162	33.284969
138.543586       33.284647         138.543405       33.284664         138.543111       33.284588         138.542781       33.284480         138.542597       33.284424         138.542597       33.284424         138.542567       33.28454         138.542567       33.28401         138.542567       33.284050         138.542433       33.284050         138.54234       33.284050         138.542433       33.284050         138.542433       33.283513         138.542427       33.283513         138.542609       33.28131         138.542809       33.282755         138.542855       33.28128         138.542855       33.28128         138.542863       33.281583         138.542860       33.281583         138.542860       33.28101         138.542860       33.280974         138.542861       33.280060         138.542877       33.280078         138.543188       33.28016         138.544783       33.280124         138.544783       33.280124         138.544783       33.280146         138.544783       33.280179   <	138.544556	33.284869
138.543405       33.284664         138.543111       33.284588         138.542781       33.284588         138.542781       33.284480         138.542597       33.284424         138.542597       33.284401         138.542567       33.284354         138.542567       33.284354         138.542571       33.284050         138.542334       33.284050         138.542334       33.28360         138.542433       33.283860         138.542427       33.283513         138.542609       33.283211         138.542609       33.282755         138.542824       33.282422         138.542855       33.281583         138.542859       33.281583         138.542860       33.281583         138.542860       33.281583         138.542860       33.281583         138.542860       33.280974         138.542861       33.280060         138.542877       33.280060         138.54453       33.28016         138.544651       33.280124         138.544783       33.280132         138.54489       33.280146         138.544783       33.280179 <td>138.543725</td> <td>33.284640</td>	138.543725	33.284640
138.543111       33.284588         138.542781       33.284480         138.542781       33.284480         138.542597       33.284424         138.542543       33.284401         138.542567       33.284354         138.542571       33.284050         138.542334       33.284050         138.542334       33.28360         138.542334       33.283513         138.542427       33.283513         138.542609       33.28211         138.542609       33.282755         138.542855       33.282128         138.542855       33.28128         138.542859       33.281583         138.542860       33.281301         138.542860       33.280974         138.543098       33.280060         138.543188       33.280060         138.54453       33.280116         138.544453       33.280124         138.54489       33.280124         138.54489       33.280132	138.543586	33.284647
138.542781       33.284480         138.542597       33.284424         138.542597       33.284424         138.542543       33.284401         138.542567       33.284354         138.542567       33.284261         138.542571       33.284261         138.54233       33.284050         138.542334       33.283860         138.542334       33.283860         138.542427       33.283513         138.542609       33.283211         138.542609       33.282755         138.542824       33.282755         138.542855       33.281893         138.542859       33.281893         138.542860       33.281893         138.542860       33.280124         138.543098       33.280060         138.543188       33.280078         138.544453       33.280124         138.544783       33.280124         138.544889       33.280146         138.544889       33.280179	138.543405	33.284664
138.542597       33.284424         138.542597       33.284401         138.542543       33.284401         138.542567       33.284354         138.542567       33.284261         138.542433       33.284050         138.542334       33.283860         138.542433       33.283860         138.542427       33.283513         138.542609       33.283211         138.542809       33.282755         138.542824       33.282755         138.542859       33.28128         138.542859       33.28193         138.542863       33.28193         138.542860       33.28101         138.542860       33.280974         138.542860       33.280074         138.543188       33.280060         138.544453       33.280178         138.544451       33.280124         138.544889       33.280146         138.544889       33.280179	138.543111	33.284588
138.542543       33.284401         138.542567       33.284354         138.542567       33.284354         138.542571       33.284050         138.542334       33.28360         138.542334       33.283513         138.542427       33.283513         138.542609       33.283211         138.542609       33.282755         138.542824       33.282422         138.542855       33.282128         138.542859       33.281893         138.542860       33.281583         138.542860       33.281301         138.542860       33.280074         138.542877       33.280060         138.543098       33.280060         138.543188       33.280078         138.544453       33.280116         138.544783       33.280124         138.544889       33.280146         138.544889       33.280146	138.542781	33.284480
138.542567       33.284354         138.542571       33.284354         138.542571       33.284050         138.542433       33.283860         138.542334       33.283860         138.542427       33.283513         138.542609       33.283211         138.542609       33.282755         138.542797       33.282422         138.542854       33.282422         138.542855       33.282128         138.542859       33.281583         138.542860       33.281583         138.542860       33.281583         138.542860       33.28074         138.542877       33.280060         138.543098       33.280060         138.543777       33.280078         138.54453       33.280116         138.54453       33.280124         138.544783       33.280124         138.544889       33.280146         138.544889       33.280179	138.542597	33.284424
138.542571       33.284261         138.542433       33.284050         138.542433       33.283860         138.542334       33.283513         138.542427       33.283513         138.542609       33.283211         138.542609       33.282755         138.542824       33.282755         138.542855       33.282128         138.542859       33.28128         138.542863       33.281583         138.542860       33.281583         138.542860       33.281583         138.542860       33.280974         138.542860       33.280060         138.543098       33.280060         138.543188       33.280060         138.544453       33.28016         138.544453       33.280124         138.54489       33.280132         138.544889       33.280146	138.542543	33.284401
138.542433       33.284050         138.542334       33.283860         138.542334       33.283860         138.542427       33.283513         138.542609       33.283211         138.542609       33.282755         138.542824       33.282422         138.542855       33.282128         138.542859       33.281893         138.542863       33.281893         138.542860       33.281301         138.542860       33.280974         138.542860       33.280974         138.543098       33.280060         138.543188       33.280060         138.544453       33.280116         138.544783       33.280124         138.544889       33.280179	138.542567	33.284354
138.542334       33.283860         138.542427       33.283513         138.542609       33.283211         138.542609       33.282755         138.542797       33.282755         138.542824       33.282422         138.542855       33.282128         138.542859       33.281893         138.542863       33.281583         138.542860       33.281583         138.542860       33.280974         138.542877       33.280974         138.543098       33.280060         138.543188       33.280060         138.54453       33.280178         138.544651       33.280124         138.544783       33.280179	138.542571	33.284261
138.542427       33.283513         138.542609       33.283211         138.542797       33.282755         138.542824       33.282422         138.542855       33.282128         138.542859       33.281893         138.542863       33.281583         138.542860       33.281583         138.542860       33.281301         138.542860       33.280974         138.543098       33.280060         138.543188       33.280060         138.54453       33.280179         138.544783       33.280146         138.54489       33.280179	138.542433	33.284050
138.542609       33.283211         138.542609       33.282755         138.542824       33.282755         138.542855       33.282128         138.542859       33.281893         138.542863       33.281583         138.542860       33.281583         138.542860       33.281583         138.542860       33.280974         138.542877       33.280974         138.543098       33.280060         138.543188       33.280060         138.543188       33.280116         138.544453       33.280124         138.544783       33.280132         138.54489       33.280179	138.542334	33.283860
138.542797       33.282755         138.542824       33.282422         138.542855       33.282128         138.542859       33.281893         138.542863       33.281583         138.542860       33.281583         138.542877       33.280974         138.543098       33.280974         138.543188       33.280060         138.544453       33.280078         138.544453       33.280116         138.544783       33.280132         138.544899       33.280179	138.542427	33.283513
138.542824       33.282422         138.542855       33.282128         138.542859       33.281893         138.542863       33.281583         138.542860       33.281583         138.542860       33.281301         138.542877       33.280974         138.543098       33.280451         138.543188       33.280060         138.543188       33.280078         138.544453       33.280116         138.544651       33.280124         138.544783       33.280146         138.54489       33.280179	138.542609	33.283211
138.542855       33.282128         138.542859       33.281893         138.542863       33.281583         138.542860       33.281301         138.542877       33.280974         138.543098       33.280974         138.543188       33.280060         138.543188       33.280060         138.543777       33.280078         138.544453       33.280116         138.544651       33.280124         138.544783       33.280132         138.544889       33.280146         138.545026       33.280179	138.542797	33.282755
138.542859       33.281893         138.542863       33.281583         138.542860       33.281301         138.542877       33.280974         138.543098       33.280451         138.543188       33.280060         138.543777       33.280078         138.54453       33.280178         138.544651       33.280124         138.544783       33.280146         138.544889       33.280179	138.542824	33.282422
138.542863       33.281583         138.542860       33.281301         138.542877       33.280974         138.543098       33.280451         138.543188       33.280060         138.543777       33.280078         138.544453       33.280116         138.544651       33.280124         138.544783       33.280132         138.544889       33.280179	138.542855	33.282128
138.542860       33.281301         138.542877       33.280974         138.543098       33.280451         138.543188       33.280060         138.543188       33.280078         138.54453       33.280078         138.544651       33.280116         138.544783       33.280132         138.544889       33.280146         138.545026       33.280179	138.542859	33.281893
138.542877       33.280974         138.543098       33.280451         138.543188       33.280060         138.543777       33.280078         138.544453       33.280178         138.544651       33.280124         138.544783       33.280132         138.544889       33.280146         138.545026       33.280179	138.542863	33.281583
138.543098       33.280451         138.543188       33.280060         138.543777       33.280078         138.544453       33.280178         138.544651       33.280124         138.544783       33.280132         138.544889       33.280146         138.545026       33.280179	138.542860	33.281301
138.543188       33.280060         138.543777       33.280078         138.544453       33.280116         138.544651       33.280124         138.544783       33.280132         138.544889       33.280146         138.545026       33.280179	138.542877	33.280974
138.543777       33.280078         138.544453       33.280116         138.544651       33.280124         138.544783       33.280132         138.544889       33.280146         138.545026       33.280179	138.543098	33.280451
138.544453       33.280116         138.544651       33.280124         138.544783       33.280132         138.544889       33.280146         138.545026       33.280179	138.543188	33.280060
138.544651       33.280124         138.544783       33.280132         138.544889       33.280146         138.545026       33.280179	138.543777	33.280078
138.544783       33.280132         138.544889       33.280146         138.545026       33.280179	138.544453	33.280116
138.544889     33.280146       138.545026     33.280179	138.544651	33.280124
138.545026 33.280179	138.544783	33.280132
	138.544889	33.280146
	138.545026	33.280179
	138.545173	33.280222

138.545383       33.280297         138.545425       33.280373         138.545425       33.280373         138.545425       33.280447         138.545425       33.280528         138.545404       33.280528         138.545404       33.280625         138.545407       33.280706         138.545400       33.280676         138.545400       33.280676         138.545602       33.280622         138.54505       33.280568         138.545011       33.280558         138.546162       33.280549         138.546162       33.280549         138.546162       33.280549         138.54664       33.28054         138.546644       33.28054         138.546604       33.280470         138.546728       33.28048         138.546872       33.28046         138.54755       33.28046         138.54755       33.280467         138.54755       33.280467         138.54755       33.280467         138.54755       33.280467         138.54755       33.280467         138.54755       33.280467         138.547510       33.27962		1
138.545425         33.280331           138.545425         33.280373           138.545425         33.28047           138.545425         33.280528           138.545404         33.280625           138.545407         33.280766           138.545400         33.280676           138.545400         33.280676           138.545400         33.280676           138.545602         33.280622           138.545602         33.280568           138.545601         33.280568           138.545602         33.280521           138.546011         33.280534           138.546162         33.280521           138.5466281         33.280521           138.546604         33.280494           138.546604         33.280470           138.546604         33.280470           138.546728         33.28046           138.54672         33.280470           138.54672         33.280470           138.54672         33.280470           138.54672         33.280470           138.54672         33.280470           138.547129         33.28046           138.54755         33.28046           138.5477129         33.28	138.545307	33.280263
33.280373           33.8545425         33.28047           138.545425         33.280528           138.545404         33.280625           138.545407         33.28076           138.545400         33.280676           138.545400         33.280676           138.545400         33.280676           138.545602         33.280622           138.545602         33.280568           138.545601         33.280568           138.545612         33.280549           138.546162         33.280534           138.5466281         33.280521           138.5466497         33.280494           138.546604         33.280470           138.546604         33.280470           138.546604         33.280470           138.546728         33.280470           138.54672         33.280470           138.546604         33.280470           138.54672         33.280470           138.54672         33.280470           138.54672         33.280470           138.54672         33.280470           138.547129         33.28046           138.547318         33.28046           138.547129         33.28046	138.545383	33.280297
138.545425       33.28047         138.545418       33.280528         138.545404       33.280625         138.545407       33.280676         138.545400       33.280676         138.545400       33.280676         138.545400       33.280676         138.54502       33.280648         138.54502       33.280622         138.54501       33.280596         138.545011       33.280558         138.546162       33.280534         138.546162       33.280534         138.546281       33.280494         138.546641       33.280494         138.546644       33.280494         138.546642       33.280494         138.546728       33.280494         138.546728       33.280494         138.54672       33.280494         138.54672       33.280494         138.54672       33.280494         138.54672       33.280494         138.54672       33.28046         138.547129       33.28046         138.547129       33.28046         138.547810       33.279862         138.547810       33.279862         138.547875       33.279814         <	138.545425	33.280331
138.545418       33.280528         138.545404       33.280625         138.545407       33.280706         138.545400       33.280676         138.545402       33.280676         138.54502       33.280622         138.545705       33.280596         138.545011       33.280568         138.54512       33.280549         138.54562       33.280549         138.546162       33.280534         138.54664       33.28051         138.54664       33.280494         138.54664       33.280494         138.54664       33.280494         138.54664       33.280494         138.546728       33.280470         138.546728       33.280470         138.546728       33.280470         138.54672       33.280470         138.54672       33.280470         138.54672       33.280470         138.54672       33.280470         138.54672       33.280470         138.547129       33.28046         138.547129       33.28046         138.547129       33.28046         138.547810       33.279769         138.547875       33.279769         13	138.545439	33.280373
138.545404       33.280625         138.545407       33.280676         138.545400       33.280676         138.545602       33.280676         138.545602       33.280622         138.545705       33.280568         138.545851       33.280568         138.546011       33.280568         138.546162       33.280549         138.546162       33.280549         138.546162       33.280541         138.546641       33.280541         138.546644       33.280470         138.546644       33.280470         138.5466728       33.280470         138.5466728       33.280387         138.546728       33.28046         138.54750       33.280260         138.547129       33.280260         138.54755       33.280089         138.54775       33.279862         138.547970       33.279769         138.547970       33.279634         138.548041       33.279526         138.54805       33.279407         138.548041       33.279526         138.548041       33.279526         138.548041       33.279526         138.548104       33.279526 <tr< td=""><td>138.545425</td><td>33.280447</td></tr<>	138.545425	33.280447
138.545407         33.280706           138.545490         33.280676           138.545602         33.280648           138.545602         33.280622           138.545705         33.280596           138.545705         33.280596           138.545851         33.280596           138.54502         33.280596           138.545011         33.280549           138.546162         33.280549           138.546162         33.28054           138.546162         33.28054           138.546162         33.28054           138.546162         33.28054           138.546162         33.28054           138.546281         33.28054           138.546380         33.28054           138.546497         33.280494           138.546604         33.280470           138.546672         33.280387           138.546872         33.280346           138.546872         33.280346           138.547129         33.280040           138.547810         33.279862           138.547970         33.27962           138.547970         33.279634           138.548041         33.279526           138.548041         33.279	138.545418	33.280528
138.545490       33.280676         138.545602       33.280648         138.545705       33.280622         138.545705       33.280596         138.545851       33.280596         138.545011       33.280568         138.546011       33.280549         138.546162       33.280534         138.546162       33.280534         138.546380       33.280521         138.546497       33.280494         138.546604       33.280470         138.546604       33.280470         138.546728       33.280387         138.54672       33.280387         138.547129       33.280260         138.547129       33.280260         138.54718       33.280089         138.547810       33.279862         138.547875       33.279862         138.547970       33.279634         138.548041       33.279526         138.548041       33.279526         138.54805       33.279407         138.548104       33.27953         138.548104       33.27893         138.548114       33.27893         138.548137       33.278632         138.548114       33.278931	138.545404	33.280625
138.545602       33.280648         138.545705       33.280622         138.545705       33.280596         138.545851       33.280596         138.546011       33.280568         138.546162       33.280534         138.546162       33.280534         138.546162       33.280534         138.546380       33.280521         138.546497       33.280494         138.546604       33.280470         138.546604       33.280470         138.546728       33.28048         138.546872       33.280387         138.546969       33.280260         138.547129       33.280089         138.547818       33.280089         138.547810       33.279862         138.547875       33.27969         138.547928       33.279769         138.548041       33.279526         138.548041       33.279526         138.54805       33.279407         138.54814       33.27893         138.54814       33.27893         138.54814       33.27893         138.54814       33.27893         138.548137       33.278632	138.545407	33.280706
138.545705       33.280622         138.545851       33.280596         138.545011       33.280568         138.546011       33.280549         138.546162       33.280549         138.546281       33.280534         138.546380       33.280521         138.546497       33.280494         138.54664       33.280470         138.54664       33.280438         138.546672       33.280387         138.546699       33.280387         138.546969       33.280387         138.547129       33.280046         138.547318       33.280089         138.547810       33.279862         138.547970       33.279769         138.547970       33.279769         138.547970       33.279634         138.548041       33.279526         138.548041       33.279526         138.548104       33.279523         138.548137       33.278893         138.548137       33.278899         138.548137       33.278811         138.548137       33.278632	138.545490	33.280676
138.545851       33.280596         138.545011       33.280568         138.546011       33.280568         138.546162       33.280534         138.546281       33.280534         138.546380       33.280521         138.546497       33.280494         138.546604       33.280470         138.546604       33.280387         138.546672       33.280387         138.546699       33.280346         138.547129       33.280040         138.547318       33.280089         138.547455       33.280089         138.547875       33.279862         138.547928       33.279769         138.547970       33.279634         138.547970       33.279526         138.548041       33.279526         138.54804       33.279526         138.548104       33.279253         138.548137       33.278899         138.548137       33.278899         138.548137       33.278811         138.548261       3.278632	138.545602	33.280648
138.546011       33.280568         138.546162       33.280549         138.546162       33.280534         138.546281       33.280534         138.546380       33.280521         138.546497       33.280494         138.546604       33.280470         138.5466728       33.280438         138.546872       33.280387         138.546969       33.280387         138.547129       33.280046         138.547129       33.280020         138.547318       33.280089         138.547855       33.280089         138.547850       33.279862         138.547928       33.279769         138.54790       33.279712         138.54804       33.279526         138.54805       33.279526         138.548065       33.279526         138.548065       33.279526         138.548104       33.279523         138.548104       33.27993         138.548171       33.278899         138.548171       33.278811         138.548261       33.278632	138.545705	33.280622
138.546162       33.280549         138.546281       33.280534         138.546281       33.280521         138.546380       33.280494         138.546497       33.280494         138.546604       33.280470         138.546672       33.280438         138.546728       33.280438         138.546872       33.280387         138.546969       33.280346         138.547129       33.280260         138.547318       33.280167         138.547455       33.280089         138.547810       33.279862         138.547875       33.279862         138.547928       33.279769         138.54790       33.279634         138.548041       33.279526         138.548041       33.279526         138.548083       33.279526         138.548104       33.279526         138.548104       33.279526         138.548104       33.27993         138.548171       33.278811         138.548171       33.278632	138.545851	33.280596
138.546281       33.280534         138.546380       33.280521         138.546380       33.280494         138.546497       33.280494         138.546604       33.280470         138.546728       33.280438         138.546728       33.280387         138.546729       33.280387         138.546969       33.280346         138.547129       33.280260         138.547318       33.280167         138.547455       33.280089         138.547810       33.279862         138.547928       33.279769         138.547970       33.279634         138.548004       33.279256         138.548041       33.279253         138.548041       33.279253         138.548104       33.279253         138.548104       33.279253         138.548114       33.27893         138.548171       33.278811         138.548171       33.278632	138.546011	33.280568
138.546380       33.280521         138.546380       33.280494         138.546604       33.280470         138.546604       33.280438         138.546728       33.280387         138.54672       33.280387         138.546969       33.280346         138.547129       33.280260         138.547318       33.280167         138.547455       33.280089         138.547810       33.279862         138.547855       33.279862         138.547928       33.279769         138.547970       33.279769         138.548004       33.279634         138.548004       33.279526         138.548065       33.279253         138.548065       33.279253         138.548104       33.279253         138.548104       33.278993         138.54817       33.278899         138.548171       33.278632	138.546162	33.280549
138.546497       33.280494         138.546604       33.280470         138.546604       33.280470         138.546728       33.280438         138.54672       33.280387         138.546969       33.280346         138.547129       33.280260         138.547318       33.280167         138.547318       33.280089         138.547855       33.280089         138.547855       33.279862         138.547875       33.279862         138.547928       33.279769         138.547970       33.279769         138.548004       33.279526         138.548004       33.279526         138.54805       33.279253         138.548065       33.279253         138.548104       33.27893         138.548114       33.278993         138.548171       33.278632	138.546281	33.280534
138.546604       33.280470         138.546728       33.280438         138.54672       33.280387         138.546969       33.280346         138.547129       33.280260         138.547129       33.280260         138.547318       33.280089         138.547455       33.280089         138.547810       33.279862         138.547928       33.279769         138.547970       33.279769         138.548004       33.279634         138.548065       33.279407         138.548065       33.279253         138.548114       33.27993         138.548114       33.278899         138.548171       33.278632	138.546380	33.280521
138.546728       33.280438         138.54672       33.280387         138.546872       33.280387         138.546969       33.280346         138.547129       33.280260         138.547318       33.280167         138.547318       33.280089         138.547455       33.280089         138.547810       33.279862         138.547810       33.279862         138.547875       33.279769         138.547970       33.279769         138.548004       33.279634         138.548004       33.279526         138.548065       33.279407         138.548083       33.279253         138.548104       33.27993         138.548114       33.278993         138.548171       33.278632	138.546497	33.280494
138.546872       33.280387         138.546969       33.280346         138.547129       33.280260         138.547318       33.280167         138.547318       33.280089         138.547455       33.280089         138.547810       33.279862         138.547855       33.279862         138.547875       33.279769         138.547970       33.279634         138.548004       33.279526         138.548065       33.279407         138.548083       33.279253         138.548104       33.27993         138.548114       33.278993         138.548171       33.278632	138.546604	33.280470
138.546969       33.280346         138.547129       33.280260         138.547318       33.280167         138.547318       33.280089         138.547455       33.279862         138.547810       33.279862         138.547875       33.279862         138.547875       33.279769         138.547970       33.279769         138.548004       33.279634         138.548041       33.279526         138.548065       33.279407         138.548083       33.279253         138.548104       33.2799253         138.548114       33.278899         138.548171       33.278811         138.548261       33.278632	138.546728	33.280438
138.547129       33.280260         138.547318       33.280167         138.547455       33.280089         138.547810       33.279862         138.547875       33.279862         138.547875       33.279814         138.547928       33.279769         138.547970       33.279634         138.548004       33.279526         138.548065       33.279407         138.548065       33.279253         138.548104       33.27993         138.548114       33.278993         138.548171       33.278811         138.548261       33.278632	138.546872	33.280387
138.547318       33.280167         138.547318       33.280089         138.547455       33.279862         138.547810       33.279862         138.547875       33.279814         138.547928       33.279769         138.547970       33.279634         138.548004       33.279634         138.548041       33.279526         138.548065       33.279407         138.548083       33.279253         138.548104       33.27993         138.54814       33.278899         138.548171       33.278811         138.548261       33.278632	138.546969	33.280346
138.547455       33.280089         138.547810       33.279862         138.547875       33.279862         138.547875       33.279814         138.547928       33.279769         138.547970       33.279769         138.548004       33.279634         138.548041       33.279526         138.548065       33.279407         138.548083       33.279253         138.548104       33.2799112         138.548104       33.278993         138.548137       33.278899         138.548171       33.278632	138.547129	33.280260
138.547810       33.279862         138.547875       33.279814         138.547928       33.279769         138.547970       33.279634         138.548004       33.279634         138.548041       33.279526         138.548065       33.279407         138.548083       33.279253         138.548104       33.2799112         138.548114       33.278993         138.548171       33.278811         138.548261       33.278632	138.547318	33.280167
138.547875       33.279814         138.547928       33.279769         138.547970       33.279712         138.548004       33.279634         138.548041       33.279526         138.548065       33.279407         138.548083       33.279253         138.548104       33.278993         138.548171       33.278899         138.548171       33.278632	138.547455	33.280089
138.547928       33.279769         138.547970       33.279712         138.548004       33.279634         138.548041       33.279526         138.548065       33.279407         138.548083       33.279253         138.548104       33.279253         138.548104       33.2799112         138.548114       33.278899         138.548137       33.278899         138.548171       33.278811         138.548261       33.278632	138.547810	33.279862
138.547970       33.279712         138.548004       33.279634         138.548041       33.279526         138.548065       33.279407         138.548083       33.279253         138.548104       33.2799112         138.548114       33.278993         138.548171       33.278899         138.548261       33.278632	138.547875	33.279814
138.548004       33.279634         138.548041       33.279526         138.548065       33.279407         138.548083       33.279253         138.548104       33.279112         138.548104       33.278993         138.548137       33.278899         138.548171       33.278811         138.548261       33.278632	138.547928	33.279769
138.548041       33.279526         138.548065       33.279407         138.548083       33.279253         138.548104       33.279112         138.548114       33.278993         138.548137       33.278899         138.548171       33.278811         138.548261       33.278632	138.547970	33.279712
138.548065       33.279407         138.548083       33.279253         138.548104       33.279112         138.548114       33.278993         138.548137       33.278899         138.548171       33.278811         138.548261       33.278632	138.548004	33.279634
138.548083       33.279253         138.548104       33.279112         138.548114       33.278993         138.548137       33.278899         138.548171       33.278811         138.548261       33.278632	138.548041	33.279526
138.548104     33.279112       138.548114     33.278993       138.548137     33.278899       138.548171     33.278811       138.548261     33.278632	138.548065	33.279407
138.548114       33.278993         138.548137       33.278899         138.548171       33.278811         138.548261       33.278632	138.548083	33.279253
138.548137       33.278899         138.548171       33.278811         138.548261       33.278632	138.548104	33.279112
138.548171     33.278811       138.548261     33.278632	138.548114	33.278993
33.278632	138.548137	33.278899
	138.548171	33.278811
33.278488	138.548261	33.278632
	138.548348	33.278488

138.548439	33.278358
138.548543	33.278230
138.548936	33.277767
138.549238	33.277455
138.549286	33.277437
138.549398	33.277454
138.549757	33.277709
138.550187	33.277973
138.550946	33.278493
138.551132	33.278576
138.551480	33.278754
138.551779	33.278778
138.552080	33.278959
138.552108	33.279487
138.552455	33.279679
138.552319	33.279646
138.552204	33.279625
138.552117	33.279615
138.559458	33.281264

(b) the land that lies between 2 lines parallel to and 10.06 metres either side of a line commencing at the point of intersection of the southern boundary of Section 399, Hundred of Belalie (being an eastern boundary of Neindorf Road) with Latitude 33.277392° South; then generally easterly and southerly traversing the southern portion of Section 399, Hundred of Belalie to the point of intersection of the southern boundary of Section 399 (being a northern boundary of Neindorf Road) with Longitude 138.570157° East, in straight lines through the following coordinate points—

Longitude East	Latitude South
138.560115	33.277392
138.561147	33.277237
138.561216	33.277217
138.561270	33.277191
138.561424	33.277061
138.561524	33.276967
138.561586	33.276921
138.561704	33.276854
138.561900	33.276747
138.562290	33.276525
138.562426	33.276454
138.562588	33.276389

33.276278
33.276261
33.276253
33.276246
33.276243
33.276243
33.276256
33.276278
33.276322
33.276374
33.276438
33.276481
33.276501
33.276498
33.276503
33.276520
33.276551
33.276578
33.276587
33.276583
33.276557
33.276510
33.276489
33.276486
33.276501
33.276518
33.276567
33.276636
33.276751
33.276874
33.276965
33.277045
33.277116
33.277144
33.277151
33.277131
33.277078
33.277010

138.569301	33.276946
138.569491	33.276873
138.569663	33.276800
138.569792	33.276767
138.569913	33.276757
138.570038	33.276765
138.570154	33.276916
138.570144	33.276998
138.570145	33.277070
138.570145	33.277154
138.570150	33.277248
138.570157	33.277361

(c) the land that lies between 2 lines parallel to and 10.06 metres either side of a line commencing at the point of intersection of the southern boundary of Section 399, Hundred of Belalie (being a northern boundary of Neindorf Road) with Longitude 138.570157° East; then generally northerly, westerly, northerly, westerly, northerly, westerly, south westerly, westerly and southerly traversing Sections 399 and 285 Hundred of Belalie to the point in Section 285 with Longitude 138.535304° East and Latitude 33.300556° South, in straight lines through the following coordinate points—

Longitude East	Latitude South	
138.570157	33.277361	
138.570154	33.277339	
138.570154	33.277306	
138.570152	33.277277	
138.570143	33.277083	
138.570153	33.276918	
138.570165	33.276901	
138.570145	33.276890	
138.570122	33.276872	
138.570097	33.276840	
138.570076	33.276806	
138.569935	33.276597	
138.569807	33.276446	
138.569682	33.276256	
138.569651	33.276205	
138.569485	33.276077	
138.569378	33.276085	
138.568969	33.276150	
138.568442	33.276213	

138.561430       33.272739         138.561102       33.272684         138.560992       33.272666         138.560563       33.272606         138.560258       33.272618         138.559975       33.272658		
138.567397       33.276022         138.567208       33.275806         138.567112       33.275806         138.567071       33.275583         138.567027       33.275846         138.566949       33.275540         138.566779       33.27561         138.566639       33.275046         138.566639       33.274681         138.566291       33.274625         138.566172       33.274625         138.56610       33.27488         138.566530       33.27488         138.5665930       33.27488         138.566510       33.27488         138.565748       33.273988         138.565717       33.27398         138.56570       33.272872         138.565717       33.272534         138.56511       33.272534         138.56512       33.272534         138.56514       33.27253         138.565194       33.27253         138.56534       33.27253         138.56334       33.272753         138.56334       33.272753         138.56334       33.272753         138.56334       33.272786         138.56300       33.272786         138.	138.567864	33.276178
138.567208         33.275806           138.567112         33.275665           138.567071         33.275583           138.567027         33.275583           138.566949         33.275540           138.566779         33.27561           138.566639         33.275046           138.566639         33.275046           138.566639         33.274681           138.566639         33.274625           138.56610         33.274510           138.56610         33.27488           138.56634         33.274218           138.565930         33.273988           138.565748         33.273988           138.565717         33.273816           138.56570         33.272872           138.565717         33.272534           138.56511         33.272534           138.56512         33.272534           138.56513         33.27253           138.56533         33.27253           138.56534         33.27253           138.56334         33.272753           138.56334         33.272753           138.56334         33.27276           138.56334         33.272786           138.563139         33.272862	138.567554	33.276132
138.567112         33.275665           138.567071         33.27583           138.567071         33.27583           138.567027         33.275466           138.566949         33.275261           138.56679         33.275168           138.56639         33.274681           138.566291         33.274681           138.56612         33.27461           138.56612         33.274625           138.56610         33.27488           138.56610         33.27488           138.56511         32.273988           138.565748         33.27390           138.565717         33.2723217           138.565611         33.2723217           138.565611         33.272534           138.56513         32.27253           138.56514         33.27253           138.565194         33.27253           138.565194         33.27253           138.56354         33.272753           138.56354         33.272753           138.56354         33.272786           138.56354         33.272786           138.56350         33.272862           138.561102         33.272862           138.561102         33.27266     <	138.567397	33.276022
138.567071         33.275583           138.567027         33.275486           138.566949         33.275340           138.566878         33.275261           138.566879         33.275168           138.56639         33.275481           138.56639         33.274681           138.566291         33.274681           138.56612         33.27481           138.56610         33.27488           138.56610         33.27488           138.56531         33.27386           138.565851         33.273816           138.565748         33.272872           138.565611         33.272872           138.565611         33.272872           138.565611         33.27253           138.565194         33.27253           138.56534         33.272872           138.56534         33.272753           138.56534         33.272876           138.56354         33.272876           138.56354         33.272876           138.56354         33.272876           138.56354         33.272876           138.56354         33.272862           138.56354         33.272862           138.561102         33.272862	138.567208	33.275806
138.567027         33.275486           138.566949         33.275340           138.566878         33.275261           138.566779         33.275168           138.566639         33.275461           138.566639         33.275461           138.566639         33.275461           138.566252         33.274625           138.566172         33.274625           138.56610         33.27488           138.56634         33.27418           138.565930         32.273988           138.565748         33.27540           138.565717         33.272317           138.565717         33.272872           138.565611         33.272534           138.565194         3.27253           138.56534         3.272753           138.564568         3.272876           138.563534         3.272876           138.563534         3.272862           138.56180         3.272799           138.56192         3.272862           138.56193         3.272862           138.56180         3.272862           138.56180         3.272862           138.56192         3.272666           138.56102         3.272666 <td>138.567112</td> <td>33.275665</td>	138.567112	33.275665
138.566949         33.275340           138.566878         33.275261           138.566779         33.275168           138.566639         33.275046           138.566639         33.275461           138.56622         33.274681           138.566172         33.274625           138.566172         33.274625           138.56610         33.27488           138.566110         33.27488           138.56534         33.273816           138.565748         33.273816           138.565717         33.272872           138.565717         33.272632           138.565611         33.272534           138.56514         33.27253           138.565194         33.27253           138.56534         33.272872           138.56534         33.272876           138.563534         33.272876           138.563534         33.272862           138.56180         33.272799           138.56192         33.272862           138.56130         33.272864           138.561430         33.272864           138.56102         33.272666           138.560563         33.272666           138.560563         3.272666 <td>138.567071</td> <td>33.275583</td>	138.567071	33.275583
138.566878         33.275261           138.566679         33.275168           138.566639         33.275046           138.566639         33.274681           138.566252         33.274625           138.566172         33.274388           138.566034         33.274388           138.566034         33.273988           138.565930         33.273988           138.56551         33.273988           138.565748         33.272872           138.565717         33.272872           138.565670         33.272872           138.565611         33.272534           138.5655194         33.27253           138.565543         33.27253           138.565544         33.27253           138.565534         33.27253           138.565545         33.27253           138.565542         33.272753           138.563534         33.272876           138.56180         33.272862           138.56180         33.272799           138.561430         33.272664           138.561430         33.272666           138.560102         33.272666           138.560102         33.272666           138.560992         33.2	138.567027	33.275486
138.566779         33.275168           138.566639         33.275046           138.5666291         33.274681           138.566252         33.274625           138.566172         33.274388           138.56610         33.27488           138.566034         33.274218           138.565930         33.273988           138.565930         33.273988           138.565748         33.273490           138.565717         33.27217           138.565670         33.272632           138.565611         33.272632           138.565433         33.272534           138.565433         33.27253           138.565433         33.27253           138.565433         33.27253           138.565434         33.27253           138.565435         33.27253           138.565436         33.27253           138.565436         33.27253           138.565194         33.272818           138.56354         33.272862           138.561430         33.272862           138.561430         33.272799           138.561430         33.272666           138.560563         33.272666           138.560563         33.2726	138.566949	33.275340
138.566639       33.275046         138.566291       33.274681         138.566252       33.274625         138.566172       33.274510         138.56610       33.274388         138.566034       33.274388         138.565930       33.273988         138.565930       33.273988         138.565748       33.273816         138.565717       33.273217         138.565670       33.272872         138.565611       33.272632         138.565543       33.272534         138.565194       33.27253         138.56354       33.272876         138.56354       33.272876         138.56354       33.272876         138.56354       33.272885         138.56354       33.272885         138.56430       33.272799         138.561102       33.27279         138.561102       33.272862         138.561102       33.272862         138.561102       33.272684         138.560363       33.272666         138.560363       33.272666         138.560563       33.272684         138.560563       33.272618	138.566878	33.275261
138.566291       33.274681         138.566252       33.274625         138.566172       33.274510         138.566172       33.274510         138.56610       33.274388         138.566034       33.274218         138.565930       33.273988         138.565930       33.273988         138.565748       33.273490         138.565717       33.273217         138.565670       33.272872         138.565611       33.272632         138.5655433       33.272534         138.565194       33.272533         138.56534       33.272673         138.56354       33.272876         138.56354       33.272876         138.56359       33.272885         138.563500       33.272885         138.561102       33.272799         138.561430       33.272799         138.561102       33.272684         138.560563       33.272666         138.560563       33.272618         138.560563       33.272618	138.566779	33.275168
138.566252       33.274625         138.566172       33.274510         138.566172       33.274510         138.566172       33.274510         138.566110       33.274388         138.565030       33.273988         138.565930       33.273988         138.565930       33.273988         138.565748       33.273490         138.565748       33.273217         138.56570       33.272872         138.565611       33.272632         138.565194       33.272534         138.565194       33.272673         138.564568       33.272673         138.563534       33.272818         138.56359       33.272876         138.56350       33.272885         138.56180       33.272799         138.561430       33.272739         138.561430       33.272664         138.560563       33.272606         138.560563       33.272618         138.560563       33.272658	138.566639	33.275046
138.566172       33.274510         138.566110       33.274388         138.566034       33.274218         138.565930       33.273988         138.565930       33.273988         138.565551       33.273816         138.565748       33.273217         138.565717       33.273217         138.565670       33.272872         138.565611       33.272632         138.565194       33.272534         138.565194       33.27253         138.565194       33.272673         138.564568       33.272673         138.563534       33.272818         138.56359       33.272876         138.56180       33.272799         138.561430       33.272739         138.561430       33.272739         138.560563       33.272666         138.560563       33.272606         138.560563       33.272618         138.560258       33.272618	138.566291	33.274681
138.566110       33.274388         138.566034       33.274218         138.566034       33.273988         138.565930       33.273988         138.565551       33.273816         138.565748       33.273490         138.565717       33.272872         138.565670       33.272872         138.565611       33.272632         138.5655433       33.272534         138.565194       33.27253         138.564568       33.272673         138.564568       33.272753         138.563534       33.272818         138.563050       33.272876         138.56180       33.272739         138.561430       33.272739         138.561430       33.272739         138.560563       33.272666         138.560563       33.272606         138.560563       33.272618	138.566252	33.274625
138.566034       33.274218         138.565930       33.273988         138.565930       33.273988         138.565511       33.273816         138.565748       33.273490         138.565717       33.273217         138.565670       33.272872         138.565671       33.272632         138.565611       33.272534         138.565194       33.272553         138.564568       33.272673         138.56334       33.272876         138.563159       33.272876         138.563050       33.272885         138.56180       33.272799         138.561430       33.272739         138.561430       33.272684         138.560563       33.272666         138.560563       33.272618         138.560563       33.272618	138.566172	33.274510
138.565930       33.273988         138.565930       33.273988         138.565851       33.273816         138.565748       33.273490         138.565717       33.273217         138.565670       33.272872         138.565670       33.272632         138.565611       33.272632         138.565194       33.272534         138.565194       33.272553         138.564568       33.272673         138.56334       33.272753         138.563159       33.272876         138.563050       33.272885         138.56180       33.272799         138.561430       33.272739         138.561430       33.272684         138.560563       33.272666         138.560563       33.272618         138.560563       33.272618	138.566110	33.274388
138.565851       33.273816         138.565748       33.273490         138.565717       33.273217         138.565670       33.272872         138.565670       33.272632         138.565611       33.272632         138.565194       33.272534         138.564568       33.272673         138.564568       33.272673         138.563534       33.272876         138.563159       33.272876         138.562362       33.272876         138.56159       33.272885         138.56180       33.272739         138.561430       33.272739         138.560563       33.272666         138.560563       33.272666         138.560563       33.272666         138.560563       33.272668	138.566034	33.274218
138.565748       33.273490         138.565717       33.273217         138.565670       33.272872         138.565611       33.272632         138.565514       33.272534         138.565194       33.272573         138.564568       33.272673         138.563534       33.272876         138.563159       33.272876         138.563050       33.272885         138.56180       33.272799         138.561430       33.272739         138.560563       33.272666         138.560563       33.272606         138.560563       33.272618	138.565930	33.273988
138.565717       33.273217         138.565670       33.272872         138.565611       33.272632         138.565433       33.272534         138.565194       33.272553         138.564568       33.272673         138.563939       33.272753         138.563534       33.272876         138.563050       33.272885         138.562362       33.272885         138.561430       33.272799         138.561430       33.272739         138.560563       33.272666         138.560563       33.272606         138.560563       33.272618         138.560258       33.272658	138.565851	33.273816
138.565670       33.272872         138.565611       33.272632         138.565433       33.272534         138.565194       33.272553         138.564568       33.272673         138.563939       33.272753         138.563534       33.272818         138.563159       33.272885         138.563050       33.272885         138.562362       33.272799         138.561430       33.272739         138.56102       33.272666         138.560563       33.272606         138.560563       33.272618         138.569975       33.272658	138.565748	33.273490
138.565611       33.272632         138.565433       33.272534         138.565194       33.272553         138.564568       33.272673         138.563939       33.272753         138.563534       33.272818         138.563159       33.272876         138.563050       33.272885         138.562362       33.272862         138.561430       33.272739         138.560563       33.272684         138.560563       33.272606         138.560563       33.272618         138.569975       33.272658	138.565717	33.273217
138.565433       33.272534         138.565194       33.272553         138.564568       33.272673         138.563939       33.272753         138.563534       33.272818         138.563159       33.272876         138.563050       33.272885         138.562362       33.272862         138.561880       33.272799         138.561430       33.272684         138.560563       33.272666         138.560563       33.272606         138.560563       33.272618         138.559975       33.272658	138.565670	33.272872
138.565194       33.272553         138.564568       33.272673         138.563939       33.272753         138.563534       33.272818         138.563159       33.272876         138.563050       33.272885         138.562362       33.272862         138.561880       33.272799         138.561430       33.272684         138.560992       33.272666         138.560563       33.272606         138.560258       33.272618         138.559975       33.272658	138.565611	33.272632
138.564568       33.272673         138.563939       33.272753         138.563939       33.272818         138.563159       33.272876         138.563050       33.272885         138.562362       33.272862         138.561880       33.272799         138.561430       33.272684         138.560992       33.272666         138.560563       33.272606         138.560258       33.272618         138.559975       33.272658	138.565433	33.272534
138.563939       33.272753         138.563534       33.272818         138.56359       33.272876         138.563050       33.272885         138.562362       33.272862         138.561880       33.272799         138.561430       33.272684         138.560992       33.272666         138.560563       33.272666         138.560258       33.272618         138.559975       33.272658	138.565194	33.272553
138.563534       33.272818         138.563159       33.272876         138.563050       33.272885         138.562362       33.272862         138.561880       33.272799         138.561430       33.272684         138.560992       33.272666         138.560563       33.272606         138.560258       33.272618         138.559975       33.272658	138.564568	33.272673
138.563159       33.272876         138.563050       33.272885         138.562362       33.272862         138.561880       33.272799         138.561430       33.272739         138.561102       33.272684         138.560992       33.272666         138.560563       33.272606         138.560258       33.272618         138.559975       33.272658	138.563939	33.272753
138.563050       33.272885         138.562362       33.272862         138.561880       33.272799         138.561430       33.272739         138.561102       33.272684         138.560992       33.272666         138.560563       33.272606         138.560258       33.272618         138.559975       33.272658	138.563534	33.272818
138.562362       33.272862         138.561880       33.272799         138.561430       33.272739         138.561102       33.272684         138.560992       33.272666         138.560563       33.272606         138.560258       33.272618         138.559975       33.272658	138.563159	33.272876
138.561880       33.272799         138.561430       33.272739         138.561102       33.272684         138.560992       33.272666         138.560563       33.272606         138.560258       33.272618         138.559975       33.272658	138.563050	33.272885
138.561430       33.272739         138.561102       33.272684         138.560992       33.272666         138.560563       33.272606         138.560258       33.272618         138.559975       33.272658	138.562362	33.272862
138.561102       33.272684         138.560992       33.272666         138.560563       33.272606         138.560258       33.272618         138.559975       33.272658	138.561880	33.272799
138.560992       33.272666         138.560563       33.272606         138.560258       33.272618         138.559975       33.272658	138.561430	33.272739
138.560563       33.272606         138.560258       33.272618         138.559975       33.272658	138.561102	33.272684
138.560258     33.272618       138.559975     33.272658	138.560992	33.272666
138.559975 33.272658	138.560563	33.272606
	138.560258	33.272618
33.272618	138.559975	33.272658
	138.559691	33.272618

33.272645
33.272787
33.272980
33.273032
33.273140
33.273152
33.273212
33.273359
33.273427
33.273429
33.273435
33.273280
33.273008
33.272951
33.273011
33.273113
33.273229
33.273340
33.273312
33.273292
33.273288
33.273293
33.273234
33.273147
33.272805
33.272283
33.271777
33.271562
33.270895
33.270362
33.269682
33.269607
33.269239
33.268910
33.268881
33.268740
33.268471
33.267958

138.551411       33.267471         138.55150       33.266836         138.55150       33.266744         138.55167       33.266143         138.551679       33.26503         138.551840       33.26503         138.551985       33.26503         138.551985       33.26503         138.552027       33.26546         138.55220       33.265405         138.55232       33.265401         138.552314       33.265380         138.552354       33.264654         138.552067       33.264654         138.551609       33.264654         138.551609       33.263789         138.551609       33.263789         138.55165       33.263606         138.55165       33.263606         138.551002       33.263606         138.55002       33.263508         138.550033       33.263508         138.550047       33.263508         138.550047       33.263508         138.550047       33.263508         138.550047       33.263508         138.550047       33.263508         138.5501       33.263501         138.5501       33.263501         13		
138.551550       33.266836         138.551567       33.266744         138.551567       33.266143         138.551679       33.26503         138.551840       33.26503         138.551985       33.26503         138.551985       33.26546         138.552027       33.265405         138.552232       33.265401         138.552324       33.265401         138.552354       33.26544         138.552067       33.264654         138.551965       33.264153         138.551675       33.26370         138.551609       33.26370         138.551307       33.263662         138.551307       33.263662         138.550033       33.263508         138.550047       33.263568         138.550047       33.263508         138.55931       33.263501         138.549531       33.26351         138.549531       33.263414         138.54900       33.263414         138.549157       33.263414         138.549157       33.263414         138.549157       33.263414         138.54900       33.263414         138.549157       33.263414	138.551388	33.267728
138.551567       33.266744         138.551567       33.265143         138.551679       33.265787         138.551985       33.265603         138.552027       33.26546         138.552210       33.265405         138.55232       33.265401         138.55232       33.265401         138.55232       33.265401         138.55232       33.265401         138.552354       33.265264         138.552067       33.264654         138.551675       33.264654         138.551675       33.26476         138.551609       33.26370         138.551609       33.263671         138.551002       33.263662         138.551002       33.263606         138.550033       33.263568         138.550047       33.263568         138.550047       33.263568         138.549531       33.263501         138.549531       33.263414         138.549157       33.263414         138.549157       33.263414         138.549157       33.263414         138.549157       33.263414         138.549157       33.263414         138.548900       33.263414	138.551411	33.267471
138.551679       33.266143         138.551840       33.265787         138.551985       33.265603         138.552027       33.26546         138.552210       33.265405         138.552210       33.265405         138.552210       33.265405         138.552314       33.265264         138.552354       33.264654         138.55208       33.264654         138.552067       33.264268         138.55165       33.26370         138.55165       33.263789         138.55165       33.263671         138.551002       33.263662         138.551002       33.263662         138.550033       33.263568         138.550073       33.263568         138.550073       33.263568         138.549511       33.263568         138.549511       33.26351         138.549200       33.263414         138.549157       33.263414         138.54903       33.263414         138.549157       33.263414         138.549063       33.263414         138.549063       33.263414         138.54963       33.263404         138.54963       33.263507	138.551550	33.266836
138.551840       33.265787         138.551985       33.265603         138.552027       33.26546         138.552027       33.265405         138.55210       33.265405         138.55222       33.265401         138.55234       33.265264         138.552354       33.264654         138.552067       33.264654         138.55165       33.264654         138.55165       33.26370         138.55165       33.26370         138.55165       33.26360         138.55102       33.26360         138.55102       33.26360         138.55002       33.26360         138.55002       33.26360         138.550033       33.26368         138.55002       33.26368         138.550033       32.26368         138.550047       33.263568         138.549017       33.263568         138.549531       32.263501         138.549531       32.263501         138.549157       33.263414         138.549063       32.63414         138.54963       32.63414         138.54963       32.63414         138.54963       32.63414         138.54963	138.551567	33.266744
138.551985       33.265603         138.552027       33.265546         138.552210       33.265405         138.552220       33.265401         138.552321       33.265380         138.552322       33.265264         138.552354       33.265264         138.552087       33.264554         138.552087       33.264554         138.552087       33.264554         138.552067       33.26454         138.55165       33.264578         138.55165       33.263789         138.55165       33.263662         138.551009       33.263662         138.551002       33.263662         138.55002       33.263662         138.550033       33.263506         138.550047       33.263568         138.550047       33.263501         138.54900       33.263501         138.549157       33.263501         138.549200       33.263414         138.54903       33.263414         138.54903       33.263414         138.549063       33.263414         138.54890       33.263414         138.54890       33.263414         138.548678       33.263404	138.551679	33.266143
138.552027       33.265546         138.552210       33.265405         138.552232       33.265401         138.552314       33.265264         138.552308       33.26454         138.552308       33.264654         138.552067       33.264654         138.552067       33.264654         138.551065       33.264789         138.55165       33.263789         138.551609       33.263662         138.551307       33.263662         138.551002       33.263662         138.55033       33.263662         138.550033       33.263668         138.550047       33.263568         138.550047       33.263568         138.54900       33.263501         138.549107       33.263501         138.549200       33.263414         138.549157       33.263414         138.54903       33.263414         138.54903       33.263414         138.54890       33.263414         138.54890       33.263414         138.54890       33.263414         138.548678       33.263404         138.548678       33.263404         138.548678       33.263404	138.551840	33.265787
138.552210       33.265405         138.552232       33.265401         138.552314       33.265380         138.552354       33.265264         138.552308       33.264654         138.552067       33.264654         138.551965       33.264153         138.551965       33.263870         138.551675       33.26370         138.551609       33.263662         138.551002       33.263662         138.551002       33.263606         138.550073       33.263508         138.550073       33.263568         138.550047       33.263568         138.550047       33.263568         138.549511       33.263501         138.549531       33.263501         138.549157       33.263414         138.549100       33.263414         138.549063       33.263414         138.549063       33.263414         138.548678       33.263404         138.548791       33.263404         138.547943       33.263507         138.547791       33.263507         138.547634       33.263577	138.551985	33.265603
138.552232       33.265401         138.552314       33.265380         138.552354       33.265264         138.552308       33.264654         138.552067       33.264654         138.551965       33.264153         138.551965       33.263870         138.551675       33.263870         138.551609       33.263671         138.551365       33.263662         138.551002       33.263606         138.550073       33.263568         138.550073       33.263568         138.550073       33.263566         138.550073       33.263566         138.550073       33.263566         138.550073       33.263566         138.549777       33.263566         138.549777       33.263501         138.549157       33.263501         138.549157       33.263414         138.549100       33.263414         138.549100       33.263414         138.549200       33.263414         138.549100       33.263414         138.549100       33.263414         138.549100       33.263414         138.548678       33.263404         138.547943       33.263404	138.552027	33.265546
138.552314       33.265380         138.552354       33.265264         138.552308       33.264654         138.552067       33.264654         138.551965       33.264153         138.551965       33.263870         138.551609       33.263789         138.551609       33.263662         138.551002       33.263662         138.551002       33.263606         138.550033       33.263568         138.550073       33.263568         138.550047       33.263566         138.550047       33.263568         138.550047       33.263566         138.54990       33.263564         138.549100       33.263414         138.549100       33.263414         138.549063       33.263414         138.549100       33.263414         138.548678       33.263404         138.54874       33.263507         138.547943       33.263507         138.547943       33.263545         138.547634       33.263545	138.552210	33.265405
138.552354       33.265264         138.552308       33.264654         138.552067       33.264268         138.551965       33.264153         138.551965       33.263870         138.551609       33.263671         138.551307       33.263662         138.551002       33.263606         138.551002       33.263606         138.550033       33.263568         138.550073       33.263568         138.550047       33.263566         138.550047       33.263501         138.549900       33.263501         138.5499100       33.263414         138.549100       33.263414         138.549100       33.263414         138.549100       33.263414         138.549100       33.263414         138.549100       33.263414         138.549203       33.263414         138.549100       33.263414         138.549203       33.263414         138.549100       33.263414         138.549100       33.263414         138.54924       33.263414         138.549763       33.263414         138.547943       33.263507         138.547634       33.263507	138.552232	33.265401
138.552308       33.264654         138.552067       33.264268         138.551965       33.264153         138.551675       33.263870         138.551609       33.263789         138.551307       33.263662         138.551002       33.263662         138.551002       33.263606         138.550333       33.263506         138.550073       33.263568         138.54900       33.263566         138.550073       33.263568         138.549777       33.263568         138.54951       33.263501         138.549531       33.263414         138.549100       33.263414         138.549063       33.263414         138.548900       33.263414         138.548900       33.263414         138.54890       33.263414         138.54890       33.263414         138.54878       33.263404         138.547913       33.263507         138.547943       33.263507         138.547634       33.263577	138.552314	33.265380
138.552067       33.264268         138.551965       33.264153         138.551965       33.263870         138.551609       33.263789         138.551365       33.263662         138.551002       33.263662         138.551002       33.263606         138.55002       33.263606         138.55002       33.263666         138.550033       33.263568         138.550047       33.263568         138.549777       33.263566         138.549777       33.263501         138.549531       33.263501         138.549157       33.263414         138.54900       33.263414         138.549063       33.263414         138.54978       33.263404         138.548678       33.263507         138.54791       33.263507         138.547634       33.263545	138.552354	33.265264
138.551965       33.264153         138.551965       33.263870         138.551609       33.263789         138.551365       33.263671         138.551307       33.263662         138.551002       33.263630         138.551002       33.263666         138.55033       33.263566         138.550073       33.263568         138.550047       33.263566         138.549777       33.263568         138.549777       33.263501         138.549531       33.263501         138.549100       33.263414         138.549100       33.263414         138.548678       33.263404         138.548254       33.263404         138.547943       33.263507         138.547791       33.263507         138.547634       33.263545	138.552308	33.264654
138.551675       33.263870         138.551609       33.263789         138.551609       33.263671         138.551307       33.263662         138.551002       33.263606         138.550490       33.263506         138.550333       33.263502         138.550047       33.263568         138.550047       33.263566         138.550047       33.263566         138.550047       33.263566         138.549777       33.263501         138.549531       33.263414         138.549100       33.263414         138.549100       33.263414         138.54963       33.263404         138.548254       33.263476         138.547913       33.263507         138.54791       33.263507         138.547634       33.263577	138.552067	33.264268
138.551609       33.263789         138.551609       33.263789         138.551365       33.263671         138.551307       33.263662         138.551002       33.263606         138.550490       33.263592         138.550333       33.263568         138.550073       33.263566         138.550047       33.263566         138.549777       33.263501         138.549531       33.263501         138.549100       33.263414         138.549100       33.263414         138.549063       33.263414         138.54890       33.263414         138.548254       33.263404         138.547943       33.263507         138.547634       33.263577	138.551965	33.264153
138.551365       33.263671         138.551307       33.263662         138.551002       33.263606         138.550490       33.263606         138.550333       33.263592         138.550073       33.263568         138.550047       33.263566         138.550047       33.263566         138.549777       33.263538         138.549777       33.263501         138.549200       33.263418         138.549157       33.263414         138.549100       33.263414         138.549063       33.263414         138.548890       33.263414         138.548678       33.263404         138.547943       33.263476         138.547943       33.263507         138.547634       33.263545         138.54764       33.263577	138.551675	33.263870
138.551307       33.263662         138.551002       33.263630         138.551002       33.263606         138.550490       33.263592         138.550333       33.263568         138.550073       33.263566         138.550047       33.263566         138.549777       33.263538         138.549777       33.263501         138.549200       33.263418         138.549157       33.263414         138.549063       33.263414         138.549063       33.263414         138.548678       33.263404         138.548254       33.263404         138.547943       33.263507         138.547634       33.263577	138.551609	33.263789
138.551002       33.263630         138.550490       33.263606         138.550333       33.263592         138.550073       33.263568         138.550073       33.263566         138.550047       33.263538         138.549777       33.263501         138.549531       33.263501         138.549200       33.263414         138.549157       33.263414         138.549063       33.263414         138.548678       33.263404         138.548678       33.263404         138.547943       33.263507         138.547943       33.263507         138.547634       33.263577	138.551365	33.263671
138.550490       33.263606         138.550333       33.263592         138.550073       33.263568         138.550047       33.263566         138.549777       33.263538         138.549531       33.263501         138.549200       33.263418         138.549157       33.263414         138.549063       33.263414         138.548678       33.263414         138.548678       33.263404         138.547943       33.263476         138.547791       33.263507         138.547634       33.263577	138.551307	33.263662
138.550333       33.263592         138.550073       33.263568         138.550047       33.263566         138.549777       33.263538         138.549531       33.263501         138.549531       33.263414         138.549157       33.263414         138.54900       33.263414         138.549063       33.263414         138.548890       33.263414         138.548678       33.263404         138.548254       33.263476         138.547943       33.263507         138.547634       33.263577	138.551002	33.263630
138.550073       33.263568         138.550047       33.263566         138.549777       33.263538         138.549531       33.263501         138.549200       33.263428         138.549100       33.263414         138.549063       33.263414         138.548890       33.263414         138.548890       33.263414         138.548890       33.263414         138.548678       33.263404         138.548254       33.263476         138.547943       33.263507         138.547634       33.263545         138.547469       33.263577	138.550490	33.263606
138.550047       33.263566         138.549777       33.263538         138.549777       33.263501         138.549531       33.263501         138.549200       33.263428         138.549100       33.263414         138.549063       33.263414         138.549063       33.263414         138.548678       33.263414         138.548678       33.263404         138.548254       33.263404         138.547943       33.263476         138.547943       33.263507         138.547634       33.263545         138.547469       33.263577	138.550333	33.263592
138.549777       33.263538         138.549531       33.263501         138.549200       33.263428         138.549157       33.263414         138.549100       33.263419         138.549063       33.263414         138.54800       33.263414         138.548678       33.263414         138.548678       33.263404         138.547943       33.263476         138.547791       33.263507         138.547634       33.263545         138.547469       33.263577	138.550073	33.263568
138.549531       33.263501         138.549200       33.263428         138.549157       33.263414         138.549100       33.263419         138.549063       33.263414         138.548890       33.263411         138.548678       33.263404         138.548254       33.263476         138.547943       33.263507         138.547634       33.263545         138.547469       33.263577	138.550047	33.263566
138.549200       33.263428         138.549157       33.263414         138.549100       33.263419         138.549063       33.263414         138.548890       33.263411         138.548678       33.263404         138.548254       33.263476         138.547943       33.263507         138.547634       33.263545         138.547634       33.263577	138.549777	33.263538
138.549157       33.263414         138.549100       33.263419         138.549063       33.263414         138.548890       33.263411         138.548678       33.263404         138.548254       33.263476         138.547943       33.263480         138.547634       33.263507         138.547634       33.263545         138.547469       33.263577	138.549531	33.263501
138.549100       33.263419         138.549063       33.263414         138.548890       33.263411         138.548678       33.263404         138.548254       33.263476         138.547943       33.263480         138.547634       33.263507         138.547634       33.263545         138.547469       33.263577	138.549200	33.263428
138.549063       33.263414         138.548890       33.263411         138.548678       33.263404         138.548254       33.263476         138.547943       33.263480         138.547791       33.263507         138.547634       33.263545         138.547649       33.263577	138.549157	33.263414
138.548890       33.263411         138.548678       33.263404         138.548254       33.263476         138.547943       33.263480         138.547791       33.263507         138.547634       33.263545         138.547469       33.263577	138.549100	33.263419
138.548678       33.263404         138.548254       33.263476         138.547943       33.263480         138.547791       33.263507         138.547634       33.263545         138.547469       33.263577	138.549063	33.263414
138.548254       33.263476         138.547943       33.263480         138.547791       33.263507         138.547634       33.263545         138.547469       33.263577	138.548890	33.263411
138.547943       33.263480         138.547791       33.263507         138.547634       33.263545         138.547469       33.263577	138.548678	33.263404
138.547791       33.263507         138.547634       33.263545         138.547469       33.263577	138.548254	33.263476
138.547634     33.263545       138.547469     33.263577	138.547943	33.263480
33.263577	138.547791	33.263507
	138.547634	33.263545
33.263609	138.547469	33.263577
	138.547309	33.263609

138.547049       33.263660         138.546874       33.263749         138.546843       33.264071         138.546811       33.264153         138.546711       33.264245         138.546727       33.264534         138.546568       33.264925         138.546349       33.265410         138.546076       33.265787         138.545688       33.266159         138.545510       33.266355
138.546843       33.264071         138.546811       33.264153         138.546771       33.264245         138.546727       33.264534         138.546568       33.264925         138.546349       33.265410         138.546076       33.265787         138.545688       33.266159
138.546811       33.264153         138.546771       33.264245         138.546727       33.264534         138.546568       33.264925         138.546349       33.265410         138.546076       33.265787         138.545688       33.266159
138.546771       33.264245         138.546727       33.264534         138.546568       33.264925         138.546349       33.265410         138.546076       33.265787         138.545688       33.266159
138.546727       33.264534         138.546568       33.264925         138.546349       33.265410         138.546076       33.265787         138.545688       33.266159
138.546568       33.264925         138.546349       33.265410         138.546076       33.265787         138.545688       33.266159
138.546349       33.265410         138.546076       33.265787         138.545688       33.266159
138.546076     33.265787       138.545688     33.266159
138.545688 33.266159
33.266355
33.266538
33.266914
33.266997
33.267561
138.544567 33.267873
138.544357 33.268120
33.268457
138.544006 33.268520
33.268999
138.543016 33.269377
33.269778
138.542071 33.270144
33.270913
138.541888 33.270446
138.541761 33.270745
33.270931
33.270923
138.541641 33.270986
138.541640 33.270989
33.271099
33.271139
33.271178
33.271244
33.271325
33.271596
33.271804
33.271942

138.541142	33.272224
138.541100	33.272351
138.541090	33.272376
138.541086	33.272429
138.541044	33.272612
138.540858	33.272748
138.540714	33.272721
138.540474	33.272662
138.539970	33.272626
138.539553	33.272568
138.539116	33.272499
138.538682	33.272539
138.538447	33.272621
138.538109	33.272705
138.537893	33.272735
138.537702	33.272737
138.537573	33.272750
138.537326	33.272731
138.537103	33.272687
138.536824	33.272566
138.536751	33.272533
138.536438	33.272501
138.536293	33.272551
138.536156	33.272614
138.535654	33.272896
138.535365	33.273055
138.535180	33.273296
138.535083	33.273528
138.534907	33.273730
138.534733	33.273831
138.534671	33.273887
138.534601	33.274082
138.534547	33.274264
138.534528	33.274396
138.534523	33.274465
138.534502	33.274738
138.534499	33.274928
138.534465	33.275144

138.534533       33.275225         138.534564       33.275266         138.534545       33.275620         138.534478       33.275735         138.534470       33.276071         138.534470       33.276130         138.534482       33.276130         138.534482       33.276130         138.534482       33.276130         138.534411       33.276569         138.534234       33.277016         138.534099       33.277567         138.5334041       33.277567         138.53388       33.278013         138.533746       33.278097         138.533678       33.278354         138.533678       33.278445         138.533674       33.278961         138.533662       33.279591         138.533644       33.280460         138.533645       33.280451         138.533645       33.280451         138.533644       33.281251         138.533644       33.281460         138.533644       33.281460         138.533644       33.281460         138.533658       33.281451         138.533658       33.281451
138.53455       33.275440         138.534478       33.275620         138.534477       33.275735         138.534470       33.276071         138.534470       33.276130         138.534482       33.276256         138.534502       33.276569         138.53409       33.277381         138.534099       33.277381         138.534041       33.277567         138.53388       33.278013         138.533746       33.278354         138.533746       33.278354         138.533678       33.278961         138.533662       33.279280         138.533662       33.279982         138.533644       33.280460         138.533645       33.280451         138.533642       33.281460         138.533644       33.281251         138.533642       33.281460         138.533644       33.281460         138.533644       33.281460         138.533644       33.281460         138.533645       33.281460         138.533645       33.281460         138.533645       33.281460         138.533645       33.281460         138.533645       33.281460
138.534478       33.275620         138.534478       33.275735         138.534497       33.275735         138.534470       33.276071         138.534482       33.276130         138.534482       33.276569         138.534502       33.277016         138.534234       33.277016         138.534099       33.277381         138.534041       33.278013         138.533888       33.278013         138.533888       33.278013         138.533716       33.278354         138.533713       33.278445         138.533678       33.278961         138.533674       33.279280         138.533650       33.279982         138.533647       33.280460         138.533647       33.280751         138.533642       33.281460         138.533642       33.281961         138.533644       33.281961         138.533644       33.281961         138.533644       33.282337
138.534497       33.275735         138.534470       33.276071         138.534482       33.276130         138.534482       33.276256         138.534502       33.276256         138.534234       33.277016         138.534099       33.277381         138.534099       33.277567         138.5334041       33.278013         138.53388       33.278013         138.533746       33.278097         138.533746       33.278746         138.533678       33.278746         138.533677       33.278961         138.533662       33.279980         138.533644       33.280460         138.533645       33.280751         138.533642       33.281251         138.533642       33.281460         138.533644       33.281251         138.533642       33.281961         138.533644       33.282152         138.533644       33.282337
138.534470       33.276071         138.534482       33.276130         138.534502       33.276256         138.534502       33.276569         138.534234       33.277016         138.534099       33.277567         138.5334041       33.278013         138.533888       33.278013         138.533888       33.278013         138.533746       33.278445         138.533678       33.278445         138.533677       33.278961         138.533662       33.279280         138.533644       33.280460         138.533645       33.280460         138.533644       33.280460         138.533644       33.281251         138.533642       33.281666         138.533644       33.281251         138.533644       33.281251         138.533644       33.281251         138.533644       33.281460         138.533644       33.281251         138.533644       33.281251         138.533645       33.281460
138.534482       33.276130         138.534502       33.276256         138.534502       33.276569         138.534234       33.277016         138.534099       33.277381         138.534041       33.277567         138.53388       33.278013         138.53388       33.278013         138.533713       33.278354         138.533713       33.278445         138.533678       33.279280         138.533674       33.279280         138.533662       33.279982         138.533645       33.280751         138.533644       33.281251         138.533645       33.281460         138.533644       33.281251         138.533644       33.281251         138.533645       33.281460         138.533644       33.281251         138.533645       33.281460         138.533644       33.281251         138.533644       33.281251         138.533644       33.281460         138.533644       33.281251         138.533645       33.281460         138.533644       33.281251         138.533658       33.282337
138.534502       33.276256         138.534502       33.276256         138.534411       33.276569         138.534099       33.277381         138.534041       33.277567         138.533888       33.278013         138.533888       33.278013         138.533888       33.278013         138.533888       33.278013         138.533888       33.278097         138.533716       33.278354         138.533713       33.278445         138.533678       33.278746         138.533678       33.279280         138.533662       33.279591         138.533662       33.279591         138.533645       33.280460         138.533645       33.280460         138.533644       33.281251         138.533645       33.281251         138.533646       33.281460         138.533644       33.281961         138.533644       33.281961         138.533644       33.282152         138.533644       33.282152         138.533658       33.282337
138.534411       33.276569         138.534234       33.277016         138.534099       33.277381         138.534041       33.277567         138.533888       33.278013         138.533888       33.278013         138.533888       33.278013         138.533888       33.278013         138.533713       33.278354         138.533713       33.278445         138.533678       33.278961         138.533677       33.279280         138.533674       33.279280         138.533662       33.279982         138.533644       33.280460         138.533645       33.280460         138.533644       33.281251         138.533642       33.281460         138.533644       33.281251         138.533644       33.281666         138.533644       33.28152         138.533644       33.282152         138.533644       33.282337
138.534234       33.277016         138.534099       33.277381         138.534041       33.277567         138.533888       33.278013         138.533888       33.278013         138.533888       33.278097         138.533852       33.278097         138.533746       33.278354         138.533713       33.278445         138.533678       33.278746         138.533677       33.278961         138.533674       33.279280         138.533662       33.279980         138.533662       33.279982         138.533644       33.280460         138.533645       33.280460         138.533644       33.281460         138.533644       33.281460         138.533644       33.281460         138.533644       33.281460         138.533644       33.281961         138.533644       33.281961         138.533644       33.281961         138.533644       33.282337
138.534099       33.277381         138.534041       33.277567         138.533888       33.278013         138.533888       33.278097         138.533852       33.278097         138.533746       33.278354         138.533713       33.278445         138.533678       33.278746         138.533678       33.278746         138.533677       33.278961         138.533674       33.279280         138.533662       33.279591         138.533662       33.279982         138.533647       33.280460         138.533645       33.280751         138.533644       33.281460         138.533644       33.281460         138.533644       33.281666         138.533644       33.281251         138.533644       33.281251         138.533644       33.281961         138.533644       33.281961         138.533644       33.281252         138.533658       33.282337
138.534041       33.277567         138.533888       33.278013         138.533852       33.278097         138.533852       33.278097         138.533746       33.278354         138.533713       33.278445         138.533678       33.278746         138.533678       33.278961         138.533677       33.279280         138.533662       33.279980         138.533662       33.279980         138.533662       33.279980         138.533662       33.279982         138.533647       33.280460         138.533645       33.280450         138.533644       33.281251         138.533646       33.281251         138.533642       33.281460         138.533644       33.281251         138.533644       33.281251         138.533644       33.281251         138.533644       33.281961         138.533658       33.282152
138.533888       33.278013         138.533852       33.278097         138.533746       33.278354         138.533746       33.278445         138.533678       33.278746         138.533677       33.278961         138.533674       33.279280         138.533662       33.279980         138.533662       33.279982         138.533647       33.280460         138.533645       33.280751         138.533646       33.281251         138.533642       33.281460         138.533644       33.281460         138.533645       33.281460         138.533644       33.281251         138.533645       33.281251         138.533646       33.281251         138.533645       33.281251
138.533852       33.278097         138.533746       33.278354         138.533713       33.278445         138.533678       33.278746         138.533677       33.278961         138.533674       33.279280         138.533662       33.279591         138.533662       33.279982         138.533647       33.280460         138.533645       33.280751         138.533646       33.281251         138.533642       33.281666         138.533644       33.281961         138.533644       33.282152         138.533644       33.282337
138.533746       33.278354         138.533713       33.278445         138.533678       33.278746         138.533677       33.278961         138.533674       33.279280         138.533662       33.279591         138.533650       33.279982         138.533647       33.280460         138.533645       33.280751         138.533644       33.281251         138.533642       33.281460         138.533642       33.281666         138.533644       33.281251         138.533644       33.281251         138.533642       33.281460         138.533644       33.281251         138.533645       33.281251         138.533642       33.281251         138.533658       33.282152
138.533713       33.278445         138.533678       33.278746         138.533677       33.278961         138.533674       33.279280         138.533662       33.279591         138.533650       33.279982         138.533647       33.280460         138.533645       33.280751         138.533646       33.281251         138.533642       33.281460         138.533642       33.281460         138.533644       33.281251         138.533645       33.281460         138.533644       33.281251         138.533645       33.281460         138.533645       33.281251         138.533646       33.281251         138.533645       33.281251         138.533642       33.281251         138.533658       33.282337
138.533678       33.278746         138.533677       33.278961         138.533674       33.279280         138.533662       33.279591         138.533662       33.279982         138.533647       33.280460         138.533645       33.280751         138.533646       33.281251         138.533642       33.281251         138.533642       33.281666         138.533644       33.281251         138.533642       33.281666         138.533644       33.281251         138.533642       33.281251         138.533644       33.281251         138.533645       33.281251         138.533642       33.281251         138.533658       33.282152
138.533677       33.278961         138.533674       33.279280         138.533662       33.279591         138.533650       33.279982         138.533647       33.280460         138.533645       33.280751         138.533644       33.281251         138.533642       33.281460         138.533642       33.281666         138.533644       33.281251         138.533645       33.281251         138.533642       33.281666         138.533644       33.281251         138.533642       33.281251         138.533643       33.281251
138.533674       33.279280         138.533662       33.279591         138.533650       33.279982         138.533647       33.280460         138.533645       33.280751         138.533644       33.281251         138.533646       33.281460         138.533642       33.281666         138.533644       33.281666         138.533644       33.281961         138.533644       33.282152         138.533645       33.282337
138.533662       33.279591         138.533650       33.279982         138.533647       33.280460         138.533645       33.280751         138.533644       33.281251         138.533646       33.281460         138.533642       33.281666         138.533644       33.281666         138.533644       33.281961         138.533644       33.282152         138.533645       33.282337
138.533650       33.279982         138.533647       33.280460         138.533645       33.280751         138.533644       33.281251         138.533646       33.281460         138.533642       33.281666         138.533639       33.281961         138.533644       33.282152         138.533658       33.282337
138.533647       33.280460         138.533645       33.280751         138.533644       33.281251         138.533646       33.281460         138.533642       33.281666         138.533639       33.281961         138.533644       33.282152         138.533658       33.282337
138.533645       33.280751         138.533644       33.281251         138.533646       33.281460         138.533642       33.281666         138.533639       33.281961         138.533644       33.282152         138.533658       33.282337
138.533644       33.281251         138.533646       33.281460         138.533642       33.281666         138.533639       33.281961         138.533644       33.282152         138.533658       33.282337
138.533646       33.281460         138.533642       33.281666         138.533639       33.281961         138.533644       33.282152         138.533658       33.282337
138.533642       33.281666         138.533639       33.281961         138.533644       33.282152         138.533658       33.282337
138.533639       33.281961         138.533644       33.282152         138.533658       33.282337
138.533644     33.282152       138.533658     33.282337
138.533658 33.282337
129 52260
138.533698 33.282581
33.282719
138.533665 33.282824
33.282854
138.533518 33.282974
33.283090
33.283151
138.532602 33.283357

33.8.532063       33.283801         138.531949       33.284155         138.531893       33.284364         138.531893       33.284587         138.531842       33.284587         138.53170       33.284922         138.531770       33.284922         138.531770       33.285542         138.53177       33.285542         138.531832       33.285542         138.531938       33.285542         138.532086       33.286762         138.532086       33.287133         138.532086       33.287652         138.53204       33.28765         138.532304       33.28765         138.532736       33.288570         138.532736       33.289061         138.533017       33.28930         138.533176       33.28930         138.533181       33.290066         138.533183       33.29002         138.533205       33.290321         138.533205       33.290321         138.533206       33.290344         138.533206       33.290344         138.533206       33.290344         138.533206       33.290344         138.533210       33.290348	<b></b>	
33.284155         138.531842       33.284364         138.531842       33.284587         138.53170       33.284922         138.53170       33.28500         138.53170       33.285137         138.53170       33.285137         138.53170       33.285137         138.53171       33.285542         138.531832       33.285542         138.531938       33.286762         138.532086       33.286762         138.53204       33.287133         138.532304       33.287635         138.532736       33.288570         138.532736       33.289061         138.533071       33.289061         138.533176       33.289002         138.533181       33.290066         138.533205       33.290024         138.533205       33.290024         138.533205       33.290048         138.533206       33.29014         138.533220       33.29014         138.53326       33.29014         138.53326       33.29014         138.533195       33.291024         138.533195       33.291024         138.533195       33.291024         138.533195 <td< td=""><td>138.532097</td><td>33.283731</td></td<>	138.532097	33.283731
138.531893       33.284364         138.531842       33.284587         138.53170       33.284922         138.531755       33.285030         138.531747       33.285137         138.531747       33.285137         138.531747       33.285542         138.531938       33.285842         138.531938       33.286762         138.532086       33.286762         138.532189       33.287133         138.532304       33.287133         138.532304       33.28870         138.532304       33.28870         138.532304       33.28970         138.532304       33.28913         138.532304       33.289061         138.532736       33.28930         138.533017       33.28930         138.533176       33.28930         138.533181       33.290066         138.533183       33.29002         138.533205       33.290224         138.533220       33.290321         138.533221       33.290344         138.533222       33.290348         138.533236       33.290048         138.533195       33.291024         138.533195       3.291024	138.532063	33.283801
138.531842       33.284587         138.53170       33.284922         138.531755       33.28500         138.531747       33.285137         138.531747       33.285542         138.531938       33.285842         138.531938       33.286762         138.532086       33.286762         138.532086       33.287133         138.532092       33.287432         138.532304       33.288570         138.532736       33.289061         138.532736       33.28901         138.533017       33.28930         138.533176       33.28930         138.533181       33.290066         138.533183       3.29002         138.533205       33.290321         138.533220       33.290344         138.533221       33.290348         138.533222       33.290408         138.533246       33.29004         138.533195       33.291024         138.533195       33.291024         138.533195       33.291024         138.533195       33.291024         138.533195       33.291024         138.533195       33.291024         138.533195       33.291024	138.531949	33.284155
138.531770       33.284922         138.531755       33.285030         138.531747       33.285137         138.531747       33.285542         138.531832       33.28542         138.531938       33.28542         138.531938       33.28562         138.531938       33.28542         138.532086       33.286762         138.532086       33.287635         138.53204       33.287635         138.532304       33.287635         138.532304       33.287635         138.532736       33.288570         138.532736       33.289061         138.532071       33.289902         138.533071       33.289902         138.533181       33.290066         138.533205       33.29002         138.53216       33.290321         138.533220       33.290344         138.53326       33.290408         138.53326       33.29014         138.53326       33.29011         138.533164       33.291024         138.533164       33.29165         138.533164       3.29165         138.533164       3.29165         138.533164       3.29165         138.	138.531893	33.284364
138.531755       33.285030         138.53177       33.285137         138.53177       33.285137         138.531832       33.285542         138.531938       33.285842         138.531938       33.285742         138.531938       33.285742         138.532086       33.286762         138.532189       33.286762         138.53204       33.287432         138.532392       33.287635         138.532736       33.288570         138.532736       33.289061         138.532017       33.289437         138.533017       33.289530         138.533176       33.289902         138.533181       33.290066         138.533205       33.290024         138.53220       33.290321         138.53326       33.290344         138.53326       33.29014         138.53326       33.29014         138.533195       33.291024         138.533164       33.291024         138.533129       3.291635         138.533129       3.29165         138.533129       3.29165         138.533120       3.29165         138.533121       3.29165         138	138.531842	33.284587
138.531747       33.285137         138.531832       33.285542         138.531938       33.285542         138.531938       33.285842         138.532086       33.286762         138.532189       33.28762         138.53204       33.287432         138.532304       33.287635         138.532304       33.287635         138.532304       33.287635         138.532302       33.287635         138.532736       33.288570         138.532874       33.289061         138.533017       33.289530         138.533017       33.289530         138.533176       33.289902         138.533181       33.290066         138.533205       33.290024         138.533205       33.290321         138.533205       33.290321         138.533205       33.290344         138.53326       33.29014         138.53326       33.29014         138.533195       33.291024         138.533164       33.291635         138.533152       3.291635         138.533129       3.29165         138.533129       3.29165         138.533120       3.29165 <t< td=""><td>138.531770</td><td>33.284922</td></t<>	138.531770	33.284922
138.531832       33.285542         138.531938       33.285842         138.531938       33.286216         138.532086       33.286762         138.532189       33.287133         138.53204       33.287432         138.532304       33.287432         138.532304       33.287635         138.532304       33.287635         138.532305       33.287635         138.532736       33.288570         138.532736       33.289061         138.533017       33.289530         138.533017       33.289530         138.533176       33.289902         138.533181       33.290066         138.533183       33.290024         138.533205       33.290321         138.533205       33.290344         138.533206       33.290348         138.533206       33.290408         138.533226       33.290111         138.533195       33.291024         138.533195       33.291024         138.533164       33.291635         138.533152       33.291635         138.53318       33.29165         138.53318       33.29165         138.533118       33.29165	138.531755	33.285030
138.531938       33.285842         138.532086       33.286762         138.532189       33.286762         138.532304       33.287133         138.532304       33.287735         138.532392       33.287432         138.532392       33.287635         138.532392       33.287635         138.532736       33.28961         138.532736       33.289001         138.532874       33.28901         138.533017       33.289530         138.533176       33.289902         138.533181       33.290066         138.533205       33.290024         138.533205       33.290321         138.533205       33.290344         138.533220       33.290348         138.533220       33.290408         138.533220       33.290408         138.533240       33.290558         138.533152       33.291024         138.533164       33.291024         138.533129       33.291635         138.533129       33.291761         138.533118       33.291965         138.533172       33.292097         138.533172       33.292097         138.533251       33.292269 <t< td=""><td>138.531747</td><td>33.285137</td></t<>	138.531747	33.285137
138.532086       33.286216         138.532189       33.286762         138.532304       33.287133         138.532302       33.287432         138.532392       33.287432         138.532392       33.287635         138.532304       33.287635         138.532392       33.287635         138.532304       33.287635         138.532736       33.28961         138.532071       33.289530         138.533071       33.289530         138.533176       33.289902         138.533181       33.290066         138.533183       33.290066         138.533205       33.290224         138.533205       33.290321         138.533220       33.290344         138.533220       33.290408         138.533240       33.290558         138.533256       33.290408         138.533195       33.291024         138.533195       33.291024         138.533195       33.291635         138.533129       33.29165         138.533129       33.29165         138.533172       33.292097         138.533217       33.29269         138.533227       33.29269 <td>138.531832</td> <td>33.285542</td>	138.531832	33.285542
138.532189       33.286762         138.532304       33.287133         138.532304       33.287133         138.532302       33.287432         138.532392       33.287635         138.532456       33.287635         138.532736       33.28970         138.532736       33.28961         138.532874       33.289437         138.533017       33.289530         138.533017       33.289530         138.533176       33.289902         138.533181       33.290066         138.533205       33.290224         138.533205       33.290321         138.533220       33.290344         138.533220       33.290448         138.533240       33.29048         138.533256       33.290124         138.533164       33.291024         138.533152       33.291024         138.533152       33.291635         138.533129       33.29165         138.533172       33.292097         138.533172       33.292097         138.533251       33.292411	138.531938	33.285842
138.532304       33.287133         138.532392       33.287432         138.532456       33.287635         138.532736       33.288570         138.532736       33.289061         138.532874       33.289437         138.533017       33.289437         138.533017       33.289530         138.533071       33.289530         138.533071       33.289902         138.533181       33.290066         138.533205       33.290224         138.533205       33.290321         138.533200       33.290344         138.533220       33.290348         138.53326       33.290111         138.53326       33.290124         138.533195       33.291024         138.533195       33.291499         138.533195       33.291635         138.533192       33.291635         138.53318       33.29165         138.53318       33.291065         138.533172       33.292097         138.533251       33.292411	138.532086	33.286216
138.532392       33.287432         138.532392       33.287635         138.532456       33.287635         138.532736       33.288570         138.532874       33.289061         138.533017       33.289437         138.533017       33.289530         138.533017       33.289530         138.533017       33.289902         138.533176       33.289902         138.533181       33.290066         138.533205       33.290024         138.533205       33.290344         138.533220       33.290348         138.533220       33.290408         138.533240       33.290558         138.533164       33.291024         138.533152       33.291024         138.533152       33.291635         138.533152       33.29165         138.533152       33.29165         138.533172       33.292097         138.533251       33.29269         138.533251       33.29269	138.532189	33.286762
138.532456       33.287635         138.532736       33.288570         138.532736       33.28950         138.532874       33.289437         138.533017       33.289437         138.533071       33.289530         138.533071       33.289902         138.533176       33.289902         138.533181       33.290066         138.533205       33.290024         138.533205       33.290321         138.533200       33.290344         138.533220       33.290348         138.533220       33.290048         138.533220       33.290058         138.533240       33.290058         138.533164       33.291024         138.533152       33.291635         138.533129       33.291761         138.533129       33.291761         138.533129       33.291024         138.533129       33.291965         138.533129       33.291071         138.533129       33.291761         138.533129       33.291965         138.533129       33.292097         138.533251       33.292269         138.533227       33.292411	138.532304	33.287133
138.532736       33.288570         138.53274       33.289061         138.533017       33.289437         138.533017       33.289530         138.533017       33.289530         138.533176       33.289902         138.533181       33.289902         138.533181       33.290066         138.533183       33.290024         138.533205       33.290321         138.533220       33.290344         138.533220       33.290348         138.533220       33.290408         138.533226       33.290711         138.533226       33.290711         138.533164       33.291024         138.533129       33.291635         138.533129       33.291635         138.533129       33.291761         138.533172       33.292097         138.533221       33.29165         138.533221       33.29165	138.532392	33.287432
138.532874       33.289061         138.533017       33.289437         138.533017       33.289530         138.533071       33.289530         138.533176       33.289810         138.533181       33.289902         138.533183       33.290066         138.533205       33.290224         138.533205       33.290321         138.533220       33.290344         138.533220       33.290344         138.533220       33.290348         138.533220       33.290348         138.533220       33.290348         138.533220       33.2900408         138.533220       33.290104         138.533226       33.290711         138.533164       33.291024         138.533152       33.291635         138.533129       33.291635         138.533129       33.291635         138.533129       33.291635         138.533129       33.291065         138.533172       33.292097         138.533221       33.292269         138.533227       33.2922411	138.532456	33.287635
138.533017       33.289437         138.533071       33.289530         138.533176       33.289902         138.533181       33.289902         138.533183       33.290066         138.533205       33.290224         138.533205       33.290321         138.533220       33.290344         138.533220       33.290344         138.533220       33.290408         138.53326       33.290408         138.53326       33.290408         138.53326       33.290711         138.533105       33.291024         138.533164       33.291024         138.533152       33.291635         138.533129       33.291635         138.533129       33.291965         138.533172       33.292097         138.533251       33.292269	138.532736	33.288570
138.533071       33.289530         138.533176       33.289810         138.533181       33.289902         138.533183       33.290066         138.533183       33.290024         138.533205       33.290224         138.533205       33.290321         138.533220       33.290344         138.533220       33.290348         138.533220       33.290408         138.533240       33.290558         138.533226       33.290558         138.533226       33.290711         138.533105       33.291024         138.533164       33.291635         138.533129       33.291635         138.533129       33.291761         138.533172       33.292097         138.533227       33.29269         138.533227       33.29269	138.532874	33.289061
138.533176       33.289810         138.533181       33.289902         138.533183       33.290066         138.533205       33.290224         138.533205       33.290321         138.533220       33.290344         138.533220       33.290348         138.533220       33.290408         138.533240       33.290558         138.533226       33.290711         138.533105       33.291024         138.533105       33.291024         138.533164       33.291635         138.533129       33.291761         138.533129       33.291965         138.533172       33.292097         138.533227       33.292269         138.533227       33.292411	138.533017	33.289437
138.533181       33.289902         138.533183       33.290066         138.533205       33.290224         138.533205       33.290321         138.533220       33.290344         138.533220       33.290348         138.533220       33.290488         138.533220       33.290408         138.533240       33.290558         138.53326       33.290711         138.533195       33.291024         138.533164       33.291024         138.533152       33.291635         138.533129       33.291635         138.533129       33.291965         138.533172       33.292097         138.533251       33.292269         138.533227       33.292411	138.533071	33.289530
138.533183       33.290066         138.533205       33.290224         138.533220       33.290321         138.533220       33.290344         138.533220       33.290348         138.533220       33.290348         138.533220       33.290408         138.53326       33.290408         138.53326       33.290558         138.53326       33.290558         138.53326       33.290558         138.533195       33.291024         138.533164       33.291024         138.533152       33.291635         138.533129       33.291635         138.533129       33.291965         138.533172       33.292097         138.533251       33.292269         138.533227       33.292411	138.533176	33.289810
138.533205       33.290224         138.533221       33.290321         138.533220       33.290344         138.533222       33.290348         138.533236       33.290408         138.533240       33.290558         138.533226       33.290711         138.533125       33.291024         138.533164       33.291624         138.533152       33.291635         138.533129       33.291635         138.533129       33.291965         138.533172       33.292097         138.533251       33.292269         138.533227       33.292411	138.533181	33.289902
138.533221       33.290321         138.533220       33.290344         138.533222       33.290348         138.533236       33.290408         138.533240       33.290558         138.533226       33.290711         138.533195       33.291024         138.533164       33.291635         138.533152       33.291635         138.533129       33.291761         138.533172       33.291965         138.533172       33.292097         138.533251       33.292269         138.533227       33.292411	138.533183	33.290066
138.533220       33.290344         138.533222       33.290348         138.533236       33.290408         138.533240       33.290558         138.533226       33.290711         138.533126       33.291024         138.533164       33.291635         138.533152       33.291635         138.533129       33.291635         138.533172       33.291965         138.533172       33.292097         138.533251       33.292269         138.533227       33.292411	138.533205	33.290224
138.533222       33.290348         138.533236       33.290408         138.533240       33.290558         138.533226       33.290711         138.533195       33.291024         138.533164       33.291499         138.533152       33.291635         138.533129       33.291761         138.533172       33.292097         138.533251       33.292269         138.533227       33.292411	138.533221	33.290321
138.533236       33.290408         138.533240       33.290558         138.533226       33.290711         138.533195       33.291024         138.533164       33.291499         138.533152       33.291635         138.533129       33.291761         138.533118       33.291965         138.533172       33.292097         138.533251       33.292269         138.533227       33.292411	138.533220	33.290344
138.533240       33.290558         138.533226       33.290711         138.533195       33.291024         138.533164       33.291499         138.533152       33.291635         138.533129       33.291761         138.533172       33.292097         138.533251       33.292269         138.533227       33.292411	138.533222	33.290348
138.533226       33.290711         138.533195       33.291024         138.533164       33.291499         138.533152       33.291635         138.533129       33.291761         138.533118       33.291965         138.533172       33.292097         138.533251       33.292269         138.533227       33.292411	138.533236	33.290408
138.533195       33.291024         138.533164       33.291499         138.533152       33.291635         138.533129       33.291761         138.533118       33.291965         138.533172       33.292097         138.533251       33.292269         138.533227       33.292411	138.533240	33.290558
138.533164       33.291499         138.533152       33.291635         138.533129       33.291761         138.533118       33.291965         138.533172       33.292097         138.533251       33.292269         138.533227       33.292411	138.533226	33.290711
138.533152       33.291635         138.533129       33.291761         138.533118       33.291965         138.533172       33.292097         138.533251       33.292269         138.533227       33.292411	138.533195	33.291024
138.533129       33.291761         138.533118       33.291965         138.533172       33.292097         138.533251       33.292269         138.533227       33.292411	138.533164	33.291499
138.533118       33.291965         138.533172       33.292097         138.533251       33.292269         138.533227       33.292411	138.533152	33.291635
138.533172       33.292097         138.533251       33.292269         138.533227       33.292411	138.533129	33.291761
138.533251     33.292269       138.533227     33.292411	138.533118	33.291965
33.292411	138.533172	33.292097
	138.533251	33.292269
33.292448	138.533227	33.292411
	138.533224	33.292448

138.533220       33.292607         138.533175       33.292808         138.532973       33.293095         138.532888       33.293227         138.532859       33.293275         138.532696       33.293515         138.532605       33.293655         138.532567       33.293728         138.532514       33.294031	
138.532973       33.293095         138.532888       33.293227         138.532859       33.293275         138.532696       33.293515         138.532605       33.293655         138.532567       33.293728	
138.532888       33.293227         138.532859       33.293275         138.532696       33.293515         138.532605       33.293655         138.532567       33.293728	
138.532859       33.293275         138.532696       33.293515         138.532605       33.293655         138.532567       33.293728	
138.532696       33.293515         138.532605       33.293655         138.532567       33.293728	
138.532605     33.293655       138.532567     33.293728	
138.532567 33.293728	
33.294031	
33.294443	
33.294752	
33.294911	
33.295075	
33.295209	
33.295276	
138.533018 33.295408	
33.295455	
138.533101 33.295647	
138.533106 33.295674	
33.295765	
33.295891	
33.295922	
33.296072	
33.296226	
138.533245 33.296440	
33.296611	
33.296931	
138.533316 33.297097	
33.297133	
33.297215	
138.533485 33.297540	
138.533507 33.297720	
138.533603 33.297877	
33.297992	
138.533978 33.298170	
138.534057 33.298255	
33.298662	
138.534508 33.298710	

138.534596	33.298815	
138.534635	33.298867	
138.534710	33.299012	
138.534753	33.299095	
138.534807	33.299216	
138.534820	33.299257	
138.534915	33.299449	
138.535049	33.299515	
138.535167	33.299715	
138.535170	33.299825	
138.535163	33.299989	
138.535280	33.300311	
138.535298	33.300496	
138.535304	33.300556	

(d) the land that lies between 2 lines parallel to and 10.06 metres either side of a line commencing at the point of intersection of the northern boundary of Section 286, Hundred of Belalie (being a southern boundary of Springs Road) with Latitude 33.277550° South; then generally south easterly, westerly and generally northerly and north easterly traversing the northern portion of Section 286, Hundred of Belalie to the point with Longitude 138.572018° East and Latitude 33.278834° South, in straight lines through the following coordinate points—

Longitude East	Latitude South
138.570147	33.277550
138.570142	33.277626
138.570156	33.277671
138.570195	33.277727
138.570262	33.277779
138.570324	33.277823
138.570409	33.277869
138.570523	33.277918
138.570626	33.277958
138.570739	33.277997
138.570834	33.278022
138.570922	33.278035
138.571009	33.278042
138.571077	33.278042
138.571176	33.278039
138.571256	33.278035
138.571321	33.278029

138.571399	33.278017
138.571487	33.278001
138.571582	33.277979
138.571668	33.277956
138.571749	33.277926
138.571731	33.277972
138.571711	33.278030
138.571695	33.278090
138.571687	33.278129
138.571686	33.278167
138.571688	33.278204
138.571693	33.278250
138.571701	33.278299
138.571715	33.278357
138.571749	33.278468
138.571785	33.278563
138.571838	33.278646
138.571916	33.278740
138.572018	33.278834
138.572123	33.278916
138.572180	33.278957
138.572233	33.278984
138.572315	33.279014
138.572406	33.279040
138.572503	33.279066
138.572572	33.279094
138.572609	33.279121
138.572633	33.279150
138.572656	33.279205
138.572686	33.279290
138.572704	33.279374
138.572712	33.279497
138.572712	33.279567
138.572707	33.279657
138.572682	33.279740
138.572649	33.279814
138.572629	33.279875
138.572631	33.279953

138.572670         33.280105           138.572704         33.280180           138.572766         33.280303           138.572792         33.280303           138.572792         33.280380           138.572792         33.280380           138.572768         33.28044           138.572768         33.280449           138.572768         33.280449           138.572649         33.280443           138.572569         33.280473           138.572569         33.280502           138.572484         32.28052           138.57259         33.28057           138.572278         33.280467           138.572185         33.280381           138.572185         33.280381           138.57185         33.28017           138.571989         33.28017           138.571989         33.280117           138.571926         33.280117           138.57118         33.280090           138.57151         33.280090           138.57152         33.279986           138.57156         33.279986           138.57155         33.279919           138.57155         33.279941           138.571554         33.279914<		1
138.572704         33.280180           138.572766         33.280303           138.572792         33.280340           138.572792         33.280340           138.572792         33.28049           138.572768         33.280414           138.572768         33.280449           138.572768         33.280473           138.572769         33.280473           138.572569         33.280488           138.572484         33.280502           138.572484         33.280502           138.57259         33.280502           138.572278         33.280467           138.572278         33.280467           138.572088         33.28017           138.57185         33.28017           138.571926         33.28017           138.571845         33.280101           138.571845         33.280101           138.57118         33.280090           138.571565         33.279986           138.571565         33.279986           138.571554         33.279919           138.571554         33.27994           138.571555         33.27931           138.571556         33.27931           138.571555         33.2790	138.572645	33.280030
138.572766         33.280261           138.572792         33.280303           138.572792         33.280380           138.572792         33.28040           138.572768         33.280414           138.572768         33.280449           138.572768         33.280449           138.572769         33.280473           138.572569         33.280488           138.572484         33.280502           138.572484         33.280502           138.572484         33.280502           138.572359         33.280467           138.572278         33.280467           138.572185         33.28017           138.57185         33.28017           138.57185         33.28017           138.571845         33.28017           138.571845         33.28011           138.571845         33.28011           138.571647         33.280090           138.571565         33.279986           138.571562         33.279986           138.571565         33.279919           138.571554         33.279564           138.571554         33.27931           138.571556         33.27931           138.571556         33.27931	138.572670	33.280105
138.572792       33.280303         138.572792       33.280340         138.572768       33.280414         138.572768       33.280449         138.572768       33.280449         138.572769       33.280473         138.57269       33.280473         138.57269       33.280473         138.572569       33.280502         138.57269       33.280502         138.57259       33.280507         138.57259       33.280507         138.57278       33.280467         138.572185       33.280467         138.572185       33.280381         138.572088       33.28017         138.571989       33.28017         138.571989       33.28017         138.571986       33.280117         138.571845       33.280117         138.571647       33.280090         138.571647       33.280035         138.57155       33.279986         138.57155       33.279986         138.57155       33.279986         138.571554       33.27964         138.571555       33.279919         138.571554       33.279140         138.571555       33.279140 <t< td=""><td>138.572704</td><td>33.280180</td></t<>	138.572704	33.280180
138.572800       33.280340         138.572792       33.280380         138.572768       33.280414         138.572715       33.280449         138.572769       33.280473         138.57269       33.280488         138.572649       33.280502         138.572444       33.280502         138.57259       33.280467         138.57278       33.280467         138.57278       33.280467         138.57278       33.280467         138.57285       33.280467         138.57286       33.28017         138.57185       33.28017         138.57185       33.28017         138.571926       33.28017         138.571926       33.28017         138.571926       33.28017         138.571926       33.28017         138.571926       33.28017         138.57118       33.28010         138.57151       33.28018         138.57152       33.28019         138.57155       33.28019         138.57155       33.2994         138.57156       33.2994         138.57155       33.279946         138.57155       33.279946         138.57155	138.572766	33.280261
138.572792         33.280380           138.572768         33.280414           138.572769         33.280449           138.572649         33.280473           138.572649         33.280473           138.572569         33.280488           138.572404         33.280502           138.57230         33.280502           138.57231         33.280507           138.572321         33.280473           138.57278         33.280467           138.57288         33.280275           138.57185         33.280177           138.57185         33.280177           138.571845         33.280101           138.571845         33.280101           138.57166         33.280090           138.57165         33.280090           138.57156         33.279986           138.57156         33.279986           138.571552         33.27964           138.571554         33.27964           138.571555         33.279564           138.571556         33.27931           138.571556         33.27943           138.571556         33.279140           138.571556         33.279140           138.571558         33.279140 </td <td>138.572792</td> <td>33.280303</td>	138.572792	33.280303
138.572768       33.280414         138.572715       33.280449         138.572649       33.280473         138.572569       33.280488         138.572484       33.280502         138.572404       33.280502         138.57230       33.280507         138.57231       33.280475         138.57278       33.280467         138.57288       33.280475         138.57288       33.280275         138.571989       33.280177         138.571989       33.280177         138.571845       33.280177         138.571845       33.280101         138.571845       33.280101         138.57154       33.280090         138.57156       33.279986         138.57156       33.279986         138.571556       33.279699         138.571554       33.279699         138.571555       33.27964         138.571556       33.279443         138.571556       33.279443         138.571556       33.279140         138.571556       33.279140         138.571556       33.279140         138.571571       33.279140         138.571556       33.279140	138.572800	33.280340
138.572715       33.280449         138.572649       33.280473         138.57269       33.280488         138.572569       33.280488         138.572484       33.280502         138.572404       33.280512         138.572359       33.280507         138.572278       33.280467         138.572278       33.280467         138.572278       33.280177         138.57125       33.280177         138.57126       33.280177         138.571989       33.280177         138.571926       33.280117         138.571926       33.280090         138.571718       33.280090         138.571647       33.280090         138.57155       33.279986         138.57156       33.279986         138.571554       33.279919         138.571554       33.27964         138.571553       33.279564         138.571554       33.279140         138.571558       33.279140         138.571558       33.279140         138.571558       33.279019         138.57166       33.279019         138.57166       33.279019	138.572792	33.280380
138.572649       33.280473         138.572569       33.280488         138.572484       33.280502         138.572404       33.280502         138.572404       33.280507         138.572359       33.280507         138.572278       33.280467         138.572278       33.280467         138.572088       33.280177         138.571265       33.280177         138.571926       33.280177         138.571926       33.280101         138.571647       33.280090         138.571647       33.280090         138.571565       33.279986         138.571562       33.279986         138.571554       33.279986         138.571554       33.279986         138.571555       33.279986         138.571554       33.279919         138.571555       33.279941         138.571556       33.279544         138.571558       33.279140         138.571558       33.279140         138.571558       33.279019         138.571572       33.279019         138.57166       33.279019	138.572768	33.280414
138.572569       33.280488         138.572484       33.280502         138.572484       33.280502         138.572404       33.280507         138.572321       33.280495         138.572278       33.280495         138.572278       33.280467         138.572088       33.280275         138.571989       33.280177         138.571989       33.280177         138.571926       33.280177         138.571926       33.280117         138.571926       33.280101         138.571926       33.280090         138.57118       33.280090         138.57154       33.280090         138.571551       33.280090         138.571562       33.279986         138.571556       33.279986         138.571556       33.279986         138.571554       33.279699         138.571552       33.279564         138.571552       33.27931         138.571552       33.279140         138.571552       33.279140         138.571552       33.279073         138.571554       33.279019         138.571554       33.279019         138.571555       33.279140 <tr< td=""><td>138.572715</td><td>33.280449</td></tr<>	138.572715	33.280449
138.572484       33.280502         138.572404       33.280502         138.572404       33.280507         138.572359       33.280495         138.572278       33.280467         138.572278       33.280275         138.572088       33.280177         138.571989       33.280177         138.571926       33.280138         138.571926       33.280101         138.571926       33.2800101         138.571647       33.280090         138.571600       33.280069         138.571555       33.279986         138.571556       33.279986         138.571556       33.279919         138.571556       33.279699         138.571552       33.279443         138.571556       33.279140         138.571556       33.279140         138.571556       33.279019         138.571556       33.279019         138.571556       33.279019         138.571556       33.279019         138.571556       33.279019         138.571556       33.279019         138.571556       33.279019         138.571556       33.279019         138.571558       33.279019	138.572649	33.280473
138.572404       33.280512         138.572359       33.280507         138.572321       33.280495         138.572278       33.280467         138.572185       33.280381         138.572088       33.280275         138.571989       33.280177         138.571989       33.280177         138.571926       33.280177         138.571926       33.280117         138.571926       33.280101         138.57118       33.280090         138.571647       33.280090         138.571647       33.280035         138.571551       33.280069         138.571552       33.279986         138.571552       33.279986         138.571554       33.279649         138.571553       33.279564         138.571553       33.279564         138.571553       33.279564         138.571553       33.279140         138.571556       33.279140         138.571558       33.279019         138.571674       33.279019	138.572569	33.280488
138.572359       33.280507         138.572359       33.280495         138.572321       33.280495         138.572278       33.280467         138.572185       33.280381         138.572088       33.280275         138.571989       33.280177         138.571926       33.280177         138.571926       33.280177         138.571926       33.280117         138.571926       33.280101         138.571184       33.280010         138.571647       33.280090         138.571647       33.280035         138.571561       33.279986         138.571562       33.279986         138.571552       33.279986         138.571554       33.279699         138.571552       33.27964         138.571553       33.279443         138.571553       33.279443         138.571554       33.279140         138.571555       33.279140         138.571556       33.279073         138.571674       33.279019	138.572484	33.280502
138.572321       33.280495         138.572278       33.280467         138.572185       33.280381         138.572088       33.280275         138.571989       33.280177         138.571926       33.280177         138.571926       33.280117         138.571926       33.280101         138.571845       33.280101         138.571718       33.280090         138.571647       33.280090         138.571647       33.280035         138.571562       33.279986         138.571562       33.279986         138.571552       33.279986         138.571554       33.279986         138.571555       33.279986         138.571556       33.279986         138.571552       33.279986         138.571553       33.279919         138.571554       33.279944         138.571555       33.279311         138.571556       33.27931         138.571558       33.279140         138.571572       33.279073         138.571674       33.279019         138.571674       33.279019	138.572404	33.280512
138.572278       33.280467         138.572185       33.280381         138.572088       33.280275         138.571989       33.280177         138.571926       33.280138         138.571926       33.280138         138.571926       33.280117         138.571926       33.280117         138.571845       33.280101         138.571718       33.280090         138.571647       33.280069         138.571640       33.280069         138.571571       33.280035         138.571565       33.279986         138.571562       33.279919         138.571556       33.279814         138.571554       33.27964         138.571555       33.27931         138.571556       33.27931         138.571556       33.27931         138.571556       33.279140         138.571558       33.279073         138.571572       33.279019         138.571674       33.278980	138.572359	33.280507
138.572185       33.280381         138.572088       33.280275         138.571989       33.280177         138.571926       33.280138         138.571926       33.280117         138.571845       33.280101         138.571718       33.280090         138.571647       33.280090         138.571600       33.280069         138.571571       33.280035         138.571565       33.279986         138.571562       33.279919         138.571556       33.279919         138.571556       33.279699         138.571551       33.279699         138.571552       33.27931         138.571553       33.27931         138.571556       33.279140         138.571558       33.279073         138.571674       33.279019	138.572321	33.280495
138.572088       33.280275         138.571989       33.280177         138.571926       33.280138         138.571845       33.280117         138.571845       33.280101         138.571845       33.280101         138.571647       33.280090         138.571600       33.280069         138.571600       33.280035         138.571565       33.279986         138.571562       33.279919         138.571556       33.279919         138.571556       33.279919         138.571552       33.279564         138.571553       33.27931         138.571556       33.279140         138.571558       33.279019         138.571674       33.279019	138.572278	33.280467
138.571989       33.280177         138.571926       33.280138         138.571926       33.280138         138.571845       33.280117         138.571718       33.280090         138.571647       33.280090         138.571600       33.280069         138.571571       33.280035         138.571565       33.279986         138.571562       33.279919         138.571556       33.279699         138.571554       33.279699         138.571553       33.279564         138.571554       33.279331         138.571555       33.279140         138.571558       33.279073         138.571674       33.279019	138.572185	33.280381
138.571926       33.280138         138.571845       33.280117         138.571718       33.2800101         138.571647       33.280090         138.571647       33.280090         138.571600       33.280069         138.571571       33.280035         138.571565       33.279986         138.571562       33.279919         138.571556       33.279919         138.571556       33.279699         138.571553       33.279564         138.571556       33.279331         138.571556       33.279211         138.571558       33.279073         138.571572       33.279019         138.571674       33.278980	138.572088	33.280275
138.571845       33.280117         138.571718       33.280101         138.571647       33.280090         138.571600       33.280069         138.571500       33.280035         138.571565       33.279986         138.571562       33.279919         138.571556       33.279814         138.571554       33.279699         138.571552       33.279564         138.571553       33.279331         138.571556       33.279211         138.571558       33.279073         138.571572       33.279019         138.571674       33.279019	138.571989	33.280177
138.571718       33.280101         138.571647       33.280090         138.571600       33.280069         138.571500       33.280035         138.571571       33.280035         138.571562       33.279986         138.571562       33.279919         138.571556       33.279699         138.571554       33.279664         138.571552       33.279443         138.571553       33.27931         138.571556       33.279211         138.571558       33.279073         138.571674       33.279019	138.571926	33.280138
138.571647       33.280090         138.571600       33.280069         138.571571       33.280035         138.571565       33.279986         138.571562       33.279919         138.571556       33.279699         138.571554       33.279699         138.571553       33.279564         138.571553       33.279331         138.571556       33.279919         138.571553       33.279211         138.571558       33.279019         138.571572       33.279019         138.571674       33.278980	138.571845	33.280117
138.571600       33.280069         138.571571       33.280035         138.571565       33.279986         138.571562       33.279919         138.571556       33.279814         138.571554       33.279699         138.571553       33.279564         138.571552       33.27931         138.571556       33.27931         138.571556       33.279140         138.571558       33.279073         138.571572       33.279019         138.571674       33.278980	138.571718	33.280101
138.571571       33.280035         138.571565       33.279986         138.571562       33.279919         138.571556       33.279814         138.571554       33.279699         138.571553       33.279564         138.571553       33.27931         138.571556       33.27931         138.571556       33.279140         138.571558       33.279019         138.571674       33.279019	138.571647	33.280090
138.571565       33.279986         138.571562       33.279919         138.571556       33.279814         138.571554       33.279699         138.571553       33.279564         138.571552       33.279443         138.571553       33.279311         138.571556       33.279140         138.571558       33.279019         138.571674       33.279019	138.571600	33.280069
138.571562       33.279919         138.571556       33.279814         138.571554       33.279699         138.571553       33.279564         138.571552       33.279443         138.571553       33.279331         138.571556       33.279211         138.571558       33.279140         138.571572       33.279073         138.571674       33.279019	138.571571	33.280035
138.571556       33.279814         138.571554       33.279699         138.571553       33.279564         138.571552       33.279443         138.571553       33.279331         138.571556       33.279211         138.571558       33.279140         138.571572       33.279073         138.571616       33.279019         138.571674       33.278980	138.571565	33.279986
138.571554       33.279699         138.571553       33.279564         138.571552       33.279443         138.571553       33.279331         138.571556       33.279211         138.571558       33.279140         138.571572       33.279073         138.571616       33.279019         138.571674       33.278980	138.571562	33.279919
138.571553       33.279564         138.571552       33.279443         138.571553       33.279331         138.571556       33.279211         138.571558       33.279140         138.571572       33.279073         138.571616       33.279019         138.571674       33.278980	138.571556	33.279814
138.571552       33.279443         138.571553       33.279331         138.571556       33.279211         138.571558       33.279140         138.571572       33.279073         138.571616       33.279019         138.571674       33.278980	138.571554	33.279699
138.571553       33.279331         138.571556       33.279211         138.571558       33.279140         138.571572       33.279073         138.571616       33.279019         138.571674       33.278980	138.571553	33.279564
138.571556       33.279211         138.571558       33.279140         138.571572       33.279073         138.571616       33.279019         138.571674       33.278980	138.571552	33.279443
138.571558       33.279140         138.571572       33.279073         138.571616       33.279019         138.571674       33.278980	138.571553	33.279331
138.571572       33.279073         138.571616       33.279019         138.571674       33.278980	138.571556	33.279211
138.571616     33.279019       138.571674     33.278980	138.571558	33.279140
33.278980	138.571572	33.279073
	138.571616	33.279019
33.278942	138.571674	33.278980
	138.571757	33.278942

138.571856	33.278900
138.572018	33.278834

(e) the land that is bounded by a line commencing at the point in Section 347 Hundred of Yangya, with Longitude 138.547620° East and Latitude 33.324500° South; then generally easterly, southerly, westerly, north westerly and northerly to the point of commencement, in straight lines through the following coordinate points—

Longitude East	Latitude South
138.547620	33.324500
138.548061	33.324566
138.548650	33.324650
138.548665	33.325058
138.548655	33.325054
138.548367	33.325003
138.548022	33.324993
138.547578	33.324757
138.547594	33.324551

## 2—Purposes for which greenway set aside

The land is set aside as a trail for use by members of the public and visitors to this State for the purpose of recreational walking, with the land identified in clause 1(e) established as land for camping, huts or associated facilities for use in conjunction with the trail.

#### **3**—Name of greenway

The name of the greenway is the Bundaleer Heysen Greenway.

# Schedule 2—Bundaleer Mawson Greenway

### 1—Identification of land

The whole of the following land:

(a) the land that lies between 2 lines parallel to and 10.06 metres either side of a line commencing at the point of intersection of the southern boundary of Section 399, Hundred of Belalie (being a northern boundary of Springs Road) with Latitude 33.277361° South; then generally northerly, westerly, northerly, easterly, north easterly, south easterly, north easterly, northerly, westerly and south westerly traversing Section 399, Hundred of Belalie to the point of intersection of the northern boundary of Section 399 (being a southern boundary of Range Road) with Longitude 138.563714° East, in straight lines through the following coordinate points—

Longitude East	Latitude South
138.570157	33.277361
138.570149	33.277332
138.570146	33.277032
138.570142	33.276964

Г	[]
138.570122	33.276898
138.570042	33.276780
138.569902	33.276611
138.569681	33.276355
138.569615	33.276226
138.569386	33.276102
138.568962	33.276189
138.568282	33.276308
138.567473	33.276370
138.567201	33.276319
138.566957	33.276102
138.566935	33.276070
138.566697	33.275976
138.566235	33.275796
138.565584	33.275507
138.565342	33.275470
138.565187	33.275459
138.564901	33.275351
138.564733	33.275186
138.564451	33.275070
138.564374	33.275066
138.563676	33.274974
138.563069	33.274934
138.562975	33.274930
138.562295	33.274926
138.561995	33.274929
138.561121	33.274917
138.560361	33.274863
138.559378	33.274795
138.558829	33.274828
138.558662	33.274889
138.557930	33.275167
138.557492	33.275255
138.557219	33.275218
138.556627	33.275109
138.556230	33.275040
138.556028	33.274993
138.556013	33.274987

	1
138.555864	33.274941
138.555589	33.274921
138.554931	33.274983
138.554013	33.275263
138.553444	33.275406
138.552689	33.275426
138.552419	33.275372
138.551842	33.275181
138.551771	33.275159
138.551712	33.275139
138.551588	33.275056
138.551658	33.274901
138.551711	33.274859
138.551953	33.274556
138.552040	33.274409
138.552240	33.274040
138.552313	33.273751
138.552358	33.273444
138.552361	33.273394
138.552312	33.273303
138.552230	33.273284
138.551878	33.273239
138.551051	33.273201
138.550195	33.273198
138.549638	33.273207
138.549568	33.273208
138.549407	33.273226
138.549458	33.273123
138.549665	33.272453
138.549870	33.271797
138.550200	33.270906
138.550393	33.270331
138.550657	33.269651
138.550917	33.269292
138.551111	33.269147
138.551369	33.268937
138.551540	33.268824
138.551699	33.268676

33.55151       33.268143         138.55151       33.26799         138.551484       33.26775         138.551485       33.26774         138.551485       33.26774         138.551585       33.266788         138.551647       33.266422         138.551675       33.266446         138.551675       33.265938         138.551685       33.265938         138.551685       33.265698         138.551953       33.265698         138.551953       33.265641         138.552160       33.265481         138.552281       33.265481         138.55265       33.265481         138.55265       33.265668         138.55285       3.265668         138.552895       3.265668         138.552895       3.265694         138.552895       3.266050         138.55389       3.266050         138.55466       3.266500         138.55517       3.266500         138.55557       3.266500         138.55557       3.266500         138.55557       3.266500         138.55557       3.266500         138.55557       3.266500         138.55568		
33.551484       33.26709         138.551471       33.267675         138.551485       33.267074         138.551485       33.267074         138.551585       33.266788         138.551585       33.266422         138.551647       33.266422         138.551675       33.265938         138.551675       33.265938         138.551675       33.26598         138.551768       33.26598         138.55191       33.265698         138.551921       33.265508         138.552281       33.26541         138.55265       33.265641         138.55265       33.265643         138.55265       33.265643         138.55265       33.265643         138.55265       33.265643         138.55265       33.265643         138.55265       33.265648         138.55265       33.265648         138.55265       33.265648         138.55265       33.265648         138.55265       33.266649         138.55386       33.266054         138.55486       33.266054         138.55548       33.266313         138.55548       33.26649         138.555	138.551678	33.268461
33.551471       33.267675         138.551485       33.26741         138.551485       33.26704         138.551585       33.266788         138.551585       33.266422         138.551675       33.266146         138.551675       33.265938         138.551675       33.265938         138.551768       33.26598         138.551953       33.26598         138.551991       33.265641         138.552281       33.265481         138.55265       33.26544         138.55265       33.26564         138.55265       33.265668         138.55265       33.265668         138.552679       33.265668         138.55289       33.265093         138.55377       33.266034         138.55486       33.26604         138.55486       33.266054         138.55486       33.266054         138.55508       33.266313         138.55557       33.266313         138.55557       33.26622         138.55557       33.26634         138.55557       33.26632         138.55557       33.26632         138.55557       33.26632         138.55565	138.551551	33.268143
138.551485       33.26704         138.551549       33.267074         138.551549       33.266788         138.551647       33.266422         138.551647       33.266146         138.551675       33.265938         138.551675       33.265938         138.551655       33.265698         138.55191       33.265698         138.55191       33.265641         138.552160       33.265481         138.55210       33.265634         138.55255       33.265634         138.55265       33.265668         138.55265       33.265641         138.55265       33.26593         138.55279       33.26564         138.55285       33.26594         138.55389       33.26654         138.553868       33.266054         138.553868       33.266054         138.554089       33.266054         138.554089       33.266054         138.555384       33.266054         138.55548       33.266054         138.55548       33.266054         138.55548       33.266054         138.55557       33.266238         138.55557       33.266238         138.5	138.551484	33.267909
138.551549       33.267074         138.551585       33.266788         138.551647       33.266422         138.551647       33.266146         138.551675       33.265938         138.551768       33.26598         138.551768       33.26598         138.55191       33.265698         138.55191       33.265698         138.55191       33.26541         138.552160       33.265481         138.55250       33.265481         138.55265       33.265668         138.55265       33.265668         138.55265       33.265668         138.55265       33.265694         138.55377       33.265964         138.553868       33.266054         138.553868       33.266054         138.55486       33.266054         138.55486       33.266054         138.55486       33.266615         138.55538       33.266639         138.55557       33.266649         138.55557       33.266639         138.55557       33.266631         138.55557       33.266313         138.55557       33.26634         138.55565       33.266620         138.5556	138.551471	33.267675
138.551585       33.266788         138.551647       33.266422         138.551675       33.266146         138.551675       33.265938         138.55168       33.265938         138.55165       33.265698         138.551953       33.265698         138.551991       33.265698         138.551260       33.265641         138.552160       33.265641         138.552281       33.265646         138.55265       33.26564         138.55265       33.26568         138.55265       33.26568         138.552679       33.26568         138.552679       33.26504         138.553389       33.265964         138.55377       33.266054         138.554089       33.266054         138.554089       33.266054         138.55420       33.266609         138.55517       33.266639         138.55557       33.266200         138.55557       33.266313         138.555967       33.26632         138.555967       33.26634         138.555967       33.26632         138.555967       33.26634         138.555967       33.26632         138.5	138.551485	33.267441
138.551647       33.266422         138.551675       33.266146         138.551675       33.265938         138.551768       33.265938         138.551855       33.265998         138.551953       33.265698         138.551991       33.265641         138.552160       33.265496         138.552281       33.265641         138.552565       33.26564         138.55265       33.26568         138.552679       33.26568         138.55281       33.26568         138.55285       33.265705         138.55285       33.26568         138.55377       33.2665893         138.553868       33.266054         138.554089       33.266238         138.554089       33.266609         138.55517       33.266609         138.55557       33.2666313         138.55557       33.266282         138.555577       33.266200         138.55565       33.265762         138.55565       33.266313         138.55567       33.266492         138.55567       33.26649         138.55567       33.26632         138.55567       33.266492         138.	138.551549	33.267074
138.551675       33.266146         138.551768       33.265938         138.551768       33.265938         138.551855       33.265698         138.551953       33.265698         138.551991       33.265641         138.552160       33.265481         138.552160       33.265496         138.55210       33.265641         138.55265       33.265648         138.55265       33.265648         138.552679       33.265668         138.55389       33.265064         138.553737       33.266054         138.553868       33.266054         138.554686       33.266054         138.55446       33.266054         138.55508       33.266050         138.55517       33.266282         138.55557       33.266200         138.555765       33.266762         138.55565       33.266762         138.55567       33.26439         138.55567       33.26439         138.55567       33.26438         138.555675       33.26439         138.555675       33.26439         138.556459       33.26438         138.556675       33.26439         138.	138.551585	33.266788
138.551768       33.265938         138.551855       33.265698         138.551953       33.265698         138.551953       33.265698         138.551991       33.265698         138.551991       33.265641         138.552160       33.26568         138.55210       33.265481         138.552281       33.265634         138.55265       33.265634         138.55265       33.26568         138.552679       33.26568         138.552679       33.265694         138.55389       33.266054         138.55389       33.266054         138.55468       33.266054         138.554089       33.266054         138.554089       33.266054         138.55486       33.266054         138.55517       33.26620         138.55557       33.26620         138.55557       33.26620         138.55565       33.266762         138.55565       33.26438         138.55567       33.26438         138.555675       33.26438         138.555675       33.26432         138.555675       33.26438         138.556185       33.264392         138.55667	138.551647	33.266422
138.551855       33.265817         138.551953       33.265698         138.551991       33.265698         138.551991       33.265641         138.552160       33.265508         138.552160       33.265481         138.552281       33.265648         138.552565       33.265668         138.55265       33.265668         138.552679       33.265668         138.55277       33.265964         138.553868       33.26694         138.553868       33.266054         138.553868       33.266054         138.554089       33.2666054         138.554466       33.266609         138.554920       33.266630         138.555508       33.266389         138.555577       33.266232         138.555577       33.266200         138.555577       33.266200         138.555565       33.265762         138.555567       33.26438         138.555675       33.26438         138.556675       33.26438         138.556675       33.263972         138.556043       33.26341	138.551675	33.266146
138.551953       33.265698         138.551991       33.265641         138.551991       33.265641         138.552160       33.265481         138.552281       33.265496         138.552310       33.265648         138.55265       33.265668         138.55265       33.265668         138.552679       33.265705         138.55389       33.265893         138.553737       33.265964         138.553868       33.266054         138.553868       33.266054         138.554089       33.266238         138.554089       33.266415         138.55446       33.266639         138.555508       33.266389         138.555508       33.266389         138.555577       33.266232         138.555577       33.266200         138.555577       33.266200         138.555576       33.265762         138.555577       33.265354         138.5556675       33.264388         138.556675       33.263972         138.556675       33.263439         138.556043       33.263041	138.551768	33.265938
138.551991       33.265641         138.552160       33.265508         138.552281       33.265481         138.552310       33.265496         138.55255       33.265634         138.552679       33.265668         138.552985       33.265705         138.552985       33.265964         138.553737       33.266594         138.553868       33.26654         138.553737       33.266544         138.553737       33.26654         138.553868       33.266054         138.55446       33.266415         138.554346       33.266415         138.555508       33.266300         138.555577       33.266282         138.555577       33.266282         138.555577       33.266200         138.555565       33.266313         138.5555765       33.266200         138.5555967       33.26634         138.555967       33.26634         138.556185       33.26438         138.556075       33.263439         138.556043       33.26341	138.551855	33.265817
138.552160       33.265508         138.552281       33.265481         138.552310       33.265496         138.552310       33.265634         138.55265       33.26568         138.552985       33.265705         138.552985       33.265964         138.553737       33.265964         138.553737       33.265964         138.553868       33.266054         138.55446       33.266054         138.55446       33.266500         138.554346       33.266500         138.555324       33.266300         138.55557       33.266282         138.55557       33.266200         138.55557       33.266200         138.55556       33.266200         138.55557       33.266200         138.555567       33.266200         138.555567       33.266200         138.555567       33.266313         138.5556675       33.266392         138.556675       33.263439         138.556675       33.263439         138.556943       33.263041	138.551953	33.265698
138.552281       33.265481         138.552310       33.265496         138.552310       33.265634         138.552565       33.26568         138.552985       33.265705         138.552985       33.265893         138.553589       33.265964         138.553737       33.26504         138.553737       33.26504         138.553737       33.26504         138.553737       33.266054         138.554089       33.266054         138.554089       33.266054         138.554089       33.266415         138.554686       33.2666300         138.555324       33.266389         138.55557       33.266282         138.55557       33.266200         138.55556       33.265762         138.555967       33.264932         138.555967       33.264932         138.556185       33.263438         138.556075       33.263439         138.556943       33.26341	138.551991	33.265641
138.552310       33.265496         138.552365       33.265634         138.552679       33.265668         138.552985       33.265705         138.552985       33.265893         138.553737       33.265964         138.553868       33.266054         138.554089       33.266238         138.55446       33.266415         138.554686       33.266409         138.55324       33.266389         138.55557       33.266282         138.55557       33.266200         138.555967       33.265354         138.556185       33.26438         138.556185       33.264392         138.556185       33.26438         138.556459       33.26438         138.556459       33.26438         138.556459       33.26438         138.556459       33.26438         138.556459       33.26438         138.556459       33.26438         138.556459       33.26438         138.556459       33.263439         138.556943       33.26341	138.552160	33.265508
138.552565       33.265634         138.552679       33.265668         138.552985       33.265705         138.55389       33.265993         138.553737       33.265964         138.553868       33.266054         138.554089       33.266238         138.55446       33.266415         138.554686       33.266500         138.554686       33.266409         138.55508       33.266313         138.55557       33.266313         138.55557       33.266282         138.555967       33.265354         138.556185       33.264388         138.556459       33.264382         138.555967       33.265354         138.556459       33.264388         138.556459       33.264392         138.556459       33.26439         138.556459       33.26438         138.556459       33.26438         138.556459       33.26439         138.556943       33.263439	138.552281	33.265481
138.552679       33.265668         138.552985       33.265705         138.55389       33.265893         138.553737       33.265964         138.553868       33.266054         138.554686       33.266054         138.554686       33.266054         138.554686       33.266054         138.554686       33.266615         138.554686       33.2666500         138.554686       33.2666469         138.55508       33.266389         138.55508       33.266389         138.55557       33.266200         138.55557       33.266200         138.55556       33.265762         138.555967       33.265354         138.556185       33.264932         138.556459       33.264388         138.556459       33.263972         138.556943       33.263041	138.552310	33.265496
138.552985       33.265705         138.553589       33.265893         138.553737       33.265964         138.553868       33.266054         138.553868       33.266054         138.554089       33.266238         138.554346       33.266415         138.554686       33.266500         138.554686       33.266409         138.555324       33.266313         138.555508       33.266200         138.555577       33.266200         138.555565       33.265762         138.5556459       33.264388         138.556459       33.264388         138.556459       33.264339         138.556075       33.263439         138.556075       33.263439         138.556075       33.263041	138.552565	33.265634
138.553589       33.265893         138.553737       33.265964         138.553868       33.266054         138.554089       33.266238         138.554089       33.266238         138.554089       33.266238         138.55446       33.266415         138.554686       33.266409         138.554920       33.266389         138.55508       33.266313         138.55557       33.266282         138.55557       33.266200         138.555765       33.265354         138.555967       33.265354         138.556185       33.264388         138.556459       33.263972         138.556943       33.263041	138.552679	33.265668
138.553737       33.265964         138.553868       33.266054         138.553868       33.266238         138.554089       33.266238         138.554346       33.266415         138.554686       33.266500         138.554920       33.266389         138.555324       33.266389         138.555508       33.266313         138.555577       33.266282         138.5555765       33.266200         138.555967       33.265354         138.555967       33.265354         138.556185       33.264388         138.556459       33.264388         138.556459       33.263972         138.556943       33.263041	138.552985	33.265705
138.553868       33.266054         138.554089       33.266238         138.554089       33.266415         138.554686       33.266409         138.554920       33.266469         138.555324       33.266313         138.555508       33.266282         138.55557       33.266282         138.55557       33.266200         138.555967       33.265762         138.555967       33.264932         138.556185       33.264932         138.556675       33.263972         138.556043       33.263041	138.553589	33.265893
138.554089       33.266238         138.554346       33.266415         138.554686       33.266500         138.554686       33.266469         138.555324       33.266389         138.55508       33.266313         138.55557       33.266282         138.555765       33.266200         138.555967       33.265354         138.555967       33.265354         138.556185       33.264932         138.556675       33.263972         138.556043       33.263041	138.553737	33.265964
138.554346       33.266415         138.554686       33.266500         138.554920       33.266469         138.555324       33.266389         138.555508       33.266313         138.555517       33.266282         138.555577       33.266200         138.555765       33.265762         138.555967       33.265354         138.556185       33.264932         138.556675       33.263972         138.556675       33.263439         138.557085       33.263041	138.553868	33.266054
138.554686       33.266500         138.554920       33.266469         138.555324       33.266389         138.555508       33.266313         138.555508       33.266282         138.555577       33.266282         138.5555765       33.265762         138.555967       33.265354         138.5556185       33.264382         138.556675       33.263972         138.556943       33.263041	138.554089	33.266238
138.554920       33.266469         138.555324       33.266389         138.555508       33.266313         138.555508       33.266282         138.555517       33.266282         138.555577       33.266200         138.555765       33.265762         138.555967       33.265354         138.556185       33.264932         138.556459       33.264388         138.556675       33.263972         138.556943       33.263041	138.554346	33.266415
138.555324       33.266389         138.555508       33.266313         138.555508       33.266282         138.55557       33.266200         138.555765       33.265762         138.555967       33.265354         138.556185       33.264932         138.556459       33.264932         138.556675       33.263972         138.556943       33.263041	138.554686	33.266500
138.555508       33.266313         138.555517       33.266282         138.555557       33.266200         138.555765       33.265762         138.555967       33.265354         138.556185       33.264932         138.556675       33.263972         138.556943       33.263041	138.554920	33.266469
138.555517       33.266282         138.555557       33.266200         138.555765       33.265762         138.555967       33.265354         138.556185       33.264932         138.556459       33.263972         138.556943       33.263439         138.557085       33.263041	138.555324	33.266389
138.55557       33.266200         138.555765       33.265762         138.555967       33.265354         138.556185       33.264932         138.556459       33.264388         138.556675       33.263972         138.556943       33.263439         138.557085       33.263041	138.555508	33.266313
138.555765       33.265762         138.555967       33.265354         138.556185       33.264932         138.556459       33.264388         138.556675       33.263972         138.556943       33.263439         138.557085       33.263041	138.555517	33.266282
138.555967       33.265354         138.556185       33.264932         138.556459       33.264388         138.556675       33.263972         138.556943       33.263439         138.557085       33.263041	138.555557	33.266200
138.556185       33.264932         138.556459       33.264388         138.556675       33.263972         138.556943       33.263439         138.557085       33.263041	138.555765	33.265762
138.556459       33.264388         138.556675       33.263972         138.556943       33.263439         138.557085       33.263041	138.555967	33.265354
138.556675       33.263972         138.556943       33.263439         138.557085       33.263041	138.556185	33.264932
138.556943     33.263439       138.557085     33.263041	138.556459	33.264388
33.263041	138.556675	33.263972
	138.556943	33.263439
33.262674	138.557085	33.263041
	138.557192	33.262674

	1
138.557349	33.262114
138.557449	33.261753
138.557610	33.260931
138.557683	33.260560
138.557730	33.260333
138.557738	33.260301
138.557774	33.260200
138.558015	33.259946
138.558527	33.259650
138.558923	33.259301
138.559145	33.259087
138.559267	33.258969
138.559350	33.258758
138.559359	33.258425
138.559482	33.258058
138.559503	33.257981
138.559547	33.257849
138.559547	33.257763
138.559577	33.257697
138.559586	33.257610
138.559609	33.257477
138.559663	33.257135
138.559719	33.256848
138.559762	33.256585
138.559808	33.256306
138.559842	33.256077
138.559908	33.255742
138.559972	33.255659
138.560170	33.255600
138.560592	33.255427
138.560680	33.255383
138.561060	33.255203
138.561476	33.255013
138.562029	33.254748
138.562293	33.254628
138.562532	33.254566
138.562779	33.254568
138.562928	33.254560

138.563035	33.254538
138.563192	33.254503
138.563856	33.254369
138.564125	33.254179
138.564182	33.254068
138.564408	33.253873
138.564464	33.253855
138.564844	33.253761
138.565496	33.253689
138.565753	33.253707
138.565967	33.253678
138.566091	33.253596
138.566217	33.253501
138.566520	33.253353
138.566972	33.253248
138.567641	33.253149
138.567925	33.253170
138.568080	33.253179
138.568127	33.253182
138.568398	33.253008
138.568437	33.252947
138.568563	33.252734
138.568671	33.252521
138.568932	33.252385
138.569450	33.252343
138.569563	33.252353
138.569671	33.252394
138.569721	33.252417
138.569762	33.252451
138.569875	33.252432
138.569813	33.252445
138.569950	33.252389
138.570010	33.252348
138.570046	33.252325
138.570293	33.252185
138.570445	33.252087
138.570546	33.251971
138.570538	33.251773

33.251412         138.570465       33.251324         138.570450       33.251323         138.570450       33.251323         138.570488       33.251242         138.570438       33.25177         138.570453       33.250724         138.570639       33.250724         138.570639       33.25063         138.571019       33.249964         138.571248       33.24961         138.571288       33.24961         138.571328       33.24941         138.571366       32.249428         138.571392       33.249348         138.571471       33.249348         138.571504       32.249318         138.57161       32.49322         138.571847       33.24932         138.571847       33.248509         138.571818       33.247969         138.571818       33.247969         138.571801       33.247969         138.571801       33.247969         138.571801       33.247969         138.571801       33.247969         138.571801       33.247969         138.571801       33.246912         138.571801       33.246912         138.571802		1
138.570465       33.251384         138.570450       33.251323         138.570458       33.251220         138.570438       33.251077         138.570453       33.251077         138.570639       33.250724         138.570639       33.250024         138.57019       33.249964         138.571248       33.249601         138.571248       33.249475         138.571328       33.249475         138.571366       33.249428         138.571366       33.249428         138.571471       33.249322         138.571504       33.249318         138.571651       33.249318         138.57181       33.248591         138.57181       33.248509         138.571917       33.248509         138.571818       33.24712         138.571818       33.24712         138.571801       33.247058         138.571818       33.24712         138.57182       33.24664         138.571911       33.24664         138.571911       33.24664         138.57184       33.24664         138.571911       33.24664         138.572003       3.246625 <td< td=""><td>138.570491</td><td>33.251471</td></td<>	138.570491	33.251471
33.251323           138.570450         33.251323           138.570448         33.251280           138.570438         33.251242           138.570453         33.251077           138.570639         33.250724           138.570639         33.250724           138.570588         33.25063           138.571019         33.249964           138.571248         33.249475           138.571328         33.249475           138.571366         33.249428           138.571366         33.249428           138.571471         33.249322           138.571504         33.249318           138.57151         33.249322           138.571651         33.24932           138.571871         33.248591           138.571871         33.248509           138.571871         33.248509           138.57188         33.24712           138.57188         33.24712           138.57188         33.247059           138.571801         33.247058           138.571801         33.247058           138.57181         33.246054           138.571911         33.246054           138.572003         33.246615	138.570477	33.251412
138.570448       33.251280         138.570438       33.251077         138.570453       33.250724         138.570639       33.250263         138.57058       33.250263         138.57019       33.249964         138.57119       33.249601         138.571248       33.249601         138.571248       33.249475         138.571328       33.249411         138.571366       33.249428         138.571366       33.249428         138.571471       33.249322         138.571504       33.249322         138.57151       33.249322         138.57154       33.249318         138.57151       33.24932         138.571871       33.248801         138.571871       33.248509         138.571917       33.248509         138.571818       33.247149         138.571801       33.247058         138.57181       33.247058         138.57181       33.246912         138.57181       33.24694         138.57181       33.24694         138.57181       33.24694         138.571911       33.24694         138.571911       33.24691         13	138.570465	33.251384
138.570438       33.251242         138.570453       33.251077         138.570639       33.250724         138.570639       33.250724         138.57019       33.249964         138.571019       33.249964         138.571248       33.249475         138.571248       33.249475         138.571328       33.249475         138.571366       33.249428         138.571366       33.249428         138.57149       33.249428         138.57149       33.249322         138.57149       33.24932         138.571504       33.249318         138.571651       33.24932         138.571871       33.248932         138.571871       33.248932         138.571871       33.248932         138.571917       33.248932         138.57181       33.247969         138.571818       33.247769         138.571818       33.247769         138.571818       33.24712         138.571818       33.247142         138.571818       33.246964         138.571911       33.246964         138.571911       33.246964         138.572266       33.246912	138.570450	33.251323
138.570453       33.251077         138.570639       33.250724         138.570639       33.250263         138.57019       33.249964         138.571019       33.249964         138.571248       33.249964         138.571248       33.249961         138.571248       33.249475         138.571328       33.249475         138.571366       33.249441         138.571366       33.249428         138.571471       33.249348         138.571471       33.249322         138.571504       32.249318         138.571504       32.249318         138.571651       33.249215         138.571847       33.248932         138.571871       33.248932         138.571817       33.248509         138.571818       33.247969         138.571801       33.247142         138.571801       33.247058         138.571844       33.246912         138.571844       33.246912         138.572003       33.246625         138.57266       33.246153         138.572603       33.246153         138.572603       33.246153         138.57245       33.24515	138.570448	33.251280
138.570639         33.250724           138.570639         33.250263           138.571019         33.249964           138.571019         33.249964           138.571248         33.249964           138.571248         33.249411           138.571328         33.249475           138.571328         33.249475           138.571366         33.249428           138.571392         33.249428           138.571471         33.249348           138.571471         33.249322           138.571504         33.249318           138.571504         33.249215           138.571651         33.249215           138.571847         33.248932           138.571817         33.248932           138.571817         33.248509           138.571817         33.248509           138.571818         33.247412           138.571801         33.247412           138.571802         33.246912           138.571844         33.246912           138.571844         33.246912           138.572256         33.246153           138.572409         33.246153           138.572409         33.246153           138.57245 <t< td=""><td>138.570438</td><td>33.251242</td></t<>	138.570438	33.251242
138.570858       33.250263         138.571019       33.249964         138.57119       33.249964         138.571248       33.249601         138.571328       33.249475         138.571328       33.249475         138.571328       33.249441         138.571366       33.249428         138.571392       33.249348         138.571471       33.249322         138.571504       33.249322         138.571504       33.24932         138.571504       33.24932         138.571871       33.248932         138.571871       33.248509         138.571871       33.248509         138.571811       33.247969         138.571801       33.247969         138.571818       33.247058         138.571801       33.247058         138.571810       33.246912         138.571911       33.246964         138.571911       33.246912         138.572003       33.246912         138.572256       33.246912         138.572409       33.246153         138.572409       33.246153         138.572409       33.245153         138.572409       33.245016 <tr< td=""><td>138.570453</td><td>33.251077</td></tr<>	138.570453	33.251077
138.571019       33.249964         138.571248       33.2499601         138.571328       33.249475         138.571328       33.249475         138.571366       33.249441         138.571392       33.249428         138.571392       33.249348         138.571471       33.249322         138.571504       33.249322         138.571504       33.249322         138.571651       33.24932         138.571847       33.248932         138.571847       33.248932         138.571847       33.248509         138.571818       33.247969         138.571818       33.247969         138.571801       33.247969         138.571801       33.247058         138.571801       33.246964         138.571818       33.246964         138.571911       33.246912         138.572003       33.246912         138.572256       33.246912         138.572409       33.245153         138.572409       33.245153         138.572403       33.245153         138.572403       33.245153         138.572409       33.245153         138.57245       33.24525 <t< td=""><td>138.570639</td><td>33.250724</td></t<>	138.570639	33.250724
138.571248       33.249601         138.571328       33.249475         138.571328       33.249475         138.571366       33.249441         138.571392       33.249428         138.571392       33.249348         138.571471       33.249348         138.571471       33.249322         138.571504       33.249322         138.571651       33.24932         138.571651       33.248932         138.571847       33.248932         138.571847       33.248509         138.571817       33.248509         138.571868       33.247969         138.571801       33.247969         138.571801       33.247058         138.571801       33.246964         138.571844       33.246964         138.571911       33.246912         138.572003       33.246925         138.57203       33.24692         138.57203       33.246912         138.57203       33.24692         138.57203       33.246153         138.57203       33.246153         138.57203       33.246153         138.57219       33.245153         138.572202       33.245153	138.570858	33.250263
138.571328       33.249475         138.571366       33.249441         138.571392       33.249428         138.571392       33.249348         138.571471       33.249348         138.571471       33.249322         138.571504       33.249318         138.571651       33.24932         138.571847       33.248932         138.571871       33.248501         138.571917       33.248509         138.571868       33.247169         138.571818       33.247969         138.571801       33.247058         138.571801       33.246912         138.571911       33.246912         138.571802       33.246912         138.571911       33.246912         138.572003       33.246322         138.572003       33.246322         138.572003       33.246153         138.57219       33.246153         138.572256       33.245435         138.572003       33.245435         138.572003       33.245435         138.572202       33.245435         138.573245       33.24529         138.573372       33.245024	138.571019	33.249964
138.571366       33.249441         138.571392       33.249428         138.571392       33.249348         138.571471       33.249348         138.571471       33.249322         138.571479       33.249322         138.571504       33.249318         138.571651       33.249215         138.571651       33.24932         138.571847       33.248932         138.571817       33.248509         138.571917       33.248509         138.571868       33.247969         138.571801       33.247142         138.571801       33.247058         138.571801       33.246964         138.571801       33.246912         138.571203       33.246912         138.572256       33.246491         138.572409       33.246322         138.572603       33.246153         138.572902       33.245455         138.573245       33.245239         138.573245       33.245239         138.573427       33.245024	138.571248	33.249601
138.571392       33.249428         138.571392       33.249348         138.571471       33.249322         138.571499       33.249322         138.571504       33.249318         138.571651       33.24932         138.571847       33.248932         138.571847       33.248932         138.571871       33.248861         138.571871       33.248509         138.571917       33.248509         138.571868       33.247969         138.571801       33.247149         138.571801       33.247058         138.571802       33.247058         138.571801       33.246964         138.571802       33.246912         138.571844       33.246912         138.57256       33.246491         138.572256       33.246153         138.572603       33.246153         138.572902       33.245026         138.573245       33.245024	138.571328	33.249475
138.571471       33.249348         138.571499       33.249322         138.571504       33.249318         138.571504       33.249215         138.571651       33.249322         138.571847       33.248932         138.571847       33.248932         138.571847       33.248932         138.571847       33.248932         138.571847       33.248932         138.571847       33.248591         138.571917       33.248509         138.571911       33.248509         138.571868       33.247969         138.571818       33.247142         138.571801       33.247058         138.571802       33.247058         138.571801       33.246912         138.571911       33.246912         138.572003       33.246912         138.57266       33.246912         138.572603       33.246153         138.572603       33.246153         138.572902       33.245024         138.573245       33.245239         138.573372       33.245024	138.571366	33.249441
138.571499       33.249322         138.571499       33.249318         138.571504       33.249318         138.571651       33.249312         138.571651       33.24932         138.571847       33.248932         138.571847       33.248932         138.571847       33.248591         138.571871       33.248509         138.571917       33.248509         138.571911       33.247969         138.571868       33.2477412         138.571801       33.247058         138.571801       33.247058         138.571802       33.247058         138.571911       33.246912         138.571911       33.246912         138.572003       33.246825         138.572603       33.246153         138.572603       33.246153         138.572603       33.246153         138.572719       33.246016         138.573245       33.24529         138.573372       33.245239         138.573427       33.245024	138.571392	33.249428
138.571504       33.249318         138.571504       33.249318         138.571651       33.249215         138.571651       33.248932         138.571847       33.248932         138.571871       33.248591         138.571917       33.248509         138.571917       33.248509         138.571911       33.247069         138.571868       33.247142         138.571801       33.247149         138.571801       33.247058         138.571802       33.247058         138.571801       33.246912         138.571911       33.246912         138.571911       33.246912         138.572003       33.246825         138.572603       33.246153         138.572603       33.246153         138.572719       33.246016         138.572002       33.245153         138.572325       33.245239         138.573372       33.245239         138.573427       33.245024	138.571471	33.249348
138.571651       33.249215         138.571651       33.248932         138.571847       33.248932         138.571871       33.248861         138.571917       33.248509         138.571917       33.248509         138.571917       33.248509         138.571911       33.248509         138.571868       33.247969         138.571818       33.247412         138.571801       33.247058         138.571802       33.246964         138.571844       33.246964         138.571911       33.246964         138.571911       33.246912         138.572003       33.246825         138.572409       33.246322         138.572109       33.246322         138.57219       33.246153         138.57219       33.245024         138.573245       33.245799         138.573245       33.24515         138.5733427       33.245024	138.571499	33.249322
138.571847       33.248932         138.571871       33.248932         138.571871       33.248861         138.571917       33.248591         138.571917       33.248509         138.571911       33.248509         138.571868       33.247969         138.571818       33.247142         138.571801       33.247058         138.571802       33.247058         138.571844       33.246964         138.571911       33.246912         138.572003       33.246825         138.57256       33.246912         138.572409       33.246322         138.572719       33.246016         138.572902       33.245799         138.573245       33.245239         138.573427       33.245024	138.571504	33.249318
138.571871       33.248861         138.571917       33.248591         138.571917       33.248509         138.571911       33.247969         138.571868       33.247142         138.571801       33.247149         138.571802       33.247058         138.571802       33.247058         138.571801       33.246964         138.571911       33.246912         138.572003       33.246825         138.57256       33.246322         138.572603       33.246153         138.57219       33.246016         138.572902       33.24545         138.573245       33.245445         138.573372       33.245024	138.571651	33.249215
138.571917       33.248591         138.571911       33.248509         138.571868       33.247969         138.571868       33.247969         138.571818       33.247149         138.571801       33.247058         138.571802       33.246964         138.571844       33.246964         138.571911       33.246912         138.572003       33.246912         138.572256       33.246491         138.572603       33.246153         138.572719       33.246016         138.572902       33.245799         138.573245       33.245239         138.573427       33.245024	138.571847	33.248932
138.571911       33.248509         138.571868       33.247969         138.571818       33.247412         138.571801       33.247149         138.571802       33.247058         138.571802       33.246964         138.571911       33.246912         138.572003       33.246825         138.572256       33.246491         138.572603       33.246153         138.572719       33.246016         138.572902       33.245799         138.573245       33.245239         138.573427       33.245024	138.571871	33.248861
138.571868       33.247969         138.571818       33.247412         138.571801       33.247149         138.571801       33.247058         138.571802       33.247058         138.571844       33.246964         138.571911       33.246912         138.572003       33.246825         138.572256       33.246491         138.572603       33.246322         138.572719       33.246153         138.572902       33.245153         138.572902       33.245445         138.573245       33.245239         138.573427       33.245024	138.571917	33.248591
138.571818       33.247412         138.571801       33.247149         138.571802       33.247058         138.571844       33.246964         138.571911       33.246912         138.572003       33.246825         138.572256       33.246491         138.572409       33.246153         138.572603       33.246153         138.572719       33.246016         138.572902       33.245799         138.573245       33.245239         138.573372       33.245024	138.571911	33.248509
138.571801       33.247149         138.571802       33.247058         138.571802       33.246964         138.571911       33.246912         138.572003       33.246825         138.572256       33.246491         138.572603       33.246322         138.572603       33.246153         138.572902       33.246016         138.572902       33.245799         138.573372       33.245239         138.573427       33.245024	138.571868	33.247969
138.571802       33.247058         138.571844       33.246964         138.571911       33.246912         138.572003       33.246825         138.572256       33.246491         138.572409       33.246322         138.572603       33.246153         138.572719       33.246016         138.572902       33.245799         138.573245       33.245445         138.573372       33.245024	138.571818	33.247412
138.571844       33.246964         138.571911       33.246912         138.572003       33.246825         138.572256       33.246491         138.572409       33.246322         138.572603       33.246153         138.572719       33.246016         138.572902       33.245799         138.573245       33.245445         138.573372       33.245024	138.571801	33.247149
138.571911       33.246912         138.572003       33.246825         138.572256       33.246491         138.572409       33.246322         138.572603       33.246153         138.572719       33.246016         138.572902       33.245799         138.573245       33.245445         138.573372       33.245024	138.571802	33.247058
138.572003       33.246825         138.572256       33.246491         138.572409       33.246322         138.572603       33.246153         138.572719       33.246016         138.572902       33.245799         138.573245       33.245445         138.573372       33.245239         138.573427       33.245024	138.571844	33.246964
138.572256       33.246491         138.572409       33.246322         138.572603       33.246153         138.572719       33.246016         138.572902       33.245799         138.573245       33.245445         138.573372       33.245239         138.573427       33.245024	138.571911	33.246912
138.572409       33.246322         138.572603       33.246153         138.572719       33.246016         138.572902       33.245799         138.573245       33.245445         138.573372       33.245239         138.573427       33.245024	138.572003	33.246825
138.572603       33.246153         138.572719       33.246016         138.572902       33.245799         138.573245       33.245445         138.573372       33.245239         138.573427       33.245024	138.572256	33.246491
138.572719       33.246016         138.572902       33.245799         138.573245       33.245445         138.573372       33.245239         138.573427       33.245024	138.572409	33.246322
138.572902       33.245799         138.573245       33.245445         138.573372       33.245239         138.573427       33.245024	138.572603	33.246153
138.573245     33.245445       138.573372     33.245239       138.573427     33.245024	138.572719	33.246016
138.573372     33.245239       138.573427     33.245024	138.572902	33.245799
138.573427 33.245024	138.573245	33.245445
	138.573372	33.245239
33.244853	138.573427	33.245024
	138.573675	33.244853

138.573521       33.242099         138.573540       33.241877         138.573561       33.241817         138.573706       33.241358         138.573706       33.241049         138.573703       33.240758         138.573703       33.240696         138.573623       33.24060         138.573623       33.24020         138.573626       33.240196         138.573626       33.240196         138.573626       33.24093         138.573626       33.240993         138.57379       33.239983         138.573300       33.239286         138.573125       33.23875         138.573125       33.238161         138.573051       33.23993         138.573051       33.237698         138.572986       33.237698         138.572986       33.237612         138.572986       33.237612         138.573053       33.236791         138.573174       33.235762         138.573053       33.236481         138.573174       33.235762         138.573174       33.235762         138.573174       33.235762         138.573210       33.23532	[	
138.573880         33.244524           138.573760         33.243624           138.573760         33.243624           138.573760         33.243624           138.573765         33.243087           138.573675         33.242065           138.573507         33.242065           138.573507         33.242099           138.573501         33.241877           138.573506         33.241877           138.573706         33.241049           138.573706         33.240056           138.573703         33.240056           138.573620         33.240606           138.573623         33.240606           138.573626         33.240196           138.573626         33.240196           138.573626         33.240196           138.573300         33.239983           138.573300         33.238375           138.573148         33.238375           138.573077         33.23815           138.573077         33.238161           138.573051         33.237635           138.572986         33.237635           138.572986         33.237612           138.572986         33.236481           138.573053 <t< td=""><td>138.573766</td><td>33.244795</td></t<>	138.573766	33.244795
138.573831         33.244235           138.573760         33.243624           138.573760         33.243624           138.573765         33.243087           138.573675         33.242065           138.573597         33.242099           138.573501         33.241877           138.573561         33.241877           138.573706         33.24117           138.573706         33.24099           138.573703         33.240758           138.573703         33.24066           138.573690         33.24066           138.573623         33.240460           138.573626         33.240196           138.573626         33.240196           138.573626         33.240196           138.573300         33.23983           138.573300         33.23983           138.573125         33.238770           138.57300         33.238175           138.57301         33.238175           138.573024         33.238175           138.573051         33.238161           138.57292         33.237635           138.572986         33.237635           138.572986         33.237645           138.572986         33.236	138.573889	33.244648
138.573760         33.243624           138.573766         33.243624           138.573746         33.243087           138.57357         33.242665           138.573597         33.242665           138.573501         33.242099           138.573510         33.241817           138.573561         33.241817           138.573706         33.241158           138.573706         33.24009           138.573703         33.24069           138.573703         33.240460           138.57360         32.24020           138.57362         32.24020           138.573626         32.24017           138.573626         32.24017           138.573626         32.240196           138.573626         32.240217           138.573626         32.240196           138.57363         32.239983           138.57364         32.232986           138.57379         32.238293           138.573125         33.238275           138.573148         33.238275           138.573051         32.238293           138.57051         33.237698           138.57051         32.327698           138.572986         32.327612 </td <td>138.573880</td> <td>33.244524</td>	138.573880	33.244524
138.573746         33.243558           138.573675         33.243087           138.573597         33.242665           138.573500         33.241877           138.573561         33.241877           138.573706         33.241877           138.573706         33.241358           138.573703         33.24049           138.573703         33.24049           138.573703         33.240696           138.57360         33.240060           138.57363         33.240320           138.573626         33.240320           138.573626         33.240196           138.573626         33.240320           138.573626         33.240320           138.573300         3.23983           138.573300         3.23983           138.573125         3.23875           138.573148         3.23875           138.573051         3.2328293           138.573051         3.2327993           138.57292         3.237658           138.572986         3.237655           138.572986         3.237652           138.573053         3.232762           138.573053         3.232762           138.573053         3.237652	138.573831	33.244235
138.573675         33.243087           138.573597         33.242665           138.573597         33.242099           138.573540         33.241877           138.573561         33.241817           138.573561         33.241817           138.573706         33.241358           138.573706         33.241049           138.573703         33.240696           138.573623         33.240696           138.573623         33.240196           138.573626         33.240196           138.573626         33.240196           138.573626         33.240196           138.573626         33.240196           138.573300         33.23983           138.573300         33.239286           138.573125         33.238770           138.573077         33.238293           138.573077         33.238293           138.573051         33.237698           138.572992         33.237698           138.572986         33.237612           138.572986         33.237612           138.57053         33.23762           138.57053         33.23762           138.570286         33.23762           138.5702986         32	138.573760	33.243624
138.573597       33.242665         138.573521       33.242099         138.573540       33.241877         138.573561       33.241817         138.573706       33.241817         138.573706       33.241358         138.573706       33.241049         138.573703       33.24058         138.573620       33.240696         138.573630       33.240696         138.573623       33.240696         138.573626       33.240196         138.573626       33.240196         138.573626       33.240196         138.573630       33.232983         138.573300       33.232986         138.573125       33.238770         138.573066       33.23815         138.573077       33.238293         138.573086       33.237698         138.572986       33.237612         138.572986       33.237612         138.573051       33.23762         138.572986       33.237612         138.572986       33.237612         138.573053       33.236791         138.573054       33.23762         138.573174       3.235762         138.573174       3.235762	138.573746	33.243558
138.573521       33.242099         138.573540       33.241877         138.573561       33.241817         138.573706       33.241358         138.573706       33.241049         138.573703       33.240758         138.573703       33.240696         138.573623       33.24060         138.573623       33.24020         138.573626       33.240196         138.573626       33.240196         138.573626       33.24093         138.573626       33.240993         138.57379       33.239983         138.573300       33.239286         138.573125       33.23875         138.573125       33.238161         138.573051       33.23993         138.573051       33.237698         138.572986       33.237698         138.572986       33.237612         138.572986       33.237612         138.573053       33.236791         138.573174       33.235762         138.573053       33.236481         138.573174       33.235762         138.573174       33.235762         138.573174       33.235762         138.573210       33.23532	138.573675	33.243087
138.573540       33.241877         138.573561       33.241817         138.573706       33.241358         138.573706       33.241049         138.573703       33.240059         138.573703       33.240696         138.57360       33.240696         138.573623       33.240696         138.573623       33.24020         138.573626       33.240196         138.573626       33.240196         138.573626       33.239983         138.573626       33.239983         138.573300       33.239286         138.573125       33.238270         138.573125       33.238275         138.573051       33.238293         138.573051       33.237698         138.572986       33.237698         138.572986       33.237612         138.572986       33.237612         138.572986       33.23762         138.573174       33.23762         138.573174       33.23762         138.573053       33.23762         138.573174       33.23762         138.573174       33.235762         138.573174       33.235762         138.573210       33.23532	138.573597	33.242665
138.573561       33.241817         138.573706       33.241358         138.573703       33.241049         138.573703       33.240758         138.573620       33.240696         138.573623       33.240460         138.573626       33.240196         138.573626       33.240196         138.573626       33.240196         138.573626       33.240196         138.573626       33.239983         138.573563       33.239983         138.573300       33.239286         138.573125       33.238770         138.573086       33.238161         138.573086       33.238161         138.573051       33.237698         138.572920       33.237698         138.572986       33.237612         138.573053       33.236481         138.573174       33.235762         138.573174       33.235762         138.573174       33.235762         138.573174       33.23532	138.573521	33.242099
138.573706       33.241358         138.573743       33.241049         138.573703       33.240758         138.573609       33.240696         138.573623       33.240460         138.573626       33.24020         138.573626       33.240196         138.573626       33.240196         138.573626       33.240196         138.573563       33.239983         138.573563       33.239983         138.573300       33.239286         138.573125       33.238770         138.573086       33.238175         138.573051       33.238293         138.573051       33.237635         138.572986       33.237635         138.572986       33.237635         138.573053       33.236791         138.573174       33.236762         138.573174       33.23762         138.573210       33.23762	138.573540	33.241877
138.573743       33.241049         138.573703       33.240758         138.573620       33.240696         138.573623       33.240460         138.573626       33.24020         138.573626       33.240196         138.573626       33.240196         138.573626       33.240196         138.573626       33.240196         138.573626       33.239983         138.573563       33.239983         138.573379       33.239693         138.573300       33.239286         138.573148       33.238375         138.573125       33.238293         138.573086       33.238161         138.573077       33.238161         138.572992       33.237698         138.572986       33.237612         138.572986       33.237612         138.572986       33.237612         138.572986       33.237662         138.573174       33.235762         138.573210       33.23532         138.573227       33.235135	138.573561	33.241817
138.573703       33.240758         138.573690       33.240696         138.573623       33.240460         138.573626       33.240196         138.573626       33.240196         138.573626       33.240196         138.573626       33.240983         138.573626       33.239983         138.573563       33.239983         138.573563       33.239983         138.573379       33.239693         138.573300       33.239286         138.573125       33.238770         138.573148       33.238175         138.573086       33.238161         138.573086       33.237693         138.573051       33.237698         138.572986       33.237612         138.572986       33.237646         138.572986       33.237662         138.572986       33.237662         138.572986       33.237662         138.573053       33.236481         138.573174       33.235762         138.573210       33.235135	138.573706	33.241358
138.573690       33.240696         138.573623       33.240460         138.573639       33.240320         138.573626       33.240196         138.573626       33.240196         138.573626       33.239983         138.573563       33.239983         138.573563       33.239983         138.573563       33.239983         138.573563       33.239983         138.573563       33.239983         138.573300       33.239286         138.573148       33.238770         138.573148       33.238293         138.573086       33.238161         138.573051       33.237698         138.572986       33.237698         138.572986       33.237612         138.572986       33.236791         138.572986       33.236791         138.572986       33.237662         138.573174       33.235762         138.573210       33.235135	138.573743	33.241049
138.573623       33.240460         138.573629       33.240320         138.573626       33.240217         138.573626       33.240196         138.573563       33.239983         138.573563       33.239983         138.573563       33.239983         138.573563       33.239983         138.573563       33.239983         138.573563       33.239983         138.57379       33.239693         138.57300       33.239286         138.573125       33.238770         138.573125       33.238293         138.573086       33.238161         138.573051       33.237698         138.572986       33.237698         138.572986       33.237635         138.572986       33.236791         138.573053       33.236681         138.573053       33.235762         138.573174       33.235762         138.573227       33.235135	138.573703	33.240758
138.573639       33.240320         138.573626       33.240217         138.573626       33.240196         138.573563       33.239983         138.573563       33.239983         138.573379       33.239693         138.573300       33.239286         138.573100       33.239286         138.573124       33.238770         138.573148       33.238293         138.573125       33.238293         138.573086       33.238161         138.573086       33.238161         138.573051       33.237698         138.572986       33.237698         138.572986       33.237466         138.572986       33.236791         138.572986       33.236791         138.573053       33.235762         138.573174       33.235762         138.573227       33.235135	138.573690	33.240696
138.573626       33.240217         138.573626       33.240196         138.573563       33.239983         138.573379       33.239693         138.573300       33.239286         138.57300       33.239286         138.573224       33.238770         138.573148       33.238375         138.573125       33.238293         138.573086       33.238161         138.573077       33.238161         138.573051       33.237693         138.572986       33.237635         138.572986       33.237635         138.572986       33.237466         138.573053       33.236791         138.573174       33.235762         138.573227       33.235135	138.573623	33.240460
138.573626       33.240196         138.573563       33.239983         138.573563       33.239983         138.573379       33.239693         138.573300       33.239286         138.573224       33.238270         138.573125       33.238275         138.573125       33.238293         138.573086       33.238161         138.573077       33.238161         138.573051       33.237993         138.572986       33.237698         138.572986       33.237612         138.572986       33.237612         138.572986       33.236791         138.573053       33.236481         138.573174       33.235762         138.573210       33.23532         138.573227       33.235135	138.573639	33.240320
138.573563       33.239983         138.573379       33.239693         138.573300       33.239286         138.573224       33.238770         138.573125       33.238293         138.573086       33.238175         138.573086       33.238161         138.573077       33.238161         138.573051       33.237698         138.572986       33.237698         138.572986       33.237612         138.572986       33.237612         138.572986       33.237612         138.573053       33.236481         138.573174       33.235762         138.573210       33.23532         138.573227       33.235135	138.573626	33.240217
138.573379       33.239693         138.573300       33.239286         138.573224       33.238770         138.573148       33.238375         138.573125       33.238293         138.573086       33.238161         138.573077       33.238161         138.573051       33.237698         138.572986       33.237698         138.572986       33.237612         138.572986       33.237612         138.572986       33.237612         138.572986       33.237612         138.573053       33.237665         138.573053       33.23762         138.573174       33.235762         138.573210       33.235135	138.573626	33.240196
138.573300       33.239286         138.573324       33.238770         138.573148       33.238375         138.573125       33.238293         138.573086       33.238161         138.573086       33.238161         138.573077       33.238125         138.573051       33.237993         138.572992       33.237698         138.572986       33.237635         138.572986       33.237612         138.572986       33.237466         138.572986       33.236791         138.573053       33.235762         138.573174       33.235762         138.573210       33.235135	138.573563	33.239983
138.573224       33.238770         138.573148       33.238375         138.573125       33.238293         138.573086       33.238161         138.573077       33.238125         138.573051       33.237698         138.572992       33.237698         138.572986       33.237612         138.572986       33.237612         138.572986       33.237666         138.572986       33.237612         138.572986       33.237666         138.572986       33.237612         138.572986       33.237612         138.572987       33.237666         138.573053       33.236481         138.573174       33.235762         138.573210       33.235135	138.573379	33.239693
138.573148       33.238375         138.573125       33.238293         138.573086       33.238161         138.573077       33.238125         138.573051       33.237993         138.572992       33.237698         138.572986       33.237635         138.572986       33.237612         138.572986       33.237466         138.572986       33.236481         138.573053       33.235762         138.573174       33.235732         138.573210       33.235135	138.573300	33.239286
138.573125       33.238293         138.573086       33.238161         138.573077       33.238125         138.573051       33.237993         138.572992       33.237698         138.572986       33.237635         138.572986       33.237612         138.572986       33.237466         138.572986       33.236481         138.573053       33.235762         138.573174       33.235762         138.573210       33.235135	138.573224	33.238770
138.573086       33.238161         138.573077       33.238125         138.573051       33.237993         138.572992       33.237698         138.572986       33.237635         138.572986       33.237612         138.572987       33.237466         138.572986       33.236481         138.573053       33.235762         138.573174       33.23532         138.573227       33.235135	138.573148	33.238375
138.573077       33.238125         138.573051       33.237993         138.572992       33.237698         138.572986       33.237635         138.572986       33.237612         138.572986       33.237466         138.572986       33.237466         138.572986       33.237466         138.572986       33.236481         138.573053       33.235762         138.573174       33.235762         138.573210       33.235135	138.573125	33.238293
138.573051       33.237993         138.572992       33.237698         138.572986       33.237635         138.572986       33.237612         138.572987       33.237466         138.572986       33.237466         138.572986       33.236481         138.573053       33.235762         138.573210       33.235332         138.573227       33.235135	138.573086	33.238161
138.572992       33.237698         138.572986       33.237635         138.572986       33.237612         138.572987       33.237466         138.572986       33.237466         138.572986       33.236481         138.573053       33.235762         138.573210       33.235332         138.573227       33.235135	138.573077	33.238125
138.572986       33.237635         138.572986       33.237612         138.572987       33.237466         138.572986       33.236791         138.573053       33.236481         138.573174       33.235762         138.573210       33.235135	138.573051	33.237993
138.572986       33.237612         138.572987       33.237466         138.572986       33.236791         138.573053       33.236481         138.573174       33.235762         138.573210       33.235332         138.573227       33.235135	138.572992	33.237698
138.572987       33.237466         138.572986       33.236791         138.573053       33.236481         138.573174       33.235762         138.573210       33.235332         138.573227       33.235135	138.572986	33.237635
138.572986       33.236791         138.573053       33.236481         138.573174       33.235762         138.573210       33.235332         138.573227       33.235135	138.572986	33.237612
138.573053       33.236481         138.573174       33.235762         138.573210       33.235332         138.573227       33.235135	138.572987	33.237466
138.573174     33.235762       138.573210     33.235332       138.573227     33.235135	138.572986	33.236791
138.573210     33.235332       138.573227     33.235135	138.573053	33.236481
138.573227 33.235135	138.573174	33.235762
	138.573210	33.235332
33.235099	138.573227	33.235135
	138.573244	33.235099

138.573271	33.234960
138.573348	33.234650
138.573353	33.234525
138.573352	33.234487
138.573341	33.234427
138.573322	33.234377
138.573315	33.234352
138.573315	33.234349
138.573300	33.234239
138.573198	33.233660
138.573128	33.233250
138.573080	33.233001
138.573052	33.232951
138.572844	33.232793
138.572636	33.232694
138.572224	33.232579
138.571535	33.232524
138.571042	33.232535
138.570556	33.232595
138.570228	33.232525
138.569983	33.232349
138.569937	33.232316
138.569887	33.232276
138.569846	33.232247
138.569757	33.232186
138.569697	33.232144
138.569291	33.231887
138.569051	33.231749
138.568516	33.231629
138.567805	33.231455
138.567291	33.231387
138.566579	33.231407
138.565889	33.231416
138.565816	33.231425
138.565745	33.231438
138.565674	33.231457
138.565605	33.231481
138.565410	33.231587

138.565169	33.231804	
138.565093	33.231911	
138.565019	33.231976	
138.564879	33.232066	
138.564521	33.232291	
138.564172	33.232499	
138.564030	33.232591	
138.563900	33.232617	
138.563793	33.232517	
138.563784	33.232502	
138.563762	33.232486	
138.563735	33.232472	
138.563733	33.232470	
138.563726	33.232463	
138.563714	33.232454	

(b) the land that is bounded by a line commencing at the point in Section 399, Hundred of Belalie with Longitude 138.566696° East and Latitude 33.275689° South; then generally easterly, south easterly, south westerly, north westerly and northerly to the point of commencement, in straight lines through the following coordinate points—

Longitude East	Latitude South	
138.566696	33.275689	
138.567167	33.275686	
138.567421	33.276050	
138.567398	33.276089	
138.567158	33.276163	
138.567156	33.276164	
138.567014	33.276026	
138.566719	33.275958	

### 2—Purposes for which greenway set aside

The land is set aside as a trail for use by members of the public and visitors to this State for the purposes of recreational walking and recreational cycling, with the land identified in clause 1(b) established as land for camping, huts or associated facilities for use in conjunction with the trail.

#### **3**—Name of greenway

The name of the greenway is the Bundaleer Mawson Greenway.

#### 30 January 2018

# Schedule 3—Wirrabara Heysen Greenway

### 1—Identification of land

The whole of the following land:

(a) the land that lies between 2 lines parallel to and 10.06 metres either side of a line commencing at the point of intersection of the eastern boundary of Section 14, Hundred of Darling (being a western boundary of Avonmore Road) with Latitude 33.072086° South; then generally south westerly traversing Sections 14, 56 and 54, Hundred of Darling to the point with Longitude 138.212354° East and Latitude 33.084086° South, in straight lines through the following coordinate points—

Longitude East	Latitude South	
138.223147	33.072086	
138.223090	33.072109	
138.223037	33.072131	
138.222968	33.072169	
138.222891	33.072213	
138.222821	33.072273	
138.222759	33.072342	
138.222666	33.072441	
138.222639	33.072456	
138.222597	33.072483	
138.222512	33.072559	
138.222425	33.072654	
138.222350	33.072744	
138.222253	33.072849	
138.222187	33.072928	
138.222091	33.073007	
138.221945	33.073142	
138.221825	33.073266	
138.221727	33.073348	
138.221691	33.073379	
138.221658	33.073407	
138.221628	33.073437	
138.221549	33.073515	
138.221351	33.073567	
138.221323	33.073557	
138.221211	33.073552	
138.221177	33.073562	
138.221139	33.073567	
138.220965	33.073669	

138.220591       33.073877         138.220468       33.074000         138.220363       33.074150         138.220301       33.074265         138.220268       33.074408		1
138.220591         33.073877           138.220468         33.074000           138.220363         33.074150           138.220268         33.074265           138.220268         33.074408           138.220238         33.074507           138.220122         33.074559           138.220162         33.074659           138.220122         33.074803           138.220101         33.074865           138.220033         33.075057           138.220033         33.07557           138.220001         33.07561           138.21985         33.07569           138.21985         33.07569           138.21985         33.07569           138.219780         33.075838           138.21979         33.07649           138.218779         33.07650           138.218779         33.07754           138.218779         33.07754           138.217975         33.07754           138.21772         33.07859           138.21732         33.07983           138.21663         33.079039           138.216548         33.07904           138.216548         33.079075           138.216548         33.079075	138.220844	33.073757
138.220468         33.074000           138.220363         33.074150           138.220301         33.074265           138.220268         33.074408           138.220238         33.074507           138.220122         33.074588           138.220162         33.074659           138.220122         33.074803           138.220101         33.074865           138.220033         33.075057           138.220033         33.07557           138.220001         33.07561           138.21985         33.07561           138.21985         33.07569           138.219894         33.07569           138.219780         33.076250           138.219780         33.07650           138.21979         33.076449           138.218561         33.07917           138.218561         33.077574           138.217975         33.07814           138.21732         33.07859           138.21663         33.07903           138.21677         33.07814           138.216583         33.079039           138.216548         33.079039           138.216548         33.079075           138.216548         33.079075	138.220760	33.073782
138.220363         33.074150           138.220301         33.074265           138.220268         33.074408           138.220192         33.074507           138.220162         33.074588           138.220162         33.074509           138.220162         33.074803           138.220101         33.074876           138.220033         33.075057           138.220033         33.075188           138.22001         33.075188           138.22001         33.07569           138.22001         33.075188           138.22001         33.07569           138.21985         33.075261           138.21984         33.075261           138.21984         33.075481           138.219780         33.075481           138.219123         33.07650           138.21879         33.07649           138.21879         33.07754           138.218779         33.07783           138.217975         33.07784           138.21732         33.07784           138.21732         33.07869           138.21732         33.07889           138.21663         3.07983           138.216777         3.078813 <td>138.220591</td> <td>33.073877</td>	138.220591	33.073877
138.220301         33.074265           138.220268         33.074408           138.220192         33.074507           138.220192         33.074559           138.220162         33.074659           138.220162         33.074803           138.220101         33.074965           138.22003         33.074965           138.22003         33.07557           138.22003         33.07557           138.22001         33.07567           138.22003         33.07561           138.22001         33.07561           138.219985         33.07569           138.219894         33.075838           138.219780         33.075838           138.219780         33.076649           138.21979         33.076649           138.218779         33.07574           138.21879         33.07574           138.21861         33.07783           138.21772         33.078269           138.217372         33.078269           138.21663         33.079039           138.216548         33.079039           138.216548         33.079039           138.216548         33.079075           138.216548         33.079075	138.220468	33.074000
138.220268         33.074408           138.220238         33.074507           138.220192         33.074588           138.220162         33.074659           138.220122         33.074803           138.220101         33.074876           138.220033         33.075057           138.220033         33.075197           138.220001         33.075197           138.21985         33.075261           138.21984         33.075369           138.21985         33.075481           138.219780         33.075481           138.219780         33.076550           138.219780         33.07650           138.219780         33.076649           138.21979         33.076649           138.218779         33.077574           138.218561         33.077574           138.21755         33.078269           138.217372         33.078813           138.216777         33.078813           138.216516         33.079039           138.216548         33.079075           138.216544         33.079075           138.216544         33.079075           138.216545         33.079075           138.216454         33.	138.220363	33.074150
138.220238         33.074507           138.220192         33.074588           138.220162         33.074659           138.22012         33.074803           138.22011         33.074876           138.22003         33.074965           138.220033         33.075057           138.220033         33.075197           138.22001         33.075197           138.210985         33.075261           138.219985         33.075369           138.219780         33.075481           138.219780         33.07550           138.219780         33.076550           138.219780         33.07650           138.219780         33.07650           138.219780         33.07650           138.219780         33.076649           138.21979         33.076649           138.218719         33.077574           138.218561         33.077574           138.217372         33.07813           138.217372         33.078269           138.216777         33.07813           138.216516         33.07903           138.216548         33.079064           138.216548         33.079075           138.216544         33.079078	138.220301	33.074265
138.220192       33.074588         138.220162       33.074659         138.220122       33.074803         138.220101       33.074876         138.220033       33.074965         138.220033       33.075057         138.220003       33.075188         138.220001       33.075197         138.219985       33.075261         138.219985       33.07569         138.219780       33.075481         138.219780       33.076459         138.219780       33.0756481         138.219780       33.076649         138.218779       33.076649         138.218779       33.077574         138.218561       33.077574         138.217975       33.078269         138.217975       33.078269         138.217975       33.078269         138.217372       33.078269         138.21663       33.079039         138.216548       33.079039         138.216548       33.079075         138.216548       33.079075         138.216454       33.079075         138.216454       33.079075         138.216454       33.079075         138.216454       33.079075 <td>138.220268</td> <td>33.074408</td>	138.220268	33.074408
138.220162       33.074659         138.220122       33.074803         138.220101       33.074876         138.22003       33.074965         138.220033       33.075057         138.220003       33.075188         138.220001       33.075197         138.21001       33.07561         138.219985       33.07569         138.219894       33.07569         138.219780       33.076481         138.219780       33.07650         138.219780       33.076649         138.218561       33.077250         138.218561       33.077574         138.217975       33.077869         138.217975       33.078269         138.217372       33.078269         138.217372       33.078414         138.21663       33.079039         138.216548       33.07904         138.216548       33.079075         138.216548       33.079075         138.216544       33.079075         138.216454       33.079075         138.216454       33.079075         138.216454       33.079075	138.220238	33.074507
138.220122       33.074803         138.220101       33.074876         138.220063       33.074965         138.220033       33.075057         138.220003       33.075188         138.220001       33.075188         138.219985       33.075261         138.219985       33.075369         138.219894       33.075369         138.219780       33.075481         138.219482       33.075838         138.219482       33.075649         138.219123       33.076649         138.218779       33.076649         138.218561       33.077574         138.217975       33.07780         138.217975       33.078599         138.217015       33.078813         138.216863       33.079039         138.216777       33.07904         138.216516       33.079075         138.216548       33.079075         138.216454       33.079075         138.216454       33.079075         138.216454       33.079075         138.216454       33.079075         138.216454       33.079075	138.220192	33.074588
138.220101         33.074876           138.220063         33.074965           138.220033         33.075057           138.220003         33.075188           138.220001         33.075197           138.219985         33.075261           138.219985         33.075481           138.219894         33.075481           138.219780         33.075481           138.219482         33.07569           138.219780         33.076250           138.219123         33.076649           138.218779         33.076649           138.218779         33.077574           138.217975         33.077574           138.217015         33.078269           138.217015         33.078269           138.217015         33.079039           138.21663         33.079039           138.216583         33.079075           138.216548         33.079075           138.216484         33.079079           138.216454         33.079075           138.216454         33.079075           138.216454         33.079075           138.216454         33.079075           138.216454         33.079075           138.216454 <td< td=""><td>138.220162</td><td>33.074659</td></td<>	138.220162	33.074659
138.220063       33.074965         138.220033       33.075057         138.220003       33.075188         138.220001       33.075197         138.219985       33.075261         138.219894       33.075369         138.219780       33.075481         138.219482       33.075838         138.219482       33.076250         138.218779       33.076649         138.218561       33.077574         138.217975       33.077574         138.217975       33.077814         138.217372       33.078269         138.217015       33.077983         138.21663       33.079039         138.216577       33.07814         138.216583       33.079075         138.216548       33.079079         138.216548       33.079075         138.216454       33.079075         138.216454       33.079079         138.216454       33.079075         138.216454       33.079075         138.216454       33.079075	138.220122	33.074803
138.220033       33.075057         138.220003       33.075188         138.220001       33.075197         138.219985       33.075261         138.219985       33.075369         138.219780       33.075481         138.219482       33.075838         138.219123       33.076250         138.218779       33.076649         138.218561       33.07750         138.218554       33.077250         138.217975       33.077574         138.217633       33.077983         138.217372       33.078269         138.217372       33.07899         138.21654       33.079039         138.216577       33.079039         138.216548       33.079075         138.21654       33.079075         138.21654       33.079075         138.216415       33.079075	138.220101	33.074876
138.220003       33.075188         138.220001       33.075197         138.219985       33.075261         138.219985       33.075369         138.219780       33.075481         138.219482       33.075481         138.219482       33.075369         138.219482       33.075481         138.219123       33.076649         138.218779       33.076649         138.218561       33.077250         138.218254       33.077574         138.217975       33.078269         138.217372       33.078269         138.217015       33.078599         138.216863       33.079039         138.216583       33.079064         138.216548       33.079075         138.216548       33.079075         138.216454       33.079079         138.216454       33.079075         138.216454       33.079075         138.216454       33.079075         138.216454       33.079075	138.220063	33.074965
138.220001       33.075197         138.219985       33.075261         138.219985       33.075369         138.219780       33.075481         138.219482       33.075838         138.219482       33.076250         138.219123       33.076649         138.218561       33.077917         138.218561       33.077250         138.217975       33.07784         138.217975       33.07784         138.217633       33.077983         138.217015       33.078269         138.21633       33.078714         138.21633       33.0787983         138.21633       33.078599         138.21633       33.078714         138.216663       33.079039         138.216583       33.079039         138.216548       33.079075         138.216548       33.079075         138.216444       33.079079         138.216454       33.079079         138.216454       33.079075         138.216415       33.079075	138.220033	33.075057
138.219985       33.075261         138.219894       33.075369         138.219780       33.075481         138.219482       33.075838         138.219123       33.076250         138.218779       33.076649         138.218561       33.077250         138.218254       33.077574         138.217975       33.077574         138.217015       33.078269         138.217015       33.078599         138.216663       33.079039         138.216548       33.079064         138.216548       33.079075         138.216544       33.079075         138.216415       33.079075	138.220003	33.075188
138.219894       33.075369         138.219780       33.075481         138.219780       33.075838         138.219482       33.076250         138.218779       33.076649         138.218561       33.077250         138.218254       33.077250         138.217975       33.077814         138.217372       33.078269         138.21633       33.078599         138.216663       33.078813         138.216583       33.079039         138.216548       33.079075         138.216484       33.079078         138.216454       33.079075         138.216454       33.079075         138.216454       33.079075         138.216454       33.079075	138.220001	33.075197
138.219780       33.075481         138.219482       33.075838         138.219123       33.076250         138.218779       33.076649         138.218561       33.0776917         138.218561       33.077250         138.217975       33.077574         138.217975       33.077983         138.217372       33.078269         138.21633       33.078714         138.216683       33.078714         138.216583       33.079039         138.216548       33.079064         138.216548       33.079075         138.216484       33.079075         138.216454       33.079075         138.216454       33.079075         138.216454       33.079075	138.219985	33.075261
138.219482       33.075838         138.219123       33.076250         138.218779       33.076649         138.218561       33.076917         138.218254       33.077250         138.217975       33.077574         138.217633       33.077983         138.217372       33.078269         138.216863       33.078714         138.216663       33.078714         138.216583       33.079039         138.216548       33.079064         138.216548       33.079075         138.216484       33.079078         138.216454       33.079075         138.216454       33.079075         138.216454       33.079075         138.216454       33.079075	138.219894	33.075369
138.219123       33.076250         138.218779       33.076649         138.218561       33.076917         138.218561       33.077570         138.218254       33.077574         138.217975       33.077574         138.217633       33.077983         138.217372       33.078269         138.216863       33.078599         138.216863       33.078714         138.216863       33.079039         138.216548       33.079064         138.216516       33.079075         138.216454       33.079079         138.216454       33.079075         138.216454       33.079075         138.216454       33.079075         138.216454       33.079075	138.219780	33.075481
138.218779       33.076649         138.218561       33.076917         138.218254       33.077250         138.217975       33.077574         138.217633       33.077983         138.217633       33.077983         138.217372       33.078269         138.217015       33.078599         138.216863       33.078714         138.216777       33.078813         138.216583       33.079039         138.216516       33.079075         138.216484       33.079075         138.216454       33.079075         138.216454       33.079075         138.216453       33.079075         138.216454       33.079075         138.216454       33.079075         138.216454       33.079075	138.219482	33.075838
138.218561       33.076917         138.218254       33.077250         138.217975       33.077574         138.217633       33.077983         138.217372       33.078269         138.217015       33.078599         138.216863       33.078714         138.216863       33.078714         138.216583       33.079039         138.216548       33.079039         138.216516       33.079075         138.216454       33.079075         138.216454       33.079075         138.216454       33.079075         138.216454       33.079075         138.216454       33.079075         138.216454       33.079075         138.216454       33.079075	138.219123	33.076250
138.218254       33.077250         138.217975       33.077574         138.217633       33.077983         138.217372       33.078269         138.217015       33.078599         138.216863       33.078714         138.216577       33.078813         138.216583       33.079039         138.216548       33.079064         138.216548       33.079075         138.216484       33.079078         138.216454       33.079079         138.216454       33.079075         138.216454       33.079075         138.216454       33.079079         138.216454       33.079079         138.216454       33.079075         138.216454       33.079075	138.218779	33.076649
138.217975       33.077574         138.217633       33.077983         138.217633       33.078269         138.217015       33.078599         138.216863       33.078714         138.216863       33.078813         138.216583       33.079039         138.216548       33.079064         138.216444       33.079075         138.216454       33.079075         138.216454       33.079075         138.216454       33.079075         138.216454       33.079075         138.216454       33.079075         138.216454       33.079075         138.216454       33.079075         138.216454       33.079075         138.216454       33.079075	138.218561	33.076917
138.217633       33.077983         138.217372       33.078269         138.217015       33.078599         138.216863       33.078714         138.216777       33.078813         138.216583       33.079039         138.216548       33.079064         138.216516       33.079075         138.216484       33.079078         138.216454       33.079079         138.216454       33.079075         138.216454       33.079075         138.216454       33.079075         138.216454       33.079075         138.216454       33.079075         138.216454       33.079075         138.216454       33.079075         138.216473       33.079062	138.218254	33.077250
138.217372       33.078269         138.217015       33.078599         138.216863       33.078714         138.216863       33.078714         138.216777       33.078813         138.216583       33.079039         138.216548       33.079064         138.216516       33.079075         138.216484       33.079078         138.216454       33.079075         138.216454       33.079075         138.216454       33.079075         138.216454       33.079075         138.216454       33.079075         138.216454       33.079075	138.217975	33.077574
138.217015       33.078599         138.216863       33.078714         138.216777       33.078813         138.216583       33.079039         138.216548       33.079064         138.216516       33.079075         138.216484       33.079078         138.216454       33.079078         138.216454       33.079075         138.216454       33.079075         138.216454       33.079075         138.216454       33.079075         138.216454       33.079075	138.217633	33.077983
138.216863       33.078714         138.216777       33.078813         138.216583       33.079039         138.216548       33.079064         138.216516       33.079075         138.216484       33.079078         138.216454       33.079079         138.216454       33.079075         138.216454       33.079075         138.216454       33.079075         138.216453       33.079075         138.216415       33.079075         138.216373       33.079062	138.217372	33.078269
138.216777       33.078813         138.216583       33.079039         138.216548       33.079064         138.216516       33.079075         138.216484       33.079078         138.216454       33.079079         138.216454       33.079079         138.216454       33.079075         138.216453       33.079075         138.216454       33.079075         138.216453       33.079075	138.217015	33.078599
138.216583       33.079039         138.216548       33.079064         138.216516       33.079075         138.216484       33.079078         138.216454       33.079079         138.216415       33.079075         138.216373       33.079062	138.216863	33.078714
138.216548       33.079064         138.216516       33.079075         138.216484       33.079078         138.216454       33.079079         138.216415       33.079075         138.216373       33.079062	138.216777	33.078813
138.216516       33.079075         138.216484       33.079078         138.216454       33.079079         138.216415       33.079075         138.216373       33.079062	138.216583	33.079039
138.216484       33.079078         138.216454       33.079079         138.216415       33.079075         138.216373       33.079062	138.216548	33.079064
138.216454       33.079079         138.216415       33.079075         138.216373       33.079062	138.216516	33.079075
138.216415     33.079075       138.216373     33.079062	138.216484	33.079078
138.216373 33.079062	138.216454	33.079079
	138.216415	33.079075
33.079049	138.216373	33.079062
	138.216327	33.079049

138.216276       33.079042         138.216217       33.079037         138.215816       33.078998         138.215276       33.078946         138.215031       33.079012         138.215112       33.079054         138.215230       33.079260         138.215409       33.079348         138.215409       33.079665         138.215463       33.079665         138.215463       33.079665         138.215440       33.079743         138.215289       33.079852         138.21555       33.080013         138.214466       33.080778         138.214458       33.080778         138.21420       33.080820         138.214202       33.080962         138.214140       33.080962         138.214175       33.081012         138.21410       33.081072         138.214140       33.081123
138.215816       33.078998         138.215276       33.078946         138.215031       33.079012         138.215112       33.079054         138.215115       33.079260         138.215230       33.079260         138.215409       33.079348         138.215409       33.079665         138.215463       33.079665         138.215440       33.079852         138.215289       33.079852         138.215055       33.080013         138.214766       33.080271         138.214214       33.080820         138.214205       33.080820         138.214202       33.080962         138.214192       33.081072         138.214140       33.081072
138.215276       33.078946         138.215031       33.079012         138.215031       33.079054         138.215112       33.079260         138.215230       33.079260         138.215409       33.079348         138.215409       33.079348         138.215409       33.079665         138.215463       33.079665         138.215440       33.079743         138.21524       33.079825         138.21524       33.079852         138.21555       33.080013         138.214766       33.080271         138.214458       33.080535         138.214202       33.080820         138.214205       33.08065         138.214202       33.080962         138.214192       33.081072         138.214140       33.081123
138.215031       33.079012         138.215112       33.079054         138.215115       33.079260         138.215230       33.079348         138.215409       33.079348         138.215409       33.079532         138.215463       33.079665         138.215440       33.079743         138.21524       33.079825         138.215289       33.079852         138.215055       33.080013         138.214766       33.080271         138.214458       33.080535         138.214202       33.080820         138.214205       33.080865         138.214202       33.080911         138.214192       33.081072         138.214140       33.081123
138.215112       33.079054         138.215115       33.079128         138.215230       33.079260         138.215409       33.079348         138.215409       33.079532         138.215471       33.079665         138.215463       33.079743         138.215324       33.079825         138.215289       33.079852         138.215055       33.080013         138.21456       33.080271         138.214233       33.080535         138.214214       33.080820         138.214205       33.080965         138.214205       33.080962         138.214192       33.081019         138.21410       33.081123
138.215115       33.079128         138.215230       33.079260         138.215409       33.079348         138.215471       33.079532         138.215463       33.079665         138.215463       33.079743         138.215324       33.079825         138.215289       33.079852         138.215055       33.080013         138.214766       33.080271         138.214233       33.080778         138.214214       33.080820         138.214205       33.080911         138.214202       33.080962         138.214192       33.081123
138.215230       33.079260         138.215409       33.079348         138.215471       33.079532         138.215463       33.079665         138.215463       33.079743         138.215324       33.079825         138.215289       33.079852         138.215055       33.080013         138.214766       33.080271         138.214233       33.080778         138.214205       33.080865         138.214202       33.080911         138.214192       33.080962         138.214192       33.081072         138.21410       33.081123
138.215409       33.079348         138.215471       33.079532         138.215463       33.079665         138.215463       33.079743         138.215324       33.079825         138.215289       33.079852         138.215055       33.080013         138.214766       33.080271         138.214233       33.080535         138.214205       33.080820         138.214205       33.080865         138.214202       33.080911         138.214199       33.080962         138.214175       33.081072         138.214140       33.081123
138.215471       33.079532         138.215463       33.079665         138.215440       33.079743         138.215324       33.079825         138.215289       33.079852         138.215055       33.080013         138.214766       33.080271         138.214458       33.080535         138.214233       33.080778         138.214205       33.080865         138.214202       33.080911         138.214192       33.080962         138.214175       33.081072         138.214140       33.081123
138.215463       33.079665         138.215440       33.079743         138.215324       33.079825         138.215289       33.079852         138.215055       33.080013         138.214766       33.080271         138.214458       33.080535         138.214214       33.080778         138.214205       33.080820         138.214202       33.080865         138.214202       33.080911         138.214192       33.081019         138.214175       33.081072         138.214140       33.081123
138.215440       33.079743         138.215324       33.079825         138.215289       33.079852         138.215055       33.080013         138.214766       33.080271         138.214458       33.080535         138.214233       33.080778         138.214205       33.080820         138.214205       33.080865         138.214202       33.080962         138.214199       33.080962         138.214175       33.081072         138.214140       33.081123
138.215324       33.079825         138.215289       33.079852         138.215055       33.080013         138.214766       33.080271         138.214458       33.080535         138.214233       33.080778         138.214205       33.080820         138.214205       33.080865         138.214202       33.080911         138.214199       33.080962         138.214192       33.081019         138.214175       33.081072         138.214140       33.081123
138.215289       33.079852         138.215055       33.080013         138.214766       33.080271         138.214458       33.080535         138.214233       33.080778         138.214214       33.080820         138.214205       33.080865         138.214202       33.080865         138.214202       33.080911         138.214199       33.080962         138.214192       33.081019         138.214175       33.081072         138.214140       33.081123
138.215055       33.080013         138.214766       33.080271         138.214458       33.080535         138.214233       33.080778         138.214214       33.080820         138.214205       33.080865         138.214202       33.080911         138.214199       33.080962         138.214192       33.081019         138.214175       33.081072         138.214140       33.081123
138.214766       33.080271         138.214458       33.080535         138.214233       33.080778         138.214214       33.080820         138.214205       33.080865         138.214202       33.080911         138.214199       33.080962         138.214192       33.081019         138.214175       33.081072         138.214140       33.081123
138.214458       33.080535         138.214233       33.080778         138.214214       33.080820         138.214205       33.080865         138.214202       33.080911         138.214199       33.080962         138.214192       33.081019         138.214175       33.081072         138.214140       33.081123
138.214233       33.080778         138.214214       33.080820         138.214205       33.080865         138.214202       33.080911         138.214199       33.080962         138.214192       33.081019         138.214175       33.081072         138.214140       33.081123
138.214214       33.080820         138.214205       33.080865         138.214202       33.080911         138.214199       33.080962         138.214192       33.081019         138.214175       33.081072         138.214140       33.081123
138.214205       33.080865         138.214202       33.080911         138.214199       33.080962         138.214192       33.081019         138.214175       33.081072         138.214140       33.081123
138.214202     33.080911       138.214199     33.080962       138.214192     33.081019       138.214175     33.081072       138.214140     33.081123
138.214199       33.080962         138.214192       33.081019         138.214175       33.081072         138.214140       33.081123
138.214192     33.081019       138.214175     33.081072       138.214140     33.081123
138.214175     33.081072       138.214140     33.081123
138.214140 33.081123
33.081161
138.214041 33.081188
33.081210
33.081234
138.213406 33.081369
33.081471
138.212241 33.081429
138.211738 33.081349
138.211181 33.081249
138.211005 33.081282
138.210978 33.081367
33.081643
138.210905 33.081951

138.210932	33.081981
138.211286	33.082083
138.211872	33.082255
138.212396	33.082389
138.212602	33.082528
138.212520	33.082876
138.212414	33.083116
138.212385	33.083235
138.212378	33.083326
138.212419	33.083472
138.212443	33.083715
138.212387	33.084016
138.212354	33.084086

(b) the land that lies between 2 lines parallel to and 10.06 metres either side of a line commencing at the point with Longitude 138.196980° East and Latitude 33.086940° South within Section 54, Hundred of Darling; then generally north westerly, westerly, northerly and westerly traversing Section 54, to the point of intersection on the western boundary of Section 54 with Latitude 33.081124° South, in straight lines through the following coordinate points—

Longitude East	Latitude South	
138.196980	33.086940	
138.196913	33.086860	
138.196794	33.086777	
138.196667	33.086711	
138.196520	33.086636	
138.196390	33.086586	
138.196277	33.086570	
138.196169	33.086576	
138.196001	33.086603	
138.195775	33.086603	
138.195769	33.086393	
138.195754	33.086310	
138.195731	33.086142	
138.195690	33.085823	
138.195645	33.085574	
138.195633	33.085510	
138.195604	33.085319	
138.195585	33.085156	

138.195542	33.084862
138.195475	33.084453
138.195421	33.084056
138.195420	33.084024
138.195385	33.083847
138.195381	33.083807
138.195336	33.083608
138.195324	33.083524
138.195254	33.083321
138.195214	33.083136
138.195290	33.083040
138.195540	33.082876
138.195702	33.082729
138.195904	33.082492
138.195944	33.082451
138.196030	33.082244
138.196064	33.081907
138.196057	33.081868
138.196051	33.081716
138.196061	33.081621
138.195952	33.081504
138.195734	33.081389
138.195536	33.081269
138.195476	33.081228
138.195289	33.081133
138.195218	33.081117
138.194773	33.081069
138.194603	33.081067
138.194554	33.081070
138.194379	33.081071
138.194348	33.081075
138.194207	33.081086
138.194020	33.081107
138.193997	33.081114
138.193962	33.081123
138.193830	33.081119
138.193517	33.081095
138.193313	33.081118

138.193008         33.081152           138.192781         33.081172           138.192537         33.081170           138.192537         33.081170           138.192537         33.081168           138.191961         33.081168           138.191961         33.08147           138.191961         33.08036           138.191412         33.080540           138.19117         33.080405           138.19117         33.08050           138.190962         33.080405           138.190962         33.080510           138.190962         33.080510           138.190964         33.08050           138.190954         33.08050           138.190544         33.08050           138.190545         33.08065           138.190546         33.08065           138.19006         33.080747           138.19006         33.080924           138.189846         33.080924           138.189846         33.080924           138.189846         33.08105           138.189846         33.081105           138.189049         33.081105           138.18930         3.081105           138.18944         3.081105		1
138.192537         33.081170           138.192129         33.081168           138.19164         33.081147           138.191648         33.080836           138.191648         33.080836           138.191648         33.080836           138.191648         33.080540           138.191272         33.080405           138.191272         33.080405           138.190962         33.080510           138.190962         33.080561           138.190964         33.080561           138.190664         33.080563           138.190519         33.080603           138.190544         33.080665           138.190168         33.080747           138.19006         33.080814           138.189804         33.080905           138.189804         33.080924           138.189804         33.080924           138.189804         33.081059           138.189804         33.081059           138.189804         33.081105           138.189804         33.081105           138.189804         33.081105           138.189802         33.081113           138.188744         33.081113           138.188002 <td< td=""><td>138.193008</td><td>33.081152</td></td<>	138.193008	33.081152
138.192129         33.081168           138.191961         33.081147           138.191961         33.080836           138.191648         33.080836           138.191412         33.080540           138.191272         33.080405           138.191272         33.080405           138.19151         33.080392           138.190962         33.080510           138.190664         33.080561           138.190544         33.080593           138.190544         33.080603           138.190544         33.080665           138.190546         33.080665           138.190168         33.080747           138.19006         33.080814           138.189804         33.080905           138.189804         33.080924           138.189804         33.080924           138.189804         33.08105           138.189804         33.08105           138.189804         33.081105           138.189804         33.081105           138.189804         33.081105           138.189049         33.081105           138.188744         33.081113           138.188766         33.081113           138.1887773	138.192781	33.081172
138.191961         33.081147           138.191648         33.080836           138.191412         33.080540           138.191412         33.080405           138.19172         33.080405           138.19151         33.080392           138.190962         33.080465           138.190962         33.080510           138.190964         33.080551           138.190544         33.080603           138.190544         33.080665           138.190544         33.080665           138.190546         33.080665           138.190546         33.080665           138.190168         33.080747           138.19006         33.080814           138.189006         33.080905           138.189804         33.080905           138.189804         33.080924           138.189635         33.080991           138.18964         33.081059           138.18903         33.081105           138.18944         33.081105           138.189049         33.081105           138.18846         33.081122           138.18846         33.081178           138.18773         33.081113           138.187699         33.081	138.192537	33.081170
138.191648         33.080836           138.191412         33.080540           138.191272         33.080405           138.191272         33.080392           138.19151         33.080392           138.19062         33.080510           138.19064         33.080561           138.19054         33.080665           138.19054         33.080665           138.19054         33.080665           138.19066         33.080665           138.190168         33.080747           138.19006         33.080924           138.189846         33.080924           138.189846         33.080924           138.189846         33.080924           138.189846         33.080924           138.189844         33.081048           138.189364         33.081059           138.189364         33.081059           138.189364         33.081105           138.188936         3.081105           138.188936         3.081105           138.188744         33.081165           138.188745         33.081142           138.188166         33.081142           138.188769         3.081113           138.18773         3.081113<	138.192129	33.081168
138.191412         33.080540           138.191272         33.080405           138.19151         33.080392           138.19052         33.080465           138.190962         33.080510           138.190962         33.080510           138.190964         33.080561           138.190664         33.080593           138.190544         33.080603           138.190546         33.080665           138.190168         33.080747           138.19006         33.080905           138.189846         33.080924           138.189846         33.080924           138.18964         33.081048           138.18964         33.081059           138.18964         33.081105           138.18964         33.081105           138.18964         33.081105           138.18964         33.081122           138.18800         33.081112           138.18802         33.081142           138.18802         33.081113           138.18773         33.081113           138.18769         33.081113           138.18769         33.081120           138.187038         33.081127           138.18604         33.081140 <td>138.191961</td> <td>33.081147</td>	138.191961	33.081147
138.191272         33.080405           138.191751         33.080392           138.19062         33.080465           138.190962         33.080510           138.190819         33.080510           138.190664         33.080561           138.190544         33.080603           138.190544         33.080603           138.19046         33.080665           138.19046         33.080747           138.19006         33.080924           138.189846         33.080924           138.189846         33.080924           138.18964         33.081048           138.18964         33.081048           138.18964         33.081105           138.18964         33.081105           138.18964         33.081105           138.18964         33.081105           138.189049         33.081105           138.188002         33.081112           138.18802         33.081113           138.18802         33.081113           138.18773         33.081113           138.18769         33.081113           138.187038         33.081120           138.187038         33.081127           138.18604         33.081140 <td>138.191648</td> <td>33.080836</td>	138.191648	33.080836
138.191151         33.080392           138.19062         33.080465           138.190819         33.080510           138.19064         33.080561           138.19064         33.080593           138.190544         33.080603           138.190346         33.080665           138.190346         33.080665           138.190168         33.080747           138.189046         33.080905           138.189846         33.080924           138.189843         33.080924           138.189364         33.081048           138.189364         33.081059           138.189364         33.081105           138.189049         33.081105           138.189049         33.081105           138.189049         33.081105           138.189049         33.081105           138.189049         33.081112           138.188002         33.081112           138.188166         33.081142           138.18826         33.081113           138.187773         33.081113           138.18729         33.081120           138.187038         33.081120           138.18604         33.081130           138.186047         33.	138.191412	33.080540
138.190962         33.080465           138.190664         33.080510           138.190664         33.080561           138.190544         33.080593           138.190544         33.080603           138.190346         33.080665           138.19006         33.080665           138.19006         33.080814           138.18904         33.080905           138.189846         33.080924           138.189846         33.081048           138.189364         33.081059           138.189364         33.081059           138.189049         33.081105           138.189364         33.081105           138.189049         33.081105           138.189049         33.081122           138.189049         33.081122           138.188002         33.081178           138.188166         33.081178           138.188202         33.081113           138.187773         33.081113           138.187699         33.081120           138.187236         33.081120           138.18604         33.081127           138.18604         33.081140           138.186047         33.081146	138.191272	33.080405
138.190819       33.080510         138.190664       33.080561         138.190544       33.080593         138.190519       33.080603         138.190346       33.080665         138.19006       33.080747         138.189006       33.080905         138.189846       33.080905         138.189804       33.080924         138.189635       33.080991         138.18964       33.081048         138.18964       33.081059         138.189403       33.081059         138.18944       33.081105         138.18945       33.081105         138.18946       33.081105         138.18944       33.081122         138.188546       33.081178         138.188166       33.081178         138.188166       33.081113         138.1887773       33.081113         138.187420       33.081113         138.187420       33.081120         138.187038       33.081127         138.18604       33.081140         138.18604       33.081140         138.186047       33.081146	138.191151	33.080392
138.190664         33.080561           138.190544         33.080593           138.190519         33.080603           138.190346         33.080665           138.19006         33.080747           138.19006         33.080905           138.189846         33.080924           138.189804         33.080924           138.189635         33.080991           138.18964         33.081059           138.18964         33.081059           138.189364         33.081105           138.189403         33.081105           138.18944         33.081105           138.18944         33.081105           138.189364         33.081122           138.188744         33.081122           138.188380         33.081178           138.188002         33.081113           138.187773         33.081113           138.187699         33.081111           138.187420         33.081120           138.187038         33.081120           138.18604         33.081140           138.18604         33.081150           138.186047         33.081146	138.190962	33.080465
138.190544         33.080593           138.190519         33.080603           138.190346         33.080665           138.190168         33.080747           138.190006         33.080814           138.189846         33.080905           138.189804         33.080924           138.189804         33.080924           138.189635         33.080991           138.18964         33.081048           138.18964         33.081059           138.18964         33.081105           138.18964         33.081105           138.18964         33.081105           138.188744         33.081105           138.18866         33.081165           138.188744         33.081178           138.18866         33.081178           138.188002         33.081113           138.187773         33.081113           138.187699         33.081113           138.187236         33.081120           138.187038         33.081120           138.186047         33.081140           138.186047         33.081140	138.190819	33.080510
138.190519       33.080603         138.190346       33.080665         138.190168       33.080747         138.190006       33.08091         138.18904       33.080924         138.18964       33.080924         138.189635       33.080991         138.18964       33.081048         138.18964       33.081059         138.189403       33.081059         138.189404       33.081105         138.189403       33.081105         138.189403       33.081105         138.189403       33.081105         138.189403       33.081105         138.189403       33.081105         138.18944       33.081105         138.18944       33.081165         138.188546       33.081165         138.18866       33.081178         138.188002       33.081113         138.188002       33.081113         138.187773       33.081113         138.187420       33.081113         138.187236       33.081120         138.187038       33.081127         138.186985       33.081140         138.186333       33.081150         138.186047       33.081146   <	138.190664	33.080561
138.190346       33.080665         138.190168       33.08065         138.190006       33.080947         138.189806       33.080905         138.189804       33.080924         138.189635       33.080924         138.189635       33.080991         138.189635       33.080991         138.18964       33.081059         138.189364       33.081059         138.189049       33.081105         138.189049       33.081105         138.188744       33.081122         138.188380       33.081165         138.188380       33.081165         138.188166       33.081142         138.188002       33.081113         138.187773       33.081113         138.18773       33.081113         138.187236       33.081120         138.187038       33.081127         138.18604       33.081140         138.186047       33.081146	138.190544	33.080593
138.190168       33.080747         138.190006       33.080814         138.189006       33.080905         138.189846       33.080991         138.189635       33.080991         138.189635       33.080991         138.18964       33.081048         138.189403       33.081048         138.189403       33.081059         138.189404       33.081059         138.189404       33.081105         138.18944       33.081105         138.188744       33.081122         138.188746       33.081165         138.188746       33.081122         138.188380       33.081178         138.188380       33.081178         138.188166       33.081142         138.1887773       33.081113         138.187773       33.081113         138.18726       33.081120         138.187038       33.081127         138.18604       33.081140         138.18604       33.081150         138.186047       33.081146	138.190519	33.080603
138.190006       33.080814         138.189846       33.080905         138.189846       33.080905         138.189804       33.080924         138.189635       33.080991         138.189403       33.081048         138.189403       33.081059         138.189404       33.081059         138.189404       33.081059         138.189404       33.081059         138.189404       33.081105         138.18944       33.081105         138.188744       33.081122         138.188744       33.081165         138.188746       33.081178         138.188380       33.081178         138.188002       33.081178         138.188002       33.081113         138.187773       33.081113         138.187699       33.081111         138.187236       33.081120         138.187038       33.081127         138.18604       33.081140         138.18604       33.081150         138.186047       33.081146	138.190346	33.080665
138.189846       33.080905         138.189804       33.080924         138.189635       33.080991         138.189403       33.081048         138.189403       33.081059         138.189364       33.081059         138.189409       33.081105         138.18944       33.081105         138.188744       33.081122         138.188746       33.081165         138.188746       33.081165         138.18880       33.081178         138.188166       33.081142         138.188002       33.081113         138.188769       33.081113         138.187699       33.081113         138.187699       33.081118         138.187038       33.081120         138.18604       33.081127         138.18604       33.081140         138.186047       33.081140	138.190168	33.080747
138.189804       33.080924         138.189635       33.080991         138.189403       33.081048         138.189364       33.081059         138.189049       33.08105         138.189049       33.081105         138.188744       33.081122         138.188746       33.081165         138.188546       33.081165         138.188380       33.081178         138.188166       33.081142         138.188002       33.081113         138.188002       33.081113         138.187773       33.081113         138.187699       33.081113         138.187236       33.081120         138.187038       33.081120         138.18604       33.081140         138.18604       33.081150         138.186047       33.081146	138.190006	33.080814
138.189635       33.080991         138.189403       33.081048         138.189364       33.081059         138.189049       33.081105         138.189049       33.081105         138.188744       33.081105         138.188546       33.081165         138.188380       33.081165         138.188380       33.081178         138.188166       33.081178         138.188002       33.081113         138.188002       33.081113         138.187773       33.081113         138.187699       33.081111         138.187420       33.081118         138.187038       33.081120         138.18604       33.081130         138.18604       33.081140         138.186047       33.081146	138.189846	33.080905
138.189403       33.081048         138.189364       33.081059         138.189049       33.081105         138.189049       33.081105         138.188744       33.081122         138.188546       33.081165         138.188380       33.081165         138.188380       33.081178         138.188166       33.081142         138.188002       33.081113         138.1887073       33.081113         138.187773       33.081113         138.187699       33.081111         138.187236       33.081120         138.187038       33.081120         138.186985       33.081130         138.186804       33.081140         138.186047       33.081146	138.189804	33.080924
138.189364       33.081059         138.189049       33.081105         138.188744       33.081122         138.188744       33.081122         138.188746       33.081165         138.188380       33.081165         138.188380       33.081178         138.188380       33.081178         138.188380       33.081178         138.188002       33.081142         138.188002       33.081113         138.187773       33.081113         138.187699       33.081111         138.187699       33.081118         138.187038       33.081120         138.186985       33.081120         138.186804       33.081140         138.186333       33.081140         138.186047       33.081146	138.189635	33.080991
138.189049       33.081105         138.188744       33.081122         138.188746       33.081165         138.188546       33.081165         138.188380       33.081165         138.188380       33.081178         138.188166       33.081142         138.188002       33.081142         138.188002       33.081113         138.187773       33.081113         138.187699       33.081111         138.187420       33.081118         138.187236       33.081120         138.187038       33.081120         138.186985       33.081130         138.186804       33.081140         138.186047       33.081146	138.189403	33.081048
138.188744       33.081122         138.188546       33.081165         138.188380       33.081178         138.188380       33.081178         138.188166       33.081142         138.188002       33.081142         138.188002       33.081113         138.187773       33.081113         138.187699       33.081111         138.187699       33.081111         138.187236       33.081120         138.187038       33.081120         138.186985       33.081130         138.186804       33.081140         138.186333       33.081140         138.186047       33.081146	138.189364	33.081059
138.188546       33.081165         138.188380       33.081178         138.188380       33.081178         138.188166       33.081142         138.188002       33.081142         138.188002       33.081113         138.187773       33.081113         138.187699       33.081111         138.187699       33.081111         138.187236       33.081120         138.187038       33.081127         138.186985       33.081130         138.186804       33.081140         138.186047       33.081146	138.189049	33.081105
138.188380       33.081178         138.188380       33.081178         138.188166       33.081142         138.188002       33.081113         138.187773       33.081113         138.187773       33.081113         138.187699       33.081111         138.187699       33.081111         138.187420       33.081118         138.187236       33.081120         138.187038       33.081127         138.186985       33.081130         138.186804       33.081140         138.186333       33.081150         138.186047       33.081146	138.188744	33.081122
138.188166       33.081142         138.188002       33.081113         138.187773       33.081113         138.187773       33.081113         138.187699       33.081111         138.187420       33.081118         138.187236       33.081120         138.187038       33.081120         138.186985       33.081127         138.186804       33.081140         138.186333       33.081150         138.186047       33.081146	138.188546	33.081165
138.188002       33.081113         138.187773       33.081113         138.187773       33.081113         138.187699       33.081111         138.187420       33.081118         138.187236       33.081120         138.187038       33.081127         138.186985       33.081130         138.186804       33.081140         138.186333       33.081150         138.186047       33.081146	138.188380	33.081178
138.187773       33.081113         138.187699       33.081111         138.187699       33.081111         138.187420       33.081118         138.187236       33.081120         138.187038       33.081127         138.186985       33.081130         138.186804       33.081140         138.186333       33.081150         138.186047       33.081146	138.188166	33.081142
138.187699       33.081111         138.187420       33.081118         138.187236       33.081120         138.187038       33.081127         138.186985       33.081130         138.186804       33.081140         138.186333       33.081150         138.186047       33.081146	138.188002	33.081113
138.187420       33.081118         138.187236       33.081120         138.187038       33.081127         138.186985       33.081130         138.186804       33.081140         138.186333       33.081150         138.186047       33.081146	138.187773	33.081113
138.187236       33.081120         138.187038       33.081127         138.186985       33.081130         138.186804       33.081140         138.186333       33.081150         138.186047       33.081146	138.187699	33.081111
138.187038       33.081127         138.186985       33.081130         138.186804       33.081140         138.186333       33.081150         138.186047       33.081146	138.187420	33.081118
138.186985       33.081130         138.186804       33.081140         138.186333       33.081150         138.186047       33.081146	138.187236	33.081120
138.186804     33.081140       138.186333     33.081150       138.186047     33.081146	138.187038	33.081127
138.186333     33.081150       138.186047     33.081146	138.186985	33.081130
138.186047 33.081146	138.186804	33.081140
	138.186333	33.081150
33.081147	138.186047	33.081146
	138.185743	33.081147

138.185489	33.081146
138.185308	33.081143
138.185068	33.081134
138.184825	33.081125
138.184474	33.081129
138.184127	33.081138
138.183814	33.081145
138.183514	33.081107
138.183197	33.081086
138.183039	33.081083
138.182737	33.081086
138.182520	33.081083
138.182286	33.081067
138.182219	33.081061
138.181921	33.081067
138.181669	33.081097
138.181536	33.081127
138.181377	33.081152
138.181138	33.081171
138.180966	33.081187
138.180796	33.081199
138.180572	33.081194
138.180410	33.081187
138.180048	33.081184
138.179593	33.081132
138.179490	33.081124

# 2—Purposes for which greenway set aside

The land is set aside as a trail for use by members of the public and visitors to this State for the purpose of recreational walking.

# 3—Name of greenway

The name of the greenway is the Wirrabara Heysen Greenway.

# Schedule 4—Wirrabara Mawson Greenway

### 1—Identification of land

The whole of the following land:

(a) the land that lies between 2 lines parallel to and 10.06 metres either side of a line commencing at the intersection of the southern boundary of Section 21, Hundred of Darling (being a northern boundary of Block 9 Road) with Longitude 138.198440° East; then generally northerly, north westerly, northerly, south easterly, north easterly, north westerly, westerly and south westerly, traversing Section 21 Hundred of Darling, Section 614 Hundred of Appila and Section 9 Hundred of Darling to the intersection of the western boundary of Section 9 (being an eastern boundary of Block 9 Road) with Latitude 33.030030° South, in straight lines through the following coordinate points—

Longitude East	Latitude South	
138.198440	33.062507	
138.198481	33.062371	
138.198433	33.062285	
138.198404	33.062257	
138.198316	33.062197	
138.198260	33.062156	
138.198178	33.062099	
138.198047	33.062010	
138.197888	33.061916	
138.197772	33.061784	
138.197677	33.061678	
138.197639	33.061635	
138.197524	33.061528	
138.197292	33.061207	
138.197221	33.061052	
138.197138	33.060878	
138.196910	33.060448	
138.196640	33.059846	
138.196220	33.059300	
138.196021	33.059035	
138.195688	33.058471	
138.195539	33.058308	
138.195188	33.058071	
138.195014	33.057798	
138.194774	33.057447	
138.194566	33.057200	
138.194158	33.056749	

<b></b>	
138.194045	33.056507
138.194037	33.056429
138.194042	33.056316
138.193966	33.056144
138.193800	33.055913
138.193771	33.055877
138.193690	33.055749
138.193628	33.055669
138.193388	33.055454
138.193294	33.055364
138.193262	33.055334
138.193171	33.055181
138.193134	33.055097
138.193233	33.055045
138.193375	33.055022
138.193655	33.054842
138.193743	33.054737
138.193967	33.054484
138.194002	33.054449
138.194149	33.054346
138.194390	33.054275
138.194574	33.054258
138.194822	33.054117
138.195162	33.054080
138.195327	33.054098
138.195439	33.054068
138.195430	33.053967
138.195331	33.053659
138.195268	33.053533
138.195212	33.053223
138.195131	33.052969
138.194989	33.052625
138.194981	33.052428
138.195059	33.052185
138.195176	33.052131
138.195337	33.052148
138.195380	33.052158
138.195568	33.052195

138.195765	33.052231
138.195984	33.052264
138.196227	33.052317
138.196439	33.052399
138.196584	33.052455
138.196791	33.052462
138.196887	33.052454
138.196987	33.052457
138.197158	33.052491
138.197368	33.052585
138.197481	33.052649
138.197582	33.052687
138.197732	33.052639
138.197829	33.052567
138.198191	33.052236
138.198318	33.052114
138.198411	33.052039
138.198458	33.051950
138.198431	33.051704
138.198142	33.051240
138.197683	33.050642
138.197495	33.050434
138.197012	33.050035
138.196935	33.049991
138.196472	33.049578
138.195890	33.048988
138.195822	33.048910
138.195475	33.048462
138.194926	33.047903
138.194511	33.047409
138.194033	33.046721
138.193770	33.046310
138.193682	33.046169
138.193595	33.046026
138.193494	33.045846
138.193419	33.045701
138.193322	33.045460
138.193251	33.045284

138.193162	33.045016
138.193145	33.044627
138.193114	33.044307
138.193111	33.044257
138.193153	33.044083
138.193189	33.043979
138.193248	33.043757
138.193316	33.043579
138.193353	33.043465
138.193290	33.043220
138.193116	33.042984
138.193105	33.042926
138.193104	33.042866
138.193112	33.042686
138.193042	33.042484
138.193000	33.042437
138.192556	33.042033
138.192497	33.041991
138.192037	33.041661
138.191583	33.041250
138.191274	33.040925
138.191238	33.040891
138.191121	33.040775
138.191026	33.040693
138.190992	33.040661
138.190911	33.040549
138.190685	33.040325
138.190456	33.040172
138.190176	33.040013
138.189997	33.039896
138.189917	33.039674
138.189733	33.039338
138.189581	33.039053
138.189489	33.038902
138.189215	33.038528
138.189068	33.038326
138.188690	33.037833
138.188479	33.037491

138.188174         33.037172           138.188047         33.037024           138.188030         33.036816           138.188030         33.036646           138.187943         33.0366542           138.18761         33.036606           138.18764         33.036076           138.187460         33.035980           138.187346         33.035980           138.18742         33.035666           138.186742         33.035666           138.186742         33.035612           138.186473         33.035666           138.186248         33.0355012           138.186248         33.035000           138.185299         33.035000           138.185299         33.034469           138.18414         33.034469           138.184175         33.034469           138.18330         33.034189           138.18330         33.03311           138.18218         33.03550           138.18226         33.031625           138.182276         33.031856           138.18218         33.031625           138.18218         33.031625           138.182197         33.031625           138.18203         33.03095		
138.188030         33.036816           138.187943         33.036542           138.187861         33.036406           138.187694         33.036227           138.187694         33.036076           138.187490         33.035980           138.187346         33.035980           138.187103         33.035843           138.186742         33.035719           138.186473         33.035666           138.186248         33.03512           138.186256         33.035479           138.185732         33.035000           138.185299         33.035000           138.184614         33.034460           138.18451         33.034640           138.18431         33.034640           138.18431         33.0330300           138.18431         33.03311           138.184381         33.03311           138.184381         33.033080           138.18220         33.03311           138.18221         33.033080           138.18221         33.033080           138.182208         33.031625           138.182178         33.030952           138.18203         33.030066           138.18120         33.030066	138.188174	33.037172
138.187943         33.036542           138.187861         33.036406           138.187861         33.036406           138.187694         33.036076           138.187490         33.035980           138.187346         33.035980           138.187103         33.035843           138.186742         33.035666           138.186473         33.035666           138.186248         33.035612           138.18656         33.035479           138.185299         33.035000           138.185299         33.034851           138.184614         33.034460           138.18431         33.034640           138.18431         33.03311           138.184381         33.03311           138.1830         33.03311           138.182921         33.033080           138.18215         33.03125           138.18226         33.03125           138.182178         33.030952           138.18120         33.03006           138.18120         33.03006           138.18120         33.03037           138.18122         33.03037           138.18122         33.03037           138.18007         33.030124     <	138.188047	33.037024
138.187861         33.036406           138.187694         33.036227           138.187694         33.036076           138.187490         33.035980           138.187346         33.035980           138.187103         33.035843           138.187103         33.035666           138.186742         33.035666           138.186473         33.035666           138.186056         33.035479           138.185299         33.035000           138.185299         33.035000           138.18401         33.034851           138.18414         33.034469           138.184175         33.0334851           138.184175         33.033469           138.1831         33.033469           138.1831         33.033469           138.1831         33.033469           138.1831         33.033469           138.1831         33.033469           138.1831         33.033469           138.1831         33.033469           138.1831         33.033311           138.1831         33.033311           138.18291         33.0333080           138.18208         33.03125           138.18203         33.03066     <	138.188030	33.036816
138.187694         33.036227           138.187490         33.036076           138.187346         33.035980           138.187103         33.035843           138.187103         33.035843           138.18742         33.035719           138.186473         33.035666           138.186473         33.035479           138.186056         33.035199           138.185732         33.035000           138.185299         33.034461           138.184614         33.034460           138.184614         33.034640           138.184614         33.034640           138.1830         33.034469           138.1831         33.034640           138.183377         33.033550           138.1848         33.033550           138.182921         33.03311           138.182921         33.03311           138.18208         33.031856           138.18215         33.031625           138.18216         33.030952           138.182178         33.030952           138.18199         33.030402           138.18150         33.030352           138.18150         33.03037           138.181520         33.03037	138.187943	33.036542
138.187490         33.036076           138.187346         33.035980           138.187103         33.035843           138.187103         33.035843           138.186742         33.035666           138.186743         33.035666           138.186473         33.035666           138.186473         33.035666           138.186248         33.035612           138.186056         33.035199           138.185732         33.035000           138.185299         33.034851           138.18401         33.034469           138.184614         33.034743           138.184175         33.034469           138.184381         33.033779           138.1830         33.03311           138.183377         33.033250           138.182921         33.033080           138.182921         33.033080           138.182921         33.031255           138.18208         33.031253           138.182185         33.031253           138.182178         33.030952           138.18199         33.030066           138.18199         33.030055           138.18199         33.030060           138.181202         33.03	138.187861	33.036406
138.187346         33.035980           138.187103         33.035843           138.187103         33.035843           138.186742         33.035719           138.186742         33.035666           138.186473         33.035662           138.186248         33.035612           138.186266         33.035199           138.185299         33.035000           138.185299         33.034851           138.18401         33.034469           138.18414         33.034469           138.184175         33.033550           138.1830         33.0334189           138.18330         33.033550           138.183377         33.033779           138.183148         33.033080           138.182921         33.03311           138.182921         33.031253           138.18208         33.031253           138.182185         33.031253           138.182178         33.030952           138.18199         33.030060           138.18159         33.030060           138.181741         33.030052           138.181202         33.030060           138.181202         33.030060           138.18120         33.030	138.187694	33.036227
138.187103       33.035843         138.186742       33.035719         138.186473       33.035666         138.186473       33.035666         138.186473       33.035612         138.186056       33.035479         138.185732       33.035000         138.185732       33.035000         138.185299       33.034851         138.184901       33.034451         138.184614       33.034469         138.184381       33.034469         138.18300       33.034189         138.183177       33.033779         138.183148       33.0330300         138.182921       33.03311         138.182921       33.033080         138.18208       33.031856         138.182185       33.031625         138.182185       33.031625         138.182178       33.030952         138.181980       33.030808         138.181980       33.03037         138.18122       33.03037         138.18122       33.03037         138.18122       33.03037         138.181232       33.030124	138.187490	33.036076
138.186742       33.035719         138.186473       33.035666         138.186473       33.035666         138.186056       33.035479         138.185732       33.035199         138.185732       33.035000         138.185299       33.034851         138.18401       33.034451         138.18414       33.034469         138.18431       33.034469         138.18430       33.033779         138.18330       33.03311         138.182921       33.033080         138.182921       33.033080         138.18208       33.031856         138.182185       33.031625         138.182178       33.030952         138.181980       33.03080         138.18152       33.03066         138.18152       33.030055         138.18152       33.03025         138.18152       33.03037         138.18122       33.03037         138.181232       33.03037         138.181232       33.03037         138.1810376       33.030124	138.187346	33.035980
138.186473       33.035666         138.186248       33.035612         138.186056       33.035479         138.185732       33.035199         138.185732       33.035000         138.185299       33.034851         138.184901       33.034460         138.18414       33.034469         138.184381       33.034469         138.18330       33.034189         138.18330       33.03311         138.18330       33.033550         138.183148       33.033550         138.182921       33.033080         138.18226       33.03111         138.182185       33.031625         138.182185       33.031253         138.182185       33.03080         138.182185       33.03080         138.181297       33.03080         138.182185       33.031253         138.181297       33.030066         138.181490       33.030066         138.18141       33.0303037         138.181520       33.03037         138.181520       33.03037         138.18007       33.030220         138.180376       33.030124	138.187103	33.035843
138.186248       33.035612         138.186056       33.035479         138.185732       33.035199         138.185732       33.035000         138.185299       33.034851         138.184901       33.034451         138.184614       33.034469         138.184381       33.034640         138.184381       33.03469         138.18330       33.034189         138.183377       33.033779         138.183148       33.033550         138.182921       33.033080         138.182726       33.033080         138.182185       33.031856         138.182185       33.031422         138.182197       33.030808         138.182185       33.030952         138.18159       33.030066         138.18159       33.030402         138.181741       33.030337         138.181232       33.03037         138.180807       33.030124	138.186742	33.035719
138.186056       33.035479         138.185732       33.035199         138.185732       33.035000         138.185299       33.034851         138.184901       33.034851         138.184901       33.034440         138.184381       33.034640         138.184381       33.034640         138.184381       33.034649         138.184380       33.034189         138.18330       33.033779         138.183377       33.033779         138.183148       33.033550         138.182921       33.033311         138.182726       33.033080         138.182208       33.0312615         138.182208       33.031856         138.182177       33.031422         138.182178       33.030952         138.181980       33.030808         138.181980       33.030808         138.181520       33.030402         138.181520       33.030337         138.18007       33.030124	138.186473	33.035666
138.185732       33.035199         138.185299       33.035000         138.184901       33.034851         138.184901       33.034451         138.184614       33.034440         138.184381       33.034469         138.183830       33.034469         138.183830       33.034189         138.183377       33.033779         138.183148       33.033550         138.182921       33.033080         138.18226       33.033080         138.182208       33.031625         138.182185       33.031625         138.182178       33.030952         138.181490       33.030066         138.18159       33.0300402         138.181520       33.03037         138.181520       33.030124	138.186248	33.035612
138.185299       33.035000         138.184901       33.034851         138.184901       33.034851         138.184614       33.034743         138.184381       33.034640         138.184380       33.034469         138.183830       33.034189         138.183830       33.033779         138.183148       33.033550         138.183148       33.033311         138.182921       33.033080         138.182726       33.033080         138.182726       33.033080         138.182175       33.031625         138.182185       33.031625         138.182178       33.030952         138.1812023       33.030808         138.18159       33.030402         138.181520       33.03037         138.181520       33.03037         138.181232       33.030220         138.180376       33.030124	138.186056	33.035479
138.184901       33.034851         138.184614       33.034743         138.184381       33.034640         138.184381       33.03469         138.184380       33.034469         138.18330       33.034189         138.183377       33.033779         138.183377       33.033779         138.183377       33.033779         138.183148       33.033550         138.182172       33.03311         138.18221       33.033080         138.182208       33.033080         138.182185       33.031625         138.182197       33.031422         138.182178       33.0301625         138.182178       33.030952         138.1812023       33.0300808         138.1812023       33.0300606         138.181741       33.030525         138.181520       33.030337         138.181520       33.030337         138.180376       33.030124	138.185732	33.035199
138.184614       33.034743         138.184381       33.034640         138.184381       33.034669         138.18330       33.034189         138.18330       33.033779         138.183377       33.033779         138.183148       33.033550         138.183148       33.033550         138.182921       33.03311         138.182921       33.033080         138.182921       33.033080         138.182921       33.033080         138.182921       33.033080         138.182921       33.033080         138.182921       33.033080         138.182921       33.033080         138.18292       33.031425         138.182185       33.031422         138.182178       33.031253         138.182023       33.030606         138.181980       33.030606         138.181741       33.030525         138.181520       33.030337         138.180376       33.030124	138.185299	33.035000
138.184381       33.034640         138.184175       33.034469         138.183830       33.034189         138.183377       33.033779         138.183377       33.033779         138.183377       33.033550         138.182021       33.033550         138.182148       33.033550         138.182226       33.033080         138.182726       33.032615         138.18208       33.031856         138.182185       33.031625         138.182185       33.031625         138.182197       33.031253         138.182178       33.030952         138.181980       33.030808         138.18159       33.030606         138.181520       33.030337         138.181520       33.03037         138.181520       33.03037         138.180807       33.030220         138.180376       33.030124	138.184901	33.034851
138.184175       33.034469         138.183830       33.034189         138.183377       33.033779         138.183148       33.033550         138.182921       33.03311         138.182726       33.033080         138.182726       33.032615         138.18208       33.031856         138.182185       33.031625         138.182197       33.031422         138.182178       33.030952         138.181203       33.030808         138.181980       33.030606         138.181741       33.030402         138.181520       33.030337         138.181520       33.030337         138.180807       33.030124	138.184614	33.034743
138.183830       33.034189         138.183377       33.033779         138.183148       33.033550         138.182921       33.033311         138.182921       33.033080         138.182726       33.033080         138.182451       33.032615         138.18208       33.031856         138.182185       33.031625         138.182197       33.031422         138.182178       33.0301253         138.1812023       33.030808         138.181980       33.030606         138.181741       33.030525         138.181520       33.030337         138.181520       33.030337         138.180807       33.030124	138.184381	33.034640
138.183377       33.033779         138.183148       33.033550         138.182921       33.033311         138.182921       33.033080         138.182726       33.033080         138.182726       33.032615         138.182451       33.032615         138.18208       33.031856         138.182185       33.031625         138.182197       33.031422         138.182178       33.030952         138.1812023       33.030808         138.181980       33.030606         138.18159       33.030402         138.18122       33.030337         138.181232       33.030220         138.180376       33.030124	138.184175	33.034469
138.183148       33.033550         138.182921       33.033311         138.182921       33.033080         138.182726       33.033080         138.182726       33.032615         138.182208       33.031856         138.182208       33.031856         138.182185       33.031625         138.182197       33.031422         138.182178       33.031253         138.182023       33.030952         138.181980       33.030606         138.181741       33.030606         138.18122       33.030402         138.181232       33.030337         138.180807       33.030124	138.183830	33.034189
138.182921       33.033311         138.182726       33.033080         138.182726       33.032615         138.182451       33.032615         138.18208       33.031856         138.182185       33.031625         138.182197       33.031422         138.182178       33.031253         138.182023       33.030952         138.181980       33.030808         138.18159       33.030606         138.181741       33.030525         138.18122       33.030402         138.181232       33.030337         138.180807       33.030220         138.180376       33.030124	138.183377	33.033779
138.182726       33.033080         138.182726       33.032615         138.182451       33.032615         138.18208       33.031856         138.182185       33.031625         138.182197       33.031422         138.182178       33.031253         138.182023       33.030952         138.181980       33.030808         138.181741       33.030606         138.181741       33.030402         138.181232       33.030337         138.181232       33.030220         138.180376       33.030124	138.183148	33.033550
138.182451       33.032615         138.182208       33.031856         138.182185       33.031625         138.182197       33.031422         138.182178       33.031253         138.182023       33.030952         138.181980       33.030606         138.181741       33.030525         138.181520       33.030402         138.181232       33.030337         138.180807       33.030124	138.182921	33.033311
138.182208       33.031856         138.182185       33.031625         138.182197       33.031422         138.182178       33.031253         138.182023       33.030952         138.181980       33.030808         138.18159       33.030606         138.181741       33.030525         138.181520       33.030402         138.181232       33.030337         138.180807       33.030124	138.182726	33.033080
138.182185       33.031625         138.182197       33.031422         138.182178       33.031253         138.182023       33.030952         138.181980       33.030808         138.181980       33.030606         138.181741       33.030525         138.181520       33.030402         138.181232       33.030337         138.180807       33.030124	138.182451	33.032615
138.182197       33.031422         138.182178       33.031253         138.182023       33.030952         138.181980       33.030808         138.181980       33.030606         138.181741       33.030525         138.181520       33.030402         138.181232       33.030220         138.180807       33.030124	138.182208	33.031856
138.182178       33.031253         138.182023       33.030952         138.181980       33.030808         138.181980       33.030606         138.181741       33.030525         138.181520       33.030402         138.181232       33.030337         138.180807       33.030124	138.182185	33.031625
138.182023       33.030952         138.181980       33.030808         138.181980       33.030606         138.181741       33.030525         138.181520       33.030402         138.181232       33.030337         138.180807       33.030124	138.182197	33.031422
138.181980       33.030808         138.181980       33.030606         138.181859       33.030525         138.181520       33.030402         138.181232       33.030337         138.180807       33.030220         138.180376       33.030124	138.182178	33.031253
138.181859       33.030606         138.181741       33.030525         138.181520       33.030402         138.181232       33.030337         138.180807       33.030220         138.180376       33.030124	138.182023	33.030952
138.181741       33.030525         138.181520       33.030402         138.181232       33.030337         138.180807       33.030220         138.180376       33.030124	138.181980	33.030808
138.181520       33.030402         138.181232       33.030337         138.180807       33.030220         138.180376       33.030124	138.181859	33.030606
138.181232       33.030337         138.180807       33.030220         138.180376       33.030124	138.181741	33.030525
138.180807     33.030220       138.180376     33.030124	138.181520	33.030402
138.180376 33.030124	138.181232	33.030337
	138.180807	33.030220
33.029999	138.180376	33.030124
	138.179789	33.029999

138.178719	33.029750
138.177931	33.029567
138.177441	33.029449
138.177119	33.029333
138.177016	33.029291
138.176602	33.029121
138.176235	33.028965
138.175720	33.028756
138.175478	33.028653
138.175171	33.028515
138.175100	33.028482
138.174835	33.028361
138.174564	33.028359
138.174290	33.028465
138.174096	33.028552
138.173778	33.028680
138.173007	33.028975
138.172341	33.029227
138.172012	33.029346
138.171850	33.029403
138.171629	33.029491
138.171442	33.029576
138.171397	33.029612
138.171391	33.029615
138.171383	33.029623
138.171317	33.029690
138.171194	33.029784
138.170926	33.029907
138.170703	33.029985
138.170620	33.030010
138.170557	33.030030

(b) the land that lies between 2 lines parallel to and 10.06 metres either side of a line commencing at the point located in Section 614, Hundred of Appila with Longitude 138.181587° East and Latitude 33.030301° South; then generally north easterly, south easterly and southerly to the point in Section 614 with Longitude 138.181520° East and Latitude 33.030402° South (Mount Ellen), in straight lines through the following coordinate points—

Longitude East	Latitude South
138.181587	33.030301

138.1819         33.029977           138.182007         33.029642           138.182161         33.029456           138.18204         33.028937           138.182624         33.028937           138.18300         33.028520           138.18306         33.028232           138.18306         33.028232           138.18306         33.02848           138.18474         33.02048           138.18458         33.027643           138.18459         33.026998           138.18450         33.026998           138.18455         33.026998           138.18456         33.027233           138.18456         33.027957           138.18456         3.022845           138.186635         3.028598           138.186635         3.028598           138.187616         3.028973           138.187627         33.02860           138.18763         3.020259           138.18763         3.020259           138.18764         3.030638           138.18930         3.030638           138.18930         3.03043           138.18967         3.03043           138.190762         3.030111		
138.182161         33.029456           138.182312         33.029302           138.182624         33.028520           138.18300         33.028520           138.18306         33.028232           138.18306         33.028520           138.183306         33.028232           138.183474         33.028048           138.183474         33.027643           138.184240         33.027213           138.184240         33.026998           138.184592         33.026998           138.184566         33.026998           138.184566         33.027233           138.184561         33.02733           138.18501         33.027488           138.185670         33.02845           138.186635         33.028545           138.186635         33.028545           138.186635         33.028598           138.187616         33.028973           138.187616         33.029259           138.187616         33.029259           138.18980         33.030274           138.18980         33.030274           138.18967         33.03043           138.190420         33.031434           138.190051         33.0320	138.181819	33.029977
138.182312         33.029302           138.182624         33.028937           138.183020         33.028520           138.18306         33.028232           138.183306         33.028232           138.183306         33.028232           138.183306         33.028048           138.183474         33.027643           138.184240         33.027213           138.184240         33.026998           138.184592         33.026998           138.184566         33.026982           138.184570         33.027488           138.185670         33.02757           138.185670         33.028545           138.186635         33.028598           138.186635         33.028598           138.187616         33.028973           138.187616         33.029259           138.18862         33.0300274           138.18980         33.030638           138.18980         33.03043           138.19042         33.031434           138.190762         33.032011           138.190762         33.032011           138.19051         33.032023           138.191051         33.032023           138.19130         3.032	138.182007	33.029642
138.182624         33.028937           138.183020         33.028520           138.18306         33.028232           138.183306         33.028048           138.183306         33.028048           138.183474         33.028048           138.18358         33.027643           138.18420         33.026998           138.18420         33.026998           138.18420         33.026998           138.18456         33.026998           138.18456         33.026998           138.18456         33.026998           138.18456         33.02733           138.18501         33.027233           138.18570         33.02845           138.185670         33.028245           138.186635         33.028598           138.186635         33.028598           138.187267         33.028598           138.187267         33.02859           138.187267         33.02859           138.187267         33.02860           138.187267         33.028973           138.188362         33.030274           138.188362         33.030274           138.18980         33.030274           138.19083         33.030274	138.182161	33.029456
138.183020       33.028520         138.183306       33.028232         138.183306       33.028232         138.183306       33.028243         138.183474       33.028048         138.18420       33.027213         138.18420       33.026998         138.18420       33.026998         138.184502       33.026982         138.184503       33.027233         138.184504       33.027233         138.184505       33.027957         138.18501       33.028245         138.185670       33.028545         138.186635       33.028598         138.187267       33.028860         138.187616       33.028973         138.187933       33.029259         138.188980       33.030638         138.18980       33.030274         138.18980       33.03043         138.189040       33.031656         138.189041       33.030943         138.189042       33.031656         138.189043       33.03274         138.1890490       33.031656         138.190762       33.031915         138.190762       33.032023         138.19151       3.032023	138.182312	33.029302
138.183306       33.028232         138.183474       33.028048         138.183474       33.027643         138.18358       33.027643         138.184240       33.026998         138.18420       33.026998         138.18420       33.026982         138.184592       33.026982         138.184566       33.027233         138.184570       33.027957         138.18570       33.028245         138.186635       33.028545         138.186635       33.028598         138.187667       33.028860         138.18766       33.029259         138.187616       33.029259         138.188362       33.030274         138.18980       33.030274         138.18980       33.031434         138.190490       33.032011         138.19051       33.032023         138.19130       33.032023         138.19130       33.032011         138.19137       33.032117         138.191537       33.032282         138.191537       33.032282         138.191537       33.032282         138.191537       33.032282         138.191537       3.032282         <	138.182624	33.028937
138.183474         33.028048           138.183858         33.027643           138.184240         33.027213           138.18420         33.026998           138.184420         33.026998           138.184592         33.026982           138.184566         33.027233           138.184570         33.027957           138.18570         33.028245           138.186635         33.028545           138.186635         33.028598           138.187673         33.028860           138.187616         33.02973           138.187616         33.02972           138.18862         33.030943           138.18980         33.031434           138.190490         33.032011           138.19051         33.032023           138.19157         33.032023           138.19157         33.03217           138.19157         33.032282           138.19157         33.032282           138.19157         33.032282           138.19157         33.032282           138.191537         33.032282           138.191537         33.032282           138.19155         33.032282           138.19155         33.032282 <td>138.183020</td> <td>33.028520</td>	138.183020	33.028520
138.183858       33.027643         138.184240       33.027213         138.184240       33.026998         138.184420       33.026998         138.184592       33.026939         138.184566       33.027233         138.184656       33.027233         138.185201       33.027488         138.185670       33.027957         138.186635       33.028245         138.186635       33.028598         138.18767       33.028860         138.18766       33.029259         138.187933       33.029259         138.188362       33.030274         138.18980       33.030274         138.18980       33.03043         138.189687       33.030943         138.190490       33.031434         138.190762       33.032023         138.191051       33.032023         138.19130       33.032023         138.19137       33.032117         138.19195       33.032426         138.19195       33.032426         138.19195       33.032426	138.183306	33.028232
138.184240       33.027213         138.184420       33.026998         138.184420       33.026998         138.184592       33.026992         138.184656       33.027233         138.184917       33.027233         138.18501       33.027488         138.18501       33.02757         138.185670       33.028245         138.186635       33.028598         138.186635       33.028598         138.18767       33.028860         138.18766       33.029259         138.187933       33.029259         138.187933       33.02974         138.18980       33.030638         138.18980       33.030943         138.19042       33.031434         138.19052       33.032023         138.190762       33.032023         138.191051       33.032023         138.19130       33.032023         138.19170       33.032117         138.19195       33.032282         138.19195       33.032426         138.191925       33.032426         138.191925       33.032459	138.183474	33.028048
138.184420       33.026998         138.184592       33.026939         138.184552       33.026982         138.184656       33.027233         138.184917       33.027233         138.185201       33.027488         138.18500       33.027957         138.186094       33.028245         138.186635       33.028545         138.186635       33.028598         138.187616       33.028973         138.187616       33.02972         138.18862       33.02972         138.18862       33.02974         138.18980       33.030438         138.189380       33.03043         138.190242       33.031434         138.190490       33.032011         138.190762       33.032011         138.191051       33.032023         138.19130       33.03208         138.19170       33.032117         138.19170       33.032426         138.192200       33.032426	138.183858	33.027643
138.184592       33.026939         138.184656       33.022982         138.184570       33.027233         138.18501       33.027488         138.18500       33.027957         138.186094       3.028245         138.186635       33.028545         138.187267       33.028598         138.187616       33.028973         138.187623       33.029259         138.187616       33.029722         138.188362       33.030274         138.188980       33.030274         138.18980       33.030943         138.190242       33.031434         138.190242       33.031434         138.190762       33.032011         138.191051       33.032023         138.191051       33.032023         138.19170       33.032117         138.191537       33.032282         138.191995       33.032426         138.192200       33.032426	138.184240	33.027213
138.184656       33.026982         138.184917       33.027233         138.185201       33.027488         138.185201       33.027957         138.186094       33.028245         138.186635       33.028545         138.186723       33.028598         138.187267       33.028973         138.187616       33.029259         138.188362       33.030274         138.18980       33.030274         138.18980       33.030638         138.189687       33.03043         138.190762       33.031434         138.190762       33.032011         138.191051       33.032023         138.19130       33.032117         138.191770       33.032144         138.191254       33.032426	138.184420	33.026998
138.184917       33.027233         138.185201       33.027488         138.185201       33.027488         138.185670       33.027957         138.186094       33.028245         138.186635       33.028545         138.186723       33.028860         138.187267       33.028860         138.187616       33.028973         138.18763       33.029259         138.188362       33.030274         138.18980       33.030274         138.189687       33.030943         138.189687       33.031434         138.190242       33.031434         138.190762       33.032023         138.191051       33.032023         138.19130       33.032023         138.191770       33.032117         138.191537       33.032282         138.192200       33.032426	138.184592	33.026939
138.185201       33.027488         138.185670       33.027957         138.186670       33.028245         138.186094       33.028545         138.186635       33.028598         138.186723       33.028860         138.187267       33.028973         138.187616       33.02973         138.187933       33.02972         138.188362       33.030274         138.18980       33.0300274         138.189380       33.030638         138.199042       33.031656         138.190242       33.032023         138.190151       33.032023         138.19130       33.032117         138.191537       33.032117         138.191254       33.032426         138.192254       33.032426	138.184656	33.026982
138.185670       33.027957         138.186094       33.028245         138.186094       33.028545         138.186635       33.028598         138.186723       33.028598         138.187267       33.028973         138.18716       33.029259         138.187933       33.029259         138.188362       33.030274         138.18980       33.030274         138.18980       33.030638         138.189687       33.030943         138.190242       33.031434         138.190490       33.031656         138.19051       33.032023         138.19130       33.032068         138.191537       33.032117         138.191770       33.03282         138.192200       33.032426	138.184917	33.027233
138.186094       33.028245         138.186635       33.028545         138.186723       33.028598         138.187267       33.028860         138.187616       33.029273         138.187933       33.029259         138.188362       33.030274         138.18980       33.030274         138.189380       33.030274         138.189687       33.030943         138.190242       33.031656         138.190490       33.031656         138.19051       33.032023         138.19130       33.032068         138.191537       33.032117         138.191537       33.032282         138.192200       33.032426         138.192254       33.032425	138.185201	33.027488
138.186635       33.028545         138.186723       33.028598         138.187267       33.028860         138.187616       33.028973         138.187616       33.029259         138.187933       33.029722         138.188362       33.030274         138.18980       33.030638         138.189380       33.030638         138.199242       33.031434         138.190242       33.031656         138.190762       33.032011         138.191051       33.032023         138.19130       33.032023         138.19130       33.032117         138.19157       33.032184         138.191250       33.032282         138.192200       33.032426	138.185670	33.027957
138.186723       33.028598         138.187267       33.028860         138.187616       33.028973         138.187933       33.029259         138.187933       33.029722         138.188362       33.030274         138.18980       33.030274         138.18980       33.030638         138.189687       33.030943         138.190242       33.031434         138.190490       33.031656         138.190762       33.032011         138.191051       33.032023         138.19130       33.032068         138.191537       33.032117         138.191770       33.032282         138.192200       33.032426         138.192254       33.032459	138.186094	33.028245
138.187267       33.028860         138.187616       33.028973         138.187933       33.029259         138.188362       33.029722         138.188980       33.030274         138.189380       33.030638         138.189687       33.030943         138.190242       33.031434         138.190242       33.031656         138.190762       33.032011         138.191051       33.032023         138.19130       33.032068         138.191770       33.032117         138.191995       33.032282         138.192200       33.032426         138.192254       33.032459	138.186635	33.028545
138.187616       33.028973         138.187933       33.029259         138.188362       33.029722         138.188362       33.030274         138.18980       33.030638         138.189687       33.030943         138.190242       33.031434         138.190490       33.031656         138.190762       33.032011         138.191051       33.032023         138.19157       33.032068         138.19157       33.032117         138.191995       33.032282         138.192200       33.032426         138.192254       33.032459	138.186723	33.028598
138.187933       33.029259         138.188362       33.029722         138.188980       33.030274         138.189380       33.030638         138.189687       33.030943         138.190242       33.031434         138.190490       33.031656         138.190762       33.031656         138.190985       33.032011         138.191051       33.032023         138.19130       33.032068         138.191537       33.032117         138.191995       33.032282         138.192200       33.032426         138.192254       33.032459	138.187267	33.028860
138.188362       33.029722         138.188980       33.030274         138.189380       33.030638         138.189380       33.030943         138.189687       33.030943         138.190242       33.031434         138.190490       33.031656         138.190762       33.031915         138.190985       33.032011         138.191051       33.032023         138.19130       33.032068         138.19170       33.032117         138.191955       33.032184         138.191995       33.032282         138.192200       33.032426         138.192254       33.032459	138.187616	33.028973
138.188980       33.030274         138.189380       33.030638         138.189380       33.030638         138.189687       33.030943         138.190242       33.031434         138.190242       33.031434         138.190490       33.031656         138.190762       33.031915         138.190985       33.032011         138.191051       33.032023         138.19130       33.032068         138.191537       33.032117         138.191770       33.032184         138.191995       33.032426         138.192200       33.032459	138.187933	33.029259
138.189380       33.030638         138.189687       33.030943         138.190242       33.031434         138.190490       33.031656         138.190762       33.031915         138.190985       33.032011         138.191051       33.032023         138.19130       33.032068         138.191770       33.032117         138.191955       33.032184         138.191955       33.032426         138.192200       33.032459	138.188362	33.029722
138.189687       33.030943         138.190242       33.031434         138.190490       33.031656         138.190762       33.031915         138.190985       33.032011         138.191051       33.032023         138.19130       33.032068         138.191770       33.032117         138.191995       33.032282         138.192200       33.032426         138.192254       33.032459	138.188980	33.030274
138.190242       33.031434         138.190490       33.031656         138.190762       33.031915         138.190985       33.032011         138.191051       33.032023         138.191330       33.032068         138.191537       33.032117         138.191770       33.032184         138.191995       33.032426         138.192200       33.032459	138.189380	33.030638
138.190490       33.031656         138.190762       33.031915         138.190985       33.032011         138.191051       33.032023         138.191330       33.032068         138.191537       33.032117         138.191770       33.032184         138.191995       33.032426         138.192200       33.032426         138.192254       33.032459	138.189687	33.030943
138.190762       33.031915         138.190985       33.032011         138.191051       33.032023         138.191330       33.032068         138.191537       33.032117         138.191770       33.032184         138.191995       33.032282         138.192200       33.032426         138.192254       33.032459	138.190242	33.031434
138.190985       33.032011         138.191051       33.032023         138.191330       33.032068         138.191537       33.032117         138.191770       33.032184         138.191995       33.032282         138.192200       33.032426         138.192254       33.032459	138.190490	33.031656
138.191051       33.032023         138.191330       33.032068         138.191537       33.032117         138.191770       33.032184         138.191995       33.032282         138.192200       33.032426         138.192254       33.032459	138.190762	33.031915
138.191330       33.032068         138.191537       33.032117         138.191770       33.032184         138.191995       33.032282         138.192200       33.032426         138.192254       33.032459	138.190985	33.032011
138.191537       33.032117         138.191770       33.032184         138.191995       33.032282         138.192200       33.032426         138.192254       33.032459	138.191051	33.032023
138.191770       33.032184         138.191995       33.032282         138.192200       33.032426         138.192254       33.032459	138.191330	33.032068
138.191995       33.032282         138.192200       33.032426         138.192254       33.032459	138.191537	33.032117
138.192200     33.032426       138.192254     33.032459	138.191770	33.032184
33.032459	138.191995	33.032282
	138.192200	33.032426
33.032553	138.192254	33.032459
	138.192504	33.032553

138.192648	33.032582
138.192888	33.032679
138.193544	33.033647
138.193594	33.033568
138.193635	33.033369
138.193619	33.033064
138.193511	33.032927
138.193231	33.032825
138.193181	33.032812
138.192966	33.032734
138.193644	33.033139
138.181520	33.030402

(c) the land that lies between 2 lines parallel to and 10.06 metres either side of a line commencing at the point in Section 614, Hundred of Appila with Longitude 138.181980° East and Latitude 33.030808° South; then generally north easterly to the point in Section 614 with Longitude 138.184656° East and Latitude 33.026982° South, in straight lines through the following coordinate points—

Longitude East	Latitude South	
138.181980	33.030808	
138.181985	33.030771	
138.181999	33.030745	
138.182024	33.030724	
138.182054	33.030689	
138.182073	33.030658	
138.182090	33.030623	
138.182101	33.030577	
138.182112	33.030520	
138.182120	33.030467	
138.182129	33.030406	
138.182132	33.030363	
138.182135	33.030313	
138.182138	33.030237	
138.182140	33.030170	
138.182142	33.030086	
138.182151	33.030024	
138.182161	33.029979	
138.182171	33.029939	
138.182188	33.029892	
138.182211	33.029858	

138.182239	33.029820
138.182280	33.029775
138.182326	33.029723
138.182402	33.029626
138.182446	33.029572
138.182483	33.029528
138.182534	33.029473
138.182606	33.029399
138.182678	33.029321
138.182772	33.029244
138.182939	33.029129
138.182998	33.029089
138.183057	33.029047
138.183118	33.029003
138.183172	33.028962
138.183219	33.028921
138.183265	33.028877
138.183332	33.028816
138.183386	33.028768
138.183440	33.028714
138.183480	33.028673
138.183511	33.028627
138.183547	33.028574
138.183574	33.028521
138.183601	33.028463
138.183625	33.028407
138.183649	33.028333
138.183670	33.028268
138.183693	33.028207
138.183720	33.028150
138.183757	33.028091
138.183798	33.028040
138.183858	33.027968
138.183909	33.027904
138.183981	33.027789
138.184024	33.027718
138.184076	33.027628
138.184121	33.027552

138.184166	33.027485
138.184219	33.027420
138.184283	33.027343
138.184329	33.027284
138.184394	33.027215
138.184462	33.027129
138.184521	33.027068
138.184656	33.026982

#### 2—Purposes for which greenway set aside

The land is set aside as a trail for use by members of the public and visitors to this State for the purposes of recreational walking and recreational cycling.

#### **3**—Name of greenway

The name of the greenway is the Wirrabara Mawson Greenway.

#### Made by the Governor

on the recommendation of the Minister for Recreation and Sport and with the advice and consent of the Executive Council on 30 January 2018

18MRECS0001

### South Australia

# **Tobacco Products (Smoking Bans in Public Areas—Longer Term) Variation Regulations 2018**

under the Tobacco Products Regulation Act 1997

# Contents

Part 1—Preliminary

- 1 Short title
- 2 Commencement
- 3 Variation provisions

Part 2—Variation of *Tobacco Products* (*Smoking Bans in Public Areas—Longer Term*) *Regulations* 2012

Insertion of regulation 5B
 5B Smoking ban—Bowden Town Square
 Insertion of Schedule 1

Schedule 1—Maps

# Part 1—Preliminary

#### **1—Short title**

These regulations may be cited as the *Tobacco Products (Smoking Bans in Public Areas—Longer Term) Variation Regulations 2018.* 

### 2—Commencement

These regulations will come into operation on 5 February 2018.

#### **3**—Variation provisions

In these regulations, a provision under a heading referring to the variation of specified regulations varies the regulations so specified.

# Part 2—Variation of Tobacco Products (Smoking Bans in Public Areas—Longer Term) Regulations 2012

#### 4—Insertion of regulation 5B

After regulation 5A insert:

#### 5B—Smoking ban—Bowden Town Square

(1) For the purposes of section 52 of the Act, smoking is banned in the public area shown on the map in Schedule 1 as the "declared public area", being the area in Bowden comprised of Lots 40, 42, 400 and 453, but excluding the car park.

#### (2) In this regulation—

*car park* means the area shown on the map in Schedule 1 as the "car park", being the area within Lot 42 bounded by a line commencing at the intersection of the north-eastern and south-eastern boundaries of Lot 42, then north-westerly along the north-eastern boundary of Lot 42 to its intersection with the prolongation in a north-easterly direction of the south-eastern boundary of Plant 4, then south-westerly along that boundary to the point at which that boundary (or its prolongation) intersects the south-western boundary of Lot 42, then beginning south-easterly following the boundary of Lot 42 to the point of commencement;

Lot 40 means Lot 40 Deposited Plan 113083;

Lot 42 means Lot 42 Deposited Plan 112982;

Lot 400 means Lot 400 Deposited Plan 112982;

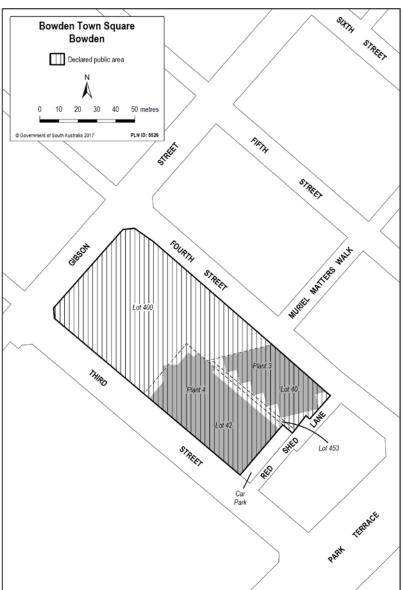
Lot 453 means Lot 453 Deposited Plan 112982;

*Plant 4* means the built structure on Lot 42 commonly known as Plant 4;

prolongation means prolongation in a straight line.

### **5—Insertion of Schedule 1**

After regulation 7 insert:



# Schedule 1—Maps

Note—

As required by section 10AA(2) of the *Subordinate Legislation Act 1978*, the Minister has certified that, in the Minister's opinion, it is necessary or appropriate that these regulations come into operation as set out in these regulations.

#### Made by the Governor

with the advice and consent of the Executive Council on 30 January 2018

No 11 of 2018

HEAC-2017-00061

#### 30 January 2018

### South Australia

# **Co-operatives (South Australia) (SACAT) Variation Regulations 2018**

under the Co-operatives National Law (South Australia) Act 2013

# Contents

Part 1—Preliminary

- 1 Short title
- 2 Commencement
- 3 Variation provisions

Part 2—Variation of Co-operatives (South Australia) Regulations 2015

4 Insertion of regulation 3A 3A Time limit for application for review (section 9(4)(b) of Act)

# Part 1—Preliminary

#### **1—Short title**

These regulations may be cited as the *Co-operatives (South Australia) (SACAT) Variation Regulations 2018.* 

#### 2—Commencement

These regulations will come into operation on the day on which Part 10 of the *Statutes Amendment (SACAT No 2) Act 2017* comes into operation.

#### **3**—Variation provisions

In these regulations, a provision under a heading referring to the variation of specified regulations varies the regulations so specified.

# Part 2—Variation of Co-operatives (South Australia) Regulations 2015

#### 4—Insertion of regulation 3A

After regulation 3 insert:

#### **3A**—Time limit for application for review (section 9(4)(b) of Act)

For the purposes of section 9(4)(b) of the Act, an application to the South Australian Civil and Administrative Tribunal for review must be made within 21 days of the date of the relevant decision of the Registrar (or such longer period as the Tribunal may allow).

#### Note—

As required by section 10AA(2) of the *Subordinate Legislation Act 1978*, the Minister has certified that, in the Minister's opinion, it is necessary or appropriate that these regulations come into operation as set out in these regulations.

### Made by the Governor

with the advice and consent of the Executive Council on 30 January 2018

No 12 of 2018

AGO0001/18CS

#### 30 January 2018

### South Australia

# **Environment Protection (SACAT) Variation Regulations 2018**

under the Environment Protection Act 1993

# Contents

Part 1—Preliminary

- 1 Short title
- 2 Commencement
- 3 Variation provisions

Part 2—Variation of Environment Protection Regulations 2009

4 Substitution of regulation 63 63 Reviews (section 103V(2)(i))

Schedule 1—Transitional provision

1 Transitional provision

# Part 1—Preliminary

#### 1—Short title

These regulations may be cited as the *Environment Protection (SACAT) Variation Regulations 2018.* 

#### 2—Commencement

These regulations will come into operation on the day on which Part 14 of the *Statutes Amendment (SACAT No 2) Act 2017* comes into operation.

#### **3**—Variation provisions

In these regulations, a provision under a heading referring to the variation of specified regulations varies the regulations so specified.

### Part 2—Variation of Environment Protection Regulations 2009

### 4—Substitution of regulation 63

Regulation 63—delete the regulation and substitute:

#### 63—Reviews (section 103V(2)(i))

- (1) A person may seek a review by the South Australian Civil and Administrative Tribunal under section 34 of *South Australian Civil and Administrative Tribunal Act 2013* of a decision of the Authority—
  - (a) refusing to grant an application by the person for accreditation or renewal of accreditation; or
  - (b) determining the term of the person's accreditation; or

- (c) imposing or varying a condition of the person's accreditation or determining a matter in relation to such a condition; or
- (d) suspending or cancelling the person's accreditation or imposing a disqualification on the person.
- (2) Subject to this regulation, an application for review must be made within 1 month after the making of the decision.
- (3) The Authority must, if so required by the person, state in writing the reasons for the Authority's decision.
- (4) If the reasons of the Authority are not given in writing at the time of making the decision and the person to whom the decision relates (within 1 month of the making of the decision) requires the Authority to state the reasons in writing, the time for making an application for review runs from the time at which the person receives the written statement of those reasons.

# Schedule 1—Transitional provision

#### **1—Transitional provision**

- (1) A right of appeal to the Administrative and Disciplinary Division of the District Court under regulation 63 of the principal regulations in existence before the relevant day (but not exercised before that day) will be exercised as if regulation 4 had been in operation before that right arose, so that the relevant proceedings may be commenced before the Tribunal rather than the Administrative and Disciplinary Division of the District Court.
- (2) Nothing in this clause affects any proceedings before the Administrative and Disciplinary Division of the District Court commenced under the principal regulations before the relevant day.
- (3) In this clause—

principal regulations means the Environment Protection Regulations 2009;

*relevant day* means the day on which these regulations come into operation;

*Tribunal* means the South Australian Civil and Administrative Tribunal established under the *South Australian Civil and Administrative Tribunal Act 2013*.

Note—

As required by section 10AA(2) of the *Subordinate Legislation Act 1978*, the Minister has certified that, in the Minister's opinion, it is necessary or appropriate that these regulations come into operation as set out in these regulations.

#### Made by the Governor

with the advice and consent of the Executive Council on 30 January 2018

No 13 of 2018

AGO0001/18CS

### South Australia

# **Primary Industry Funding Schemes (Cattle Industry Fund)** (SACAT) Variation Regulations 2018

under the Primary Industry Funding Schemes Act 1998

# Contents

Part 1—Preliminary

1 Short title

2 Commencement

3 Variation provisions

Part 2—Variation of Primary Industry Funding Schemes (Cattle Industry Fund) Regulations 2015

4 Variation of regulation 15—Procedure for claiming compensation and determination of claim

# Part 1—Preliminary

### **1—Short title**

These regulations may be cited as the *Primary Industry Funding Schemes (Cattle Industry Fund) (SACAT) Variation Regulations 2018.* 

### 2—Commencement

These regulations will come into operation on the day on which Part 38 of the *Statutes Amendment (SACAT No 2) Act 2017* comes into operation.

#### **3**—Variation provisions

In these regulations, a provision under a heading referring to the variation of specified regulations varies the regulations so specified.

# Part 2—Variation of Primary Industry Funding Schemes (Cattle Industry Fund) Regulations 2015

# 4—Variation of regulation 15—Procedure for claiming compensation and determination of claim

Regulation 15(7) to (10)—delete subregulations (7) to (10) (inclusive) and substitute:

- (7) The claimant may, within 1 month after receiving notice of the amount of compensation to be paid, apply to the South Australian Civil and Administrative Tribunal under section 34 of the South Australian Civil and Administrative Tribunal Act 2013 for a review of the Chief Inspector's determination of the claim.
- (8) If an application for review is not made within the time allowed, the claimant's entitlement to compensation is finally determined for the purposes of these regulations.

(9) Section 71 of the South Australian Civil and Administrative Tribunal Act 2013 does not apply to or in relation to a decision of the Tribunal under this regulation.

Note—

As required by section 10AA(2) of the *Subordinate Legislation Act 1978*, the Minister has certified that, in the Minister's opinion, it is necessary or appropriate that these regulations come into operation as set out in these regulations.

### Made by the Governor

with the advice and consent of the Executive Council on 30 January 2018

No 14 of 2018

AGO0001/18CS

### South Australia

# South Australian Civil and Administrative Tribunal (Retirement Villages) Variation Regulations 2018

under the South Australian Civil and Administrative Tribunal Act 2013

# Contents

Part 1—Preliminary

- 1 Short title
- 2 Commencement
- 3 Variation provisions

Part 2—Variation of South Australian Civil and Administrative Tribunal Regulations 2015

4 Variation of regulation 5—Review jurisdiction of Tribunal

# Part 1—Preliminary

### 1—Short title

These regulations may be cited as the *South Australian Civil and Administrative Tribunal* (*Retirement Villages*) Variation Regulations 2018.

### 2—Commencement

These regulations come into operation on the day on which they are made.

### **3**—Variation provisions

In these regulations, a provision under a heading referring to the variation of specified regulations varies the regulations so specified.

# Part 2—Variation of South Australian Civil and Administrative Tribunal Regulations 2015

### 4—Variation of regulation 5—Review jurisdiction of Tribunal

- (1) Regulation 5(1)—after paragraph (c) insert:
  - (d) a decision made by an operator of a retirement village that—
    - (i) is the subject of an application under section 44(8) of the *Retirement Villages Act 2016*; or
    - (ii) is the subject, or forms part, of a dispute between the operator and a resident of a retirement village under the *Retirement Villages Act* 2016,

(even if the operator is an agency or instrumentality of the Crown).

# 30 January 2018

- (2) Regulation 5(3)—after the definition of *landlord* insert:
  - *operator* of a retirement village, has the same meaning as in the *Retirement Villages Act 2016*;
- (3) Regulation 5(3), definition of *resident*—after "*Retirement Villages Act 1987*" insert:

or the *Retirement Villages Act 2016* (as the case requires)

Note—

As required by section 10AA(2) of the *Subordinate Legislation Act 1978*, the Minister has certified that, in the Minister's opinion, it is necessary or appropriate that these regulations come into operation as set out in these regulations.

# Made by the Governor

with the advice and consent of the Executive Council on 30 January 2018

No 15 of 2018

AGO0001/18CS

#### CITY OF TEA TREE GULLY

#### SUPPLEMENTARY ELECTION OF COUNCILLOR FOR STEVENTON WARD

Close of Nominations

#### Nominations Received

At the close of nominations at 12 noon on Thursday 25 January 2018 the following people were accepted as candidates and are listed in the order in which they will appear on the ballot paper.

#### Councillor for Steventon Ward - 1 Vacancy

KING, Amy GARVEY, John HARRIS, Luke McLAFFERTY, Chris STEWART, Jason BENNETT, Justin

## **Postal Voting**

The election will be conducted by post. Ballot papers and pre-paid envelopes for each voting entitlement will be posted between Tuesday 6 February 2018 and Monday 12 February 2018 to every person, or designated person of a body corporate or group listed on the voters roll at roll close on Thursday 30 November 2017. Voting is voluntary.

A person who has not received voting material by Monday 12 February 2018 and believes they are entitled to vote should contact the Deputy Returning Officer on 08 7424 7422.

Completed voting material must be returned to reach the Returning Officer no later than 12 noon on Monday 26 February 2018.

A ballot box will be provided at the Council Office, 571 Montague Road, Modbury for electors wishing to hand deliver their completed voting material during office hours.

#### **Vote Counting Location**

The scrutiny and counting of votes will take place at Electoral Commission SA, Level 6, 60 Light Square, Adelaide at 1.30pm on Monday 26 February 2018. A provisional declaration will be made at the conclusion of the election count.

### **Campaign Donations Return**

All candidates must forward a Campaign Donations Return to the Council Chief Executive Officer within 30 days after the conclusion of the election.

MICK SHERRY Returning Officer

## THE FLINDERS RANGES COUNCIL

SUPPLEMENTARY ELECTION FOR TWO AREA COUNCILLORS

Close of Nominations

#### Nominations Received

At the close of nominations at 12 noon on Thursday 25 January 2018 the following people were accepted as candidates and are listed in the order in which they will appear on the ballot paper.

## Area Councillor - 2 Vacancies

WISEMAN, Pat SMITH, Andrew John TAYLOR, Steven TILBROOK, Sonja REYNOLDS, Patsy

## Postal Voting

The election will be conducted by post. Ballot papers and pre-paid envelopes for each voting entitlement will be posted between Tuesday 6 February 2018 and Monday 12 February 2018 to every person, or designated person of a body corporate or group listed on the voters roll at roll close on Wednesday 20 December 2017. Voting is voluntary.

A person who has not received voting material by Monday 12 February 2018 and believes they are entitled to vote should contact the Deputy Returning Officer on 08 7424 7422.

Completed voting material must be returned to reach the Returning Officer no later than 12 noon on Monday 26 February 2018.

A ballot box will be provided at the Council Office, 1 Seventh Street, Quorn for electors wishing to hand deliver their completed voting material during office hours.

### **Vote Counting Location**

The scrutiny and counting of votes will take place at Electoral Commission SA, Level 6, 60 Light Square, Adelaide at 9.00am on Tuesday 27 February 2018. A provisional declaration will be made at the conclusion of the election count.

#### **Campaign Donations Return**

All candidates must forward a Campaign Donations Return to the Council Chief Executive Officer within 30 days after the conclusion of the election.

MICK SHERRY Returning Officer

## KINGSTON DISTRICT COUNCIL

Temporary Closing of Road

Notice is hereby given that the Kingston District Council, at a meeting held on 19<sup>th</sup> January 2018, resolved pursuant to Section 234A of the Local Government Act 1999, to exclude vehicles from a portion of Marine Parade (and adjacent reserves) being from Golflinks Road to Robert Avenue in the locality of Wyomi, for a maximum period of thirty (30) days in a year, to commence in conjunction with the construction of the Wyomi Rock Seawall.

ANDREW MACDONALD Chief Executive Officer

# LIGHT REGIONAL COUNCIL

Revocation of Community Land Classification

NOTICE is hereby given that Council at its meeting held on 23 January 2018, resolved to revoke the Community Land Classification for:-

- Allotment 44 in Deposited Plan 39837, Certificate of Title Volume 5199 Folio 527;
- Allotment 43 in Deposited Plan 43895, Certificate of Title Volume 5299 Folio 383;
- Sections 884 and 855 Hundred 140700, Crown Record Volume 5755 Folio 137; and
- Section 886 Hundred 140700, Crown Record Volume 6090 Folio 827,

having complied with all requirements in relation to Section 194 of the Local Government Act 1999.

B. CARR Chief Executive Officer

#### MOUNT BARKER DISTRICT COUNCIL

TOTNESS EMPLOYMENT LANDS DEVELOPMENT PLAN AMENDMENT

Draft for Public Consultation to Commence on Wednesday 31 January 2018

NOTICE is hereby given that the Mount Barker District Council has, pursuant to Sections 24 and 25 of the Development Act 1993, prepared a Development Plan Amendment (DPA) to amend its Development Plan.

The Amendment will change the Mount Barker (DC) Development Plan by proposing:

- The application of the Urban Employment Zone to the following titles at Totness: CT 6142/689, 6142/690, CT 5959/209, CT 5353/71, CT 5489/896, CT 5154/787, CT5506/74 CT 550675, CT 5959/208, CT 5066/268, CT5066/269.
- Edited maps to reflect changes and additions to the zone, policy areas.
- The introduction of Concept Plan Map MtB/22 Totness Employment Lands

The draft DPA will be on public consultation from 31 January 2018 until 28 March 2018.

Copies of the draft DPA are available for purchase or viewing during normal office hours at the Mount Barker Council Offices, Level 1, 6 Dutton Road, Mount Barker, Alternatively the draft DPA can be viewed on the Council website at <u>www.mountbarker.sa.gov.au</u>.

To comment on the DPA provide a written submission. Written submissions regarding the DPA should be submitted no later than 28 March 2018.

All responses should be addressed to the

Totness Employment Lands DPA Submissions,

Mount Barker District Council PO Box 54, Mount Barker, SA 5251

and should clearly indicate whether you wish to be heard in support of your submission at the public meeting. If you wish to lodge your written submission electronically, please email it to: teldpa@mountbarker.sa.gov.au

Copies of all submissions received will be available for inspection by interested persons at the Council Offices, 6 Dutton Road, Mount Barker until the date of the public meeting.

A public meeting of Council's Strategic Planning and Development Policy Committee will be held at 4.30pm April 16<sup>th</sup> 2018 at the Council Chambers, 6 Dutton Road, Mount Barker. Those who indicate on their submission that they wish to be heard at the public meeting will receive written confirmation. A public notice will be advertised advising of the time, date and location of the public meeting. If there are no submissions indicating an interest in speaking to the Amendment, the public meeting may not be held. Dated: 22 January 2018

A STUART Chief Executive Officer

#### WAKEFIELD REGIONAL COUNCIL

SUPPLEMENTARY ELECTION OF COUNCILLOR FOR CENTRAL WARD

Close of Nominations

At the close of nominations at 12 noon on Thursday 25 January 2018, Michael Rex Rankine was elected unopposed as the only nominated candidate for the position. No election will be necessary.

MICK SHERRY Returning Officer

# TRUSTEE ACT 1936

PUBLIC TRUSTEE

#### Estates of Deceased Persons

In the matter of the estates of the undermentioned deceased persons:

ABBOTT Nancy Laurel late of 160 O.G. Road Felixstow of no occupation who died 11 April 2017 COOPER Zinnia Olivia late of 37 Blamey Road Elizabeth East of no occupation who died 22 May 2017 COTTRELL Patricia Joan late of 1 Pioneer Street Stansbury Retired Stenographer who died 24 October 2017 FAHLBUSCH Jeffrey Colin late of 94 Osborne Avenue Woodville Park Carer who died 24 November 2016 MENADUE Florence Jean late of 61 Silkes Road Paradise of no occupation who died 26 October 2017 PATTERSON Shirley Eileen late of 20 Alpha Road Prospect of no occupation who died 13 April 2017 TRIPP James late of 12 Elanora Avenue Tumby Bay Retired Police Officer who died 3 October 2017 WARREN Edna Florence late of 10 Eyre Street Seaview Downs of no occupation who died 6 November 2017

Notice is hereby given pursuant to the Trustee Act 1936, the Inheritance (Family Provision) Act 1972 and the Family Relationships Act 1975 that all creditors, beneficiaries, and other persons having claims against the said estates are required to send, in writing, to the office of Public Trustee at GPO Box 1338, Adelaide, 5001, full particulars and proof of such claims, on or before the 2 March 2018 otherwise they will be excluded from the distribution of the said estate; and notice is also hereby given that all persons indebted to the said estates are required to pay the amount of their debts to the Public Trustee or proceedings will be taken for the recovery thereof; and all persons having any property belonging to the said estates are forthwith to deliver same to the Public Trustee. Dated: 30 January 2018

D A CONTALA Public Trustee

#### UNCLAIMED MONEYS ACT 1891

Register of Unclaimed Moneys held by Australian Executor Trustees Ltd for the year ended 2011

Name and	Address of Owner	Amount \$	<b>Description of Unclaimed Money</b>	Date
Unknown		353.32	Unknown Amount From Overall Rec	24.04.10
Bell Family Super Fund	Patrick Avenue, Croydon North Vic	357.12	Comsecure Ltd Retuan Of Capital	13.10.10
Bowyer Olive		500.00	Legacy Payment Frim R N Riebe Estate (6985) Unable To Locate Beneficiary	9.05.11
Bradbrook Teresa Anne	Alicia Streetm, Athol Park, SA	1826.68	Distribution From Dj Nelson Estate (Closed) SA - Unable To Locate Client	13.05.11
Clarke Robert		71.24	Sale Of Shares	6.07.11
Crawford Isobel		1031.78	Legacy Payment From R N Riebe Estate - Unable To Locate Beneficiary	9.05.11
Curren Paul Anthony		817.26	Madeline Yvonna Curren Estate - Residual Beneficiary Entitlement	20.10.09
Curren Tilley Madeline Michele		82.05	Madeline Yvonna Curren Estate - Residual Beneficiary Entitlement	20.10.09
Drew Don	Selems Parade, Revesby NSW, Bell Partners Nsw	1621.49	Balance Of Account After Closure, Unable To Locate Client	31.08.10
Hudson Thomas Curren		82.05	Madeline Yvonna Curren Estate - Residual Beneficiary Entitlement	20.10.09
Longworth Anthony James	Unknown	200.48	Liquidation Proceeds - Trust Company Ltd Chq Issued #A/C P0Permanent Noms (Aust) Ltd As Trustee For Interchase Unsecured Noteholders	5.11.10
McKenzie Brenton John	Clifton Street, Malvern, SA	100.00	Distribution From N A Easton Estate (6935) - Client Refuses O Bank Cheque and Will Not Provide Banking Details	13.05.11
Millman Leeanne Marie		1482.42		29.06.11
Parker Alvina Eveline (Deceased)		381.81	Standard Chartered Bank Interest	25.09.92
Phillis Horace Stanley Est		73.99	Final Distribution From The Leslie James Phillis Estate	17.03.11
Pollard David Louis Michael	Dune Court, West Lakes Shore SA	40.26	Final Distribution From B L Pollard Est (Closed) - Client Refuses To Bank Cheque	9.05.11
Ross Raymond Clarence	L/O Florence Tce, Ottoway	10.18	G A Needs Est - Share Of Telstra	12.01.10
Salter Patricia E	Unknown	893.79	Unable To Locate Client On Tact, C/ - Address Tower Trust	30.03.11
Whittington Geoffery Onslow	Unknown	7467.38	Distribution From Ea Whittington Estate	4.02.10
Wood Alba	Unknown	58.62	Cambridge Credit	30.06.11
Wundersitz Grace	Unknown	1000.00	Legacy Payment - From E W Horstman Est (7002(	3.06.10
Ford John Macay		44.24	Final Distribution From The Helen Ford Estate - (Closed)	12.04.11

J and L Lydiard

Dongara WA

Name and A	Name and Address of Owner		<b>Description of Unclaimed Money</b>	Dat
		105.60	SA Rentals	2.07.1
A A Macleod	Naracoorte SA	57.47	Outsource	22.10.1
A H Kotzur	Greenlane, Henty NSW	687.66	Outsource	17.12.1
A McCann	Jindivick Road, Neerim South	905.46	Livestock	23.06.1
Agent Plus	Vic	105.60	SA Rentals	19.05.1
Agents Credits		130.50	SA Rentals	22.10.1
Agents Credits			SA Rentals	23.09.1
Aj Clancy	Newburn Road, High Wycombe WA		Outsource	20.12.1
Arif Waheed	WA	53.56	Nsw Forbes Rental Trust Un-Presented Cheque	31.12.
Arif Waheed			Nsw Forbes Rental Trust Un-Presented Cheque	30.12.
Aust Defence Org			Nt Rental Trust Account Miscellaneous Bsb	
Australian Livestock	Sutherland Road, Jannali NSW	230.45	Livestock	29.03.
Finance				
B and K Archer			Tas Rent Trust Unidentified Deposit	30.07.
Bradley Smitt		31.41	Vic Rent Trust Excess Rent	21.09.
Brian Merrill	Wyton Close, Westmeadows Vic	150.20	Outsource	16.12.
Bridge L J	Fairlight Rise, Kallaroo WA	934.77	Outsource	22.10.
Cameco Australia Pty Ltd		321.45	Elders NT Rentals Trust	4.12.
Carl Andrew Hamilton		55.30	Elders NSW Rentals Trust	9.06.
Carlton Fosters		3569.70	Bathurst Rentals	22.12.
Cash		200.00	Nt Rental Trust Account	
Cash		280.00	Nt Trust Account Cash Dep	22.06
Cash		320.00	Nt Trust Account Cash Dep 696	12.03
Cash			Nt Trust Account Cash Dep 16	31.03
Cash			Nt Trust Account Cash Dep 16	14.07
Cash			Nt Trust Account Cash Dep	22.03
Cash			Nt Trust Account Cash Deposit	15.06
Cash			Nt Trust Account Cash Dep SA SA	1.04
Cash			Nt Rental Trust Account Cash Deposit	1101
Cash			Nt Rental Trust Account	
Cash Cheques Post			Sa Rentals	28.04
Cash Cheques Post			Sa Rentals	5.03
Cash Cheques Post			Sa Rentals	30.04
Cash/Cheques			Nt Rental Trust Account	50.04
Christine King			SA Rentals MEM28	23.04
Cj Parker	Tarcutta NSW		General	13.01
Clermont Agencies	Clermont Old		General	20.07.
Cm Conlan	Head Street, Brighton Vic		General	4.01.
Corumecommerce Pty Ltd	PO Box K404, Haymarket NSW		Ap Cbam	19.08
2	FO BOX K404, Haymarket NSW		SA Rentals	29.04
Courts Admin Daniel Maghaiar	C/O Shop 40-Meares Ave,		General	29.04.
C	Kwinana Town Centre WA			
Denis Roberts			Elders NSW Rentals Trust	28.09.
E I and K A Fuss	Esperance WA		Outsource	6.11
Eckersley Engineering Pty Ltd	Ardrossan SA	507.06	Outsource	19.07
Eden, Jemma. Punton, Caroline. Amery, Kristen. Pink, Lisa.		13.94	Elders NT Rentals Trust	14.10
Eileen J Davey		20.00	Tas Rent Trust Bond Refund	25.06
Ella Cleary	Moss Vale NSW		Outsource	18.10
Ellee Brown			Elders NSW Rentals Trust	26.11
Emma Frost			Tas Rent Trust Bond Refund	25.06.
Est Di Clayfield	Penola SA		General	4.06
F and J Creed	Lonepine, Portcampbell Road, Curdievale Vic		Livestock	6.11.
Gavin Stivens		250.00	Unknown Trf From Vic Trust Account	2.07.
Gunnedah Hire Service	Barber Street, Gunnedah NSW		Ap Cbam	30.08.
Pty Ltd Hays Spreading	Hunter - Tandarra Road,	550.00	Ap Cbam	30.12.
Tilledam	Kamarooka Vic	250.00	Comorol	14.07
Hillview	Mount Prospect Vic		General	14.07
Hyde N' Seek Photography	Domain Court, Alice River Qld		Ap Cbam	29.06
an Grant	Dana and WA		Tas Rent Trust	25.06
Land L Lydiard	Dongara WA	360.97	Outsource	30.11

360.97 Outsource

# UNCLAIMED MONEYS ACT 1891

Register of Unclaimed Moneys held by Elders Rural Services for the year ended 2010

30.11.10

Name and A	Address of Owner	Amount \$	Description of Unclaimed Money	Date
J Curtin Atf Daniel Curtin	Pearson's Road, Trentham Vic	277.90	Livestock	28.10.10
J Griffiths	Agars Road, Balliang Vic		Livestock	28.06.10
James Connell		50.00	Elders Qld General - Deposit Weranga North Rd 400345905	22.09.10
Jamie Rudd			Elders NT Rentals Trust	9.09.10
Je and Gm Gale	Fairview Road, Redpa Tas		General	16.02.10
Jeanette Commins	Little River Road, Ensay Vic		Livestock	30.09.10
Jessica Edwards and Matthew Jarman			Tas Rent Trust Bond Refund	25.06.10
Jones Lang Lasalle Jr and Om and and Bj and	Walgoona Ms 335, Macalister		Nt Trust Account 21 Outsource	18.08.10 17.02.10
Nm Breadsell	Qld Cull Road , Cirlewis NSW		General	
Junical Pty Ltd K J M E and P A Duggan	Cull Road, Cillewis NS w		Vic Rent Trust Rent Proceeds	13.07.10 1.03.10
K P Barr	Pinnaroo SA		Ap Cbam	15.07.10
Kathleen Gould			Elders NSW Rentals Trust	28.03.10
Keith Flynn	Andrews Road, Mount Samson Qld		General	2.07.10
Kellie Wright		30.00	Tas Rent Trust Bond Refund	25.06.10
Kelson Richard	Thrula Street, Swan Hill Vic	44.00	Ap Cbam	30.03.10
Ken Estcourt			Tas Rent Trust Bond Refund	25.06.10
Kimberley Livestock Mngmnt Pty Ltd Rp	Albury NSW	91.76	Outsource	20.12.10
Leeuwin Civil Pty Ltd	PO Box SA, West Busselton WA	36.70	Outsource	27.05.10
Lindsey Ashley			Elders NT Rentals Trust	9.07.10
M Sheppard and L Wetton	Kununurra WA		General	11.08.10
Malcolm H Dinning	William Street, Victor Harbor SA		Ap Cbam	29.07.10
Margaret Green			Tas Rent Trust Rent Proceeds	20.08.10
Margaret Rowe Martin's Mill	C/O Do Wellkowey WA		Tas Rent Trust Bond Refund Ap Cbam	25.06.10
Matthew Caban	C/O Po, Walkaway WA		Elders NSW Rentals Trust	7.10.10 31.01.10
Meagan Salton			Vic Rent Trust Excess Rent	10.09.10
Michael Katalinic			Elders NSW Rentals Trust	6.10.10
Michael Richards		105.20	Tas Rent Trust Bond Refund	25.06.10
Michael S Spencer	Elders Rural Services Aust Ltd Brisbane Qld	50.00	Outsource	5.08.10
Mn and O Fewster	Robinson Street, Gingin WA		Outsource	10.02.10
Mr Kevin Smith	Gaden Circuit, Jingili NT		General	5.10.10
Ms L Sharrock			Alice Springs Bond Trust Unpresented Cheque No SA	15.03.10
Ms V Devenport			SA Rental Unpresented Cheque No	26.08.10
1 0	Chapman Road, Geraldton WA		Ap Cbam	14.10.10
N A Franks N L and D H Loveland	Wodonga Vic R M B 325, Kojonup WA		Outsource Outsource	13.08.10 16.07.10
Nathan Crawford	K M B 525, Kojoliup WA		Tas Rent Trust Bond Refund	25.06.10
Nicolle Marchant			Nt Trust Account Repayments	17.09.10
Nora Pagett	Veulalee Ave, Trevallyn Tas		Tas Rental Trust	25.08.10
Nsw Fair Trading Property Services Licensing	PO Box Q164 Qvb Post Shop, NSW	114.00	General	4.11.10
Nsw Fair Trading Property Services Licensing	PO Box Q164 Qvb Post Shop, NSW	114.00	General	4.11.10
Nsw Fair Trading Property Services Licensing	PO Box Q164 Qvb Post Shop, NSW	114.00	General	9.11.10
Nsw Fair Trading Property Services Licensing	PO Box Q164 Qvb Post Shop, NSW	114.00	General	18.11.10
Nt Polie			Elders NT Rentals Trust	6.12.10
North Lnd Cncl 580			Nt Trust Account	28.09.10
One Steel Whyalla			SA2 Trust Account	30.09.10
Orange Tree Giftmania	Waikerie SA		Ap Cham	29.06.10
Outback Car Trek Pty Ltd Robert Lanham Team Captain	Hoxton Park NSW	200.00	Ap Cbam	27.05.10
Paul J and Linda H Craige		340.00	Tas Rent Trust Bond Refund	25.06.10
Peter Quinn	Battunga Road, Meadows SA		General	29.01.10
Pl McFarlane	Kojonup WA Wa		Livestock	4.03.10
Police Ass Co-Op			Nt Trust Account Rent	16.02.10
Pollock John Snr and John Jnr			Elders NT Rentals Trust	25.10.10
R and D Fraser	Oxenham Street, Warwick Qld	1955.00	General	18.01.10

R Casile         215.06         N. Trust Account Falurace Left Over         8.0.51           R Griffiths         Agars Road, Jakk Mundi Vic         272.30         Livestock         13.01           R Honlihm         Storger Qid         430.21         Livestock         13.01           Ray Parton         250.01         Tass Rent Trust Bond Refund         25.0.61           Reported         4000         Tas Rent Trust Bond Refund         25.0.61           Roger Only         WA         50.00         Tas Rent Trust Bond Refund         25.0.61           Roger Only         North Vic         105.70         Elders NT Rentals Trust         109.71           Roser Oates and         Victorin Street, Victor Harbor SA         11.31         General         29.0.11           Associates         Froom Rd Giate 5, Ascort Vale         462.98         Outsource         5.0.1           Of Victoria Airo Schoom         Yice         20.01         7as Rent Trust Bond Refund         25.0.61           Stanta Hagor         Yice         Yice         20.02         Tas Rent Trust Bond Refund         25.0.61           Stanta Stappilles - SA         Rosee Area         20.01         7as Rent Trust Bond Refund         25.0.61           Stanta Hagor         20.02         Tas Rent Trust Bond Refund </th <th>Name and A</th> <th>Address of Owner</th> <th>Amount \$</th> <th>Description of Unclaimed Money</th> <th>Date</th>	Name and A	Address of Owner	Amount \$	Description of Unclaimed Money	Date
R Griffithis         Agars Road, Jalke Munit, Vic. 272,90 Livestock         28.0.6.1           R Flohoore         Penolo Road, Lake Munit, Vic. 272,90 Livestock         10.0.1           R Ry Purton         250.00 Tas Ken Trust Bond Refund         25.0.6.1           Report Road, Lake Munit, Vic. 272,90 Livestock         10.0.1           Raymond Spiby         Morgons Street, Port Helland         16.0.8           Repecca Quirk and         5.0.0         Tas Rem Trust Bond Refund         25.0.6.1           Controly Fletran         5.3.2         Tas Rem Trust Ront Proceeds         11.0.6.1           Rin Cleanin         North Vic.         105.70         Ellees NT Rentals Trust         29.07.1           Rio Heath and Kaiama         North Vic.         105.70         Ellees NT Rentals Trust         19.07.1           Associates         North Vic.         15.6.53         General         29.01.1           Associates         Koseworthy SA         156.6.53         General         25.0.6.1           Of Victoria Attra. Zoe         Vic         Vic         10.0.1         Sociates         25.0.6.1           Sandy Alfrei Uluttals         Green Place, South Helland WA         18.44         0atsource         25.0.6.1           Sandy Alfrei Uluttals         Green Place, South Helland WA         18.43.53	R A Humphries	Salzmann Drive, Pooraka SA	464.72	Outsource	8.07.10
R J Pilmore       Prinola Road, Lake Mundi Vic       272.00       Livestock       13.01         Nap Purton       250.01       Tas Kent Trust Bond Refund       25.0.61         Raymond Spihy       Morgons Street, Port Hedland       VA       25.0.61         Rebecca Qurk and       5.0.01       Tas Kent Trust Bond Refund       25.0.61         Regar White       5.3.21       Tas Ren Trust Bond Refund       25.0.61         Refuence Autor Mathematics       40.00       Ap Cham       26.08.1         Refuence Autor Mathematics       40.00       Ap Cham       26.08.1         Refuence Autor Mathematics       40.00       Ap Cham       26.08.1         Refuence Autor Mathematics       11.06.1       35.02       Edsen Street, Victor Harbor SA       13.05         Royal Agricultural Society       Epsom Rd Gate S. Ascori Vale       46.29       Outsource       5.0.1         Of Victoria Autor Zos       Vic       Ya       38.7       Yic Remit Trust Bond Refund       25.0.6.1         Samanta Kangar       70.00       Tas Kent Trust Bond Refund       25.0.6.1       38.8.7       Yic Remit Trust Bond Refund       25.0.6.1         Samanta Kangar       20.01       Tas Kent Trust Bond Refund       25.0.6.1       38.8.7       Yic Rem Trust Bond Refund       25.0.6.1<	R Castle		215.06	Nt Trust Account - Account Balance Left Over	8.06.10
R F. Hondhan         S. George Qid         430.21         Liventock         13.0.01           Ray Parton         250.00         Tas Ren Trust. Bond Refund         250.61           Contruct y Hefferman         50.00         Tas Ren Trust. Bond Refund         250.61           Contruct y Hefferman         53.21         Tas Ren Trust. Bond Refund         260.81           Rin Clearn         Leichfield Road. Elingamite         40.00         Ap Cham         260.81           Roir Clearn         Victoria Street, Victor Harbor SA         11.31         General         200.11           Associates         Epson RG Gate 5, Ascot Vale         462.98         Outsource         1.00.1           Stripting Supplies - SA         Roseworthy SA         1566.53         General         250.61           Subphanie McLintosh         184.41         Outsource         1.00.1         550.51           Subphanie McLintosh         280.93         Tas Rent Trust Bond Refund         250.61           Subphanie McLintosh         280.93         Tas Rent Trust Bond Refund         250.61           Stephanie McLintosh         280.93         Tas Rent Trust Bond Refund         250.61           Stephanie McLintosh         280.93         Tas Rent Trust Bond Refund         250.61           Stephanie McLintos	R Griffiths	0			28.06.10
Ray Puron         250.00         Tas Rent Trust Bond Refund         250.00           Raymond Spiby         Morgones Steret, Port Hedland         166.98         Outsource         1.0.0.1           Recheca Quirk and         50.00         Tas Rent Trust Bond Refund         250.6.1           Contropy Heffernan         53.21         Tas Rent Trust Rent Proceeds         11.0.5.1           Rhim Clean'         Leichfield Road, Elingamite         50.00         Tas Rent Trust Bond Refund         250.8.1           Roger Oates and         Victoria Street, Victor Harbor SA         Associates         80.0         90.0.1           Associates         Kopal Agricultural Society         Epsom Rd Gate 5, Ascot Vale         462.98         Outsource         5.10.1           Of Victoria Attr: Zoo         Vic         Morac         18.41         Outsource         5.10.1           Salva Miteri         5.3.0         Tas Rent Trust Bond Refund         25.06.1         5.0.6           Salva Miteri         Contrast Street, Network SA         1566.53         General         6.08.1           Salva Miteri         25.0.6         Tas Rent Trust Bond Refund         25.0.6         5.0.6           Salva Miteri         25.0.6         Tas Rent Trust Bond Refund         25.0.6         5.0.6           Sanatan		,			10.08.10
Raymond Spihy Worgons Street, Port Hedland VA 50.00 Tas Rent Trust Bond Refund 25.06.1 Contract HEFernan Leichfield Road, Elingamite North Vic 53.21 Tas Rent Trust Rent Proceeds 11.06.1 Associates North Vic 100 Ap Cbarn 26.08.1 Associates North Vic 10.00 Ap Cbarn 20.00 Ap Cba		St George Qld			13.10.10
WA         Source	2	Manager Const Day Halland			
Controly Hefferman         53.21         Tas Rent Trust Rent Proceeds         1.06.1           Rhim Clean n         Leichfield Road, Elingamite         40.00         Ap Cham         26.68.1           Rio Heath and Kuiama         105.70         Elders NT Rentals Trust         199.71           Rio Heath and Kuiama         Victoria Street, Victor Harbor SA         11.31         General         290.11           Associates         Victoria Attr. Zoc         Vic         5.10.1         0.01         200.11           Sa Manre Supplies - SA         Roseworthy SA         1566.53         General         6.08.1           Sally Alfori         Green Place, South Hedland WA         18.41         0.01 stroutes         1.10.1           Stephanie McIntosh         388.57         Vic Rent Trust Bond Refund         25.06.1         5.01.1           Stephanie McIntosh         388.57         Vic Rent Trust Excess Rent         2.80.7         5.02.1           Stephanie McIntosh         20.05         Elders NSW Rentals Trust         2.05.61         5.02.1           Stephanie McIntosh         28.25         Batturst Rentals Contropregrament Of Invoice         4.01.1           Trans Nowt Py Linited         2.65.3         Batturst Rentals Contropregrament Of Invoice         4.01.01           Unknown	Raymond Spiby	-	166.98	Outsource	1.10.10
Regan White         53.21         Tas Rent Proceeds         11.64.           Rhim Clean'n         Leichfield Rood, Ellingamite         40.00         Ap Cham         26.68.31           Roger Oates and         Victoria Street, Victor Harbor SA         11.31         General         29.01.1           Associates         Passociates         29.01.1         Schemates         29.01.1           Royal Agricultural Society         Passociates         462.98         Outsource         5.10.1           Of Victoria Antre. Zoe         Vic         Norw         6.68.1         7.00.1           Sa Maure Supplies - SA         Roseworthy SA         1566.53         General         2.66.1           Sand Harper         20.00         Tass Rent Trust Bond Retrund         2.56.0           Stenband Karper         2.05.6         Edens NW Retruits         2.56.0           Stenband Harper         2.06.0         Tass Rent Trust Bond Retrund         2.56.0           Stenband Harper         2.02.0         Tass Rent Trust Bond Retrund         2.56.0           Stenband Harper         2.02.0         Tass Rent Trust Bond Retrund         2.56.0           Tarst Stend Retrund         2.56.0         Tass Rent Trust Bond Retrund         2.56.0           Torata NSW Pty Limited         Tass RentT	Rebecca Quirk and		50.00	Tas Rent Trust Bond Refund	25.06.10
Rhim Clean'n         Leichfield Road, Elingamite         40.00         Ap Cbam         26.08.1           Rio Hean'n Au Kuiama         105.70         Elders NT Rentals Trust         190.71           Rossociates         Nictoria Street, Victor Harbor SA         General         290.11           Associates         Fisom Rd Gate 5, Ascot Vale         Victoria Attr. Zoe         Vic         51.01           Moroz         Victoria Attr. Zoe         Vic         51.01         70.01 <td< td=""><td>2</td><td></td><td>52.01</td><td>Ter David Transf. David Durana da</td><td>11.06.10</td></td<>	2		52.01	Ter David Transf. David Durana da	11.06.10
North Vic         105.70         Elders NT Rentals Trust         100.71           Roger Oates and Associates         Victoria Street, Victor Harbor SA         11.31         General         290.11           Royal Agricultural Society         Epsom Rd Gate 5, Ascot Vale         462.98         Outsource         5.10.1           Of Victoria Atrus Zoe         Vic         Vic         6.08.1         5.01.1           Pontry         Sa Manner Supplits - SA         Roseworthy SA         1566.53         General         2.50.1           Sa Manner Supplits - SA         Roseworthy SA         1566.53         General         2.50.61           Stephanie Melnosh         388.87         Vic Rent Trust Bond Refund         2.50.61           Stephanie Melnosh         388.87         Vic Rent Trust Bond Refund         2.50.61           Steven Frey         20.56         Elders NW Rentals Trust         2.60.1           Teras MCarthy         21.215         Nt Trust Account         2.60.51           Teras MACarthy         21.216         Nt Trust Account         2.60.51           Unknown         36.24         Tas Rent Trust         1.61.21           Unknown         36.24         Tas Rent Trust         2.60.31           Unknown         36.24         Tas Rent Trust		Leishfield Dood Elincomite			
Roger Oates and Associates         Victoria Street, Victor Harbor SA         11.31         General         29.01.1           Associates         Fpsom Rd Gate 5, Ascot Vale Vic         462.98         Outsource         5.10.1           Of Victoria Attm. Zoe Moroz         Vic         No         6.08.1         0.0150000000000000000000000000000000000	Rhim Clean h		40.00	Ap Coam	20.08.10
Associates Noyal Agricultural Society         Epsom Rd Gate 5, Ascot Vale         462.98         Outsource         5.10.1           Of Victoria Attm. Zoe         Vic         6.08.1         6.08.1         6.08.1           Moroz         Green Place, South Hedland WA         18.41         Outsource         1.10.1           Sally Alfrei         Green Place, South Hedland WA         18.41         Outsource         1.10.1           Sally Alfrei         Green Place, South Hedland WA         18.41         Outsource         1.10.1           Sally Alfrei         Green Place, South Hedland WA         18.41         Outsource         2.06.1           Stephanic McIntosh         38.85         Yic Rent Trust Bond Refund         2.50.6.1           Teresa McZarthy         2.12.05         Fiders NSW Rentals Trust         2.80.1           Teresa McZarthy         2.12.05         Ni Trust Account         2.40.1           Unknown         36.24         Tas Rent Trust         2.40.1           Unknown         36.24         Tas Rent Trust         2.40.1           Unknown         36.24         Tas Rent Trust         2.40.1           Unknown         36.00         Ni Trust Account Netbank Tri Strust         2.40.1           Unknown         36.00         Ni Trust Account N	Rio Heath and Kuiama		105.70	Elders NT Rentals Trust	19.07.10
Royal Agricultural Society         Fpsom Rd Gale 5, Ascot Vale         462.98         Outsource         5.10.1           Of Victoria Attm. Zoe         Vic         6         6         6           So Manure Supplies - SA         Roseworthy SA         1566.53         General         6.08.1           Polltry         Green Place, South Hedland WA         18.41         Outsource         1.10.1           Subpack Christian School         38.57         Vic Rent Trust Bond Refund         25.06.1           Stephanie McIntosh         38.57         Vic Rent Trust Bond Refund         25.06.1           Stephanie McIntosh         38.57         Vic Rent Trust Bond Refund         25.06.1           Stephanie McIntosh         210.05         NI Trust Account Methand Refund         25.06.1           Stephanie McCarthy         212.05         NI Trust Account Methand Refund         25.06.1           Unknown         30.00         Vic Rent Trust Bond Refund         25.06.1           Unknown         30.00         Vic Rent Trust Bond Refund         25.06.1           Unknown         36.24         Tas Rent Trust Bond Refund         25.01.1           Unknown         36.24         Tas Rent Trust Tes         12.04.1           Unknown         36.00         NI Trust Account Netbank Tri SylVEI R	Roger Oates and Associates	Victoria Street, Victor Harbor SA	11.31	General	29.01.10
Sa Manner Supplies - SA         Roseworthy SA         1566.53         General         6.08.1           Poultry         Green Place, South Hedland WA         18.41         Oursource         1.10.1           Staby AdiChristian School         434.50         Tas Rent Trust Bond Refund         25.06.1           Shana Harper         20.00         Tas Rent Trust Bond Refund         25.06.1           Stephanie McIntosh         388.57         Vic Rent Trust Bond Refund         25.06.1           Steven Frey         20.56         Tister Stephanie Trust         25.06.1           Tersas McCarthy         21.205         Ni Trust Account         24.05.1           Torian NSW Pty Limited         26.85         Bathurst Rentals Overpayment Of Invoice         4.01.1           Unknown         36.02         Trust Account Netbask Trest         24.03.1           Unknown         36.04         Trust Account Netbask Trest         24.03.1           Unknown         36.00         Ni Trust Account Netbask Trest Prest         20.01           Unknown         50.00         Ni Trust Account Unpresented Cheque         20.01.1           Unknown         65.00         Ni Trust Account Inpresented Cheque         20.01.1           Unknown         10.00         Ni Trust Account Inpresented Cheque         20.01.	Royal Agricultural Society Of Victoria Attn: Zoe		462.98	Outsource	5.10.10
Sally Aiferi       Green Place, South Hedland WA       18.41       Outsource       1.10.1         Shano Karistian School       434.50       Tas Rem Trust Bond Refund       25.06.1         Stephork Christian School       388.57       Vic Rem Trust Bond Refund       25.06.1         Steven Frey       20.56       Elders NSW Rentals Trust       28.07.1         Tersas McCarthy       21.205       N Trust Account       24.05.1         Tersas McCarthy       21.205       N Trust Account       24.05.1         Turkies Mullewa       Mullewa WA       58.29       Ap Cham       16.1.2.1         Unknown       30.00       Vic Rem Trust       1.00.1       16.1.2.1         Unknown       36.24       Tas Rem Trust       2.40.3       10.40.3         Unknown       36.00       Nt Trust Account Netbank Tri Rent Increase       9.04.1         Unknown       50.00       Nt Trust Account Netbank Tri SylVEI Rent       9.10.3         Unknown       50.00       Nt Trust Account Netbank Tri SylVEI Rent       9.08.1         Unknown       65.00       Nt Trust Account Interbank Credit       2.00.1         Unknown       100.00       Nt Trust Account Interbank Credit       2.00.1         Unknown       100.00       Nt Trust Account Interbank	Sa Manure Supplies - SA	Roseworthy SA	1566.53	General	6.08.10
Seabrook Christian School         434 50         Tas Ren Trust Bond Refund         250.61           Shana Harper         2000         Tas Ren Trust Bond Refund         250.61           Stephanie Melntosh         388.57         Vie Rent Trust Excess Rent         280.71           Steven Frey         20.56         Elders NSW Rentals Trust         230.52           Tersa McCarthy         212.05         Nt Trust Account         240.51           Tas Rent Trust Bond Refund         250.61         250.61           Tas Rent Trust Bond Refund         260.71         200.71           Unknown         30.00         Vie Rent Trust         240.51           Unknown         34.95         Tas Rent Trust Account Netbank Trist         240.51           Unknown         36.24         Tas Rent Trust         240.51           Unknown         36.00         Nt Trust Account Netbank Trist Rent Increase         90.41           Unknown         50.00         Nt Trust Account Netbank Trist SylVEI Rent         9.12.1           Unknown         44.36         Tas Rent Trust         19.08.1           Unknown         65.00         Nt Trust Account Interbank Credit         19.08.1           Unknown         100.00         Nt Trust Account Interbank Credit         19.08.1		Green Place, South Hedland WA	18 41	Outsource	1.10.10
Shan Harper       2000       Tas Rent Trust Bonk Refund       25.05.1         Stephanie McIntosh       388.57       Vic Rent Trust Excess Rent       25.07.1         Steven Frey       20.56       Elders NSW Renials Trust       25.05.1         Tersas McCarthy       212.05       Nt Trust Account       23.06.1         Tersa McCarthy       212.05       Bathurst Rentals Overpayment Of Invoice       4.01.1         Unknown       30.00       Vic Rent Trust       10.00.1       16.1.2.1         Unknown       30.00       Vic Rent Trust       24.03.1       10.01.1         Unknown       36.24       Tas Rent Trust       23.03.1       10.01.1         Unknown       36.24       Tas Rent Trust       23.03.1       10.01.1         Unknown       50.00       Nt Trust Account Nethank Trf SylVEI Rent       9.02.1         Unknown       50.00       Nt Trust Account Unpresented Cheque       20.01.1         Unknown       65.00       Nt Trust Account Interbank Credit       19.08.1         Unknown       10.00.01       Nt Rental Trust Account Interbank Credit       19.01.1         Unknown       10.00.01       Nt Rental Trust Account Interbank Credit       19.02.1         Unknown       10.00.01       Nt Rental Trust Account Interban	Seabrook Christian School	Steen Flace, South Heuland WA			25.06.10
Stephanie McIntosh       388.57       Vic Rent Trust Excess Rent       28.07.1         Steven Frey       20.56       Elders NW Rentals Trust       25.06.1         Tersa McCarthy       21.00       N Trust Account       24.05.1         Terian NSW Py Limited       26.88.1       Bathurst Rentals Overpayment Of Invoice       4.01.1         Unknown       30.00       Vic Rent Trust       10.00       10.00         Unknown       34.95       Tas Rent Trust       24.05.1       11.00         Unknown       36.24       Tas Rent Trust       24.05.1       12.04.1         Unknown       36.24       Tas Rent Trust       23.03.1       10.00       10.00       10.00       10.00       10.00       10.00       10.01       10.01       10.01       10.01       10.01       10.01       10.01       10.01       10.00       10.01       10.00	Shana Harper				25.06.10
Tegan Smith       104.50       Tas Rent Trust Bond Refund       25.05.1         Teresa McCarthy       21.05       Ni Trust Accounty       24.05.1         Terian NSW Pty Limited       26.85       Bathurst Rentals Overpayment Of Invoice       4.01.1         Unknown       30.00       Vic Rent Trust       16.12.1         Unknown       36.24       Ap Cham       16.12.1         Unknown       36.24       Tas Rent Trust       24.05.1         Unknown       36.24       Tas Rent Trust       24.05.1         Unknown       36.24       Tas Rent Trust Tccs       12.04.1         Unknown       36.00       Ni Trust Account Nethank Tfr Rent Increase       9.04.1         Unknown       50.00       Ni Trust Account Nethank Tfr SylVEI Rent P1.12.1       10.10.1         Unknown       65.00       Ni Trust Account Unpresented Cheque       20.0.1.1         Unknown       74.10       Vic Rent Trust       11.00.1       10.00.01       Ni Trust Account Inpresented Cheque       6.04.1         Unknown       100.00       Ni Trust Account Unpresented Cheque       6.04.1       10.01.1         Unknown       100.00       Ni Trust Account Unpresented Cheque       6.04.1         Unknown       100.00       SA Rentals Elders Sa	Stephanie McIntosh				28.07.10
Teresa McCarthy     212.05     Ni Trust Account     24.05.1       Terian NSW Pty Limited     26.85     Bathurst Rentals Overpayment Of Invoice     4.01.1       Tinukles Mullewa     Mullewa WA     58.29     Ap Cbant     16.12.1       Unknown     30.00     Vic Rent Trust     24.05.1       Unknown     36.24     Tas Rent Trust     24.05.1       Unknown     36.24     Tas Rent Trust     24.05.1       Unknown     36.24     Tas Rent Trust     24.05.1       Unknown     50.00     Nt Trust Account Netbank Tfr Rent Increase     9.04.1       Unknown     50.00     Nt Trust Account Netbank Tfr StylEI Rent     9.12.1       Unknown     50.00     Nt Trust Account Netbank Tfr StylEI Rent     9.12.1       Unknown     65.00     Nt Trust Account Interbank Credit     1.00.1       Unknown     66.99     Tas Rent Trust     1.00.1       Unknown     100.00     Nt Trust Account Interbank Credit     1.01.1       Unknown     100.00     Nt Trust Account Unpresented Cheque     6.04.1       Unknown     130.00     SA Rentals (Not Known)     3.12.1       Unknown     130.00     SA Rentals Eders Sa     8.07.1       Unknown     132.00     SA Rentals Eders Sa     8.07.1       Unknown     20.00.1 <td>Steven Frey</td> <td></td> <td>20.56</td> <td>Elders NSW Rentals Trust</td> <td>25.05.10</td>	Steven Frey		20.56	Elders NSW Rentals Trust	25.05.10
Terian NSW Pty Limited       26.85       Bathurst Rentals Overpayment Of Invoice       4.01.1         Thurkles Mullewa       Mullewa WA       58.29       Ap Cham       16.12.1         Unknown       34.95       Tas Rent Trust       24.03.1         Unknown       36.24       Tas Rent Trust       23.03.1         Unknown       50.00       Nt Trust Account Netbank Trf Rent Increase       9.04.1         Unknown       50.00       Nt Trust Account Netbank Trf SylVEI Rent       9.10.8.1         Unknown       50.00       Nt Trust Account Netbank Trf SylVEI Rent       9.10.8.1         Unknown       65.00       Nt Trust Account Unpresented Cheque       20.01.1         Unknown       74.10       Vic Rent Trust       18.01.1         Unknown       100.00       Nt Trust Account Interbank Credit       Paymern Netbank         Unknown       100.00       Nt Trust Account Interbank Credit       Paymern Netbank         Unknown       130.00       SA Partals (Not Known)       31.12.1         Unknown       132.66       Nt Trust Account Inpresented Cheque       6.04.1         Unknown       132.60       Nt Trust Account Inpresented Cheque       2.04.1         Unknown       132.61       SA Partals (Not Known)       31.1.2.1	Tegan Smith		104.50	Tas Rent Trust Bond Refund	25.06.10
Thurkles Mullewa       Mullewa WA       58.29       Ap Cham       16.12.1         Unknown       30.00       Vic Rent Trust       1.00.1         Unknown       36.24       Tas Rent Trust       24.03.1         Unknown       36.24       Tas Rent Trust       23.03.1         Unknown       36.24       Tas Rent Trust       23.03.1         Unknown       50.00       Nt Trust Account Netbank Tif SylVE1 Rent       9.12.1         Unknown       50.00       Nt Trust Account Netbank Tif SylVE1 Rent       9.12.1         Unknown       65.00       Nt Trust Account Netbank Tif SylVE1 Rent       9.12.1         Unknown       65.00       Nt Trust Account Interbank Credit       1.10.1         Unknown       74.10       Vic Rent Trust       1.10.1         Unknown       100.00       Nt Trust Account Interbank Credit       20.01.1         Unknown       100.00       Nt Rental Trust Account Unpresented Cheque       6.04.1         Unknown       100.00       Nt Trust Account Unpresented Cheque       21.05.1         Unknown       130.00       SA Partals (Not Known)       31.12.1         Unknown       132.66       Nt Trust Account Unpresented Cheque       21.06.1         Unknown       130.00       SA Partals	Teresa McCarthy				24.05.10
Unknown       30.00       Vic Rent Trust       1.10.1         Unknown       36.24       Tas Rent Trust       24.03.1         Unknown       46.09       Tas Rent Trust Tes       12.04.1         Unknown       46.09       Tas Rent Trust Tes       23.03.1         Unknown       50.00       Nt Trust Account Netbank Trf Net Increase       9.04.1         Unknown       50.00       Nt Trust Account Netbank Trf SylVE1 Rent       9.12.1         Unknown       65.00       Nt Trust Account Netbank Trf SylVE1 Rent       9.12.1         Unknown       65.00       Nt Trust Account Unpresented Cheque       20.01.1         Unknown       65.09       Tas Rent Trust       19.08.1         Unknown       100.00       Nt Trust Account Interbank Credit       Payment Netbank         Unknown       100.00       Nt Trust Account Unpresented Cheque       6.04.1         Unknown       130.00       SA Rentals (Not Known)       31.12.1         Unknown       130.00       SA Rentals Ity Dima 20       9.09.1         Unknown       180.00       Tast Account Unpresented Cheque       2.10.4.1         Unknown       180.00       SA Rentals Ity Dima 20       9.09.1         Unknown       237.12       Nt Trust Account Netbank Trf	Terian NSW Pty Limited				4.01.10
Unknown       34.95       Tas Rent Trust       24.03.1         Unknown       36.24       Tas Rent Trust Tcs       12.04.1         Unknown       46.09       Tas Rent Trust       23.05.1         Unknown       50.00       Nt Trust Account Netbank Trf Rent Increase       9.04.1         Unknown       50.00       Nt Trust Account Netbank Trf SylVEI Rent       9.12.1         Unknown       54.36       Tas Rent Trust       19.08.1         Unknown       65.00       Nt Trust Account Uppresented Cheque       20.01.1         Unknown       74.10       Vic Rent Trust       11.0.1         Unknown       74.00       Nt Trust Account Interbank Credit       Payment Netbank         Unknown       100.00       Nt Trust Account Interbank Credit       Payment Netbank         Unknown       130.00       SA Rentals (Not Known)       31.12.1         Unknown       130.00       SA Zentals (Not Known)       31.12.1         Unknown       136.10       SA Rentals (Not Known)       31.12.1         Unknown       136.00       SA Rentals (Not Known)       31.12.1         Unknown       136.00       SA Rentals (Not Known)       31.12.1         Unknown       136.00       SA Rentals (Not Known)       31.12.1		Mullewa WA		1	16.12.10
Unknown       36.24       Tas Rent Trust Tcs       12.04.1         Unknown       46.09       Tas Kent Trust       23.03.1         Unknown       50.00       Nt Trust Account Netbank Tfr Rent Increase       9.04.1         Unknown       50.00       Nt Trust Account Netbank Tfr SylVEI Rent       9.12.1         Unknown       65.00       Nt Trust Account Netbank Tfr SylVEI Rent       9.12.1         Unknown       65.00       Nt Trust Account Netbank Tfr SylVEI Rent       19.03.1         Unknown       74.10       Vic Rent Trust       19.04.1         Unknown       74.10       Vic Rent Trust Account Interbank Credit       Payment Netbank         Unknown       100.00       Nt Trust Account Interbank Credit       Payment Netbank         Unknown       130.00       SA Ential Trust Account Interbank Credit       Payment Netbank         Unknown       130.00       SA Entials (Not Known)       31.12.1         Unknown       132.86       Nt Trust Account Unpresented Cheque       21.05.1         Unknown       136.00       SA Rentials Elders Sa       8.07.1         Unknown       132.86       Nt Trust Account Netbank Tfr       6.04.1         Unknown       200.00       SA Rentials Elders Sa       8.07.1         Unknown					1.10.10
Unknown       46.09       Tas Rent Trust       23.03.1         Unknown       50.00       Nt Trust Account Netbank Trf Rent Increase       9.04.1         Unknown       50.00       Nt Trust Account Netbank Trf SylVEI Rent       9.12.1         Unknown       65.00       Nt Trust Account Netbank Trf SylVEI Rent       19.08.1         Unknown       65.00       Nt Trust Account Unpresented Cheque       20.01.1         Unknown       74.10       Vic Rent Trust       19.08.1         Unknown       86.99       Tas Rent Trust       19.08.1         Unknown       100.00       Nt Trust Account Interbank Credit Payment Netbank       18.01.1         Unknown       1100.00       Nt Trust Account Unpresented Cheque       6.04.1         Unknown       130.00       SA Rental St (Not Known)       31.12.1         Unknown       130.00       SA Z trust Account Unpresented Cheque       21.04.1         Unknown       136.00       SA Rentals I (Not Known)       21.04.1         Unknown       23.00					
Unknown         50.00         Nt Trust Account Netbank Tfr Rent Increase         9.04.1           Unknown         50.00         Nt Trust Account Netbank Tfr SylVE1 Rent         9.12.1           Unknown         56.30         Nt Trust Account Unpresented Cheque         20.01.1           Unknown         65.00         Nt Trust Account Unpresented Cheque         20.01.1           Unknown         74.10         Vic Rent Trust         1.00.1           Unknown         86.99         Tas Rent Trust         19.08.1           Unknown         100.00         Nt Trust Account Interbank Credit         Payment Netbank           Unknown         110.00         Nt Trust Account Interbank Credit         Payment Netbank           Unknown         130.00         SA Rentals (Not Known)         31.12.1           Unknown         130.00         SA Rentals Elders Sa         8.07.1           Unknown         132.86         Nt Trust Account Grey Shed         14.10.1           Unknown         184.20         SA Rentals Elders Sa         8.07.1           Unknown         132.86         Nt Trust Account Grey Shed         21.04.1           Unknown         184.20         SA Rentals Storage Shed New England C/U 4         2.03.1           Unknown         237.12         Nt Trust Accoun					
Unknown       50.00       Nt Trust Account Netbank Trf SylVEI Rent       9.12.1         Unknown       54.36       Tas Rent Trust       19.08.1         Unknown       65.00       Nt Trust Account Unpresented Cheque       20.01.1         Unknown       74.10       Vic Rent Trust       1.10.1         Unknown       86.99       Tas Rent Trust       19.08.1         Unknown       100.00       Nt Trust Account Interbank Credit       Payment Netbank         Unknown       100.00       Nt Trust Account Unpresented Cheque       6.04.1         Unknown       130.00       SA Rentals (Not Known)       31.12.1         Unknown       130.00       SA Rentals (Not Known)       31.12.1         Unknown       132.86       Nt Trust Account Unpresented Cheque       21.05.1         Unknown       136.10       SA Rentals Elders Sa       8.07.1         Unknown       184.20       SA Rentals Storage Shed New England C/U 04       2.03.1         Unknown       230.00       SA Rentals Storage Shed New England C/U 04       2.03.1         Unknown       300.00       Nt Trust Account Netbank Trf       6.04.1         Unknown       32.80       Nt Trust Account Netbank Rent       10.05.1         Unknown       32.00.0       Nt T					
Unknown         54.36         Tas Rent Trust         19.08.1           Unknown         65.00         Nit Trust Account Unpresented Cheque         20.01.1           Unknown         74.10         Vic Rent Trust         1.10.1           Unknown         100.00         Nit Trust Account Interbank Credit         19.08.1           Unknown         100.00         Nit Trust Account Interbank Credit         18.01.1           Unknown         110.00         Nit Trust Account Interbank Credit         6.04.1           Unknown         130.00         SA Rentals (Not Known)         31.12.1           Unknown         130.00         SA Partust Account Unpresented Cheque         6.04.1           Unknown         130.00         SA Rentals (Not Known)         31.12.1           Unknown         130.00         SA Rentals Stot Known)         31.12.1           Unknown         136.10         SA Rentals Elders Sa         8.07.1           Unknown         184.20         SA Rentals Elders Sa         8.07.1           Unknown         237.12         Nit Trust Account Unpresented Cheque         22.06.1           Unknown         240.00         Nit Trust Account Netbank Tfr         6.04.1           Unknown         300.00         Nit Trust Account Netbank Rent         19.10.1					9.12.10
Unknown       65.00       Nt Trust Account Unpresented Cheque       20.01.1         Unknown       74.10       Vic Rent Trust       1.10.1         Unknown       86.99       Tas Rent Trust       1.90.83         Unknown       100.00       Nt Trust Account Interbank Credit       Payment Netbank         Unknown       110.00       Nt Trust Account Unpresented Cheque       6.04.1         Unknown       130.00       SA Partals (Not Known)       31.12.1         Unknown       136.10       SA Rentals (Not Known)       31.12.1         Unknown       136.10       SA Rentals Elders Sa       8.07.1         Unknown       136.10       SA Rentals Ity Dima 20       9.09.1         Unknown       200.00       SA Rentals Storage Shed New England C/U 04       2.03.1         Unknown       200.00       SA Rentals Storage Shed New England C/U 04       2.03.1         Unknown       300.00       Nit Trust Account Netbank Tfr       6.04.1         Unknown       32.80       Tas Rent Trust Unidentified Cheq	Unknown				19.08.10
Unknown       74.10       Vic Rent Trust       1.10.1         Unknown       86.99       Tas Rent Trust       19.08.1         Unknown       100.00       Ni Trust Account       18.01.1         Unknown       100.00       Ni Rental Trust Account Interbank Credit       Payment Netbank         Unknown       110.00       Ni Trust Account Unpresented Cheque       6.04.1         Unknown       130.00       SA Rentals (Not Known)       31.12.1         Unknown       130.00       SA Rentals (Not Known)       31.12.1         Unknown       130.00       SA Rentals (Not Known)       31.12.1         Unknown       132.60       Nt Trust Account Unpresented Cheque       21.05.1         Unknown       136.10       SA Rentals Ippresented Cheque       21.05.1         Unknown       180.00       Tas Rent Trust       21.04.1         Unknown       200.00       SA Rentals Ipprima 20       9.09.1         Unknown       200.00       SA Rentals Storage Shed New England C/U 04       2.05.1         Unknown       237.12       Nt Trust Account Netbank Tfr       6.04.1         Unknown       300.00       Ni Trust Account Netbank Tfr       6.04.1         Unknown       30.00       Ni Trust Account Netbank Tfr Rent	Unknown				20.01.10
Unknown         100.00         Nt Trust Account Interbank Credit Payment Netbank         18.01.1           Unknown         110.00         Nt Trust Account Interbank Credit Payment Netbank         6.04.1           Unknown         130.00         SA Rentals (Not Known)         31.12.1           Unknown         130.00         SA Rentals (Not Known)         31.12.1           Unknown         130.00         SA Rentals (Not Known)         31.12.1           Unknown         130.00         SA Rentals Coount Unpresented Cheque         21.05.1           Unknown         136.10         SA Rentals Elders Sa         8.07.1           Unknown         180.00         Tas Rent Trust         21.04.1           Unknown         180.00         SA Rentals Storage Shed New England C/U 04         2.03.1           Unknown         200.00         SA Rentals Storage Shed New England C/U 04         2.03.1           Unknown         237.12         Nt Trust Account Netbank Tfr         6.04.1           Unknown         300.00         Nt Trust Account Netbank Tfr         6.04.1           Unknown         300.00         Nt Trust Account Netbank Tfr Rent         31.05.1           Unknown         300.00         Nt Trust Account Netbank Tfr Rent         23.06.1           Unknown         350.00 <td>Unknown</td> <td></td> <td></td> <td></td> <td>1.10.10</td>	Unknown				1.10.10
Unknown         100.00         Nt Rental Trust Account Interbank Credit Payment Netbank           Unknown         110.00         Nt Trust Account Unpresented Cheque         6.04.1           Unknown         130.00         SA Rentals (Not Known)         31.12.1           Unknown         130.00         SA Rentals (Not Known)         31.12.1           Unknown         132.86         Nt Trust Account Unpresented Cheque         21.05.1           Unknown         136.10         SA Rentals Elders Sa         8.07.1           Unknown         180.00         Tas Rent Trust         21.04.1           Unknown         180.00         SA Rentals Ipbina 20         9.09.1           Unknown         200.00         SA Rentals Storage Shed New England C/U 04         2.03.1           Unknown         237.12         Nt Trust Account Netbank Tfr         6.04.1           Unknown         240.00         Nt Trust Account Netbank Tfr         6.04.1           Unknown         300.00         Nt Rental Trust Account Netbank Tfr         6.04.1           Unknown         300.00         Nt Trust Account Netbank Tfr Rent         31.05.1           Unknown         30.00         Nt Trust Account Netbank Tfr SA         19.11.1           Unknown         30.00         Nt Trust Account Netbank Tfr Rent	Unknown		86.99	Tas Rent Trust	19.08.10
Payment Netbank           Unknown         110.00         Nf Trust Account Unpresented Cheque         6.04.1           Unknown         130.00         SA Rentals (Not Known)         31.12.1           Unknown         130.00         SA Rentals (Not Known)         31.12.1           Unknown         130.00         SA Rentals Count Grey Shed         14.10.1           Unknown         132.86         Nt Trust Account Unpresented Cheque         21.05.1           Unknown         136.00         Tas Rent Trust         21.04.1           Unknown         180.00         Tas Rent Trust         21.04.1           Unknown         200.00         SA Rentals Storage Shed New England C/U 04         2.03.1           Unknown         200.00         SA Rentals Storage Shed New England C/U 04         2.03.1           Unknown         240.00         Nt Trust Account Netbank Tfr         6.04.1           Unknown         230.00         Nt Rental Trust Account Netbank Tfr         6.04.1           Unknown         300.00         Nt Rental Trust Account Netbank Tfr         6.04.1           Unknown         340.00         SA2 Trust Account Netbank Tfr Rent         28.04.1           Unknown         340.00         Nt Trust Account Netbank Tfr Rent         28.04.1           Unknow	Unknown		100.00	Nt Trust Account	18.01.10
Unknown         110.00         Nt Trust Account Unpresented Cheque         6.04.1           Unknown         130.00         SA Rentals (Not Known)         31.12.1           Unknown         130.00         SA 2 Trust Account Unpresented Cheque         21.05.1           Unknown         136.10         SA Rentals Elders Sa         8.07.1           Unknown         136.10         SA Rentals Elders Sa         8.07.1           Unknown         180.00         Tas Rent Trust         21.04.1           Unknown         180.00         SA Rentals Storage Shed New England C/U 04         2.03.1           Unknown         200.00         SA Rentals Storage Shed New England C/U 04         2.03.1           Unknown         200.00         SA Rentals Storage Shed New England C/U 04         2.03.1           Unknown         200.00         SA Rentals Storage Shed New England C/U 04         2.03.1           Unknown         200.00         Nt Trust Account Netbank Tfr         6.04.1           Unknown         240.00         Nt Trust Account Netbank Tfr         10.05.1           Unknown         300.00         Nt Rental Trust Account Netbank Rent         10.06.1           Unknown         30.00         Nt Trust Account Netbank Tfr Rent         28.04.1           Unknown         350.00	Unknown		100.00		
Unknown       130.00       SA Rentals (Not Known)       31.12.1         Unknown       130.00       SA Z trust Account Grey Shed       14.10.1         Unknown       132.86       Nt Trust Account Unpresented Cheque       21.05.1         Unknown       136.10       SA Rentals Elders Sa       8.07.1         Unknown       180.00       Tas Rent Trust       21.04.1         Unknown       184.20       SA Rentals Iy Dima 20       9.09.1         Unknown       200.00       SA Rentals Storage Shed New England C/U 04       2.03.1         Unknown       237.12       Nt Trust Account Unpresented Cheque       22.06.1         Unknown       240.00       Nt Trust Account Netbank Tfr       6.04.1         Unknown       300.00       Nt Trust Account Netbank Rent       10.06.1         Unknown       300.00       Nt Trust Account Netbank Tfr Rent       31.05.1         Unknown       340.00       SA2 Trust Account Netbank Tfr Rent       28.04.1         Unknown       340.00       Nt Rental Trust Unidentified Cheque Returned       10.06.1         Unknown       340.00       SA2 Trust Account Netbank Tfr Rent       28.04.1         Unknown       350.00       Nt Trust Account Netbank Tfr Rent       28.04.1         Unknown <td< td=""><td>Unknown</td><td></td><td>110.00</td><td></td><td>6.04.10</td></td<>	Unknown		110.00		6.04.10
Unknown       132.86       Nt Trust Account Unpresented Cheque       21.05.1         Unknown       136.10       SA Rentals Elders Sa       8.07.1         Unknown       180.00       Tas Rent Trust       21.04.1         Unknown       184.20       SA Rentals Iy Dima 20       9.09.1         Unknown       200.00       SA Rentals Storage Shed New England C/U 04       2.03.1         Unknown       207.12       Nt Trust Account Unpresented Cheque       22.06.1         Unknown       240.00       Nt Trust Account Netbank Tfr       6.04.1         Unknown       300.00       Nt Trust Account Netbank Tfr Rent       31.05.1         Unknown       300.00       Nt Trust Account Netbank Tfr Rent       31.05.1         Unknown       300.00       Nt Trust Account Netbank Tfr Rent       31.05.1         Unknown       300.00       Nt Trust Account Netbank Tfr Rent       31.05.1         Unknown       32.80       Tas Rent Trust       11.01.1         Unknown       340.00       SA Trust Account Netbank Tfr Rent       28.04.1         Unknown       350.00       Nt Trust Account Netbank Tfr Rent       28.04.1         Unknown       360.00       Nt Trust Account Netbank Tfr Rent       25.03.1         Unknown       360.00	Unknown				31.12.10
Unknown       136.10       SA Rentals Elders Sa       8.07.1         Unknown       180.00       Tas Rent Trust       21.04.1         Unknown       184.20       SA Rentals Iy Dima 20       9.09.1         Unknown       200.00       SA Rentals Storage Shed New England C/U 04       2.03.1         Unknown       237.12       Ni Trust Account Unpresented Cheque       22.06.1         Unknown       240.00       Nt Trust Account Netbank Tfr       6.04.1         Unknown       300.00       Nt Trust Account Netbank Tfr Rent       31.05.1         Unknown       300.00       Nt Trust Account Netbank Tfr Rent       31.05.1         Unknown       300.00       Nt Trust Account Netbank Tfr Actount Netbank Rent       10.06.1         Unknown       302.80       Tas Rent Trust Unidentified Cheque Returned       10.06.1         Unknown       340.00       SA2 Trust Account Netbank Tfr SA       19.11.1         Unknown       350.00       Nt Trust Account Netbank Tfr Rent       23.06.1         Unknown       360.00       Nt Trust Account Netbank Tfr Rent       23.06.1         Unknown       360.00       Nt Trust Account Netbank Tfr Rent       23.06.1         Unknown       360.00       Nt Trust Account Sa-18.03.       25.03.1 <td< td=""><td>Unknown</td><td></td><td>130.00</td><td>SA2 Trust Account Grey Shed</td><td>14.10.10</td></td<>	Unknown		130.00	SA2 Trust Account Grey Shed	14.10.10
Unknown       180.00       Tas Rent Trust       21.04.1         Unknown       184.20       SA Rentals Iy Dima 20       9.09.1         Unknown       200.00       SA Rentals Storage Shed New England C/U 04       2.03.1         Unknown       237.12       Nt Trust Account Unpresented Cheque       22.06.1         Unknown       240.00       Nt Trust Account Netbank Tfr       6.04.1         Unknown       300.00       Nt Trust Account Netbank Tfr Rent       31.05.1         Unknown       300.00       Nt Rental Trust Account Netbank Rent       10.06.1         Unknown       300.00       Nt Rental Trust Account Netbank Tfr Rent       11.01.1         Unknown       322.80       Tas Rent Trust       11.01.1         Unknown       340.00       SA2 Trust Account Netbank Tfr SA       19.11.1         Unknown       340.00       Vic Rent Trust       1.00.1         Unknown       350.00       Nt Trust Account Netbank Tfr Rent       28.04.1         Unknown       360.00       Nt Trust Account Netbank Tfr Rent       29.06.1         Unknown       360.00       Nt Trust Account Netbank Tfr Rent       20.07.0         Unknown       360.00       Nt Trust Account Netbank Tfr Rent       20.07.0         Unknown       360.00 <td>Unknown</td> <td></td> <td>132.86</td> <td>Nt Trust Account Unpresented Cheque</td> <td>21.05.10</td>	Unknown		132.86	Nt Trust Account Unpresented Cheque	21.05.10
Unknown       184.20       SA Rentals Iy Dima 20       9.09.1         Unknown       200.00       SA Rentals Storage Shed New England C/U 04       2.03.1         Unknown       237.12       Nt Trust Account Unpresented Cheque       22.06.1         Unknown       240.00       Nt Trust Account Netbank Tfr       6.04.1         Unknown       300.00       Nt Trust Account Netbank Tfr Rent       31.05.1         Unknown       300.00       Nt Rental Trust Account Netbank Rent       10.06.1         Unknown       328.00       SA 2 Trust Account Netbank Tfr SA       19.11.1         Unknown       340.00       SA2 Trust Account Netbank Tfr Rent       23.06.1         Unknown       340.00       Vic Rent Trust       1.10.1         Unknown       350.00       Nt Trust Account Netbank Tfr Rent       23.06.1         Unknown       350.00       Nt Trust Account Netbank Tfr Rent       23.06.1         Unknown       360.00       Nt Trust Account Stank Tfr Rent       23.06.1         Unknown       360.00       Nt Trust Account Stank Tfr Rent       23.06.1         Unknown       360.00       Nt Trust Account 33-18.03.       18.03.1         Unknown       360.00       Nt Trust Account 33-0.0       25.03.1         Unknown <t< td=""><td>Unknown</td><td></td><td></td><td></td><td>8.07.10</td></t<>	Unknown				8.07.10
Unknown         200.00         SA Rentals Storage Shed New England C/U 04         2.03.1           Unknown         237.12         Nt Trust Account Unpresented Cheque         22.06.1           Unknown         240.00         Nt Trust Account Netbank Tfr         6.04.1           Unknown         300.00         Nt Trust Account Netbank Tfr Rent         31.05.1           Unknown         300.00         Nt Trust Account Netbank Rent         110.61           Unknown         322.80         Tas Rent Trust Unidentified Cheque Returned         10.06.1           Unknown         340.00         SA2 Trust Account Netbank Tfr SA         19.11.1           Unknown         340.00         Vic Rent Trust         1.101.1           Unknown         340.00         Vic Rent Trust         1.001.1           Unknown         340.00         Vic Rent Trust         1.01.1           Unknown         340.00         Vic Rent Trust         1.01.1           Unknown         350.00         Nt Trust Account Netbank Tfr Rent         28.04.1           Unknown         360.00         Nt Trust Account Netbank Tfr Rent         23.06.1           Unknown         360.00         Nt Trust Account 33-18.03.         18.03.1           Unknown         360.00         Nt Trust Account 33-         <					21.04.10
Unknown237.12Nt Trust Account Unpresented Cheque22.06.1Unknown240.00Nt Trust Account Netbank Tfr6.04.1Unknown300.00Nt Trust Account Netbank Tfr Rent31.05.1Unknown300.00Nt Rental Trust Account Netbank Rent10.06.1Unknown340.00SA2 Trust Account Netbank Tfr SA19.11.1Unknown340.00Vic Rent Trust1.10.1Unknown340.00Vic Rent Trust1.10.1Unknown350.00Nt Trust Account Netbank Tfr Rent28.04.1Unknown350.00Nt Trust Account Netbank Tfr Rent23.06.1Unknown360.00Nt Trust Account Netbank Tfr Rent23.06.1Unknown360.00Nt Trust Account Netbank Tfr Rent23.06.1Unknown360.00Nt Trust Account Netbank Tfr Rent2.07.0Unknown360.00Nt Trust Account 33-18.0318.03.1Unknown360.00Nt Trust Account 33-2.5.03.1Unknown384.00Nsw Forbes Rental Trust Sum Of Multiple Unidentified Rental Deposits2.07.0Unknown460.00Nt Trust Account Agn 35330.06.1Unknown460.00Nt Trust Account Interbank Credit Rent Netbank30.00				2	9.09.10
Unknown         240.00         Nt Trust Account Netbank Tfr         6.04.1           Unknown         300.00         Nt Trust Account Netbank Tfr Rent         31.05.1           Unknown         300.00         Nt Rental Trust Account Netbank Rent         10.06.1           Unknown         332.80         Tas Rent Trust Unidentified Cheque Returned         10.06.1           Unknown         340.00         SA2 Trust Account Netbank Tfr SA         19.11.1           Unknown         340.00         Vic Rent Trust         1.10.1           Unknown         350.00         Nt Trust Account Netbank Tfr Rent         28.04.1           Unknown         350.00         Nt Trust Account Netbank Tfr Rent         23.06.1           Unknown         350.00         Nt Trust Account Netbank Tfr Rent         23.06.1           Unknown         360.00         Nt Trust Account Netbank Tfr Rent         25.03.1           Unknown         360.00         Nt Trust Account 33-18.03.         18.03.1           Unknown         360.00         Nt Trust Account 33-18.03.         25.03.1           Unknown         360.00         Nt Trust Account 33-         25.03.1           Unknown         360.00         Nt Trust Account 31-         16.06.1           Unknown         460.00         Nt Trust Acc					
Unknown300.00Nt Trust Account Netbank Tfr Rent31.05.1Unknown300.00Nt Rental Trust Account Netbank Rent10.06.1Unknown332.80Tas Rent Trust Unidentified Cheque Returned10.06.1Unknown340.00SA2 Trust Account Netbank Tfr SA19.11.1Unknown340.00Vic Rent Trust1.10.1Unknown350.00Nt Trust Account Netbank Tfr Rent28.04.1Unknown350.00Nt Trust Account Netbank Tfr Rent23.06.1Unknown360.00Nt Trust Account Netbank Tfr Rent23.06.1Unknown360.00Nt Trust Account 33-18.03.18.03.1Unknown360.00Nt Trust Account 33-25.03.1Unknown360.00Nt Trust Account 33-2.07.0Unknown360.00Nt Trust Account 33-2.07.0Unknown360.00Nt Trust Account 33-3.0.6.1Unknown360.00Nt Trust Account 33-3.0.6.1Unknown360.00Nt Trust Account 31-16.06.1Unknown460.00Nt Trust Account Agn 35330.06.1Unknown480.00Nt Rental Trust Account Interbank Credit Rent NetbankNetbank					
Unknown300.00Nt Rental Trust Account Netbank RentUnknown332.80Tas Rent Trust Unidentified Cheque Returned10.06.1Unknown340.00SA2 Trust Account Netbank Tfr SA19.11.1Unknown340.00Vic Rent Trust1.10.1Unknown350.00Nt Trust Account Netbank Tfr Rent28.04.1Unknown350.00Nt Trust Account Netbank Tfr Rent23.06.1Unknown350.00Nt Trust Account Netbank Tfr Rent23.06.1Unknown360.00Nt Trust Account 33-18.03.18.03.1Unknown360.00Nt Trust Account 33-25.03.1Unknown360.00Nt Trust Account 33-2.07.0Unknown360.00Nt Trust Account 33-2.07.0Unknown360.00Nt Trust Account 33-3.0.6.1Unknown460.00Nt Trust Account 31-16.06.1Unknown460.00Nt Trust Account Agn 35330.06.1Unknown480.00Nt Rental Trust Account Interbank Credit Rent NetbankNetbank					
Unknown332.80Tas Rent Trust Unidentified Cheque Returned10.06.1Unknown340.00SA2 Trust Account Netbank Tfr SA19.11.1Unknown340.00Vic Rent Trust1.10.1Unknown350.00Nt Trust Account Netbank Tfr Rent28.04.1Unknown350.00Nt Trust Account Netbank Tfr Rent23.06.1Unknown360.00Nt Trust Account Netbank Tfr Rent23.06.1Unknown360.00Nt Trust Account 33-18.03.18.03.1Unknown360.00Nt Trust Account 33-25.03.1Unknown360.00Nt Trust Account 33-25.03.1Unknown360.00Nt Trust Account 33-2.07.0Unknown360.00Nt Trust Account 33-2.07.0Unknown460.00Nt Trust Account 31-16.06.1Unknown460.00Nt Trust Account Agn 35330.06.1Unknown480.00Nt Rental Trust Account Interbank Credit Rent NetbankNetbank					51.05.10
Unknown340.00SA2 Trust Account Netbank Tfr SA19.11.1Unknown340.00Vic Rent Trust1.10.1Unknown350.00Nt Trust Account Netbank Tfr Rent28.04.1Unknown350.00Nt Trust Account Netbank Tfr Rent23.06.1Unknown360.00Nt Trust Account Netbank Tfr Rent23.06.1Unknown360.00Nt Trust Account 33-18.03.18.03.1Unknown360.00Nt Trust Account 33-25.03.1Unknown360.00Unknown Trf From Vic Trust Bank Account2.07.0Unknown384.00Nsw Forbes Rental Trust Sum Of Multiple Unidentified Rental Deposits16.06.1Unknown460.00Nt Trust Account Agn 35330.06.1Unknown480.00Nt Rental Trust Account Interbank Credit Rent NetbankNetbank					10.06.10
Unknown340.00Vic Rent Trust1.10.1Unknown350.00Nt Trust Account Netbank Tfr Rent28.04.1Unknown350.00Nt Trust Account Netbank Tfr Rent23.06.1Unknown360.00Nt Trust Account 33-18.03.18.03.1Unknown360.00Nt Trust Account 33-25.03.1Unknown360.00Unknown Trf From Vic Trust Bank Account2.07.0Unknown360.00Nt Trust Account 31-16.06.1Unknown460.00Nt Trust Account Agn 35330.06.1Unknown460.00Nt Rental Trust Account Interbank Credit Rent NetbankNetbank				1	19.11.10
Unknown350.00Nt Trust Account Netbank Tfr Rent28.04.1Unknown350.00Nt Trust Account Netbank Tfr Rent23.06.1Unknown360.00Nt Trust Account 33-18.03.18.03.1Unknown360.00Nt Trust Account 33-25.03.1Unknown360.00Unknown Trf From Vic Trust Bank Account2.07.0Unknown384.00Nsw Forbes Rental Trust Sum Of Multiple Unidentified Rental Deposits16.06.1Unknown460.00Nt Trust Account Agn 35330.06.1Unknown480.00Nt Rental Trust Account Interbank Credit Rent NetbankNetbank	Unknown				1.10.10
Unknown350.00Nt Trust Account Netbank Tfr Rent23.06.1Unknown360.00Nt Trust Account 33-18.03.18.03.1Unknown360.00Nt Trust Account 33-25.03.1Unknown360.00Unknown Trf From Vic Trust Bank Account2.07.0Unknown384.00Nsw Forbes Rental Trust Sum Of Multiple Unidentified Rental Deposits16.06.1Unknown460.00Nt Trust Account Agn 35330.06.1Unknown480.00Nt Rental Trust Account Interbank Credit Rent NetbankNetbank	Unknown				28.04.10
Unknown360.00Nt Trust Account 33-25.03.1Unknown360.00Unknown Trf From Vic Trust Bank Account2.07.0Unknown384.00Nsw Forbes Rental Trust Sum Of Multiple Unidentified Rental Deposits16.06.1Unknown460.00Nt Trust Account 31-16.06.1Unknown460.00Nt Trust Account Agn 35330.06.1Unknown480.00Nt Rental Trust Account Interbank Credit Rent Netbank16.06.1	Unknown				23.06.10
Unknown360.00Unknown Trf From Vic Trust Bank Account2.07.0Unknown384.00Nsw Forbes Rental Trust Sum Of Multiple Unidentified Rental Deposits16.06.1Unknown460.00Nt Trust Account 31-16.06.1Unknown460.00Nt Trust Account Agn 35330.06.1Unknown480.00Nt Rental Trust Account Interbank Credit Rent Netbank16.00.1	Unknown				18.03.10
Unknown384.00Nsw Forbes Rental Trust Sum Of Multiple Unidentified Rental DepositsUnknown460.00Nt Trust Account 31-16.06.1Unknown460.00Nt Trust Account Agn 35330.06.1Unknown480.00Nt Rental Trust Account Interbank Credit Rent NetbankNt Rental Trust Account Interbank Credit Rent	Unknown				25.03.10
Unknown460.00Nt Trust Account 31-16.06.1Unknown460.00Nt Trust Account Agn 35330.06.1Unknown480.00Nt Rental Trust Account Interbank Credit Rent NetbankNetbank	Unknown Unknown			Nsw Forbes Rental Trust Sum Of Multiple	2.07.05
Unknown460.00Nt Trust Account Agn 35330.06.1Unknown480.00Nt Rental Trust Account Interbank Credit Rent Netbank	Unknown		460.00	-	16.06.10
Unknown 480.00 Nt Rental Trust Account Interbank Credit Rent Netbank	Unknown				30.06.10
	Unknown			Nt Rental Trust Account Interbank Credit Rent	
	Unknown		500.00		2.07.05

Name and Address of Owner Amount \$		Description of Unclaimed Money	Date	
Unknown		760.00	Elders NSW Rentals Trust Nordlingen	10.02.10
Unknown		880.00	Nt Trust Account New England C/U Rent Wks	29.03.10
Unknown		927.00	Nt Trust Account Deposit SA	29.10.10
Unknown		1022.86	Nt Trust Account Unpresented Cheque	21.05.10
Unknown		1194.00	Nt Trust Account Katherine Receipts	26.07.10
Unknown		1575.33	SA2 Trust Account Deposit 903	11.11.10
Unknown		2156.84	Nt Trust Account Ref Ten 72	23.12.10
Unknown		2225.15	Unknown Trf From WA Trust Bank Account	2.07.05
Un-Presented Cheque To		18.86	Nsw Forbes Rental Trust	30.11.10
Arif Waheed				
Wana Ungkunt		420.00	Nt Trust Account	22.03.10
Wandoan and District	Wandoan Qld	66.00	Ap Cbam	23.12.10
Progress Assoc Inc				
Woolworths		1868.45	Nt Trust Account	30.06.10
Woolworths		1868.45	Nt Trust Account	11.08.10
Woolworths		1868.45	Nt Trust Account	10.09.10
Yenchan Pty Ltd	Paringa Station, Broken Hill	99.52	Outsource	3.11.10
	NSW			
D and D Crawford	P.O. Hamilton Vic	4000.00	Livestock	19.11.10

# UNCLAIMED MONEYS ACT 1891

Register of Unclaimed Moneys held by Elders Rural Services for the year ended 2011

Name and Address of Owner		Amount \$	<b>Description of Unclaimed Money</b>	Date
160513		350.00	SA2 Trust Account	24.10.11
Lambert St	Bathurst,	60.53	Bathurst Rentals	3.07.05
A G Siller	Sheehans Road Calavos, Bundaberg Qld	650.12	Livestock	26.05.11
A K and L T McCann	Jindivick Neerim South Road, Neerim South Vic	200.38	Livestock	16.12.11
Aanna Eslick		34.73	Bathurst Rentals	3.07.05
Agent 1		155.00	SA2 Trust Account Agn 1	24.10.11
Agent 103		140.00	SA2 Trust Account Cash Dep 103	24.10.11
Agent 152		145.00	SA2 Trust Account Agn 152	24.10.11
Agent		145.00	SA2 Trust Account Dep	24.10.11
Agent 16		220.00	SA2 Trust Account Agn 99	24.10.11
Agent			SA2 Trust Account Agn	24.10.11
Agent			SA2 Trust Account Agn	24.10.11
Agent			SA2 Trust Account Agn	24.10.11
Agent 335			SA2 Trust Account Agn 335	24.10.11
Agent			SA2 Trust Account	24.10.11
Agent 3			Nt Rental Trust Account #3	2
Agent 3			Nt Rental Trust Account	
Agent 609			SA2 Trust Account Agn 609	24.10.11
Agent 68			SA2 Trust Account Agn 68	24.10.11
Agent			SA2 Trust Account	24.10.11
Agent 9			SA2 Trust Account	24.10.11
Agent 99			Cba Unknown Payment -	29.03.11
Agent 99			SA2 Trust Account	24.10.11
Agent 99 Agent 99			SA2 Trust Account	24.10.11
Amma Louise Muffet, James			Bathurst Rentals	3.07.05
Gordon Sniff		40.00	Bauluist Kentais	3.07.03
Amy Rae	Meares Street, Whyalla SA	30.72	SA Rentals	15.09.11
B and R Basnett	Stanley Street, North Ward Qld	102.00	General	22.09.11
B Fresh Produce Pty. Ltd.	Grantville Vic	30.45	Outsource	22.09.11
Blandford Public School	C/O Scone NSW	465.39	Livestock	19.08.11
Bricely Bojan		14.29	Elders NT Rentals Trust	13.02.11
Bunnings Building Supplies		75.00	Bathurst Rentals	3.07.05
Caledonian Transport	Daveyduke Drive, Wendouree Vic	683.84	Ap Cbam	17.11.11
Cash			Wa Settlement Cash Dep	23.06.11
Cash			Nt Trust Account Cash Dep SA	3.02.11
Centrelink			SA Rentals	13.01.11
Centrelink			SA Rentals	13.01.11
Centrelink			Nt Rental Trust Account Interbank Credi	
Christian Desantis	Perkins Street, Townsville Old		General	22.09.11
Citylink	PO Box 1, Melbourne Vic		Ap Cbam	5.05.11
Claire Glanville Kerr	Sassafras Street, Grassy Tas	40.00		4.05.11
Claire Glanville Kerr	Sassafras Street, Grassy Tas	79.20		31.05.11
Coonamble Associated Agents	Coonamble NSW		Outsource	30.09.11
Coonamble Associated Agents	Coolialible INS W	22.00	Outsource	30.09.11

Name and Address of Owner		Amount \$	Description of Unclaimed Money	Date
D Morse	East Church Street, Deloraine Tas	36.55	Tas Rental Trust	9.03.11
Dempsey, Darcy and Penman, Elizabeth		780.00	Elders NT Rentals Trust	13.01.11
Dp and Tl Smedley	Tailem Bend SA	272.00	General	18.03.11
Dw Kyloh	C/O Post Office, McLaren Flat SA	122.20	Outsource	20.05.11
E J and D L Cowell Pty Ltd	Old Narrandera Road, Wagga Wagga NSW	15.01	Outsource	16.09.11
Elise L.A. Rowe G C and Y M Mews	Brockman Ave, Dalkeith WA		Elders NSW Rentals Trust Excess Rent Livestock	27.05.11 24.06.11
George Atkins, Daniel Searle and	Dioekinan Ave, Daikettii WA		Elders NSW Rentals Trust Excess Rent	27.07.11
Braden Younger Glenn Livingstone	Keith SA	53.84	Livestock	13.05.11
Grosso's Home Butchering Suppl			Ap Cham	22.09.11
Gundaroo Stud Pty Ltd	Capricorn Park Barton Highway, Hall ACT		Outsource	30.09.11
Hall		20.00	SA Trust Account Rental Debt That Was Being Paid Off	22.03.11
Harrison		60.00	SA2 Trust Account Unpresented Chq	27.05.11
Henty Highway Coach	Horsham Vic		Ap Cbam	10.10.11
Home Timber and Hardware	Crawford Street, Katherine NT 851		Ap Cbam	5.10.11
J and M Mason	Mitchell Pl.#49, Denver Co Usa		General	24.05.11
J and S McGuinness	Cranbourne Vic		Ap Cbam	14.11.11
J I Paper and Office Products	Kerang Vic		Ap Cbam	13.02.11
John and Roxanne Novak	Wellington Road, Cowell SA		SA Rentals	31.08.11
Kevin Pollard	Weinigton Roud, Cowen Sri		Bathurst Rentals Storage Shed Deposit	14.03.11
Leslie Henry and Susan Lever	Wandella Crescent, Canbrook Qld		General	20.09.11
Lucindale Campdraft Assoc	Naracoorte SA		Ap Cbam	24.03.11
Luke Kirkby, Joanne Kirkby			Elders NSW Rentals Trust Excess Rent	12.08.11
M and F Lyda	Mountain View Todds Road, Wisemans Creek NSW		Livestock	22.04.11
Marcus Laugier	Hnderson Road, Bittern Vic	90.00	Ap Cbam	7.04.11
Mervyn Kelly, Fay Kelly			Elders NSW Rentals Trust Excess Rent	2.08.11
Mr and Mrs Wayne and Del- Maree James	Robert Street, Smithton Tas		Tas Rental Trust	30.06.11
Ms Carron Wickens Murdoch, Robert	Belfast Street, Taperoo SA		Outsource Elders NT Rentals Trust	5.05.11 2.08.11
N and A McArdle	Broughton Street, Glenside SA		Outsource	2.08.11
N J Round	Broughton Street, Olenside SA		SA Rentals	5.08.11
Nigel D Van Noord	Maneys Road, Bridgenorth Tas		Outsource	23.03.11
P Elliott-Lockhart	Geraldton WA		Outsource	27.04.11
P Goodland and K Reeves	Polton Ave Encounter Bay,		Elders South Australia Sales Trust Cba	19.09.11
Pandl Mitchell	Tonon rive Encounter Day,		Deposit For Sale Of Lot Island Views Elders Qld General Deposit Western Rd	7.02.11
	T T 1 <i>4'</i> 1 17'		Tara 400349855	
Peter D Hebbard	Ivones Lane, Milawa Vic		Outsource	4.02.11
Peter Lee	Marlborough Street, Longford Tas		Tas Rental Trust	15.03.11
Pinnaroo Show Society	Pinnaroo SA		Ap Cbam Sa Rentals	3.03.11 26.05.11
Pocket Pocket R Becker			Tas Rent Trust Unidentified Deposit	7.01.11
R Smith K Moffat L Perriman E	Joffre Street, Mowbray Tas		Tas Rental Trust	15.03.11
Dyso Rebecca Campbell, Rebecca Goulding, Lisa		75.00	Bathurst Rentals	3.07.05
Roland L. Lauer		12.61	Elders NSW Rentals Trust Excess Rent	14.12.11
Rowan, Blanch			Elders NT Rentals Trust	18.07.11
Rural Bank	Currie Street, Adelaide SA		General	17.05.11
S Delahunty	Currie Street, Hacharde Str		Tas Rent Trust	28.09.11
Shaheryer and Silshad Merchant			Bathurst Rentals	3.07.05
Shane Dean			Bathurst Rentals	3.07.05
Simone Brown	West Tamar Highway, Legana Tas		Tas Rental Trust	15.03.11
Sonia and Corey Dixon	Vermont Road, Launceston Tas		Tas Rental Trust	15.03.11
Star Point Groceries	Ivanhoe NSW		Ap Cbam	7.04.11
Stephen and Jody Peake C/O	Tamworth NSW		General	21.01.11
Mark Lyden Solicitor				
T J Boyle	Kerr Street, Fitzroy Vic	2967.80	Livestock	30.09.11
T Short	Camill Road, Hallett Cove SA		Outsource	16.11.11
Teys Bros (Rockhampton)	Consolidated Meat Group Pty Ltd Pmb, Rockhampton Qld		Ap Cbam Consolidated Meat Group P/L Pmb	22.09.11
Thomlec Pty Limited Tina M. Roy	1 2		Bathurst Rentals Elders NSW Rentals Trust Excess Rent	3.07.05 19.08.11
· · · · · · · · · · · · · · · · · · ·				

N	ame and Address of Own	er Amount \$	Description of Unclaimed Money	Date
Tomeka Rabnott	Aramac Qld	689.95	Livestock	13.03.11
Unknown		20.10	Elders NT Rentals Trust	19.04.11
Unknown		26.00	Qld Rentals Excess Rent	10.11.11
Unknown		37.15	Qld Rentals Excess Rent	10.11.11
Unknown		43.28	Qld Rentals Excess Rent	12.04.11
Unknown			SA2 Trust Account Tailem Bend	24.10.11
			Receipts	
Unknown		53.00	Qld Rentals Excess Rent	19.10.11
Unknown			SA2 Trust Account 999	24.10.11
Unknown		65.71	Qld Rentals Excess Rent	28.04.11
Unknown			SA Rentals Transfer Unidentified Deposit	18.05.11
			Dated (Ref: 0013591633 Eld 06)	
Unknown		74.00	Qld Rentals	3.07.05
Unknown			Cba Cash Over In Banking	19.01.11
Unknown			SA2 Trust Account Periodic Payment	24.10.11
Unknown			Qld Rentals Excess Rent	5.04.11
Unknown			SA Rentals Agents Credits	24.06.11
Unknown			Elders NSW Rentals Trust Unknown	31.05.11
			Bpay 190286 - Received	
Unknown		103.31	SA2 Trust Account Na Netbank	24.10.11
Unknown			SA2 Trust Account Unident Dep 34	24.10.11
Unknown			SA Rentals Elders SA	18.04.11
Unknown			SA2 Trust Account SA	24.10.11
Unknown			Tas Rental Trust Unknown Deposit	2.05.11
			Tasman Hwy Netbank	
Unknown		185.00	SA2 Trust Account Unidentified Dep	24.10.11
			Rent	
Unknown		190.00	Qld Rentals Excess Rent	7.06.11
Unknown			SA Rentals Receipts	7.02.11
Unknown			SA2 Trust Account 16	24.10.11
Unknown			Qld Rentals Excess Rent	15.03.11
Unknown			SA Rentals Agents Credits	4.03.11
Unknown			Qld Rentals Excess Rent	10.05.11
Unknown			SA2 Trust Account Periodic Payment	24.10.11
Unknown			SA Rentals Unknown Deposit Pay No	8.05.11
			761-Staffeasy Pty Ltd	
Unknown		340.00	SA2 Trust Account Netbank Tfr SA	4.02.11
Unknown			SA Rentals Transfer Unknown Deposit -	8.05.11
Childown		220100	Cash Stanton/Rent SA	0.00111
Unknown		400.00	SA2 Trust Account Piss Money	24.10.11
Unknown			Qld Rentals Overclaimed Bond	23.12.11
Unknown			Qld Rentals	5.04.11
Unknown			Elders NT Rentals Trust	11.08.11
Unknown			Nt Rental Trust Account Interbank Credit	
CIMIOWI		1400.00	Cba	
V		150.00	SA2 Trust Account	24.10.11
Victorian Bushfire A	neal Austin Cresce		Outsource	11.01.11
W Robertson	real rusuii cresec		Elders Qld General Deposit Bennett	7.02.11
			School Rd Tara 400349854	
Yandeyarra Pastoral			Livestock	7.04.11
Yoeys Traditional Fir	,		Ap Cbam	12.05.11
Zac Fulton	Broad Street,		Livestock	12.09.11
Unknown		3700.00	Qld Rentals Excess Rent	15.03.11

# UNCLAIMED MONEYS ACT 1891

Register of Unclaimed Moneys held by Foster's Group Limited—British Dividend—for the year ended 2011

	Name and Address of Owner	Amount \$	Dividend Payment	Date
Baring Justin Frank Alexander	The Basement Flat Elm Park Garden London Uk	31.44	Payment	1.04.11
Baskett Mark	Watling View St Albans Hertfordshire AL1 2PA Uk	42.29	Payment	3.10.11
Baskett Mark	Watling View St Albans Hertfordshire AL1 2PA Uk	44.64	Payment	1.04.11
Bazant Jack	Old Manor Farmhouse Didmarton Badminton Gloultershire GL9 Idt Uk	282.25	Payment	3.10.11
Bazant Jack	Old Manor Farmhouse Didmarton Badminton Gloultershire GL9 Idt Uk	300.00	Payment	1.04.11
Bencke Francoise	Heathfield South Twickenham Middlesex TW2 7SS Uk	22.71	Payment	3.10.11
Bencke Francoise	Heathfield South Twickenham Middlesex TW2 7SS Uk	23.28	Payment	1.04.11
Bird Matthew	Coppock Close Battersea London SW11 5ST Uk	21.38	Payment	3.10.11
Bird Matthew	Coppock Close Battersea London SW11 5ST Uk	22.08	Payment	1.04.11

	Name and Address of Owner	Amount \$	Dividend Payment	Date
Bolus James Andrew	Somerville Crescent Yateley Hampshire GU46 6XF Uk	91.00	Payment	3.10.11
Bolus James Andrew	Somerville Crescent Yateley Hampshire GU46 6XF Uk	96.00	Payment	1.04.11
Bridge Grant William P	Creswick Road West Acton London W3 9HG Uk	192.91	Payment	3.10.11
Bridge Grant William P	Creswick Road West Acton London W3 9HG Uk	204.60	Payment	1.04.11
Bubb Roger David	Brandville Gardens Barkingside Ilford Uk	282.25	Payment	3.10.11
Chapman Alan	Rosewood Cottage Coldwells Road Crieff PH7 4BB Uk	89.28	Payment	3.10.11
Cocker David Russell	Halifax Road Littleborough Lancashire OL15 0HB Uk	108.00	Payment	1.04.11
Emsley Kenneth	Nab Wood Drive Shipley Bradford BD18 4EL Uk	19.92	Payment	3.10.11
England Nicholas	Symonds Way Mawsley Kettering NN141GW Uk	21.25	Payment	3.10.11
Ford Leanne Mary	New Kings Road London SW6 4SW Uk	68.50	Payment	3.10.11
Ford Leanne Mary	New Kings Road London SW6 4SW Uk	72.00	Payment	1.04.11
Grant-Wood Calum	Woodgrange Cottage Bouverie Avenue Salisbury SP2 8DX Uk	175.11	Payment	3.10.11
Hannah-Rogers Tom	Heathfield Cottage Coles Lane Ockley RH5 5LS Uk	21.25	Payment	3.10.11
Kennedy Iain	Poppyhills Road Camberley Surrey GU15 4ES Uk	39.12	Payment	1.04.11
Kinnear Tara Jane	Flat Barkston Gardens SWUk	23.63	Payment	3.10.11
Kinnear Tara Jane	Flat Barkston Gardens SWUk	24.12	Payment	1.04.11
Koch David Neville	Beechwood Gardens Caterham Surrey Uk	226.00	Payment	3.10.11
Koch David Neville	Beechwood Gardens Caterham Surrey Uk	240.00	Payment	1.04.11
Lang Stewart	Bothlyn Drive Stepps Glascow G33 6BY Uk	60.00	Payment	1.04.11
Manning Frank William	C/O Bower and Bailey St Aldate's Oxford Uk	144.73	Payment	3.10.11
Manning Frank William	C/O Bower and Bailey St Aldate's Oxford Uk	153.72	Payment	1.04.11
Marshall Sarah	Graham Road Wimbledon London SW19 3SW Uk	21.25	Payment	3.10.11
Ogden Limited	Aberdeen Park London N5 2BE Uk	113.50	Payment	3.10.11
Ogden Limited	Aberdeen Park London N5 2BE Uk	120.00	Payment	1.04.11
Palmer Simon	C/O Burley Court Hotel Wheatridge Lane Livermead Torquay Uk	23.83		3.10.11
Palmer Simon	C/O Burley Court Hotel Wheatridge Lane Livermead Torquay Uk	25.20	Payment	1.04.11
Pincott Michelle	Scholar's Walk Cambridge CB4 1EJ England Uk	14.43	Payment	3.10.11
Pincott Michelle	Scholar's Walk Cambridge CB4 1EJ England Uk	14.88	Payment	1.04.11
Redmond James	C/O Henry Boustred and Sons Highgate High Street Highgate London N6 5JG Uk	14.70	Payment	3.10.11
Rennie Suzanne	Etal Walk Skelton Cleveland TS12 2GG Uk	55.53	Payment	3.10.11
Slater Herbert Matthew	The Gables West End Brassington Uk	68.50	Payment	3.10.11
Slater Herbert Matthew	The Gables West End Brassington Uk	72.00	Payment	1.04.11
Smith Bros Nominees Limited	Smith New Court House PO Box Farringdon Road Uk	121.44	Payment	3.10.11
Smith Bros Nominees Limited	Smith New Court House PO Box Farringdon Road Uk	129.00	Payment	1.04.11
Trimby Richard	Saville Road Twickenham Middlesex TW1 4BQ Uk	705.98	Payment	3.10.11
Vallance Scott	Melody Road Wandsworth London SW18 2QG Uk	38.92	Payment	3.10.11
Vallance Scott Gordon	Melody Rd London Gt Lon SW18 2QG Uk	37.20	Payment	3.10.11
Van Alphen Lisa	Hawkins Road Teddington TW119ET Uk	21.25	Payment	3.10.11
White Craig Leslie	Broughton Place Flat Edinburgh Loth EH1 3RW Uk	23.77	Payment	3.10.11
White Craig Leslie	Broughton Place Flat Edinburgh Loth EH1 3RW Uk	24.24	Payment	1.04.11
Wilson Rosalind Ailsa	Mount Close High Wycombe England HP12 3PE Uk		Payment	3.10.11
Wilson Rosalind Ailsa	Mount Close High Wycombe England HP12 3PE Uk	457.80	Payment	1.04.11
Winters Richard	Belle Vue Road Aldershot GU124RX Uk	21.25	Payment	3.10.11
Woolnough Barbara	C/O Wakesmith Solicitors No Velocity Tenter Street Uk	60.23	Payment	3.10.11
Woolnough Barbara	C/O Wakesmith Solicitors No Velocity Tenter Street Uk	63.60	Payment	1.04.11
Worsley Jon	Ridgway Road Farnham Surrey GU9 8NN Uk	89.28	Payment	3.10.11
Wray Fiona Morton	Redcliffe Square London SW10 9BN Uk	132.50	Payment	3.10.11
Wray Fiona Morton	Redcliffe Square London SW10 9BN Uk	120.00	Payment	1.04.11

# UNCLAIMED MONEYS ACT 1891

Register of Unclaimed Moneys held by Stuart Petroleum Pty Ltd for the year ended 2010

Name and Address of Owner			Dividend Payment	Date
	Bentleys Level 3, Market Street, Sydney NSW	430.00	Payment	16.09.10
A.C) Alex Lutzyk Pty Ltd (Earthtripper Super Fund A.C)	C Super Concepts, Locked Bag, Forest Hill Vic	50.00	Payment	16.09.10
Alexander Christopher	Symons Avenue, Hoppers Crossing Vic	40.00	Payment	16.09.10
Allen Cheryl Leigh	Leahy Street, Port Augusta SA	25.00	Payment	16.09.10
Anderson Scott Wesley	Benjamin Parade, Blairgowrie Vic	12.16	Payment	16.09.10
Begg Donald Frederick	Unanderra NSW	40.00	Payment	16.09.10
Bellussi Susan	Planet Street, Carlisle WA	50.00	Payment	16.09.10
Bontez Pty Ltd	Singleton NSW	40.00	Payment	16.09.10
Bresso Holdings Pty Ltd	Erindale Centre ACT	400.00	Payment	16.09.10

Name and Address of Owner		Amount \$	Dividend Payment	Date
Cantam Pty Ltd (Zayec Super Fund A.C)	Melbourne Vic	154.00	Payment	16.09.10
Carey Elizabeth	Yeronga Avenue, Kensington Park SA	50.00	Payment	16.09.10
Churchill Peter	Sybil Street, Beverley Park NSW	20.00	Payment	16.09.10
Craddock Securities Pty Ltd	Oaklands Park SA	10.82	Payment	16.09.10
Curchin Jeremy	Hermitage Drive, The Vines WA	15.00	Payment	16.09.10
Davis John	Kittel Street, Whyalla SA	20.00	Payment	16.09.10
De Paolis Rinaldo	Main Street, Osborne Park WA	60.00	Payment	16.09.10
Deanshaw Graham and Deanshaw Carol	Tusmore Avenue, Leabrook SA	120.00	Payment	16.09.10
	Long Byre, Borras Road Borras, Wrexham Clwyd LL13 9tl, United Kingdom	357.14	2	16.09.10
Ferris Gregory Kevin	Dee Raod, Applecross WA	40.00	Payment	16.09.10
Finney Patricia	Applecross WA	260.00 768.00	Payment Payment	16.09.10 16.09.10
Fontaine Leo and Fontaine Mary-Ann Foreman Pamela Faye	Barula Road, Marino SA Forestalls Cottage, Lough Cutra Estate, Gort, County Galway, Ireland	30.00	Payment	16.09.10
Forster Richard Mottram	Rolling Ridges Road, RD4 Timaru, New Zealand	400.00	Payment	16.09.10
Fry Leslie James	St Agnes SA	87.70	Payment	16.09.10
Gardiakos George and Gardiakos Athanasia Soula	Murdock Avenue, North Plympton SA	40.00	Payment	16.09.10
Gebler-Hughes Elizabeth Sondra	Old Mt Barker Road, Stirling SA	30.00	Payment	16.09.10
Gentile Maria	Mount Gambier SA	30.00	Payment	16.09.10
Gibbons Belinda Lea	Jordan Close, Mount Colah NSW	20.00	Payment	16.09.10
Gistitin Jeffrey Mark	Allens Parade, Lennox Head NSW	20.00	Payment	16.09.10
Grace Nicholas	C Andrew Mouat, Bt Securities (Aust) Ltd, Collins Street, Melbourne Vic	400.00	Payment	16.09.10
Gray Hamish Charles	Atkinson Way, Karratha WA	400.00	Payment	16.09.10
Grouios Kathy	Dehnert Street, Doncaster East Vic	400.00	Payment	16.09.10
Holding Simon Hunt Robert Allan	Alice Springs NT Arwen Street, Maroochydore Qld	200.00 16.00	Payment Payment	16.09.10 16.09.10
Hunt Robert Anali Hunt Ronald James	Naples Road, Mentone Vic	40.00	Payment	16.09.10
Inglis Gary Robert (Gr Inglis Super Fund A.C)	East Terrace, Loxton SA	24.00	Payment	16.09.10
Johnson Penny Jay	Port Adelaide SA	56.00	Payment	16.09.10
La Porta Emma Jane and Lott Diane Margaret	Clubhouse Drive, Arundel Qld	80.00	Payment	16.09.10
La Torraca Anthony	Amaroo Avenue, Elanora Heights NSW	40.00	Payment	16.09.10
Lasalo Patrick	Pilbi Street, Woodridge Qld	20.00	Payment	16.09.10
Leow Yew Seong	Carr Street, Waverton NSW	40.00	Payment	16.09.10
Leslie Emma Anne and Leslie Amanda Jane	Longview Road, North Balwyn Vic	40.00	Payment	16.09.10
Levingston Sarah	Sydney Road, East Lindfield NSW	400.00	Payment	16.09.10
Liang Feiming	Tyne Street, Camberwell Vic	60.00	Payment	16.09.10
Madigan Michael John and Madigan Patricia Anne	Serrata Place, Browns Bay, Auckland, New Zealand	40.00	Payment	16.09.10
Martin Sheri Lee	R M B, Mooroopna Vic		Payment	16.09.10
McHugh Jason Robert and Hanlon Cathryn Anne	Eppalock Court, Kialla Vic	110.00	Payment	16.09.10
McLean Robyn Anne	Applecross WA	80.00	Payment	16.09.10
Metcalfe Mary	Chaucer Way, Karori, Wellington, New Zealand	80.00	Payment	16.09.10
Mora Graham Francis	Vivian Street, New Plymouth, New Zealand	200.00	Payment	16.09.10
Morrison Russell Deane	Osmond Terrace, Fullarton SA Balling Bidges Based, BD4 Timory, New Zeeland	20.00	Payment	16.09.10
Munro Jocelyn Frances and Moore Jillian Margaret (Jf Munro Account)	Rolling Ridges Road, RD4 Timaru, New Zealand	160.00	Payment	16.09.10
Musolino Giocondo Mario and Musolino Judith	Fortisgreen Avenue, Pennington SA	22.00	5	16.09.10
Newman John Leslie and Newman Barbara Ruth	Labrina Avenue, Prospect SA	40.00	Payment	16.09.10
Niesche David Leslie and Giri Ronald George	Eric Street, Como WA		Payment	16.09.10
Norman Nicholas Andrew	Baseden Way, Karratha WA	80.00	Payment	16.09.10
O'Callaghan Veronica Joan	Cutbush Road, Everton Park Qld	100.00	Payment	16.09.10
O'Dea Bernard John	Clarence Street, Shepparton Vic Maroon Road, Tamworth NSW	20.00	Payment	16.09.10
Ogilvie Jamie and Heinemann Dee and Witherdin Craig		40.00	Payment	16.09.10
O'Shea Briony Judith Otto Pauline Mary	Julius Street, New Farm Qld Hicks Avenue, Mascot NSW	50.00	Payment Payment	16.09.10
Otto Pauline Mary Palmer Ronald Herbert and Palmer Alice May	Hicks Avenue, Mascot NSW Fraser Street, Lower Mitcham SA	20.00 20.00	Payment Payment	16.09.10 16.09.10
May Panga Pty Ltd	C J Shervington, Salter Power Shervington, Hay Street, West Perth WA	40.00	Payment	16.09.10

Name and Address of Owner		Amount \$	Dividend Payment	Date
Phillips Robert Nelson and Phillips Kerry	Adelaide Road, Murray Bridge SA	80.00	Payment	16.09.10
Annette				
Polyfab Engineering Pty Ltd	Captain Pipers Road, Vaucluse NSW	400.00	Payment	16.09.10
Ranger Brook Pty Ltd	C Mr John Pearce, Stirling Street, Perth WA	100.00	Payment	16.09.10
Ryan Laurance John	Quinn Street, Preston Vic	360.00	Payment	16.09.10
Sargeson Gary David	Sandy Cove, Halls Head WA	28.00	Payment	16.09.10
Christensen Phillip (Est Gary Sellers A.C)	Elizabeth Street, Sydney NSW	40.00	Payment	16.09.10
Singh Amreek	Musgrove Court, Greensborough Vic	40.00	Payment	16.09.10
Sliwinski Donna Anne and Healy Christine	Romsey Vic	14.80	Payment	16.09.10
Smith Kylie Ann	Fairbairn Road, Busselton WA	58.00	Payment	16.09.10
Souter Grantley John	Kent Town SA	55.56	Payment	16.09.10
Stephen Sally Anne (Madeleine Anne Stephen A.C)	Elleslie Grove, Warrnambool Vic	32.00	Payment	16.09.10
Stringer Jon	Carman Street, Redwood Park SA	40.00	Payment	16.09.10
Swain Bradley John and Swain Vicki Jane Elizabeth (Swain Family S.F A.C)	Howe Road, Traveston Qld	40.00	Payment	16.09.10
Teh Siew Wah	Saint Kilda Road, Melbourne Vic	300.00	Payment	16.09.10
Tingate Peter	Mann Terrace, North Adelaide SA	40.00	Payment	16.09.10
Tirimacco Ida (Regina Family A.C)	Central Avenue, Magill SA	20.00	Payment	16.09.10
Tracey Patrick	Lister Crescent, Shepparton Vic	260.00	Payment	16.09.10
Vasi Ross	High Street, Violet Town Vic	15.00	Payment	16.09.10
Verbena Jacqueline Marie	Williams Road, Millicent SA	27.60	Payment	16.09.10
Young Sou Moi and Ng Sou Fung	"Zoraida", Duet Drive, Mermaid Beach Qld	100.00	Payment	16.09.10
Yip Ken Hon	Kilby Road, Kew East Vic	30.00	Payment	16.09.10

# **NOTICE SUBMISSION**

The weekly *South Australian Government Gazette* is issued on Tuesday afternoon, except where Executive Council meets on Wednesday, wherein publishing will occur on that day.

The next scheduled publication date is displayed on the website: <u>www.governmentgazette.sa.gov.au</u>.

# Notices for gazettal, along with enquiries, can be directed to:

EMAILgovernmentgazettesa@sa.gov.auPHONE(08) 8207 1025

# Gazette notices should be emailed in the following formats:

- Notices as individual Word files
- Maps, images, and diagrams as single, complete objects within the Word files
- Content containing official signatures for authorisation—notices as Word files and the signed documentation as PDF files

## Please provide the following information in your email:

- Date the notice is to be gazetted
- Email address and phone number of the person authorising the submission
- Notification of whether a quote is required for chargeable notices
- Name of the person and organisation to be charged for the notice, if applicable
- A purchase order if required
- Details that may impact on publication of the notice

Notices must be submitted before 4 p.m. Friday, the week preceding intended gazettal.

Proofs of formatted content are supplied for all notices, with necessary alterations to be returned before 4 p.m. on the day preceding publication.

Submitted notices will be gazetted unless notification is received before 10 a.m. on the day of publication.