

2020 Annual Operational Compliance Report

Wallowa Falls Hydroelectric Project

(FERC No. P-308)

Grande Ronde River Basin

Wallowa County, Oregon



Prepared by: PacifiCorp 825 NE Multnomah Street Portland, OR 97232

Table of Contents

1.0	Introduction
2.0	Project Operations – Water Management
	2.1.1 Minimum Flows
	2.1.2 Ramping
3.0	Forebay Flushing
4.0	Fish Salvage Events
5.0	Bull Trout Monitoring and Protection Measures7
6.0	Noxious Weed Control
7.0	Deviations and Unanticipated Events
8.0	Implementation Projects 12
9.0	References
App	endix A - 2020 Wallowa Falls Forebay Flushing Report
App	endix B - 2020 Fish Salvage & Temporary Tailrace Barrier Report
App	endix C - 2020 Bull Trout Redd Monitoring Report
App	endix D - 2020 Noxious Weed Control Plan Annual Report
App	endix E - 2020 Construction Photos
App	endix F - 2020 Intake Site Monitoring Memorandum
App	endix G - Agency Comments

1.0 Introduction

The Federal Energy Regulatory Commission (Commission) issued a new operating license for the Wallowa Falls Hydroelectric Project (Project) January 5, 2017. The Operation Compliance Monitoring Plan (OCMP) was developed to satisfy Article 408 and Condition 1e) of Appendix A: Oregon Department of Environmental Quality (ODEQ) Water Quality Certification, of the license. The OCMP was approved by the October 11, 2017 Commission Order Modifying and Approving Operational Compliance Monitoring Plan Pursuant to License Article 408.

Condition 1(e) of the Water Quality Certification for the relicensing and continued operation of the Wallowa Falls Project required that the OCMP be revised within three months of completion of the tailrace realignment channel, upstream passage barrier (tailrace barrier), and a modified forebay flow release valve or gate. The OCMP was revised in consultation with the Oregon Department of Environmental Quality (ODEQ), Oregon Department of Fish and Wildlife (ODFW), U.S. Fish and Wildlife Service (USFWS), Oregon Water Resources Department (OWRD) and the U.S. Forest Service (USFS). The revised OCMP was submitted to the Commission on September 22, 2020.

This Annual Report satisfies the reporting requirements of Section 3.1.2 of the OCMP (PacifiCorp 2017a) and license Article 408. In addition to the report elements provided in Section 3.1.2 of the OCMP, PacifiCorp has elected to include the 2020 Wallowa Falls Bull Trout Redd Monitoring Report required by Article 412 of the license and the 2020 Noxious Weed Control Plan Annual Report required by Section 3.5 of the Noxious Weed Control Plan (PacifiCorp 2017c) in this Report, as Appendices C and D, respectively.

Section 6.1 of 2018 Wetland and Waters of the State Site Restoration Plan (Meridian, 2018) prepared for the intake modification and tailrace reroute project areas requires that restoration effectiveness monitoring for the area of construction disturbance at the project intake be included in the 2020 Annual Report. Accordingly, the 2020 Intake Site Post Construction Monitoring Memo is included as Appendix F to this report.

2.0 Project Operations - Water Management

2.1.1 Minimum Flows

Minimum instream flows, as required by license Appendix A, Condition 1(a) and Appendix B, Condition 9(2) were implemented by PacifiCorp before July 5, 2018. PacifiCorp contracted the United States Department of the Interior, U.S. Geological Survey (USGS) to install the required stream gage and continues to conduct the required hydrologic surveillance program (USGS Gage

13325000, East Fork Wallowa River) for the Project. The gage was installed in the summer of 2017¹. As required by license Appendix A, Condition 1(b), the East Fork Wallowa River gage reports a real-time recording of river stage and corresponding flow in cfs measured in 15-minute intervals. Compliance with the license required minimum flow is determined based on a top of the hour average of the previous four 15-minute readings.

From October 1, 2019 through September 30, 2020, the Project operated with 5 cubic feet per second (cfs) or greater, as measured at the compliance gage in the bypassed reach of the East Fork Wallowa River. Figure 2-1 shows the average daily flow during the 2020 water year.

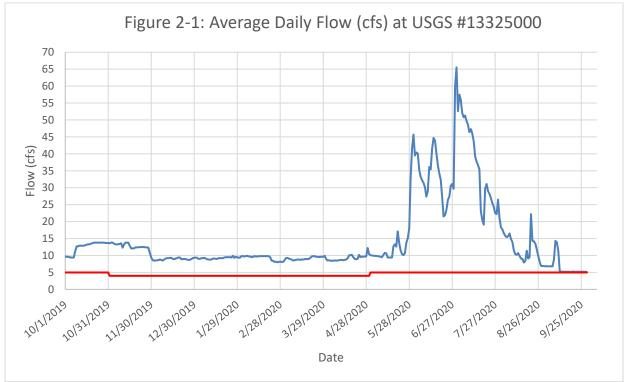


Figure 2-1: Average Daily Flow (cfs)

¹ The Gage and associated communications system are located on the East Fork of the Wallowa River on a parcel of property owned by PacifiCorp and designated by Wallowa County, Oregon, as tax lot number 03S4500009900.

2.1.2 Ramping

In accordance with Article 406 Ramping Rates and Condition 1(c) of Appendix A of the Wallowa Falls License PacifiCorp filed the Wallowa Falls Ramping Study Report and Down-Ramping Plan with the Commission on April 3, 2018. As discussed in the Study Report, as well as the OCMP, due to the lack of storage capacity, the Project is operated in run-of river mode and generation is subject to seasonal river flows.² All increases in generation, will comply with the Standard Operating Procedure (Down-Ramping Plan) for ramping. Improvements in automation and communication infrastructure at the Project have allowed the PLC to control unit generation based on real-time forebay level indication and streamflow in the bypassed reach. This is a much more efficient way to run the generating unit than was historically possible and also has the added benefit of holding a steadier river stage in the bypassed reach of the East Fork Wallowa River. The PLC also receives real-time data from the USGS compliance gage and is programmed to alarm locally at the plant as well as to the Hydro Control Center, in Ariel, Washington, if there is a drop in minimum flows. For example, when a rainstorm occurs and forebay indication shows a rise in inflows the PLC can ramp the unit up at 300 kW/hr. to utilize the increased inflows for generation while holding the bypassed reach at a more steady stage. PacifiCorp's water right of 16 cfs is the maximum used for generation. Therefore, any inflow in excess of 16 cfs will always spill over the dam.

In 2020 all generation changes were made in compliance with the Down-Ramping Plan, that is to say the automated Programmed Logic Control (PLC) made all generation increases in steps of 300 kW/h or less. The following unplanned and approved emergency outages occurred during the October 1, 2019 through September 30, 2020 timeframe.

September 6, 2020

The generating unit experienced a trip on September 6, increasing the water levels in the East Fork Wallowa River. Before bringing the unit back online on September 9, a redd survey was performed in order to assess if redds had been constructed during the higher than normal flows on the extreme stream margin. The September 9 survey found no redds in areas that could be susceptible to desiccation if the unit was brought back online, and as such the generating unit was turned on and stepped up. All prescribed ramp rates were followed during unit start-up.

² Run of river mode of operation refers to a hydroelectric project that has little or no water (energy) storage, is subject to seasonal river flows for generation and is therefore an intermittent energy source. This is in contrast to conventional hydropower which uses reservoirs to regulate water for flood control and dispatchable electrical power.

At a run of river project there is little or no storage, therefore when generation is held at a steady state, changes to river stage in the bypassed reach are entirely the result of natural increases or decreases in inflow to the project. In contrast, at a conventional hydropower project, when generation is held at a steady state, natural increases in inflow can be absorbed (stored) in the project reservoir or natural decreases in inflow can be withdrawn from the project reservoir, allowing the downstream river stage to be maintained in steady state.

October 13, 2020

Although the following ramping event occurred in water year 2021, for fluidity of reporting it is being included in this annual report. As requested, and approved by the Agencies, on October 13, 2020 PacifiCorp repeated the hydraulic evaluation of the newly commissioned tailrace barrier. This involved reviewing hydraulic performance at multiple flow rates, which required changes in generation that resulted in ramping (increasing flow) in the bypassed reach for the purposes of the evaluation. Flows in the bypass reach were increased from approximately 7.4 cfs to 13.1 cfs and back down to 7.4 cfs for the evaluation. Prior to October 13, 2020, PacifiCorp's contract biologist completed a redd survey on October 2, 2020 and reported that there were no new redds constructed between September 25, 2020 and October 2, 2020.

3.0 Forebay Flushing

PacifiCorp successfully flushed the Project forebay for 72 hours commencing at 10:00 AM on June 15 and completing at 10:00 AM on June 18, 2020. The use of both the low-level outlet pipe and a 20-inch siphon pipe to pass all natural inflow, allowed the forebay to be drained and sediment to be evacuated downstream. Prior to the flush PacifiCorp notified agency stakeholders, via e-mail June 11, 2020 of the planned flushing event. Agency stakeholders declined the offer of a per-flush coordination call.

Prior to the flushing event In-Situ datasondes were deployed in the East Fork Wallowa River upstream of the inlet to the Project forebay and downstream of the Project dam at the USGS gage site. The upper datasonde (background) malfunctioned for unknown reasons and the data recorded was clearly not accurate. The background turbidity was way in excess of downstream turbidity throughout the monitoring period even before flushing started. There was no rain event or spike in flows to explain this and it has to be assumed that these were not accurate readings and they were therefore not reported. Visual inspection of the East Fork Wallowa River immediately following forebay flushing found no distressed or dead fish. A Forebay Flushing Report was filed with the Commission and the Oregon Department of Environmental Quality August 28, 2019 and is included as Appendix A to this report.

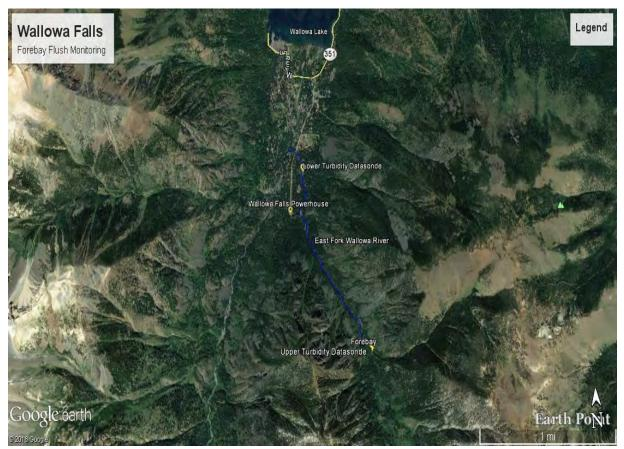


Figure 3.0. Location of Wallowa Falls forebay flush monitoring datasondes in 2020.

4.0 Fish Salvage Events

Article 411 of the license calls for a Fish Salvage Plan to be developed within six months of license issuance, PacifiCorp developed the Fish Salvage Plan (PacifiCorp 2017b) in consultation with the agencies and filed it with the Commission April 14, 2017. The plan is implemented during all tailrace dewatering events, as well as immediately after installation of the temporary tailrace barrier, until the permanent tailrace barrier, required by license Article 409 and Appendix A, Condition 2(a), is installed and operational. The 2020 Fish Salvage and Temporary Tailrace Barrier Report is included as Appendix B to this report.

5.0 Bull Trout Monitoring and Protection Measures

Article 412 of the license mandates that annually, by March 31, PacifiCorp file a report with the Commission that documents the prior year's bull trout redd monitoring results as required by

Appendix C, condition 4(a), of the license, as well as, any bull trout monitoring and protection measures completed during the previous year. At a minimum, the report must include:

- 1) The results of the fish handling and injury monitoring from removal for in-water construction required by Appendix C, condition 2(g) and (h);
- The results of the bull trout construction monitoring required by Appendix C, condition 3(a)xi; and
- 3) The results of the bull trout redd monitoring required by Appendix C, condition 4(a).

The results of fish handled for work-site isolation for in-water construction on the Wallowa Falls Hydroelectric Project in 2020, are included in Appendix C. Per license Article 412 and Appendix C, condition 4(a), the results of bull trout redd monitoring for calendar year 2020 are included as Appendix C to this report.

6.0 Noxious Weed Control

Article 415 and Appendix B, condition 6 of the Commission license requires that PacifiCorp file a noxious weed control plan with the Commission within six (6) months of license issuance, PacifiCorp developed the Noxious Weed Control Plan (NWCP [PacifiCorp 2017c]) in consultation with the agencies and filed it with the Commission June 5, 2017. As provided for in Section 3.5 of the NWCP, the 2020 Noxious Weed Control Plan Annual Report is included as Appendix D to this report.

7.0 Deviations and Unanticipated Events

June 3, 2020 Effluent Discharge to the West Fork Wallowa River

Commissioning of the north tailrace channel began by raising the Wallowa Falls penstock head gate at approximately 8:30 AM on June 3, 2020. Water was observed discharging from the powerhouse at approximately 8:45 AM. From the powerhouse water is conveyed through the new tailrace (north) channel to the West Fork Wallowa River.

The lower portion of the tailrace channel, before it enters the West Fork Wallowa River, crosses Oregon State Parks property. There is an occupied Oregon State Parks ranger cabin adjacent to the lower portion of the tailrace channel. The ranger cabin is connected to the City of Joseph's sewer system and waste-water treatment facility via a pumped sewer line to the main sewer pipe up at the state highway. The cabin has a 1,000-gallon sewage holding tank that flows into a pump vault

and from there waste is pumped up hill towards Oregon State Park's Little Alps Day-Use Area and then out to the main sewer line at the highway.

At approximately 9:30 AM, PacifiCorp's contracted environmental inspector, who was located at the end of the tailrace channel, heard the sewer holding tank overfill alarm sound. The inspector made immediate notification to staff at the dam to close the headgate. The headgate was immediately closed, but it takes approximately one hour and forty-five minutes for water to completely drain from the water conveyance system and stop flowing through the tailrace channel. Water and sewage effluent was observed discharging from the concrete manhole cover on the sewage pump vault. The holding tank is capped and there were no sewage or solids discharges directly from the holding tank itself. Some water and sewage ran overland towards and into the West Fork Wallowa River. Onsite erosion control materials were used to try and slow and redirect flow away from the river. The tailrace was completely dewatered, and all water and sewage stopped flowing at approximately 11:40 AM. Photos are provided below.

The following corrective actions were taken.

Onsite PacifiCorp personnel notified Oregon State Parks, who immediately closed the Little Alps Day-Use restrooms, which are immediately upstream of the ranger cabin on the sewer system. The Joseph Water and Sewer district was also notified and came onsite.

Weekly Brothers, Inc., onsite for the tailrace commissioning, determined that a T off of the ranger cabin sewer line crossed under the tailrace channel to an abandoned cabin just upstream of the ranger cabin. Hand excavation in the bottom of the tailrace channel indicated that this abandoned PVC sewer pipe was broken and providing a direct hydraulic conduit to the ranger cabin sewer system. The abandoned line was cut a permanently capped, removing any hydraulic connection to the ranger cabin's sewer system.

A pump truck was deployed to the site on the afternoon of June 3, 2020 to pump and clean the sewage holding tank. An electrician was also called out to inspect the sewage pump and verify that it was not damaged and was in good working order.

One Call Restoration out of La Grande, Oregon was called to the site on the afternoon of June 3, 2020. They cleaned and disinfected the interior of the ranger cabin and pressure washed and disinfected all contaminated impervious surfaces (patio, house, drive) outside. A disinfectant was also applied to the impacted lawn area. Lime was spread on impacted soil areas on June 4, 2020. After several days lime and topsoils were raked up and disposed of as solid waste.

A visual inspection at the head of Wallowa Lake in the early evening of June 3, 2020 gave no indication of any distressed or dead fish.

The event was reported to Oregon Emergency Response System at 10:23AM (OERS #2020-1357) and the National Response Center at 10:30AM (#127-8757). PacifiCorp staff had follow-up

discussions with both ODEQ and the Environmental Protection Agency. In addition, email notification of the event was sent to DEQ, ODFW, USFWS, USFS and Oregon Water Resources Department (OWRD) and the Commission.



Photo 1: Active Discharge



Photo 2: Active discharge and waddle placement to slow runoff into river



Photo 3: Septic holding tank pump vault cover: source of discharge

Annual Operational Compliance Report Wallowa Falls Hydroelectric Project FERC No. P-308 December 2020



Photo 4: Discharge has stopped (June 3, 2020 at 11:47 AM)

June 23, 2020 West Fork Wallowa River Potential Stranding Issue

On June 23, 2020 PacifiCorp sent email notification to ODFW, ODEQ, USFWS and the USFS of a potential fish stranding concern in the West Fork Wallowa River downstream of the newly commissioned north tailrace channel and fish passage barrier. Immediately downstream of the new tailrace outlet a side channel on the right bank of the West Fork Wallowa River that is at risk of becoming dewatered if the project head gate closes when the West Fork is at base flow. To address this issue, PacifiCorp immediately instituted a fish salvage procedure for the side channel habit. For all planned and unplanned unit outages that shut the head gate, the West Fork side channel immediately downstream of the tailrace outlet will be electrofished and salvaged. As approved by ODFW and USFWS, PacifiCorp implemented an Emergency Action Plan in the side channel during the 2020 spawning season. The implementation of this plan is discussed in Appendix B, Fish Salvage and Temporary Tailrace Barrier Report.

PacifiCorp is evaluating long term engineering solutions that could remove the stranding risk in the West Fork Wallowa River side channel habitat immediately downstream of the tailrace outlet. PacifiCorp plans to have a conceptual engineering design for a long-term solution to prevent potential fish stranding in the side-channel in the fourth quarter of 2020. The conceptual plan will Annual Operational Compliance Report

be shared with the Agencies as well as the U.S. Army Corps of Engineers and Oregon Department of State Lands for design feedback and direction related to required consultation and permitting. It is PacifiCorp's intent to have a permanent solution designed, permitted and constructed before the 2021 spawn. If that is not possible due to permitting or consultation timelines, PacifiCorp will seek Agency approval to use the same barrier net and diversion system used in 2020 for the 2021 bull trout and kokanee spawn.

8.0 Implementation Projects

In calendar year 2020, the tailrace reroute project was completed and commissioned in June per the schedule provided in the final Permanent Tailrace Barrier Plan dated February 2019. New interpretive signage at the forebay was also installed as prescribed in the Recreation, Visual and Aesthetic Management Plan³.

Table 1 provides a summary of work completed in 2020. Photos are provided in Appendix E.

Requirement	2019 Action	Photo Reference
Recreation, Visual and	The new interpretive sign	Photos 1-3
Aesthetic Management Plan	panels were installed at the	
	forebay.	
FERC License, Appendix A –	Phase 2 – The northern	Photos 3-7
Condition 2(a)	tailrace channel and fish	
	barrier at the tailrace	
	confluence with the West Fork	
	Wallowa River was	
	commissioned.	
	The southern tailrace channel	
	was decommissioned and	
	seeded.	

 Table 1 – 2020 Implementation Projects

³ Per FERC License, Appendix B – 4(e) Condition 7(A) PacifiCorp has installed the hardware and developed the sign panels for the new Wallowa Lake trailhead sign. However, the sign panels have not been fabricated or installed due to waiting for USFS review and approval of panel design and content. The other measures in the Recreation, Visual and Aesthetic Management Plan for 2020 (trail directional signs and trail drainage improvements) have been pushed out to 2021 due to the ongoing COVID-19 pandemic.

9.0 References

Federal Energy Regulatory Commission (FERC). 2017. PacifiCorp Wallowa Falls Hydroelectric License (FERC) Project No. 308. Issued January 5, 2017.

Meridian Environmental, Inc. 2018. Wetlands and Waters of the State Site Restoration Plan. Wallowa Falls Hydroelectric Project FERC Project No. P-308 Intake Modification and Tailrace Reroute Project Areas. Seattle, Washington.

PacifiCorp. 2017a. Operational Compliance Monitoring Plan. Wallowa Falls Hydroelectric Project FERC Project No. P-308. Portland, Oregon.

PacifiCorp. 2017b. Noxious Weed Control Plan. Wallowa Falls Hydroelectric Project FERC Project No. P-308. Portland, Oregon.

PacifiCorp. 2017c. Fish Salvage Plan. Wallowa Falls Hydroelectric Project FERC Project No. P-308. Portland, Oregon.

PacifiCorp. 2018. Wallowa Falls Ramping Study Report and Down-Ramping Plan. Wallowa Falls Hydroelectric Project FERC Project No. P-308. Portland, Oregon.

Appendix A

2020 Wallowa Falls Forebay Flushing Report



Electronically filed August 21, 2020

Ms. Kimberly D. Bose, Secretary	Mr. John Dadoly
Federal Energy Regulatory Commission	Oregon Department of Environmental Quality
888 First Street, NE	700 SE Emigrant Ave – Suite 330
Washington, DC 20426	Pendleton, OR 97801

Subject: Wallowa Falls Hydroelectric Project (FERC No. P-308) 2020 Forebay Flushing Report

Dear Addressee:

The Federal Energy Regulatory Commission (Commission) issued a new operating license for the Wallowa Falls Hydroelectric Project (Project) January 5, 2017. Annual flushing of the Project forebay is permitted under Appendix A, Condition 5 of the license. On August 2, 2017 the Commission issued an Order Modifying and Approving the Turbidity Monitoring Plan for Forebay Flushing under Appendix B, Condition 10 of the Project license. This letter report satisfies the annual reporting requirement for forebay flushing.

PacifiCorp flushed the forebay for 72 hours commencing at 10:00 AM on June 15 and completing at 10:00 AM on June 18, 2020. Prior to the flush, PacifiCorp notified agency stakeholders¹ via e-mail on June 11, 2020 of the planned flushing event. Agency stakeholders declined the offer of a pre-flush coordination conference call.

The final Turbidity Monitoring Plan for Forebay Flushing, dated June 2, 2017, requires that natural inflow to the Project be greater than or equal to 15 cubic feet per second (cfs) for flushing to occur. The flow in the lower bypassed reach of East Fork Wallowa River, as measured at the U.S. Geological Survey (USGS) #13325000, at 8:00 AM June 15, 2020, was 36.6 cfs. Bypassed reach flows remained greater than 35 cfs for the duration of the 72 hour flushing event.

For forebay flushing the following general sequence of events occurred:

June 13, 2020: PacifiCorp's contract biologist mobilized to site and deployed In-Situ datasondes in the East Fork Wallowa River upstream of the inlet to the Project forebay and downstream of the Project dam at the USGS gage site. A graph and hourly turbidity data recorded at the lower monitoring site for the period of June 13, 2020 through June 29, 2020 are provided in Attachment 1 to this letter report.

¹ Oregon Department of Environmental Quality, Oregon Department of Fish and Wildlife, U.S. Fish and Wildlife Service and U.S. Forest Service.

Kimberly D. Bose – FERC Wallowa Falls - Forebay Flushing Report August 21, 2020 Page 2

The upper datasonde (background) malfunctioned for unknown reasons and the data recorded is clearly not accurate. The background turbidity was way in excess of downstream turbidity throughout the monitoring period even before the flushing started. There was no rain event or spike in flows to explain this and it has to be assumed that these are not accurate readings and they are therefore not being reported.

June 15, 2020

- PacifiCorp personnel mobilized to the Project forebay, shut down the generating unit initiated penstock head gate closure.
- Personnel waited for the penstock to drain and then closed the penstock isolation valve downstream of the steel wye and opened the bypass valve on the upstream side of the wye.

The penstock wye with knife gate valves (penstock isolation and bypass valves) was installed during the intake rebuild project of 2019 to allow more water to be bypassed through the dam during annual forebay flushing (Figure 1).

- PacifiCorp's contract biologist conducted a fish salvage of the Project tailrace per the final Fish Salvage plan dated May 2, 2017.
- Personnel re-opened the penstock head gate and the slide gate on the 16-inch low level outlet pipe to initiate forebay draining and flushing.
- Once the forebay was drained, personnel used trash pumps with a suction hose to mobilize sediment into the water flowing through the center of the forebay and discharging to the bypass reach.

Kimberly D. Bose – FERC Wallowa Falls - Forebay Flushing Report August 21, 2020 Page 3




Figure 1: penstock wye with knife gate valves

June 18, 2020

- The forebay flush was completed and the low level outlet slide gate, penstock head gate and penstock bypass valve were closed.
- The penstock isolation valve was opened and the penstock head gate was opened to re-water the penstock for generation.
- Generation was resumed.

June 20, 2020

• In-Situ datasondes were removed from the East Fork Wallowa River upstream and downstream locations.

With the use of both the low level outlet pipe and the penstock with the wye installed in 2019, we were able to drain the Project forebay and successfully mobilize accumulated sediment into the East Fork Wallowa River below the Project dam (see Attachment 1: Photos).

Throughout the flushing period hourly turbidity was recorded at the downstream monitoring site (see Attachment 2: Turbidity Data).

Kimberly D. Bose – FERC Wallowa Falls - Forebay Flushing Report August 21, 2020 Page 4

This letter report and its attachments are being filed electronically. If you have any questions please contact Briana Weatherly at 503-819-2281 or Briana.weatherly@pacificorp.com.

Sincerely,

Mark Sturtevant Digitally signed by Mark Sturtevant Date: 2020.08.20 10:16:42 -07'00'

Mark A. Sturtevant Vice President, Renewable Resources

MAS: BW: km

Encl:	Letter – Public
	Attachment 1 – Wallowa Falls 2020 Forebay Flush Photos - Public
	Attachment 2 – Wallowa Falls 2020 Forebay Flush Turbidity Data - Public

eFile:	Kimberly D. Bose, Secretary	eMail: John Dadoly, ODEQ
	Via eLibrary at <u>www.ferc.gov</u>	DADOLY.John@deq.state.or.us
Cc:	Gretchen Sausen, USFWS	Cc: Adrian Cuzick, USDA- FS
Cc:	Elizabeth A. O. Moats, ODFW	

Attachment 1 – Wallowa Falls Forebay Flush Turbidity Data

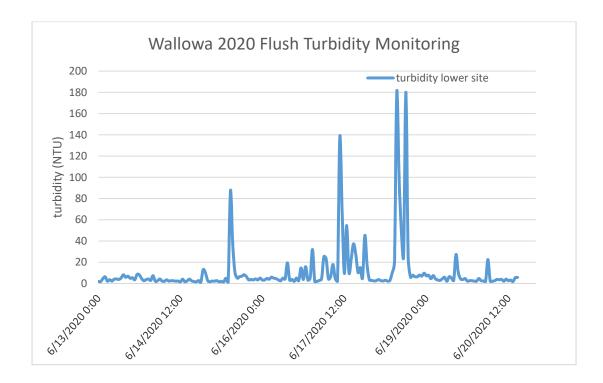


Table 1 – Wallowa Falls 2020 Forebay Flush: Turbidity Data in East Fork Wallowa River *The gray shaded portion of the table represents data recorded during the 72 hour active flush period.

Date	Time	Turbidity Lower Site
6/13/2020	0:00	1.904
6/13/2020	1:00	1.793
6/13/2020	2:00	4.511
6/13/2020	3:00	6.297
6/13/2020	4:00	2.188
6/13/2020	5:00	3.574
6/13/2020	6:00	2.271
6/13/2020	7:00	4.116
6/13/2020	8:00	4.244
6/13/2020	9:00	3.793
6/13/2020	10:00	5.155
6/13/2020	11:00	8.18
6/13/2020	12:00	5.865
6/13/2020	13:00	6.841
6/13/2020	14:00	4.878
6/13/2020	15:00	5.427
6/13/2020	16:00	3.508
6/13/2020	17:00	8.456
6/13/2020	18:00	8.16
6/13/2020	19:00	4.677
6/13/2020	20:00	2.601
6/13/2020	21:00	3.649
6/13/2020	22:00	4.217
6/13/2020	23:00	2.891
6/14/2020	0:00	7.36
6/14/2020	1:00	2.208

Date	Time	Turbidity Lower Site
6/14/2020	2:00	2.526
6/14/2020	3:00	4.229
6/14/2020	4:00	2.312
6/14/2020	5:00	2.071
6/14/2020	6:00	3.417
6/14/2020	7:00	2.226
6/14/2020	8:00	2.647
6/14/2020	9:00	2.526
6/14/2020	10:00	2.203
6/14/2020	11:00	2.352
6/14/2020	12:00	1.556
6/14/2020	13:00	4.032
6/14/2020	14:00	1.581
6/14/2020	15:00	2.502
6/14/2020	16:00	4.078
6/14/2020	17:00	2.441
6/14/2020	18:00	1.838
6/14/2020	19:00	1.515
6/14/2020	20:00	2.733
6/14/2020	21:00	1.266
6/14/2020	22:00	12.878
6/14/2020	23:00	10.288
6/15/2020	0:00	2.712
6/15/2020	1:00	1.646
6/15/2020	2:00	2.281
6/15/2020	3:00	2.171
6/15/2020	4:00	2.666
6/15/2020	5:00	1.626

Date	Time	Turbidity Lower Site
6/15/2020	6:00	2.006
6/15/2020	7:00	1.375
6/15/2020	8:00	4.902
6/15/2020	9:00	1.559
6/15/2020	10:00	87.4
6/15/2020	11:00	37.33
6/15/2020	12:00	9.981
6/15/2020	13:00	5.041
6/15/2020	14:00	6.401
6/15/2020	15:00	6.862
6/15/2020	16:00	8.254
6/15/2020	17:00	6.516
6/15/2020	18:00	3.383
6/15/2020	19:00	3.82
6/15/2020	20:00	3.31
6/15/2020	21:00	4.313
6/15/2020	22:00	3.334
6/15/2020	23:00	5.06
6/16/2020	0:00	3.274
6/16/2020	1:00	3.256
6/16/2020	2:00	4.757
6/16/2020	3:00	3.988
6/16/2020	4:00	5.931
6/16/2020	5:00	4.98
6/16/2020	6:00	4.62
6/16/2020	7:00	3.481
6/16/2020	8:00	2.512
6/16/2020	9:00	5.027

Date	Time	Turbidity Lower Site
6/16/2020	10:00	4.291
6/16/2020	11:00	19.455
6/16/2020	12:00	3.126
6/16/2020	13:00	3.838
6/16/2020	14:00	2.041
6/16/2020	15:00	5.119
6/16/2020	16:00	2.815
6/16/2020	17:00	14.61
6/16/2020	18:00	3.726
6/16/2020	19:00	15.85
6/16/2020	20:00	3.127
6/16/2020	21:00	5.096
6/16/2020	22:00	31.973
6/16/2020	23:00	2.027
6/17/2020	0:00	2.007
6/17/2020	1:00	2.889
6/17/2020	2:00	4.183
6/17/2020	3:00	25.155
6/17/2020	4:00	23.31
6/17/2020	5:00	4.387
6/17/2020	6:00	6.301
6/17/2020	7:00	17.869
6/17/2020	8:00	4.366
6/17/2020	9:00	2.328
6/17/2020	10:00	137.906
6/17/2020	11:00	69.689
6/17/2020	12:00	9.47
6/17/2020	13:00	54.526

Date	Time	Turbidity Lower Site
6/17/2020	14:00	10.41
6/17/2020	15:00	22.888
6/17/2020	16:00	37.276
6/17/2020	17:00	27.623
6/17/2020	18:00	10.474
6/17/2020	19:00	14.943
6/17/2020	20:00	5.499
6/17/2020	21:00	45.284
6/17/2020	22:00	16.917
6/17/2020	23:00	3.411
6/18/2020	0:00	2.986
6/18/2020	1:00	2.367
6/18/2020	2:00	2.686
6/18/2020	3:00	3.659
6/18/2020	4:00	2.712
6/18/2020	5:00	2.372
6/18/2020	6:00	3.105
6/18/2020	7:00	2.201
6/18/2020	8:00	2.903
6/18/2020	9:00	10.127
6/18/2020	10:00	19.412
6/18/2020	11:00	180.079
6/18/2020	12:00	101.428
6/18/2020	13:00	50.241
6/18/2020	14:00	26.143
6/18/2020	15:00	180.095
6/18/2020	16:00	24.84
6/18/2020	17:00	6.06

Date	Time	Turbidity Lower Site
6/18/2020	18:00	7.783
6/18/2020	19:00	6.352
6/18/2020	20:00	6.329
6/18/2020	21:00	7.945
6/18/2020	22:00	6.924
6/18/2020	23:00	9.702
6/18/2020	0:00	7.229
6/19/2020	1:00	7.782
6/19/2020	2:00	4.507
6/19/2020	3:00	7.448
6/19/2020	4:00	4.346
6/19/2020	5:00	3.295
6/19/2020	6:00	2.932
6/19/2020	7:00	4.436
6/19/2020	8:00	5.858
6/19/2020	9:00	2.123
6/19/2020	10:00	6.333
6/19/2020	11:00	5.213
6/19/2020	12:00	2.904
6/19/2020	13:00	27.298
6/19/2020	14:00	10.269
6/19/2020	15:00	4.342
6/19/2020	16:00	3.785
6/19/2020	17:00	4.618
6/19/2020	18:00	2.22
6/19/2020	19:00	2.67
6/19/2020	20:00	2.655
6/19/2020	21:00	2.27

Date	Time	Turbidity Lower Site
6/19/2020	22:00	2.129
6/19/2020	23:00	4.72
6/19/2020	0:00	2.64
6/20/2020	1:00	2.374
6/20/2020	2:00	2.169
6/20/2020	3:00	22.546
6/20/2020	4:00	2.32
6/20/2020	5:00	2.172
6/20/2020	6:00	2.627
6/20/2020	7:00	3.869
6/20/2020	8:00	3.506
6/20/2020	9:00	3.878
6/20/2020	10:00	2.16
6/20/2020	11:00	4.078
6/20/2020	12:00	2.605
6/20/2020	13:00	3.237
6/20/2020	14:00	1.836
6/20/2020	15:00	5.369
6/20/2020	16:00	5.666

Attachment 2 – Wallowa Falls Forebay Flush Photos



Photo 1 – Wallowa Falls Forebay: full pool on June 15, 2020 prior to flush



Photo 2: Wallowa Falls Forebay - drained for flushing on June 15, 2020



Photo 3 –Wallowa Falls Forebay – some sediment cutting along edges during draining on June 15, 2020

Appendix B

2020 Fish Salvage & Temporary Tailrace Barrier Report



Fish Salvage & Temporary Fish Barrier Report for the Wallowa Falls Hydroelectric Project Tailrace

(FERC No. P-308)

November 15, 2020



Prepared by: Jeremiah Doyle PacifiCorp 825 NE Multnomah Street Portland, OR 97232

Table of Contents

1.0	INTRODUCTION	3
2.0	STUDY AREA	4
3.0	METHODS	5
4.0	RESULTS	9
5.0	CITATIONS	9
APPENDIX A10		
APPENDIX B13		

1.0 INTRODUCTION

The Federal Energy Regulatory Commission (FERC) issued a new operating license for the Wallowa Falls Hydroelectric Project (Project) on January 5, 2017. Elements of the new license address fishery resources within the Project area, specifically as they pertain to the Project tailrace. **Article 411** of the license calls for a *Fish Salvage Plan* to be developed within six months of license issuance, "the licensee must file for Commission approval a fish salvage plan that describes its proposed procedures for capturing, handling, and relocating any fish trapped in the tailrace channel during planned or unplanned unit outage events that dewater the tailrace channel. The fish salvage plan must be implemented each year following license issuance until the permanent tailrace barrier required by Appendix A condition 2(a) and Article 409 is installed and operating. In addition to the handling procedures specified by Appendix C, condition 2, the plan must include the following provisions: (1) Salvaging of fish from the tailrace channel within two hours of the installation of any temporary fish passage barrier required by Appendix A, condition 2(b); and (2) Salvaging of fish from the tailrace channel prior to complete dewatering of the tailrace channel due to a planned or unplanned outage event."

With the bringing online of the permanent tailrace fish barrier in June 2020, it was anticipated that construction of temporary tailrace fish barriers and tailrace fish salvages would no longer be necessary. The unexpected identification of a small side-channel of the West Fork Wallowa River immediately downstream of the tailrace discharge plume made it necessary for this Plan to once again be implemented in 2020.

It was identified that this small side-channel would lose connectivity with the main channel of the West Fork Wallowa River as the main channel receded to base flow, at which time the total flow into the side-channel would be provided by the Project tailrace channel discharge. The concern was then raised that if the Project unit tripped and the tailrace dewatered, the small side-channel would also then dewater. An Emergency Action Plan was developed to identify measures to limit risk to aquatic species in the vicinity of the side-channel should the unit trip and tailrace dewater (Appendix A). The Action Plan was approved by stakeholders on August 17 and implemented on August 23 (Appendix A).

Though no empirical fishery data existed for the small West Fork Wallowa River side-channel, it was assumed that resident and migratory fish species encountered at other locations in close proximity to also currently inhabit the channel at varying densities, depending on time of year. Fish species encountered within other locations near to the side-channel and assumed to also reside within the side-channel consist of rainbow trout (*Oncorhynchus mykiss*), bull trout (*Salvelinus confluentus*), brook trout (*Salvelinus fontinalis*), mountain whitefish (*Prosopium williamsoni*), kokanee (*Oncorhynchus nerka*), and *cottid ssp*.

This Report and the information contained therein fulfill Plan implementation reporting requirements of Article 411 of the FERC license as well as actions necessary to protect and preserve fishery resources within the Project area.

2.0 STUDY AREA

The Project is located on the East Fork Wallowa River approximately 11 miles (17 kilometers) outside of the City of Joseph in Northeastern Oregon. The Project (Figure 1) reservoir/forebay lies over 5,200 feet (1,600 meters) above mean sea level (msl) and is approximately 0.2 surface acres (0.08 ha) in size and averages 5 feet (1.5 m) deep. Because the Project operates as run of river, there is no measurable storage. Though no measurable storage is present in the forebay, habitat in this area is lacustrine, and given the shallow water depth no thermal stratification is present. Substrate in the forebay consists of deposited silt, sand, and other glacial fines.

Water diverted at the forebay travels through the flow line and penstock to the generating turbine in the Project powerhouse. Water exits the turbine and is discharged into an approximately 985-foot (300 m) long tailrace discharge channel that empties into the West Fork Wallowa River. This channel has an average wetted-width of 10 feet (3.1 m) and an average depth of one foot (0.3 m). The habitat type within the tailrace channel is dominated by high gradient riffle with very few pools.

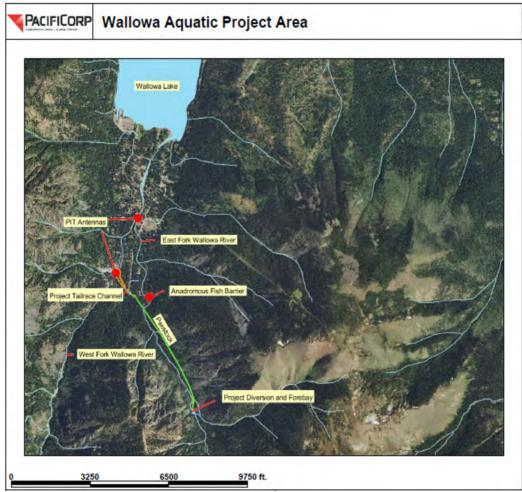


Figure 1 Wallowa Falls Hydroelectric Project.

3.0 METHODS

Onsite observations indicate when the unit trips and the headgate closes it takes approximately 90 minutes for the entire tailrace channel to drain completely of water. Conversely, if the unit trips and the headgate does not close a constant flow of approximately 3 cubic feet per second (cfs) is supplied to the tailrace channel. Thus, a fish salvage event was only triggered if the unit trips along with a subsequent headgate closure. Unit trips that do not cause the headgate to close shall trigger no salvage response as the amount of water available within the tailrace channel during this scenario is sufficient for fish survival until the unit is brought back online and full flow once again commences. Fish salvages of the tailrace channel were only necessary January-May in 2020. After the permanent tailrace fish barrier was brought online and found to be operating within specifications in June, fish salvages if the tailrace dewatered were no longer required.

January – May, upon notification of a unit trip with corresponding headgate closure, regardless of time of day, a local on-call qualified biologist was immediately notified by an operator at Merwin Hydro Control and commenced with physically rescuing stranded fish from the tailrace channel. The local qualified biologist lives in close proximity to the Project so as to be on-site and walking the tailrace channel within 60 minutes of the unplanned unit trip. A Smith-Root LR-24 (or similar model) backpack electrofisher or long-handled dip net was utilized to capture stranded fish. If a backpack electrofisher was utilized, it was set to Direct Current (DC) and applied at the lowest voltage setting possible to still allow capture of stranded fish species. All electrofishing activities followed protocols as set forth in the National Marine Fisheries Service Backpack Electrofishing Guidelines (NMFS 2000). To remain compliant with stipulations contained within the USFWS issued Biological Opinion (BiOp) for the Wallowa Falls Hydroelectric Facility, PacifiCorp ensured that fish capture and removal operations were conducted by a qualified biologist, and that all staff participating in the operation had the necessary knowledge, skills, and abilities to ensure safe handling of fish. All planned unit outages with headgate closure occurred early in the morning to ensure the lowest possible water temperatures for safe fish handling.

In 2020, salvage activities due to a unit trip began in the fenced area immediately downstream of the turbine discharge and proceeded in a downstream manner until all areas of the tailrace were thoroughly fished. All captured fish were held in five gallon buckets or small coolers with aerators until liberation into the West Fork Wallowa River downstream of the Project tailrace confluence. Fish capture and removal operations took all appropriate steps to minimize the amount and duration of handling. The operations maintained captured fish in water to the maximum extent possible during seining/netting, handling, and transfer for release, to prevent and minimize stress.

Prior to liberation, all captured fish were quantified and measured to their caudal fork. Due to the presence and possible capture of Endangered Species Act listed bull trout in the Project area, recording of information following contact with said species complied with stipulations contained within the USFWS issued BiOp for this Project which states, "PacifiCorp shall document all bull trout encountered during work site isolation by submitting a fish handling and injury-occurrence report to the Service. The report shall include: 1) the name and address of the supervisory fish biologist; 2) methods used to isolate the work area and minimize disturbances to bull trout; 3) stream conditions before and following placement and removal of temporary barriers; 4) the means of fish removal; 5) approximate the number of fish removed by species and age class, the number of bull trout removed; 6) condition of all bull trout released; and 7) any incidence of observed

injury or mortality to bull trout. Specifically, for all bull trout captured, we ask that the fisheries biologist in charge of handling record the date and time, capture location, capture method used, length and weight of the specimen, condition (if abnormal), search for and record identification numbers from any tags that may be present, and provide the collector's name." This Report and information contained therein shall qualify also as the "fish handling and injury-occurrence report" as stipulated within the USFWS issued BiOp for the Project.

Also in 2020, as stipulated within the Introduction, a sandbag and block net barrier were constructed to serve as a temporary fish exclusionary device at the top, middle, and bottom end of the small West Fork Wallowa River side-channel located immediately downstream of the tailrace barrier discharge plume. The fish barrier at the upstream end, and middle of the side-channel utilized sandbags, stacked one on top the other for the entire width of the side-channel (Figure 2 and Figure 3). A barrier net was strung across the entire bottom end exit of the side-channel (Figure 4). The openings of this barrier net were 6.35 mm and the net was held in place by large sandbags placed end to end along the stream bottom and spanning the entire stream-width. Further specifics to the Emergency Action Plan concerning this side-channel can be found in Appendix A.



Figure 2. Photo of Wallowa Falls side-channel barrier on upstream end.



Figure 3. Photo of Wallowa Falls side-channel barrier of small channel halfway down the main side-channel.



Figure 4. Photo of Wallowa Falls side-channel barrier at the downstream end.

4.0 RESULTS

Fish Salvage

No unit trips with subsequent headgate closures occurred at the Wallowa Falls Project January – May, 2020 and as such no fish salvages were ever required. One fish salvage occurred on the Project during 2020, that of a salvage of the West Fork Wallowa River side-channel immediately downstream of the tailrace barrier discharge plume after fish barriers were installed on August 23, 2020. No fish were encountered or observed.

Temporary Fish Barrier

Per the Emergency Action Plan submitted to stakeholders on August 17, 2020, a temporary fish barrier was installed at the upstream and downstream end of the West Fork Wallowa River sidechannel immediately downstream of the Project tailrace barrier discharge plume on August 23, 2020. The tailrace fish barrier was visually inspected twice per week until taken out on November 15, 2020. At no time during weekly inspections was the barrier visually assessed to be ineffective in precluding fish from entering the side-channel (Appendix B).

5.0 CITATIONS

- National Marine Fisheries Service. 2000. National Marine Fisheries Service Backpack Electrofishing Guidelines.
- United States Fish and Wildlife Service. 2016. Biological Opinion for the Wallowa Falls Hydroelectric Project.

APPENDIX A

EMERGENCY ACTION PLAN – WF WALLOWA SIDE-CHANNEL TEMPORARY FISH BARRIERS

August 10, 2020

Emergency Action Plan: Wallowa Falls Temporary Fish Barriers to identified side-channel below Project Tailrace discharge

Background:

Upon completion of the newly realigned tailrace and permanent tailrace fish barrier at the Wallowa Falls Hydroelectric Project, a side-channel directly below the tailrace discharge outlet was identified as being susceptible to unplanned Project induced dewatering events. Under normal water years, the side-channel in question may lose connectivity to the main channel of the West Fork Wallowa River as it recedes to base flow, and may naturally go dry. With new construction recently completed, the Project tailrace now will provide some flow to the sidechannel

even at times of hydraulic loss of connectivity with the West Fork Wallowa River. Under this scenario, in the event of an unplanned unit trip with subsequent headgate closure at the Wallowa Falls Project, the side-channel could now unexpectedly dewater. Potential impacts of this possible event are exacerbated during the bull trout and kokanee spawn timeframe, as redds that may have been excavated earlier would then become desiccated.

Study Area:

The side-channel in question (stranding channel) is located immediately downstream of the Wallowa Falls Project tailrace discharge channel, and within the flood plain of the West Fork Wallowa River (see Figure A, Sketch of side-channel and approximate locations of tailrace discharge outlet and barrier placements: Location 1). It is approximately 79 meters (260 feet) long, with an average wetted-width of 3 meters (10 feet). Figure 1 shows Location 1 on the sketch, the top-end of the stranding side-channel looking downstream. The West Fork Wallowa River main channel is on the left, the tailrace discharge is in the middle and the side-channel is on the right. The photograph in Figure 1 was taken on August 8, 2020, during West Fork Wallowa River midsummer flows. Based on August 8 field observation, the West Fork main channel has recently further down-cut below the entrance of the stranding side-channel. As a result, the tailrace is now providing the majority of flow, approximately 3cfs, into the stranding channel. However, during the August 8 field visit, it was discovered that a small channel connecting the main thalwag of the West Fork to the stranding channel also exists (Figure A, location 2). The channel in Location 2 (Figure 2) is contributing very little flow (approximately 0.5-1 cfs) to the stranding channel.

Action:

To prohibit fish from entering the stranding side-channel immediately below the Project tailrace discharge outlet from the downstream side during the bull trout and kokanee spawn, a block net (barrier net) will be installed by August 24, 2020 to serve as a temporary fish exclusionary device (Figure A, Location 3). The barrier net will be laid across the entire bottom of the upstream side of the side channel (Figure 3). The openings of the barrier net will be 6.35 mm. The net will be held in place by large sandbags placed end to end along the stream bottom and spanning the entire stream-width. The net will span the entire wetted width of the side channel, rise above the water surface, and will be pinned to the stream bank on either side with rebar to hold it in place in the event of higher than anticipated flows. The barrier net will be visited on a bi-weekly basis to clean debris and assess it is functioning as intended.

To prohibit fish and tailrace discharge from accessing the stranding side-channel from the topend immediately below the weir (Figure 1), a diversion (using sandbags, bio-blocks, or similar) will be built. The planned construction method is a sandbag berm approximately 3 meters (10 feet) long and 0.75 meter (2.5 feet) high. The diversion will prohibit water flow and connection between the West Fork Wallowa River, and the stranding side-channel, while diverting water from the tailrace discharge to the main thalwag of the West Fork.

To prohibit fish and main West Fork channel water from entering the stranding side-channel at Location 2 (Figure 2), a diversion using sandbags will be built. The planned construction method is a sandbag berm approximately 1.5 meters (5 feet) long and 0.6 meter (2 feet) high. After the three side-channel temporary barriers are placed, all fish will be salvaged from the stranding side-channel and liberated to the main channel West Fork Wallowa River by means of electrofishing. All side-channel barriers will be dismantled and taken out of the river no earlier than November 15, 2020, after conclusion of the bull trout and kokanee spawn season.

APPENDIX B

TAILRACE BARRIER WEEKLY INSPECTION NOTES

Date	Observer	Comments			
8/23/2020	PacifiCorp staff	Weir completed and installed			
9/12/2020	Bioresources staff	Weir in place and working well.			
9/15/2020	Bioresources staff	Weir in place and working well.			
9/19/2020	Bioresources staff	Weir in place and working well.			
9/22/2020	Bioresources staff	Weir in place and working well.			
9/24/2020	Bioresources staff	Weir in place and working well.			
9/27/2020	Bioresources staff	Weir in place and working well.			
10/2/2020	Bioresources staff	Weir in place and working well.			
10/7/2020	Bioresources staff	Weir in place and working well.			
10/9/2020	Bioresources staff	Weir in place and working well.			
10/12/2020	Bioresources staff	Weir in place and working well.			
10/17/2020	Bioresources staff	Weir in place and working well.			
10/21/2020	Bioresources staff	Weir in place and working well.			
10/24/2020	Bioresources staff	Weir in place and working well.			
10/28/2020	Bioresources staff	Weir in place and working well.			
11/6/2020	Bioresources staff	Weir in place and working well.			
11/10/2020	Bioresources staff	Weir in place and working well.			
11/15/2020	Bioresources staff	Weir disassembled and taken out of tailrace channel.			

Appendix C

2020 Bull Trout Redd Monitoring Report



Bull Trout Redd Monitoring Report for the Wallowa Falls Hydroelectric Project



(FERC No. P-308)

photo courtesy of Kendrick Moholt

November 15, 2020 Prepared by: Jeremiah Doyle PacifiCorp 825 NE Multnomah Street Portland, OR 97232

Table of Contents

1.0	INTRODUCTION ERROR! BOOKMARK NOT DEFINED.3
2.0	STUDY AREA
3.0	METHODS
4.0	RESULTS
5.0	CITATIONS9
Арре	endix A10

1.0 INTRODUCTION

The United States Fish and Wildlife Service (USFWS) issued a new Biological Opinion (BiOp) for the Wallowa Falls Hydroelectric Project (Project) on October 14, 2016. Monitoring elements within the new BiOp specifically pertaining to Endangered Species Act (ESA) listed bull trout (*Salvelinus confluentus*) were triggered when the Federal Energy Regulatory Commission (FERC) issued a new operating license for the Project on January 7, 2017.

The USFWS listed five reasonable and prudent measures (RPM) to be undertaken in order to minimize incidental take of bull trout by Project operations. Elements within this Plan pertain specifically to RPM 4 which seeks to "*minimize the risk of adverse effects to bull trout from emergency shut-down and ramping*". Section 8.4 4(a) of the BiOp adds specific language and actions to be taken in order to achieve RPM 4.

Bull trout currently inhabit the East Fork Wallowa River (Study Area) at varying densities, depending on time of year. Past redd surveys of the Study Area have revealed bull trout actively constructing redds, while no bull trout redds have ever been observed within the neighboring West Fork.

This Report and the information contained therein fulfills reporting requirements per Section 8.4 4(a) of the USFWS issued BiOp as well as results pertinent to implementation of actions necessary to assess abundance and spatial distribution of bull trout redds within the East Fork Wallowa River.

2.0 STUDY AREA

The bypassed portion of the East Fork Wallowa River within and near the Project area is approximately 2,800 meters (m) long from the Project diversion dam to its confluence with the Wallowa River (Figure 1). Gradient in this reach is high, with the upper 1,600 m averaging 19 percent and the lower 1,200 m averaging 8.5 percent. Channel morphology within most of the upper reach is dominated mainly by steep bedrock, vertical waterfalls, and cascades over boulders; though the upper reaches are steep, the lower 800 m to the confluence with the Wallowa River has a shallower gradient, consisting of numerous riffles and pools. Over the course of its length, the bypassed East Fork Wallowa River drops approximately 365 m from the dam to the confluence with the Wallowa River. The upper and lower portions are divided by a 3.7 m vertical falls (Report cover photo), an impassible upstream migration fish barrier.

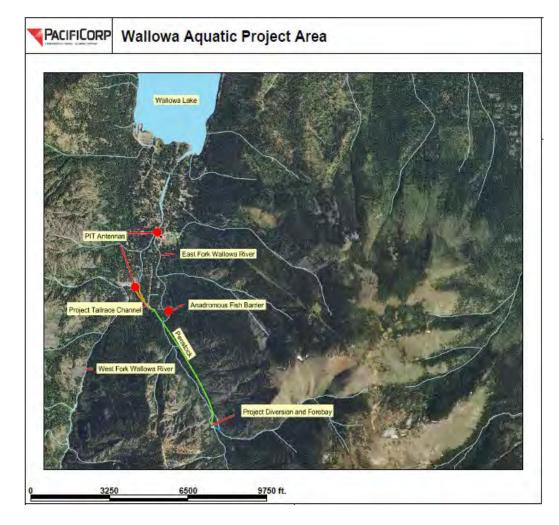


Figure 1. Wallowa Falls Hydroelectric Project.

3.0 METHODS

Section 8.4 4(a) of the BiOp states the following terms and conditions are necessary for the implementation of RPM 4, "Conduct bull trout redd monitoring in the East Fork Wallowa River (from the upstream falls to the confluence with the Wallowa River) on an annual basis for 10 years to monitor take. FERC/PacifiCorp shall meet with the Service at the end of the 10 year period to determine whether additional years of redd monitoring are necessary GPS and map redds and photo document redds during survey. Measure the size of a redd and its location. Document bull trout observed (<6 inches in length, < 12 inches in length, <14 inches in length, and > 14 inches in length, while conducting redd count and document if bull trout occupy the redd). Note if brook trout are spawning with bull trout. Document flows during annual redd counts and during a shutdown and ramping. Conduct this redd monitoring in mid-September and October. If an emergency shutdown and ramping occurs during the spawning season, the East Fork Wallowa River spawning area will be field visited for any new redds built near the water's edge that could be dewatered due to shut down and ramping. Notify the Service of both positive and negative findings".

Bull trout redd surveys of the lower portion of the East Fork Wallowa River began August 27, 2020 and continued weekly through October 23, 2020 for a total of ten redd surveys. During each survey the entire lower portion of the East Fork Wallowa River was walked by an experienced qualified biologist, from the confluence with the West Fork Wallowa River upstream 800 m to the migratory fish barrier. In order to standardize inherent observer error, the same experienced surveyor was utilized for all ten surveys in 2020.

All encountered bull trout redds were demarcated by handheld GPS, flagged for visual reference within the stream, measured, and photographed. During subsequent surveys, previously identified redds were revisited and assessed for visibility. Flagging was either marked Still Visible along with the survey date if redd could still be visually identified, or the flagging taken down if the redd was no longer visible. Time taken for redd to no longer remain visible within the stream was recorded in order to assess redd life. Though the Planning document called for only four redd surveys during the spawning period, this being the fourth year of study and redd life still being characterized, ten surveys were performed in order to gain an accurate understanding of visual redd persistence within this watershed. Average and minimum observed redd life will be utilized to adjust frequency of surveys moving forward. Flows during the survey period (Sep-Oct) remained relatively stable and measured between 9-20 cubic feet per second as measured at the United States Geological Survey gage.

All fish observed in the vicinity of identified redds were recorded to species if possible, as well as estimated for fork length.

4.0 RESULTS

Eleven bull trout redds were identified and marked by GPS during the ten redd surveys performed of the East Fork Wallowa River in 2020 (Figure 2). Seven of the bull trout redds were large and indicative of being constructed by large migratory-sized fish, while four were smaller and possibly indicative of being constructed from smaller resident-sized fish (Table 1). All redd observations in 2020 occurred between September 9 and September 25, with the peak of six counted on September 11. Nine of the eleven observed redds had bull trout either on, actively constructing or in very close proximity to, the redd. First observed in 2020, was the apparent partial superimposition of a previously dug redd, as redd #2 and redd #10 were constructed in the same location. Other and inter-species superimposition will continue to be monitored during future surveys. Pictures of all eleven identified bull trout redds are included in Appendix A. The redd count in 2020 is the highest observed on record, 2017-2020 (Figure 3).

Date	Survey Location	Redd #	Redd Dimension	Live bull trout				Survey	Redd location
				<6 in.	<12 in.	<14 in.	>14 in.	Conditions	same as year prior
8/27/2020	EFW, mouth to barrier	n/a	n/a	n/a	n/a	n/a	1	Sunny, calm	n/a
9/5/2020	EFW, mouth to barrier	n/a	n/a	n/a	1	n/a	1	Sunny, calm	n/a
9/9/2020	EFW, mouth to barrier	1	135cm x 50cm	n/a	n/a	n/a	2	Sunny, calm	Yes
9/9/2020	EFW, mouth to barrier	2	115cm x 45cm	n/a	n/a	n/a	3	Sunny, calm	n/a
9/11/2020	EFW, mouth to barrier	3	66cm x 36cm	n/a	1	n/a	n/a	Sunny, calm	n/a
9/11/2020	EFW, mouth to barrier	4	56cm x 28cm	n/a	2	n/a	n/a	Sunny, calm	n/a
9/11/2020	EFW, mouth to barrier	5	120cm x 70cm	n/a	n/a	n/a	1	Sunny, calm	n/a
9/11/2020	EFW, mouth to barrier	6	130cm x 60cm	n/a	n/a	n/a	1	Sunny, calm	n/a
9/11/2020	EFW, mouth to barrier	7	125cm x 50cm	n/a	n/a	n/a	n/a	Sunny, calm	n/a
9/11/2020	EFW, mouth to barrier	8	135cm x 65cm	n/a	n/a	n/a	1	Sunny, calm	n/a
9/18/2020	EFW, mouth to barrier	9	86cm x 40cm	1	n/a	n/a	n/a	Sunny, calm	n/a
9/18/2020	EFW, mouth to barrier	10	120cm x 65cm	n/a	n/a	n/a	2	Sunny, calm	n/a
9/25/2020	EFW, mouth to barrier	11	80cm x 40cm	n/a	n/a	n/a	n/a	Sunny, calm	n/a
10/2/2020	EFW, mouth to barrier	n/a	n/a	n/a	n/a	n/a	n/a	Sunny, calm	n/a
10/9/2020	EFW, mouth to barrier	n/a	n/a	n/a	n/a	n/a	n/a	Sunny, calm	n/a
10/16/2020	EFW, mouth to barrier	n/a	n/a	n/a	n/a	n/a	n/a	Overcast, calm	n/a
10/23/2020	EFW, mouth to barrier	n/a	n/a	n/a	n/a	n/a	n/a	Overcast, calm	n/a

 Table 1. East Fork Wallowa River bull trout redd data.

6

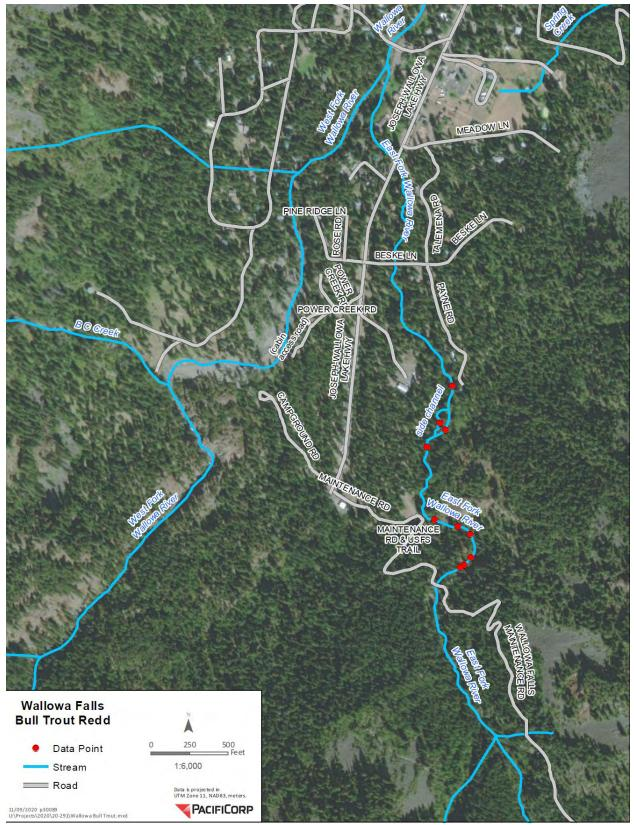


Figure 2. GPS marked locations (red dots, n=11) of bull trout redds within the East Fork Wallowa River

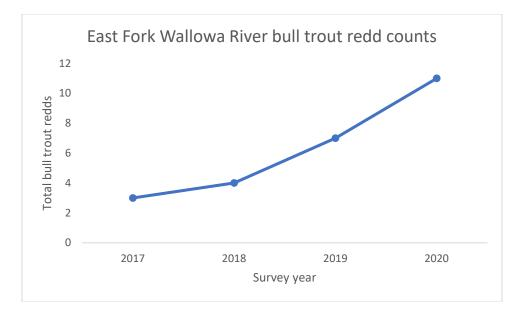


Figure 3. Bull trout redd counts by survey year (2017-2020).

All eleven bull trout redds were in the upper portion of available habitat below the barrier, with the uppermost redd~20 meters below the impassible falls. Redds in 2020 visually persisted for an average of 19 days, with the longest time a redd remained visible being 42 days, and the shortest 14 days. No brook trout were definitively observed during any 2020 East Wallowa River redd surveys.

The generating unit experienced a trip on September 6, increasing the water levels in the East Fork Wallowa River. Before bringing the unit back online on September 9, a redd survey was performed in order to assess if redds had been constructed during the higher than normal flows on the extreme stream margin. The September 9 survey found no redds in areas that could be susceptible to desiccation if the unit was brought back online, and as such the generating unit was turned on and stepped up. All prescribed ramp rates were followed during unit start-up.

This same process was partially repeated on October 13. The unit was ramped to varying generation levels to perform a hydraulic evaluation of the new tailrace barrier during the bull trout spawn timeframe. This evaluation was completed within an 8 hour window, and as such did not require a redd survey to be performed prior to the unit being fully ramped back up.

Other than the above two deviations, flows during the survey period remained stable and never deviated below the prescribed minimum instream flow as measured at the United States Geological Survey gage site.

Given length of redd persistence within the East Fork Wallowa observed for the first four seasons of these surveys (average time of 26 days, 2017-2020), in 2021 it is anticipated bull trout redd surveys will occur on a 10-day rotation during the months of October and September.

5.0 CITATIONS

- Oregon Department of Environmental Quality. 2016. 401 Water Quality Certification for the Wallowa Falls Hydroelectric Project.
- United States Fish and Wildlife Service. 2016. Biological Opinion for the Wallowa Falls Hydroelectric Project.

Appendix A

2020 Bull Trout Redd Photo Documentation



































Appendix D

2020 Noxious Weed Control Plan Annual Report

Botanical Report 2020

Wallowa Falls Hydroelectric Project

Special Status Plant and Noxious Weed Management



Prepared by: Bio-Resources, Inc. 306 NE 1st Street Enterprise, OR 97828 October 2020

BIO-RESOURCES, INC



Introduction

The Wallowa Falls Hydroelectric Project (Project) is located on the East Fork Wallowa River, approximately 11 miles outside of the City of Joseph in Northeastern Oregon. The Project impoundment/forebay lies over 1,600 meters above mean sea level. The Project operates as run-of-river; therefore, there is no measurable storage. Water is instead diverted from the forebay into a flow line and penstock to the generating turbine in the Project powerhouse. Water exits the turbine and flows into an approximately 300-meter-long tailrace channel that discharges into the West Fork Wallowa River. This channel has an average wetted width of 3.1 meters and an average depth of 0.3 meter. The bypassed portion of the East Fork Wallowa River within and near the Project boundary is approximately 2,800 meters long from the Project diversion dam to its confluence with the West Fork Wallowa River. Gradient in this reach is high, with the upper 1,600 meters (i.e. the area between the falls and the dam) averaging approximately 19 percent and the lower 1,200 meters (i.e. the area between the falls and the confluence with West Fork Wallowa River) averaging 8.5 percent. Geomorphology within the Project area is typical of mountain valleys. It is constrained by steep topography, mountain peaks and the valley floor and lower slopes largely forested with areas of exposed ridges, rocky outcrops, and talus slopes. The Project is adjacent to the Eagle Cap Wilderness boundary, which is known to support several rare, threatened, endangered, and/or special status plant species.

The Federal Energy Regulatory Commission (FERC) Project Boundary, to be examined by this work, is approximately 26 acres and includes project operations, facilities, and portions of the access road and campground. The bypassed portion of the East Fork Wallowa River, within and near the Project Boundary, is approximately 1.75 miles long from the Project diversion dam to its confluence with the West Fork Wallowa River.

<u>Special Status Plant Survey-</u> Botrychium montanum, Botrychium minganense, Cypripedium fasciculatum

Consultation with Wallowa-Whitman National Forest (WWNF) forest botanist, Jerry Hustafa, concluded an early and late season Special Status Plant Species Survey of the Project area was justified. All species included on the Region 6 Regional Forester Sensitive Species and Strategic Species List (see Table 1) were considered during each survey. However, at the request of Mr. Hustafa, additional effort was directed towards higher probability species. An early to mid-June survey targeted *Cypripedium fasciculatum* and a late July survey was conducted to target *Botrychium* species.

Early Season Survey

An intuitive control botanical survey of the entire project area was conducted on June 2, 2020 in accordance with the Special Status Species Policy <u>https://www.fs.fed.us/r6/sfpnw/issssp/agency-policy/</u>. High intensity, 100% coverage, surveys were conducted in areas considered potential habitat and within areas of impact for future construction activities, especially 100 meters from north bank of the North Tailrace Channel and south bank of the South Tailrace Channel and all areas in between. No sensitive species were located during this survey.

No Clustered Lady's-slippers (*Cypripedium fasciculatum*) were located by survey efforts. However, Mountain Lady's-slipper (*Cypripedium montanum*) a closely related species, not considered sensitive, was found blooming in the project area at the lower end of the Wallowa Falls Maintenance Road (Figure 1) and adjacent forest. Clustered Lady's-slipper is a highly visible species, especially when in bloom. The Bio-Resources, Inc. field botanist, Kendrick Moholt, conducting surveys has considerable experience with this species from work in other parts of Oregon. It can be assumed with a high level of confidence that Clustered Lady's-slipper was not presence in the project area and was not impacted by any construction activities in 2020.



Figure 1. Mountain Lady's-slipper (Cypripedium montanum) found blooming within the project area.

Late Season Survey

A second intuitive control botanical survey of the entire project area was conducted on July 20, 2020 in accordance with the Special Status Species Policy <u>https://www.fs.fed.us/r6/sfpnw/issssp/agency-policy/</u>. High intensity, 100% coverage, surveys were conducted in areas considered potential for future construction activities, especially 100 meters from north bank of the North Tailrace Channel and south bank of the South Tailrace Channel and all areas in between. High intensity surveys were also conducted in an area considered high probability for *Botrychium montanum* and in the area around a *Botrychium minganense* plant located in June 2018.

Several data sources have identified *Botrychium* species within the Project area, and in particular near the Project forebay. The ORBIC database has a 1991 record of *Botrychium montanum*, a federal species of concern, in the Project area (ORBIC 2010; ORBIC 2012). In 1992, this plant was identified again during a botanical survey that was conducted as part of the Wallowa Falls Dam Reparation Project (PacifiCorp 1993). *Botrychium* species were relocated but were unable to be distinguished to species. The United States Forest Service (USFS) provided Geographic Information Systems (GIS) data, received in an email, from Mike Gerdis to Russ Howison on August 2, 2010 which identified both *Botrychium minganense* and *Botrychium montanum* located near the forebay on August 4, 1991. Comments received from USFS on the Pre-Application Document (PAD) on June 23, 2011, identified *Botrychium montanum* as being present in the Project vicinity, at or near the forebay, as well as further up in the drainage (USFS 2011). A survey of the Project area conducted during the 2012, 2017, 2018 and 2019 growing seasons failed to relocate any *Botrychium* species (Bio-Resources 2012, 2017, 2018, 2019).

An intensive survey for *Botrychium montanum* in the area of potential habitat was conducted on July 20, 2020 (Figure 3). In addition to this target search, an additional survey was conducted on the entire project area for potential sensitive species (Table 1) with special attention given to the area near the *Botrychium minganense* plant that was first located on June 12, 2018 (Figure 2).

The survey of the forebay area located no *Botrychium montanum* plants. This finding was documented using an R-6 TES Plant Element Occurrence Field Form (See Appendix 1). No plants were located during a survey in 2012, 2017, 2018 and 2019 (Bio-Resources. 2012, 2017, 2018, 2019). At this time, it may be likely that the population of *Botrychium montanum* has been extirpated from the project area. However, it seems prudent to continue to avoid the highest probability areas for the plant. It is our recommendation that construction activities and material storage be minimized or avoided in the area east of the forebay cabin as outlined in the Construction Plan to Protect Special Status Plant Species (Appendix 2).

No species of concern (Table 1) were located during this late season survey.

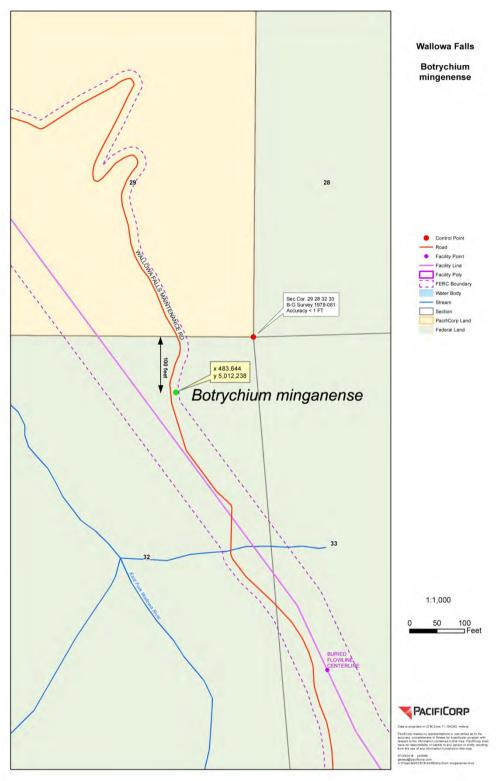


Figure 2. Location of *Botrychium minganense* found in 2018. This single plant was not relocated during searches in 2019 and 2020.

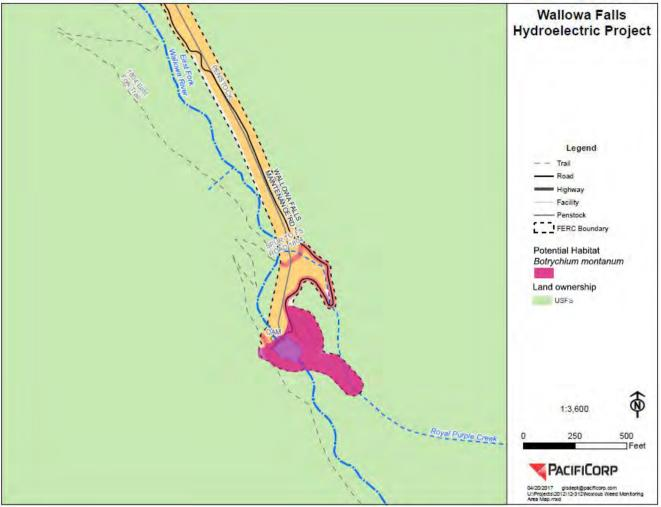


Figure 3. Potential habitat for Botrychium montanum on the Wallowa Falls Hydroelectric Project.

NRCS PLANTS Code	Scientific Name	Common Name
ANMI8	Anastrophyllum minutum	Liverwort
ANJU	Anthelia julacea	Liverwort
BALY	Barbilophozia lycopodioides	Liverwort
ENBR2	Encalypta brevipes	Moss
ENFA2	Entosthodon fascicularis	Moss
HAFL9	Harpanthus flotovianus	Liverwort
JUPO3	Jungermannia polaris	Liverwort
LOGI3	Lophozia gillmanii	Liverwort
PEQU7	Peltolepis quadrata	Liverwort
PRQU2	Preissia quadrata	Liverwort
PSTR5	Pseudocalliergon trifarium	Moss
PTPU2	Ptilidium pulcherrimum	Liverwort
SCCI5	Schistidium cinclidodonteum	Moss
TEGE	Tetraphis geniculata	Moss
TOMU70	Tortula mucronifolia	Moss
ACWA	Achnatherum wallowaense	Wallowa ricegrass
ACROT	Acomastylis rossii ssp. turbinatum	Slender-stemmed avens
ALGEG	Allium geyeri var. geyeri	Geyer's onion
ASVI10	Asplenium viride	Green spleenwort
BOHA3	Boechera hastatula	Hells canyon rockcress
BOAS2	Botrychium ascendens	Upward-lobed moonwort
BOCA5	Botrychium campestre	Prairie moonwort
BOCR	Botrychium crenulatum	Crenulate moonwort
BOHE5	Botrychium hesperium	Western moonwort
BOLI7	Botrychium lineare	Slender moonwort
BOLU	Botrychium lunaria	Moonwort
BOMO	Botrychium montanum	Mountain grape-fern
BOPA9	Botrychium paradoxum	Twin-spiked moonwart
BOPE4	Botrychium pedunculosum	Stalked moonwort
BUAM2	Bupleurum americanum	Bupleurum
CAMAM	Calochortus macrocarpus var. maculosus	Green-band mariposa-lily
CAAT8	Carex atrosquama	Blackened sedge
CACA12	Carex capillaris	Hairlike sedge
CACA13	Carex capitata	Capitate sedge
CACO81	Carex cordillerana	Cordilleran sedge
CADI4	Carex diandra	Lesser panicled sedge
CAGY2	Carex gynocrates	Yellow bog sedge
CAID	Carex idahoa	Idaho sedge

Table 1. Region 6 Regional Forester Sensitive Species and Strategic Species List

CALAA	Carex lasiocarpa var. americana	Slender sedge
CAME9	Carex media	Intermediate sedge
CAMI16	Carex micropoda	Pyrenaean sedge
CANA2	Carex nardina	Spikenard sedge
CAPE5	Carex pelocarpa	New sedge
CARE4	Carex retrorsa	Retrorse sedge
CASA10	Carex saxatilis	Russet sedge
CASU7	Carex subnigricans	Dark alpine sedge
CAVE5	Carex vernacula	Native sedge
CAFLR	Castilleja flava var. rustica	Rural paintbrush
CAFR8	Castilleja fraterna	Fraternal paintbrush
CARU8	Castilleja rubida	Purple alpine paintbrush
CAVI9	Castilleja viscidula	Sticky paintbrush
CHFE	Cheilanthes feei	Fee's lip-fern
COTE13	Comastoma tenellum	Slender gentian
CRSI2	Cryptantha simulans	Pine woods cryptantha
CRST2	Cryptogramma stelleri	Steller's rockbrake
CYLUL	Cyperus lupulinus ssp. lupulinus	Great Plains flatsedge
CYFA	Cypripedium fasciculatum	Clustered lady's-slipper
ELBR5	Elatine brachysperma	Short seeded waterwort
ELBO	Eleocharis bolanderi	Bolander's spikerush
ERDA3	Erigeron davisii	Engelmann's daisy
ERDI3	Erigeron disparipilus	White cushion erigeron
		Membrane-leaved
ERHY6	Erythranthe hymenophylla	monkeyflower
GEPR3	Gentiana prostrata	Moss gentian
HECU3	Heliotropium curassavicum	Salt heliotrope
JUTRA2	Juncus triglumis var. albescens	Three-flowered rush
КОМҮ	Kobresia myosuroides	Bellard's kobresia
KOSI2	Kobresia simpliciuscula	Simple kobresia
LIAR6	Lipocarpha aristulata	Aristulate lipocarpha
LIBO4	Listera borealis	Northern twayblade
LOER2	Lomatium erythrocarpum	Red-fruited lomatium
LOGR2	Lomatium greenmanii	Greenman's desert parsley
LOPA8	Lomatium pastoralis	Meadow lomatium
LYCO3	Lycopodium complanatum	Ground cedar
MUMI2	Muhlenbergia minutissima	Annual dropseed
OPPU3	Ophioglossum pusillum	Adder's-tongue
PEBR5	Pellaea bridgesii	Bridges' cliff-brake
PEDEV2	Penstemon deustus var. variabilis	Variable hot-rock penstemon
PHMI7	Phacelia minutissima	Dwarf phacelia
PHMU3	Phlox multiflora	Many-flowered phlox
PIAL	Pinus albicaulis	Whitebark pine
PIFL2	Pinus flexilis	Limber pine
PLOB	Platanthera obtusata	Small northern bog-orchid

PLOR3	Pleuropogon oregonus	Oregon semaphoregrass	
PODI	Potamogeton diversifolius	Rafinesque's pondweed	
PYDE	Pyrola dentata	Toothleaf pyrola	
PYSC4	Pyrrocoma scaberula	Rough pyrrocoma	
ROCO3	Rorippa columbiae	Columbia cress	
RORA	Rotala ramosior	Lowland toothcup	
RUBA	Rubus bartonianus	Bartonberry	
SAFA	Salix farriae	Farr's willow	
SAWO	Salix wolfii	Wolf's willow	
SAADO2	Saxifraga adscendens ssp. oregonensis	Wedge-leaf saxifrage	
SUVI	Suksdorfia violacea	Violet suksdorfia	
THAL	Thalictrum alpinum	Alpine meadowrue	
THEU	Thelypodium eucosmum	Arrow-leaf thelypody	
ТОМО	Townsendia montana	Mountain townsendia	
TOPA2	Townsendia parryi	Parry's townsendia	
TRDO	Trifolium douglasii	Douglas' clover	
TRPA28	Triglochin palustris	Slender bog arrowgrass	
TRLAA2	Trollius laxus ssp. albiflorus	American globeflower	
UTMI	Utricularia minor	Lesser bladderwort	

References

Bio-Resources. 2012. Final Report Wallowa Falls Hydroelectric Project Special Status Plant Study and Noxious Weed Study. August 2012.

Bio-Resources. 2017. Botanical Report 2017 Wallowa Falls Hydroelectric Project Special Status Plant and Noxious Weed Management.

Bio-Resources. 2018. Botanical Report 2018 Wallowa Falls Hydroelectric Project Special Status Plant and Noxious Weed Management.

Bio-Resources. 2019. Botanical Report 2019 Wallowa Falls Hydroelectric Project Special Status Plant and Noxious Weed Management.

Oregon Biodiversity Information Center. 2010. June 29, 2010. Oregon Biodiversity Information Center data system for rare, threatened and endangered plant and animal records within one mile of the Wallowa Falls Dam Project in T 03S R 45E Sections 29, 32, and 33,WM. Unpublished report for Kendel Emmerson, PacifiCorp Energy.

Oregon Biodiversity Information Center. 2012. May 25, 2012. Oregon Biodiversity Information Center data system for rare, threatened and endangered plant and animal records within two mile of the Wallowa Falls Dam Project in T 03S R 45E Sections 28, 29, 32, and 33,WM. Unpublished report for Bio-Resources, Inc.

PacifiCorp. 1993. Biological Evaluation Plant Species Wallowa Falls Dam Reparation Project. Prepared by Campbell-Craven Environmental Consultants. April 15, 1993.

United States Forest Service. 2011. Wallowa Falls Hydroelectric Project, FERC Project No. 308-005 Comments on Pre-Application Document, Comments on Scoping Document No. 1, and Study Requests. On the web: http://www.pacificorp.com/wallowafalls.



Noxious Weed Management

On July 20, 2020, a complete inventory of noxious weeds within the Wallowa Falls Hydroelectric Project was conducted by Bio-Resources, Inc. botanist, Kendrick Moholt. Invasive Plant Inventory Forms, maps, and photographs are included in Appendix 3. One week following the inventory on July 27, 2020, a Bio-Resources, Inc. inspector (again Mr. Moholt) oversaw an herbicide spray and manual removal operation to control noxious weeds within the Project Area. Treatment consisted of spraying with Milestone herbicide, a surfactant and a marking dye (see Appendix 3 for Herbicide Application Data Form) and with manual control (digging individual plant with a shovel). The manual control technique was used within 30 meters of open water and exclusively on all property managed by the US Forest Service.

The campground area was treated with very targeted and minimal applications using only backpack sprayer to spot apply chemical on individual plants. A four-wheeler mounted spray unit was use at the hiking trail staging area and along the trail on property owned by PacifiCorp. No herbicides were applied on Forest Service land. The species targeted by application of herbicide were Canada thistle (*Cirsium arvense*), bull thistle (*Cirsium vulgare*), houndstongue (*Cynoglossum officinale*), burdock (*Arctium minus*), and meadow hawkweed (*Hieracium caespitosum*).

One additional species of noxious weed not previously located in the project area was found during the July 20 inventory. Two basal rosettes of Scotch thistle (*Onopordum acanthium*) were found near the velocity barrier at the end of the tailrace. These two plants were treated by spot application of herbicide during the July 27 treatment effort.

Appendix 1 Sensitive Plant Forms

TES Plant Element Occurrence Field Form

USDA FOREST SERVICE 2005

General Information

1) FS SITE ID: ® EO14340		2) Date: ® 2020	2 June; 22 July 3) S	ITE NAME:
4) NRCS PLANT CODE: ®	BOMO			
5) SCIENTIFIC NAME: ® BO	trychium montanum			
6) RECORD SOURCE: ® RV	-Revisit 7) SURVEY ID: ®*		8) Surv	vey Name: Wallowa Falls Hydro. Proj
9) Examiner(s)- Last: ®	Moholt		FIRST: Kendrick	MIDDLE INITIAL:
LAST:			FIRST:	MIDDLE INITIAL:
10) OWNERSHIP: ® United	States Forest Service			
11) E.O. # 16			12) New Occurr	ENCE – YES: OR NO: X
13) STATE: ®* Oregon	14) County: ®* Wa	allowa		
15) REGION: ®* 6	16) Forest: ®* Wallowa-Whitman		17) DISTRICT: ®* Ea	gle Cap Ranger District
18) Entire extent mapped	I: Yes: No :X Uncertain:	19) Are	ea (Est): NA	20) Area UOM: ®* NA
21) Canopy Cover Metho	d ®* (circle one): COVER PERCENT:	DAUBEN: X	NRMCOV:	

Element Occurrence Data

22) EO Canopy Cover: %Cc	ov: 65% or Cover Class Code:	23) Lifeform: FB
24) Number of subpopulation	ons: 1 XX) Plants Found:	NO
25) Plant Count: Ø	26)Count Type: Genets/Ramets/Undetermined NA	27) Count: Actual or Estimate NA
28) Revisit needed - No	29) Revisit Date:	
30) Revisit Justification:		
31) Phenology by %	32) Population Comments: (e.g., distribution, vigor, density, p	henology, dispersal)
(Sum to 100%):		
Vegetative	Site appears to have a greater shrub cover and tree canopy co	ver since first discovered 27 years ago.
Flower/Bud	33) Evidence of disease, competition, predation, collection	, trampling, or
Fruit/Dispersed .	herbivory: Yes or No	
Seedlings/	·	
	34) Evidence Comments: NA	
35) Pollinator observed – Ye	es or No: X 36) Pollinator type(s):	
37) Pollinator comments: N.	A	

Site Morphometry

38) Percent Slope: 3%			39) Slo
40) Aspect: azimuth:	or car	dinal: WSW	
41) Elev.: Ave:	Min: 1768	Max: 1768	42) Ele

39) Slope position: FS

42) Elev UOM: ®* meter

Soil Characteristics and Light Conditions

43) Substrate on which EO occurs: S

44) Parent Material: RESI

45) Soil Moisture: D

47) Soil Type: rocky, sandy loam

46) Soil Texture: SL48) Light Exposure: PSH

FS SITE ID: EO 14340

Site Classifications

Record taxonomic units of the given type(s) if published classifications exist for the area.

CLASSIFICATION TYPE CLASS CODE

CLASSIFICATION SHORT NAME

55) Landscape Integrity (L, M, H): M

CLASSIFICATION SET

49) Existing Veg

50) Potential Veg

51) Ecotype

Habitat Quality and Management Comments

52) Habitat Description: Mesic oening in Picea engelmannii and Abies grandis

53) Dominant Process: 70

54) Community Quality (L, M, H): M

56) Process Comment: Firewood stacked nearby

57) Disturbance/Threats (present or imminent): Trampling

58) Disturbance/Threats Comment: Area SE of cabin should be avoided

59) Non-Native Comment: Minimal threat from non-natives

60) Current Land Use Comment: Potential storage area for cabin

Canopy Cover

Record % canopy cover by actu	al percent, or by cover class (a	s indicated in General I	nformation Block).	
Lifeform Canopy Cover	61) % Cov <i>or</i> Code	Ground Cover	62) % Cov <i>or</i> Code	
Tree	65	Bare	15	
Shrub	5	Gravel		
Forb	10	Rock		
Graminoid	5	Bedrock		
Non-vascular		Moss		
Lichen		Litter/Duff		
Algae		Basal Veg		
Lichen		Water		
		Road surface		

Associated Species

List species directly associated with the EO species on this site. Record the NRCS Plant Code, scientific name or both. If desired, indicate lifeform, dominant species, % cover for each species and flag non-native species.

63) Completeness of Species List: \mathbb{R}^{*} C, R, or S $\,$ C

64) Species List Comment: small area recorded

65) NRCS	66) Scientific Name	67) Life Form	68) Dom.	69) % Cov or	70) Non-
Plant Code PIEN	Picea engelmannii	TR	(Y/N) Y	50	native No
ABGR	Abies grandis	TR	Ν	15	No
RILA	Ribes lacustre	SH	Y	5	No
CARO5	Carex rossii	GR	Y	5	No
FRVI	Fragaria virginiana	FB		10	No
ARCO9	Arnica cordifolia	FB		10	No
TAOF	Taraxacum officinale	FB		Т	Yes
PYSE	Pyrola secunda	FB		5	No
HIAL2	Hieracium albiflorum	FB		Т	No
THOC	Thalictrum occidentalis	FB		Т	No
EPAN	Epilobium angustifolium	FB		Т	No
ANRA	Antennaria racemosa	FB		Т	No

EO Specimen Documentation None

71) Reference for ID:			
72) Primary Collector – Last Name:	First Name:		М.І.
Other Collectors – Last Name:	First Name:		М.І.
73) Collection #: ®*	74) ID Confirmed: ®* Y:	or N:	or Questionable:
75) Verification:			

76) Specimen Repository: ®*

Image Information

77) Image ID	78) Image Description
	Site SE of cabin

Location Information

(State, County, Region, Forest, District will be auto-populated by the database application when the spatial feature is entered)

79) USGS Quad Number: 45117-C2-TF-024

81) Forest Quad Number:

87) Metes and Bounds

80) USGS Quad Name: Joseph, Oregon82) Forest Quad Name:

83) Legal Description: Required where public land survey is available.

Meridian:

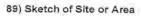
Township and Range: 3S 45E

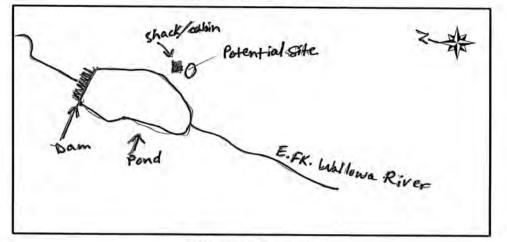
Section: 33	Q Sec: <u>SW</u>	QQ Sec:	QQQ Sec:	QQQQ Sec:
84) Latitude and Longit	ude (either in degrees, i	ninutes, seconds or	in decimal degrees)	
Geodetic Datum:				
Latitude: Degrees	<u> N </u>	Minutes	Seconds	• <u> </u>
Longitude: Degrees	W	Minutes	Seconds	<u> </u>
GPS Datum:				
GPS Lat. Dec. Degrees:		GPS	Long. Dec. Degrees:	
85) UTM				
UTM Datum: NAD27		UTM Zoi	ne:	
Easting: <u>084221</u>		Northing	j: <u>5011023</u>	
	_			
86) GPS Equipment Use	ed (Manufacturer and M	odel):		
Garmin 62S				

FS SITE ID: EO 14340

88) Directions to Site

From the main USFS trailhead at the end of Hwy. 82, walk the Wallowa Falls maintenance road \sim 1.2 miles to the dam. The site is located southeast of the shack by the dam.





90) General EO Comments

39

TES Plant Element Occurrence Field Form

USDA FOREST SERVICE 2005

General Information

			2) DATE: 2 Jun 2020®	DATE: 2 June; 22 July 20®		3) SITE NAME:	
4) NRCS PLANT CODE: BON	AI®						
5) SCIENTIFIC NAME: ® Bot	trychium m	inganense					
6) RECORD SOURCE: ®	7	7) SURVEY ID: ®*			8) Survey	y Name: E	3RI/PacifiCorp 2020
9) EXAMINER(S)- LAST: Moh	olt®			FIRST:Ke	FIRST:Kendrick		MIDDLE INITIAL:
LAST:				FIRST:			MIDDLE INITIAL:
10) OWNERSHIP: USFS (WW	VNF)®			- A			<u>.</u>
11) E.O. #				12) NEW OCCURRENCE - no			
13) STATE: Oregon®* 14) COUNTY: Wallowa ®*							
15) REGION: R6®*	16) FOREST: Wallowa-Whitman®*			17) DISTRICT: Wallowa RD®*			
18) Entire extent mapped: YES No: Uncertain: 19) Area ((Est):<0.1 a	cres	20) Area	UOM: ®*	
21) Canopy Cover Method ®* (circle one): Cover PERCENT							

Element Occurrence Data

22) EO Canopy Cover: %Co	v:50 or Cover Class		23) Lifeform:				
24) Number of subpopulations:			XX) Plants Found: NO				
25) Plant Count:	26)Count Type: Gene	ets/		27) Count:			
28) Revisit needed - No		29) Revisit Da	te:				
30) Revisit Justification: The	e plant was found last ye	ear for the first ti	me. Construction activity in	the area this year			
31) Phenology by %	32) Population Comm	ents: (e.g., distr	ibution, vigor, density, pher	nology, dispersal)			
(Sum to 100%):	Plant not relocated.						
Vegetative							
Flower/Bud	33) Evidence of disease, competition, predation, collection, trampling, or						
Fruit/Dispersed .	herbivory: Yes or No						
Seedlings/	34) Evidence Comments:						
Juvenile	-						
35) Pollinator observed –No 36) Pollinator type(s):							
37) Pollinator comments: N	37) Pollinator comments: NA						

Site Morphometry

38) Percent Slope: 5%		39) Slope position: southwest	
40) Aspect: azimuth:	220 or cardinal:		
41) Elev.: Ave:	Min: 5125 Max:5125	42) Elev UOM: ®*	

Soil Characteristics and Light Conditions

43) Substrate on which EO occurs: Duff layer					
44) Parent Material: granit 45) Soil Moisture: wet 46) Soil Texture: fine					
47) Soil Type: Clay loam	48) Light Exposure: medium				

FS SITE ID:

Site Classifications

Record taxonomic units of the given type(s) if published classifications exist for the area.						
CLASSIFICATION TYPE	CLASS CODE	CLASSIFICATION SHORT NAME	CLASSIFICATION SET			
49) Existing Veg						
50) Potential Veg						
51) Ecotype						

Habitat Quality and Management Comments

52) Habitat Description: On trail edge with twinflower, ocean spray, mixed	d conifer	
53) Dominant Process:		
54) Community Quality (L, M, H):	55) Landscape Integrity (L, M, H):	
56) Process Comment:		
57) Disturbance/Threats (present or imminent): p	resent	
58) Disturbance/Threats Comment:		
Trail maintenance		
59) Non-Native Comment: little to no non-native		
60) Current Land Use Comment: next to trail		

Canopy Cover

Record % canopy cover by actual percent, or by cover class (as indicated in General Information Block).						
Lifeform Canopy Cover	61) % Cov <i>or</i> Code	Ground Cover	62) % Cov <i>or</i> Code			
Tree	50	Bare				
Shrub	10	Gravel				
Forb	20	Rock				
Graminoid	_	Bedrock				
Non-vascular	5	Moss	5			
Lichen		Litter/Duff	20			
Algae		Basal Veg				
		Water				
		Road surface				
		Lichen				

FS SITE ID:

Associated Species

	ate lifeform, dominant species, % cover for each species	and flag non-native	e species	•	
63) Completer 64) Species Li	ness of Species List: ®* C, R, or S				
04) Species Li	st comment.				
65)	66)	67)	68)	69)	70)
NRCS	Scientific Name	Life	Dom.	% Cov or	Non-
Plant Code		Form	(Y/N)	Class	native
	Linnaea borealis		У	5	
	Fragaria virginiana				
	Adenocaulon bicolor				
	Chimaphila umbellata				
	Goodyera oblongifolia				
	Thalictrum occidentale				
	Holodiscus discolor		У	10	
	Abies concolor				
	Picea engelmannii				
	Pinus ponderosa				
	Acer glabrum				

EO Specimen Documentation NONE

71) Reference for ID:NA			
72) Primary Collector – Last Name:	First Name:	M.I.	
Other Collectors – Last Name:	First Name:	M.I.	
73) Collection #: ®*	74) ID Confirmed: ®* Y:	or N: or Questionable:	
75) Verification:			
76) Specimen Repository: ®*			

Image Information

77) Image ID	78) Image Description

Location Information

	, Forest, District will b			ne spatial feature is entered)		
79) USGS Quad Number:		· · · · · · · · · · · · · · · · · · ·	80) USGS Quad Name:			
81) Forest Quad Number:		82)	Forest Quad Name:			
83) Legal Description: Requ		and our out is sucilable			٦	
			÷.		_	
Meridian:	•	Range: T3S R45E				
Section:	Q Sec:NE	QQ Sec:NW	QQQ Sec:	QQQQ Sec:		
32						
					-	
84) Latitude and Longitude	(either in degrees,	minutes, seconds or ir	n decimal degrees)			
Geodetic Datum:						
		Minutes	Seconds	<u> </u>		
Latitude: Degrees			. .			
Longitude: Degrees	w					
GPS Datum:		GPS L	ong. Dec. Degrees:			
<u></u>					-	
85) UTM						
UTM Datum: NAD 83		UTM Zone	e: 11T			
Easting: 0483644	Northing: 5012238					
		-				
86) GPS Equipment Used (M	lanufacturer and N	lodel):				
Garmin 62S		,			-	
-						
87) Metes and Bounds						
					1	

FS SITE ID:

88) Directions to Site

From the southern end of Powerhouse Road walk the Wallowa Falls Maintenance Road to the main falls (~0.1 mile) and continue ~0.2 mile (just 100 feet past the section line between sec. 29 and 32). The plant is located on the east side of the trail.



89) Sketch of Site or Area

90) General EO Comments

Appendix 2 <u>Construction Plan to Protect</u> <u>Special Status Plant Species</u>

<u>Wallowa Falls Hydroelectric Project</u> <u>Construction Plan to Protect Special Status Plant Species</u>

The Wallowa Falls Hydroelectric Project (Project) is located on the East Fork Wallowa River approximately 11 miles outside of the City of Joseph in Northeastern Oregon. The FERC regulated boundary of this Project is approximately 26 acres and includes project operations, facilities, and portions of the access road and campground (Figures 4, 5, 6). The Project is adjacent to the Eagle Cap Wilderness boundary, which is known to support several rare, threatened, endangered, and/or special status plant species. In addition, several data sources have identified *Botrychium* species within the Project area. This plan has been designed in cooperation with the Wallowa-Whitman National Forest to ensure the protection of sensitive botanical resources.

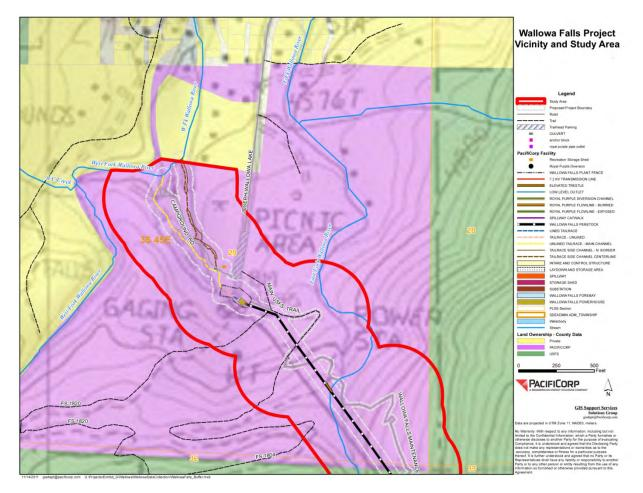


Figure 4. Wallowa-Whitman National Forest Project Area (1 of 3; North)

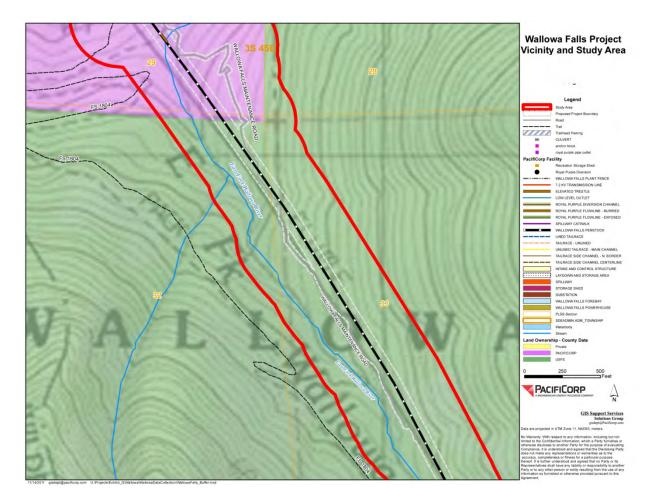


Figure 5. Wallowa-Whitman National Forest Project Area (2 of 3; Middle)

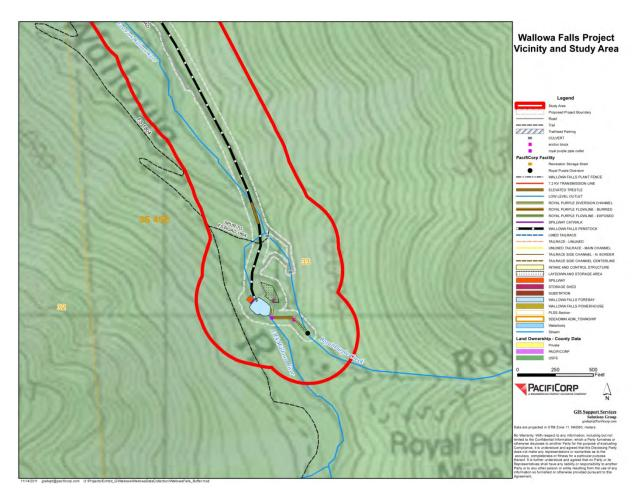


Figure 6. Wallowa-Whitman National Forest Project Area (3 of 3; South)

The area immediately southeast of the forebay cabin in the southern end of the Project area is a historic population for *Botrychium montanum*. Though the population has not been relocated in recent years, the area is considered high probability habitat for this species. Construction activities and material storage should be minimized or avoided in the area east of the forebay cabin (see Figure 7).

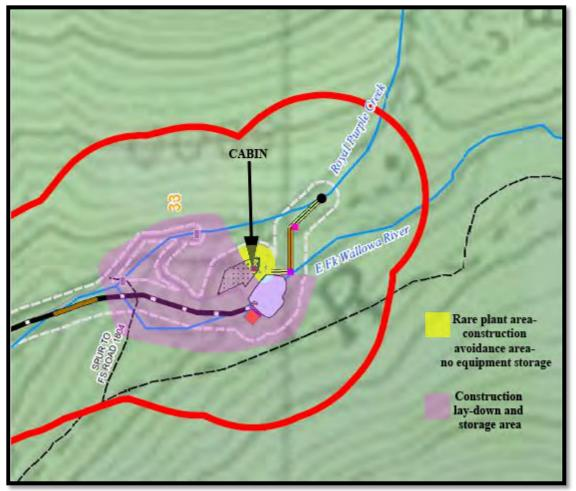


Figure 7. Construction avoidance area for *Botrychium montanum* on the Wallowa Falls Hydroelectric Project.

A population of *Botrychium minganense* is located within the Project area next to the Wallowa Falls Maintenance Road (see Figure 8) approximately 100 feet south of the PacifiCorp/Federal land boundary (line between T3S R45E section 29 and 31). The following mitigation measures are required to ensure the protection of this population:

- Activity in the area around the population of *Botrychium minganense* will be limited to standard trail maintenance **only** within the existing footprint of the previously disturbed access road.
- The avoidance area around the population of *Botrychium minganense* will be considered a 100 meter radius around the population center at NAD 83 11T E0483644 N5012238 (see Table 11).
- If any additional activity is proposed, the Company is directed to contact the WWNF forest botanist for additional consultation.

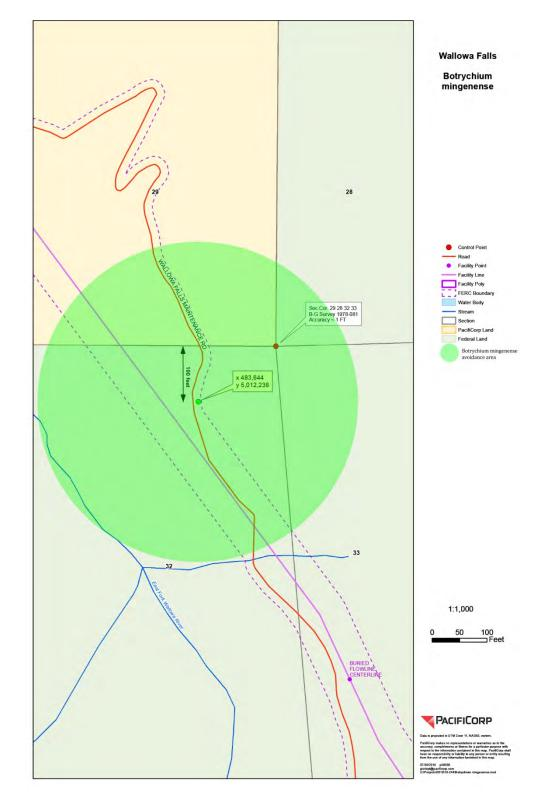


Figure 8. Off trail avoidance area for *Botrychium minganense* on the Wallowa Falls Hydroelectric Project Maintenance Road.

Appendix 3 Noxious Weed Forms

Invasive Plant Inventory Form

General Site Information

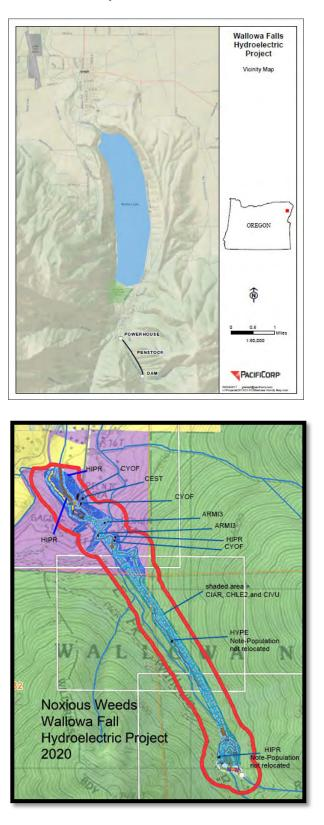
Site Name: Wallowa Falls Hydroelectric Project			Date: July 20, 2020			
Photo Point (GPS):			Ownership/District: USFS, WWNF, Eagle Cap and PacifiCorp			
Photo Name:			Examiner: Kendrick Mo	holt, Bio-Resources, Inc.		
Botanist Initial: Wildlife Biologist:	4700' 0/			Datum: UTM (NAD 27) Zone 11		
		04	484159E 5011062N			
EDRR:_Y_N GPS	File Name:		Other Observations:			
Access: Road Trail X	River Other	carr	pground			
Township: <u>3S</u> Range: <u>45E</u>	Section: <u>33</u> NW	NW1/4, SW1/4 of NW1/4, NW1/4	of SW1/4, SE1/4 of SW1/4			
Township: <u>3S</u> Range: <u>45E</u>	Section: 29 SW					
Township: <u>3S</u> Range: <u>45E</u>	Section: 32 NE ^{1/2}	i of	<u>NE¼</u>			

Site Data Information

Target Species Code: CIVUCommo			on Name: Bull Thistle			
Scientific Name: Cirsium vulgare					Phenology: R_ B_ FL X S	
Distribution: CLumpedLinearSE Scattered even SP Scattered Patchy X_ Continuous						
Total Acres: 26	Percent Infested: <1%Infested Acres: ~0.15				Infested Acres: ~0.15	
% Cover or Count (weeds):	~50		Understory Cover % (all):40-90%			
Potential to Spread: High	Med <u>x</u> L	ow		Dista	nce to Water: >30m	
Water Type: Perennial Ephemeral			Sys	tem: I	Lake River Spring Stream	
Soil Types: sandy loam			Slo	pe % a	spect: 2-20%, Aspect variable	
Other Species on Site:						

Comments

Map of Site





Bull Thistle *Cirsium vulgare*

Invasive Plant Inventory Form

General Site Information


Site Name: Wallowa Falls Hydroelectric Project		Date: July 20, 2020				
Photo Point (GPS):			Ownership/District:USFS, WWNF, Eagle Cap and PacifiCorp			
Photo Name:			Examiner: Kendrick Moholt, Bio-Resources, Inc.			
Wildlife Biologist: 4700'- 04 5800' to 04		PS Coordinates: 183259 E 5012652N 184159E 5011062N Other Observations:	Datum: UTM (NAD 27) Zone 11			
EDRR:YN GPS File Name:			Other Observations.			
Access: Road Trail X Riv	Access: Road Trail X River Other campground					
Township: <u>3S</u> Range: <u>45E</u> Section: <u>33</u> <u>NW¹/4 of NW¹/4, SW¹/4 of NW¹/4, NW¹/4 of SW¹/4, SE¹/4 of SW¹/4</u>						
Township: <u>3S</u> Range: <u>45E</u> Section: <u>29</u> <u>SW ¼</u>						
Township: <u>3S</u> Range: <u>45E</u> Section: <u>32</u> NE ¹ / ₄ of NE ¹ / ₄						

Site Data Information

Target Species Code: CIAV Common Name: Canada Thistle					
Scientific Name: Cirsium arvense		Phenology: R_ B_ FL X S			
Distribution: CLumped Linear SE Scattered even SP Scattered Patchy X Continuous					
Total Acres: 26Percent I	% Infested Acres: ~0.3				
% Cover or Count (weeds): ~1000	Understory Cover % (all):40-90%				
Potential to Spread: High Med x I	Low	Distance to Water: >30m			
Water Type: Perennial Ephemera	al Sys	System: LakeRiverSpringStream			
Soil Types: sandy loam	Slo	Slope % aspect: 2-20%, Aspect variable			
Other Species on Site:					

Comments

Map of Site





Canada Thistle *Cirsium arvense*

Invasive Plant Inventory Form

General Site Information


Site Name: Wallowa Falls Hydroelectric Project			Date: July 20, 2020			
Photo Point (GPS):			Ownership: PacifiCorp			
Photo Name:				Examiner: Kendrick Moholt, Bio-Resources, Inc.		
Wildlife Biologist:4700'- 5000'04 ar			GPS Coordinates: Datum: 483488E 5012298N UTM (NAD 27) nd Zone 11 483529E 5012336N Image: Constant of the second			
EDRR: Y_N GPS File Name: Access: Road Trail X River Other Car			Car	Other Observations:		
Township: <u>3S</u> Range: <u>45E</u> Section: <u>29</u> ¼ sec: <u>SE</u> of ¼ sec: <u>SE</u>						

Site Data Information

Target Species Code: ARMI3 Common Name: Common Burdock					
Scientific Name: Arctium minus			Phenology: R B FL \underline{X} S		
Distribution: CLumped Linear SEScattered even SPScattered Patchy X Continuous					
Total Acres: 26Pe	ercent Infested:	<1%	Infested Acres: ~0.1		
% Cover or Count (weeds): ~5			Understory Cover % (all):60-90%		
Potential to Spread: High Med <u>x</u> Low			Distance to Water: >30m		
Water Type: Perennial Ephemeral Sys		System: Lake River_ Spring_ Stream			
Soil Types: sandy loam	vpes: sandy loam Slo		aspect: 2-10%, Aspect variable		
Other Species on Site:					

Comments

Map of Site





Common Burdock Arctium minus

Invasive Plant Inventory Form

General Site Information


Site Name: Wallowa Falls Hydroelectric Project		Date: July 20, 2020	Date: July 20, 2020			
Photo Point (GPS):		Ownership: PacifiCorp	Ownership: PacifiCorp			
Photo Name:		Examiner: Kendrick Me	Examiner: Kendrick Moholt, Bio-Resources, Inc.			
Botanist Initial: Wildlife Biologist:	4700		Datum: UTM (NAD 27) Zone 11			
EDRR:YN GPS File Name:		Other Observations:				
Access: RoadTrail_X_RiverOther#						
Township: <u>3S</u> Range: <u>45E</u> Section: <u>29</u> $\frac{1}{4}$ sec: <u>NW</u> of $\frac{1}{4}$ sec: <u>SE</u>						
Township: <u>3S</u> Range: <u>45E</u> Section: <u>29</u> ¹ / ₄ sec: <u>SE</u> of <u>1</u> / ₄ sec: <u>SE</u>						

Site Data Information

Target Species Code: CYOF Common			n Name: Houndstongue				
Scientific Name: Cynoglossum officinale				Phe	enology:	R B	FL <u>X</u> S
Distribution: CLumpedLinea SPScattered Patchy X_							
Total Acres: 26	Percent Infested: <1%			Infes	Infested Acres: ~0.15		
% Cover or Count (weeds): ~60			Understory Cover % (all):40-90%				
Potential to Spread: High <u>x</u> Med_Low			Distance to Water: >30m				
Water Type: Perennial Ephemeral Sg		System: Lake River Spring Stream			Stream		
Soil Types: sandy loam	andy loam Slop		Slope %	aspect	: 2-10%,	Aspect var	riable
Other Species on Site:							

Comments

Map of Site





Houndstongue Cynoglossum officinale

Invasive Plant Inventory Form

General Site Information

Site Name: Wallowa Falls Hydroelectric Project		Date: July 20, 2020				
Photo Point (GPS):		Ownership/District: USFS, WWNF, Eagle Cap				
Photo Name:			and PacifiCorp Examiner: Kendrick Moholt, Bio-Resources, Inc.			
Botanist Initial:	Elevation:	G	PS Coordinates:	Datum:		
Wildlife Biologist:	4700'-	04	484195E 5011062N (USFS)	UTM (NAD 27)		
Whante Diologist.	5800'	04	84223E 5011018N (Pacif) Zone 11			
EDRR: Y_N GPS File Name:		Other Observations:				
Access: Road Trail X River Other #						
Township: <u>3S</u> Range: <u>45E</u> Section: <u>33</u> ¹ / ₄ sec: <u>SE</u> (USFS)						
Township: <u>3S</u> Range: <u>45E</u> Section: <u>29</u> ¹ / ₄ sec: <u>SE</u> of ¹ / ₄ sec: <u>SE</u> (PacifiCorp)						


Site Data Information

Target Species Code: HIP	R	Common Name: meadow hawkweed					
Scientific Name: Hieracium caespitosum					Phenology: R B FL \underline{X} S		
(Synon	ym: Hieraci	um praten	se)				
Distribution	n: CLump	bed I	Linea	linear SEScattered even			
SPScattered Patchy X_ Continuous							
Total Acres: 26	Percent Infested: <1%)	Infested Acres: ~0.15		
% Cover or Count (weeds): <1% (~60 plants)			Understory Cover % (all):40-90%				
Potential to Spread: High x Med Low			Distance to Water: >30m				
Water Type: Perennial Ephemeral		System: Lake River Spring Stream					
Soil Types: sandy loam to sandy lithosol		Slope % aspect: 2-20%, Aspect variable					
Other Species on Site:							

Comments

The hawkweed treated here is not in the same location formerly recorded with the infestation ID numbers MH3555 and MH3560. Plants have not been relocated at these older infestation sites.

Map of Site





Meadow Hawkweed *Hieracium caespitosum*

General Site Information


Site Name: Wallowa Falls Hydroelectric Project			Date: July 20, 2020				
Photo Point (GPS):			Ownership/District:USFS, WWNF, Eagle Cap and PacifiCorp				
Photo Name:			Examiner: Kendrick Mol	holt, Bio-Resources, Inc.			
Botanist Initial:	Elevation: 4700'-	_	PS Coordinates: 483259 E 5012652N	Datum: UTM (NAD 27)			
Wildlife Biologist:	5800'	to		Zone 11			
EDRR: Y_N GPS	File Name:		Other Observations:				
Access: Road Trail X	River Other	can	npground				
Township: <u>3S</u> Range: <u>45E</u>	Section: 33 NW	NW ¹ /4, SW ¹ /4 of NW ¹ /4, NW ¹ /4	of SW ¹ /4, SE ¹ /4 of SW ¹ /4				
Township: <u>3S</u> Range: <u>45E</u>	Section: 29 SW	<u>/4</u>					
Township: <u>3S</u> Range: <u>45E</u>	Section: 32 NE ^{1/4}	of	NE ¹ /4				

Site Data Information

Target Species Code: CHL	Commo	nmon Name: Oxeye Daisy					
Scientific Name: Leucanth	emum vulg	gare			P	Phenology: R B FL X S	
(Synonym- C	hrysanthe	mum leuc	canth	етит	<i>i</i>)		
Distribution	n: CLum	pedI	Linea	r	_SE	E Scattered even	
S	SP Scattere	ed Patchy	<u>X</u>	Conti	nuou	18	
Total Acres: 26	Percent	Infested:	<1%)	Inf	ested Acres: ~0.3	
% Cover or Count (weeds):	~1000		Understory Cover % (all):40-90%				
Potential to Spread: High_	Med $\underline{\mathbf{x}}$	Low	-	Dista	ance	e to Water: >30m	
Water Type: Perennial	Ephemera	al	System: Lake River Spring Stream				
Soil Types: sandy loam		Slope % aspect: 2-20%, Aspect variable					
Other Species on Site:							

Comments

Map of Site





Oxeye Daisy Leucanthemum vulgare

General Site Information


Site Name: Wallowa Falls Hydroelectric	Project	Date: July 20, 2020				
Photo Point (GPS):			Ownership: PacifiCorp			
Photo Name:			Examiner: Kendrick Mo	bholt, Bio-Resources, Inc.		
Botanist Initial: Wildlife Biologist:	Elevation: 4700'- 5000'	_	PS Coordinates: 483409E 5012480N	Datum: UTM (NAD 27) Zone 11		
EDRR:YN GPS File Name:			Other Observations:			
Access: Road X Trail Ri	ver_ Other	Car	npground			
Township: <u>3S</u> Range: <u>45E</u> Se	ction: <u>29</u> ¹ / ₄ s	ec:	<u>NW</u> of ¼ sec: <u>SE</u>			

Site Data Information

Target Species Code: CES	T Comn	on Name: Spotted Knapweed					
Scientific Name: Centaured	a stoebe		Phenology: R B FL X_ S				
Synon	ym (Centaurea mae	culosa)					
Distribution	n: CLumped	Linear	SEScattered even				
S	SPScattered Patchy	<u>X</u> Conti	tinuous				
Total Acres: 26	Percent Infested	l: <1%	<1% Infested Acres: ~0.25				
% Cover or Count (weeds):	dozens	Uno	Understory Cover % (all):40-90%				
Potential to Spread: High x	Low	_ Dis	istance to Water: >30m				
Water Type: Perennial	Ephemeral	System:	System: Lake River Spring Stream				
Soil Types: sandy loam		Slope % aspect: 2-10%, Aspect variable					
Other Species on Site:							

Comments

Map of Site





Spotted Knapweed (rosette) Centaurea stoebe

General Site Information

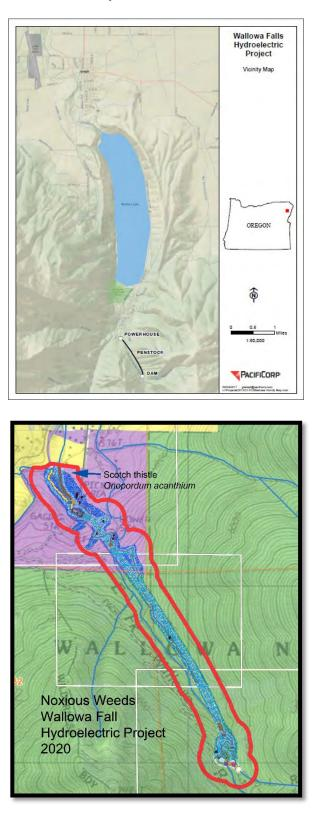
Site Name: Wallowa Falls Hydroelectric F	Project	Date: 20 July 2020							
Photo Point (GPS):			Ownership: PacifiCorp						
Photo Name:			Examiner: Kendrick Mo	holt, Bio-Resources, Inc.					
Botanist Initial: Wildlife Biologist:	47001 0			PS Coordinates: Datum: 483122E 5012854N UTM (NAD 83) Zone 11					
EDRR:YN GPS File Name:			Other Observations:						
Access: Road Trail Riv	ver_ Other:	Caı	mpground						
Township: <u>3S</u> Range: <u>45E</u> Se	ction: $\underline{29}$ ¹ / ₄ s	ec:	<u>NW</u> of ¼ sec: <u>SE</u>						

Site Data Information

Target Species Code: CES	Commo	on Name: Scotch Thistle								
Scientific Name: Onopordi	Scientific Name: Onopordum acanthium					Phenology: R_ B_ FL X S				
Distribution: CLumpedLinear SPScattered Patchy XCont						_ Continuous				
Total Acres: 26	Percent 1	Infested:	<1%		Infested Acres: ~0.01					
% Cover or Count (weeds):	Two rosett	ts		Understory Cover % (all):40-90%						
Potential to Spread: High x	MedI	Low		Distance to Water: >30m						
Water Type: Perennial Ephemeral State				System: Lake River Spring Stream						
Soil Types: sandy loam Slope %				be % a	aspect:	1%, As	spect va	riabl	le	
Other Species on Site:										

Comments

Map of Site





Scotch Thistle (rosette) Onopordum acanthium

General Site Information

Site Name: Wallowa Falls Hydroelectric I	Project	Date: 20 July 2020				
Photo Point (GPS):	•	Ownership/District:USFS	S, WWNF, Eagle Cap			
Photo Name:			Examiner: Kendrick Mo	oholt, Bio-Resources, Inc.		
Botanist Initial: Wildlife Biologist:	Elevation: 5500'	-	PS Coordinates: 484018E 5011521N	Datum: UTM (NAD 27) Zone 11		
EDRR:YN GPS Fi	le Name:		Other Observations:			
Access: Road Trail X Ri	ver_ Other_	#				
Township: <u>3S</u> Range: <u>45E</u> Se						

Site Data Information

Target Species Code: HIPEComme			on Name: St. John's Wort					
Scientific Name: Hypericum perforatum			Phenology: R_B_ FL_ S None				FL S	
Distribution S		r <u> </u>		d even		_		
Total Acres: 0 (none)	Percent 1	Infested:	<0%	1	Infested A	cres: 0		
% Cover or Count (weeds):	0		Understory Cover % (all): 90%					
Potential to Spread: High	Med]	Low <u>X</u>		Dista	ance to Wat	er: >3()m	
Water Type: Perennial Ephemeral			System: Lake River Spring Stream					Stream
Soil Types: sandy loam			Slope % aspect: 2%, 230°					
Other Species on Site:								

Comments

THIS SMALL WEED POPULATION APPEARS TO HAVE BEEN ERADICATED

Approximately 1 mile from trailhead on Wallowa Falls Maintenance Road (NE of the FS1804 trail switchback on the Sec. 32/33 border).

Herbicide Application (2510) Data Form

General Treatment Data

Treatment Area Name	Owner	FACTS ID #	Subunit	Project			
Wallowa Falls Hydroelectric Project	USFS & PacifiCorp			Wallowa Falls Hydroelectric Project			
Equipment	Fund Code		Com	iments			
4-Wheeler spray rig, backpack spray rig; shovel	NA	Manual control conducted by hand digging with shovel					

Infestation/Target Species

INFESTATION_ID	Species Name	<mark>% Infested</mark>	Infested Area Treat	Phenology Phenol
TBD	Meadow Hawkweed Hieracium caespitosum	<1%	0.00 ac USFS (NONE) 0.10 ac PacifiCorp (spot app)	Flowering
TBD	Bull Thistle Cirsium vulgare	<1%	0.01 ac USFS (Manual) 0.05 ac PacifiCorp (spot app and Manual)	Flowering
TBD	Canada Thistle <i>Cirsium arvense</i>	<1%	0.10 ac USFS (Manual) 0.05 ac PacifiCorp (spot app and Manual)	-
TBD	Common Burdock Arctium minus	<1%	0.01 ac PacifiCorp (spot app and Manual)	_
TBD	Hounds' Tongue Cynoglossum officinale	<1%	0.15 ac PacifiCorp (spot app and Manual)	Flowering
TBD	Oxeye Daisy Leucanthemum vulgare	<1%	0.5 ac PacifiCorp (spot app and Manual)	Flowering
TBD	Spotted Knapweed Centaurea stoebe	<1%	0.5 ac PacifiCorp (spot app and Manual)	Flowering
TBD	Scotch thistle Onopordum acanthium	<1%	0.01 ac PacifiCorp (spot app)	Flowering

DailyLog

Application Site		Licensed Applicator Name and License#						Applicators (other)				
Wallowa Falls Hydroelect campground, and trail	tric Project	Ve	Veezy Contracting #AG-L 1009406 CPA									
Application Date	Application	n Area (Acres)	Time St	tart Time Stop	Temp (F)	Wind Spe (MPH)		Wind Direction	Cloud Cov	ver RI	ł%	Water Distance
27 July 2020		1.5	0700	1600	500 70°F 1-3			NW	NW clear		0	>30m
Calibrated Volume		UOM		Volume Applied			UOM Mix (oz/gal))	Dilute	nt
16		Gal/Acr	e	24		Gal		0.44			Water	
Herb Product Name			EPA Reg	<mark>; </mark>	Product Rate UOM		UOM Additives			Rate	UOM	
Milestone			62719-5			Oz/A	Ac	INSIST 90)	12		Oz/Ac

Remarks: Bio-Resources, Inc contract botanist, Kendrick Moholt, on site during herbicide application and manual control.

Appendix E

2020 Construction Photos

Buil trout are dependent upon clean, cold water. Equipment in the dam's control house ensures that priority is given to supplying ample water to the river and fish.

Downstream

Small but Mighty

Maximum efficiency in a miniature project



In front of you is part of the Wallowa Falls Hydroelectric Project. It was constructed in 1921 to provide electricity to the communities of Joseph, Enterprise, Lostine, and Wallowa. This system continues to supply power to the region today.

This hydro-power project is part of a natural river system rich with fish and other aquatic species. To work in balance with nature, the amount of water in the forebay is closely measured to the 100th of an inch. This measurement is evaluated on a continuous basis to determine how much water can be diverted from the river to generate electricity. The diverted water flows through the penstock, dropping 1,000 feet in its travel down to the powerhouse. The energy of this moving water turns a single generator creating 1,100 kW of power.

During low water periods, priority is given to the river and less water is available to generate electricity. Gates, controlled remotely, regulate how much water is run through the penstock.

How does it work?

- The East Fork of the Wallowa River flows into the forebay. A forebay is a small reservoir.
- duen The dant holds back the river water to create the forebay. This allows river levels to be monitored.
- Astilling well, with a very sensitive float, measures the isvel of the water. It relays the measurement to a remote computer that controls a water valve in the penstock. The valve is opened or closed based on the amount of water available.
- neck Diverted water flows through the pensiock, picking up speed as it travels down the mountai to the powerhouse.
- they During high water events, such as rain storms and snow melt, excess water flows over the spillway.
- we have some river water flows through the bottom of the outer dam in a pipe called the low level outlet.
- terminimum in-stream flow" as it continuously feeds the river flow and assures adequate flow for fish and agaatic life

Photo 1: Forebay Interpretive Panel 1

kú-s

All life begins and ends with water: our mothers, the rivers, the rain. From the beginning of time to the end of time, the word we carry on our breath, the taste of this world on our tongues and our tears, is alive, is life, is kús.

Beth Piatote, Nez Perce

The Law of Nature

kú s hí wes wá ģis Water is life





In order to continue taking, we must continue giving. This moral covenant of reciprocity reflects how we, the Nez Perce, take responsibility for the water, the land, and the plants and animals. This obligation is the natural law, tamá-lwit.

From time immemorial, the presence of the Nez Perce is tied to this place. A bond so precious that our stories and beliefs honor all creatures, plants, the water, and the stars as our relatives. Water is the lifeblood which connects us and reminds us of our close relationship and our shared responsibility to respect the earth upon which we, the Nimilipuu, are born.

As you cross into the wilderness just up this trail, remember that as remote as this landscape may appear, it is likely that everywhere a human foot can go, a human foot has been.



Today instead of q'o 'yāc (sockeye), landloched sockeye called kokanee color the Wallowa River red each fall as they gather to spasm.

"The oockeye [salmon] were so plentiful at Wallows Lake that the fish would tickle the women's feet as they were trying to callect them." Rod Wheeler, New Perce

Photo 2: Forebay Interpretive Panel 2



Photo 3: Forebay Interpretive Signs Installed



Photo 3: Weir and box flume at tailrace outlet (June 5, 2020)



Photo 4: Trash rack upstream of road culvert on lower north tailrace channel (June 5, 2020)



Photo 5: Lower north tailrace channel (June 5, 2020)



Photo 6: Decommissioned south tailrace channel – seeded and mulched



Photo 7: Decommissioned south tailrace channel – lower crossing

Appendix F

2020 Intake Site Monitoring Memorandum

BIO-RESOURCES, INC



A competent and competitive environmental consulting firm since 1978.

Memo

2020 Intake Site Post Construction Monitoring Memo

Wallowa Falls Hydroelectric Project -Intake and Tailrace Modifications FERC No. 308

Wallowa Falls Hydro Intake and Tailrace Modifications DEQ File No.126336 /EPA No. ORR10F714 /DEQ Permit No. 33142

Special Conditions for Removal/Fill Permit No. 61630-RF

NATIONAL POLLUTANT DISCHARGE ELIMINATION SYSTEM STORMWATER DISCHARGE PERMIT NUMBER 1200-C

Construction activities, followed by installation of erosion control wattles, and revegetation efforts were conducted in the summer of 2019 at the Wallowa Falls Hydroelectric Project intake area. No major construction activity and little maintenance activity occurred in the following year (2020). An interpretive sign was installed along the hiking trail and a ground wire for the control house was installed on May 29, 2020. On this date evaluation of erosion control structures found the staked waddles around the construction laydown area were in place and functioning properly. Staked waddles at the bottom of the access road to the dam base had captured sediment over the winter but had not failed. As a precautionary measure, an additional 30 feet of erosion control wattle was added to the top of existing structures to provide protection through the next year.

An inspection of reclamation seeding at the Wallowa Falls Hydroelectric Project intake area was conducted by Bio-Resources, Inc. biologist, Kendrick Moholt, on July 27, 2020. Reclamation seeding was extremely successful on the access road to the dam base (Figures 1). The area of the construction laydown site also had successful germination of reclamation seed and the native seed bank. Though the vegetation on this shallow soiled, rocky area appears more sparsely covered than the adjacent access road, the ground cover has increased from pre-construction conditions (Figure 2). The construction laydown site is a low gradient area with course soils. These soils remain stable even after significant 2019/2020 rain events and spring snow melt.

Vegetative recovery of the disturbed area adjacent to the new discharge pipe from Royal Purple Creek (installed 2019) also appears adequate with no sign of erosion (Figures 3 and 4).

306 NE 1st Street Enterprise, OR 97828 Office: (541) 426-7200 E-mail: bioresources@eoni.com Web: bio-resourcesinc.com



Figure 1. Reclamation seeding on the access road to the dam base (photo- July 27, 2020).

Page 2 Bio-Resources, Inc.




Page 3 Bio-Resources, Inc.

Figure 2. Reclamation seeding on the construction laydown site (photo- July 27, 2020).



Page 4 Bio-Resources, Inc.

Figure 3. The discharge pipe from Royal Purple Creek installed 2019. (photo- July 27, 2020).



Page 5 Bio-Resources, Inc.

Figure 4. Junction of the existing and new discharge pipe from Royal Purple Creek. (photo- July 27, 2020).

Appendix G

Agency Comments

AGENCY	COMMENT	UTILITY RESPONSE
U.S. Fish and Wildlife Service Oregon Department of Environmental Quality Oregon Department of Fish and Wildlife	Turbidity - It appears that in 2020, PacifiCorp installed only one datasonde at both the upper and lower locations and again had issues with the upper turbidity device. The Service has recommended before, and continues to recommend, that two devices at both the upper and lower locations be used. Using two devices at each location, will allow for calibration of the devices to ensure they are recording accurate data. This issue has been ongoing, and we continue to recommend PacifiCorp ensure that all turbidity datasondes are installed in the best locations and working correctly.	In 2021 and proceeding years, PacifiCorp will deploy duplicate datasondes at both the upper and lower monitoring locations during the annual forebay flushing event.
U.S. Fish and Wildlife Service	Deviations and Unanticipated Events (Page 12, 7.0)-The Service recommends that PacifiCorp plan to complete the necessary Endangered Species Act consultation and other permitting steps as soon as possible to minimize risk, potential adverse impacts to bull trout and negate the need for fish salvage in 2021.	PacifiCorp plans to share conceptual designs for an engineered solution to prevent fish stranding in the West Fork Wallowa River side channel with the Service and other regulatory agencies in the first quarter for 2021.