


HIDDEN FALLS REGIONAL PARK Natural Resource Management Plan





This page intentionally left blank

HIDDEN FALLS REGIONAL PARK Natural Resource Management Plan

Prepared for:City of Saint PaulPrepared by:Great River Greening

Suggested Citation: Great River Greening (2019). Hidden Falls Regional Park: Natural Resource Management Plan.

©2018 by Great River Greening Great River Greening 251 Starkey Street, Suite 2200 St. Paul, MN 55107



Great River Greening (GRG) is a Minnesota nonprofit organization that leads community-based restoration of prairies, forests, and waters. Restoration efforts help preserve natural areas, protect clean air and water, and increase residents' access to healthy natural areas and sustainable open space. Working with partner organizations and governmental units, GRG has helped restore over 17,500 acres of natural habitat area in Minnesota.

Table of Contents

1.	Background and History of Site General Location Climate Geology Soils Pre-settlement Vegetation Post-settlement Land Use History	1 1 3 5 7 7
2.	Native Plant Community Assessment Species and Habitats of Concern Federal Species Protections Resource Threats Changing Weather Patterns Flooding Eastern Cottonwood Regeneration Invasive Species Non-management Erosion Habitat Complexes 11224 Boxelder-green ash (forest) with 11-25% impervious cover 13114 - 4% to 10% Impervious Cover with Perennial Grasses and Sparse Trees 13120 - 11% to 25% Impervious cover with perennial grasses with sparse trees. 13134 - Short grasses and mixed trees with 26-50% impervious cover 13120 - 51% to 75% impervious cover 21320- Hydric soils with planted, maintained or cultivated mixed coniferous/deciduous trees 32112 - Oak forest mesic subtype 32170 - Altered/non-native deciduous forest 32211 - Floodplain forest 32211 - Floodplain Forest Silver Maple subtype 81113 - Midwest dry limestone/dolostone cliff	15 177 18 18 18 18 18 18 18 18 18 18 18 18 21 21 21 21 22 23 24 24 25 26 28 30 32 32 32
3.	Natural Resources Management & Mission Sustainability Goals, Objectives and Strategies Goal 1: Manage a diverse bluff habitat Goal 2: Manage a diverse system of riparian habitats Goal 3: Invasive Species Control and Monitoring Goal 4: Balance between wildlife, habitat management and visitor use of Hidden Falls	35 35 35 36 38 38
Ap	opendix A: Soil Survey Report	41
Ар	Opendix B: Invasive and Noxious Terrestrial Plant ManagementCommon Buckthorn (Rhamnus cathartica)Glossy Buckthorn (Frangula alnus)Garlic Mustard (Alliaria petiolata)Honeysuckle (Lonicera tartarica, L. morrowii, L. x bella)Birdsfoot Trefoil (Lotus corniculatus)Burdock (Arctium minus)	55 57 57 58 59 61 61

Leafy Spurge <i>(Euphorbia esula)</i>	62
Crown Vetch (Coronilla varia)	63
Sweet Clover (Melilotus officinalis, M. alba)	64
Motherwort (Leonurus cardiaca)	65
Canada Thistle (Cirsium arvense)	65
Amur Maple <i>(Acer ginnala)</i>	66
Combined Maintenance Tables	67
Appendix C: Native Plant Communities of Minnesota Species Lists	71
FDs37: Southern Dry-Mesic Oak (Maple) Woodland	71
FFs59: Southern Terrace Forest	72
FFs68: Southern Floodplain Forest	73
MHs37: Southern Dry-Mesic Oak Forest	74
UPs13: Southern Dry Prairie	75
UPs14: Southern Dry Oak Savanna	76
WPs54: Southern Wet Prairie	77
Appendix D: Shelterwood Planting	79
References	81

Executive Summary

Executive Summary

Hidden Falls Regional Park is a 130 acre natural area park located in Saint Paul, Minnesota. It is comprised of floodplain forest and bluff land, and is within the Mississippi River Corridor Critical Area and the Mississippi National River and Recreation Area (MNRRA). Hidden Falls Regional Park is a refuge for many native wildlife species, and attracts thousands of visitors per year.

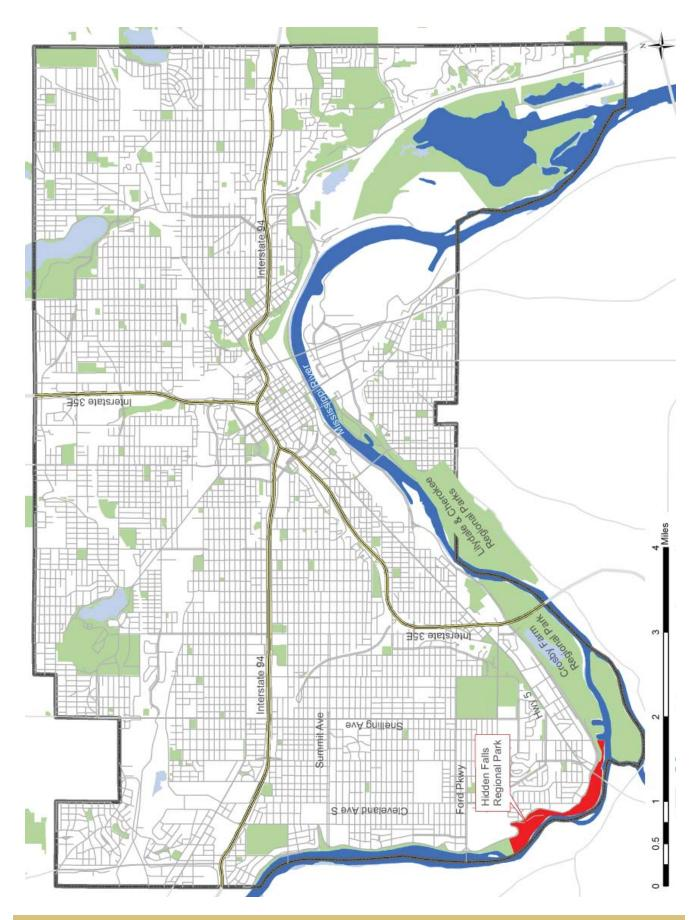
The Hidden Falls Regional Park Natural Resource Management Plan (NRMP) was developed to identify opportunities for managing native plant communities within the regional park, and provide the City of St. Paul staff recommendations for restoration and enhancement projects.

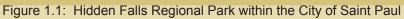
The goals and recommendations outlined in the NRMP are based on a review of aerial photography, soil data, topography, surficial geology data, and Minnesota Land Cover Classification System (MLCCS) data. In addition, plant community species composition, invasive species distribution and abundance, and potential restoration opportunities were evaluated through site visits. The NRMP describes current site conditions, key ecological features, management goals, and a framework to manage the natural resources within Hidden Falls Regional Park.

The most intact plant community within Hidden Falls Regional Park is the floodplain forest along the Mississippi River. Much of the remaining parkland within the floodplain is considered altered, and consists of minimal to no intact native habitat. The bluff area of the park is primarily comprised of oak forest or altered deciduous forest. The habitat in these areas tends to be overgrown and has a considerable amount of invasive species present. All native habitat types within the park rely on a disturbance regime, flooding, fire, and/or grazing. These disturbances have either been suppressed or are being altered by outside conditions such as changing weather patterns.

Management and enhancement of Hidden Falls Regional Park will be guided by an analysis of the conditions and constraints imposed due to its particular location of along the bluffs and floodplain of the Mississippi River in a dense urban area. The disturbance factors inherent with Hidden Falls' location have caused varying levels of degradation and invasion by nonnative species over time. Plant communities typical of the area at the time of European settlement have been altered due to development, suppression of natural disturbance regimes (fire and grazing), alteration of the hydrologic regime (damming?), and the introduction of invasive species Using these historic presettlement conditions as models for moving forward with the restoration and enhancement of future plant communities may not be desirable given the likelihood of ongoing disturbance and limitations to implementing appropriate disturbance regimes as needed in the future to maintain a given plant community. The restoration effort should instead target as outcomes, plant communities that are diverse (when that is a reasonable outcome), resilient, and sustainable.

Before committing to a restoration or enhancement project, the City should assess its capacity to not only implement a project, but also to manage the plant community over time. The actions taken in each management unit should be considered the beginning of a long-term commitment to manage the resource. Some of the disturbances impacting a given site may be ongoing and intractable, and persistent timely effort will be required to transition a habitat from a plant community dominated by invasive species to a more diverse and ecologically functional plant community. Initial efforts to remove invasive species from a site will have been in vain if resources for ongoing management are not committed for the long term.







1. Background and History of Site

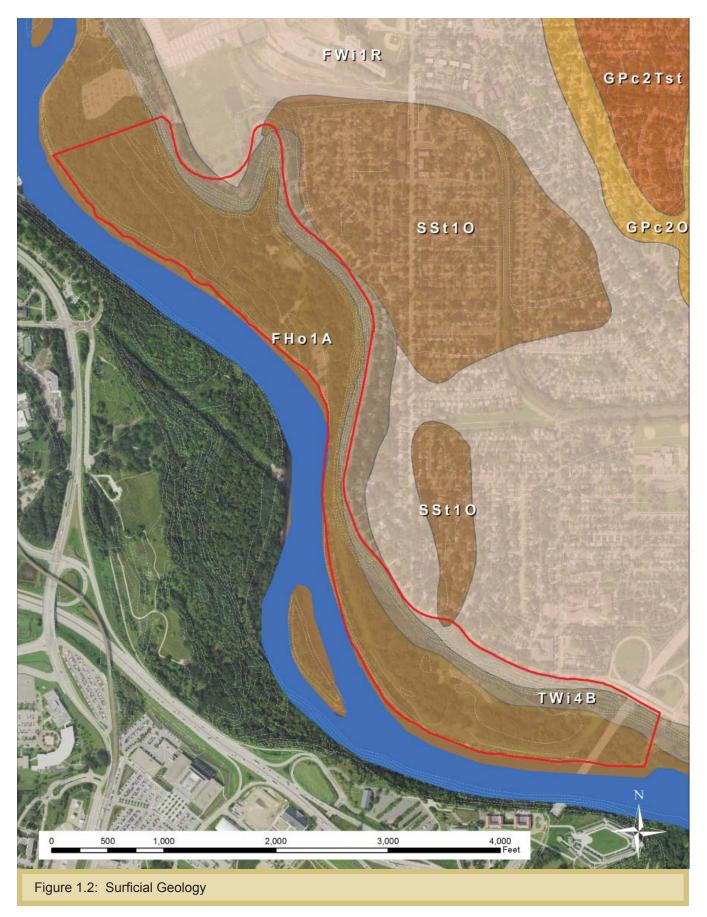
General Location

Hidden Falls Regional Park is located along the Mississippi River adjacent to Saint Paul's Highland neighborhood. It is part of a connected regional park system, running along the bluff and floodplain of the Mississippi River. This regional park corridor ends downstream near the Smith Avenue bridge on the adjacent bank of the river with Cherokee and Lilydale Regional Parks crossing back over the river to Victoria Park and Crosby Farm Regional Park. This system of 5 adjacent regional parks encapsulates about 1,460 acres of habitat corridor for wildlife and passive recreation for residents within the larger National Park Service's Mississippi National River and Recreation Area (MNRRA). The MNRRA Corridor protects a 72 mile and 54,000 acre area from Dayton and Ramsey, Minnesota to just downstream of Hastings, Minnesota. This includes the stretch that flows through Minneapolis and Saint Paul.

Today, Hidden Falls Regional Park encompasses 130 acres and 1.6 miles of shoreline and is an important natural area within the Mississippi River Corridor Critical Area and the Mississippi National River and Recreation Area. It is an oasis of floodplain forest along the Mississippi River visited by local residents and visitors using the park's trails throughout the year. Visitors utilize the park for hiking, fishing, running, bicycling, dog walking, bird watching, wildflower watching, picnics, and boating. The park is a significant stopover place for migrating songbirds and waterfowl traversing the Mississippi Flyway. The park also serves as an outflow for storm water from adjacent neighborhoods north and west of the park via storm sewers that end in the bluffs along the park's eastern edge.

Climate

Because of its location in North America, Minnesota experiences temperature extremes characteristic of a continental climate, with cold winters and mild to hot summers. The current regional climate is categorized as "Humid Continental" (Kottek et al. 2006). The Twin Cities region experiences some of the widest temperature ranges in the United States. With no natural barriers to block cold air from pouring south from Canada, the Twin Cities are subjected to arctic air masses throughout the winter months (NOAA). Likewise, because of the distance from moderating oceans, heat is able to build up over a large land expanse, which makes summer temperatures relatively hot. The regional eastern longitude allows Gulf currents to bring moist air into contact with hot summer days and heavy winter storms; hence the "Humid Continental" context. Minnesota is far from major sources of moisture and is in the transition zone between the moist East and the arid Great Plains, with seasonally distinct upper atmospheric patterns and temperatures and widely variable precipitation. Minnesota's highest and lowest temperature is the 11th largest variation of any U.S. state, and 3rd largest of any non-mountainous state (behind North Dakota and South



Hidden Falls Regional Park - City of St. Paul

Dakota). Annual average precipitation (from rainfall) in the Twin Cities is 32 inches, across the state the range is from around 35 inches in the southeast to 20 inches in the northwest (Table 1). Snow is the main form of precipitation from November through March, while rain is the most common the rest of the year. For the Saint Paul area:

Annual high temperature:	56.6°F
Annual low temperature:	37.5°F
Average temperature:	47.05°F
Average annual precipitation - rainfall:	32.4 inches
Days per year with precipitation - rainfall:	110 days
Annual hours of sunshine:	2710 hours
Av. annual snowfall:	51 inches

Table 1. Climate data for Minneapolis, MN - 55468 - 1981-2010. http://www.dnr.state.mn.us/climate/twin_cities/normals.html

Geology

Hidden Falls Regional Park's boundary straddles two ecological subsections. The northern half is within the Anoka Sand Plain while the southern half of the park lies in the Saint Paul-Baldwin Plains and Moraines, of which both subsections are part of the Eastern Broadleaf Forest Ecological Section (MNDNR, Ecological Classification System). The geomorphic classification of the land in the park crosses these two subsection.

The Anoka Sand Plain subsection is an area of droughty, sandy upland soils associated with oak barrens and openings (oak savanna) (*http://www.dnr.state.mn.us/ecs/222Mc/index.html, August 2018*).

The Saint Paul-Baldwin Plains and Moraines consists of a Superior Lobe end moraine complex (St. Croix Moraine). To the west, terraces associated with the Mississippi River separate the subsection from the Anoka Sand Plain subsection. The southern boundary coincides with the southern edge of the Rosemount Outwash Plain. This subsection is small and continues into Wisconsin. Although it is topographically low in comparison to other areas in the state, the subsection is dominated by a large moraine and areas of outwash plain. (<u>http://www.dnr.state.mn.us/ecs/222Md/index.html</u>, September 2018).

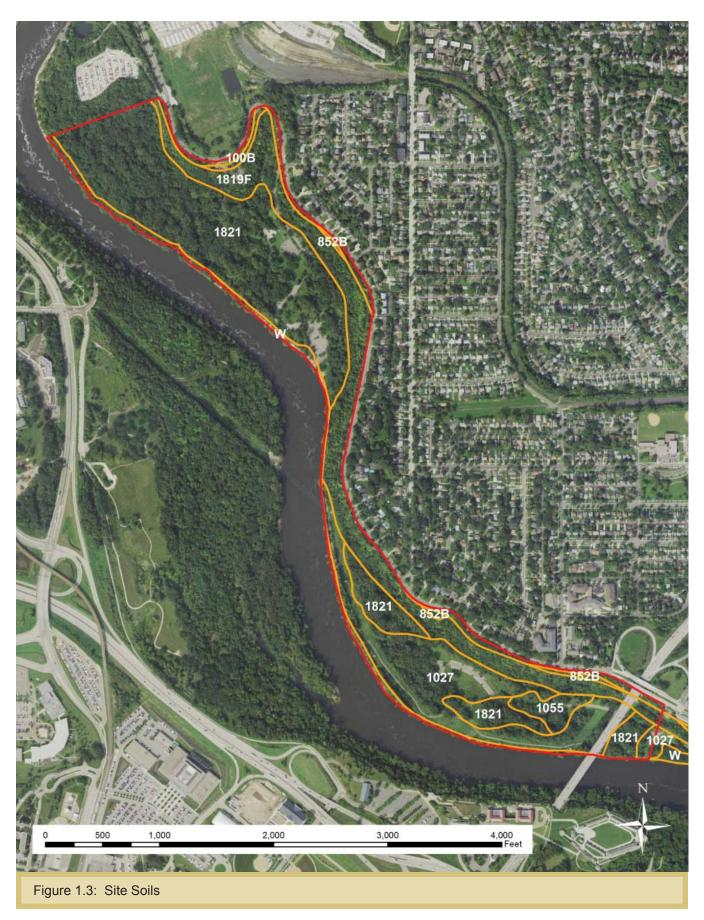
While Hidden Falls straddles both the Anoka Sand Plain and Saint Paul-Baldwin Plains and Moraines the specifics of the geology and vegetation of the site are different than the larger subsections. The characteristics are generalizations of the overall dominant traits of the subsections and these areas are typically a mosaic of vegetation types corresponding to variations in soils. With the majority of the park lying below the bluff line in the Mississippi River floodplain those variations in the make up of the out wash soils and floodplain forest habitat complex become evident. The upland area above the bluff line does follow the overall characteristics of the two subsections with vegetation being Oak Savanna, Oak woodland and prairie.

Geomorphic classification (figure 1.2)

FHo1A - (F) Fluvial, (Ho) Holocene Interglacial phase, (1) Level, Includes areas of little relief relative to adjacent topography such as lakes and outwash plains and flat terrain such as bogs and marshes, (A) Alluvium. FHo1A classification area overlays the Mississippi floodplain area at Hidden Falls which is an active fluvial process, an area that is associated with rivers and the deposits and landforms created by them. As a part of being a floodplain the soils are comprised of alluvium deposition. This refers to the clay, silt, sand and gravel left behind after flood waters rise and fall.

TWi4B - (T) Dissected Bedrock Terranes, (Wi) Wisconsonian Glacial phase, (4) Steep, includes abrupt peaks, sharply dropping hills or ridges which seriously hamper management efforts, (R) Terrace. TWi4B corresponds to the bluff area of Hidden Falls where there is exposed limestone bedrock.

FWi1R - (F) Fluvial, (Wi) Wisconsonian Glacial phase, (1) Level, Includes areas of little relief relative to adjacent topography such as lakes and outwash plains and flat terrain such as bogs and marshes, (R) Terrace.



Adjacent Geomorphic Classifications

SSt10 - (S) Superior Lobe, (St) St. Croix Glacial phase, (1) Level, Includes areas of little relief relative to adjacent topography such as lakes and outwash plains and flat terrain such as bogs and marshes, (O) Outwash.

GPc2O - (G) Grantsburg Lobe, (Pc) Pine City Glacial phase, (2) Rolling to undulating, includes areas exhibiting variable relief over broad reaches including till plains and gently rolling terrain such as hills or ridges which will not seriously hamper management efforts, (O) Outwash.

GPc2Tst - (G) Grantsburg Lobe, (Pc) Pine City Glacial phase, (2) Rolling to undulating, includes areas exhibiting variable relief over broad reaches including till plains and gently rolling terrain such as hills or ridges which will not seriously hamper management efforts, (T) Till plain, (st) Stream washed.

Soils

According to the Ramsey County Soil Survey (NRCS, 2018), seven soil classifications occur within Hidden Falls Regional Park (figure 1.3). Overall soils on the bluffs tend to be shallow with limestone outcrops in the flood plain soils tend to be deposits of sandy alluvium. A brief description of the soil types compiled from the soil survey are below. The full custom soil report is include in appendix A for further information.

Copaston Loam (100B) - This soil tends to be well drained and formed a layer of glacial drift over hard sandstone or limestone bedrock. Native vegetation is tall grass prairie.

Urban Land –Copaston Complex (852B) - This soil tends to be disturbed, well drained and formed a layer of glacial drift over hard sandstone or limestone bedrock. Native vegetation is tall grass prairie.

Udorthents, wet substratum (1027) - This soil tends to be moderately well drained and in areas where the parent soil has been cutaway or covered with gravelly fill material. The soil is typically located in glacial fluvial deposits or moraines. Wet substratum soils tend be bordering existing wetland areas. *(neosoil.com, 2018)*

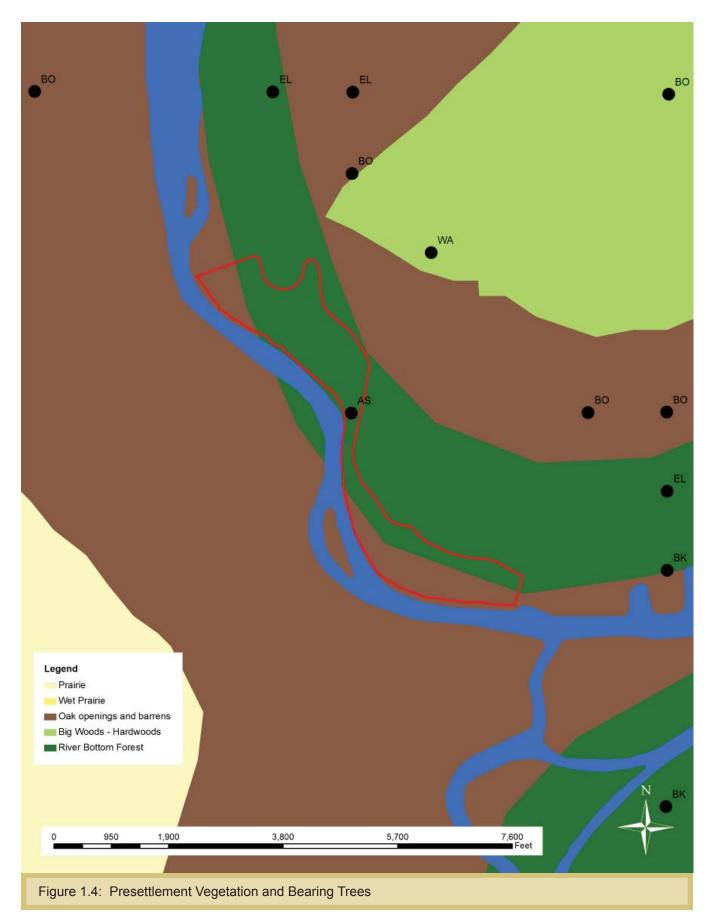
Urban Land (1039) - This is soil that has been altered by or obscured by urban work or structures

Aquolls and Histosols, ponded (1055)

Aquolls - Very poorly drained depressions with till parent material. Histosols - Very poorly drained depressions with organic parent material.

Dorerton–Rock outcrop complex (1819F) - This complex is comprised of very steep, well drained soils and rock outcrops along river and stream valleys. Typically outcrops are comprised of Limestone bedrock. Dorerton soil tends to be a loamy sediment (sandy to gravelly clays). The vegetation tends to be in native hardwood stands as the soils are poor for agriculture or building/site development (*Soils Survey Washington and Ramsey Counties, 1980*).

Alganese Loamy Sand (1821) – These soils tend to be poorly drained and developed in sandy alluvium on floodplains. The dominant texture is sand but fine sand, silt and loam also occur (Soils Survey Washington and Ramsey Counties, 1980).



Pre-settlement Vegetation

Between 1929 -1930 Francis J. Marschner mapper the pre-settement vegetation of Minnesota. His interpretation was based on notes from the Public Land Survey conducted from 1847-1907. Marschner's Map gives ecologists, natural resource managers and others a snap shot of what the land looked like prior to European settlement (*http://www.dnr. state.mn.us/volunteer/janfeb03/mystery.html, 20130828*).

From looking at the pre-settlement vegetation map of Hidden Falls (figure 1.4), coupled with the bearing tree information from the Public Land Survey, it becomes evident that the larger landscape complexes were a mosaic of River Bottom Forest within the floodplain of the Mississippi River and Oak Openings and Barrens on the terrace edges of the park. An area of "Big Woods," Marschner's generic term for hardwood forest, was mapped farther east on rolling Des Moines lobe deposits outside the glacial river valley (Marschner 1974).

River bottom forest consisted predominantly of floodplain forest dominated by elm, ash, cottonwood, box elder, silver maple, willow, aspen and hackberry. American elms were common bearing trees in this community.

Oak openings and barrens consisted predominantly of scattered trees and groves of oaks in scrubby form with patches of open prairie and areas of brush and thickets. Present day communities in this category include oak savannas and woodlands.

Marschner's boundary between river bottom forest and oak openings and barrens along the east side of the park does not coincide exactly with the terrace edge that forms the bluffs along the east edge of the park. This is an error of scale: Marshner's map was created on a very large scale and the boundary lines between vegetation units are not accurate within several hundred feet. The vegetation currently present at Hidden Falls clearly demonstrates that the original vegetation of the bluffs and the terrace above the bluffs was part of the oak openings and barrens region. Prairie plants remaining from past savannas are still hanging on along the tops of the bluffs. The lower half of the bluffs may have been more of a mesic forest rather than savanna, as these areas are presently dominated by red oaks and contain a dry-mesic to mesic shade tolerant flora. The pre-settlement river bottom forest was clearly confined to the low floodplain below the bluffs.

Post-settlement Land Use History


Hidden Falls Regional Park dates back to 1887, when the area was selected by Horace Cleveland as one of the City of Saint Paul's four original park areas. No major improvements were made to the site, aside from a tree nursery, until 1936-37 when the Works Progress Administration (WPA) carried out a site improvement program. In the 1960's Hidden Falls took on much of its present form (*www.stpaul.gov, 2018*).

An aerial photo from 1937 (figure 1.5) shows the beginnings of a network of trails and roads constructed with in the parks borders. The adjacent land is still sparsely populated with some tree groves closer to the park border. There is a large area along the southwestern riverbank that is showing quite a bit of disturbance at this time with a lack of vegetative cover. By 1951 (figure 1.6) this same area appears to have reforested some and there is more passive recreational use in the area. In 1961 the Fort Snelling Tunnel, on the opposite bank, was completed allowing Highway 5 to pass under the fort site (Figures 1.7 & 1.8). This shifted the bridge configuration, which used to be just south of the Hidden Falls boundary, to passing over the southern portion of the park. At some point between 1960 and 1970 the marina that abutted the southern boundary of the park was abandoned and began to fill in and revegetate. By 1970 the southern entrance, as its location exists today, was established. Overall, the aerials over the years (figures 1.5 -1.11), indicate that canopy vegetation is fairly consistent with slight changes as various areas of the park were developed for lawns, trails, and roads.




Figure 1.5: 1937 Aerial Photograph


(MN Historical Photographs Online, John R Borchert Map Library)




Hidden Falls Regional Park - City of St. Paul




Hidden Falls Regional Park - City of St. Paul



Hidden Falls Regional Park - City of St. Paul





Hidden Falls Regional Park - City of St. Paul -



Hidden Falls Regional Park - City of St. Paul



2. Native Plant Community Assessment

Habitat units within Hidden Falls Regional Park (figures 2.1 and 2.4) that have not experienced a lot of manipulation or direct impact from humans are in a better state. This tends to be the floodplain forest areas that are able to withstand the seasonal flooding that occurs from the Mississippi River. Invasive species presence tends to be in areas that have seen more alterations or are not being maintained in their natural disturbance regime (ie flooding, grazing, fire, etc.). Management of invasive species will prove challenging due to the topography of the site and the seasonal flooding that brings seeds (garlic mustard, reed canary, etc..) on to the property. The City is working on closing openings in the canopy with shelterwood pocket plantings as laid out in the Crosby Farm Park Report. This will be a continuing technique throughout the park as the green ash population is showing signs of stress and die back due to emerald ash borer.

Due to the similarity in habitat type, land use and connectivity, the plant community quality ranking that was used for the Crosby Farm Park Report was also employed at Hidden Falls. The condition of land cover types in the 2004 inventory has been summarized in a scale ranging from A to D (Figure 2.1). This scale is loosely based on the methodology used to rank native plant community occurrences by the Minnesota DNR, but does not use the same criteria. The criteria used in this inventory are as follows:

- A: Excellent: Areas of native plant communities undisturbed by modern human activity.
- B: Good: Areas of native plant communities with moderate disturbance but nearly intact species diversity. This includes floodplain forest stands that have recovered continuous tree canopy cover.
- C: Fair: Areas of native plant communities with high past disturbance or invasion of exotic species that has significantly reduced native species diversity and altered community structure.
- D: Poor: Not an example of a native plant community. Dominated by invasive or exotic species with a very low diversity of native species. Includes formerly cultivated, cleared, or constructed sites.

Hidden Falls Regional Park has had moderate to severe disturbance to the natural habitat from past and current human activity (trails, parking lots, managed lawn, transmission line right of way, highway 5 bridge, stormwater outflow, etc..). A few places in reasonably good condition (B rank) include the floodplain forested areas with a continuous canopy of mature silver maples. About half of the bluff slopes are in fair condition (C rank) due to buckthorn invasion and slope erosion. D ranked areas include most of the floodplain that has been planted with turf grass or paved and bluff areas showing severe invasive infestation.

Hidden Falls Regional Park - City of St. Paul



Species and Habitats of Concern

There are several State-listed animal and plant species that have been documented in the Mississippi area adjacent to Hidden Falls. A species is considered a **species of special concern** if, although the species is not endangered or threatened, it is extremely uncommon in Minnesota, or has unique or highly specific habitat requirements and deserves careful monitoring of its status. <u>http://www.dnr.state.mn.us/ets/index.html</u>

	-			
Common name	Scientific name	Last observed	Status	Category
Paddlefish	Polyodon spathula	2004	Threatened	Vertebrate animal
Mucket	Actinonaias ligamentina	2008	Threatened	Invertebrate animal
Black Sandshell	Ligumia recta	2008	Special Concern	Invertebrate animal
Bell's Vireo	Vireo bellii	1980	Partners in Flight Continental Watchlist	Vertebrate animal
Purple Wartyback	Cyclonaias tuberculata	2001	Threatened	Invertebrate animal
Spike	Elliptio dilatata	1988	Special Concern	Invertebrate animal
Blue Sucker	Cycleptus elongatus	2003	Special Concern	Invertebrate animal

Federal Species Protections

Although no longer a listed federal endangered or threatened species, bald eagles are still protected by the Bald and Golden Eagle Protection Act, the Migratory Bird Treaty Act, and the Lacey Act.

Bald and Golden Eagle Protection Act

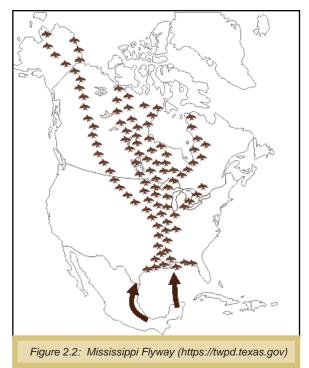
This law, passed in 1940, provides for the protection of the bald eagle and the golden eagle by prohibiting the take, possession, sale, purchase, barter, offer to sell, purchase or barter, transport, export or import, of any bald or golden eagle, alive or dead, including any part, nest, or egg, unless allowed by permit . "Take" includes pursue, shoot, shoot at, poison, wound, kill, capture, trap, collect, molest or disturb.

Migratory Bird Treaty Act

The Migratory Bird Treaty Act is a Federal law that carries out the United States' commitment to four international conventions with Canada, Japan, Mexico, and Russia. Those conventions protect birds that migrate across international borders. The take of all migratory birds, including bald eagles, is governed by the Migratory Birds Treaty Act's regulations. The Migratory Bird Treaty Act (MBTA) prohibits the taking, killing, possession, transportation, and importation of migratory birds, their eggs, parts, and nests except as authorized under a valid permit. See figure 2.2 Mississippi migratory flyway.

Lacey Act

Protections provided by the Lacey Act will continue even though the bald eagle has been delisted under the Endangered Species Act. This law, passed in 1900,



protects bald eagles by making it a Federal offense to take, possess, transport, sell, import, or export their nests, eggs and parts that are taken in violation of any state, tribal or U.S. law." (www. fws.gov/midwest/eagle/, January 2017).

For more information on the Bald and Golden Eagle Protection Act, the Migratory Bird Treaty Act, and the Lacey Act refer to the U.S. Fish and Wildlife Service's website regarding federal laws that protect bald eagles. <u>www.fws.gov/midwest/eagle/protect/index.html#3</u>

Resource Threats

Hidden Falls Regional Park is subject to a variety of threats to its natural and cultural resources. Some are global in scope and others are specific to the plant communities of urban areas. While many of these threats are beyond the City's ability to fully address, they can be mitigated through appropriate management, maintenance, and enhancement. None of the threats are mutually exclusive. All, in one way or another, relate to and influence other threats.

Changing Weather Patterns

Studies show increasing ecological change and stress in Earth's biosphere due to warming temperatures. As a result, systems and patterns are changing, and some species are adapting by migrating into areas they did not previously occupy. Animal and plant species are experiencing increasing competition for resources. Short term and long term management strategies need to be flexible enough so they can be adapted accordingly.

Flooding

Flooding is a natural occurrence with the Mississippi River floodplain. Historically the river floods in the spring after snow melt and spring rains. In more recent times flooding is occurring during the summer and fall due to changing weather systems and more frequent large rain events. This off season flooding is disruptive to native plants and animal's lifecycles that have adapted to the seasonal flooding.

Eastern Cottonwood Regeneration

While it can be viewed as a "messy" tree for planting in urban areas, the eastern cottonwood (*Populus deltoides*) is an important tree in the river valley system. There has been research conducted by Mississippi Park Connection, National Park Service and partner organizations on regeneration of the eastern cottonwood in the floodplain of the Mississippi River in Minnesota. Findings are showing that in the floodplain there are many large mature cottonwood trees reaching the end of their lifespan, with few seedlings or younger cottonwoods to take their place. Speculation points to changing weather and flood timing as possible reasons for this decline in younger plants. For wildlife, it is the preferred nesting tree for bald eagles, it also provides nesting habitat to other birds including woodpeckers, owls, and songbirds, and provides antimicrobial resin that protects bees. The value of cottonwoods and what is necessary to ensure regeneration should be considered on any planting/reforestation with in the floodplain.

Invasive Species

Undesirable, invasive species are plants, animals, insects that are introduced from other areas and are able to thrive and out compete native species, due to the lack of biological controls. They tend to establish in disturbed areas and can then quickly spread into less disturbed areas. The low diversity that comes as a by-product of the invasion and establishment leads to a steady decline in the overall biodiversity of natural areas.

Several invasive species, mostly exotic, have become established in the Hidden Falls area, and have the potential to negatively affect the diversity and quality of the habitats and wildlife in the valley. A few of the common invasive species at Hidden Falls include: common buckthorn, glossy buckthorn, exotic honeysuckle, garlic mustard, reed canary grass. Box elder is one aggressive native specie that has become invasive in the valley and has the potential to cause problems.

Other invasive threats, such as insects, are also having an impact on the natural resources. With the documented occurrence of Emerald Ash Borer in the City and larger metropolitan area there is concern for the regions large Green Ash population and how to react. Other potential non vegetative invasive species such as Gypsy Moths are of concern and trends will need to be monitored.

Non-management

Non-management, or inaction, will lead to further degradation of the site. The potential for increased pressure from invasive species and possibly exotic species to continue encroaching on the various habitat types due to the lack of disturbance, and an engrained maintenance program, is great.

Erosion

Erosion is a natural process and should be expected to some extent in a floodplain system located along a major river system. With urbanization this process can be sped up without preemptive measures in place. Most of the erosion within Hidden Falls Regional Park is due to either off site land use practices, in regards to storm water management that culminates within the park, or related to foot traffic that tramples vegetation and destabilizes soil.

In regards to storm water there are several outfall areas from storm water pipes that discharge along the bluff line. At all of these locations there is some form of erosion along the bluff line as well as in the adjacent floodplain as water flows to the Mississippi River after rain fall events. The most prevalent erosion related to storm water outfall is where the main falls, that is the parks namesake, are located and the stream course



Figure 2.3: Bank erosion from Hidden Falls storm outflow

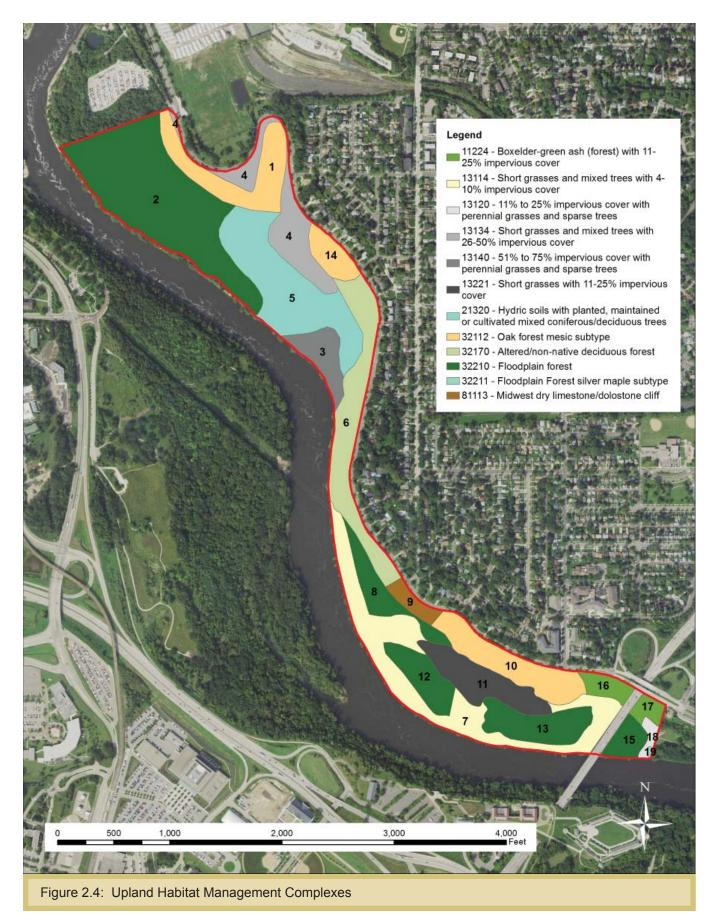
that is associated with it. There is evidence of undercutting of the concrete chute in the upper portions of the outfall, where a lot of the WPA walls and steps are located. Between the concrete chute and first trail crossing on the east side, the channel shows signs of severe cut banks and failing bank stabilization practices (figure 2.3). At the western trail crossing and the Mississippi River there is moderate erosion but here the creek enters the floodplain and appears that the discharge is able to spread out and disperse across the landscape.

Throughout the site there are signs of erosion related to foot traffic. Within the park there are several variations of how foot traffic erosion occurs:

- 1. Some of this is due to visitors going off trail exploring the less visited part of the park.
- 2. Visitors walking around fallen trees that are blocking the existing trail.
- 3. Lack of connection to trail entrances from parking areas.

Human facilitated erosion can be managed to minimize further accelerated erosion of the bluff and floodplain. Controls/management techniques may include:

- 1. Constructing stable conveyance systems down the slope for storm sewer systems. Pipes, high velocity chutes, and in some instances, vegetated swales may be needed. Reducing the number of storm sewer discharge points by collecting runoff above the bluff to single points of flow down the bluff may be needed.
- 2. Planting denuded areas (trails and bare slopes) with plant materials that will promote infiltration and stable soil structure.
- 3. Applying stable materials for footpaths that will diffuse water flow, resist compaction and disintegration from human foot traffic.
- 4. Redirecting flows away from trails to avoid concentrated flow.
- 5. Assessing the trail network and providing clear access and signage to trailheads, as well as removing fallen trees from trails as soon as possible.



Habitat Complexes

Habitat complex areas are categorized by their Minnesota Land Cover Classification System (MLCCS) code and associated polygon id number, referenced in figure 2.4. Management comments are made for the habitat complex as a whole after individual polygon descriptions. Habitat species lists from <u>Native Plant Communities of Minnesota</u> are included in Appendix C for reference.

11224 Boxelder-green ash (forest) with 11-25% impervious cover

Predevelopment vegetation with a matrix of 11% to 25% impervious cover, see classification number **32170** for vegetation definition (*Minnesota Land Cover Classification System – User Manual, MnDNR, pg.80*).

Polygon:16 MLCCS Code: 11224	Habitat Grade: D	(FDs37, MHs37)
------------------------------	------------------	----------------

Description: This is a disturbed habitat community with the highway 5 bridge bisecting the unit and containing the southern entrance road into the park. The canopy contains green ash that are in decline. The shrub layer is heavily dominated by common buckthorn.

Canopy layer vegetation:

Green ash (*Fraxinus pennsylvanica*), basswood (*Tilia americana*), cottonwood (*Populus deltoides*)

Sub-canopy & shrub layer vegetation:

Common buckthorn (*Rhamnus cathartica*), staghorn sumac (*Rhus typhina*)

Ground layer vegetation:

Canadian wood nettle (*Laportea canadensis*), snakeroot (*Ageratina altissima*), jewelweed (*Impatiens capensis*), Virginia creeper (*Parthenocissus quinquefolia*), wild grape (*Vitis riparia*), garlic mustard (*Alliaria petiolata*), creeping Charlie (*Glechoma hederacea*)



Figure 2.5: Understory with buckthorn (polygon 16)

(FDs37, MHs37)

Polygon:17 MLCCS Code: 11224 Habitat Grade: C

Description: Situated upland from the floodplain and surrounded by the entrance to the park. Overall there appears to be a low density of invasive species. Common buckthorn is present with few large specimens but scattered seedlings. Just as in polygon 16 there are declining green ash in this unit as well

Canopy layer vegetation:

Boxelder (Acer negundo), basswood (Tilia americana), green ash (Fraxinus pennsylvanica)

Sub-canopy & shrub layer vegetation:

Common buckthorn (Rhamnus cathartica), staghorn sumac (Rhus typhina)

Ground layer vegetation:

Jewelweed (*Impatiens capensis*), common buckthorn seedlings (*Rhamnus cathartica*), blue violets (*Viola sororia*), common wood sedge (*Carex blanda*), Virginia creeper (*Parthenocissus quinquefolia*), Canadian wood nettle (*Laportea canadensis*), creeping Charlie (*Glechoma hederacea*), garlic mustard (*Alliaria petiolata*)

Management Comments Polygon 16 & 17:

1. Monitoring and removal of woody invasive species such as buckthorn. Heavy infestations of buckthorn on slopes and bluffs can lead to bare soils prone to erosion and management should only be undertaken if resources are in place for a sustained effort. On steeper bluff slopes, material should be cut into 3 foot lengths, in order to make ground contact, and left on the slope to decay. This debris will aid in minimizing erosion of bare soils from rainfall as well as potential erosion caused from dragging material off site. Seeding of native graminoids with a cover crop (oats or winter wheat) should be facilitated after a cutting

operation to promote fine root structure in the soil. Native forb and shrub species can be planted at a later time when the woody invasive infestation is deemed under control.

- Monitor green ash for signs of emerald ash borer. Where feasible and where snags could be a potential
 public safety hazard declining ash populations should be removed following State of Minnesota quarantine
 regulations.
- 3. In openings created by clearing or thinning native shade canopy trees should be promoted to deter invasives and enhance habitat. Planting a more diverse species composition will help with resiliency in the canopy utilizing the species list for FDs37: Southern Dry-Mesic Oak (Maple) Woodland and MHs37: Southern Dry-Mesic Oak Forest in the *Native Plant Communities of Minnesota*.
- 4. In areas of bare soil, plant native ground layer species (graminoids and forbs) to stabilize soils and enhance diversity. Utilize plants that are able to compete with invasive species or that will make management easier.

13114 - 4% to 10% Impervious Cover with Perennial Grasses

and Sparse Trees

Areas of short grasses with a matrix of 4% to 10% impervious cover. Planted grass species typical of "turf" (bluegrass, fescue, etc). Species composition is typical of regular and frequent mowing, with mixed planted/pre-development trees and/or shrubs (*Minnesota Land Cover Classification System – User Manual, MnDNR, pg.88*).

Polygon:7 MLCCS Code: 13114 Habitat Grade: C

Description: Common buckthorn accounts for 50% of the shrub layer cover. A lot of the species are in large clumps along the river. There is a lot of erosion from flooding along the bank of the river. It appears that willow staking was done along the shore. The topography becomes steep further upstream. A larger portion of this unit is kept mowed due to overhead transmission lines. This produces a challenge in reestablishing a canopy or maintaining volunteer tree species in the subcanopy/shrub layer along the river.

Canopy layer vegetation:

Green ash (*Fraxinus pennsylvanica*), cottonwood (*Populus deltoides*), white mulberry (*Morus alba*)

Sub-canopy & shrub layer vegetation:

Common buckthorn (*Rhamnus cathartica*), bur oak (*Quercus macrocarpa*), staghorn sumac (*Rhus typhina*), amur maple (*Acer ginnala*), Siberian elm (shrub layer), honeysuckle (*Tartarian sp*.)

Ground layer vegetation:

Mowed turf grass, giant ragweed (*Ambrosia trifida*), Canada goldenrod (*Solidago canadensis*), wild grape (*Vitis riparia*), Virginia creeper (*Parthenocissus quinquefolia*), wild cucumber (*Echinocystis lobata*)

Management Comments Polygon 7:

- 1. Removal of woody invasive species such as buckthorn, amur maple, Siberian elm, and honeysuckle. Infestations are located along the edges or riverbank of the unit.
- 2. Reconnect the tree canopy between floodplain polygons 8, 12, and 13. This will help reduce fragmentation and edge with in the floodplain. Whether it was promoted or not there seems to have been considerable canopy closure already between units 8 and 12 since 1991. Planting a more diverse species composition will help with resiliency in the canopy similar to the species planted in polygon 5, utilizing the species list for FFs59: Southern Terrace Forest and FFs68: Southern Floodplain Forest in the *Native Plant Communities of Minnesota*.
- 3. Utilize way finding signage and trail marking to direct visitors from parking area to larger trail system. This will concentrate visitors impact towards existing trails and minimize impact to adjacent higher habitat value areas.



(FFs59, FFs68)

Figure 2.6 Cottonwoods in mowed area (polygon 7)

4. Evaluate the need for mowed turf throughout unit. If it is deemed to be unnecessary for visitor use conversion to a mesic/wet prairie would be appropriate. WPs54: Southern Wet Prairie species list from *Native Plant Communities of Minnesota* would be appropriate.

13120 - 11% to 25% Impervious cover with perennial grasses

with sparse trees.

Areas where the sum of buildings, pavement and other impermeable surfaces averages 11% to 25% of the total cover and the vegetation cover is dominated by grasses with few trees (*Minnesota Land Cover Classification System – User Manual, MnDNR*, pg.89).

Polygon:18 MLCCS Code: 13120 Habitat Grade: D (FFs59, FFs68)

Description: This polygon contains the road that leads to the south entrance parking lot, paved trails, and mowed areas leading to the river.

Canopy layer vegetation:

Cottonwood (Populus deltoides), silver maple (Acer saccharinum), boxelder (Acer negundo)

Ground layer vegetation:

Turf grass

Management Comments Polygon 18:

- 1. Due to the presence of invasive species in adjacent units. The unit should be monitored and treated as they are documented.
- Reconnect canopy and/or ground layer between floodplain units 15, 16, and 18. This will reduce fragmentation and edge with in the floodplain. Planting a more diverse species composition will help with resiliency in the canopy similar to the species planted in polygon 5, utilizing the species list for FFs59: Southern Terrace Forest and FFs68: Southern Floodplain Forest in the *Native Plant Communities of Minnesota*.

13134 - Short grasses and mixed trees with 26-50% impervious cover

Areas of short grasses with a matrix of 26% to 50% impervious cover. Planted grass species typical of 'turf' (bluegrass, fescue, etc). Species composition is typical of regular and frequent mowing, with mixed planted/predevelopment trees and/or shrubs (*Minnesota Land Cover Classification System – User Manual, MnDNR, pg.90*).

Polygon:4 MLCCS Code: 13134 Habitat Grade: D (FDs37, MHs37)

Description: This area is comprised in large part by the paved road and trail entrance into the park.

Canopy layer vegetation:

Bur oak (Quercus macropcarpa), silver maple (Acer saccharinum)

Sub-canopy & shrub layer vegetation:

Common buckthorn (*Rhamnus cathartica*), green ash (*Fraxinus pennsylvanica*), red maple (*Acer rubrum*), American elm (*Ulmus americana*), basswood (*Tilia americana*)

Ground layer vegetation:

Turf grass

Management Comments Polygon 4:

1. Monitoring and removal of woody invasive species such as buckthorn. Heavy infestations of buckthorn



Figure 2.7: Storm drain culvert (polygon 4)

on slopes and bluffs can lead to bare soils prone to erosion and should only be undertaken if resources are in place for a sustained effort. On steeper bluff slopes material should be cut into 3 foot lengths, in order to make ground contact, and left on the slope to decay. This debris will aid in minimizing erosion of bare soils from rainfall as well as potential erosion caused from dragging material off site. Seeding of native graminoids with a cover crop (oats or winter wheat) should be facilitated after a cutting operation to promote fine root structure in the soil. Native forb species can be planted at a later time when buckthorn infestation is deemed under control.

2. Monitor green ash for signs of emerald ash borer. Where feasible and where snags could be a potential public safety hazard declining ash populations should be removed following State of Minnesota guarantine regulations.



Figure 2.8: Typical bluff vegetation (polygon 4)

- 3. Below the bluff line promote native shade canopy trees to deter invasives and enhance habitat. Promote recruitment of more desirable tree species by removing box elder, and other less desirable trees or invasive/exotic species that may be shading and suppressing seedlings. Planting a more diverse species composition will help with resiliency in the canopy utilizing the species list for FDs37: Southern Dry-Mesic Oak (Maple) Woodland and MHs37: Southern Dry-Mesic Oak Forest in the *Native Plant Communities of Minnesota*.
- 4. On top of the bluff, promote native species to deter invasives and enhance habitat. Promote recruitment of more desirable species by removing less desirable species or invasive/exotic species that may be shading and suppressing native species. Planting a more diverse native species composition will help with resiliency utilizing the species list for UPs13: Southern Dry Prairie Woodland and UPs14: Southern Dry Savanna in the *Native Plant Communities of Minnesota*.

13140 - 51% to 75% impervious cover with perennial grasses

and sparse trees

Areas where the sum of buildings, pavement and other impermeable surfaces averages 51% to 75% of the total cover and the vegetation cover is dominated by grasses with few trees (*Minnesota Land Cover Classification System – User Manual, MnDNR, pg.90*).

Polygon:3 MLCCS Code: 13140 Habitat Gradee: D (FFs59, FFs68)

Description: This is the boat launch, parking lot and surrounding mowed lawn.

Canopy layer vegetation:

Silver maple (Acer saccharinum), cottonwood (Populus deltoides), and boxelder (Acer negundo)

Ground layer vegetation:

Turf grass

Management Comments Polygon 3:

1. Promote native shade canopy trees to enhance habitat diversity. Plant and promote recruitment of more desirable tree species by removing less desirable trees species that may be shading and suppressing seedlings. Refer to specie list in *Native Plant Communities of Minnesota* for FFs59: Southern Terrace Forest and FFs68: Southern Floodplain Forest.

13221 - Short grasses with 11-25% impervious cover

Areas where the sum of buildings, pavement and other impermeable surfaces averages 11% to 25% of the total cover, and the vegetation cover is dominated by planted grass species typical of 'turf' (bluegrass, fescue, etc). Species composition is typical of regular and frequent mowing. These grasses are regularly maintained to heights below one foot (*Minnesota Land Cover Classification System – User Manual, MnDNR, pg.91*).

Polygon: 11 MLCCS Code: 13221 Habitat Grade: D

Description: This unit is primarily mowed turf grass and creeping Charlie with picnic tables adjacent to a parking lot. Large shade producing trees such as cottonwood and silver maple dominate the canopy. This unit creates fragmentation of the floodplain from polygons 8, 12, and 13 with little reason for some of the mowing to the north.

Canopy layer vegetation:

Cottonwood (*Populus deltoides*), silver maple (*Acer saccharinum*)

Ground layer vegetation:

Turf grass, creeping Charlie (Glechoma hederacea)

Management Comments Polygon 11:

- 1. Look at possibility of reduction of turf area at this entrance as it seems to be less utilized than the northern entrance.
- 2. Reconnect the tree canopy between floodplain polygons 8, 12, and 13. This will help reduce fragmentation and edge with in the floodplain. Whether it was promoted or not there seems to have been considerable canopy closure already between units 8 and 12 since 1991. Planting more diversity of species composition will help with resiliency in the canopy similar to the species planted in polygon 5, utilizing the species list for FFs59: Southern Terrace Forest and FFs68: Southern Floodplain Forest in the *Native Plant Communities of Minnesota*.
- Utilize way finding signage and trail marking to direct visitors from parking area to larger trail system. This
 will concentrate visitors impact towards existing trails and minimize impact to adjacent higher habitat value
 areas.
- 4. Evaluate the need for mowed turf throughout unit. If it is deemed to be unnecessary for visitor use conversion to a mesic/wet prairie would be appropriate. WPs54: Southern Wet Prairie species list from *Native Plant Communities of Minnesota* would be appropriate.

21320- Hydric soils with planted, maintained or cultivated mixed

coniferous/deciduous trees

Areas where surface water is present for brief or extended periods during the growing season. The water table may or may not be near the surface and may have been artificially lowered. Common of this classification are drained or partially drained wetlands, where vegetation has been converted to upland varieties. Hydrophytic vegetation may still be present (*Minnesota Land Cover Classification System – User Manual, MnDNR, pg.99*).

Polygon: 5 MLCCS Code: 21320 Habitat Grade: D (FFs59, FFs68)

Description: This unit is the northern parking area and north pavilion. It is surrounded by mowed turf grass. The ash trees in this area have been removed, and replaced with saplings of 8 tree species: Basswood, black walnut, cottonwood, hackberry, Kentucky coffeetree, river birch, and swamp white oak. As well as 4 shrub species: Nannyberry, elderberry, Missouri gooseberry and pagoda dogwood. The other trees in this area are large, shade producing trees.

Canopy layer vegetation:

Silver maple (Acer saccharinum), cottonwood (Populus deltoides), boxelder (Acer negundo)

Sub-canopy & shrub layer vegetation:

Basswood (*Tilia americana*), black walnut (*Juglans nigra*), cottonwood (*Populus deltoides*), hackberry (*Celtis occidentalis*), Kentucky coffeetree (*Gymnocladus dioicus*), river birch (*Betula nigra*), swamp white oak (*Quercus bicolor*), nannyberry (*Viburnum lentago*), elderberry (*Sambucus canadensis*), Missouri gooseberry (*Ribes missouriense*), pagoda dogwood (*Cornus alternifolia*)



(FFs59, FFs68)

25

Ground layer vegetation:

Turf grass, reed canary grass

Management Comments Polygon 5:

- 1. Continue to promote native shade canopy trees to enhance habitat diversity. Plant and promote recruitment of more desirable tree species by removing less desirable trees species that may be shading and suppressing seedlings. Refer to specie list in Native Plant Communities of Minnesota for FFs59: Southern Terrace Forest and FFs68: Southern Floodplain Forest.
- 2. Utilize way finding signage and trail marking to direct visitors from the parking areas to larger trail system. This will concentrate visitors towards existing trails and minimize impact to adjacent higher habitat value areas.



Figure 2.10: Northern Parking Area (polygon 5)

32112 - Oak forest mesic subtype

Northern red oaks (Quercus rubra), white oaks (Quercus alba), or bur oaks (Quercus macrocarpa) dominate the more mesic stands of Oak Forest. These stands occur on sites that had fewer severe fires before European settlement than the sites on which dry Mixed Oak Forest occurs. These mesic stands most likely were always forest, rather than woodland or savanna. They have tall (> 20 meters), straight, single-stemmed trees that lack spreading lower branches. Commonly, mesic fire sensitive tree species are present with the oaks in these stands, especially in the understory. These species include basswood (*Tilia americana*), green ash (*Fraxinus pennsylvanica*), bitternut hickory (Carya cordiformis), big-toothed aspen (Populus grandidentata), and butternut (Juglans cinerea). The shrub layer in mesic stands is sparser than in dry stands and, correspondingly, the forb layer is denser and more diverse and there are more graminoid species. Like the drier stands, however, there is little oak regeneration, and most mesic Oak Forests appear to be succeeding to Maple-Basswood forest. Heavy selective logging of the oaks in mesic stands may accelerate this trend, producing young stands of Maple-Basswood Forest. The mesic stands often grade into drier stands of Maple-Basswood Forest, but differ from them by having a somewhat denser shrub layer and the herbs woodrush (Luzula acuminata) and pointed-leaved tick-trefoil (Desmodium glutinosum) in their understory. Natural stands of mesic Mixed Oak Forest are rare. Drier stands are more common, in part because relative to the mesic forests they occur on sites with soils less suitable for cultivation (Minnesota Land Cover Classification System - User Manual, MnDNR, pg 110).

MLCCS Code: 32112 Habitat Grade: D Polygon: 1 (FDs37, MHs37)

Description: Unit 1 encompasses an area that is on a slope/bluff area at the northeast corner of the park. The main

falls for which the park is named after resides within this unit. There are paved trails at the top of the bluff and gravel trails also bisect it. There is the presence of declining green ash in the canopy layer. Common buckthorn dominates most of the understory, with other invasive plants such as amur maple, common burdock, and garlic mustard present.

Canopy layer vegetation:

Green ash (Fraxinus pennsylvanica), basswood (Tilia americana), cottonwood (Populus deltoides), silver maple (Acer saccharinum), bur oak (Quercus macrocarpa)

Sub-canopy & shrub layer vegetation:

Staghorn sumac (Rhus typhina), American Elm (Ulmus Americana), common buckthorn (Rhamnus cathartica), amur maple (*Acer ginnala*)



Figure 2.11: Shrub layer density (polygon 1)

Ground layer vegetation:

Snakeroot (*Ageratina altissima*), three-seeded mercury (*Acalypha rhomboidea*), common burdock (*Arctium minus*), garlic mustard (*Alliaria petiolata*), Pennsylvania sedge (*Carex pensylvanica*), white heath aster (*Symphyotrichum ericoides*), pink smartweed (*Polygonum pensylvanicum*), gooseberry (*Ribes sp.)*, Virginia creeper (*Parthenocissus quinquefolia*), Solomon's seal (*Polygonatum biflorum*)

Scattered occurrences of Norway spruce (Picea abies) and honeysuckle (Lonicera sp.).

Polygon: 10 MLCCS Code: 32112 Habitat Grade: C

(FDs37, MHs37)

(FDs37. MHs37)

Descriptions: This unit is on a sloped area and has moderate erosion. Ground cover is 50%, with a significant duff layer. Contains large old growth bur oaks (*Quercus macrocarpa*) scattered in the canopy. There is a deep ravine that is showing a high amount of erosion.

Canopy layer vegetation:

Bur oak (*Quercus macrocarpa*), red maple (*Acer rubrum*), green ash (*Fraxinus pennsylvanica*), American elm (*Ulmus americana*), black locust (*Robinia pseudoacacia*)

Sub-canopy & shrub layer vegetation:

Black locust (*Robinia pseudoacacia*), common buckthorn saplings (*Rhamnus cathartica*)

Ground layer vegetation:

Gooseberry (*Ribes sp.*), Virginia creeper (*Parthenocissus quinquefolia*), Solomon's seal (*Polygonatum biflorum*), Canadian wood nettle (*Laportea canadensis*), moonseed (*Menispermum canadense*), yellow avens, (*Geum aleppicum*), goldenrod (*Solidago sp.*)



Figure 2.12: Slope vegetation (polygon 10)

Polygon: 14 MLCCS Code: 32112 Habitat Grade: D

Description: Located between the paved trail and the road leading into the park, this unit has large open grown bur oak (*Quercus macrocarpa*), primarily located on the top of the bluff. There is a significant amount of common buckthorn (*Rhamnus cathartica*) in the understory.

Canopy layer vegetation:

Bur oak (Quercus macrocarpa)

Sub-canopy & shrub layer vegetation:

Green ash (*Fraxinus pennsylvanica*), red maple (*Acer rubrum*), American elm (*Ulmus americana*), and basswood (*Tilia americana*), black locust (*Robinia pseudoacacia*), buckthorn (*Rhamnus cathartica*), gooseberry (*Ribes sp.*)

Ground layer vegetation:

Sololmon's seal (*Polygonatum pubescens*), Virginia creeper (*Parthenocissus quinquefolia*), moonseed (*Menispermum canadense*), wild grape (*Vitis riparia*), yellow avens (*Geum aleppicum*), goldenrod (*Solidago sp.*)



Management Comments Polygon 1, 10 & 14:

1. Monitoring and removal of woody invasive species such as buckthorn. Heavy infestations of buckthorn on slopes and bluffs can lead to bare soils prone to erosion and should only be undertaken if resources are in place for a sustained effort. On steeper bluff slopes material should be cut into 3 foot lengths, in

order to make ground contact, and left on the slope to decay. This debris will aid in minimizing erosion of bare soils from rainfall as well as potential erosion caused from dragging material off site. Seeding of native graminoids with a cover crop (oats or winter wheat) should be facilitated after a cutting operation to promote fine root structure in the soil. Native forb species can be planted at a later time when buckthorn infestation is deemed under control.

- Monitor green ash for signs of emerald ash borer. Where feasible and where snags could be a potential
 public safety hazard declining ash populations should be removed following State of Minnesota quarantine
 regulations.
- 3. Promote native shade canopy trees to deter invasives and enhance habitat below bluff line. Promote recruitment of more desirable tree species by removing box elder, and other less desirable trees or invasive/exotic species that may be shading and suppressing seedlings. Planting a more diverse species composition will help with resiliency in the canopy utilizing the species list for FDs37: Southern Dry-Mesic Oak (Maple) Woodland and MHs37: Southern Dry-Mesic Oak Forest in the *Native Plant Communities of Minnesota*.
- 4. On top of the bluff, promote native species to deter invasives and enhance habitat. Promote recruitment of more desirable species by removing less desirable species or invasive/exotic species that may be shading and suppressing native species. Planting a more diverse composition of native species will help with resiliency. When replanting use the species list for UPs13: Southern Dry Prairie Woodland and UPs14: Southern Dry Savanna in the *Native Plant Communities of Minnesota*.
- 5. In areas of bare soil, plant native ground layer species (graminoids and forbs) to stabilize soils and enhance diversity. Utilize plants that are able to compete with invasive species or will make management easier.
- 6. Assess storm water out flow and creek discharge from Hidden Falls (polygon 1) to direct repair and stabilization of downstream banks that are eroding from excess storm flow. This will require an analysis of storm discharges and will require an engineered solution for bank stability and slowing the water down. Planting vegetation may be part of the solution but will need to be part of multi-stage project to stabilize the banks.
- 7. Remove black locust before it spreads and begins to compromise canopy diversity.

32170 - Altered/non-native deciduous forest

This upland deciduous forest is not dominated by oaks, aspens, balsam poplars, paper birches, yellow birches, sugar maples, or basswoods. Boxelder maple (*Acer negundo*), green ash (*Fraxinus pennsylvanica*), and cottonwood (*Populus deltoides*) are typical canopy dominants, sometimes together and sometimes singly. Elms are common associates. Hackberry, aspen, oak, and basswood may also be present. The shrub layer is often dominated by common buckthorn (*Rhamnus cathartica*) and Tartarian honeysuckle (*Lonicera tatarica*), but gooseberries and elderberries can also be common. The ground layer is also dominated by species tolerant of disturbances, including white snakeroot (*Ageratina altissima*), motherwort (*Leonurus cardiaca*), and garlic mustard (*Alliaria petiolata*). Occasionally, when higher quality forests are nearby, the understory can be more diverse (*Minnesota Land Cover Classification System – User Manual, MnDNR, pg124-5*).

Polygon: 6 MLCCS Code: 32170 Habitat Grade: C

(FDs37, MHs37)

Description: This unit occurs along a very steep bluff with an understory cover of 30%. Erosion is mild and occurs to be from heavy rainfall. Understory is dominated by invasive species that prevent view to the river. There is a seep and/or ravine on the southern end of the polygon with significant erosion.

Canopy layer vegetation:

Boxelder (*Acer negundo*), green ash (*Fraxinus pennsylvanica*), American elm (*Ulmus Americana*), bur oak (*Quercus macrocarpa*) - open grown, cottonwood (*Populus deltoides*)

Sub-canopy & shrub vegetation:

Basswood (*Tilia americana*) - sub canopy dominate, staghorn sumac (*Rhus typhina*), common buckthorn (*Rhamnus cathartica*) - 75% cover

Ground layer vegetation:

Goldenrod (Solidago sp.), white snakeroot (Ageratina altissima), smartweed (Persicaria pensylvanica), moonseed (Menispernum canadense), common blue violets (Viola sororia), Virginia creeper (Parthenocissus quinquefolia), creeping Charlie, sedges (Carex sp.), wild cucumber (Echinocystis lobata)

Scatterings of conifers including white spruce (*Picea glacua*), red cedar (*Juniperus virginiana*), red pine (*Pinus resinosa*) are present.

Management Comments Polygon 6:

 Monitoring and removal of woody invasive species such as buckthorn. Heavy infestations of buckthorn on slopes and bluffs can lead to bare soils prone to erosion and should only be undertaken if resources are in place for a sustained effort. On steeper bluff slopes material should be cut into 3 foot lengths, in



Figure 2.14: Polygon 6 bluff vegetation

order to make ground contact, and left on the slope to decay. This debris will aid in minimizing erosion of bare soils from rainfall as well as potential erosion caused from dragging material off site. Seeding of native graminoids with a cover crop (oats or winter wheat) should be facilitated after a cutting operation to promote fine root structure in the soil. Native forb species can be planted at a later time when buckthorn infestation is deemed under control.

- 2. Monitor green ash for signs of emerald ash borer. Where feasible and where snags could be a potential public safety hazard declining ash populations should be removed following State of Minnesota quarantine regulations.
- 3. Below the bluff line promote native shade canopy trees to deter invasives and enhance habitat. Promote recruitment of more desirable tree species by removing box elder, and other less desirable trees or invasive/exotic species that may be shading and suppressing seedlings. Planting a more diverse species composition will help with resiliency in the canopy utilizing the species list for FDs37: Southern Dry-Mesic Oak (Maple) Woodland and MHs37: Southern Dry-Mesic Oak Forest in the Native Plant Communities of Minnesota.
- 4. On top of the bluff, promote native species to deter invasives and enhance habitat. Promote recruitment of more desirable species by removing less desirable species or invasive/exotic species that may be shading and suppressing native species. Planting a more diverse composition of native species will help with resiliency. When replanting use the species list for UPs13: Southern Dry Prairie Woodland and UPs14: Southern Dry Savanna in the Native Plant Communities of Minnesota.
- In areas of bare soil, plant native ground layer species (graminoids and forbs) to stabilize soils and enhance diversity. Utilize plants that are able to compete with invasive species or will make management easier.
- 6. Remove black locust before it spreads and begins to compromise canopy diversity.

32210 - Floodplain forest

Vegetation with >30[®]/₀ tree cover that is subject to occasional floodplain inundations and is dominated by some combination of silver maple (*Acer saccharinum*), cottonwood (*Populus deltoides*), black willow (*Salix nigra*), American elm (*Ulmus Americana*), , slippery elm, boxelder maple (*Acer negundo*), bur oak (*Quercus macrocarpa*), and swamp white oak (*Quercus bicolor*) (*Minnesota Land Cover Classification System – User Manual, MnDNR, pg 125*).

Polygon: 2 MLCCS Code: 32210 Habitat Grade: B

Description: This unit goes from the river to the toe of the bluff. It appears areas were flooded for most of the growing season and do not have much for understory vegetation. The area is low and prone to flooding. There are shelterwood pockets that have been started with in the unit. Pockets had removal and replanting in 2016 and 2017.

Canopy layer vegetation:

Silver maple (*Acer saccharinum*), American elm (*Ulmus Americana*), cottonwood (*Populus deltoides*)

Sub-canopy & shrub layer vegetation:

Green ash (*Fraxinus pennsylvanica*), boxelder (*Acer negundo*) –future dominate, amur maple (*Acer ginnala*), black locust (*Robinia pseudoacacia*)

Ground layer vegetation:

Snakeroot (*Ageratina altissima*), Canada goldenrod (*Solidago canadense*), wild grape (*Vitis riparia*), white heath aster (*Symphyotrichum ericoides*), giant ragweed

(*Ambrosia trifida*), common blue violet (*Viola sororia*), bottlebrush grass (*Elymus hystrix*), white mulberry (*Morus alba*), strawberry (*Fragaria virgininana*), green foxtail (*Setaria viridis*), wild cucumber (*Echinocystis lobata*), pink smartweed (*Polygonum pensylvanicum*), pale jewelweed (*Impatiens pallida*), switchgrass (*Panicum virgatum*)

Polygon: 8 MLCCS Code: 32210 Habitat Grade: D (FFs68)

Description: The understory has 75% cover, mostly comprised of nettle. There is the presence of common buckthorn saplings. It is cut off from the rest of the floodplain by paved trail, ROW powerline, and bluff.

Canopy layer vegetation:

Silver maple (*Acer saccharinum*), cottonwood (*Populus deltoides*)

Sub-canopy & shrub layer vegetation:

Boxelder (*Acer negundo*), green ash (*Fraxinus pennsylvanica*)

Ground layer vegetation:

Canadian wood nettle (*Laportea canadensis*), common blue violet (*Viola sororia*), wild grape (*Vitis riparia*), wild cucumber (*Echinocystis lobata*), pale jewelweed (*Impatiens pallida*), Virginia creeper (*Parthenocissus quinquefolia*), woodland sunflower (*Helianthus strumosus*), common buckthorn (*Rhamnus cathartica*)



Figure 2.15: "Intact" floodplain forest (polygon 2)

Figure 2.16: Overgrown floodplain forest (polygon 8)

<u>(FFs68)</u>



Polygon: 12 MLCCS Code: 32210 Habitat Grade: B (FFs68)

Description: The understory has 75% cover, mostly comprised of nettle. It does, however, contain a greater diversity of vegetation than other floodplain forest units in the park. There are areas of shelterwood pockets planted where dead and diseased green ash (*Fraxinus pennsylvanica*) were removed.

Canopy layer vegetation:

Silver maple (Acer saccharinum), cottonwood (Populus deltoides)

Sub-canopy & shrub layer vegetation:

Boxelder maple (Acer negundo), green ash (Fraxinus pennsylvanica), red maple (Acer rubrum)

Ground layer vegetation:

Canadian wood nettle (*Laportea canadensis*), common blue violet (*Viola sororia*), wild grape (*Vitis riparia*), wild cucumber (*Echinocystis lobata*), pale jewelweed (*Impatiens pallid*a), Virginia creeper (*Parthenocissus quinquefolia*), woodland sunflower (*Helianthus strumosus*)

Polygon: 13 MLCCS Code: 32210 Habitat Grade: B (FFs68)

Description: Like other floodplain forest units, this one is bisected by paved trails, entry road, and ROW. It has very low density of invasive species, but this is probably due to the river's seasonal flooding. Vegetation in the understory was present but was minimal.

Canopy vegetation:

Silver maple (Acer saccharinum), cottonwood (Populus deltoides)

Sub-canopy/shrub layer vegetation:

Green ash (Fraxinus pennsylvanica)

Ground layer vegetation:

Canadian wood nettle (*Laportea canadensis*), jewelweed (*Impatiens capiensis*), creeping Charlie (*Glechoma hederacea*), garlic mustard (*Alliaria petiolata*)

Polygon: 15 MLCCS Code: 32210 Habitat Grade: B (FFs59, FFs68)

Description: Unit is bordered by impervious cover (entrance road, paved trails) and disturbed land (bridge ROW). The water had just receded in late July after late season flooding.

Canopy layer vegetation:

Silver maple (Acer saccharinum), cottonwood (Populus deltoides)

Sub-canopy/shrub layer vegetation:

American elm (*Ulmus americana*)

Ground layer vegetation:

Canadian wood nettle (Laportea canadensis), Virginia creeper (Parthenocissus quinquefolia), Impatiens sp.

Management Comments Polygons 2, 8, 12, 13, & 15:

- 1. Remove woody invasive species such as buckthorn while it is still small and hasn't taken over the shrub layer.
- 2. Monitoring and removal of woody invasive species such as Amur maple and black locust (polygon2).
- Monitor green ash for signs of emerald ash borer. Where feasible and where snags could be a potential public safety hazard declining ash populations should be removed following State of Minnesota quarantine regulations.
- 4. Thin boxelder sub-canopy and dense stands of diseased/declining trees. Replant areas using shelterwood plantings to promote stand succession. Plant and promote recruitment of more diverse and desirable tree and shrub species that will help with stand resiliency. Refer to species list in *Native Plant Communities of Minnesota* for FFs59: Southern Terrace Forest and FFs68: Southern Floodplain Forest.
- 5. Clear downed trees from trails. Thin out excess dead and downed wood from units.
- 6. Actively discourage off-trail use by visitors and pets to minimize impact to vegetation and soil compaction.

- 7. Monitoring for woody invasive species due to adjacent units with infestations.
- 8. Continue to monitor for green ash for signs of emerald ash borer and utilize shelterwood plantings where trees are declining.

32211 - Floodplain Forest Silver Maple subtype

The Silver Maple subtype occurs mainly in the deciduous forest-woodland zone along the Minnesota, lower Mississippi, and St. Croix rivers and their tributaries, although there are some stands to the north in the coniferhardwood forest zone, such as along the Prairie River in Carlton and southern St. Louis counties. The Silver Maple Subtype seems to be best developed in broad, deep glacial meltwater-cut river valleys that have been filling with coarse alluvium ever since the glacial meltwaters subsided. (The Mississippi and St. Croix River valleys are exemplary of these.) As the name implies, silver maples dominate the tree canopy in this subtype, and are present in the subcanopy and shrub layer as well. Green ash (*Fraxinus pennsylvanica*), cottonwood (*Populus deltoides*), and American elm (*Ulmus americana*) are often present in the canopy, but are most common as seedlings and saplings. Trees such as hackberry (*Celtis occidentalis*) bur oak (*Quercus macrocarpa*), and Boxelder (*Acer negundo*) are sometimes present in the community, but most often occur only on natural levees along active river channels. The understory of the Silver Maple Subtype is open, with less than 25% cover by tree seedlings and saplings. Herbs in the nettle family, including wood nettle (*Laportea canadensis*) and clearweed (*Pilea pumila*), dominate the groundlayer. Woody and herbaceous climbers are common, especially wild grape (*Vitis riparia*), wild cucumber (*Echinocystis lobata*), burcucumber (*Sicyos angulatus*), groundnut (*Apios americana*), and hog-peanut (Amphicarpa bracteata). (*Minnesota Land Cover Classification System – User Manual, MnDNR*)

Polygon: 19 MLCCS Code: 32211 Habitat Grade: C

Description: Located next to the river with a sand beach. There is a paved trail along the northern edge. It has a very low density of non-native species. This area was previously classified as MLCCS 52210 (native dominated temporarily flooded shrubland). Upon assessment of the vegetation composition the team found the unit to have changed composition. The site had a high degree of young silver maple stands and a lack of shrub layer. This may have been a disturbed area at the time of the previous classification and the site is experiencing natural succession back to a floodplain forest system.

Canopy layer vegetation:

Silver maple (*Acer saccharinum*), cottonwood (*Populus deltoides*)

Sub-canopy & shrub layer vegetation:

Green ash (Fraxinus pennsylvanica)

Ground layer vegetation:

Canadian wood nettle (*Laportea canadensis*), hog peanut (*Amphicarpaea bracteata*), wild grape (*Vitis riparia*), burcucumber (*Sicyos angulatus*)


Management Comments Polygon 19:

1. Manage as part of larger habitat unit comprised with in Crosby Farm Regional Park following Crosby Park Natural Resources plan.

81113 – Midwest dry limestone/dolostone cliff

A cliff with <25% vegetative cover, primarily composed of limestone or dolostone, and without continuous groundwater seepage.

This limestone/dolostone cliff community type is found throughout the midwestern United States and adjacent Canada, from Ohio and Ontario, west to Minnesota, south to Kansas, and possibly Arkansas, and east to Indiana.



(FFs68)

Hidden Falls Regional Park - City of St. Paul

Stands occur as steep to vertical rock exposures of limestone bedrock. Aspect is variable, but stands are best developed on south- and west-facing slopes. Vegetation is restricted to shelves, cracks and crevices in the rock, generally averaging less than 20 percent, and typically consisting of vines and ferns. In the Ozarks and Interior Plateau region, ferns include *Cheilanthes feei, Argyrochosma dealbata (= Notholaena dealbata), Pellaea atropurpurea*, and *Pellaea glabella*. Herbaceous forbs and graminoids include *Aquilegia canadensis, Houstonia nigricans, Mentzelia oligosperma, Muhlenbergia cuspidata, Sedum pulchellum,* and *Solidago drummondii*. Lichens include *Dermatocarpon lachneum, Lecanora muralis* and *Psora russellii*. In Ohio, stands contain the ferns *Pellaea atropurpurea*, and *Pellaea glabella*, and the forbs *Aquilegia canadensis, Arabis laevigata, Heuchera americana, Hydrangea arborescens*, and *Sedum ternatum*. Scattered woody plants across the range include *Celastrus scandens, Juniperus virginiana, Parthenocissus quinquefolia, Physocarpus opulifolius, Quercus prinus* (southward), and *Toxicodendron radicans* (= *Rhus radicans*), and farther north, *Taxus canadensis, Thuja occidentalis*, and *Tsuga canadensis*.

Natural disturbances include drought stress, wind and storm damage, and disturbances from cliff dwelling animals, particularly in the crevices, ledges and rock shelters (Nelson 1985). (*Minnesota Land Cover Classification System – User Manual, MnDNR, pg 189*)

Polygon: 9 MLCCS Code: 81113 Habitat Grade: B (UPs13, UPs14)

Description: Sparse vegetation, but has scatterings of trees. There are declining green ash present in the canopy. Lots of woody debris present. With the presence of large, open grown bur oaks this area, historically, would have been more open and vegetative height would have been controlled by periodic fire and grazing animals.

Canopy layer vegetation:

Bur oak (Quercus macrocarpa), green ash (Fraxinus pennsylvanica), American elm (Ulmus Americana)

Sub-canopy & shrub vegetation:

Common buckthorn (*Rhamnus cathartica*)

Ground layer vegetation:

Snakeroot (*Ageratina altissima*), wild grape (*Vitis riparia*), large, Virginia creeper (*Parthenocissus quinquefolia*), smooth wild rose (*Rosa blanda*)

Management Comments Polygon 9:

- 1. Monitoring and removal of woody invasive species such as buckthorn. Heavy infestations of buckthorn on slopes and bluffs can lead to bare soils prone to erosion and should only be undertaken if resources are in place for a sustained effort. On steeper bluff slopes, material should be cut into 3 foot lengths, in order to make ground contact, and left on the slope to decay. This debris will aid in minimizing erosion of bare soils from rainfall as well as potential erosion caused from dragging material off site. Seeding of native graminoids with a cover crop (oats or winter wheat) should be facilitated after a cutting operation to promote fine root structure in the soil. Native forb species can be planted at a later time when buckthorn infestation is deemed under control.
- 2. Removal of black locust before it spreads and begins to compromise the canopy diversity.
- Monitor green ash for signs of emerald ash borer. Where feasible and where snags could be a potential
 public safety hazard declining ash populations should be removed following State of Minnesota quarantine
 regulations.
- 4. Promote native species to deter invasives and enhance habitat. Promote recruitment of more desirable species by removing box elder, and other less desirable species or invasive/exotic species that may be shading and suppressing native species. Planting a more diverse species composition will help with resiliency utilizing the species list for UPs13: Southern Dry Prairie Woodland and UPs14: Southern Dry Savanna in the *Native Plant Communities of Minnesota*.
- 5. In areas of bare soil, plant native ground layer species (graminoids and forbs) to stabilize soils and enhance diversity. Plants characteristic of dry prairies are often common in this habitat complex.

This page intentionally left blank

_



The goals for Hidden Falls Regional Park are designed to meet the habitat and user needs for the park. The strategies are high level overarching to meet the objectives and goals. Site specific activities would need to be designed in accordance with the goals, objectives and strategies as individual areas are targeted for restoration or enhancement.

- Goal 1: Manage a diverse bluff habitat
- Goal 2: Manage a diverse system of riparian habitats
- Goal 3: Invasive species control and management
- Goal 4: Balance between wildlife, habitat management and visitor use of the Minnesota River Valley

Goal 1: Manage a diverse bluff habitat

Objective 1.1 Enhance Oak Savanna (UPs14)

Rationale: Oak savanna once covered large portions of Minnesota and has now been reduced to small unconnected patches. It has been identified by The Nature Conservancy as a globally endangered habitat type. Most oak savanna was converted to agricultural lands. Those areas that were not converted had disturbances, such as grazing and fire suppressed, resulting in other species moving in and outcompeting the habitat components that create the unique diversity in the savanna ecosystem.

Strategies:

- 1.1.1 Maintain and enhance current oak savanna remnants.
- 1.1.2 Reestablish a tree canopy of 25 -50% cover.
- 1.1.3 Mechanical removal of non-savanna tree species to attain tree canopy goal. This may include thinning of oak species as well.
- 1.1.4 If oaks do need to be removed a representative age class should be maintained to allow for regeneration.
- 1.1.5 In open areas reintroduce oak seedlings to vary the canopy age class and preserve the oak savanna matrix. Not exceeding 11 mature trees per acre.
- 1.1.6 Enhance diversity of ground cover with deep rooted native oak savanna grasses and wildflower species. Where possible use local ecotype seed following the Minnesota Board of Water & Soil Resources "Native Vegetation Establishment and Enhancement Guidelines." Multiple seedings may be necessary. See Appendix C: UPs13 and UPs14 species list.

1.1.7 Conduct periodic mowing and/or cutting and removal of non-savanna species that may encroach where fire is not a possibility.

Activity	Comments
Invasive species treatment	Cut and herbicide treatment. Attention to steepness of terrain will be a determining factor as to extent of removal.
Seed/plant Graminoids in bare areas after invasive species removal	Could be hand accomplished volunteers. Attention to steepness of terrain will be a determining factor.
Canopy improvement	As green ash declines plant/promote bur and white oak regeneration or planting.
Invasive species treatment	Prescribed burn or herbicide treatment.
Continue monitoring and invasive species treatment	
Green Ash monitoring	Continued monitoring of affects from Emerald Ash borer.

Table 3.1: Oak Savanna Enhancement/Restoration Time Table

Objective 1.2 Restore/Enhance Mesic Oak Woodlands (FDs37, MHs37)

Strategies:

- 1.2.1 Maintain and enhance current Mesic Oak remnants.
- 1.2.2 Reestablish a tree canopy of 50-85% cover.
- 1.2.3 Mechanical removal of all non-oak woodland tree species to attain tree canopy goal. This may include thinning of oak species as well in particular red and pin oak.
- 1.2.4 If white oak species do need to be removed a representative age class should be maintained to allow for regeneration.
- 1.2.5 In open areas reintroduce oak seedlings to vary the canopy age class and preserve the oak savanna matrix.
- 1.2.6 Enhance diversity of ground cover with deep rooted native woodland grasses and wildflower species. Where possible use local ecotype seed following the Minnesota Board of Water & Soil Resources "Native Vegetation Establishment and Enhancement Guidelines." See Appendix C: FDs37 and MHs37 species list.
- 1.2.7 Conduct periodic cutting and removal of non-woodland species that may encroach where fire is not a possibility.

Activity	Comments
Invasive species treatment	Monitor and treat those species and area that is able to be maintained.
Supplemental Seeding/ planting of graminoids and forbs	Could be hand seeded by volunteers.
Timber stand improvement	As trees decline plant/promote higher quality mesic oak woodland species such as red oak, hackberry, basswood.
Ongoing invasive species management	Volunteers (stewards) could participate in monitoring and control efforts.
Green Ash monitoring	Continued monitoring of affects from Emerald Ash borer.

Table 3.2: Oak Woodland Enhancement/Restoration Time Table

Goal 2: Manage a diverse system of riparian habitats

Objective 2.1 Enhance Floodplain and terrace forests (FFs59, FFs68)

Rationale: There is varying quality to the forest in the floodplain portion of the park. The dense forest canopy structure provides high quality habitat for forest songbirds that could potentially nest in the park. This would be an effort to enhance those areas that are in good condition and bring other areas, classified as Boxelder-Green Ash and Altered/Non-native woodland, up to a higher habitat value.

Strategies:

- 2.1.1 Enhance ground plain and shrub species as canopy thinning and invasive species are removed.
- 2.1.2 Reduce quantity of less desirable canopy species such as boxelder and replant with more desirable forest species. This can be done by conducting shelter wood clearings where there are pockets with high densities of less desirable or diseased trees. See Appendix C: FFs59 and FFs68 species list.
- 2.1.3 Canopy cover of 85% -100%.
- 2.1.4 Reduction in dead down wood. Exact reduction percentage would need to be assessed for each area.
- 2.1.5 Monitor areas for emerald ash borer impacts.

Activity	Comments
Invasive species treatment	Cutting or mowing and/or herbicide treatment.
Timber stand improvement	Completed as funding is available. Will affect timing of additional seeding and planting.
Shelter wood pockets	Continual monitoring of large areas of Emerald Ash Borer (or other disease/pest) die back. Thin larger areas of dying trees and replant with appropriate desirable species.
Seed/plant Forbes and Graminoids	Focused on key areas, such as trail heads. Theses could be used as nursery plots.
Ongoing invasive species management	Volunteers (stewards) or Conservation Corp of Minnesota -lowa (CCMI) crews could participate in monitoring and control efforts.
Continued Timber stand improvement and planting of desirable tree species	Volunteers or CCMI crews could plant containerized or seedling tree stock.
Plant 10x10 fenced off nursery plots.	Could be planted by volunteers. Approximately 1 per every 1-2 acres. Volunteers (stewards) could divide and plant in other parts as plants mature.

Table 3.3: Floodplain Forest Enhancement/Restoration Tasks

Objective 2.2 Manage canopy in day use areas

Rationale: The majority of the park facilities being located in the floodplain portion of the park makes it important to keep in mind the canopy in those areas. Too much fragmentation between forest patches can make the park less attractive to forest songbird species and other animal species.

Strategies:

- 2.2.1 Monitor health of canopy trees in mowed grass areas.
- 2.2.2 Plant trees planning for succession as canopy trees begin to age out. See Appendix C: FFs59 and FFs68 species list.

Table 3.4: Manage canopy in day use areas

Activity	Comments
Preplanning for tree succesion	Work with City forester to have a plan for tree planting in advance of tree succession.
Close gaps in canopy	Where there are gaps between forest stands caused by active use areas plant canopy trees to fill in the gap and make connections.

Goal 3: Invasive Species Control and Monitoring

Inventory and manage invasive species as restoration and enhancement takes place. Monitor and treat new infestations as they appear. See appendix B for invasive species management protocols for species.

Rationale: Invasive species are introduced from other areas and have no competition or biological controls. They tend to invade disturbed areas and have the ability to spread quickly. If not controlled they have the potential to completely take over an area and out compete the native vegetation.

Strategies:

- 3.1.1 Document location, density and area of invasive populations with GIS.
- 3.1.2 When feasible use biological control.
- 3.1.3 Where biological control is not available, use chemical and mechanical means to control.
- 3.1.4 Mowing can be an effective control technique, where feasible.
- 3.1.5 Monitor infested areas for effectiveness of control.
- 3.1.6 Reach out to adjacent landowners to educate them on invasive species prevention and management.

Goal 4: Balance between wildlife, habitat management and visitor use of Hidden Falls

Rationale: If visitors are able to have an enjoyable experience recreating at Hidden Falls they can become advocates for the importance of the resource.

Strategies:

- 4.1.1 Post restoration and management activities at entry points that explain what is going on and the importance of the activity to the health of the park habitat.
- 4.1.2 When feasible remove or stack away from the trail any felled trees or dead fall. If material is unable to be removed it should be stacked out of direct site lines in a way that it can be pile burned at a later date.
- 4.1.3 Provide areas of respite within the trail system.
- 4.1.4 Provide access that is sensitive to the surrounding landscape and minimizes impact on the natural resources.
- 4.1.5 Provide clear site lines to trails and use signage to help visitors with navigation of trail system (figure 3.1-3.2).



Figure 3.1: Lower trail to Hidden Falls



Figure 3.2: Upper trail to Hidden Falls



Appendices

Appendix A: Soil Survey Report

Appendix B: Invasive and Noxious Terrestrial Plant Management

Appendix C: Native Plant Communities of Minnesota: Habitat Complex Sheets and Species Lists

Appendix D: Shelterwood Planting

This page intentionally left blank

_

Appendix A: Soil Survey Report



Department of Agriculture

Natural Resources Conservation Service

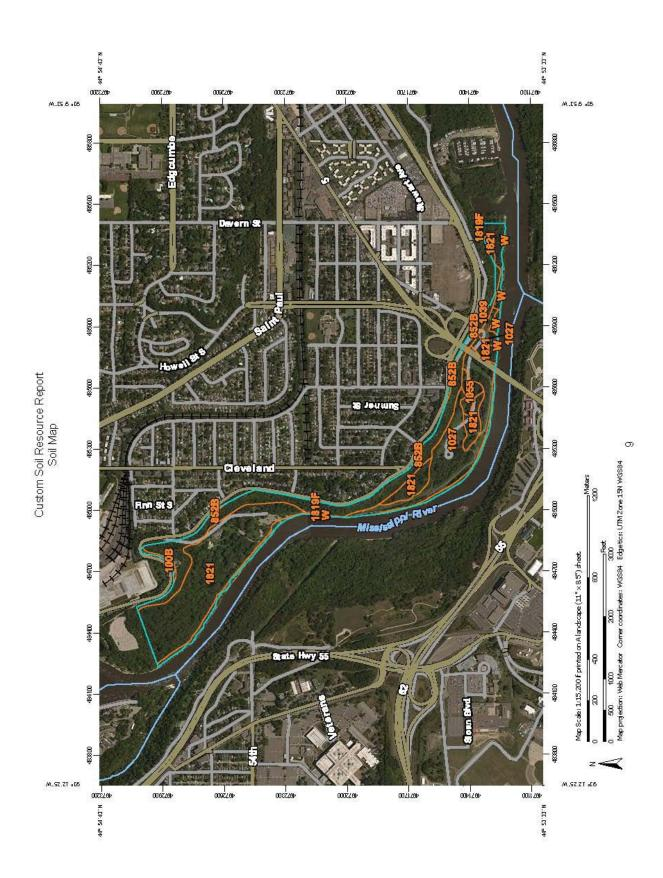
A product of the National Cooperative Soil Survey, a joint effort of the United States Department of Agriculture and other Federal agencies, State agencies including the Agricultural Experiment Stations, and local participants

Custom Soil Resource Report for Ramsey County, Minnesota

HiddenFalls_Boundary



September 17, 2018



SEND MAP INFORMATION	 Spoil Area The soil surveys that comprise your AOI were mapped at 1:15,800. Story Spot 	Very Stony Spot Wet Spot	 Other Source of Map: Natural Resources Conservation Service Web Soil Survey URL: Special Line Features Coordinate System: Web Mercator (EPSG:3857) 	eatu	Transportation that projection, which preserves drive and based on the vect which and shape but distorts framsportation that preserves area, such as the distance and area. A projection that preserves area, such as the	HH Rails Albers equal-area conic projection, should be used if more accurate calculations of distance or area are required.	US Routes This product is generated from the USDA-NRCS certified data as	Major Roads of the version date(s) listed below.	Local Roads Soil Survey Area: Ramsey County, Minnesota		Aerial Photography Soil map units are labeled (as space allows) for map scales	1:50,000 or larger.	Date(s) aerial inages were phytographed' – Aug 26, 2014—Sen	7,2014	The orthorhoto or other have men on which the coil lines were	compiled and digitized probably differs from the background	imagery displayed on these maps. As a result, some minor shifting of map unit boundaries may be evident.	-			
MAP LEGEND		suo	·	Water	Transp	Ŧ)	2	8	S	Backgi	Z		r					ot			
MA	rest (AOI) Area of Interest (AOI)	Soil Map Unit Polygons	 Soil Map Unit Lines Soil Map Unit Points Special Point Features 	Blowout	Borrow Pit	clay spot Closed Depression	Gravel Pit	Gravelly Spot	Landfill	Lava Flow	Marsh or swamp	Mine or Quarry	Miscellaneous Water	Perennial Water	Rock Outcrop	Saline Spot	Sandy Spot	Severely Eroded Spot	Sinkhole	Slide or Slip	Sodic Spot
	Area of Interest (AOI)		Special Po	9		× ◇	*	**	0	Y	4	64	0	0	>	+	• • • •	¢	0	A	

Map Unit Symbol	Map Unit Name	Acres in AOI	Percent of AOI
100B	Copaston loam, 0 to 6 percent slopes	0.8	0.6%
852B	Urban land-Copaston complex, 0 to 8 percent slopes	1.0	0.7%
1027	Udorthents, wet substratum	28.5	20.7%
1039	Urban land	0.3	0.2%
1055	Aquolls and histosols, ponded	3.1	2.3%
1819F	Dorerton-Rock outcrop complex, 25 to 65 percent slopes	33.6	24.4%
1821	Algansee loamy sand	64.1	46.6%
W	Water	6.3	4.5%
Totals for Area of Interest		137.7	100.0%

Map Unit Legend

Map Unit Descriptions

The map units delineated on the detailed soil maps in a soil survey represent the soils or miscellaneous areas in the survey area. The map unit descriptions, along with the maps, can be used to determine the composition and properties of a unit.

A map unit delineation on a soil map represents an area dominated by one or more major kinds of soil or miscellaneous areas. A map unit is identified and named according to the taxonomic classification of the dominant soils. Within a taxonomic class there are precisely defined limits for the properties of the soils. On the landscape, however, the soils are natural phenomena, and they have the characteristic variability of all natural phenomena. Thus, the range of some observed properties may extend beyond the limits defined for a taxonomic class. Areas of soils of a single taxonomic class rarely, if ever, can be mapped without including areas of other taxonomic classes. Consequently, every map unit is made up of the soils or miscellaneous areas for which it is named and some minor components that belong to taxonomic classes other than those of the major soils.

Most minor soils have properties similar to those of the dominant soil or soils in the map unit, and thus they do not affect use and management. These are called noncontrasting, or similar, components. They may or may not be mentioned in a particular map unit description. Other minor components, however, have properties and behavioral characteristics divergent enough to affect use or to require different management. These are called contrasting, or dissimilar, components. They generally are in small areas and could not be mapped separately because of the scale used. Some small areas of strongly contrasting soils or miscellaneous areas are identified by a special symbol on the maps. If included in the database for a given area, the contrasting minor components are identified in the map unit descriptions along with some characteristics of each. A few areas of minor components may not have been observed, and consequently they are not

mentioned in the descriptions, especially where the pattern was so complex that it was impractical to make enough observations to identify all the soils and miscellaneous areas on the landscape.

The presence of minor components in a map unit in no way diminishes the usefulness or accuracy of the data. The objective of mapping is not to delineate pure taxonomic classes but rather to separate the landscape into landforms or landform segments that have similar use and management requirements. The delineation of such segments on the map provides sufficient information for the development of resource plans. If intensive use of small areas is planned, however, onsite investigation is needed to define and locate the soils and miscellaneous areas.

An identifying symbol precedes the map unit name in the map unit descriptions. Each description includes general facts about the unit and gives important soil properties and qualities.

Soils that have profiles that are almost alike make up a *soil series*. Except for differences in texture of the surface layer, all the soils of a series have major horizons that are similar in composition, thickness, and arrangement.

Soils of one series can differ in texture of the surface layer, slope, stoniness, salinity, degree of erosion, and other characteristics that affect their use. On the basis of such differences, a soil series is divided into *soil phases*. Most of the areas shown on the detailed soil maps are phases of soil series. The name of a soil phase commonly indicates a feature that affects use or management. For example, Alpha silt loam, 0 to 2 percent slopes, is a phase of the Alpha series.

Some map units are made up of two or more major soils or miscellaneous areas. These map units are complexes, associations, or undifferentiated groups.

A *complex* consists of two or more soils or miscellaneous areas in such an intricate pattern or in such small areas that they cannot be shown separately on the maps. The pattern and proportion of the soils or miscellaneous areas are somewhat similar in all areas. Alpha-Beta complex, 0 to 6 percent slopes, is an example.

An association is made up of two or more geographically associated soils or miscellaneous areas that are shown as one unit on the maps. Because of present or anticipated uses of the map units in the survey area, it was not considered practical or necessary to map the soils or miscellaneous areas separately. The pattern and relative proportion of the soils or miscellaneous areas are somewhat similar. Alpha-Beta association, 0 to 2 percent slopes, is an example.

An *undifferentiated group* is made up of two or more soils or miscellaneous areas that could be mapped individually but are mapped as one unit because similar interpretations can be made for use and management. The pattern and proportion of the soils or miscellaneous areas in a mapped area are not uniform. An area can be made up of only one of the major soils or miscellaneous areas, or it can be made up of all of them. Alpha and Beta soils, 0 to 2 percent slopes, is an example.

Some surveys include *miscellaneous areas*. Such areas have little or no soil material and support little or no vegetation. Rock outcrop is an example.

Ramsey County, Minnesota

100B—Copaston loam, 0 to 6 percent slopes

Map Unit Setting

National map unit symbol: 1197v Elevation: 700 to 1,200 feet Mean annual precipitation: 27 to 33 inches Mean annual air temperature: 39 to 46 degrees F Frost-free period: 135 to 180 days Farmland classification: Farmland of statewide importance

Map Unit Composition

Copaston and similar soils: 100 percent Estimates are based on observations, descriptions, and transects of the mapunit.

Description of Copaston

Setting

Landform: Terraces, hills Landform position (two-dimensional): Backslope Down-slope shape: Linear Across-slope shape: Linear Parent material: Loamy sediment over bedrock

Typical profile

A - 0 to 8 inches: loam Bw1 - 8 to 14 inches: sandy loam Bw2 - 14 to 18 inches: gravelly sandy loam 2R - 18 to 22 inches: unweathered bedrock

Properties and qualities

Slope: 0 to 6 percent
Depth to restrictive feature: 12 to 20 inches to lithic bedrock
Natural drainage class: Well drained
Capacity of the most limiting layer to transmit water (Ksat): Moderately high to high (0.57 to 1.98 in/hr)
Depth to water table: More than 80 inches
Frequency of flooding: None
Frequency of ponding: None
Calcium carbonate, maximum in profile: 15 percent
Available water storage in profile: Low (about 3.2 inches)

Land capability classification (irrigated): None specified Land capability classification (nonirrigated): 3e Hydrologic Soil Group: D Forage suitability group: Sloping Upland, Low AWC, Acid (G090XN008MN) Hydric soil rating: No

852B—Urban land-Copaston complex, 0 to 8 percent slopes

Map Unit Setting

National map unit symbol: 119bp Elevation: 700 to 1,200 feet Mean annual precipitation: 27 to 33 inches Mean annual air temperature: 39 to 46 degrees F Frost-free period: 135 to 180 days Farmland classification: Not prime farmland

Map Unit Composition

Urban land: 65 percent Copaston and similar soils: 35 percent Estimates are based on observations, descriptions, and transects of the mapunit.

Description of Urban Land

Setting

Landform: Terraces Landform position (two-dimensional): Backslope Down-slope shape: Linear Across-slope shape: Linear

Description of Copaston

Setting

Landform: Terraces Landform position (two-dimensional): Backslope Down-slope shape: Linear Across-slope shape: Linear Parent material: Loamy sediment over bedrock

Typical profile

A - 0 to 8 inches: loam Bw1 - 8 to 14 inches: sandy loam Bw2 - 14 to 18 inches: sandy loam 2R - 18 to 22 inches: unweathered bedrock

Properties and qualities

Slope: 0 to 8 percent
Depth to restrictive feature: 12 to 20 inches to lithic bedrock
Natural drainage class: Well drained
Capacity of the most limiting layer to transmit water (Ksat): Moderately low to high (0.14 to 1.98 in/hr)
Depth to water table: More than 80 inches
Frequency of flooding: None
Frequency of ponding: None
Calcium carbonate, maximum in profile: 15 percent
Available water storage in profile: Low (about 3.2 inches)

Interpretive groups

Land capability classification (irrigated): None specified

Land capability classification (nonirrigated): 3e Hydrologic Soil Group: D Forage suitability group: Sloping Upland, Low AWC, Acid (G090XN008MN) Hydric soil rating: No

1027-Udorthents, wet substratum

Map Unit Setting

National map unit symbol: 1t9c6 Mean annual precipitation: 27 to 33 inches Mean annual air temperature: 39 to 46 degrees F Frost-free period: 135 to 180 days Farmland classification: Not prime farmland

Map Unit Composition

Udorthents, wet substratum, and similar soils: 90 percent Estimates are based on observations, descriptions, and transects of the mapunit.

Description of Udorthents, Wet Substratum

Setting

Landform: Moraines Down-slope shape: Linear Across-slope shape: Linear

Properties and qualities

Slope: 0 to 6 percent Depth to restrictive feature: More than 80 inches Depth to water table: More than 80 inches Frequency of flooding: None Frequency of ponding: None

1039—Urban land

Map Unit Setting

National map unit symbol: 1t9c9 Mean annual precipitation: 27 to 33 inches Mean annual air temperature: 39 to 46 degrees F Frost-free period: 135 to 180 days Farmland classification: Not prime farmland

Map Unit Composition

Urban land: 100 percent Estimates are based on observations, descriptions, and transects of the mapunit.

Description of Urban Land

Setting Landform: Moraines Down-slope shape: Linear Across-slope shape: Linear

1055—Aquolls and histosols, ponded

Map Unit Setting

National map unit symbol: 1t9cc Elevation: 700 to 1,600 feet Mean annual precipitation: 27 to 33 inches Mean annual air temperature: 39 to 46 degrees F Frost-free period: 135 to 180 days Farmland classification: Not prime farmland

Map Unit Composition

Aquolls, ponded, and similar soils: 50 percent Histosols, ponded, and similar soils: 50 percent Estimates are based on observations, descriptions, and transects of the mapunit.

Description of Histosols, Ponded

Setting

Landform: Depressions on moraines Down-slope shape: Concave Across-slope shape: Concave Parent material: Organic materials

Typical profile

Oa1 - 0 to 8 inches: muck Oa2 - 8 to 60 inches: muck

Properties and qualities

Slope: 0 to 1 percent
Depth to restrictive feature: More than 80 inches
Natural drainage class: Very poorly drained
Capacity of the most limiting layer to transmit water (Ksat): Moderately high to high (0.60 to 5.95 in/hr)
Depth to water table: About 0 inches
Frequency of flooding: None
Frequency of ponding: Frequent

Available water storage in profile: Very high (about 23.9 inches)

Interpretive groups

Land capability classification (irrigated): None specified Land capability classification (nonirrigated): 8w Hydrologic Soil Group: A/D Forage suitability group: Not Suited (G090XN024MN) Hydric soil rating: Yes

Description of Aquolls, Ponded

Setting

Landform: Depressions on moraines Down-slope shape: Concave Across-slope shape: Concave Parent material: Till

Typical profile

A - 0 to 42 inches: silty clay loam Bg - 42 to 50 inches: clay loam Cg - 50 to 60 inches: loam

Properties and qualities

Slope: 0 to 1 percent
Depth to restrictive feature: More than 80 inches
Natural drainage class: Very poorly drained
Capacity of the most limiting layer to transmit water (Ksat): Moderately high to high (0.20 to 2.00 in/hr)
Depth to water table: About 0 inches
Frequency of flooding: None
Frequency of ponding: Frequent
Calcium carbonate, maximum in profile: 20 percent
Gypsum, maximum in profile: 1 percent
Available water storage in profile: High (about 11.4 inches)

Interpretive groups

Land capability classification (irrigated): None specified Land capability classification (nonirrigated): 8w Hydrologic Soil Group: B/D Forage suitability group: Not Suited (G090XN024MN) Hydric soil rating: Yes

1819F—Dorerton-Rock outcrop complex, 25 to 65 percent slopes

Map Unit Setting

National map unit symbol: 119cf Elevation: 800 to 1,400 feet Mean annual precipitation: 27 to 33 inches Mean annual air temperature: 39 to 46 degrees F Frost-free period: 135 to 180 days Farmland classification: Not prime farmland

Map Unit Composition

Dorerton and similar soils: 80 percent Rock outcrop: 20 percent Estimates are based on observations, descriptions, and transects of the mapunit.

Description of Dorerton

Setting

Landform: Escarpments on terraces, hills Landform position (two-dimensional): Shoulder Down-slope shape: Convex Across-slope shape: Convex Parent material: Loamy sediment over limestone bedrock

Typical profile

A,E - 0 to 10 inches: sandy loam

2Bt - 10 to 30 inches: flaggy clay loam

2C - 30 to 45 inches: very flaggy loamy sand

3R - 45 to 60 inches: bedrock

Properties and qualities

Slope: 25 to 65 percent
Depth to restrictive feature: 45 to 70 inches to lithic bedrock
Natural drainage class: Well drained
Capacity of the most limiting layer to transmit water (Ksat): Moderately high to high (0.57 to 1.98 in/hr)
Depth to water table: More than 80 inches
Frequency of flooding: None
Frequency of ponding: None
Calcium carbonate, maximum in profile: 5 percent
Available water storage in profile: Low (about 5.0 inches)

Interpretive groups

Land capability classification (irrigated): None specified Land capability classification (nonirrigated): 7e Hydrologic Soil Group: B Forage suitability group: Not Suited (G090XN024MN) Hydric soil rating: No

Description of Rock Outcrop

Setting

Landform: Escarpments on terraces, hills Landform position (two-dimensional): Shoulder Down-slope shape: Linear Across-slope shape: Linear

1821—Algansee loamy sand

Map Unit Setting

National map unit symbol: 119ch Elevation: 600 to 900 feet Mean annual precipitation: 27 to 33 inches Mean annual air temperature: 39 to 46 degrees F Frost-free period: 135 to 180 days

Farmland classification: Not prime farmland

Map Unit Composition

Algansee and similar soils: 95 percent Minor components: 5 percent Estimates are based on observations, descriptions, and transects of the mapunit.

Description of Algansee

Setting

Landform: Flood plains Down-slope shape: Linear Across-slope shape: Linear Parent material: Sandy alluvium

Typical profile

A - 0 to 6 inches: loamy sand C - 6 to 60 inches: sand

Properties and qualities

Slope: 0 to 2 percent
Depth to restrictive feature: More than 80 inches
Natural drainage class: Somewhat poorly drained
Capacity of the most limiting layer to transmit water (Ksat): High to very high (5.95 to 19.98 in/hr)
Depth to water table: About 18 inches
Frequency of flooding: Occasional
Frequency of ponding: None
Available water storage in profile: Low (about 5.0 inches)

Interpretive groups

Land capability classification (irrigated): None specified Land capability classification (nonirrigated): 3w Hydrologic Soil Group: A/D Forage suitability group: Level Swale, Low AWC, Neutral (G090XN003MN) Hydric soil rating: No

Minor Components

Chaska

Percent of map unit: 5 percent Landform: Depressions Hydric soil rating: Yes

W-Water

Map Unit Composition

Water: 100 percent Estimates are based on observations, descriptions, and transects of the mapunit.

References

American Association of State Highway and Transportation Officials (AASHTO). 2004. Standard specifications for transportation materials and methods of sampling and testing. 24th edition.

American Society for Testing and Materials (ASTM). 2005. Standard classification of soils for engineering purposes. ASTM Standard D2487-00.

Cowardin, L.M., V. Carter, F.C. Golet, and E.T. LaRoe. 1979. Classification of wetlands and deep-water habitats of the United States. U.S. Fish and Wildlife Service FWS/OBS-79/31.

Federal Register. July 13, 1994. Changes in hydric soils of the United States.

Federal Register. September 18, 2002. Hydric soils of the United States.

Hurt, G.W., and L.M. Vasilas, editors. Version 6.0, 2006. Field indicators of hydric soils in the United States.

National Research Council. 1995. Wetlands: Characteristics and boundaries.

Soil Survey Division Staff. 1993. Soil survey manual. Soil Conservation Service. U.S. Department of Agriculture Handbook 18. http://www.nrcs.usda.gov/wps/portal/ nrcs/detail/national/soils/?cid=nrcs142p2_054262

Soil Survey Staff. 1999. Soil taxonomy: A basic system of soil classification for making and interpreting soil surveys. 2nd edition. Natural Resources Conservation Service, U.S. Department of Agriculture Handbook 436. http:// www.nrcs.usda.gov/wps/portal/nrcs/detail/national/soils/?cid=nrcs142p2_053577

Soil Survey Staff. 2010. Keys to soil taxonomy. 11th edition. U.S. Department of Agriculture, Natural Resources Conservation Service. http:// www.nrcs.usda.gov/wps/portal/nrcs/detail/national/soils/?cid=nrcs142p2_053580

Tiner, R.W., Jr. 1985. Wetlands of Delaware. U.S. Fish and Wildlife Service and Delaware Department of Natural Resources and Environmental Control, Wetlands Section.

United States Army Corps of Engineers, Environmental Laboratory. 1987. Corps of Engineers wetlands delineation manual. Waterways Experiment Station Technical Report Y-87-1.

United States Department of Agriculture, Natural Resources Conservation Service. National forestry manual. http://www.nrcs.usda.gov/wps/portal/nrcs/detail/soils/ home/?cid=nrcs142p2_053374

United States Department of Agriculture, Natural Resources Conservation Service. National range and pasture handbook. http://www.nrcs.usda.gov/wps/portal/nrcs/ detail/national/landuse/rangepasture/?cid=stelprdb1043084

United States Department of Agriculture, Natural Resources Conservation Service. National soil survey handbook, title 430-VI. http://www.nrcs.usda.gov/wps/portal/ nrcs/detail/soils/scientists/?cid=nrcs142p2_054242

United States Department of Agriculture, Natural Resources Conservation Service. 2006. Land resource regions and major land resource areas of the United States, the Caribbean, and the Pacific Basin. U.S. Department of Agriculture Handbook 296. http://www.nrcs.usda.gov/wps/portal/nrcs/detail/national/soils/? cid=nrcs142p2_053624

United States Department of Agriculture, Soil Conservation Service. 1961. Land capability classification. U.S. Department of Agriculture Handbook 210. http://www.nrcs.usda.gov/Internet/FSE_DOCUMENTS/nrcs142p2_052290.pdf

Appendix B: Invasive and Noxious Terrestrial Plant Management

Invasive Species control and management

The goal for complete eradication of invasive species from a site once there is an infestation may not be attainable. A more realistic goal is management and reduction of the invasives over time. The goal is that any one species should not dominate the site nor compromise the integrity of the ecosystem. Management of undesirable vegetation requires both a short-term plan, and long-term commitment.

Short-term plans

Plans are necessary to diminish existing and seedling populations of undesirable species. When undesirable vegetation dominates a patch, ecosystem attributes such as nutrient flow, hydrology, and microclimates are determined by the dominate vegetation. The vegetation ensures dominance through regulating the ecosystem attributes in ways that reinforce their dominance. Tactical procedures should target the species in attempts to reduce their influence over ecosystem attributes; however, solutions don't target the altered ecosystem attributes, such as eutrophic soils, and the site will remain highly invasible until those attributes are changed in ways that facilitate a more desirable vegetation.

Long-term Commitment

Over the long term the site needs to be continually monitored for invasive species while managing for native species habitat. This would include some form or combination of biomass harvest procedures may include grazing, haying (cutting and removing biomass), prescribed fire, and mowing. The primary benefits of biomass harvest to plant community configuration is control over nutrient flow and secondarily over light competition. Without some form of biomass harvest, many desirable plant species drop out of the community configuration. All restoration projects require long-term commitment in order to ensure long-term success

Overview of Strategies and Tactics:

Chemical:

The close proximity to water restricts the use of foliar herbicides such as oil-based Triclopyr (Garlon 4®) and Glyphosate (Round-up®) or non-water safe herbicides containing Clopyralid. Non-oil based Triclopyr (Garlon 3A®, Pathfinder) and aquatic approved Glyphosate (Rodeo®, AquaNeat®) herbicides offer a better foliar alternative. Oil based Triclopyr herbicides can be used to precision treat cut stumps in below freezing conditions. Triclopyr based herbicides are broad-leaf specific and tend not to injure graminoids, while Glyphosate based herbicides are broad-spectrum and can eliminate desirable vegetation (collateral damage) due to over-spray.

Mowing:

Mowing might offer the greatest returns on investment for keeping undesirable vegetation under control. Properly timed mowing can achieve vegetation management objectives. Mowing a species just before boot stage or early into the bloom stage is detrimental to that species. This vulnerability is due to the plants resource allocation from the roots to the reproductive structures. If the plant is mowed off during this stage, precious resources are not allowed to return to the roots. This impoverishes the plant and makes it more susceptible to freezing, herbicides, and disease.

Mowing will also allow more light to lower growth form plants such as graminoids. A strong population of graminoids can create stiff competition for weedy opportunistic species. The drawback to mowing to some areas may be access or wet conditions. With bridge systems and creeks mobilizing equipment for mowing could be a drawback in some areas. The use of weed whips with grass blade attachments is a good alternate at this site.

Prescribed Fire:

The benefits of fire include oxidizing detrital biomass, including senesced herbaceous material and leaf-litter. If the leaf-litter and senesced vegetation remains unburned, it will soon smoother out the ground layer vegetation which in

turn makes the site less attractive to game. Fire will also control encroaching shrubs and trees, and clean up dead down wood, both of which will also eliminate ground layer vegetation. Fire is also selective for native species and detrimental to many non-native species. Finally, fire denitrifies organic nitrogen into atmospheric dinitrogen, the principle component of the air we breathe. Despite the benefits of fire, employing it in our current built landscape is increasingly difficult. Smoke management, air quality issues, climate change, and the potential for wildfire can make using prescribed fire unfeasible in some instances.

Another possible way to employ fire is through "Spot Fire". A propane torch attached to a wand can be used to treat individual plants or small groups of plants. This technique works well on seedlings and saplings, but will only top-kill mature plants.

Propane torching undesirable vegetation is less labor-intensive than hand-pulling and less expensive than herbicide treatments. The process requires the flame over the targeted plant for one second, which is enough time to "boil" the plant.

Conservation Grazing:

Feasibility: Currently there is not a large market in Minnesota for conservation grazing so grazing resources are minimal but the need and interest is growing. As more land managers seek to use grazers to manage their open spaces the market place will adapt and parties should emerge to provide grazing services. Grazers are now absent from our landscape but were an integral part of the ecosystem prior to European settlement. They kept savannas and prairies open from woody encroachment through browsing and trampling of vegetation.

Suitable Grazers:

Both goats and sheep provide adequate control over undesirable vegetation. Goats are useful for initial brush clearing and sheep are useful for long term maintenance. Both sheep and goats can be contained with temporary fencing and shepherding. Specific information on both goats and sheep follows.

- Domestic Goats (*Capra aegagrus hircus*): Goats are primarily browsers (folivores), which is the primitive herbivore condition, and they prefer leaves and shoots of woody species. Goats are useful in the restoration process for clearing shrubs such as buckthorn. Goats are a tactical management tool used to achieve a more desirable community configuration composed of grasses and forbs.
- Domestic Sheep (*Ovis aries*): Sheep are grazers and prefer grass and forb species. Sheep are used to prevent the over growth of herbaceous vegetation which in turn facilitates encroachment by woody species like buckthorn. Sheep were employed in Minneapolis and surrounding communities to maintain park "lawns" until the advent of motorized lawn mowers. Sheep are used to maintain urban landscapes in many European countries.

Noxious weed control by goat and sheep grazing

- Sheep and goats: Bull thistle (*Cirsium vulgare*), Canada thistle (*Cirsium arvense*), musk thistle (*Carduus nutans*), wild parsnip (*Pastinaca sativa*), garlic mustard (*Alliaria petiolata*), spotted knapweed (*Centaurea stoebe*), leafy spurge (*Euphorbia esula*), white and yellow sweet clover (*Melitotus alba, M. officinalis*), tansy (*Tanacetum vulgare*), and reed canary grass (*Phalaris arundinacea*).
- Goats: Japanese knotweed (*Fallopia japonica*), black locust (*Robinia pseudoacacia*), common buckthorn, honeysuckle (all species), Siberian elm (*Ulmus pumila*), Russian olive (*Elaeagnus angustifolia*), oriental bittersweet (*Celastrus orbiculatus*), and crown vetch (*Securigera varia*)

Implementation:

The following text provides tactical management techniques, procedures, and tools to target undesirable species. Plans are presented through a species by species list of undesirable species. The species are identified and procedures to diminish their dominance through chemical and physical means follow. The plans are designed to diminish the invasive species.

Common Buckthorn (Rhamnus cathartica) Glossy Buckthorn (Frangula alnus)

Buckthorn treatment time frames

(Derived from MN DOT Noxious Weed document) http://www.dot.state.mn.us/roadsides/vegetation/pdf/noxiousweeds. pdf

Glossy Buckthorn

		April	May	June	July	Aug	Sept	Oct	Nov	Dec- Mar
	Burn									
Herbicide	Foliar									
	Cut Stem									
Flowering P										

(http://www.dot.state.mn.us/roadsides/vegetation/pdf/noxiousweeds.pdf)

Common Buckthorn

		April	May	June	July	Aug	Sept	Oct	Nov	Dec- Mar
	Burn									
Herbicide	Foliar									
Herbicide	Cut Stem									
Flowering Period										

(http://www.dot.state.mn.us/roadsides/vegetation/pdf/noxiousweeds.pdf)

Description

Although common and glossy buckthorn are taxonomically different, they occupy a similar functional group based on shared traits such as: shade tolerant, labile, extended growing season, non-edible, shrub. Control management for any species is based on a species functional traits, such as cool season, legume, and so forth. For this reason we treat both buckthorn species from their functional grouping identification as "buckthorn".

Buckthorn was introduced to North America as an ornamental shrub, for fence rows, and wildlife habitat. Introduction of buckthorn was based on its ability to thrive in a variety of climates, soils, and light conditions. Buckthorn fruit is primarily non-edible, but some birds, such as robins and cedar waxwings, will consume the fruits, especially when nothing else is available. The ingested fruits produce a severe laxative effect, helping distribute seeds from the parent plant (Wieseler). Buckthorn seeds can stay viable in the soil for 5-7 years. Buckthorn prefers lightly shaded conditions, and is invasive to savannas and groves. Buckthorn is also invasive in abandon fields, where unmanaged vegetation overtops itself creating excessive shade. Graminoid and herbaceous vegetation that isn't burned, grazed, hayed, or mowed grows taller each season in order to overtop the previous season's senesced vegetation. Existing populations of desirable vegetation diminish in vigor and are prone to invasion. Buckthorn seedlings are tolerant to the shade and the less vigorous desirable vegetation's inability to assimilate nutrients allows a perfect nursery space for buckthorn. After two to three growing seasons, the buckthorn saplings create pools of shade that eliminate the declining desirable vegetation. Eventually dense buckthorn thickets form and completely shade out native shrubs and

herbs and prevent native plant regeneration. Lack of herbaceous vegetation under buckthorn prohibits fires. The site stabilizes in a "buckthorn domain" and will remain so unless a significant intervention occurs.

Buckthorn on adjacent properties will continue to be a threat. A buckthorn control plan would seek to: 1) diminish the existing buckthorn population, and 2) make it more resilient to buckthorn re-infestation.

Mechanical

Mowing repeatedly for several years, often multiple times a year, will eventually kill buckthorn. The goal is to deplete the roots of stored resources while at the same time enhancing a competitive herbaceous layer. Manually pulling smaller buckthorn with weed-wrenches is a useful method in smaller populations or when volunteers are involved. Small saplings can often be hand-pulled if the soil conditions are right.

Prescribed Fire

Where appropriate prescribed fire can help kill existing buckthorn and create a less invasible landscape. The problem with employing fire in existing buckthorn stands is the lack of fuel to carry fire. Therefore, fire is typically a tool to prevent re-infestation.

Chemical

Applying herbicide to the cut stump of buckthorn is highly effective. Cut stump treatments are best done in late summer, fall and winter when the herbicide is better translocated to the roots. Herbicide can also be used as a foliar spray. Foliar treatment is very effective in late summer or late fall when buckthorn is one of the few plants in leaf-out. Another means of control is to mow buckthorn in June and return later with a broadleaf foliar spray in the fall when buckthorn has resprouted.

Garlic Mustard (Alliaria petiolata)

Garlic Mustard treatment time frames

(Derived from MN DOT Noxious Weed document) http://www.dot.state.mn.us/roadsides/vegetation/pdf/noxiousweeds. pdf

		April	May	June	July	Aug	Sept	Oct	Nov	Dec- Mar
	Burn									
Herbicide	Foliar									
	Cut Stem									
	Mow									
	Don't mow									
Flowering Period										

(http://www.dot.state.mn.us/roadsides/vegetation/pdf/noxiousweeds.pdf)

Description

Garlic mustard is a cool season evergreen biennial herb. The first growing season produces basal rosettes. During the second season the basal rosettes produce mature erect stalks- 1 to -3 feet tall with small white 4-petaled flowers cluster at the top of the stems that produce slender seed capsules (1-2.5 inches long) with a single row of black seeds. Seeds remain viable for up to 5 years.

Garlic mustard is a Restricted Noxious Weed in Minnesota and is native to Europe. It rapidly colonizes afforested savannas and groves where excessive shade has eliminated the former ground layer vegetation. Excess soil nitrogen is also expected to increase garlic mustard invasibility. Garlic mustard exhibits the functional traits associated with nitrophytes, such as, short life span, labile structures, and non-edible. Like most nitrophytes, garlic mustard provides poor habitat for wildlife.

Mechanical

If a population of garlic mustard is small enough, the best option for control is to manually pull the plant before it is seeded and bag it for removal. If the infestation is too large or dense for hand removal, mowing is a viable option. It is essential to mow before the plant is flowered because even if cut, garlic mustard will continue to develop seeds. It is recommended to cut the plant into smaller sections to prevent the seed production and mow the plant all the way to the ground. If the plant is into the flowering stage or beyond, the plant should not be mowed as this will only help spread the seed and potentially increase the infestation footprint. Careful attention to native and beneficial plants around the mowed areas will need to be taken to ensure they are not cut.

Mowed garlic mustard will either die or potentially form new flowers; however the plant will be much shorter and typically produce less seeds. A second mowing is sometimes needed to treat these plants and is effective because later developing plants can be mowed.

Prescribed Fire

Prescribed fire is an effective management tool against first year garlic mustard if a sufficient fire can be carried through the area. Second year garlic mustard will potentially sprout following a burn, so follow up treatment is required. It is recommended to use prescribed fire in an integrated approach in garlic mustard control by following up with mechanical or chemical control methods.

Spot treating with a propane torch can be effective on garlic mustard seedlings. See "Spot Treating with Fire" for more information.

Chemical

Garlic mustard can be chemically treated early spring before flowering or in the late fall when native plants are dormant.. Careful and accurate application should occur to minimize killing beneficial species. Spraying in the fall will help prevent killing native species if they are dormant. Follow-up treatment may be necessary.

Honeysuckle (Lonicera tartarica, L. morrowii, L. x bella)

Honeysuckle treatment time frames

(Derived from MN DOT Noxious Weed document) http://www.dot.state.mn.us/roadsides/vegetation/pdf/noxiousweeds.pdf

		April	May	June	July	Aug	Sept	Oct	Nov	Dec- Mar
	Burn									
Harbiaida	Foliar									
Herbicide	Cut Stem									
Flowering P	eriod									

(http://www.dot.state.mn.us/roadsides/vegetation/pdf/noxiousweeds.pdf)

Description

Honeysuckles replace native shrubs and herbaceous plants in forests, savannas, and riparian areas. They reproduce primarily through seeds which are spread mostly by birds. Birds feed on the berries in the winter once native food sources are depleted. Focus should be on minimizing the production and spread of these seeds for honeysuckle control.

Honeysuckle is one of the first plants to leaf out in the spring and one of the last species to retain its leaves in the fall. Considering this allows for more efficient and accurate control of the plant.

Mechanical

Brush mowing or cutting honeysuckle without herbicide treatment is considered ineffective unless done continuously for several years. Typical regrowth can be low to the ground and horizontal, making it challenging for mowers to effectively cut the plant. Combining cutting or mowing with a fall herbicide application is very effective.

Prescribed Fire

Continual prescribed fire will kill young honeysuckles and potentially girdle and top kill larger plants. The biggest challenge is carrying a fire through areas of high infestation because of a lack of ground cover. Combining prescribed fire with other control methods is preferable.

Chemical

Applying herbicide can be very effective, especially if done while honeysuckle is the only plant bearing leaves. Foliar spraying a glyphosate solution while native species are dormant is effective. When there is concern over nearby plants, one can apply a cut-stump treatment with glyphosate solution applied quickly to the stump; delay in applying the herbicide could reduce the effectiveness. Another option is to cut-stump with a triclopyr solution.

Siberian Elm (Ulmus pumila)

Siberian Elm treatment time frames

		April	May	June	July	Aug	Sept	Oct	Nov	Dec- Mar
	Burn									
Herbicide	Foliar									
Heibicide	Cut Stem									
Flowering P	Flowering Period									

Description

Siberian Elm moves in to prairies and savannas after disturbance. Seed germination is high and seedlings establish fast in disturbed areas.

Mechanical

Mowing saplings repeatedly for several years, often multiple times a year, will eventually kill Siberian Elm. The goal is to deplete the roots of stored resources while at the same time enhancing a competitive herbaceous layer. Manually pulling smaller Siberian Elm with weed-wrenches is a useful method in smaller populations or when volunteers are involved. Small saplings can often be hand-pulled if the soil conditions are right.

Larger Siberian Elm can be girdled but can take up to 2 years to die. It is essential that when girdling the cut is continuous around the trunk of the tree.

Prescribed Fire

Prescribed fire will help kill Siberian elm seedlings. Established saplings or larger will usually survive and resprout for the roots.

Chemical

Applying herbicide to the cut stump of Siberian Elm is highly effective. Cut stump treatments are best done in late summer, fall and winter when the herbicide is better translocated to the roots. Herbicide can also be used as a foliar spray. Foliar treatment is very effective in late summer or late fall when buckthorn is one of the few plants in leaf-out. Another means of control is to mow Siberian Elm in June and return later with a broadleaf foliar spray in the fall when Siberian Elm has resprouted.

Birdsfoot Trefoil (Lotus corniculatus)

		April	May	June	July	Aug	Sept	Oct	Nov	Dec Mai	
	Burn										
Herbicide	Foliar										
Herbicide	Cut Stem										
	Mow										
	Don't mow										
Flowering P	eriod										

Birdsfoot Trefoil treatment time frames

Description

Birdsfoot Trefoil is a low-growing, perennial that is part of the legume family. The plants spread by seed, rhizomes and stolons. It is adapted to a variety of soil types including dry, moist or droughty soils.

Mechanical

Continuously mowing birdsfoot trefoil at a 2" height throughout the year for several years will eventually kill the plant. However, doing this will also harm native plants in the mowed area. Birdsfoot trefoil responds quickly to being mowed and will respond within a couple of weeks so continuous monitoring and mowing are required to prevent it from seeding.

Birdsfoot can also be hand-pulled. Taking time to spike the taproot will knock it back if not kill it completely.

Prescribed Fire

Prescribed fire is not recommended as the sole management strategy as it increases seed germination; however, it can be part of an integrated approach to increase effectiveness of other methods. A spring burn will remove thatch (expose plants) and stimulate the seed bank (more plants treated at once) which would increase effectiveness of herbicide applications and accelerate the depletion of the seed bank.

Chemical

A solution of triclopyr applied to fast growing plants before flowering or a glyphosate solution applied in spring before flowering will knock back and kill birdsfoot trefoil. Follow-up applications will be required.

Burdock (Arctium minus)

Burdock treatment time frames

		April	May	June	July	Aug	Sept	Oct	Nov	Dec- Mar	
	Burn										
Herbicide	Foliar										
	Cut Stem										
	Mow										
	Don't mow										
Flowering Period											

Description

Burdock is a biennial plant. In the first year it grows a rosette similar in appearance to rhubarb. In the second year it develops a hollow stem between 3 to 7 feet tall with multiple branches. Leaves tend to be large and heart shaped and wooly underside.

Since burdock spreads by seed, the main management goal is to prevent the plant from going to seed. It can also shade out desirable species.

Mechanical

Small plants can be disked or dug up. For larger plants, the entire plant needs to be removed which can be challenging because of the long taproot. "Spiking" the plant with a shovel or parsnip predator can successfully knock the plant back if not kill it completely.

Mowing or lopping the burdock stalk when it is budding or recently flowered will prevent the plant from seeding or at least significantly reduce the amount of seed the plant produces. If the stalk regrows it will be shorter, decreasing the potential for the seed to spread. Mowing the plant when it first stalks will allow time for a second mow later in the year if there are plants that did not die completely.

If burdock has already gone to seed, it can be clipped and the seed heads bagged.

Prescribed Fire

Due it is structure fire is not an effective tool to combat burdock directly. It is an effective tool in reducing leaf litter which contributes to the higher nutrient loads in the soil that burdock prefers.

Prescribed fire can kill young burdock and top kill older plants if there is sufficient thatch to carry a burn.

Chemical

Apply glyphosate or triclopyr to the rosette before the plant has produced buds. These herbicides might only top-kill the plant, in which case a follow-up treatment would be required. Another method is to cut and stump treat burdock before the bud stage.

Leafy Spurge (Euphorbia esula)

Leafy Spurge treatment time frames

(Derived from MN DOT Noxious Weed document) http://www.dot.state.mn.us/roadsides/vegetation/pdf/noxiousweeds.pdf

		April	May	June	July	Aug	Sept	Oct	Nov	Dec- Mar	
	Burn										
Herbicide	Foliar										
	Cut Stem										
	Mow										
	Don't mow										
Flowering Period											

http://www.dot.state.mn.us/roadsides/vegetation/pdf/noxiousweeds.pdf

Description

Leafy spurge is a perennial plant $2 - 3\frac{1}{2}$ feet tall. All parts of the plant have white milky sap when broken. The plant spreads by rhizomes and seeds. Seed dispersal is explosive with the ability throw seeds 15 -20 feet. Seeds also stay viable in the soil for 7 – 10 years.

Mechanical

Leafy spurge can be mowed in spring when the plant is beginning to flower. If the plant is too far along, leafy spurge should not be mowed as it will potentially spread the seed of the plant.

Spring fires can successfully reduce the number of new seedlings. Combining prescribed burning with grazing, chemical treatment or biological controls are ideal.

Prescribed Fire

Fire alone will not eliminate Leafy Spruge. It should be part of multi-tactic approach. If fire is used on season the next treatment time should be followed up with a foliar application.

Chemical

Leafy spurge treated with a combination of 2,4-D and glyphosate based herbicides for several years while the plant is flowering in spring and during its growing season in the fall (still emits milky substance in stem) will help control the plant. This is best combined with other management methods such as prescribed fire, mowing, or grazing. Other chemicals are effective on leafy spurge but must be water safe. Leafy spurge can also be sprayed with just 2, 4-D in certain areas as it is broadleaf specific. The herbicide won't be as effective but will prevent creating kill patches amongst grasses.

Biocontrol

Aside from grazing there is a biocontrol available for Leafy Spurge, if the population is not able to be managed by other methods. Leafy Spurge beetles are an option and can decrease a stands viability. To obtain beetles contact the County Agriculture Inspector (CAI) or the Minnesota Department of Agriculture (MDA) and explain the interest in using a biocontrol for Leafy Spurge.

Crown Vetch (Coronilla varia)

Crown Vetch treatment time frames

		April	May	June	July	Aug	Sept	Oct	Nov	Dec- Mar	
	Burn/Foliar										
Herbicide	Foliar										
	Cut Stem										
	Mow										
	Don't mow										
Flowering Period											

Description

Crown Vetch is a legume that reproduces by seed and rhizomes. In bloom it has pink flowers Crown Vetch has the ability to invade already established areas. Due to its ability to grow over plants and can quickly overtake an area and shade out desirable vegetation and decrease biodiversity. Continued maintenance to remove populations while they are small is necessary.

Mechanical

Crown vetch can be mowed in June when the plant is flowering. This will help slow down the growth of the plant and remove thatch from the area which makes it more efficient when applying chemical. It is best to repeat mowing to negatively impact the plant long-term.

In small infestations, plants can be pulled.

Prescribed Fire

Prescribed fire is helpful in removing thatch which allows for more thorough coverage when applying herbicide, can kill some small plants, and can slow down the growth of larger plants. Overall it is not enough to control crown vetch and should be integrated with other control methods.

Chemical

Chemical applications are currently the most effective management strategy. Applying a foliar treatment of triclopyr is effective. This prevents killing species the crown vetch has grown over if they are grasses. A surfactant should be used as complete coverage is needed to kill the plant. Glyphosate will top kill crown vetch but is non-selective and therefore, will kill all vegetation that crown vetch has grown over. Follow-up treatments are required.

Sweet Clover (Melilotus officinalis, M. alba)

Sweet Clover treatment time frames

(derived from MN DOT Noxious Weed document) http://www.dot.state.mn.us/roadsides/vegetation/pdf/noxiousweeds. pdf

		April	May	June	July	Aug	Sept	Oct	Nov	Dec- Mar	
	Burn										
Herbicide	Foliar										
	Cut Stem										
	Mow										
	Don't mow										
Flowering Period											

(http://www.dot.state.mn.us/roadsides/vegetation/pdf/noxiousweeds.pdf)

Description

White and Yellow Sweet Clover have adapted to a variety of conditions, however it cannot tolerate dense shade. It is a biennial legume putting resources into a healthy root system the first year and during the second season flowers, sets seed and dies. Seeds can stay viable for upwards of 30 years.

Mechanical

Sweet clover can be mowed or cut below the lower stems in the early flower stage before seed production has occurred. If cut low enough, the plant will typically not regrow. Sweet clover can also be pulled when the soils are moist so the taproot can be removed. Cutting first year growth in the fall can disturb the plant while it is sending most of its nutrients into its taproot, making the plant weaker the following year.

Prescribed Fire

Well-timed prescribed burns are the recommended control method for sweet clover. As it is a biennial, pairing burns together in consecutive years is optimal. An early spring season burn (April) will increase germination rates of sweet clover. A hot, complete late spring burn (May) the following year should kill the germinated sweet clover before it flowers and seeds. Doing this every two years can successfully control sweet clover. If the burn is not complete and thorough, spot treatment with another control method will be necessary.

Chemical

Glyphosate (Rodeo© or Aquaneat©) or triclopyr (Garlon 3A©) can be used to spot treat sweet clover; however, return treatments might be necessary. A surfactant is also recommended. A good time to spray is before the early flower stage or in the fall when other native plants are dormant. Sweet clover can grow quite tall, so spray drift should be noted and avoided.

Motherwort (Leonurus cardiaca)

		April	May	June	July	Aug	Sept	Oct	Nov	Dec Mar	
	Burn										
Herbicide	Foliar										
Herbicide	Cut Stem										
	Mow										
	Don't mow										
Flowering P	eriod										

Motherwort treatment time frames

Description

Motherwort is a perennial plant from the mint family. Though not considered invasive it is becoming more common and problematic in partial shade with moist, rich soils. It has fuzzy, small, lavender flowers on 2-4 foot tall plant. The stem square with oppositely arranged leaves.

Mechanical

Digging or hand-pulling motherwort can effectively control the plant if all the root is removed. Continuous mowing or whipping can reduce the vigor of the plant over time and reduce the population and seed production.

Chemical

Applying a triclopyr solution to the plant before it has started producing seed can effectively control motherwort. Return applications are required for plants that germinate from the seed bank.

Canada Thistle (Cirsium arvense)

Canada Thistle treatment time frames

(derived from MN DOT Noxious Weed document) http://www.dot.state.mn.us/roadsides/vegetation/pdf/noxiousweeds.pdf

		April	Мау	June	July	Aug	Sept	Oct	Nov	Dec Mar	
	Burn										
Herbicide	Foliar										
Herbicide	Cut Stem										
	Mow										
	Don't mow										
Flowering P											

(http://www.dot.state.mn.us/roadsides/vegetation/pdf/noxiousweeds.pdf)

Description

Canada Thistle grows in prairies, fields and disturbed landscapes. Mature plants are 3 – 5 feet high with an extensive root system, up to 15 feet horizontal and 6 -15 feet vertical. Tends to grow in colonies unlike other thistles.

Mechanical

Mowing and cutting Canada thistle can be effective if done on a regular basis until the plant roots are depleted. The optimal time to mow Canada thistle is when the buds are formed or early flowering stage. If the flowers or seeds are formed, mowing should be avoided as it will spread the seed.

Clipping and bagging seed heads can be done in smaller populations.

Hand pulling small populations is effective if the root is entirely removed. Using a shovel or parsnip predator can help remove the root. Thick gloves are required to prevent being poked by the thistle.

Prescribed Fire

Prescribed fire can have mixed results on Canada thistle. When a prescribed burn can be used to strengthen native plant species around the thistle populations, it's more effective towards the management goal. Integrated management techniques are required for best results.

Chemical

Foliar treat Canada thistle with glyphosate (Rodeo© or Aquaneat©) or triclopyr (Garlon 3A©). Herbicide should be applied during the rosette stage for best results but can be applied up until flower buds are formed. Repeat treatments are required.

Herbicide can also be applied to the stem once it is cut. Applying herbicide until flower buds are formed is preferred.

Biological

Stem weevil, bud weevil and stem gall fly are commercially available to control Canada thistle although results have been mixed.

Grazing appears ineffective, although sheep and goats will graze on thistle during the rosette stage.

Amur Maple (Acer ginnala)

Amur Maple treatment time frames

(derived from MN DOT Noxious Weed document) http://www.dot.state.mn.us/roadsides/vegetation/pdf/noxiousweeds. pdf

		April	May	June	July	Aug	Sept	Oct	Nov	Dec- Mar
	Burn									
Harbiaida	Foliar									
Herbicide	Cut Stem									
Flowering P	eriod									

(http://www.dot.state.mn.us/roadsides/vegetation/pdf/noxiousweeds.pdf)

Description

Small free that grows to 20 feet tall. Displaces native shrubs and understory vegetation in forests, woodlands and open habitats. Produces dense shade and leafs out earlier than native vegetation.

Mechanical

Similarly, cutting without chemically treating Amur Maple stumps will not remove them.

Removing small trees with weed wrenches or grubbing is effective.

Prescribed Fire

Prescribed fire will setback Amur Maple but will not kill it.

Chemical

Applying glyphosate (Aquaneat) or triclopyr (Garlon 3A) to the cut stump of an Amur Maple will control the plant. One can also foliar spray saplings, but must be aware of spray drift especially if using glyphosate. If at a safe distance from water, triclopyr ester (Garlon 4 Ultra) can be used as a basal bark treatment.

Combined Maintenance Tables

by plant species for observed invasive species

Burn	April	May	June	July	Aug	Sept	Oct	Nov	Dec- Mar
A mur Manla									IVICI
Amur Maple									
Birdsfoot Trefoil									
Buckthorn (Common)									
Buckthorn (Glossy)									
Burdock									
Canada Thistle									
Crown Vetch									
Garlic Mustard									
Honeysuckle									
Leafy Spurge									
Motherwort									
Siberian Elm									
Sweet Clover									

Foliar Spray (Herbicide)	April	May	June	July	Aug	Sept	Oct	Nov	Dec- Mar
Amur Maple									
Birdsfoot Trefoil									
Buckthorn (Common)									
Buckthorn (Glossy)									
Burdock									
Canada Thistle									
Crown Vetch									
Garlic Mustard									
Honeysuckle									
Leafy Spurge									
Motherwort									
Siberian Elm									
Sweet Clover									

Cut Stem (Herbicide)	April	Мау	June	July	Aug	Sept	Oct	Nov	Dec- Mar
Amur Maple									
Birdsfoot Trefoil									
Buckthorn (Common)									
Buckthorn (Glossy)									
Burdock									
Canada Thistle									
Crown Vetch									
Garlic Mustard		1							1
Honeysuckle									
Leafy Spurge									
Motherwort									
Siberian Elm									
Sweet Clover									

Mow	April	May	June	July	Aug	Sept	Oct	Nov	Dec- Mar
Amur Maple									Wai
Birdsfoot Trefoil									
Buckthorn (Common)									
Buckthorn (Glossy)									
Burdock									
Canada Thistle									
Crown Vetch									
Garlic Mustard									
Honeysuckle									
Leafy Spurge									
Motherwort									
Siberian Elm									
Sweet Clover									

Don't Mow	April	May	June	July	Aug	Sept	Oct	Nov	Dec- Mar
Amur Maple			İ		İ	İ		İ	
Birdsfoot Trefoil									
Buckthorn (Common)									
Buckthorn (Glossy)									
Burdock									
Canada Thistle									
Crown Vetch									
Garlic Mustard									
Honeysuckle									
Leafy Spurge									
Motherwort									
Siberian Elm									
Sweet Clover									

Flowering	April	May	June	July	Aug	Sept	Oct	Nov	Dec- Mar
Amur Maple									
Birdsfoot Trefoil									
Buckthorn (Common)									
Buckthorn (Glossy)									
Burdock									
Canada Thistle									
Crown Vetch									
Garlic Mustard	1					1			
Honeysuckle									
Leafy Spurge									
Motherwort									
Siberian Elm]			
Sweet Clover							ĺ		

Appendix C: Native Plant Communities of Minnesota Species Lists

FIRE-DEPENDENT FOREST/WOODLAND SYSTEM
Southern Floristic Region

FDs37: Southern Dry-Mesic Oak (Maple) Woodland

FDs37

	Treq% cover	cover						Treq%	cover
Forbs, Ferns & Fern Allies			Wild grape (Vitis riparia)						
Clayton's sweet cicely (Osmorhiza claytonii)	78	:	Low Shrubs						
Pointed-leaved tick trefoil (Desmodium glutinosum)	78	_	Red raspberry (Rubus idaeus)	eus)				64	
Hog peanut (Amphicarpaea bracteata)	76	:	Tall blackberries (Rubus allegheniensis and similar Rubus	llegheniensi	s and sir	nilar Rubus	s spp.)	47	
Canada mayflower (Maianthemum canadense)	73	•	Tall Shrubs						
Wild geranium (Geranium maculatum)	69	:	Chokecherry (Prunus virginiana,	niana)				82	:
Common enchanter's nightshade (Circaea lutetiana)	60	•	American hazelnut (Corylus americana)	s americana	æ			08	1
Wild sarsaparilla (Aralia nudicaulis)	60	•	Gray dogwood (Cornus racemosa)	cemosa)	10			67	į
Lopseed (Phryma leptostachya)	60	•	Prickly ash (Zanthoxylum americanum)	americanum	-			67	:
Common false Solomon's seal (Smilacina racemosa)	60	•	Poison ivy (Toxicodendron rydbergii)	t rydbergii)				64	ļ
Pale bellwort (Uvularia sessilifolia)	60	:	Prickly gooseberry (Ribes cynosbati)	cynosbati)				49	
Lady fern (Athyrium filix-femina)	51	•	Downy arrowwood (Viburnum rafinesquianum)	um rafinesqu	uianum)			49	:
Bracken (Pteridium aquilinum)	51	:	Juneberries (Amelanchier spp.)	spp.)				47	
Sweet-scented bedstraw (Galium triflorum)	51	•	Nannyberry (Viburnum lentago)	tago)				42	
Large-leaved aster (Aster macrophyllus)	49	:	Bush honeysuckle (Diervilla lonicera)	a lonicera)				ક્ષ	
Columbine (Aquilegia canadensis)	40	•	Missouri gooseberry (Ribes missouriense)	s missourier	ise)			24	
Northern bedstraw (Galium boreale)	40	•	Beaked hazelnut (Corylus cornuta)	cornuta)				22	1
Wood anemone (Anemone quinquefolia)	40	•	Snowberry or Wolfberry (Symphoricarpos albus or S. occidentalis)	ymphoricar	oos albu	s or S. occ	identalis)	20	
Spreading dogbane (Apocynum androsaemifolium)	38	•	Red-berried elder (Sambucus racemosa)	cus racemos	sa)			20	
Maryland black snakeroot (Sanicula marilandica)	36	•	Round-leaved dogwood (Cornus rugosa)	ornus rugos	ă)			16	
Early meadow-rue (Thalictrum dioicum)	31	•							
Giant Solomon's seal (Polygonatum biflorum)	27	•	Trees	Canopy	-	Subcano	рy		Layer
Starry false Solomon's seal (Smilacina stellata)	22	•		freq% c	cover	freq%		0	cover
Starflower (Trientalis borealis)	20	•	Bur oak		i	58	6	83	
Interrupted fern (Osmunda claytoniana)	20	:	Northern pin oak			83	:	38	
Large-flowered bellwort (Uvularia grandiflora)	20	:	Northern red oak		•	13	:	22	
Elliptic shinleat (Pyrola elliptica)	20	•	White oak		:	9	:	18	
Tail-leaved aster (Aster sagittifolius)	18	•	Black cherry	29	٠	58	:	69	
Grasses & Sedges			Quaking aspen	27	:	18	:	18	
Pennsylvania sedge (Carex pensylvanica)	84	:	Red maple	27	:	56	:	53	
Moutain rice grass (Oryzopsis asperifolia)	40	•	Paper birch	20	:	£	ίt.	Ë,	
Nodding fescue (Festuca subverticiliata)	4	•	Big-toothed aspen	Ħ	:	ž	Ť	ž	
Bottlebrush grass (Elymus hystrix)	11	•	Green ash	9	:	31	:	36	
			American elm	n	c	31	:	8	1227
Woody Vines			Ironwood		144	00		10	

www.dnr.state.mn.us/npc/uplandforest.html, November 2018

FFs59: Southern Terrace Forest

FFs59

FLOODPLAIN FOREST/SYSTEM

	ned to coner				A. 60	rono1
Forbs, Ferns & Fern Allies		Ambiguous sedge (Carex amphibola)	ex amphibola)		30	٠
Wood nettle (Laportea canadensis)	98	Bland sedge (Carex blanda,	anda)		30	٠
Touch-me-not (Impatiens spp.)	• 11	Nodding fescue (Festuca subverticiliata)	ca subverticillata)		28	•
Virginia waterleaf (Hydrophyllum virginianum)	70	White grass (Leersia virginica)	rginica)		23	•
Tall coneflower (Rudbeckia laciniata)	67	Starry sedge (Carex rosea)	sea)		14	٠
Stinging nettle (Urtica dioica)	58	Gray's sedge (Carex grayi)	rayi)		12	٠
Cleavers (Galium aparine)	51	Woody Vines				
Honewort (Cryptotaenia canadensis)	49	Virginia creeper (Parthenocissus spp.)	enocissus spp.)		53	٠
White avens (Geum canadense)	40 •	Wild grape (Vitis riparia)	(1		53	•
Aniseroot (Osmorhiza longistylis)	37	Greenbrier (Smilax tamnoides)	noides)		47	٠
Blue phlox (Phlox divaricata)	37 •	Canada moonseed (M	Canada moonseed (Menispermum canadense)	(0	R	٠
Virginia knotweed (Polygonum virginianum)	35	Shrubs				
Stemless blue violets*	35	Missouri gooseberry (Ribes missouriense)	Ribes missouriense)		53	•
Erect, Smooth, or Illinois carrion-flower**	35	Prickly ash (Zanthoxylum americanum)	im americanum)		g	:
Jack-in-the-pulpit (Arisaema triphyllum)	• 8	Common elder (Sambucus canadensis)	Icus canadensis)		8	•
Rugulose or Yellow violet (Viola canadensis or V. pubescens)	30	Chokecherry (Prunus virginiana,	tirginiana)		ĸ	:
False rue anemone (Enemion biternatum)	30	Poison ivy (Toxicodendron rydbergii)	fron rydbergii)		23	1
Clearweed (Pilea spp.)	28	Nannyberry (Viburnum lentago)	ientago)		16	:
Hispid buttercup (Ranunculus hispidus)	28	Prickly gooseberry (Ribes cynosbati)	oes cynosbati)		16	•
Common enchanter's nightshade (Circaea lutetiana)	26 •	Hawthorn (Crataegus spp.	spp.)		14	:
Ontario aster (Aster ontarionis)	26 •	Turner				
Gregarious black snakeroot (Sanicula gregaria)	23	liees	0	a		ayer
Maryland black snakeroot (Sanicula marilandica)	23		freq% cover	freq% cover	0	cover
Cow parsnip (Heracleum lanatum)	23	American elm	66	67	44	•
Sweet-scented bedstraw (Galium triflorum)	21	Box elder		•	26	•
Clayton's sweet cicely (Osmorhiza claytonii)	19	Silver maple	51	21	6	•
Hog peanut (Amphicarpaea bracteata)	19	Green ash	44	40	30	•
Woodmint (Blephilia hirsuta)	16 •	Hackberry	40	28	R	•
Early meadow-rue (Thalictrum dioicum)	16	Basswood	37 •••	26 •	12	•
Starry false Solomon's seal (Smilacina stellata)	16 •	Cottonwood	30	э 3	ġ.	ž
Virginia bluebells (Mertensia virginica)	16	Black ash	28	19	19	•
Ostrich fern (Matteuccia struthiopteris)	16	Red elm	26	12	C	6
Wild geranium (Geranium maculatum)	16 •	Swamp white oak	19	• 0	16	•
Grasses & Sedges		Bitternut hickory	14	• •	14	•
Virginia wild rve (Humus virginicus)	44	Black walnut	14		,	8

www.dnr.state.mn.us/npc/wetforest.html, November 2018

FFs59 Southern Terrace Forest - Species Frequency & Cover

freq % cover	• 11		25	44 •••	30	22	15 •••	15	-	11 •	=		81 •		8		dbergii) · · ·			11		Subcanopy Shrub Layer	trea% cover trea% cover	56 ••• 63 •••	••• 48 •• 74 •	•• 56 ••• 56 •	FI	• 19 •• 33	· · · · · · · · · · · · · · · · · · ·	:
	Southern blue flag (Iris virginica)	Grasses & Sedges	Virginia wild rye (Eymus virginicus)	White grass (Leersia virginica)	Rice cut grass (Leersia oryzoides)	Hop umbrella sedge (Carex lupulina)	Cattail sedge (Carex typhina)	Ambiguous sedge (Carex amphibola)	Bladder sedge (Carex intumescens)	Stout woodreed (Cinna arundinacea)	Gray's sedge (Carex grayi)	Climbing Plants	Wild grape (Vitis riparia)	Canada moonseed (Menispermum canadense)	Greenbrier (Smilax tamnoides)	Virginia creeper (Parthenocissus spp.)	Climbing poison ivy (Toxicodendron rydbergii)	Shrubs	Climbing poison ivy (Toxicodendron rydbergii)	Black willow (Salix nigra)		Trees Canopy	freq% cover	Silver maple 96 •••••	Green ash 67 🔸	American elm 41		Hackberry 22		Box elder 11 ••
		i	•	٠	:	•	٠	:	•	•	•	٠	:	٠	•	٠	•	•	•	:	٠	:	•	٠	i	•	•	٠	100	•
		93	56	56	52	44	41	41	37	33	33	26	26	19	19	19	15	15	15	15	15	15	15	15	Ŧ	÷	÷	Ŧ	Ŧ	-
	Forbs, Ferns & Fern Allies	Wood nettle (Laportea canadensis)	Ontario aster (Aster ontarionis)	Mad dog skullcap (Scutellaria lateriflora)	Clearweed (Pilea spp.)	Bur marigold and Beggarticks (Bidens spp.)	Touch-me-not (Impatiens spp.)	Fall coneflower (Rudbeckia laciniata)	Stinging nettle (Urtica dioica)	Kidney-leaved buttercup (Ranunculus abortivus)	Narrow-leaved hedge nettle (Stachys tenuitolia)	Honewort (Cryptotaenia canadensis)	False nettle (Boehmeria cylindrica)	Wild cucumber (Echinocystis lobata)	Nodding or Virginia stickseed (Hackelia deflexa or H. virginiana)	Northern bugleweed (Lycopus unifiorus)	Side-flowering aster (Aster lateriflorus)	Dodder (Cuscuta spp.)	Tall bellflower (Campanula americana)	Virginia knotweed (Polygonum virginianum)	Germander (Teucrium canadense)	Bur cucumber (Sicyos angulatus)	Woundwort (Stachys palustris)	Cut-leaved bugleweed (Lycopus americanus)	Eastern panicled aster (Aster lanceolatus)	Green dragon (Arisaema dracontium)	White snakeroot (Eupatorium rugosum)	Stemless blue violets (Viola sororia and similar Viola spp.)	Fract Smooth or Illinois carrion-flower*	

FFs68: Southern Floodplain Forest

www.dnr.state.mn.us/npc/wetforest.html, November 2018

MHs37: Southern Dry-Mesic Oak Forest

MHs37

MESIC HARDWOOD FOREST SYSTEM Southern Floristic Region

Forbs, Ferns & Fern Allies		Climbing Plants					
Lady fern (Athyrium filix-femina)	91	 Virginia creeper (Parthenocissus spp.) 	enocissus spp.	~		86	:
Pointed-leaved tick trefoil (Desmodium glutinosum)	88	•• Wild grape (Vitis riparia)	()			62	•
Clayton's sweet cicely (Osmorhiza claytonii)	86	Low Shrubs					
Common enchanter's nightshade (Circaea lutetiana)	81	 Red raspberry (Rubus idaeus) 	idaeus)			42	•
Wild geranium (Geranium maculatum)	62	 Black raspberry (Rubus occidentalis) 	s occidentalis)			30	•
Honewort (Cryptotaenia canadensis)	72	 Tall blackberries (Rubus allegheniensis and similar Rubus spp.) 	is allegheniensi	s and sim	illar Rubus spp.)	28	:
White avens (Geum canadense)	72	Shrubs					
Lopseed (Phryma leptostachya)	72	 Chokecherry (Prunus virginiana) 	irginiana)			62	:
Hog peanut (Amphicarpaea bracteata)	70	 American hazelnut (Corylus americana) 	rylus americana	3)		72	:
White snakeroot (Eupatorium rugosum)	85	 Missouri gooseberry (Ribes missouriense) 	libes missourier	(est		8	:
Common false Solomon's seal (Smilacina racemosa)	65	 Poison ivy (Toxicodendron rydbergii) 	fron rydbergii)			8	•
Large-flowered bellwort (Uvularia grandiflora)	8	 Pagoda dogwood (Cornus alternifolia) 	rus alternifolia)			58	:
Gregarious black snakeroot (Sanicula gregaria)	58	 Prickly gooseberry (Ribes cynosbati) 	es cynosbati)			51	ŧ
Maidenhair fern (Adiantum pedatum)	56	 Gray dogwood (Cornus racemosa) 	: racemosa)			42	•
Wild sarsaparilla (Aralia nudicaulis)	56	 Round-leaved dogwood (Cornus rugosa) 	1 (Cornus rugos	sa)		30	:
Jack-in-the-pulpit (Arisaema triphyllum)	56	 Nannyberry (Viburnum lentago) 	lentago)			26	•
Sweet-scented bedstraw (Galium triflorum)	53	•	à				
Rattlesnake fern (Botrychium virginianum)	51	• Irees	Canopy	y	Subcanopy	Shrub Layer	ayer
Spreading Jacob's ladder (Polemonium reptans)	47		%t	cover	freq% cover	freq%	cover
Blue cohosh (Caulophyllum thalictroides)	47	 Northern red oak 	91		ઝ ર	72	•
Erect, Smooth, or Illinois carrion-flower*	44	 White oak 	67	:	30	28	•
Wood anemone (Anemone quinquefolia)	42	 Basswood 	51	:	74 ••	60	•
Red baneberry (Actaea rubra)	42	American elm	40	:	24 ·	40	•
Bracken (Pteridium aquilinum)	40	 Sugar maple 	35	:	49 •	28	•
Cleavers (Galium aparine)	40	 Black cherry 	g	•	67 •	20	•
Bloodroot (Sanguinaria canadensis)	40	 Ironwood 	30	:	56	8	•
Early meadow-rue (Thalictrum dioicum)	35	Bur oak	30	:	12	12	•
Maryland black snakeroot (Sanicula marilandica)	35	Red elm	30	:	51	51	:
Zigzag goldenrod (Solidago flexicaulis)	8	 Shagbark hickory 	28	•	30	28	•
Clearweed (Pilea spp.)	28	 Northern pin oak 			и г	r	8
Grasses & Sedges		Hackberry	23	•	47 •	37	•
Starry sedge (Carex rosea)	37	 Paper birch 	21	:	a a	a	3
Pennsylvania sedge (Carex pensylvanica)	જ	 Bitternut hickory 	19	•	37 •••	56	•
Bland sedue (Carex blanda)	23	 Box elder 	14	•	56	67	•

www.dnr.state.mn.us/npc/uplandforest.html, November 2018

UPs13: Southern Dry Prairie

UPs13

UPs13 Southern Dry Prairie – Species Frequency & Cover Forbs, Ferns & Fern Allies all wormwood or Tarragon (Artemisia dracunculus or A. campestris) Purple prairie clover (Dalea purpurea) Gray goldenrod (Solidago nemoralis) Hoary vervain (Verbena stricta) Prairie sagewort (Artemisia frigida) Mock pennyroyal (Hedeoma hispida) Skyblue aster (Aster oolentangiensis) Missouri goldenrod (Solidago missouriensis) Wild bergamot (Monarda fistulosa) Western ragweed (Ambrosia psilostachya) Bird's foot coreopsis (Coreopsis palmata) Flodman's thistle (Cirsium flodmanii) Stiff sunflower (Helianthus paucifiorus) Rough blazing star (Liatris aspera) Stiff goldenrod (Solidago rigida) Silky aster (Aster sericeus) Toothed evening primrose (Calylophus serrulatus) -larebell (Campanula rotundifolia) Canada goldenrod (Solidago canadensis) Grooved yellow flax (Linum sulcatum) Virginia ground cherry (Physalis virginiana) Aromatic aster (Aster oblongifolius) Hoary puccoon (Lithospermum canescens) Dotted blazing star (Liatris punctata) Bastard toad-flax (Comandra umbellata) asque-flower (Anemone patens) Daisy fleabane (Erigeron strigosus) Bearded birdfoot violet (Viola pedatifida) leart-leaved alexanders (Zizia aptera) Prairie wild onion (Allium stellatum) ^orairie turnip (Pediomelum esculentum) all cinquefoil (Potentilla arguta) varrow-leaved purple coneflower (Echinacea angustifolia) .ong-headed thimbleweed (Anemone cylindrica) leath aster (Aster ericoides) freq% 23 23 24 24 25 25 26 28 28 29 30 28 28 39 37 37 40 44 42 43 45 45 55 56 6 6 6 72 COVER : : : : . . Semi-Shrubs Shrubs Grasses & Sedges Prairie rose (Rosa arkansana) Wolfberry (Symphoricarpos occidentalis, Flowering spurge (Euphorbia corollata) Smooth sumac (Rhus glabra) Leadplant (Amorpha canescens, Sand reed-grass (Calamovilfa longifolia) Blue grama (Bouteloua gracilis) Scribner's panic grass (Panicum oligosanthes) Side-oats grama (Bouteloua curtipendula) Silky prairie clover (Dalea villosa) Field blue-eyed grass (Sisyrinchium campestre) Whorled milkweed (Asclepias verticillata) White sage (Artemisia ludoviciana) Needle-and-thread grass (Stipa comata) Wilcox's panic grass (Panicum wilcoxianum) Hairy grama (Bouteloua hirsuta) Junegrass (Koeleria pyramidata) Indian grass (Sorghastrum nutans) Plains muhly (Muhlenbergia cuspidata) Porcupine grass (Stipa spartea) Prairie dropseed (Sporobolus heterolepis) Big bluestem (Andropogon gerardii) Little bluestem (Schizachyrium scoparium, Hairy puccoon (Lithospermum caroliniense) ^Dlantain-leaved pussytoes (Antennaria plantaginifolia) Varrow-leaved puccoon (Lithospermum incisum) Green milkweed (Asclepias viridiflora) False gromwell -alse boneset (Kuhnia eupatorioides) Prairie or Balsam ragwort (Senecio plattensis or S. pauperculus) Hairy golden aster (Chrysopsis villosa) lall wormwood or Tarragon* (Onosmodium molie) 15 40 cove: : . 2

www.dnr.state.mn.us/npc/uplandgrassland.html, November 2018

UPLAND PRAIRIE SYSTEM

Southern Floristic Region

7

UPs14: Southern Dry Oak Savanna

UPs14 Southern Dry Savanna - Species Frequency & Cover

UPs14

Forbs. Ferns & Fern Allies	8	Grasses & Sedges				
Western ragweed (Ambrosia psilostachya)	80	 Junegrass (Koeleria pyramidata) 	t pyramidata)		80	•
Virginia ground cherry (Physalis virginiana)	73	 Porcupine grass (Stipa spartea) 	ipa spartea)		73	:
Hairy puccoon (Lithospermum caroliniense)	70	Little bluestem (Sch	ittle bluestem (Schizachyrium scoparium)		70	i
Gray goldenrod (Solidago nemoralis)	67	 Big bluestem (Andropogon gerardii) 	ppogon gerardii)		67	1
Hoary frostweed (Helianthemum bicknellii)	67	 Hay sedge (Carex foenea) 	benea)		53	Ŧ
Horseweed (Conyza canadensis)	60	 Purple lovegrass (E 	Purple lovegrass (Eragrostis spectabilis)		53	•
White sage (Artemisia ludoviciana)	53	 Indian grass (Sorghastrum nutans) 	astrum nutans)		40	Ī
Bearded birdfoot violet (Viola palmata)	53	 Muhlenberg's sedge 	Muhlenberg's sedge (Carex muhlenbergia)		37	:
Starry false Solomon's seal (Smilacina stellata)	47	 Pennsylvania sedge 	Pennsylvania sedge (Carex pensylvanica var. pensylvanica)	ar. pensylvanica)	37	Ŧ
Purple prairie clover (Dalea purpurea)	47	 Sand reed-grass (C 	Sand reed-grass (Calamovilta longitolia)		37	Ī
Common milkweed (Asclepias syriaca)	40	 Switchgrass (Panicum virgatum) 	um virgatum)		37	•
Long-headed thimbleweed (Anemone cylindrica)	40	 Prairie dropseed (S) 	Prairie dropseed (Sporobolus heterolepis)		37	1
Hoary puccoon (Lithospermum canescens)	40	 Long-leaved panic g 	Long-leaved panic grass (Panicum perlongum)	(mi	37	Ĩ
Prairie pinweed (Lechea stricta)	R	 Scribner's panic gras 	Scribner's panic grass (Panicum oligosanthes,	(Se	30	:
Round-headed bush clover (Lespedeza capitata)	g	 Hairy grama (Bouteloua hirsuta) 	loua hirsuta)		30	Ī
Skyblue aster (Aster oolentangiensis)	R	 Side-oats grama (B) 	Side-oats grama (Bouteloua curtipendula)		23	Ī
Rough blazing star (Liatris aspera)	g	 Fall witch grass (Leptoloma cognatum) 	otoloma cognatum)		23	•
Rock spikemoss (Selaginella rupestris)	30	 Woody Vines 				
Missouri goldenrod (Solidago missouriensis)	30	 Virginia creeper (Pa 	Virginia creeper (Parthenocissus vitacea or P. quinquefolia)	P. quinquefolia)	47	•
Bird's foot coreopsis (Coreopsis palmata)	30	 Semi-Shrubs 				
Harebell (Campanula rotundifolia)	30	 Leadplant (Amorpha canescens) 	a canescens)		53	:
Hairy golden aster (Chrysopsis villosa)	30	 Prairie rose (Rosa arkansana) 	irkansana)		43	•
Bastard toad-flax (Comandra umbellata)	30	Shrubs				
Heath aster (Aster ericoides)	27	 Chokecherry (Prunus virginiana) 	is virginiana)		50	
Showy goldenrod (Solidago speciosa)	27	 American hazelnut (Corylus americana) 	(Corylus americana)		43	Ī
Flowering spurge (Euphorbia corollata)	23	 Smooth sumac (Rhus glabra) 	is glabra)		40	:
Mock pennyroyal (Hedeoma hispida)	23	 Low or Saskatoon ju 	Low or Saskatoon juneberry (Amelanchier humilis or A. alnitolia)	umilis or A. alnifolia)	37	•
Large-flowered beard tongue (Penstemon granditiorus)	23	1	c ŝ			
Erect, Smooth, or Illinois carrion-flower*	23	Irees	Canopy	Shrub Layer		
Fall cinquefoil (Potentilia arguta)	23	•	freq% cover	freq% cover		
Stiff sunflower (Helianthus pauciflorus)	20	Bur oak	43	• 19		
Horsemint (Monarda punctata)	20	 Northern pin oak 	27 ••••	37 •		
Tall wormwood or Tarragon**	20	 Black oak 	23	23		
Silky prairie clover (Dalea villosa)	17	 Jack Pine 	17	17 •		

UPLAND PRAIRIE SYSTEM Southern Floristic Region

www.dnr.state.mn.us/npc/uplandgrassland.html, November 2018

WPs54: Southern Wet Prairie

WETLAND PRAIRIE SYSTEM Southern Floristic Region



s s 12 12 12 12 12 12 12 12 12 12 12 12 12	Bigid sedge (Carex tetarica) Flattened spikerust (Eleocharis compressa) Mat muthy grass (Muhienbergia richardsonis) Bluejoint (Calamagrostis canadensis) Baltic rush (Juncus arcticus) Tussock sedge (Carex stricta) Prairie dropsed (Sporobolus heterolepis) Narrow reedgrass (Calamagrostis stricta) Fowl manna grass (Calamagrostis stricta) Fowl manna grass (Calamagrostis stricta) Prairie trose (Rosa rkansana) Semi-Strubs Red-osier dogwood (Cornus sericea)	22 25 27 27 28 28 28 28 28 28 28 28 28 28 28 28 28	Orlay-inserved (radunad primady) Marsh vetching 27 Marsh vetching rush 27 Smooth scouring rush 25 Cut-leaved bugleweed (Lycopus americanus) Cut-leaved bugleweed 25 Maximilian's sunflower (Helianthus maximiliani) 24	THOUSAND COMPANY
₩ 29 22 22 22 23 33 33 34 47 51 88 68 72 72 74 74 29 22 24 24 25 25 33 33 34 47 51 88 68 72 72 72 74 74	Flight sedge (Carex teranica) Flattened spikerush (Eleocharis compressa) Mat muhly grass (Nutritenbergia richardsonis Bluejoint (Calamagrossis canadensis) Ballic rush (Luncus arcticus) Tussock sedge (Carex stricta) Prainie dropseed (Sporobolus heterolepis) Narrow reedgrass (Calamagrostis stricta) Fowl manna grass (Giyceria striata) Semi-Shrubs Prainie rose (Rosa arkansana) Shrubs			Maximilian's sunflow
₩ ¥ 29 29 20 20 20 20 20 20 20 20 20 20 20 20 20	Flight sedge (Carex teranica) Flattened spikerush (Eleocharis compressa) Mat muhy grass (Muhlenbergia richardsonis Bluejoint (Calamagrostis canadensis) Ballic rush (Juncus arcticus) Tussock sedge (Carex stricta) Prairie dropseed (Sporobolus heterolepis) Narrow reedgrass (Calamagrostis stricta) Fowl manna grass (Glyceria striata) Fairie trose (Rosa arkansana)			Cut-leaved buglewee
≫ 22 2 2 2 2 3 3 3 4 4 7 5 8 8 6 12 12 12 14 ∓	Bigid sedge (Carex teranica) Flattened spikerush (Eleocharis compressa) Mat muhy grass (Muhlenbergia richardsonis Bluejoint (Calamagrostis canadensis) Baltic rush (Juncus arcticus) Tussock sedge (Carex stricta) Prairie dropseed (Sporobolus heterolepis) Narrow reedgrass (Calamagrostis stricta) Fowl manna grass (Glyceria striata) Semi-Shrubs		chiniday	Smooth scouring rus
₩ 20242255333324475888 7272747	Flight sedge (Carex tetrainica) Flattened spikerush (Eleocharis compressa) Mat muhy grass (Muhienbergia richardsonis Bluejoint (Calamagrostis canadensis) Baltic rush (Juncus arcticus) Tussock sedge (Carex stricta) Prairie dropseed (Sporobolus heterolepis) Narrow reedgrass (Calamagrostis stricta) Fowl meanna grass (Calyceria striata)	• • • • • • • • • • •		Marsh vetchling (Lathyrus palustris)
≫ 22 2 2 2 3 3 3 3 4 4 5 8 8 7 7 7 7 7 7 7 7 7 7 7 7 7 7 7 7 7	Rigid sedge (Carex tetanica) Flattened spikerush (Eleocharis compressa) Mat muhly grass (Muhlenbergia richardsonis Bluejoint (Calamagrostis canadensis) Baltic rush (Juncus arcticus) Tussock sedge (Carex stricta) Prairie dropseed (Sporobolus heterolepis) Narrow reedgrass (Calamagrostis stricta)			Gray-headed coneflower (Ratibida pinnata)
₩ ₩ ₩ ₩ ₩ ₩ ₩ ₩ ₩ ₩ ₩ ₩ ₩ ₩ ₩ ₩ ₩ ₩ ₩	Rigid sedge (Carex tetanica) Flattened spikerush (Eleocharis compressa) Mat muhly grass (Muhlenbergia richardsonis Bluejoint (Calamagrostis canadensis) Baltic rush (Juncus arcticus) Tussock sedge (Carex stricta) Prairie dropseed (Sporobolus heterolepis)		Canada anemone (Anemone canadensis) 27	Canada anemone (/
ý ¥ 22 25 33 38 41 47 51 88 68 12 12 12 14 ∓ 24 25 25 33 38 38 41 47 51 88 68 12 12 12 12 14 ∓	Fligid sødge (Carex tetanica) Flattened spikerush (Eleocharis compressa) Mat muhly grass (Nutritenbergia richardsonis Bluejoint (Calamagrostis canadensis) Ballic rush (Luncus arcticus) Tussock sødge (Carex stricta)			Pale-spiked lobelia (Lobelia spicata)
≫ 25 25 28 28 44 47 57 88 88 75 75 75 74 ∓	Rigid sedge (Carex teranica) Flattened spikerush (Eleocharis compressa) Mat muhy grass (Muhlenbergia richardsonis) Bluejoint (Calamagrostis canadensis) Baltic rush (Juncus arcticus)	•••••		Yarrow (Achillea millefolium)
<i>ψ</i> 25 33 86 44 4 51 88 12 12 12 14 ∓	Rigid sedge (Carex tetanica) Flattened spikerush (Eleocharis compressa) Mat muhly grass (Muhlenbergia richardsonis Bluejoint (Calamagrostis canadensis)			Purple prairie clover (Dalea purpurea)
ý	Rigid sedge (Carex tetanica) Flattened spikerush (Eleocharis compressa) Mat muhly grass (Muhlenbergia richardsonis			Northern bedstraw (Galium boreale)
32 2 2 1 2 1 4 4 2 2 2 1 2 1 4 4 2 3 2 4 4 7	Rigid sedge (Carex tetanica) Flattened spikerush (Eleocharis compressa)	••	1	White camas (Zigadenus elegans)
	Rigid sedge (Carex tetanica)			Swamp milkweed (Asclepias incarnata)
				Prairie phlox (Phlox pilosa)
	Woolly sedge (Carex pellita)		Prairie loosestrife (Lysimachia quadriflora)	Prairie loosestrife (L
	Switchgrass (Panicum virgatum)			Stiff goldenrod (Solidago rigida)
	Indian grass (Sorghastrum nutans)	•	Spotted water hemlock (Cicuta maculata) 3	Spotted water hemlo
	Big bluestem (Andropogon gerardii)		Autumn sneezeweed (Helenium autumnale)	Autumn sneezeweec
12 12 1 14 14 12 12 1 14 14	Prairie cordgrass (Spartina pectinata)	•		Heart-leaved alexanders (Zizia aptera)
12 •	Grasses & Sedges		Northern plains blazing star (Liatris liguiistylis) 41	Northern plains blazi
12 •	Wood lily (Lilium philadelphicum)	•	(Viola nephrophylla) 41	Northern bog violet (Viola nephrophylla)
14 12 12 •••	Cup plant (Silphium perfoliatum)		(Solidago riddellii) 41	Riddell's goldenrod (Solidago riddellii)
14 14 12	Yellow stargrass (Hypoxis hirsuta)	:	Golden or False golden ragwort (Senecio aureus or S. pseudaureus) 43	Golden or False gold
14 14	Great lobelia (Lobelia siphilitica)	:		Giant goldenrod (Solidago gigantea)
4 4	Flat-topped aster (Aster umbeilatus)	•	(Zizia aurea) 49	Golden alexanders (Zizia aurea)
	Culver's root (Veronicastrum virginicum)	:		Giant, Sawtooth, or Nuttall's sunflower*
16 •	Swamp lousewort (Pedicularis lanceolata)			Great blazing star (L
18 •	Veiny pea (Lathyrus venosus)	•	Common strawberry (Fragaria virginiana) 55	Common strawberry
18 •	Rough bugleweed (Lycopus asper)	:	tirginianum)	Virginia mountain mi
20 •	Bottle gentian (Gentiana andrewsii)			Clasping dogbane (/
22 •	Swamp thistle (Cirsium muticum)		Eastern panicled aster (Aster lanceolatus) 61	Eastern panicled ast
22 •	Skyblue aster (Aster oolentangiensis)	•	ericoides) 67	Heath aster (Aster ericoides)
22 •	Canada tick trefoil (Desmodium canadense)		Tall meadow-rue (Thalictrum dasycarpum) 69	Tall meadow-rue (T)
	New England aster (Aster novae-angliae)	:	Canada goldenrod (Solidago canadensis)	Canada goldenrod (
	Grass-leaved goldenrod (Euthamia graminifolia)		Allies	Forbs, Ferns & Fern Allies

www.dnr.state.mn.us/npc/wetlandgrassland.html, November 2018

This page intentionally left blank

_

Appendix D: Shelterwood Planting

Excerpt from Crosby Park Regional Park Ecological Inventory and Restoration Management Plan, pg 70-71

Eventually the planted trees will create enough shade to shade out the light-dependent box elders. This approach of partially clearing a forest for planting is called a shelterwood pattern (figure 14). The standing trees that are left will help to protect the newly planted tree seedlings. The purpose is to establish nodes of desirable tree species throughout the disturbed woods. These nodes will greatly increase the seed sources for desirable species and greatly accelerate the conversion of the woods into a native floodplain forest. Once the areas of planted trees are a few feet high, the process can be completed for the previously uncut belts of box elder trees – thus the process could be described as a two-stage shelterwood method. For a more complete discussion of the shelterwood method, see Baughman and Jacobs, 1992.

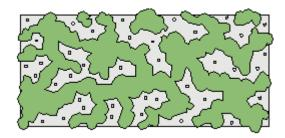


Figure: Shelterwood harvesting method of opening canopy for tree planting. Small squares represent stumps from tree clearing. (modified from Baughman & Jacobs, 1992).

Apply Garlon3a or TordonRTU onto cut stumps after cutting, as box elder vigorously stump sprouts. Use a heavy, oil-based formulation (Garlon 4) when cutting and applying in the winter. Cut tree crowns so that pieces are in contact with the ground. Leave cut wood in place to decay – preferably as large pieces that will not lend themselves readily as firewood for men camping out in the woods. Box elder wood is generally undesirable as firewood and most firewood dealers will not accept it. Much of the slash can be piled up and burned.

Tree planting would be an excellent activity for a large group of volunteers. Large numbers of local people cherish Crosby Park and may volunteer for an event. Each volunteer can plant about 25-30 tree seedlings in a single 4 hour volunteer event. For each tree, volunteers will have to dig a small hole, plant tree, water tree, and add fabric to reduce weeds.

It is recommended that this project be done as a multi-year process in waves starting with the west end of the first priority area of polygon 82. Each successive area of planting would then add on to previously planted areas. Given that there are scattered keeper trees of silver maple and green ash present in the woods, and that the planting would be in a shelterwood pattern, then it would take approximately a 60 to 100 acre area of woods for 30 acres of planting space.

A challenge for planting in portions of the floodplain is flooded river channels in the spring. The channels can be quite deep and uncrossable. For areas blocked by flooded channels, plant on rises between channels in late spring or early summer when the flood waters have abated. Plant as soon as possible after the waters recede in order to maximize growing season time for the newly planted trees and to avoid working within a dense thicket of nettles. Planting at this time will require planting either tree seedlings or containerized/burlapped stock, as bare root stock requires early spring planting.

Avoid planting into deep drifts of river sand.

This page intentionally left blank

References

Aldo Leopold Foundation. "Garlic Mustard Treatment Options." Web 01 July 2015. www.aldoleopold.org/ WoodlandSchool/assets/GMtreatment.pdf

Batcher, M. S. "Lonicera spp." Bugwood Wiki, 16 May 2012. Web 01 July 2015. wiki.bugwood.org/Lonicera_spp.

Baughman, M.J., R.D. Jacobs. 1992. A Woodland Owner's Guide to Oak Management. Department of Forest Resources, University of Minnesota. Available on-line at the U of M Extension website: http://www.extension.umn. edu/distribution/naturalresources/DD5938.html.

Blacklock, L. 1970. Hidden Falls – Crosby Lake, A Naturalist's Evaluation. Report to St. Paul Division of Parks and Recreation. A 40 page description and recommendations for protection of the area.

Chandler, M. A., Skinner, L. C., Van Riper, L. C. "Biological Control of Invasive Plants in Minnesota." Minnesota Department of Agriculture and Natural Resources. Web 06 July 2015. http://files.dnr.state.mn.us/natural_resources/ invasives/biocontrolofplants.pdf

Costello, D. F. 1969. The Prairie World. Crowell Publishing.

Dahlströma, A., Iuga, A., Lennartsson, T. 2013. Managing biodiversity rich hay meadows in the EU: a comparison of Swedish and Romanian grasslands. Environmental Conservation, Vol. 40, Issue 2.

Davis, M.A., Grime, J.P., Thompson, K. 2001. Fluctuating Resources in Plant Communities: A General Theory of Invasibility Journal of Ecology, Volume 88, Issue 3.

Duncan, C. "Managing Birdsfoot trefoil (Lotus corniculatus)." TechLine Invasive Plant News, 10 May 2013. Web 01 July 2015. http://techlinenews.com/articles/2013/managing-birdsfoot-trefoil-lotus-corniculatus

Dunevitz, H., C. Lane. 2004. Species Lists for Terrestrial and Palustrine Native Plant Communities in East-Central Minnesota, A joint project of the Minnesota Department of Natural Resources, Ecological Strategies LLC, and Great River Greening. These lists, with accompanying text, are available under the heading "East-Central Minnesota Species Lists" from the website for Great River Greening: www.greatrivergreening.org.

Fuhlendorf, S., Engle, D.M., Kerby, J. Hamilton, R. 2008. Pyric Herbivory: Rewilding Landscapes through the Recoupling of Fire and Grazing. Conservation Biology, Vol 23, Issue 3.

Gleason, H, Cronquist, A. 1992. Manual of Vascular Plants of Northeastern United States and Adjacent Canada, Second Edition. New York Botanical Garden, N.Y.

Hassler, F. "Weed Identification and Control Sheet: Motherwort." Good Oak ecological services, 13 February 2015. Web 13 July 2015. www.goodoak.com/info/weeds/motherwort.pdf

Hassler, F. "Weed Identification and Control Sheet: Canada Thistle." Good Oak ecological services, 09 January 2015. Web 06 July 2015. http://goodoak.com/info/weeds/canadathistle.pdf

Harris, Fred. 2005. Crosby Park Regional Park Ecological Inventory and Restoration Management Plan. Report by Great River Greening to the City of St. Paul.

Kilde, R. 2000. Going Native: A Prairie Restoration Handbook for Minnesota Landowners. Minnesota Department of Natural Resources, Scientific and Natural Areas Program, St. Paul, MN.

Marschner, F.J. 1974. The original vegetation of Minnesota. Map compiled from U.S. General Land Office survey notes. U.S. Forest service, North Central Forest Experiment Station, St. Paul.

Meyer, G.N., 1985, Quaternary Geologic Map of the Minneapolis – St. Paul Urban Area, Minnesota: Minnesota Geological Survey Miscellaneous Map Series, Map M-54, scale 1:48,000.

Meyer, G.N., and Swanson, L. (eds.), 1992, Geologic atlas of Ramsey County, Minnesota: Minnesota Geological Survey County Atlas Series, Atlas C-7, 7 plates, scale 1:48,000.

Minnesota County Biological Survey. 1994. Natural Communities and Rare Species of Anoka and Ramsey Counties, Minnesota [map]. Minnesota County Biological Survey Map Series No. 7, Minnesota Department of Natural Resources.

Minnesota Department of Natural Resources. 2003. Direct Seeding of Native Hardwood Trees: An Innovative Approach to Hardwood Regeneration. A 4 page brochure from the MN Department of Natural Resources Division of Forestry.

Minnesota Department of Natural Resources. 2004. Minnesota Land Cover Classification System User Manual. Version 5.3. Minnesota Department of Natural Resources, Central Region.

Minnesota Department of Natural Resources (2005). Field Guide to the Native Plant Communities of Minnesota: The Eastern Broadleaf Forest Province. Ecological Land Classification Program, Minnesota County Biological Survey, and Natural Heritage and Nongame Research Program. MNDNR St. Paul, MN. Also available on online at www.dnr. state.mn.us/npc/index.html.

Minnesota Department of Natural Resources. "Terrestrial Invasive Species: Exotic Honeysuckles." Web 01 July 2015. www.dnr.state.mn.us/invasives/terrestrialplants/woody/exotichoneysuckles.html

Minnesota Department of Natural Resources (2018). Anoka Sand Plain Subsection webpage. www.dnr.state.mn.us/ ecs/222Md/index.html, August 2018

Minnesota Department of Natural Resources (2018). St. PAul-Baldwin Plains and Moraines Subsection webpage. www.dnr.state.mn.us/ecs/222Mc/index.html, August 2018

Minnesota Department of Transportation. "Minnesota Noxious Weeds Manual – MnDOT". www.dot.state.mn.us/ roadsides/vegetation/pdf/noxiousweeds.pdf

Missouri Department of Conservation. "Crown Vetch Control." 2015. Web 06 July 2015. http://mdc.mo.gov/your-property/problem-plants-and-animals/invasive-plants/crown-vetch-control

Missouri Department of Conservation. "White and Yellow Sweet Clover Control." Web 06 July 2015. http://mdc. mo.gov/your-property/problem-plants-and-animals/invasive-plants/white-and-yellow-sweet-clover-control

Morton, T. The new English Canaan. 1637. Boston Public Library. http://archive.org/stream/ newenglishcanaan00mort/newenglishcanaan00mort_djvu.txt

Nowacki, G.J., Abrams, M.D. 2008. The Demise of Fire and "Mesophication" of Forests in the Eastern United States. BioScience, 2008, Vol 58, Issue 2.

Ownbey, G., Morley, T. 1991. Vascular Plants of Minnesota: A Checklist and Atlas. University of Minnesota Press, Minneapolis.

Pace, M.L., Cole, J.J., Carpenter, S. R, Kitchell, J.F. 1999. Trophic Cascades Revealed in Diverse Ecosystems. Trends in Ecology and Evolution. Volume 14, Issue 12

Patterson, C.J. 1992. Surficial Geology of Ramsey County. Minnesota Geological Survey, County Atlas Series, Atlas C-7, Plate 3, University of Minnesota.

Peattie, D.C. 1948. A Natural History of Trees of Eastern and Central North America. Houghton Mifflen Company.

Pennsylvania Department of Conservation and Natural Resources. "Invasive Plants in Pennsylvania: Amur Maple." Web 08 July 2015. www.dcnr.state.pa.us/cs/groups/public/documents/document/dcnr_010299.pdf

Powles, S.B. 2008. Evolved Glyphosate-Resistant Weeds Around the World: Lessons to be Learnt. Pest Management

Science, Volume 64, Issue 4.

Pyne, S. P. 2001. Fire: A Brief History. University of Washington Press

Ryan, M. 1978. Crosby – Hidden Falls Regional Park Environmental Assessment. Ramsey County Parks and Open Space.

Sauer, LJ. 1998. The Once and Future Forest; a Guide to Forest Restoration Strategies. Island Press, Washington D.C., 381p.

Thunhorst, G., Swearingen, J. M. "Plant Conservation Alliance's Alien Plant Working Group Least Wanted: Leafy Spurge." Plant Conservation Alliance, 07 July 2009. Web 06 July 2015. www.nps.gov/plants/alien/fact/eues1.htm

Tu, M., Randall, J. M., Rice, B. A. "Securigera varia." BugwoodWiki, 14 January 2014. 06 July 2015. http://wiki. bugwood.org/Securigera_varia

United States Department of Agriculture. "Field Guide for Managing Siberian Elm in the Southwest." 9 Octoder 2015. http://www.fs.usda.gov/Internet/FSE_DOCUMENTS/stelprdb5410128.pdf

Van Vleet, S. "Common Burdock." Washington State University Extension: Whitman County, April 2009. 06 July 2015. http://ext100.wsu.edu/whitman/2013/11/13/common-burdock/

Wertz, B.A., Lanini, T. "Common Burdock." Penn State Extension, 2015. Web 06 July 2015. http://extension.psu.edu/ pests/weeds/weed-id/common-burdock

Wieseler, S. "Plant Conservation Alliance's Alien Plant Working Group Least Wanted: Common Buckthorn." Plant Conservation Alliance, 07 July 2009. Web 29 July 2015. www.nps.gov/plants/alien/fact/rhca1.htm

This page intentionally left blank

_

Crosby Farm Regional Park Ecological Inventory and Restoration Management Plan 2019 Amendment

Compiled by

Maggie Barnick, Emily Dunlap and Adam Robbins City of Saint Paul, Department of Parks and Recreation, Natural Resources

> With assistance from Daniel Anderson Saint Paul Natural Resources

> > January 2019

This document provides post-2019 management recommendations for native plant communities at Crosby Farm Regional Park. The document is an amendment to the Crosby Farm Regional Park Ecological Inventory and Restoration Management Plan prepared by Great River Greening (Fred Harris), dated January 2005.

Management recommendation strategies addressed in the 2005 management plan are amended in the 2019 update as follows:

- Original recommendations are summarized in italicized text. The year the recommendations were made precede the recommendation in parentheses.
- Progress made to address these recommendations from 2005 through January 2019 follows in unformatted text.
- Current site conditions and future recommendations are in bold text and are preceded by the symbol:

OVERALL SITE STRATEGIES

The management strategies outlined below were included in the 2005 management plan as park-wide management strategies for Crosby Farm Regional Park (Crosby Farm). These management strategies are included on pages 34 – 56 in the 2005 Crosby Farm Regional Park Restoration Management Plan (2005 NRMP). Strategies unique to specific plant communities are outlined after this section, following the same format.

(2005) An engineering study is needed to identify and assess the causes and solutions to severe slope erosion from stormwater runoff on the bluffs. Once a study is completed, these severe erosion problems should be corrected.

The "Crosby Farm Park: Bluff Stabilization / Restoration Feasibility Study - St. Paul, MN" prepared by Emmons & Olivier Resources (EOR), Inc. in 2007 combined site

observations and watershed modeling to provide further, and more specific, management recommendations to correct erosion issues within the oak woodland areas of the Crosby Farm. An inventory conducted by the Ramsey Conservation District in 2004 identified 39 actively eroding points of interest. These are the same 39 points identified in the 2005 NRMP. The objectives of the EOR Bluff Stabilization Study were to determine the best methods for controlling or eliminating bluff degradation in Crosby Farm. The Study identified three primary causes of erosion:

- I. Stormwater piping discharge points
- II. Surface water runoff discharge points
- III. Pedestrian and recreational activities along the bluff

To mitigate these causes of erosion, the City of Saint Paul has taken the following steps:

- Stormwater piping discharge points EOR's 2007 Bluff Stabilization Study provides recommendations to address these points of concern. Solutions to address erosion at these discharge points are large-scale and must be concurrently addressed by the City Departments of Parks and Recreation and – as the owner of the stormsewer system – Public Works. No updates to the piped, stormwater discharge points have been made in the park, at the bluff edge, since 2005.
- II. Surface water runoff discharge points Reconstruction of the Sam Morgan trail by Saint Paul Parks and Recreation in 2010 included five filtration ditches, designed by TKDA (Toltz, King, Duvall, Anderson, and Associates, Inc. an engineering firm), between Shepard Road and the top of the bluff at Crosby Farm. These filtration basins were designed to capture and control overland flow and have reduced surface water runoff. Vegetation management practices outlined in the 2005 Management Plan, implemented as a part of the Saint Paul Oak Woodland Enhancement project (Minnesota Department of Natural Resources, Conservation Partners Legacy grant, fiscal year 2010) from 2010 2013, have further stabilized areas of concern. These practices have included invasive species removal and replanting efforts, as outlined later in this document.
- III. Pedestrian and recreational activities along the bluff Many of the recreational activities causing erosion issues are occurring mid-bluff, where oak forest and lowland hardwood forest plant communities overlap. Required improvements within the lowland forest riparian area were identified by Wenck Associates, Inc. in 2013, as identified in the Crosby Farm Regional Park Stabilization project (Project 2756-04). Multiple bioengineering practices identified in this plan were implemented by Prairie Restorations, Inc. in the spring of 2013. Funding for this work was secured by Great River Greening as a part of the Metro Big Rivers Habitat Phase II program, as recommended by the Lessard Sams Outdoor Heritage Council (FY2012). With only a few minor exceptions, the majority of the hardscaping

modifications recommended by Wenck Associates (staircase construction and handrail installation) have yet to be completed.

- Current site conditions indicate that the best management practices implemented as a part of the Sam Morgan Trail reconstruction project and the 2013 riparian area stabilization project have reduced the effects of overland flow that were contributing to areas of erosion. These areas were classified as low to moderate points of erosion in the 2005 Management Plan and EOR's 2007 Bluff Stabilization Study. Parks should continue to monitor these low to moderate points of erosion to ensure that vegetation establishment continues to progress. Areas classified as high erosion locations need to be addressed within the watershed or through large-scale engineering studies and were outside of the scope of 2013 implementation projects.
- Parks and Recreation staff should remove trees from the filtration ditches every three years and annually control herbaceous invasive species. A thorough sweep for invasive woody species was completed in summer 2015.

(2005) Actively discourage off-trail use by visitors and their pets, such as by blocking access to closed travel routes and posting signs.

Great River Greening identified suggested trail improvements to curb erosion issues at Crosby Farm in the "2004 Crosby Park: Bluff Trail Project" plan. Wenck Associates Inc. referred to this document and identified specific required trail improvements, within the oak woodland/lowland forest plant community interface, in the Crosby Farm Regional Park Stabilization project document (Project 2756-04, 2013).

In 2015, Conservation Corps of Minnesota and Iowa completed select trail improvements outlined in the "Crosby Park: Bluff Trail Project" plan. Funding was secured from a 2013 Recreational Equipment Inc. (REI) grant. A failing retaining wall was repaired and a new set of stairs were installed. The crew also regraded the trail above the staircase to decrease the likelihood of future erosion events.

Additional funding is required to complete all aspects of the trail improvements identified by Wenck Associates Inc (Project 2756-04, 2013) and as outlined in the 2004 Crosby Park: Bluff Trail Project.

(2005) Continue monitoring and removal of invasive buckthorn and Tartarian honeysuckle; buckthorn creates bare soils prone to erosion; removal work needs to continue annually.

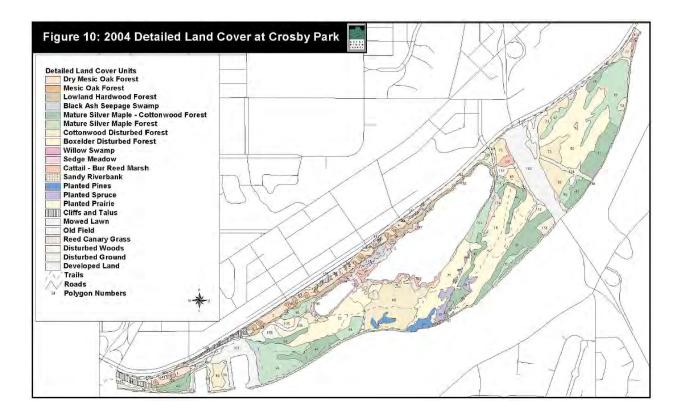
Receipt of a 2010 Minnesota Department of Natural Resources, Conservation Partners Legacy grant for the Saint Paul Oak Woodland Enhancement project, has allowed Saint Paul Parks and Recreation to make significant strides in controlling invasive woody species within the oak woodland plant communities at Crosby Farm Regional Park. Land cover units identified in the following statements refer to land cover units identified in the 2005 Crosby Farm NRMP, page 33, Figure 10 – the land cover units are identified in the figure on page 5 for reference.

- I. In 2010, Parks contracted with Natural Resources Restoration, Inc. (NRR) to control common buckthorn and Tartarian honeysuckle larger than ½ inch in diameter using the cut-stump method of control, by applying a 50% solution of Garlon 3A. Work was performed in land cover units 1 − 3 & 7 − 16. NRR staff were instructed to remove smaller (< 8" dbh) ash, elm, boxelder as appropriate to allow sunlight to reach subcanopy and groundlayer while controlling buckthorn and honeysuckle. This was completed in an effort to control or limit early successional invaders. 95% of the brush was hauled off of the slopes by NRR and removed from the site by City staff.</p>
- II. In 2010, City forestry crews removed buckthorn, Tartarian honeysuckle, diseased elm, failing green ash, Siberian elm, and boxelder from the top of the bluff to promote the growth of desirable native species.
- III. Conservation Corps Minnesota (CCM) crews performed sweeps through NRR's removal areas from 2011 – 2013 to remove any of the aforementioned species as they reached sapling size. CCM used a combination of cut-stump and flame-weeding (propane torch) treatments. Flame-weeding was used primarily in land cover unit 1 to supplement herbaceous weed management efforts at that location.
- IV. In 2013, CCM crews completed woody species control efforts as previously described for land cover units 4 6 & 17 19.

In 2017 & 2018, receipt of a 2017 Conservation Partners Legacy grant provided additional invasive species control by grazing in land cover units 4 – 6, 17 – 19, 22 & 92. These units were grazed by goats in summer 2017, fall 2017 & spring 2018. Vegetative enhancement of these units will occur in 2019.

Parks staff should monitor land cover units 1 – 19, 22 & 92 every five years, and control invasive woody species as required to encourage regeneration of desirable native species; identified in the 2005 Management Plan. Continue to limit early successional invaders such as boxelder. With the presence of Emerald Ash Borer (EAB) in Saint Paul, removal of green ash is encouraged whenever practicable. Continue use of the cut-stump method using Garlon 3A and the use of flame-weeding when appropriate. Herbaceous weeds should be monitored and controlled as needed to promote natural regeneration of trees and shrubs.

Page 4



OAK WOODLAND

Oak woodland plant communities described in the 2005 Crosby Ecological Inventory and Restoration Management Plan include: Dry Mesic Oak Forest, Mesic Oak Forest

(2005) Monitor the woods for oak wilt. Obvious signs of this disease were not detected in 2004.

As of November 2018, oak wilt has not been detected in Crosby Farm Regional Park. Parks and Recreation should continue to monitor annually.

(2005) In areas of bare soils not subject to excessive stormwater runoff, plant herbs (forbs and graminoids) to stabilize soils, enhance floristic diversity, and improve habitat for native wildlife species. Control invasive herbaceous species, including garlic mustard.

Following invasive species removal within mesic oak forest plant communities (listed as land cover units 7 - 19 in the figure on page 5), these areas were planted with a native seed mix to quickly stabilize the soils, improve diversity, and out-compete invasive herbaceous species.

- I. Invasive woody species were removed as described under management recommendation #3. All brush and slash was removed from the planting areas.
- II. Herbaceous weedy species including: garlic mustard, narrowleaf bittercress, burdock, smooth brome, and sweet clover were spot sprayed with a 3% solution of Roundup Pro, being careful to avoid injuring desirable species.
- III. In the spring of 2013, a native seed mix was hand broadcast on site by Conservation Corps Minnesota crews, just prior to a rainfall, to promote movement of the seed into the loose soils of the mesic oak forest land units. The seed mix included: Elymus canadensis, Schizachyrium scoparium, Rudbeckia hirta, Andropogon gerardii, Dalea purpurea, and Carex brevior.

Parks and Recreation should annually monitor the seeded areas and spot spray invasive species to encourage native plant establishment. In areas where green ash are adjacent to the planting areas, these trees should be proactively removed to allow more sunlight to penetrate to the groundlayer.

(2005) Garlic Mustard Control via weed whipping when plants are in flower. This may have to be done at least twice during the growing season. Top priority would be polygons 7, 8, 13 & 16 (land cover units on map, page 4). Monitor and evaluate this to determine if it is effective in reducing the garlic mustard population.

Garlic mustard spot sprayed in land cover units 7-19 in 2013 (page 5). Area monitored annually by Parks and Recreation.

Friends of the Mississippi River's "Pledge to Pull" utilizes volunteers to control garlic mustard in polygons 7 & 8 (page 5). Volunteers commit to 8 hours of garlic mustard hand pulling at this location after a brief introduction to the park and garlic mustard removal processes.

Parks and Recreation staff will continue to control garlic mustard with available resources. Individual and group volunteers will continue to be utilized for garlic mustard removal in Crosby Farm.

(2005) Promote canopy closure to enhance native habitat; plant oak trees in open areas; promote oak recruitment.

Between 2011 and 2012, community volunteers and Conservation Corps Minnesota crews helped Parks and Recreation plant 5,750 tree and shrub seedlings, and over 50,000 local-ecotype white, bur and pin oak acorns. Planting efforts occurred in land cover units 2 - 6 & 9 - 19 (page 5). Anecdotally, large numbers of oak seedlings were found in 2013 in areas where acorns were planted. Many saplings were present in 2018.

 Parks and Recreation will continue to monitor oak planting locations for native tree establishment and control invasive species as possible to encourage

Page 6

natural regeneration and establishment of newly planted trees and shrubs. Continue to follow vegetation management recommendations on pages 60 – 69 of the 2005 Crosby Farm NRMP.

(2005) Introduce biological control organisms to control garlic mustard when and if they are eventually identified and certified for release.

✤ As of January 2019, new biological controls have not been identified. Parks and Recreation will continue to monitor status.

FLOODPLAIN FORESTS

Floodplain forest plant community descriptions described in the 2005 Crosby Farm NRMP include: Mature Cottonwood-Silver Maple Forest, Mature Silver Maple Forest, Cottonwood Disturbed Forest, Boxelder Disturbed Forest, Lowland Hardwood Forest

(2005) Promote canopy closure to enhance bird habitat and create more shade to deter buckthorn. Cut box elders that may be shading and suppressing seedlings and saplings of more desirable tree species (especially basswood and green ash).

(2005) Promote replacement of box elders to allow better canopy development by cutting and stump treating large boxelders that are shading and suppressing trees seedlings of the following species: silver maple, green ash and basswood.

(2005) Boxelder stands are excellent candidates for planting other tree species to accelerate conversion of the stands to higher quality floodplain forest. A shelterwood approach is recommended, which involves cutting and stump-treating boxelder and planting seedlings or saplings of silver maple, green ash, basswood and hackberry.

Shelterwood harvest projects in Crosby Farm Regional Park began in 2005. The pilot project, based on recommendations in the 2005 Crosby Farm NRMP, was a joint effort between Parks and Recreation and Great River Greening. In October 2005, female boxelder trees were targeted for removal to create openings in the tree canopy. In all, approximately 10 acres of floodplain shelterwood openings were created. All lumber was removed from the site – hauled to trails by volunteers, to be utilized as biomass at Saint Paul's District Energy power plant. In the spring of 2006, 5,360 native trees and shrubs (bareroot whips and #2 & #5 potted plants) were installed by volunteers in these shelterwood pockets. In the winter of 2007, additional boxelder trees were removed around the periphery of the shelterwood harvest areas created in 2005. In the spring of 2007, an additional 730 trees and shrubs were planted in the area.

The first Emerald Ash Borer (EAB) infestation in Minnesota was discovered in Saint Paul in May 2009. Today, the green ash population at Crosby Farm is heavily infested with EAB. Removal of green ash will occur, as feasible, within the framework of natural resources management projects in the park. Green ash will be the initial target for removal for any future shelterwood harvest project in the park. When replanting in floodplain forest ecosystems, Saint Paul staff have selected local ecotype plant material from Southern Floodplain Forest (FFs68), and associated plant lists, developed by the Minnesota Department of Natural Resources. Ash trees included on these lists will not be replanted as a part of management activities in the park.

In 2012, Saint Paul Parks and Recreation received a Conservation Partners Legacy (CPL) grant to enhance and manage 30 acres of disturbed floodplain forest in Crosby farm Regional Park. Saint Paul Parks staff began by delineating different canopy types within the project area utilizing remote sensing (Lidar) data and aerial photographs. This data was then ground-truthed to determine the species composition of the canopy, and additional data was gathered regarding understory and ground layer composition, canopy cover percentage and regeneration. Using these data, staff were able to estimate the amount of ash and boxelder within the project area and identify shelterwood harvesting zones. While ground-truthing the species composition, staff also determined the basal area, which informed seeding and planting rates.

In spring of 2012, Conservation Corps youth crews and Saint Paul Parks staff collected and sowed approximately 1 gallon by volume of silver maple (Acer saccharinum) seed (wings attached) and 8 gallons by volume of cottonwood (Populus deltoides) seed within the project area. A contractor was hired in the fall of 2012 to remove all ash and boxelder under 5 inches in diameter. Volunteers hauled the brush and created burn piles, and sowed 60,000 hackberry, basswood and oak seeds. Brush piles were burned in the winters of 2012-2013 and 2014-2015.

In the spring of 2013, Saint Paul Parks planted a total of 3,750 tree and shrub seedlings with volunteers and Conservation Corps youth crews. Tree tubes were installed on 800 of the trees and shrubs, focusing on maples and chokecherry, which tend to experience the highest rate of deer herbivory. Staff also purchased and installed 100 seedling mats designed to reduce competition at the base of newly planted seedlings.

In winter 2013, Conservation Corps crews girdled larger green ash and boxelder within the shelterwood zones, and also removed undesirable trees along paved trails, thereby allowing more sunlight penetration to the forest floor.

In the spring of 2014, Conservation Corps crews weeded and selectively applied herbicide to garlic mustard and burdock in the project area to reduce competition for the tree seedlings.

In 2016, Great River Greening initiated restoration of the disturbed floodplain forest areas within Crosby Farm Regional Park. This work occurred in the eastern most floodplain forest (the section east of interstate 35E) – land cover units 41, 43, 48, 50, 56, 57, 62, 70 – 72, and 80 (page 5). Invasive woody species were controlled across a total of 104 acres. Species controlled included: buckthorn, honeysuckle, black locust, mulberry, Siberian elm, green ash less than 6" DBH, and diseased American elm trees. Within the 104 acre project area, targeted ash removal for all class sizes of ash

occurred on 18 acres of land. An additional 14.5 acres were cleared of all ash trees plus boxelder trees with a DBH of 12" or less, mimicking a shelterwood harvest model to forest restoration. These 14.5 acres were replanted utilizing volunteer labor. Great River Greening (GRG) held two volunteer planting events in spring 2018, with 180 total volunteers. Additional GRG crew and Conservation Corps Minnesota work days completed this work. In total, 5,300 seedlings were installed – 700 of which were protected with Plantra Grow Tubes and weed matting. The following table lists the tree and shrubs species installed:

Acer saccharinum	Silver maple	2400
Populus deltoids	Cottonwood	900
Prunus virginiana	Chokecherry	500
Viburnum dentatum	Arrowwood viburnum	500
Quercus bicolor	Swamp white oak	500
Sambucus canadensis	Common elderberry	500

Trees and shrubs installed by Great River Greening in Crosby Farm floodplain forest in 2016

Saint Paul Parks and Recreation received a 2017 Conservation Partners Legacy (CPL) grant to restore 210 acres of disturbed floodplain forest at Crosby Farm Regional Park, adjacent to land covered by the 2012 CPL grant. The work completed under this grant will provide non-fragmented, contiguous management areas. The grant period is early 2017 through June 2020. Conservation Corps Minnesota crews, Saint Paul Parks and Recreation staff, and contractors will perform a woody invasive species sweep throughout the entire 210 acre area. This work was initiated in spring 2018 and will continue throughout the grant period. As there have been confirmed Emerald Ash Borer (EAB) infestations within this 210 acre project area, green ash will be selectively removed to create shelterwood openings. Local ecotype plant material will be installed in these openings. Tree tubes will be installed on select trees to protect from deer herbivory.

 Continue to sweep areas for invasive species. Maintain shelterwood openings to ensure adequate sapling survival.

SWAMPS

Swamp plant communities from 2005 Crosby Ecological Inventory and Restoration Management Plan include: Black Ash Sweepage Swamp, Cattail-Bur Reed Marsh, Sedge Meadow, and Willow Swamp.

(2005) Control reed canary grass patches to keep it out of the black ash sweepage swamps and sedge meadows. Cut reed canary grass down to ground level in June just after it has sent up flowering stems – a brush saw fitted with a grass blade works well – leave cuttings in place. Follow-up spraying: spot spray or apply with wick application

Roundup (or Rodeo if near open water) on to the previously cut reed canary after first frost in fall (late Sept. or Oct.). Be careful to avoid spraying other plants.

✤ As of January 2019, Parks and Recreation has not completed any work within the Black Ash Sweepage Swamp/Sedge Meadow complex.

(2005) Enhance sedge meadow conditions that promote the invasion, expansion and takeover by reed canary in these meadows. This should include monitoring for silt deposition via erosion from upslope.

(2005) Consider selective removal of clumps of narrow leaf cattail in sedge meadows. This could be accomplished by winter cutting in areas that flood in the spring (cut as low as possible – water above cut tips in the spring will kill the plants); or by selective application of Roundup (or Rodeo near water) onto plants using wick or glove application.

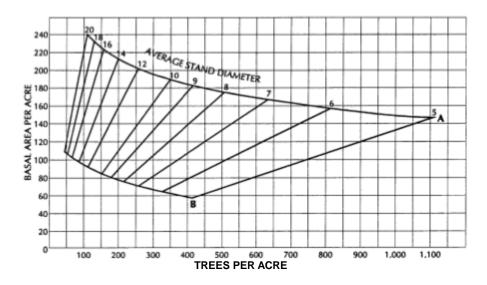
As of January 2019, Parks and Recreation has not completed any work within the Sedge Meadow.

PLANTED PINES/SPRUCE

(2005) Thin out dense pine stands to promote healthier trees. 10x10 foot spacing between trees will promote healthier, stronger trees.

(2005) Remove dead spruce trees and thin the stands to allow the remaining trees more space and light.

This future recommendation is from Dan Anderson, Urban Forester for the City of Saint Paul: "The recommendations in the attached documentⁱ are still pertinent and are what I recommend. The only differences being that I was looking at Basal Area (BA) as the way to calculate stocking instead of just trees per acre and I am not sure that 6" diameter is accurate anymore. Of note is on page 2 the #3 recommendation, "Conduct first thinning when the stand attains 150 square feet per acre basal area. If the stand is significantly above recommended maximum density, exercise caution and consider thinning to a higher residual basal area (e.g. 120 square feet/acre) to reduce risk." To get the recommended BA of 150 to 120 the number of trees per acre to remain on the site after a thin depends on the average tree diameter, see figure below. So, if you want the recommended 450 trees per acre in your plan then the average tree diameter at breast height would need to be around 7 inches to meet the recommended stocking level. If the average diameter is larger, you need to reduce the number of trees per acre to adjust. I think that using recommendations that are geared toward production silviculture are apt since their goal is the fastest effective growth, which means healthy full crown trees."



✤ As of January 2019, Parks and Recreation has not thinned pine stands.

DISTURBED WOODS

(2005) Eliminate brush thickets. For sumac, this involves cutting twice a year at flowering time and treating stumps with Roundup.

As of January 2019, Parks and Recreation has elected to not control Minnesota-native small tree and large shrub species within Disturbed Woods.

(2005) Plant trees into existing large gaps, or gaps created by cutting and stump treating box elder. Protect the planted trees with tree mats. Plant mostly bur oak and white oak which are less susceptible to oak wilt than red oak.

In the Spring of 2013, Great River Greening, as a part of the Metro Big Rivers Habitat – Phase II program as recommended by the Lessard Sams Outdoor Heritage Council (FY2012), hired Prairie Restorations, Inc. to initiate forest gap creation in land cover units 5, 6 & 92 (page 5).

Saint Paul Parks and Recreation's 2017 Conservation Partners Legacy grant provided additional invasive species control by grazing in land cover units 5, 6 & 92 (page 5). These units were grazed by goats in summer 2017, fall 2017 & spring 2018. Vegetative enhancement of these units will occur in 2019.

As of January 2019, Parks and Recreation selects replacement tree and shrub species consistent with recommendations within the State of Minnesota Department of Natural Resources' <u>Field Guide to the Native Plant Communities</u> of Minnesota, The Eastern Broadleaf Forest Province, 2005. Continue to sweep areas for invasive species. Maintain shelterwood openings to ensure adequate sapling survival.

PLANTED PRAIRIE

(2005) Continue to hand pull or spot spray Canada thistle. Canada thistle populations greatly expand in cool wet years and contract in dry years.

(2005) Treat heavy populations of exotic grasses and plant a diverse assemblage of prairie forbs and grasses.

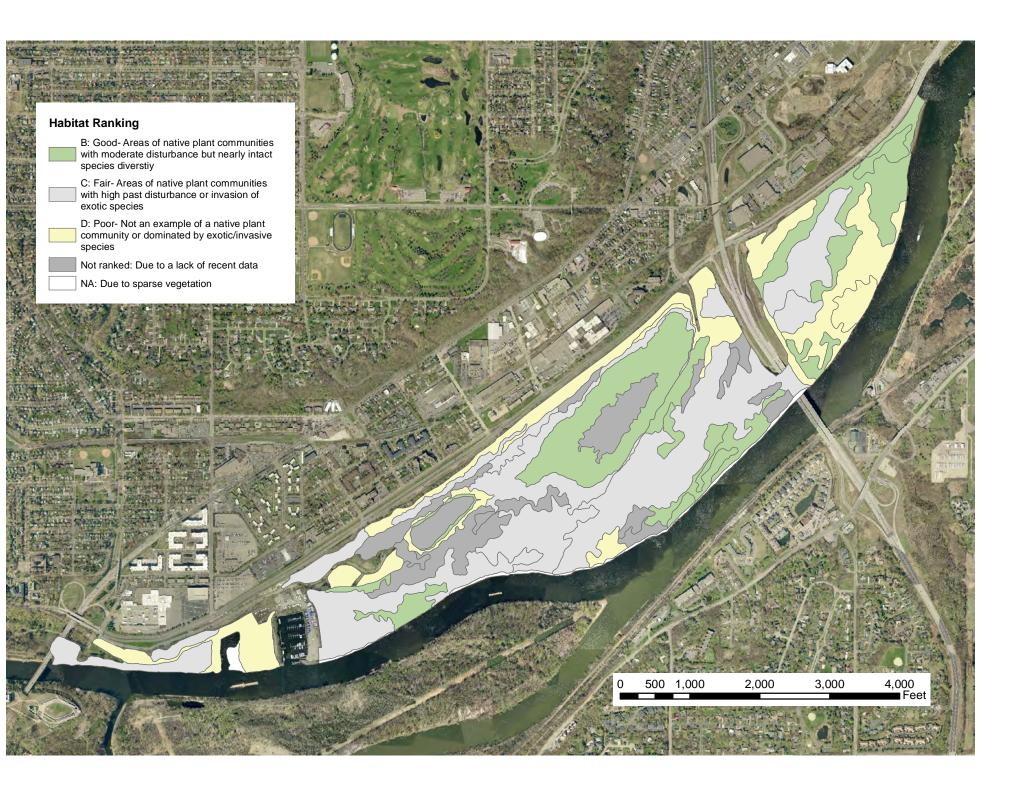
In 2013, the parking lot and main entrance to Crosby Farm were redesigned. As a part of this project, raingarden and filtration systems were added and all prairie areas immediately to the east of the main parking lot were expanded and seeded with a mesic to wet prairie seed mix. In the spring of 2015, a prescribed burn of the entire prairie complex was completed by Saint Paul Parks and Recreation staff, resulting in 95% consumption of vegetation.

Saint Paul staff has continued to mow the planted prairies on an annual basis to control weedy or invasive species such as Canada thistle, burdock and wild parsnip. Staff have spot sprayed wild parsnip in a further effort to control this species as it is on the Minnesota State Listed Noxious Weeds list, considered a Prohibited: Control species, wherein, a plant listed as "Prohibited: Control" must be controlled preventing the maturation and spread of propagating parts.

 Continue to mow, hand-pull and spot treat invasive or weedy species when necessary.

Solution Use prescribed fire as a management tool when conditions are appropriate.

ⁱ Attachment 1: Considerations in the Management of Young Red Pine Stands: Implications to Growth, Yield and Economics



Crosby Farm Regional Park Ecological Inventory and Restoration Management Plan

Prepared for the City of St. Paul Division of Parks and Recreation by Great River Greening January 2005 With assistance from the Ramsey Conservation District











Crosby Farm Regional Park Ecological Inventory and Restoration Management Plan

Compiled by Fred Harris Great River Greening

With assistance from Tom Petersen, Dave Bauer, Matt Swanson Ramsey Conservation District

January 2005

Great River Greening (GRG) is a nonprofit organization that restores valuable and endangered natural areas in the greater Twin Cities by engaging individuals and communities in stewardship of the Mississippi, Minnesota and St. Croix river valleys and their watersheds. Greening involves local citizens in hands-on volunteer and training programs on a larger scale than any other Twin Cities organization– 14,000 since inception in 1995. (See Appendix D for more information).

Ramsey Conservation District (RCD) is a special purpose local government agency responsible for promoting the conservation of Ramsey County's natural resources. The district, through its publicly elected board of supervisors and staff, assists private citizens, businesses, and other governmental agencies implement natural resource conservation practices.

Fred Harris, Ph.D. is the Lead Ecologist for Great River Greening. He conducts ecological inventories and writes restoration plans. Previously, he worked for many years with the Minnesota Department of Natural Resources as a plant ecologist with the Minnesota County Biological Survey and as an ecologist for the Minnesota Chapter of The Nature Conservancy.

Tom Petersen, Ramsey Conservation District Manager, is responsible for the administration and management of all district programs. He has 25 years of experience in urban land use conservation programs and has specialized in soil erosion control and landscape restoration technologies and wetland ecology.

Dave Bauer, District Conservation Technology Specialist and Mn Licensed Professional Soil Scientist, is responsible for District GIS technologies and services, applied soil science programs, and soil erosion and sediment control programs. He has nine years of experience in this area.

Matt Swanson, District Groundwater Specialist and Mn Licensed Professional Geologist, is responsible for developing and implementing the District's groundwater quality protection programs and geologic and hydro-geologic science programs. He has 15 years of experience, including consulting and government work.

Executive Summary

Crosby Farm Regional Park is the largest natural park within the City of St. Paul. It is also a significant natural area within the State of Minnesota Mississippi River Critical Area Corridor and the Mississippi National River and Recreation Area (MNRRA). The park consists of a large area of floodplain and valley side slopes, the "bluffs," along the Mississippi River near its confluence with the Minnesota River. The park's forests, wetlands and lakes are important refuges for a broad diversity of native wildlife species. As a natural oasis of oak woods, marshes, lakes, floodplain forests and Mississippi River shoreline in a major metropolitan area, the park attracts tens of thousands of local residents throughout the year.

A detailed vegetation inventory, analysis of management problems, and assessment of bluff trails was conducted in 2004. The bluff trails analysis completed in June focuses on recommendations for ameliorating erosion problems and improving trail design. It was published separately in a companion report entitled *Crosby Park Bluff Trail Project: Design Strategies for an Ecologically Sustainable Bluff Trail* (Shaw et al. 2004) also compiled by Great River Greening.

This report on Crosby Farm Regional Park focuses on the following main objectives: A.) preliminary documentation and assessment of bluff erosion problems; B.) detailed inventory and mapping of terrestrial and wetland native plant communities in the park; C.) identification and analysis of problem areas needing management and restoration work; and D.) identification of strategies for managing and reconstructing native plant communities in the park.

Appendices to this inventory and management plan provide technical information to supplement the recommendations, including a checklist of plants seen in the park in 2004, detailed plant species lists of target native plant communities, and information about controlling exotic species.

Preliminary examinations of the bluffs along the north side of Crosby Park reveal numerous examples of erosion from excess storm water runoff and off-trail traffic, ranging from low levels of sandstone weathering to deep canyons incised into the bluff. This erosion is compromising the integrity of the native vegetation of the bluffs, washing out portions of the park's trail system, and depositing silt and sand into the park's lakes.

Crosby Park has a broad range of terrestrial and wetland native plant communities containing over 300 plant species. Vegetation survey highlights include areas of intact sedge meadow, black ash seepage swamps, areas of diverse spring ephemeral wildflowers, a colony of Kentucky coffee trees, and large tracts of intact floodplain forest.

This project was not intended to inventory the wildlife species, aquatic environments or recreation/environmental education values of the park – subjects that should be addressed in future inventory and management plans.

Acknowledgements

This project was made possible with major funding from the Capitol Region Watershed District, the Minnesota Environment and Natural Resources Trust Fund as recommended by the Legislative Commission on Minnesota Resources, and the U.S. National Park Service via the Mississippi National River and Recreation Area. Additional financial or in-kind contributions to the project were provided by the Ramsey Conservation District, the City of St. Paul Division of Parks and Recreation, the Carolyn Foundation, and Great River Greening.

This project would not have existed without the leadership of Patricia Freeman, Environmental Resource Specialist for St. Paul Parks and Recreation, who initiated the project, brought a diverse group of resource professionals together for input, and organized funding to make it a reality. Dan Tix assisted air photo interpretations, vegetation surveys, and plant identification. Alan Olson and Richard Peterson, Minnesota DNR Foresters, provided extensive advice on strategies for forest restoration. Michael Varien, Melissa Peterson, Katie Anderson, and Adam DeKeyrel mapped the park's buckthorn concentrations. Dan Shaw, Wiley Buck, Cade Hammerschmidt, Patricia Freeman, Mark Doneaux, Cy Kosel, Nancy Duncan, John Grzybek, and Kelly Osborn reviewed and commented on drafts of the report.

Table of Contents

Executive Summary	Page 2
Acknowledgements	3
Description of Project Area	7
Geology (by Ramsey CD staff)	7
Hydrogeology (by Ramsey CD staff)	10
Bluff Soils (by Ramsey CD staff)	10
Topography Classes (by Ramsey CD staff)	12
Pre-settlement Vegetation	13
Post-settlement Land Use History	13
2004 Preliminary Assessment of Bluff Slope Erosion (by Ramsey CD)	17
2004 Detailed Vegetation Inventory	29
Previous Inventories	29
2004 Inventory Procedure	31
Results	
Dry Mesic Oak Forest	34
Mesic Oak Forest	35
Lowland Hardwood Forest	39
Black Ash Seepage Swamp	40
Cliffs and Talus	41
Mature Cottonwood - Silver Maple Forest	42
Mature Silver Maple Forest	43
Cottonwood Disturbed Forest	44
Box Elder Disturbed Forest	45
Planted Pines	46
Planted Spruce	47
Disturbed Woods	48
Cattail – Bur Reed Marsh	49
Sedge Meadow	50
Willow Swamp	51
Reed Canary Grass	52
Planted Prairie	53
Old Field	53
Disturbed Ground	54
Mowed Lawn	55
Developed Land	55
Sandy Riverbank	56
Open Water	56
2004 Plant Community Quality Ranks	57

Potential Management and Restoration Projects	59
Summary	59
Project descriptions in approximate order of priority:	
1. Bluff slope erosion control	60
2. Continued exotic species monitoring and control	60
3. Bluff trail redesign and reconstruction	65
4. Bluff slope forest soil stabilization and floristic enhancement	65
5. Mesic forest ravine garlic mustard control	67
6. Bluff slope oak forest canopy closure	68
7. Floodplain forest restoration	69
8. Shepard road bluff slope forest restoration	73
9. Parking lot prairie management and enhancement	74
10. Terrace savanna reconstruction	75

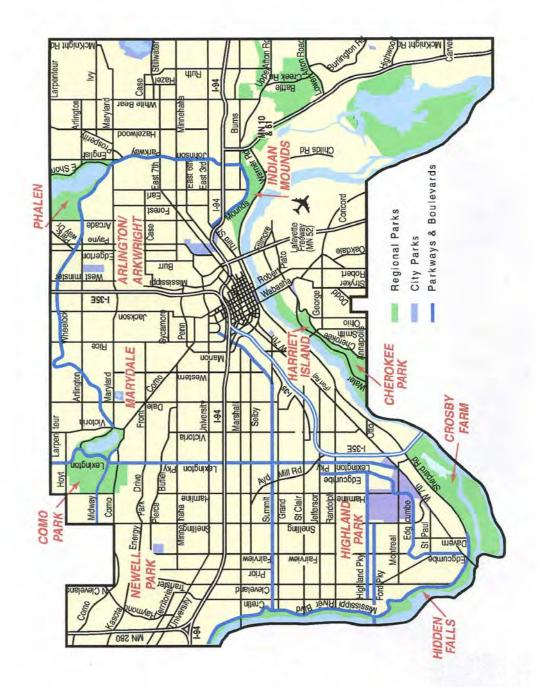
References


List of	Figures
---------	---------

Figure 1: Crosby Park Location	6
Figure 2: Surficial Geology at Crosby Park	9
Figure 3: Soil Types at Crosby Park	11
Figure 4: Pre-settlement Vegetation at Crosby Park	14
Figure 5: 1940 Aerial Photo of Crosby Farm Area	16
Figure 6: West Bluff Erosion Sites at Crosby Farm Park	27
Figure 7: East Bluff Erosion Sites at Crosby Farm Park	28
Figure 8: MLCCS Land Cover at Crosby Park	30
Figure 9: 1994 Color Infra Red Photo of Crosby Farm Park area	32
Figure 10: 2004 Detailed Land Cover at Crosby Park	33
Figure 11: Quality Ranks for Existing Vegetation at Crosby Park	58
Figure 12: Buckthorn Concentrations at Crosby Park	63
Figure 13: Other Exotic Species Concentrations at Crosby Park	64
Figure 14: Shelterwood Forest Clearing Pattern	71

Appendices:

Appendix A: Plant Species Recorded at Crosby Park in 2004 Inventory	80
Appendix B: Plant Species Lists for Native Plant Communities at Crosby Park	86
Appendix C: Fact Sheets for Exotic and Invasive Plants	108
Appendix D: Great River Greening	139





Description of Project Area

General Location:

Near the end of the last glaciation in Minnesota, the Crosby Park region was buried in glacial till of the Grantsburg Sublobe. This was an extension of the Des Moines Lobe glacier that covered much of western and southern Minnesota. As the glacial period ended, a huge meltwater stream, Glacial River Warren, carved through the glacial till deposits and underlying sedimentary bedrock layers where the park occurs today. A high, level terrace north of Crosby Park, now occupied by Shepard Road and West 7th St., is evidence of this huge glacial stream. Further downcutting by the modern Mississippi River within the glacial river valley cut further into the underlying limestone and sandstone bedrock and formed the smaller valley now occupied by the Mississippi River. The north edge of this valley forms the bluffs along the north edge of Crosby Park.

Geology:

The geology in the Crosby Farm Park area is relatively straightforward. The bluffs are capped by the Platteville Formation, which is relatively resistant to erosion. The slope of the bluffs is underlain by the St. Peter Sandstone. At the base of the bluffs, Holocene (recent) floodplain alluvium laps over the St. Peter. The bedrock units are essentially horizontal, with just a slight regional dip, so structure does not affect outcrop patterns.

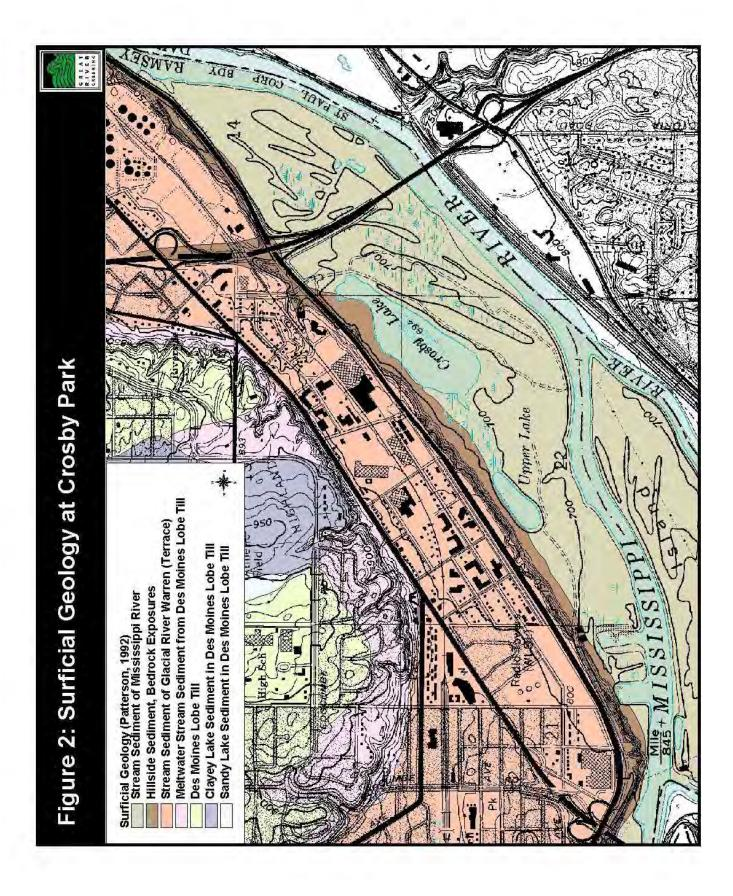
As noted, the top of the bluffs is capped by limestone and dolomite of the Platteville Formation. This unit is a light-gray, thin- to medium-bedded dolomitic limestone and dolomite with some discontinuous, very thin shale beds. Where weathered, the Platteville Formation is typically buff to tan in color, with fresher surfaces showing the gray coloring. In the metro area, the Platteville formation may be 30 feet thick or greater (Meyer and Swanson, 1992; Mossler and Tipping, 2000).

In some locations, the Platteville is underlain by a thin (typically 3 to 5 feet or less), green shale unit known as the Glenwood Formation. The presence of this unit along the bluffs is not always clear, largely because it is much more susceptible to erosion and is likely to have eroded back and be covered with other material. At some locations (e.g., gullies) where there are larger outcrops, the unit appears to be present, but the outcrop could not be reached to confirm this.

The slope of the bluffs is formed on or within the St. Peter Sandstone. In the metro area, the St. Peter is 128 to 166 feet thick, with the upper 100 feet being a light gray to light yellow to white, fine- to medium-grained, poorly cemented sandstone with thick to massive bedding (Mossler and Tipping, 2000). Only this upper portion of the St. Peter Sandstone is present along the Crosby Park bluffs. The unit is generally light gray to light tan or buff when exposed in outcrops at the park. In the past, the St. Peter has been mined for glass sand, and many man-made caves have been dug into the bluffs all along the Mississippi River in St. Paul. One such cave is present across the access road from

the Watergate Marina. Some caves in the St. Peter are also present due to natural erosion by moving water; as a result of being poorly cemented, the St. Peter Sandstone can be vulnerable to erosion. Relative to the Platteville caprock above, the St. Peter is clearly more susceptible to erosion.

Along the base of the bluffs in the Crosby Park area are unconsolidated alluvial deposits. Meyer (1985) mapped this particular area as "floodplain alluvium (clayey)", described as principally clay and silt, commonly mixed with variable amounts of sand. It may be overlain with fill in developed areas. At the western end of the park, the alluvium is mapped as being dominated by sand. So, most of the material observed at the bottom of the bluffs is floodplain deposits. This is further evidenced by noting that where there is silt- or clay-dominated material at the base of the bluffs, it is much darker than the soils on the bluffs and slopes, owing to the greater organic content typical of alluvial floodplain deposits.



Hydrogeology:

In the geologic units of concern at Crosby Park, the groundwater flow direction is generally toward the Mississippi River, which is the discharge point for the unconsolidated and shallow bedrock aquifers in this area. So, flow is roughly perpendicular to the bluff face. In the bluffs area, the regional water table is very close to the same elevation as the river, or about 690 feet (Meyer and Swanson, 1992). As a result, the water table is roughly 100 feet below the ground surface at the top of the bluffs, and roughly 5 to 10 feet below the surface at the foot of the bluffs, and possibly less depending on the local topography and the river stage.

Some seeps are present along the bluffs. These seeps are present within the St. Peter Sandstone, which is unusual. Typically, springs emerge along the Mississippi River bluffs where a very low-permeability geologic unit underlies a more permeable unit. Water is held up above the low-permeability unit (or "perched"), then where this interface is exposed on the bluffs, the water flows out, with the flow rate determined by several factors. The seeps in Crosby Park are likely to represent instances where cracks provide a localized preferential pathway for migration of small amounts of water that have infiltrated into the St. Peter Sandstone.

As indicated by the name, seeps have relatively little water moving out from the rock to the surface. It is unlikely that flowing water will be observed, unless the climate has been generally wet. In addition, urbanization of the terrace above the bluffs has limited the infiltration of precipitation, reducing the amount of water that can reach these seeps.

Bluff Soils at Crosby Park:

Mapped Soil:

The soil mapped is the Dorerton-Rock outcrop complex, 25 to 65 percent slopes, 1819F (Figure 3). As mapped, the topsoil consists of a very dark gray sandy loam about 4 inches thick over a dark brown fine sandy loam about 6 inches thick. The subsoil is a dark brown gravelly clay loam, often with larger stones. The mapped soil has a medium level of natural fertility, is moderately permeable, has moderate available water capacity, and has rapid surface water runoff (Vinar, 1977).

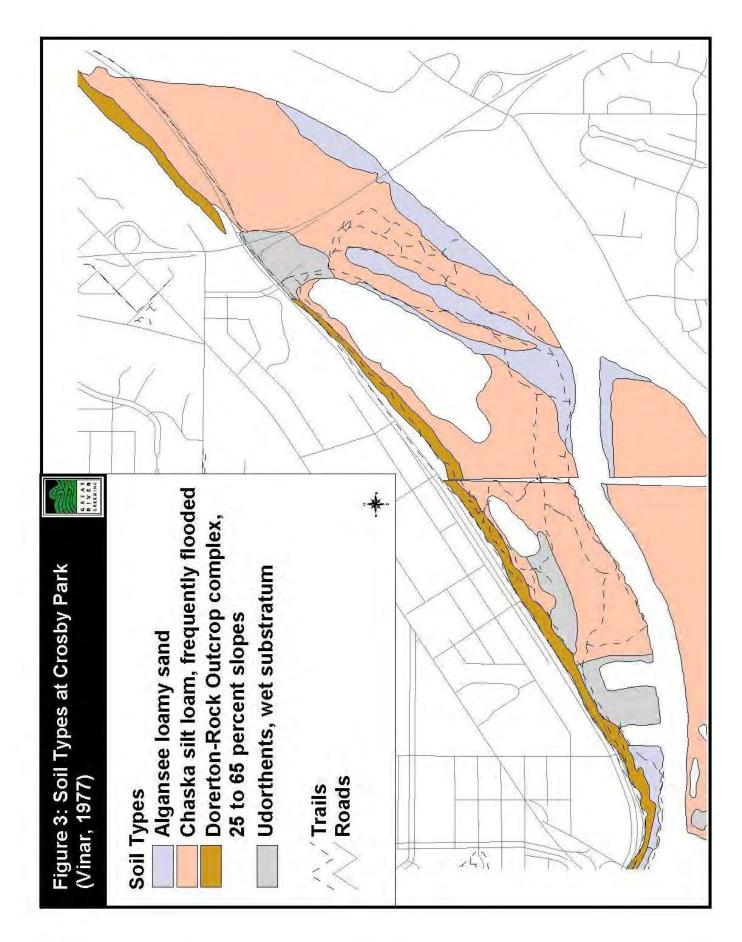
Field Observations:

Technicians observed soil properties along seven transects from summit to foot slope. The soils identified in the field seemed to fit into the mapped soil with the following variations.

The subsoil seems to be absent in most cases.

As a general rule, soil seemed to be shallower as the steepness increased. Soil also seemed to be shallower near the summit and deeper near the foot slope. Finally, soils tended to be higher in sand content near the foot slope, which lowers the moisture holding ability of the soil.

The soils further varied with four topography classes noted in the field.



Topography Classes

Sandstone Spurs:

A sandstone spur occurs where the limestone is not exposed at the surface or where the outcrop is set apart from the lower bluff by a gentler slope. The slopes range from 40-80%. These soils are extremely well drained and consists of loam (~20% clay, 40% silt, 40% sand) near the summit and sandy loam (~10% clay, 25% silt, 65% sand) near the foot. Near the summit, there are usually many limestone pieces, with up to 80% surface coverage and rocks make up 50% of the soil. These soils tend to have less moisture nearer the foot slope. The soil depth ranges from less than 12 inches near the summit to greater then 36 inches near the foot.

Float Slopes:

A float slope occurs when a steep slope occurs beneath a limestone outcrop. It is very steep, mostly 70-80% and covered by limestone and sandstone pieces, 40-80%. The soil is less than 12 inches and dominated by 20-50% rock fragments. The soils tend to be loam (~20% clay, 40% silt, 40% sand). Near the foot slope, where the slope is less then 50%, the soil tends to be a sandy loam (~10% clay, 25% silt, 65% sand) and can be more then 20 inches deep with a decrease in rock fragments. This soil tends to have less moisture near the foot slope when compared to soils near the summit.

Gullies:

Gullies are highly eroded and consist mostly of float and debris/fill in the channels and exposed bedrock or very shallow soils on the walls. Most soil that accumulates or forms tends to be washed down slope.

Fill:

Construction of Shepherd Road appears to have been the reason for some areas of fill along the bluff. These soils are variable, but often consist of a sandy clay loam (~25% clay, 15% silt, 60% sand). Depth of fill varies between 12 inches and 24 inches. A buried soil sometimes has been preserved below this layer as another sandy clay loam. Moisture on these features tends to be higher than on other features, but is still low overall. There are many pieces of bricks, asphalt, and other building materials, which is the easiest way to identify this topography in the field.

Pre-settlement Vegetation

In 1930, Frances J. Marschner mapped the pre-settlement vegetation of Minnesota using bearing tree and line notes recorded by surveyors of the Public Land Survey in the mid-1800s as they marked the grid of section lines across the state. Marschner's map (Figure 4) indicates that the pre-settlement vegetation of the Crosby Park area consisted of River Bottom Forest within the floodplain of the Mississippi River and Oak Openings and Barrens on most of the high, glacial river terrace on the north edge of the park above the Platteville Limestone cliffs. An area of "Big Woods," Marschner's generic term for hardwood forest, was mapped farther north on rolling Des Moines lobe deposits outside the glacial river valley (Marschner 1974).

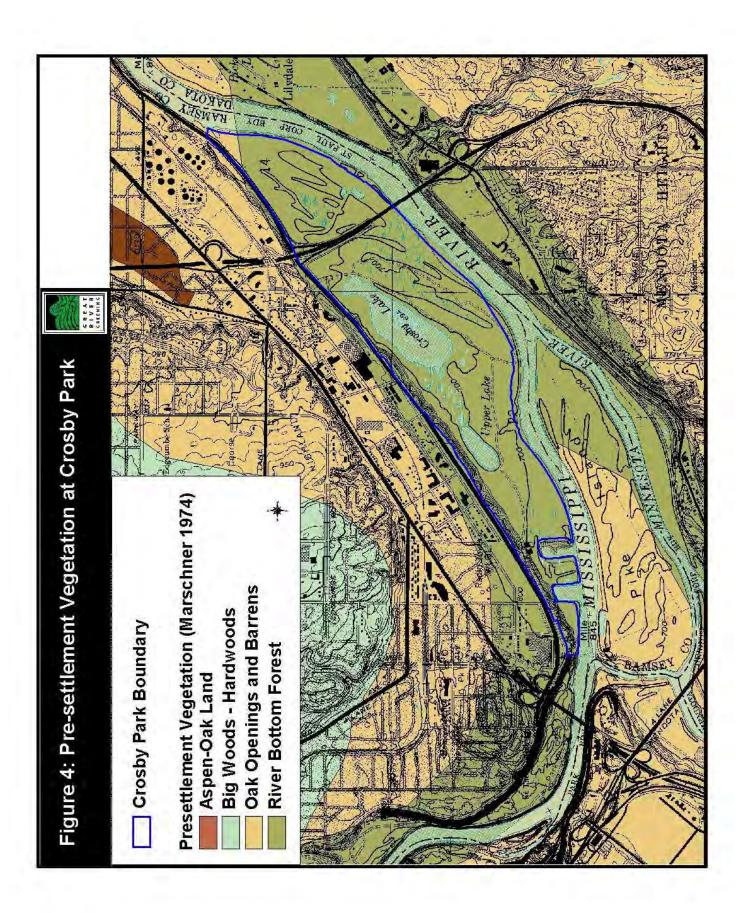
River bottom forest consisted predominantly of floodplain forest dominated by elm, ash, cottonwood, box elder, silver maple, willow, aspen and hackberry. American elms were common bearing trees in this community.

Oak openings and barrens consisted predominantly of scattered trees and groves of oaks in scrubby form with patches of open prairie and areas of brush and thickets. Present day communities in this category include oak savannas and woodlands. Marschner's boundary between river bottom forest and oak openings and barrens along the north side of the park does not coincide exactly with the terrace edge that forms the bluffs along the north edge of the park. This is an error of scale: Marshner's map was created on a very large scale and the boundary lines between vegetation units are not accurate within several hundred feet. The vegetation currently present at Crosby clearly demonstrates that the original vegetation of the bluffs and the terrace above the bluffs was part of the oak openings and barrens region. Prairie plants remaining from past savannas are still hanging on along the tops of the bluffs, particularly above the limestone cliffs by the entrance road at the west end of the park. The lower half of the bluffs may have been more of a mesic forest rather than savanna, as these areas are presently dominated by red oaks and contain a dry-mesic to mesic shade tolerant flora. The pre-settlement river bottom forest was clearly confined to the low floodplain below the bluffs.

Post-settlement Land Use History

Thomas Crosby first established a 160 acre farm at the southwest end of the park in 1858. The area was then continuously farmed until it was purchased for a park in 1962. Crosby raised cattle, dairy cows, horses, pigs and chickens, and grew potatoes and apples (MNRRA 2004).


An aerial photo from 1940 shows the high intensity of farming in the area (figure5). Crosby Lake was considerably smaller than it is today. A farm access road followed the southern edge of the lake. Much of the floodplain southeast and southwest of Crosby and Upper Lakes was cultivated. The lower, more frequently flooded portions of the floodplain north and west of the lakes, as well as much of the east end, were grazed and also largely devoid of trees. Floodplain forest trees were confined to narrow zones within grazed areas near the Mississippi River. Most of the floodplain forest remnants were



thinned by past logging and many of the trees appear to be very young. The bluff slopes along the north edge of the park had very thin tree cover limited to discrete patches: many of the spur ridges had few or no trees and most trees were confined to ravines. These bluffs were thinned by logging and probably grazed. The far westernmost end of what is today's park was much less disturbed than the rest of the area, as the bluffs and floodplain are heavily wooded there in the 1940 photo. The straight line separating this end from the rest of the present park area suggests that that this western tip was in a different ownership from the Crosby farm.

Since 1962, the former Crosby farm has been managed as a public park. By 1970, many of the formerly cultivated and pastured fields on the floodplain were in the "first stages of reverting to forest" (Blacklock 1970). Blacklock also described areas of floodplain forest that had not been cleared as mature "climax" forest containing dense wood nettle cover – which is much the way these stands appear today. Blacklock observed huge American elms estimated at 14 or more feet in circumference – trees that have since been lost to disease – and occasional huge cottonwoods, many of which still stand in the park. By the 1970s, the farm road south of Crosby Lake cut through young woods not open fields.

Today, 500 acre Crosby Farm Regional Park is the largest natural park within the City of St Paul, and an important natural area within the Mississippi River Critical Area Corridor and the Mississippi National River and Recreation Area. It is an oasis of woods and wetlands along the Mississippi River visited by tens of thousands of people using the park's 6.7 miles of trails throughout the year. Visitors utilize the park for hiking, fishing, running, bicycling, dog walking, bird watching, wildflower watching, picnics, and cross-country skiing. The park is a significant stopover place for migrating songbirds and waterfowl and each of the metro area Audubon chapters hold annual field trips to Crosby Park. The park also serves to capture storm water from adjacent neighborhoods north of the park via storm sewers that end in the bluffs along the park's north edge.



Crosby Regional Park Bluff Erosion A Preliminary Assessment - September 2004 by Tom P. Petersen with assistance from David W. Bauer

Summary of Findings

The overall bluff is undergoing the natural process of geologic erosion. Geologic erosion is necessary for the formulation of mineral soils. The sandstone/limestone matrix of the site's geologic material is inherently susceptible to weathering/destruction by the forces of water (raindrop detachment, sheet and concentrated flow), frost, gravity, vegetation root systems, and acidic precipitation. Theoretically, the increased acidity of precipitation, due to the effects of combusted fossil fuels, may or may not accelerate the geologic erosion of the bluffs. Most likely, however, with or without the presence of humans, the process of geologic erosion will continue until the site is level (zero gradient) millions of years from now.

Evidence of accelerated erosion of the bluff, i.e., human induced, abounds throughout the site. Most can be attributed to either channelized flows of water or foot traffic (trails) destabilizing the soil structure and/or denuding the slope of stabilizing vegetative root networks. Channelized flow is generally the result of storm water systems being outlet at the top of the bluff whether by pipe or channel. The foot traffic erosion (trails) is the result of concentrated human travel corridors destroying vegetation and in some cases creating collection points for sheet flow off the bluffs to become concentrated flow. Trails seem to follow contours of stable gradient, connect points of human interest, e.g., easiest way up or down the bluff to park amenities, or are predetermined by parks personnel as desirable points of human interaction with the bluff.

The accelerated erosion caused by human influences can be managed to minimize further accelerated erosion of the bluff. Controls/management techniques may include: 1. Constructing stable conveyance systems down the slope for storm sewer systems. Pipes, high velocity chutes, and in some instances, vegetated swales may be needed. Reducing the number of storm sewer discharge points by collecting runoff above the bluff to single points of flow down the bluff may be needed. 2. Planting denuded areas (trials and bare slopes) with plant materials that will promote infiltration and stable soil structure. 3. Applying stable materials for foot- paths that will diffuse water flow, resist compaction and disintegration from human foot traffic. 4. Redirecting flows away from trails to avoid concentrated flow.

Several bare soil areas were encountered on the bluff usually associated with bedrock protrusions and/or mast bearing trees, e.g., Oak trees. It is assumed that in the case of the mast bearing trees, squirrels, rodents, wild turkey and/or deer are disturbing the plant

cover in search for nuts and are leaving the slope surface in a near constant state of denuded soils. This is an observation and not necessarily a source of significant erosion.

Survey Methods and Definitions

Staff from the Ramsey Conservation District have identified 39 sites with noticeable soil erosion within the "bluff zone" at Crosby Park in St. Paul. The field assessment was completed in early September 2004 and is intended to provide a "low-tech" cursory assessment and inventory of overall soil erosion conditions on the bluff.

The purpose of this information is intended to assist resource managers in developing a plan for the restoration and management of this resource. To aid in the management process, we have categorized soil erosion as either Severe, Moderate, or Low. Each category may be further modified according to whether erosion is ongoing, the result of a past event, likely source of the erosion, and/or is likely to present future problems with the management of the resource. Also noted are areas where significant sediment has accumulated and may present management problems.

It should be noted that the information contained in this assessment would require a more detailed site-specific assessment to select the appropriate best management practice for the long-term management of the resource. RCD staff are qualified and experienced to assist with this level site management should the City Parks Department desire our assistance. The following are some definitions of terms used in the preliminary erosion assessment:

Severe Erosion:

A condition resulting in accelerated denudification of the slope, the development of severe "rills" and/or "gully" with sidewall cave-in/instability, and the inability of the slope to arrest further deterioration. If not corrected, this condition will have significant impact on the long-term utility of the bluff. For the Crosby Park bluff area, this condition is usually the result of concentrated storm water discharge onto the bluff at its crest. The ongoing effects of this point discharge prevent the establishment of erosion arresting plants and ongoing removal of soil materials. Without corrective actions, usually structural and engineered, the size of the denuded landscape will continue to grow, and in many instances undermine the root system of trees causing further deforestation.

In areas of severe erosion, the Saint Peter Sandstone is exposed or the landscape is dominated by bedrock flagging. Both conditions preclude the ability for plant materials to be re-established.

Moderate Erosion:

A condition where erosion of the landscape is evident but is not at a rate or size that will have long-term effects on the utility of the slope. This condition is most associated with foot- paths and other human activities that collect and direct runoff, from adjacent slopes

to points of concentrated flow. The concentrated flow will cause "rills" and minor sediment deltas that prevent vegetation from establishing and stabilizing the slope.

Diverting and/or collecting runoff from paths prior to discharge onto a slope, and constructing paths on the contour to act as a terrace can usually stabilize these areas. Paths should also be constructed of stable material to maintain their grade.

Low Erosion:

A condition of minor soil exposure usually caused by rodents and birds foraging and digging for mast crop. Can also be a condition where canopy and/or under story vegetation shades the growth of grasses and forbs that can hold soil in place on steep gradients.

Simple techniques of vegetation management are sufficient to stabilize these areas.

It should be noted that many low erosion areas exist on the bluff probable the result of invasive plant species with poor root systems.

Field Notes

The following brief field notes correspond to the numbered red points in Figures 6 and 7. Green triangles in these figures correspond to photo points taken at the top of the bluff. Selected photos taken in the corresponding points are given here. Photos of all the points and a more complete report from this preliminary survey are available from the Ramsey Conservation District.

Point 1 (Fig. 6).

Saint Peter Sandstone outcrop. Human caused erosion due to access up and down slope. Erosion has formed channelized flow in the sandstone and an alluvial fan of sand has been created on the adjacent footpath. No soil remaining, all has eroded away.

Low erosion problem.

Erosion could be eliminated if foot traffic access were eliminated. The alluvial fan can be stabilized with vegetation. If access is required here, use stable train substrate.



No evidence of gully-head from channelized flow over the bluff. Obvious digging/mining of the SPS by park visitors.

Restoration should include long-term elimination or minimization of human access at this site with a minimum of 9 inches of topsoil placed over the exposed SPS and mixed into the SPS alluvial fan. Plant vegetation on topsoil to stabilize.

Special note: Many exposed "noses" of SPS by geologic forces and rodent foraging for mast-crop. Random vegetation best stabilization solution.

Point 2 (Fig. 6).

Two channels start at a common point at the top of the bluff. Limited evidence of foot traffic up and/or down the channel. Estimated flow velocities of 1 to 3 CFS. Gullies form a broad horseshoe valley with very active erosion. Cause is flow from top of bluff. Little contribution of water from the valley sidewalls, however. Severe erosion problem that must be controlled soon. The two channels converge before foot of the bluff and are 2 to 3 feet wide and about 1 foot deep.

Diversion of flow(s) from the top of bluff to stable conveyance system down the bluff is necessary to control erosion. Channels need not be restored just add topsoil, mulch, and plant with vegetation to reclaim the landscape.

Much urban rubble debris found in the vicinity of this site. This suggests dumping from top of bluff. Clean up of debris may be desired to aesthetically restore the site restoration.

Point 3 (Fig. 6).

Exposed "nose" of SPS. Minimal erosion very low erosion problem. Typical of many sites along the entire bluff where the bluff undulates due to geologic erosion. Solve with vegetative planting. Low priority erosion.

Point 4 (Fig. 6).

Severe gully 10 to 12 feet wide with an average depth of 3 feet. Concentrated flow from top of bluff. Very active erosion, many side-slope cave-ins present. High priority for control and restorative work. Two gully branches meeting to form a large channel filled with limestone float. No evidence of seep from bedrock causing or adding to gully erosion problem.



Must control erosion with proper storm water

pipe techniques. I recommend an engineer be consulted to solve this severe erosion problem site. Further collapse of the landscape will continue if this is not corrected ASAP.

Point 5 (Fig. 6).

No evidence of human foot travel, i.e., path up and down the bluff. Random bluff profile erosion of low erosion problem. Random planting on exposed soils recommended.

Point 6 (Fig. 6).

Lower end of St. Peter Sandstone "spur". Minimal exposed topsoil. Low erosion problem. Recommend plantings within exposed soil areas. Exposed soils probably the result of rodent activity seeking mast-crop.

Point 7 (Fig. 6).

Lower end of St. Peter Sandstone spur. Low erosion problem. Recommend random plantings on exposed soils.

Point 8 (Fig. 6).

Very severe gully. Large sediment delta at base.

Gully 12 to 15 feet wide. Lower end of gully 5 feet deep. No seep evidence at head of bluff/gully.

Very high erosion problem. Must be controlled to avoid loss of trees and significant loss of bluff landscape. Unknown source of water causing gully. Recommend further survey of gully source(s).

Once source is known, recommendations of stable conveyance will be possible.

Point 9 (Fig. 6).

Exposed soil at base of oak tree. Evidence of rodent digging for mast-crop. Low erosion problem. Random plantings may be appropriate.

Point 10 (Fig. 6).

1 foot deep by 3-foot wide small gully. Minimal erosion with gully extending to top of slope. Source of flow is bluff sidewall. No evidence of storm sewer/culvert outlet storm water flow from top of bluff.

Moderate erosion problem. I recommend further assessment of this site to better determine the source of the runoff. Once this is determined, corrective measures can be recommended.

Point 11 (Fig. 6).

Severe gully with many tree root exposed. Flow from top of bluff, no evidence of seep. Gully 2 feet deep and 6 foot wide.

Suggest diversion at top of bluff to common point for transport down-slope to stable outlet.

High erosion problem site. Recommend stabilizing work ASAP to prevent further loss of bluff landscape.

Point 12 (Fig. 6).

Exposed St. Peter Sandstone knoll with obvious human digging/mining activities. Footpath up to top of bluff.

Low erosion problem. Recommend diverting human traffic and random planting into exposed soils that have been augmented with an additional 6 to 9 inches of topsoil.

Point 13 (Fig. 6).

Two very active gully channels. The left channel is from an 18 or 24-inch pipe protruding from the top of bluff. The right channel originates at the top of bluff as spill-off from top of bluff.

Long-term management should include filling in of gullies with plantings and engineered diversion of and management of flow down bluff as necessary. High erosion problem area. Restore ASAP to avoid further loss of bluff landscape. Urban rubble present in gullies, as



evidence of past gully filling. I recommend further analysis of site to determine bestengineered solution to the gully. Evidence of foot traffic is also present in the east gully. This however, is not exacerbating the gully problem.

Point 14 (Fig. 6).

Backside of point 1. Human path causing channelized flow to begin. Moderate erosion problem. Fill in path/gully and plant to restore.

Point 15 (Fig. 6).

Moderate erosion problem along the upper path. Highly weathered St. Peter Sandstone crumbling along path's up-slope side. Sheet flow off the adjacent bluff channelizing and flowing down the path and depositing sandstone delta.

Recommended restoration, 1. Carry water with drain tile and 2. Place stable path surface with stair system to manage the natural grade.

Point 16 (Fig. 6).

Runoff from foot-path washing over the side of path and creating a collapse of the path. This should be a very high priority problem to address to sustain the current path grade and location.

This is a medium erosion problem but in need of restoration ASAP for the sake of the path.

Point 17 (Fig. 6).

The trail gradient causing erosion. Need stable path surface to stop erosion. Low erosion problem.

Point 18 (Fig. 6).

Human path down slope causing erosion. Low erosion problem. Seems to be a path connecting the lower trail with the upper trail.

Point 19 (Fig. 6).

Shallow gully from the top path to lower path. Not a severe problem , i.e., low erosion problem, because of the terracing effect of the trail. Recommend keeping humans off site and random planting.

Point 20 (Fig. 6).

Shallow gully from top path to lower path. Establish holes in wall with tile to carry water to stable outlet.

Point 21 (Fig. 6).

Severe gully from slope top. 3 feet deep by 20 to 30 feet wide. Side-slopes are collapsing. Retaining wall is being destroyed. High erosion problem.

To restore, continue pipe that is outlet at top of bluff down to base of bluff. Restoration of gully is necessary once drainage issue is controlled to avoid further loss of landscape. Fill in gully and plant.



Point 22 (Fig. 6).

Sheet flow off slope top to the path than directed to the west over the wall. Diversion to capture water flow than down slope via pipe . Severe erosion high priority to fix and restore.

Point 23 (Fig. 6).

Eroding footpath off retaining wall. Low erosion problem. Plantings needed.

Point 24 (Fig. 6).

Pair of eroding St. Peter Sandstone knolls. Sheet flow directed to path than down path to retaining wall. Plant knolls.

Point 25 (Fig. 6).

Footpaths to bluff with water flowing down the path. High erosion Problem. Restore landscape with fill; redirect runoff down to stable slope with pipe, and plant to stabilize.

Point 26 (Fig. 6).

Severe gully with seep. Sediment being deposited on lower path. Severe gully between upper and lower paths. Side slopes are collapsing. Loss of trees expected. Very high erosion problem. Erosion restoration of landscape needed ASAP. Source of erosion t08, i.e., storm water pipe outlet at top of bluff. Pipe water down slope and restore landscape by fill and plantings.

Point 27 (Fig. 7).

Sluff of knoll. Natural geologic erosion. Very low erosion problem.

Point 28 (Fig. 7).

Side-slope slump. Knoll is destabilized by path. Use retaining wall with vegetation to stabilize. High erosion problem. Stabilize and restore ASAP.

Point 29 (Fig. 7).

Bare soil under oak tree on knoll. Minor evidence of overland flow eroding exposed soil. Rodent digging for mast crop exposing soils. Small gully starting at top possibly as a result of water being diverted from upper path. Low erosion problem. Plantings will stabilize.

Point 30 (Fig. 7).

Sheet erosion over train. Low erosion problem. Plant bare soils. Trial erosion needs stable trail surface.

Point 31 (Fig. 7).

Cave digging. Deposits of sandstone dominate the management issues. Eliminate human access to this specific site to avoid further accumulation of sandstone.

Point 32 (Fig. 7).

Large gully carving into St. Peter Sandstone . Very deep 10 to 20 feet wide. Side-hill seeps present. Evidence of very heavy flow. Side walls look stable. No vegetation of sandstone sidewalls. Large canyon looking feature. Source of water is storm water pipe at top of bluff (picture t09). Engineered solution needed to prevent further erosion. May not want to fill gully but leave as an amenity once storm water issue id managed.

Point 33 (Fig. 7).

Trail interchange. Foot/path erosion. The oak tree in the photo is critical to the overall slope stability. Low erosion problem. Plantings needed.



Point 34 (Fig. 7).

Knoll erosion due to vegetation loss possibly because of shading and human foot traffic. A moderate erosion problem exists if foot traffic is allowed onto the slope. Plantings needed to stabilize.

Point 35 (Fig. 7).

Side- slope collapse. Probably caused by a single storm event. May be a random catastrophic collapse of slope. Must vegetate ASAP. High erosion problem.

Point 36 (Fig. 7).

Very pronounced side-slope cave-in. Storm sewer pipe at top of bluff is source of the problem. To manage the problem, must pipe water down slope. High erosion problem. Source of water map site T13

Point 37 (Fig. 7).

Off street flow over bluff minor side hill slump.


Suggest redirect flow at top of bluff to point where stable flow over bluff, i.e., pipe is possible. High erosion problem.

Point 38 (Fig. 7).

Simple knoll erosion down to St. Peter Sandstone. Moderate erosion problem.

Point 39 (Fig. 7). SUPER Gully!!!

Very active erosion at the "head". Matches to point T11. Very large alluvial fan. Seep at head of gully also present. Massive erosion problem. All movable soil has been eroded. Only erosion of the St. Peter Sandstone is taking place now. May want to consider leaving the gully as is and selecting another site to convey storm water down slope.





Crosby Gully Sites West

1 inch equals 150 feet 2003 Aerial photo



Crosby Gully Sites East

1 inch equals 150 feet 2003 Aerial photo

2004 Detailed Inventory of Upland and Wetland Native Plant Communities in Crosby Park

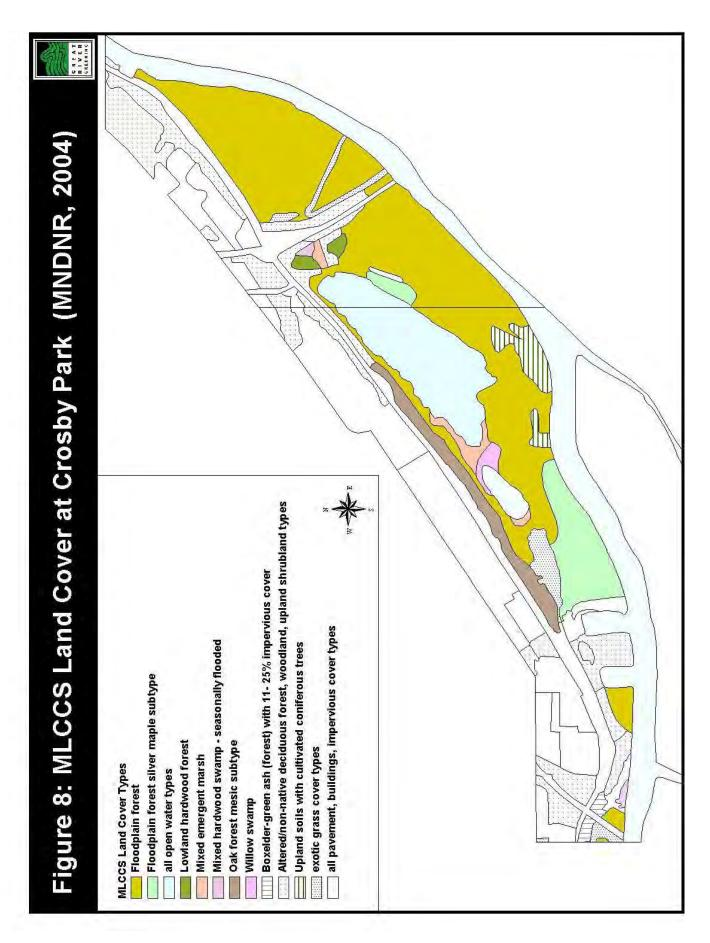
In 2004, a detailed inventory of native plant communities in Crosby Park was conducted and is summarized below. This inventory was intended to add additional detail to the land cover mapping by the Minnesota Land Cover Classification System (MLCCS) of the Minnesota Department of Natural Resources (MNDNR 2004). This greater level of detail is essential for identifying specific areas for management or restoration attention.

Comparison of 2004 inventory with previous mapping of the area:

The DNR's Minnesota County Biological Survey (MCBS) mapped small portions of the park in its map of remaining, high quality native plant communities and rare species of Anoka and Ramsey Counties (MCBS 1994). This map depicts areas of floodplain forest on the floodplain along the Mississippi River east and west of highway 35E. These areas were identified primarily from air photo interpretation. The scale of the map and the intensity of ground survey work were not sufficient to break out the more disturbed areas of floodplain forest from the higher quality forest. This map also depicts a zone of willow swamp in a low flood channel on both sides of highway 35E – these flood channels still exist but there is no willow swamp left in them.

The Minnesota Land Cover Classification System (MNDNR 2004) mapped all the area's land cover (native plant communities and disturbed areas) in the mid to late 1990s based on aerial photo interpretation and ground survey (figure 8). This mapping effort did not have the benefit of the high resolution, low altitude photography of the park taken in 2003 and used in the 2004 detailed inventory in this report. The MLCCS cover identifies some areas of silver maple-dominated floodplain forest found in the present inventory. Other parts of the floodplain are identified more generically as "floodplain forest" which may denote forest stands dominated by "any combination of silver maple, cottonwood, black willow, American elm, slippery elm, box elder, bur oak and swamp white oak" (MNDNR 2004). In Crosby Park, this unit includes areas ranging greatly from highly disturbed areas with invasive species (box elder, cottonwood) to mature stands with intact canopies dominated by silver maples. Swamp white oak does not naturally occur in the Twin Cities and is not present in Crosby Park. Slippery elm and bur oak are essentially absent from the floodplain forests in the park – they are present on the bluffs. The large willow trees abundant in the park are *Salix x rubra*, a hybrid of black willow (Salix nigra) and the exotic weeping willow (Salix alba). According to Welby Smith, the Minnesota DNR's Natural Heritage Program Botanist, nearly all of the large willow trees in the Twin Cities are this hybrid.

The MLCCS map correctly identifies the oak forest on the bluffs. The MLCCS cover does not distinguish mesic from dry-mesic oak forest, areas of black ash seepage swamp, and areas of highly eroded cliffs within the forested bluffs. The area of oak forest on the bluffs at the far west end of the park, west of the marina, was also not shown on the MLCCS map.



2004 Inventory procedure:


The detailed inventory of the park in 2004 started with a close inspection of color infrared (CIR) photography of the area, using 1:15,840 fall photography from MNDNR Forestry taken in 1994 (figure 9). CIR photography shows different colors corresponding to different plant species, as follows:

- rusty red crowns on slopes = oaks
- blue gray crowns on floodplain = cottonwood
- deep red crowns on floodplain = silver maple
- light yellow/whitish crowns on slopes = basswood and sugar maple
- hot pink wetlands = reed canary grass
- black/dark blue = water
- bright red grass = Kentucky bluegrass
- dark red clusters of small crowns = planted pines

This photography enabled identification of different tree species and allows for a preliminary mapping of native plant community types. Distinct areas of mature and disturbed forest types were identified and digitized in ArcView 3.3 (ESRI). This preliminary land cover was then overlain and adjusted to match the low altitude, color air photography taken in 2003 for the City of St. Paul.

Field visits to the park were started in April 2004 and continued through October 2004 to ground truth aerial photograph interpretations and survey the plant species and the condition of the vegetation units in the park. Field notes and locations of special features and boundaries of native plant community types were determined in the field using a hand-held, Garmin 76 Global Positioning System (GPS) unit. The digital ArcView maps were subsequently revised and descriptions of remaining vegetation in the units were written and are given below. Additional field visits were conducted to map locations of special features and exotic species.

The results of the 2004 inventory are mapped in figure 10. Descriptions of the individual map units are given below. Each polygon in the inventory was assigned a unique identification number. Comments on selected polygons are given in the land cover unit descriptions below and are denoted by inventory polygon numbers that are shown in figure 10. A complete list of the plants that were recorded in the 2004 inventory is given in Appendix A.





Dry mesic oak forest in fair condition with a very patchy canopy occurs on spur ridges and upper slopes above and between mesic ravines on the bluffs along the north side of the park. This vegetation originated on slopes that were fairly degraded when the area was farmed. This unit includes some very small mesic ravines that were too small to map separately as mesic oak forest. Open grown bur oaks (with horizontal branches and large crowns) dominate on the uppermost slopes and



shallow soils above limestone cliffs on the edge of the valley. Open grown red oak and red oak – pin oak hybrids dominate elsewhere on mid- to upper slopes. True northern pin oaks are also present but not common. Other canopy-size tree species also present include early successional invaders: cottonwood, hackberry and box elder are the most common; green ash and basswood are very infrequent; black cherry is rarely present. Subcanopy size trees include American elm, ironwood, box elder, basswood, and hackberry. Red oak seedlings occur in a few areas but are not common.

The shrub cover in these stands is very high and composed mostly of chokecherry. Gray dogwood is common on upper slopes and ridge tops. Other shrub species include American hazelnut (uncommon), bladdernut (on moist, clayey soils), prickly gooseberry and black raspberry (openings). Common buckthorn has heavily infested these slopes in the past, most of which has been removed by recent management work. Areas of former buckthorn thickets have very few herbs on the ground. Tartarian honeysuckle is also present but not nearly as abundant as buckthorn and tends to be fairly scattered.

The herbaceous layer on these slopes is sparse and has very low diversity. The most common herbs in the dry-mesic slopes include Virginia creeper, white snakeroot, heart-leaved aster, elm-leaved goldenrod, and racemose muhly grass. Virginia waterleaf, bloodroot, carrionflower, stellate false Solomon's seal, and columbine occur in a few places. Pennsylvania sedge is present in a few places but surprisingly not abundant on the bluffs. Pale touch-me-not is abundant in areas of moist, clayey soils at the bases of limestone cliffs and on the tops of some spur ridges. Sprengel's sedge forms dense large patches in a several areas on steep lower slopes on ridges in soft sandy unstable soils.

Several dry-mesic forest herbs are essentially absent from these bluffs, such as hog peanut, (see Appendix B for complete plant species list). Past over-grazing is probably the primary cause for the low diversity of herbs in the woods. Additional, more recent causes include shifting, unstable soils on very steep slopes, sheet erosion from storm water runoff, and recent heavy buckthorn thickets, and possibly acorn foraging by local wildlife. Garlic mustard is highly abundant on most of these slopes. It is much more abundant here than on the floodplain.

Management Comments:

1. An engineering study is needed to identify and assess the causes and solutions to severe slope erosion from storm water runoff on the bluffs. Once a study is completed, these severe erosion problems should be corrected.

2. Actively discourage off-trail use by visitors and their pets, such as by blocking access to closed travel routes and posting signs. Off-trail traffic is another significant cause of bluff erosion and promotes exotic species invasions.

3. Continue monitoring and removal of invasive buckthorn and tartarian honeysuckle (see figure 12). Buckthorn populations on the slopes have been greatly reduced by intensive removal efforts in recent years. Buckthorn creates bare soils prone to erosion. Numerous buckthorn seedlings still remain on the slopes, however, and removal work needs to continue every year. Presently, the west end slopes (polygon 1) have the greatest need for immediate buckthorn control.

4. Monitor the woods for oak wilt. Obvious signs of this disease were not detected in 2004.

5. In areas of bare soils not subject to excessive stormwater runoff, plant herbs (forbs and graminoids) to stabilize soils, enhance floristic diversity, and improve habitat for native wildlife species. Forest herbs for planting are listed in the dry-mesic oak forest list in Appendix B. A suggested methodology for this is given in project #4 in the section on recommended restoration projects.

6. Promote shade to deter buckthorn and enhance native habitat. Restoration of native oak forest canopies on the bluffs will improve the park's habitat for forest songbirds. Plant trees into open areas: particularly white oak, bur oak and northern pin oak. Promote oak recruitment: cut and stump treat box elders, aspen, and exotic trees or saplings that may be shading and suppressing oak seedlings. Leave cut trees to rot in place on the ground.

7. Introduce biological control organisms to control garlic mustard when and if they are eventually identified and certified for release.

Mesic Oak Forest

Mesic oak forest occurs in small ravines and portions of toe slopes on the steep bluff slope along the north side of the park. The largest and best examples of this forest were mapped separately from the dry-mesic oak forest (Figure 10). Numerous other very narrow ravines also contain mesic conditions but were not mapped separately from the drymesic forest of the slopes. Mesic forest conditions are also localized on areas of clayey soils on spur ridges and below limestone cliffs.



Areas mapped as mesic oak forest in the park are somewhat variable in composition but common dominant trees are red oak, sugar maple, green ash, hackberry, basswood, box elder, and slippery elm. Canopy cover is variable but generally fairly high. Tree seedlings are predominantly green ash, sugar maple, and basswood. Ironwood is also very infrequently present in the subcanopy. Red oak seedlings are not common. Without active management over time, sugar maple, basswood and green ash will be more dominant in the canopy.

The shrub cover is variable in these areas and depends on aspect and amount of shade, with the shadiest areas having little shrub cover. Chokecherry is highly abundant in most of these ravines. Bladdernut, a shrub of moist, well shaded slopes, occurs in several ravines most often on the most sheltered, east-facing slopes. Other shrubs found in the ravines include Missouri gooseberry, prickly gooseberry and red-berried elder. The diversity and abundance of herbs in these ravines is generally quite low.

Mesic forest herbs found in the most sheltered parts of the ravines, most commonly on east-facing slopes of ravines, include Virginia waterleaf, large-flowered bellflower, carrion flower, pale touch-me-not, woodland sedge, columbine, lopseed, Solomon's seal, racemose false Solomon's seal, wild geranium, Canada violet, Sprengel's sedge, zig-zag goldenrod, bloodroot, cleavers, and heart-leaved aster. Virginia creeper is one of the most common plants on the ground in these ravines on stable soils as well as on limestone talus (float slopes) where few other herbs occur.

Garlic mustard is dense in these ravines. It is colonizing large areas of bare soils in the ravines. Buckthorn is also present, but fairly thin in areas of high shade.

Most of these ravines currently have moderate to very severe erosion in channels from storm water runoff (see more detailed notes on erosion in the previous section on bluff slope erosion). Several ravines also have large amounts of limestone talus and or discarded concrete pieces in the middle of the ravines.

• Polygons 7 & 8, at the west end of the park. These ravines, together with the adjacent lowland hardwood forest, have the highest diversity and abundance of spring ephemeral wildflowers in the park. As indicated by the 1940 aerial photo (figure 5), this is the least-disturbed portion of the bluffs in the park. Spring ephemerals include dense, extensive carpets of white trout lily, false rue anemone, Dutchman's breeches, and white toothwort – these species do not occur elsewhere within the park. Other mesic forest herbs in this ravine include Virginia waterleaf, Canada violet, wild ginger, wild geranium, large-flowered bellflower, Sprengel's sedge, common blue violet, wild leek, zig-zag goldenrod, blue cohosh, and enchanter's nightshade. This high diversity of wildflowers indicates that this portion of the park was not grazed in the past. Of the two ravines, polygon 7 is in the best condition and is the best example of mesic hardwood forest in the park. This ravine is threatened, however, by an eroding channel from storm water runoff on the upper west side of the ravine. Polygon 8 also has abundant spring

ephemerals, but has poor canopy cover with young trees. The ravine has some large buckthorn plants that should be removed soon. Heavy garlic mustard cover also exists in both of these ravines.

- Polygon 9. Two small ravines separated by a spur ridge. No gully erosion problems. Small areas of mesic forest herbs.
- Polygons 10, 11 and 12. Mesic forest herbs present at the bases of the ravines. These ravines have heavy gully erosion from storm water runoff. Erosion is taking out soil from tree roots and some trees have toppled over. Lots of bare soils. Frequent buckthorn present. Dense garlic mustard.
- Polygon 13 has marginal tree canopy structure but has one of the better populations of mesic forest wildflowers, dominated by Virginia waterleaf and wild ginger in a large basin at the bottom of the ravine. Low levels of erosion are present on steep side slopes in the ravine. Garlic mustard is very dense in much of the ravine. After the west end ravines, this ravine would be the next highest priority for local garlic mustard control.
- Polygon 14. A small ravine with good quality forest located below a heavy limestone talus pile. The lower half of slope has black ash, American elm and hackberry. Mesic forest herbs are present on the lower part of ravine. Buckthorn seedlings are abundant.
- Polygon 15. This is one of the more intact ravines: narrow and well-forested. Mature slippery elm, basswood and green ash in the tree canopy. Steep sides of the ravines have some bare sandy soils due to the steepness and looseness of the soils.
- Polygon 16. A broad, shallow bowl mostly dominated by hackberry and box elder but also containing slippery elm, basswood, sugar maple and green ash. Much Sprengel's sedge on steep sandy slopes on the east side of the ravine. Low amounts of gully erosion present. Good forest herb cover on lower slopes.
- Polygon 17. Patchy tree canopy and high shrub cover. Sugar maple present. Large patches of Sprengel's sedge on east side of ravine. Good forest herb cover on lower part of ravine.
- Polygon 18. This is a broad ravine with patchy canopy cover of mostly young trees, including much slippery elm, sugar maple, green ash. The upper half of ravine is covered with young, invasive, weedy trees: white poplar, aspen and box elder. Some good forest herb cover at the low end of the ravine.
- Polygon 19. Much green ash and basswood present. Side slopes and bottom of ravine have some mesic forest herbs. Heavy garlic mustard infestation.

Management Comments:

1. An analysis by hydrogeologists and engineers is needed to determine the causes and solutions to numerous instances of excessive bluff erosion from storm water runoff. The highest quality ravines threatened with gully erosion from storm water runoff are Polygons 7 and 13. Excessive bluff erosion is severely compromising the quality of the native habitats on the bluff slopes, the integrity of the trail systems on the bluffs, and the quality of the aquatic habitats in Crosby and Upper Lakes.

2. Actively discourage off-trail use by visitors and their pets, such as by blocking access to closed travel routes and posting signs.

3. Continue monitoring and control of buckthorn and honeysuckle. Expansion of these exotics into thickets will directly threaten forest herb populations and promote bare soils prone to erosion.

4. In areas not prone to excessive stormwater runoff, revegetate bare soils to help stabilize soils and recolonize areas formerly covered by dense buckthorn thickets. A species list of herbs recommended for planting is given in Appendix B; a methodology is given in restoration recommendation #4. Also, try transplanting small amounts of white trout lilies into some of these ravines from its stronghold at the westernmost end of the park. To do this, dig a piece of ground containing trout lilies about 1 foot in diameter and at least 1.5 feet deep, as the bulbs of trout lilies are deep below the ground surface. A shovel full of ground can be dug in the fall and transferred to an equivalent sized hole in the target area. Trout lilies spread vegetatively by stolons. Try this with just a couple of shovels worth of plants and monitor the results. The loss of a couple of shovels worth of plants will not put a dent in the massive population of trout lilies on the west end slopes.

5. Garlic mustard control via weed whipping when plants are in flower (see recommendation #5 in the proposed management and restoration projects section). This may have to be done at least twice during the growing season. Top priority ravines for this would be polygons 7, 8, 13 and 16. Monitor and evaluate this to determine if it is effective in reducing the garlic mustard population. Otherwise, wait for a biological control organism to be identified for garlic mustard control (this is currently being investigated by the DNR's biological control unit (Skinner 2004)).

6. Promote canopy closure and greater shade. This will enhance bird habitat and deter buckthorn, which prefers much light penetration. Accomplish this by removing weedy trees (box elder, cottonwood) that appear to be overly shading seedlings or saplings of trees of more desirable mesic oak forest trees. Plant seedlings or small trees into light gaps, particularly red oak, basswood, slippery elm, and green ash. Do not plant sugar maples, as sugar maple is already seeding itself into these ravines, and dense sugar maple reproduction creates very heavy shade which promotes bare soils prone to erosion.

Lowland Hardwood Forest

Areas mapped as this type occur as a narrow transition zone between steep bluff slopes and wet bottomlands. Unlike floodplain forest, this area is not frequently flooded. Unlike mesic oak forest, these woods lack sugar maples and oaks. This forest is generally well-shaded with continuous to interrupted (50-100%) canopy cover but with occasional areas of thin, gappy canopy cover. Dominant trees in this zone consist of basswood, hackberry, green ash, box elder and cottonwood. Hybrid black willow is often dominant on wetter soils near the margins of lakes. Shrub species include chokecherry, common elder, and Missouri gooseberry. The herb layer includes many mesic forest herbs. These woods are fairly degraded from past grazing and have low native plant species diversity. Very heavy buckthorn concentrations in these woods in the past have also contributed to low herb cover on the ground.



- Polygon 20. This is an area of forest on toe slopes at the west end of the park. These toe slopes are dominated by a mixture of mature hackberry, sugar maple, basswood, cottonwood and box elder. The polygon contains a grove of large, mature Kentucky coffee trees with numerous small saplings formed from root suckering. This species is uncommon in Minnesota, which is at the northern end of its range in North America, and occurrences of it have been tracked by the DNR's Natural Heritage Program for possible status as a listed rare species. The stand also has a very large butternut that lacks signs of butternut canker. Subcanopy size sugar maple trees are present. A fairly high shrub cover consists primarily of bladdernut. This stand is probably the top place in the park to see wildflowers as it has a high diversity of spring ephemeral wildflowers and mesic forest herbs. The herbs include false meadow rue, white trout lily, Dutchman's breeches, toothwort, blue phlox, Canada violet, wild geranium, and wild ginger. The trout lilies are part of a very large and dense patch of tens of thousands of plants that extends along the toe slopes and most of the way up the sides of the bluff face. Buckthorn is common and dense in parts, particularly on the bluff side slopes. Garlic mustard is highly abundant.
- Polygons 21 & 22. This is a long narrow zone of forest extending along the bottom of the bluffs along Upper and Crosby Lakes. The canopy cover is variable and very thin or full of gaps in places. Areas of thin canopy cover or light gaps have dense shrub cover including buckthorn. A grove of young walnut trees occurs along Crosby Lake. This area contains some thickets of dense, large buckthorn along the level ground along the east half of Crosby Lake. Portions of this thicket were cut and treated over the winter in 2004.

Management Comments:

1. Continue to cut and stump treat remaining thickets of buckthorn. A top priority place for this is in the western most part of the park (polygon 20). Also, the heaviest remaining

buckthorn infestation is in the woods bordering the north side of the east half of Crosby Lake (see Figure 12).

2. Actively discourage off-trail use by visitors and their pets, such as by blocking access to closed travel routes and posting signs.

3. Promote canopy closure to enhance bird habitat and create more shade to deter buckthorn. Cut box elders that may be shading and suppressing seedlings and saplings of more desirable tree species (especially basswood and green ash).

Black Ash Seepage Swamp

Black ash seepage swamps occur in small areas of groundwater seepage on toe slopes at the base of the bluffs along the north side of the park. These swamps occur within the zone of lowland forest along the base of the bluff. The wettest seeps are dominated by small to mid-size black ash with interrupted (50-75%) canopy cover. Soils in these areas are soft, saturated muck. Other trees occasionally present within seeps include American elm and box elder. Shrubs are common in these seeps and include common elder, swamp currant, and common buckthorn. Black ash seedlings are common. The herb layer in wettest areas is dominated by a dense carpet of spotted touch-me-not. Skunk cabbage is a characteristic plant in these seeps that does not occur elsewhere in the park. Other common herbs include marsh marigold, fringed loosestrife, obedient plant, sensitive fern, stellate false Solomon's seal, and lake sedge.



Several species are missing that are present in less disturbed swamps, especially graminoids – see the species list in Appendix A and the list for wet ash swamp in Appendix B. Localized patches of reed canary grass are also present.

• Polygon 25 denotes a cluster of individual black ash swamps. This polygon also includes areas of lowland hardwood forest around the seeps. Recent management activity has cut and treated much large buckthorn within this polygon. The clusters of skunk cabbage in this zone mark the greatest areas of groundwater seepage.

Management Comments:

1. Continue monitoring and removing buckthorn.

2. Actively discourage off-trail use by visitors and their pets, such as by blocking access to closed travel routes and posting signs.

3. Monitor and correct areas of soil erosion that cause soil deposition within these swamps, if they exist. Soil deposition promotes reed canary grass expansion within these swamps.

- 4. Control reed canary grass patches to keep it out of the swamps:
 - cut reed canary grass down to ground level in June just after it has sent up flowering stems a brush saw fitted with a grass blade works well leave cuttings in place
 - follow-up spraying: spot spray or apply with wick application Roundup (or Rodeo if near open water) on to the previously cut reed canary after first frost in the fall (late Sept. or Oct.). Be very careful to avoid spraying other plants.

Cliffs and Talus

This unit consists of large, exposed cliffs of St. Peter Sandstone or Platteville Limestone or large areas of limestone talus accumulation (float slopes) at the foot of cliffs. There are also numerous small areas of exposed St Peter Sandstone on mid- to lower slopes of the bluffs that were too small to map as polygons but are noted in the erosion maps (Figures 6 and 7). Many of these areas are subject to lots of human traffic; small caves are being dug into some of the sandstone exposures.



- Polygon 39, steep cliffs along main entrance road. This area of exposed St. Peter Sandstone and Platteville Limestone along the main entrance road to the park was created by road construction. A cave excavated into the sandstone has doors and is actively used. A steeply sloping float slope of limestone talus occurs along the base of this cliff. This talus has been invaded by trees: mostly cottonwoods, but also with some red oak saplings. Other trees present include the exotics Siberian elm and Russian olive. The ground on the slope is dominated mostly by smooth brome. Some prairie-associated herbs present include Canada goldenrod, tall goldenrod, and false boneset may have colonized from former savanna areas at the top of the cliff. The exotic tree Russian olive is abundant at the base of the talus. Several oak seedlings have successfully invaded and remained rooted in the talus, which suggests that additional oaks may colonize the talus slope or could be planted as acorns.
- Polygon 32, just east of the St Peter Sandstone cliff along the main entrance road. This is an area of super steep, limestone talus. This area has little tree cover consisting of scattered cottonwoods. Beneath the cottonwoods is a very dense thicket of large buckthorn. Highly eroded, bare soils occur underneath the dense buckthorns.
- Polygons 33, 36, 37, 28, 38, 40, on upper slopes of the bluffs north of Crosby and Upper Lakes. These are areas of heavy limestone talus accumulation as a result of undercutting of the limestone cliffs along the tops of the bluff. These areas occur primarily at the tops of ravines. Headward erosion may have contributed to

accelerated cliff undercutting and erosion within the ravines. Vegetation on these talus slopes is highly disturbed and contains little tree cover. Virginia creeper is common on the talus and may be more able to handle shifting talus piles than other plant species.

• Polygon 34, bluffs at far west end of the park. These bluffs are dominated by steep, eroding cliffs of St Peter Sandstone. The vegetation on the slopes is highly disturbed due to the instability of continually eroding bedrock faces. The slopes have little tree cover, and much buckthorn and other exotic plants on the slopes.

Management Comments:

1. Where possible, ameliorate areas of headward ravine erosion via stormwater runoff that promote undercutting and collapsing of limestone cliffs.

2. Actively discourage off-trail use by visitors and their pets, such as by blocking access to closed travel routes and posting signs. Several off-trail areas that attract human traffic are small sandstone exposures on the bluffs that are becoming badly eroded and growing in size. Comments about specific eroded exposures are given in preliminary report on bluff slope erosion given earlier in this report.

Mature Cottonwood – Silver Maple Forest

This community consists of areas of mature, even-aged continuous-canopied floodplain forest dominated by large, tall cottonwoods that form a supercanopy over other trees. A few of the cottonwoods are enormous, open-grown trees with huge trunk diameters and broad, widely spreading crowns. These few trees are progenitors of most of the cottonwoods in the park. They are surprisingly young, however: one that fell down in late summer 2004 was approximately 4 feet in diameter but had only 80 - 90 growth rings. Most of the other large cottonwoods are



younger and straight-trunked, indicating that they grew up together in a stand.

Sites mapped with this type are predominantly on floodplain terraces between flood channels. Silver maples form a dense canopy below the cottonwood supercanopy and this type is very similar in composition to the mature silver maple forest type in this inventory. Other tree species in the canopy include green ash, hackberry, and box elder. Subcanopy size trees include silver maple, American elm, box elder and green ash. These woods are generally shaded well enough so that box elder expansion is not a problem. Shrub cover is usually very low in well-shaded areas or moderate in partially shaded areas. Shrubs are generally very scattered and consist mostly of Missouri gooseberry and common elder. Tree seedlings mostly consist of hackberry, green ash, silver maple, and American elm. The groundlayer is dominated by dense cover of wood nettles, particularly in areas of silty soil under canopy thin spots and gaps. Other common groundlayer herbs include white grass, Ontario aster, ambiguous sedge, and

goldenglow. Climbers are abundant, including river grape, Virginia creeper, woodbine, and moonseed.

The dense, multi-layered forest canopy in these stands constitute high quality habitat for forest canopy birds, including many forest songbirds that could potentially be nesting in the park. Restoration of high quality forest canopies in adjacent disturbed areas, mapped in this inventory as box elder disturbed or cottonwood disturbed forest, would greatly enhance the park's potential for sustaining breeding populations of forest interior bird species.

Exotic species include garlic mustard in areas of thin wood nettle cover, such as in densely shaded parts of the forest. Because garlic mustard does not appear to invade heavy wood nettle cover, the garlic mustard infestation is less intense on the floodplain than on the bluff slopes. Several sweeps to remove buckthorn in recent years have reduced buckthorn occurrences, but some areas of buckthorn remain, particularly in areas of little to no shade (see figure 12). Creeping Charlie is an abundant exotic plant on the ground nearly throughout the wood nettle thickets.

Management Comments:

1. Continue monitoring and removal of buckthorn and tartarian honeysuckle.

2. Actively discourage off-trail use by visitors and their pets, such as by blocking access to closed travel routes and posting signs.

Mature Silver Maple Forest

These are even-aged stands with dense canopies of silver maples and are very similar to the Mature Cottonwood – Silver Maple Forest type. These stands occur primarily within channels frequently flooded by the Mississippi. Cottonwoods are sometimes present but are generally not very abundant, as they have a lower tolerance for prolonged flooding than silver maples. These forests have a sparse subcanopy cover of primarily silver maples. Often there is no shrub cover. Areas on upland terraces have dense herb cover dominated by wood nettles. Low, moist ground in flood channels has bare



soil. Silver maples typically occur as narrow bands on the margins of the most frequently flooded channels with bare, unvegetated soil in the centers of the channels. In light gaps in wide places in flood channels there are some wet spots dominated by sedges, particularly lake sedge.

Buckthorn tends to be absent from these stands, as it may not withstand prolonged flooding and shaded conditions. Reed canary grass is present in some unshaded areas of moist silty soils. Creeping Charlie is highly abundant outside of frequently flooded channels.

These stands have intact, continuous floodplain forest canopies and are high quality habitats for forest canopy birds. Restoration of high quality forest canopies in adjacent disturbed areas, mapped in this inventory as box elder disturbed or cottonwood disturbed forest, would greatly enhance the park's potential for sustaining breeding populations of forest interior bird species.

• Polygon 52, along the southeast side of Crosby Lake. This is a younger stand than other silver maple stands in the park. It is even-aged and has continuous canopy cover formed by silver maples.

Management Comments:

1. Continue monitoring and removal of buckthorn and tartarian honeysuckle.

2. Actively discourage off-trail use by visitors and their pets, such as by blocking access to closed travel routes and posting signs.

Cottonwood Disturbed Forest

These are stands of disturbed floodplain forest dominated by even-aged, young, straighttrunked cottonwoods on terraces between flood channels that were once cultivated or cleared and grazed. These stands are co-dominated by box elders and are very similar to areas mapped as Box elder Disturbed Forest. In contrast to the box elder disturbed forest, these stands have higher canopy coverage and a higher abundance of late successional tree species in the canopy, particularly silver maple and green ash. Hybrid black willow is co-dominant along the margins of lakes. American elm is abundant in the subcanopy. The herb layer has heavy cover of wood nettles in most of the stands. Areas of much garlic mustard cover are also present, particularly where wood nettle cover is thin. Creeping Charlie is abundant throughout. Other abundant native herbs include Ontario aster, white grass, and goldenglow.

Management Comments:

1. Monitor and control buckthorn and honeysuckle.

2. Actively discourage off-trail use by visitors and their pets, such as by blocking access to closed travel routes and posting signs.

3. Promote replacement of box elders to allow better canopy development by cutting and stump treating large box elders that are shading and suppressing tree seedlings of the following species: silver maple, green ash and basswood (see restoration project #7).

Box elder Disturbed Forest

This type occurs primarily on formerly cultivated areas or cleared and grazed areas on floodplain terraces between frequently flooded channels. The canopy, composed nearly entirely of box elders, is low and very patchy (25-50% cover) with frequent small to large canopy gaps. American elms are frequent as small, subcanopy-size trees in some areas but are absent as large trees. Other tree species in the canopy are very rare in much of the box elder disturbed units - these include silver maple, green ash, hackberry, hybrid black willow, cottonwood and



basswood. The herb layer is composed mostly of a dense cover of wood nettles. Native herbs scattered within the heavy nettle cover include goldenglow, Ontario aster, and white grass. Exotic species are common, including creeping charlie, bittercress, and reed canary grass (unshaded depressions). Tree seedlings are often very sparse and consist primarily of hackberry and green ash. Succession to a more natural floodplain forest is proceeding very slowly in much of these areas.

These stands are very poor habitat for forest bird species, particularly canopy-nesting birds. Judging from the very low abundance of tree seedlings in these stands, these areas will take a long time to succeed to better quality forest. These areas would be excellent sites for forest replanting to accelerate conversion to closed canopy forest composed of late successional tree species, particularly green ash, basswood, hackberry, and silver maple. The return to a continuous canopy cover of these areas would greatly enhance the park's habitat for forest birds.

- Polygon 82. Scattered large and much small box elder with lots of light gaps. Occasional large multi-stemmed silver maples. Green ash is present but rare. Deep drifts of river sand in places.
- Polygon 77. Scattered large and much small box elder. Portion north of trail and south of Crosby Lake includes some tall cottonwood and silver maples; green ash and hackberry seedlings present. Dense garlic mustard in shadier areas of diffuse wood nettle cover. South of the trail includes scattered, planted red pines within the box elder matrix. This part is in worse condition with fewer trees and seedlings of species other than box elder or pines.
- Polygon 79. This is the second most disturbed of the box elder stands. Large area of low, scruffy, even-aged box elders with lots of canopy openings filled with dense wood nettle and common nettle cover. Occasional green ash, cottonwood and silver maple. Contains a cluster of a few large and small white pines.
- Polygon 80. This is the most disturbed of the box elder stands. Large gaps are visible in the 2003 photography. Large areas here have no trees in the canopy other than box elder. One small area has a cluster of green ash saplings near a mature green ash tree. Very dense wood nettle cover essentially throughout.

Management Comments:

1. Monitor and control buckthorn and honeysuckle.

2. Actively discourage off-trail use by visitors and their pets, such as by blocking access to closed travel routes and posting signs.

3. Promote replacement of box elders to allow better canopy development by cutting and stump treating large box elders that are shading and suppressing tree seedlings of the following species: silver maple, green ash and basswood. In particular, target female box elder trees for cutting and stump treating, as these are the trees that are setting seed.

4. These stands are excellent candidates for planting other tree species to accelerate conversion of the stands to higher quality floodplain forest (see suggested project #7 in the potential management and restoration projects section). A shelterwood approach is recommended, which involves cutting and stump-treating areas of box elder and planting seedlings or saplings of silver maple, green ash, basswood, and hackberry.

Planted Pines

These are areas of well-drained, sandy terraces within the floodplain where red pines were planted many years ago. These islands of river sand are higher in elevation than most of the surrounding floodplain. Pines do not tolerate flooding well and are restricted in the park to high, terraces of river sand that are above extended flood events. These stands have closely spaced young to mid-sized red pine trees. In the densest areas of pines, few other trees and herbs occur and the ground is covered by needle duff. In thinner areas, other trees mixed in with the pines are predominantly box elder, and also include paper birch, hybrid black willow, American elm, cottonwood and green ash. There are some dense thickets of common buckthorn and honeysuckle



in areas of thinner pine cover. In silty soils with less river sand these stands also have a lot of garlic mustard and wood nettles. Moonseed is a particularly abundant climber in these stands.

Scattered red pines also occur in other parts of the park, particularly in southwest half of the box elder disturbed forest of polygon 77. These are well spaced trees and occur within a matrix of poor quality woods dominated by box elders.

The dense pine stands are in poor condition due to close spacing (3 to 5 foot spacing): their root systems are too crowded and the trees are shading each other. Many pines are also being shaded by neighboring deciduous trees. The pines in these conditions have very few branches with needles. Thinning the pine stands would allow the remaining trees to have more space to grow, develop stronger root systems and become larger, healthier trees.

A portion of the pine stands are close to cut banks of the Mississippi River, where trees are falling over into the river. Though pine stand thinning will produce stronger healthier trees with larger, more fibrous root systems, it is unlikely that pine stand thinning will have much influence in deterring riverbank erosion along the Mississippi River's edge, however, as pines are shallow-rooted with roots confined to the top 36 inches of soil (Olson, pers. comm.)

There are a few large white pines also on sandy floodplain terraces but they are widely spaced and were not mapped separately from the surrounding box elder disturbed forest (polygon 79).

Management Comments:

1. Identify and control thickets of common buckthorn and honeysuckle.

2. Thin out dense pine stands to promote healthier trees. 10×10 foot spacing between trees will promote healthier stronger trees (see discussion above). Martin and Lorimer (1996) recommend that red pines with a diameter of 6 inches be thinned to 450 trees per acre, which is greater than 10' x 10' spacing between trees. In thinning pines, the smallest and least healthy trees should be cut out. Thinning to 10×10 foot spacing will involve removing more than half of the existing trees in the dense pine stands. A small sign explaining to the public that this is for the good of the remaining trees may be a good idea.

Planted Spruce

These are planted stands of white spruce on high, river sand deposits on floodplain terraces. Areas of dense, closely-spaced spruce trees have heavy shade, dense needle litter and few other plant species within them. Many trees are very small and are being over topped and shaded by deciduous trees (American elm, box elder, silver maple, hybrid black willow). Numerous small, shaded spruce in the stands are dead. Other mid-size spruces completely lack needles except for a few small branches at the tops of the trees where they reach small light gaps.



Though the dense spruce stands in the park are larger than the red pine stands, it appears that the spruces are more prone to overtopping

and are dying off at a faster rate than the pines. Several dense stands along the paved trails are persisting because they are in permanent light gaps created by the trail corridor.

Management Comments:

1. Monitor and control buckthorn and honeysuckle.

2. Remove dead spruce trees and thin the stands to allow the remaining trees more space and light.

Disturbed Woods

These are highly degraded areas on sites exposed to much human disturbance. In general they consist of a mixture of early successional tree species particularly cottonwood and box elders, large patches of old field exotic grasses, other exotic weeds such as burdock and buckthorn, and patches of brush particularly black raspberry and staghorn sumac.

• Polygon 92. This is an area of young trees and brushy old field on steep slopes constructed for Shepard Road along the east end of Crosby Lake. Young cottonwoods are the



most common trees. Other abundant trees are small American elm, green ash, and box elder. Siberian elms are scattered throughout open areas on this slope. Black locust lines the uppermost edges of the slopes and is invading down slope. Garlic mustard is very dense in large parts of the slope. Other exotics present in bromy open areas include: amur maple, burdock, dandelions, and exotic grasses especially smooth brome and Canada bluegrass. Tartarian honeysuckle and buckthorn are scattered throughout. There are large patches of dense shrub thickets, including staghorn sumac clones.

48

Polygon 96: west of Watergate Marina. The perimeters of this patch of floodplain consist of earth that was dug out of the river bottom to create the two inlets that border the polygon. These spoils are dominated by the invasive exotic tree black locust, and have abundant other invasive species including siberian elm, box elder, buckthorn and staghorn sumac. The interior of this rectangular polygon contains a remnant of disturbed floodplain forest dominated by cottonwoods, including a small patch of tall, straight trees. Much of the area has dense subcanopy to canopy sized box elders and a high concentration of buckthorn. This area should be a priority area for buckthorn and other exotic species control (see Figures 12 and 13, and project # 2 in the recommended restoration projects). Planting native floodplain forest trees would greatly improve the condition of the habitat. A management plan for Watergate Marina will be completed in early 2005 that addresses the condition and restoration of this portion of the floodplain forest in much greater detail.

Management Comments for polygon 92:

1. Monitor and control invasive exotics: buckthorn, honeysuckle, Siberian elm, black locust (see Appendix C).

2. Actively discourage off-trail use by visitors and their pets, such as by blocking access to closed travel routes and posting signs.

3. Eliminate brush thickets. For sumac, this involves cutting twice a year at flowering time and treating cut stumps with Roundup (see Appendix C).

4. Plant trees into existing large gaps or gaps created by cutting and stump treating box elder (see potential projects section). Protect the planted trees with tree mats. Plant mostly bur oak and white oak which are less susceptible to oak wilt than red oak.

Management Comments for polygon 96:

Follow the same recommendations as above, but because this stand is on the floodplain the appropriate tree species for planting would be basswood, silver maple, green ash and hackberry. Bur oak could also be planted in unshaded areas on the berms, as it naturally occurs in better-drained portions of floodplain forest stands. Do not plant swamp white oak, a species that does not occur in this portion of the Mississippi River Valley.

Cattail – Bur Reed Marsh

Emergent marshes surround both lakes in the park. Many parts of the marshes were not marshes in 1940, as the photo shows that Crosby Lake was much smaller than it is today (Figure 5). These marshes are dominated primarily by narrow leaf cattail, an invasive species from eastern North America that did not originally occur in Minnesota. Unlike the native broad-leaf cattail, this species forms very dense, mono-specific stands. Its invasion throughout our region has been linked to nutrient enrichment (particularly nitrogen) from storm water runoff. Much of the narrow-



leaf cattail thickets have very little plant diversity in the park. Patches of other species are scattered throughout the cattail stands, including frequent patches dominated by giant bur reed, and less frequent areas dominated by lake sedge or broad-leaved arrowhead. Softstem bulrush commonly forms a zone along the edge of open water. Wild rice occurs in deeper water than other emergents in Upper Lake. Other frequent graminoids in the marshes include giant manna grass, bluejoint, and fowl meadow grass. Several wetland forb species are common, including great water dock, tufted loosestrife, swamp milkweed, and water smartweed.

Reed canary grass frequently intermixes with these marshes in the park, particularly on the edges of dense, mono-specific reed canary grass zones. Crosby Lake's water levels in 2004 were significantly lower than in recent previous years, as evidenced by newly exposed mud flats on the margins of the lake, which is causing a shift in cattail marsh and reed canary grass zones. Narrow leaf cattail is colonizing newly exposed lake beds formerly occupied by water lilies on the margins of the lake. Also, it appears that reed canary grass is invading areas of cattails, particularly on higher ground away from the lake where less standing water is present than in previous years.

Purple loosestrife is present in marshes all the way around both lakes. Biological control insects have been released in the past to control this species in the park. It appears that the purple loosestrife population has been set back, as infestations are not as dense as they have been in the past. In 2004, there was evidence that the insects are still actively eating the plants. The populations of control insects and purple loosestrife will follow

boom and bust cycles in the future. Purple loosestrife will never be completely eradicated from the park but the control organisms should keep it from overrunning the park and allow other marsh species to dominate (Skinner, pers. comm.).

• Polygon 107; on the middle of the north side of Crosby Lake. This is a white sand delta formed by storm water erosion into the St. Peter Sandstone on the bluff face. Reed canary grass dominates the highest parts of the delta along the forest margin. Close to the lake, the delta is dominated by *Juncus* sp. with much boneset, giant sunflower, small sand-bar willow, small amounts of narrow leaf cattail, and marsh spike rush. This sandy spit may well undergo succession to shrub swamp dominated by sand bar willow and then eventually be colonized by cottonwoods and hybrid black willows.

Management Comments:

1. Where possible, mitigate areas of silt deposition from storm water runoff by redirecting runoff water. Excessive bluff erosion greatly contributes to siltation in the lake basins and reed canary grass invasion.

Sedge Meadow

A surprising find in this inventory was a few small areas dominated by native wetland sedges. The major dominant sedge species in these areas is lake sedge. Other sedges that are also present in some of these areas include beaked sedge, tussock sedge and aquatic sedge. Accompanying these sedges are other graminoids, including fowl meadow grass, bluejoint, giant manna grass, giant bur reed, and sweet flag. Typical forbs found in these areas include boneset, spotted joe pye weed, tufted loosestrife, spotted touchme-not, giant water dock, bulbous water hemlock,



marsh fern, sensitive fern, and broad-leaved arrowhead. These areas have some reed canary grass infestation and are surrounded by heavy reed canary grass. Because reed canary grass has been in the park's wetlands for a long time, these wet meadows probably represent a few small wetland areas that do not contain ideal conditions for complete reed canary grass invasion. These areas are located away from the lake's edge and are less exposed to lake water fluctuations, silt deposition from storm water runoff, or Mississippi River flooding than other wetlands in the park.

- Polygon 112. This is a small area of wet meadow surrounded on 3 sides by lowland hardwood forest. Reed canary grass occurs on the edges.
- Polygon 113, along the north side of Crosby Lake. This is the largest and highest quality sedge meadow remnant in the park. The meadow occurs on saturated soils with groundwater seepage on the edge of a black ash seepage swamp. This area is dominated mostly by lake sedge with much narrow leaf cattail, bluejoint, fowl meadow grass, sweet flag and sand bar willow. A few plants of the broad-leaved

cattail (*Typha latifolia*), the native, non-invasive cattail species, are also present here. This species was probably one of the dominant emergent marsh plants in the area but has been largely displaced by the invasive narrow-leaf cattail and reed canary grass. Further south, toward the lake, beaked sedge becomes more dominant. Further lakeward, the meadow then grades into a marsh dominated by giant bur reed, narrow leaf cattail, softstem bulrush and marsh spikerush. Reed canary grass is absent from most of the meadow but is abundant on its margins within 20 meters of the lake's edge.

Management Comments:

1. Ameliorate where possible conditions that promote the invasion, expansion and takeover by reed canary in these meadows – particularly in polygon 113. This should include monitoring for silt deposition via erosion from up slope.

2. Selectively remove the scattered reed canary grass in both sedge meadow areas. Good results have been obtained with the following method (Gaynor, 2004):

- cut reed canary grass in June with a brush saw fitted with a grass blade just after it has sent up flowering stems leave cuttings in place
- if surrounding vegetation arches over the reed canary and shades it, then followup spraying might not be necessary
- follow-up spraying: spray or wick apply Roundup (or Rodeo if near open water) to the previously cut reed canary after in Late September or early October

3. Consider selective removal of clumps of narrow leaf cattail. This could be accomplished by winter cutting in areas that flood in the spring (cut as low as possible – water above cut tips in the spring will kill the plants); or by selective application of Roundup (or Rodeo if near open water) onto plants using wick or glove application (method described in fact sheet, Appendix C).

Willow Swamp

Three areas in the park are mapped as willow swamp: one at the far northeast end of the park and two between Upper and Crosby Lakes.

• Polygon 114: This is a small area of willow swamp that has undergone significant reed canary grass and narrow leaf cattail invasion. Away from Upper Lake, common shrubs include sand bar willow, false indigo and red osier dogwood. Lake sedge is present and probably dominated before reed canary and narrow leaf cattail invasion. Tussock sedge dominates along the margin of Upper Lake. Aquatic sedge is also present near the tussock sedge hummocks. Areas of greater standing water have less reed canary grass infestation. Other wetland graminoids present here include softstem bulrush, black bulrush, marsh spikerush, giant bur reed and reed grass. Other wetland plants include broad-leaved arrowhead, bulbous water hemlock, and water smartweed. Purple loosestrife is present.

- Polygon 115: This area sits on wet, sandy soils on the edge of the Mississippi river at the far east end of the park. The site is dominated by a dense thicket of hybrid black willow and sand bar willow saplings averaging approximately 2 meters tall. Lake sedge occurs throughout the thicket. Other plants present include Ontario aster, silver maple seedlings, broad-leaved arrowhead, Virginia wild rye, ironweed, and river grape. This area is being invaded by trees, particularly cottonwood and silver maple, and will succeed to floodplain forest dominated by those two species. This follows the typical process of point bar succession in which trees invade willow thickets, as discussed by Noble (1979).
- Polygon 122: This is a small cluster of sand-bar willows within a dense sward of reed canary grass.

Management Comments:

1. Allow continued succession to cottonwood forest in polygon 115.

Reed Canary Grass

These are large wetland areas that have become completely overrun with the exotic reed canary grass. On the margins of the two lakes, reed canary grass occupies a zone of wet soils that are not flooded throughout the growing season. Thus, it occupies a position between emergent marsh (cattails, bur reed, bulrushes) and edges of the forest. In 2004, this zone appears to be expanding lakeward as the water levels in 2004 are significantly lower than they were in the 2003 aerial photography. Newly exposed mudflats adjacent to the water's



edge are losing water lilies and are being invaded by narrow leaf cattail. Former cattail beds in areas that no longer have standing water are being invaded by reed canary grass. Other areas with heavy reed canary grass in the park include several wetland basins on the floodplains and numerous other scattered areas that have little shade and moist silty soils.

Conditions that promote reed canary grass infestation include: frequent large fluctuations in water levels, nutrient enrichment (especially nitrogen) from runoff, silt deposition from upslope erosion or heavy flooding, and import of reed canary grass seed which floats and is readily transported by water. These conditions are all supplied in abundance by storm water flow into the park. To some extent, heavy flooding of the Mississippi and Minnesota Rivers also promotes reed canary grass by adding areas of bare silt. Thus, changes in conditions that promote heavy reed canary grass infestations will require some large scale engineering solutions to storm water runoff that cause erosion and deposition of soil in the wetlands and large scale lake level fluctuations. Until such solutions are implemented it is not feasible to attempt any large scale removal of reed canary grass to convert it to another wetland type.

Planted Prairie

This is an area of prairie plantings adjacent to parking lots at the west end of the park. The soils of this area are mesic to wet-mesic and formed in excavated fill put in place from past construction activities. These plantings have a number of native prairie species mixed with heavy infestations of exotic species (see species list). Exotics include Kentucky bluegrass, smooth brome, quack grass, red top, reed canary grass, Canada thistle, sweet clover, and dandelions. A recommended process for restoring this planting is given as project #9 in the restoration recommendations section, and a list of species recommended for planting is in the mesic prairie list in Appendix B.

Management Comments:

1. Continue to hand pull or spot spray Canada thistle. Canada thistle populations greatly expand in cool wet years and contract in dry years. Thus the summer of 2004 was a good year for it.

2. Monitor and remove buckthorn and honeysuckle.

3. Treat heavy populations of exotic grasses and plant a diverse assemblage of prairie forbs and grasses. Steps to accomplish this are presented in project #9 in the section on proposed restoration projects.

Old Field

Areas of ground dominated primarily by the exotic grasses smooth brome and Kentucky bluegrass.

- Polygon 139. This is a narrow strip of land with shallow soils over limestone bedrock. It is located along the top of the limestone/sandstone cliffs along the entrance to the parking lots at the west end of the park. This area is dominated primarily by smooth brome grass. Several invasive trees and shrubs are scattered throughout this strip: buckthorn, staghorn sumac, Siberian elm, eastern red cedar, Russian olive, and lilacs. Exotic herbs are also common: Canada bluegrass, catnip, butter and eggs, spotted knapweed, and white sweet clover. A small patch of big bluestem is present. Several native prairie plants have also persisted in the strip: false boneset, stiff goldenrod, smooth aster, heath aster, butterfly weed, prairie rose, woodland sunflower, Jerusalem artichoke, and grey coneflower. These plants are evidence of the oak savannas that occupied the high terrace above the bluffs at the time of Euro-American settlement.
- Polygon 148, engineered slope along Shepard Road east of I-35. This slope is dominated by very weedy, invasive exotics including smooth brome, crown vetch, leafy spurge, black locust, reed canary grass, quack grass, Canada thistle, smooth sumac, Siberian elm, parsnip, hoary alyssum and burdock. Big bluestem and wild bergamot are also present.

Management Comments:

1. Monitor and remove buckthorn and tartarian honeysuckle.

2. Re-construction of oak savanna in old fields between Shepard Road and the bluff slopes would help buffer the native woods on the bluff slopes and enhance the scenery along the bike trail (see project #10 in the proposed projects section).

3. Control invasive exotics in these areas, especially spotted knapweed, leafy spurge and Canada thistle (see Figure 13 and Appendix C).

Disturbed Ground

These are areas that are highly disturbed by human activity, mainly the recent redesign of the I-35 bridge and the storm sewer drainage construction located just west of I-35.

 Polygon 134; long narrow gap cut through floodplain forest east of I-35. This is an open, largely treeless line constructed for a storm sewer line that outlets on the edge of the Mississippi River. Presently the gap is dominated mostly by a



dense thicket of invasive and weedy species including much reed canary grass, common nettle, Canada thistle, and burdock. Tree seedlings that have invaded the gap include American elm, green ash and box elder. Over time, this polygon will revert to forest; periodic culling and stump treating of box elder would promote greater green ash and silver maple cover.

• Polygon 151; former bridge construction site along the Mississippi River. Floodplain forest vegetation was removed and the land was compacted with heavy equipment for use as a lot for machinery used in the 2004 reconstruction of the I-35 bridge. The Minnesota Department of Transportation plans to revegetate this area as part of the bridge reconstruction project. Replanting should be to cottonwood-silver maple floodplain forest. After replanting of the site, box elder and buckthorn invasion of the site should be monitored and halted by periodically removing seedlings that invade the site.

Management Comments:

1. Monitor and remove invasive species, particularly buckthorn and honeysuckle.

2. Bridge Construction Site Remediation: Convert this area of bare, highly compacted ground (inventory polygon 151) back to native floodplain forest. This site is already planned for remediation as part of the bridge construction contract.

Recommended Procedure:

Timing	Activity
Before	Run over the whole site with a 3 foot chisel plow to loosen the soil.
planting	This will be necessary to allow the roots of planted trees to expand
	horizontally
Late June	Plant containerized or burlapped trees at 8 foot by 10 foot spacing.
	Water the plants well. Put fabric tree mats around the bases of the
	planted trees and stake them into the soil. If tree seedlings are used
	instead, plant at a minimum density of 4 x 5 foot spacing.
	If a native grass cover is needed to stabilize the bare ground after tree
	planting, choose a native species such as Virginia wild rye.
2-3 weeks	Re-water the planted trees at least once as needed.
later	
Rest of the	Mow the area a couple of times to keep weeds down. Or spray out
season	weeds near trees with Roundup.
Year 2	Monitor trees; mow if necessary; replant if some trees fail

Comments:

Time the planting for late June to minimize the chances of a large flood event that would wash trees out of the site. Plant early in the year to give the trees the greatest chance of getting rooted in the ground before the following spring. Desirable species include: Cottonwood, silver maple, green ash, basswood and hackberry. Obtain local genotypes if at all possible. Trees can be obtained from the DNR nursery.

Site acreage = 2.4 acres or 104,544 sq. feet. At 8 x 10 foot spacing, 1307 trees are needed.

At 8 x 10 foot spacing, you should get tree canopy closure within 5 years.

A 4 inch layer of wood chip mulch over the entire site would be a good idea but a high flood event in the following spring would wash the mulch away.

Mowed Lawn

Areas of Kentucky bluegrass that are maintained as lawns.

Developed Land

These areas consist of parking lots, park shelters, I-35 and associated construction, access roads, and boat marina.

Sandy Riverbank

These areas consist of sandy beaches and cut banks along the Mississippi River. Portions of the cut banks are being undercut by the river during river flooding. Trees growing along the river's edge are being undercut and toppling into the river. This is a natural process though it is somewhat accelerated in recent decades by larger more frequent floods as a result of wetland ditching and tile drainage throughout the Mississippi and Minnesota River watershed basins.

Thinning of the dense pine and spruce stands along the river's edge will enable those trees to become healthier and develop larger root systems. These trees are very shallow rooted, however, and stronger root systems are unlikely to have much benefit in resisting severe bank undercutting when the river is in flood.

Open Water

This unit corresponds to open water in Crosby and Upper Lakes in 2003 aerial photography. A survey of the aquatic vegetation of the lakes was not in the scope of this report.



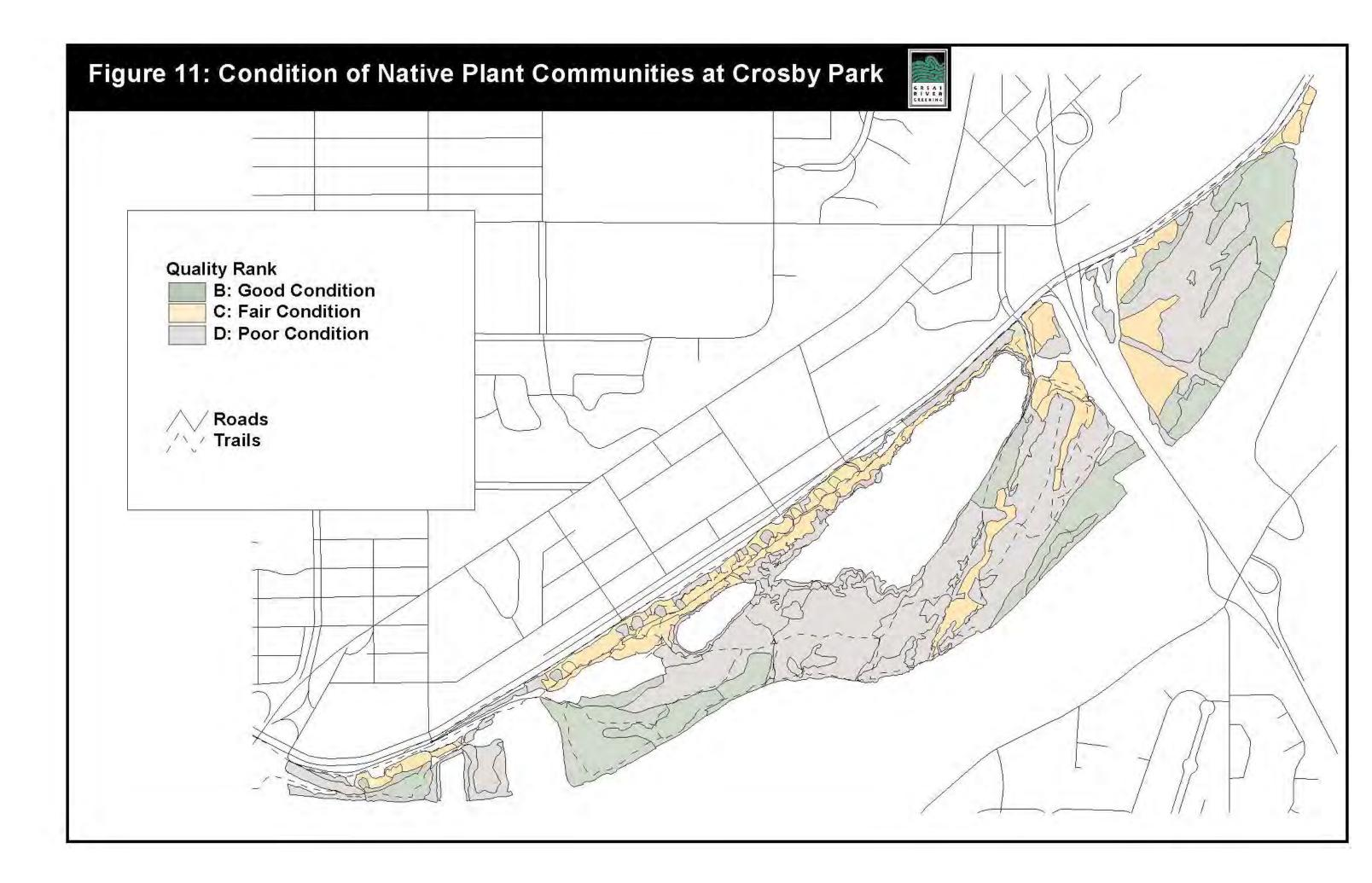


Plant Community Quality Ranks

The condition of land cover types in the 2004 inventory was summarized in a scale ranging from A to D and mapped in figure 11. This scale is loosely based on the methodology used to rank native plant community occurrences by the Minnesota DNR, but does not use the same criteria. The criteria used in this inventory are as follows:

- A: Excellent: Areas of native plant communities undisturbed by modern human activity.
- B: Good: Areas of native plant communities with moderate disturbance but nearly intact species diversity. This includes floodplain forest stands that have recovered continuous tree canopy cover.
- C: Fair: Areas of native plant communities with high past disturbance or invasion of exotic species that has significantly reduced native species diversity and altered community structure.
- D: Poor: Not an example of a native plant community. Dominated by invasive or exotic species with a very low diversity of native species. Includes formerly cultivated, cleared, or constructed sites.

Crosby Park has had moderate to severe disturbance from past human activity. A few places in reasonably good condition (B rank) include the forested areas of high herb diversity at the west end of the park, and tracts of floodplain forest with a continuous canopy of mature silver maples. Most of the bluff slopes are in fair condition (C rank) due to past logging and grazing, buckthorn invasion and slope erosion. D ranked areas include most of the floodplains that were cultivated, the engineered slopes along Shepard road, marshes now dominated nearly exclusively by narrow leaf cattail, and areas of heavy reed canary grass infestation.



Potential Management and Restoration Projects

Summary:

Crosby Farm Regional Park was highly degraded in the past by farming and is currently undergoing an onslaught of many different disturbances. This section lists and discusses ten potential management or restoration projects intended to prevent further degradation and maintain and improve the quality of the park as a natural area and place for recreation. The ten projects are listed below in approximate order of their immediate need.

The first two projects are <u>absolutely critical</u> to maintaining the park's existing natural habitats and should be undertaken as soon as possible.

- 1. Bluff slope erosion control
- 2. Continued monitoring and control of invasive species
- 3. Bluff trail redesign and reconstruction
- 4. Bluff slope revegetation and floristic enhancement
- 5. Mesic forest ravine garlic mustard control
- 6. Bluff slope oak forest canopy closure
- 7. Floodplain forest restoration
- 8. Forest restoration on the Shepard road bluff slope
- 9. Parking lot prairie management and enhancement
- 10. Terrace savanna reconstruction

Project Descriptions:

1. Bluff Slope Erosion Control

Goal: Stop excessive erosion of the bluff slopes from storm water runoff and off-trail traffic. This report documents numerous locations on the bluffs with excessive gullying and erosion (figures 7 and 8). These erosion sites are where storm sewer outlet pipes empty at the top of the bluff slope, where un-piped surface runoff water channelizes and runs into the bluff slope ravines, and where people have repeatedly gone off of the trail on to erosion-prone areas such as sandstone exposures. The bluffs have numerous instances of extreme erosion that is undercutting and toppling trees on the bluffs, washing out portions of the bluff slope trails, denuding native vegetation, promoting exotic plant invasion in the bluffs and wetlands, and depositing large amounts of soil and sand into Crosby and Upper Lakes. Excessive bluff slope erosion needs to be solved before other urgent problems can be solved, most notably the bluff trail reconstruction.

An engineering study of the causes and solutions to the bluff slope erosion from excessive stormwater runoff is urgently needed before major steps to curtail erosion can be undertaken. Potential solutions may involve expanding the stormwater catchment area that feeds into the drains that empty at the bases of the bluffs; piping or otherwise conveying water down the bluff slope from outlets that end at the top of the bluff; and installing pipes to convey to the floodplain channelized surface water not captured in storm sewers.

2. Continued Monitoring and Control of Exotic Species

Goal: Prevent invasions of exotics; reduce/eliminate populations that already exist in the park.

One of the most degrading forces in native habitats is the continual onslaught of exotic plants. These plants crowd out native plants, degrade the quality of the habitats for wildlife, and promote bare soils susceptible to erosion. St. Paul Parks and Recreation staff have made tremendous strides in reducing the load of exotic plants in the park where possible. This work needs to be continued on an annual basis because more individuals of these exotics will continue to invade the park. Limiting off-trail use by walkers, bikers and pets, which degrades native habitats and promotes exotic species establishment, is also an important component of exotic species of concern. Fact sheets with detailed information on the control of these species are given in Appendix C.

General approach to invasive management

Management of invasive species, typically exotic, is a major concern of resource managers, and typically requires a great deal of resources. This has been the case for many years, and by all indications will continue to be a major focus and resource drain for managers in years to come. While techniques are improved and efficiency increases, new exotics are reaching the Twin Cities Metro every year. Wild parsnip and Queen Anne's Lace are two examples of exotics working their way up from the south. These are very invasive in Wisconsin and Illinois.

While management of each species is unique, and covered elsewhere in the report, a general approach to exotic management should include preventing exotic species invasions, as prevention is much easier and cost-effective than mop-up. Vigilance, plant identification, and keeping up with new exotics is key. If a new species reaches your site, attacking it fully is recommended. The wisdom of doing so is not always apparent to untrained personnel, so you may have to train and explain. Adopt a zero tolerance mandate for new invasives.

For species already present, a 3- pronged approach is best. Adopt a zero tolerance for an exotic expanding into new areas of your site. This means zero seed set in these expansion areas. The second prong is to start shrinking the range of the exotic. Perimeter populations and newly established populations are easier to control and should be a priority. The third prong is to weaken for several years the core population of an exotic. For prolific seed producing species such as garlic mustard and spotted knapweed, reducing the seed set is key. Zero tolerance at the worst infestations is not reasonable; adopt a more reasonable tolerance level – 90% reduction for example – for several years. If you are able to maintain that level of control, then increase the attack to zero tolerance of the species. These are multi-year approaches.

Great River Greening also believes that in general resource managers do not pay enough attention to seed vectoring. After working a garlic mustard invasion, for example, boots should be cleaned and even footwear should be changed. Contact GRG for more information on our demonstration projects for individual exotic species.

Biological control, while holding much promise, so far has just been one of 3 tools to help control species. Purple loosestrife control is the one that is most advanced in Minnesota – and the experts are predicting that it will follow a boom-and-bust cycle. Repeated releases of bio control may be required after the bust cycle if the bio control does not persist on its own. In short, for now consider bio control as one of your tools, not an ultimate tool.

Comments on specific species

Common buckthorn:

Major progress over several years has been made in removing areas of very dense buckthorn infestation. This is critically important, as buckthorn causes extreme damage to native forest herb communities. Much work remains to be done, as a few dense areas still exist and other areas of young, more scattered plants are common (see figure 12). The continual seed rain of buckthorn seeds via the avian gastro-intestinal route into the park means that this work will have to be continued in the future. Greater tree canopy closure and shade in the park's forests in the future will lessen the extent of buckthorn infestations, as buckthorn is a light dependent species.

Tartarian honeysuckle:

Tartarian honeysuckle is also scattered throughout the park, and tends to co-occur with buckthorn. Large thickets were not seen in the park and so this species was not mapped. Control of this species is also needed. It can be more difficult to kill than buckthorn.

Garlic mustard

Garlic mustard occurs throughout the park and it did not make sense to map it. Levels of infestation are the densest on the bluff slopes. In floodplain forests, garlic mustard occurs primarily in areas of thin wood nettle cover. Overall control of garlic mustard in the park is currently not feasible. Research is currently being conducted to identify a biological control organism for this species – it should be released if and when a suitable organism is eventually identified and available. In the meantime, control of small patches of garlic mustard should be conducted through frequent cutting and/or pulling to prevent it from setting seed. Priority areas for control of small patches are areas of greatest diversity and abundance of spring ephemeral and other forest wildflowers in areas of mesic oak forest (see the mesic ravine project #5 below for discussion on mechanical control of garlic mustard).

Leafy spurge

Leafy spurge occurs primarily on the Shepard Road slopes east of I-35 (figure 13). This species should be treated and removed soon, as it is much easier to control recently established plants than long-established populations.

Siberian elm

This species is scattered along the top edge of the bluffs, in old fields and disturbed woods, and in small openings on the floodplain.

Purple loosestrife

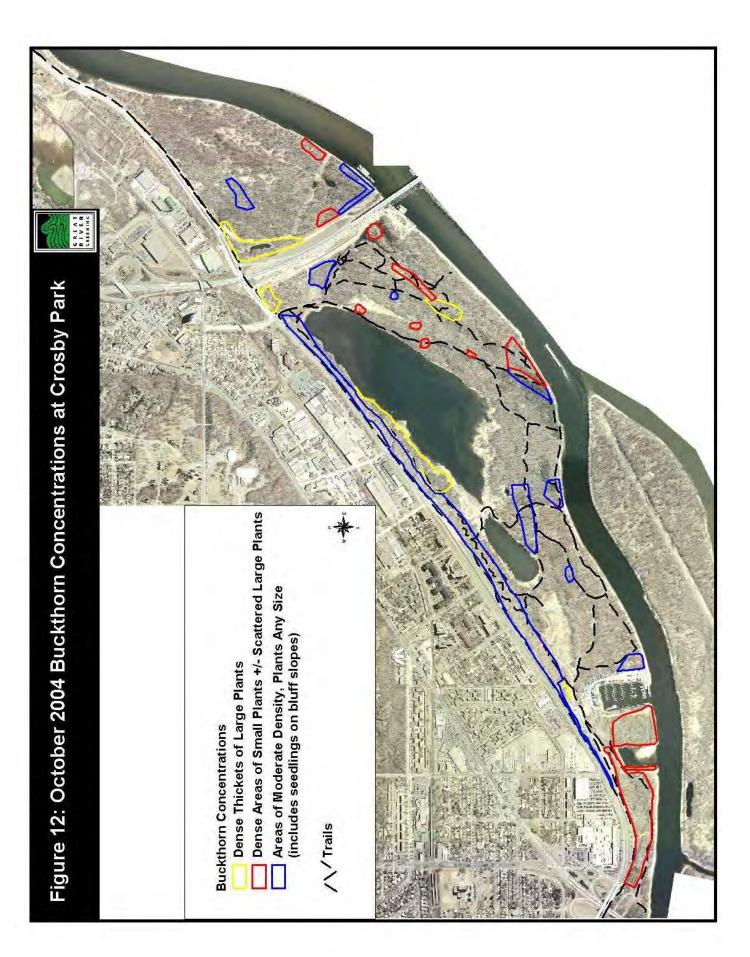
This species is being controlled with biological control organisms. The population will boom and bust according to fluctuations in control organism populations. Priority areas for control should be sedge meadow remnants.

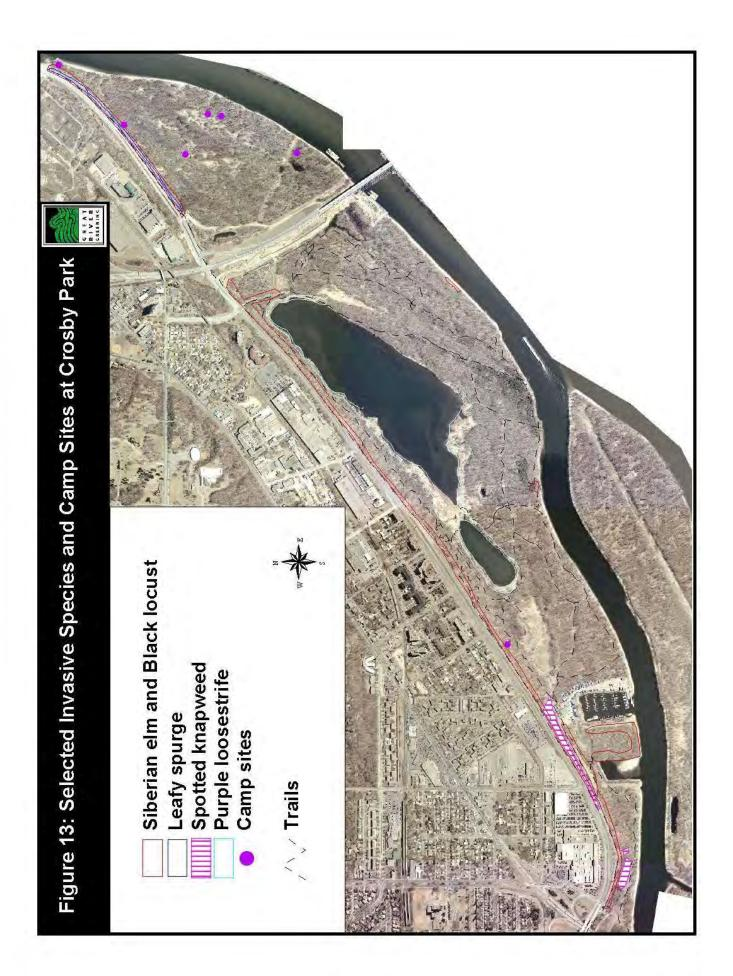
Reed canary grass

This inventory documents large areas of dense reed canary grass infestations. Much of the dense reed canary grass areas on the margins of Upper and Crosby Lakes are here to stay, as they are promoted by large scale conditions of high nutrient inputs, high water fluctuations, invasions of seed, and wetland siltation that are very difficult to resolve. It is, however, a good idea to remove reed canary grass from the small areas of sedge meadows and black ash seepage swamps. These small communities have not yet been overrun by reed canary grass and are some of the more unusual native habitats in the park.

We recommend the following approach to controlling small patches of reed canary grass:

- cut reed canary grass in June with a brush saw fitted with a grass blade just after it has sent up flowering stems leave cuttings in place
- follow-up spraying: spray the previously cut reed canary in Late September or early October using Roundup (or Rodeo if near open water). Be very careful to make sure herbicide does not touch other species.
- Recheck the areas in following years to assess the effectiveness of this approach and repeat control measures as needed.





3. Bluff Trail Redesign and Reconstruction

Goal: Rebuild bluff trails that have become severely degraded and close off areas of off-trail traffic that are eroding the bluffs and promoting exotic species invasions.

Portions of the trails on the bluffs on the north side of the park have become degraded from soil erosion and the decomposition of building materials in the trails. These problems stem from excess storm water runoff, heavy trail use and off-trail traffic over 30 years. Please see the companion report to this report entitled "Crosby Park: Bluff Trail Study" (Shaw et al. 2004) for an analysis of the trails and recommendations for their restoration. Much of the trail restoration work depends on first solving large scale problems from storm water runoff.

4. Bluff Slopes Forest Soil Stabilization and Floristic Enhancement

Goal: Plant forest herbs into the woods on the bluff slopes in order to help stabilize the bare soils, enhance the plant diversity and visual appeal of the bluffs, and improve wildlife habitat. This work should not be done in areas where major erosion problems from storm water runoff are promoting erosion of steep slopes until those causes of erosion are resolved.

Where: The best parts of the bluff slopes for planting are areas of the most intact dry-mesic oak forest and mesic ravines that are not undergoing obvious erosion from storm water runoff and are not in the path of human traffic.

Best places to start:

- Inventory polygon 1 (slopes west of the marina)
- Inventory polygon 2 west of Upper Lake

Timing	Activity
	Identify a target area for replanting.
Fall	Cut and treat any buckthorn or honeysuckle that may be present in the target area – even small seedlings
before	Add topsoil to areas where surface soils have been washed away.
planting	
before	On very steep areas with surface erosion, consider placing biodegradable
planting	erosion fabric on the site to help stabilize the soil while plants are taking root
late April	Plant and water bare root seedlings (if available) of woodland herbs (refer to
after thaw	dry-mesic forest species list in Appendix B for suggested species)
2 weeks later	Re-water planted seedlings if necessary – keep plants moist for 3 weeks
May	Cut garlic mustard as it starts to flower with weed whips (see method below)
June	Plant potted seedlings of woodland herbs if bare root seedlings are not available
June	Re check garlic mustard and re-cut if necessary
Following	Monitor success and establishment of herbs. Note which species are doing the
months	best and which are not establishing
Next May	Return and cut garlic mustard in the plot;

Recommended Procedure:

Comments:

There are many areas of fairly bare soils on these bluffs. Many possible causes for these bare soils include: past over-grazing, unstable sandy soils on super steep slopes, sheet erosion by storm water runoff, past heavy buckthorn cover, possible digging by wildlife seeking acorns, herbivory by deer, and earthworms.

Earthworms have received a lot of attention lately as another cause of the loss of forest herbs in many woods in the state, as they consume the organic duff required by many wildflowers. In 2001, a preliminary test for earthworm infestation did not find many earthworms. Also, the highly abundant earthworm castings on the soil surface, typical of a woods with heavy earthworm infestation, was not seen on the bluffs.

Because of the many possible causes for the bare soils, we cannot predict for sure the outcome of planting herbs on these slopes. Nevertheless, it is definitely worth a start in one or two test plots to see what happens. Because this is of some research interest to the larger restoration community, an experimental approach may be a basis for getting funds for the work. Great River Greening is actively testing the methodology and outcomes of forest groundlayer revegetation and can assist with obtaining funding and conducting this work.

Early in the growing season, plant bare root or containerized seedlings of plant species that are suitable for the bluffs. Bare root stock is available from just a few suppliers, such as Prairie Moon Nursery, very early in the spring. Appropriate plants for sandy, well-drained soils on upper slopes and the tops of spur ridges are listed in Appendix B under dry-mesic oak forest. Plants appropriate for moist, clayey soils, mesic ravines and lower slopes are listed in Appendix B under mesic oak forest. Any plants that survive once planted will be useful for stabilizing the soil surface. Plants that may be particularly useful for stabilizing loose soils are species that spread vegetatively above or below the ground surface. Examples of these herb and climbers are:

Species	Scientific name	Microhabitat
Canada moonseed	Menispermum canadense	moist, well shaded ground
Common strawberry	Fragaria virginiana	open to semi-shade on dry to dry-mesic ground
Golden alexanders	Zizia aurea	dry-mesic ground in open to partial shade
Hog peanut	Amphicarpaea bracteata	dry to dry-mesic ground in partial shade
Long-stalked sedge	Carex pedunculata	moist, heavy soils in heavy shade
Pennsylvania sedge	Carex pensylvanica	dry to dry-mesic ground in partial shade
Spreading dogbane	Apocynum androsaemifolium	dry to dry-mesic ground in partial shade to open sun
Sprengel's sedge	Carex sprengelii	moist, shaded sandy soil
Virgina waterleaf	Hydrophyllum virginianum	moist, well shaded ground
Virginia creeper	Parthenocissus vitacea	dry-mesic to moist ground in shade
White trout lily	Erythronium album	moist, mesic ground in partial to full shade
Wild ginger	Asarum canadense	moist, heavy shade
Wild sarsaparilla	Aralia nudicaulis	shaded dry-mesic ground
Zig-zag goldenrod	Solidago flexicaulis	dry-mesic to mesic ground in heavy shade

Start this project in a small part of the bluffs and then monitor the planted seedlings to see how well they do. Note which species are the most successful and which are not. Adjust the list of species for future plantings based on the results. Look for the following: evidence of herbivory

by deer, evidence of sheet erosion that has washed out plants, earthworm castings, and other factors that may prohibit herb seedling establishment. Fencing to exclude deer from a planted area would be useful for ruling out deer herbivory.

5. Mesic Forest Ravine Garlic Mustard Control

Goal: Concentrate garlic mustard control in areas of high spring ephemeral and other forest wildflower diversity in order to reduce competition and overcrowding by garlic mustard. Garlic mustard has gained a reputation for crowding out native herbaceous plants.

Where: Selected mesic forest herb ravines on bluff slopes, and lowland hardwood forest west of the marina. Priority areas are: inventory polygons 7, 8, 13 and 16.

Timing	Activity	
Year 1 May	Cut garlic mustard with a weed whip when it begins to flower. Try cutting	
	each plant into small pieces from the top down rather than just lopping it off	
	at the base. Some practitioners have found that garlic mustard cut this way	
	does not set seed. Pull whole plants out unless it causes too much	
	disturbance to the soil surface. Remove whole plants from the site as they	
	may set seed.	
Year 1 3-4 weeks	Monitor the cut plants 3-4 weeks later, as some managers have found it	
later	resprouting and reflowering at that time	
Later in season	Check the plots to see how well garlic mustard was killed	
Years 2-4	Return to the ravine and repeat above. You will be exhausting the native	
	seed bank of garlic mustard, which may take a while because garlic mustard	
	seed can be viable up to 5 years.	
Years 2-4	Re-assess the results. Compare areas of garlic mustard control with areas of	
	no garlic mustard control. Is this making any difference? Are the herbs in	
	areas with no control disappearing?	
Eventually	Release biocontrol insects for controlling garlic mustard; breathe a sigh of	
	relief; hope for the best; now look for the next exotic invader	

Recommended Process:

This will have to be repeated several years in a row as the seed bank is exhausted. Because the area is saturated by the prolific garlic mustard, it will continue to seed itself into the control areas.

Eventually, release biocontrol organisms to control garlic mustard. Research to identify such organisms is currently underway at the MN DNR and Cornell University.

6. Bluff Slope Oak Forest Canopy Closure

Goal: Promote greater canopy cover in areas of dry-mesic and mesic oak forest.

This would enhance the native habitat for forest wildlife, especially forest-nesting songbird, help prevent invasion and expansion of buckthorn (a light-dependent species), and help stabilize bluff slopes. This work could be undertaken by identifying and working on 1-2 small target areas at a time. You could progress from one end of the bluff slopes to another. Planting more oaks would be an important step in revegetating areas of slope erosion after remediation.

Recommended Procedure:

Identify target areas to do this. These are:

- Places where oak seedlings or saplings are being overly shaded by invasive trees.
- Places where there are existing large canopy gaps or concentrations of invasive tree species lacking any oak cover.

Cut and stump treat invasive species in target areas: particularly box elder, cottonwood, white poplar, aspen

- Small trees can be left as standing dead trees. Standing dead trees are good for wildlife.
- In the case of aspen, aspen can be girdled or cut and stump sprayed with herbicide. Girdling is less labor intensive and done with a tool called a 'spud' made from a leaf spring or any similar tool that will not damage the meristem of the tree yet remove a strip of bark all the way around the tree.
- Larger trees should be cut down, particularly where they might fall on trails. With cut trees, leave large cut parts on the ground to decay and remove and pile slash for later burning

Plant seedlings or seeds of trees to fill in gaps where necessary. Priority species should be oaks: bur oak, white oak, northern pin oak on better-drained soils; red oak and white oak for more mesic areas. Basswood would be another species to consider planting. Do not plant sugar maple, as it is seeding itself in anyway and dense maple reproduction promotes bare soils.

- An excellent resource for information on tree seeding is in a recent publication from the MNDNR Division of Forestry entitled *Direct Seeding of Native Hardwood Trees: An Innovative Approach to Hardwood Regeneration* (MNDNR 2003).
- Some considerations:
 - Oaks need to be planted in open areas with a lot of sunlight
 - Collect large numbers of acorns in the fall when they drop from the trees (about August 20 for bur oak; later for red and white oak); soak them in water for 24 hours; then refrigerate the acorns until planting that fall
 - you should plan for animal foraging and plant at least ten times more acorns than you want trees.

Planting maintenance will be needed:

- Keep the sprouting trees from being shaded out
- Monitor and control weeds that may be out competing the seedlings for moisture

• Protect trees from herbivory by installing wire fencing around the tree and put protection devices (bud caps) on the terminal buds to keep them from being eaten by deer during the winter

Throughout the bluffs: locate, cut and stump treat female box elder trees. These trees are setting the seed that is invading and sprouting in gaps on the slopes.

7. Floodplain Forest Restoration

Goal: Replant formerly cultivated areas of the floodplain.

Large portions of the river bottoms south of Crosby and Upper Lakes, and east of I-35, were cultivated in the mid-1900s. Following release from cultivation, these areas were colonized primarily by box elder. Present day box elder stands in these areas contain very few seedlings or trees of tree species that compose an intact floodplain forest. As such, these areas constitute very poor quality habitat for native forest wildlife species. Also, natural succession to intact floodplain forest is occurring at a very slow pace – this appears to be due mostly to a lack of green ash, silver maple, hackberry and basswood trees that would be seeding in new trees.

This project would greatly accelerate the conversion of disturbed box elder stands on rises between flood channels to native floodplain forest. Recreating the native floodplain forest will substantially improve the quality and quantity of the park's habitat for forest wildlife by expanding the areas of continuous canopied forest and by reducing the fragmented nature of the currently existing floodplain forest stands. The recommended process (Olson 2004, Peterson 2004) involves planting floodplain forest trees into gaps cleared in the matrix of box elders. As the planted trees mature, they will shade out the gaps where they are planted and seed themselves into intervening spaces between planted areas. Areas where substantial shade is created will be released from invasion by box elder and buckthorn, which are very light dependent species. Choose target areas that lack seedlings of green ash, hackberry basswood, or silver maple.

Where: box elder disturbed and cottonwood disturbed forest stands:

- Priority 1: polygon 82: easiest access not blocked by flooded channels; can plant bare root trees here; most visible to the public; will directly buffer large stands with intact canopies (polygons 54, 44, 48)
- Priority 2: polygon 69: cottonwood disturbed stand adjacent to box elder stand 82; accessible in spring and can plant bare root trees. There will be fewer areas of box elder dominance to clear out in this stand than in the box elder disturbed stands.
- Priority 3: polygon 77: the next stand to the east; access also will not be blocked by flooded channels; can plant bare root trees here. Plant mostly in the portion of the polygon south of the trail that lack ash and hackberry seedlings.

- Priority 4: polygon 79: this is the second most disturbed of the 4 box elder disturbed stands. Access may be blocked by flooded channels in the spring; plant tree seedlings in late June after floodwaters have abated.
- Priority 5: polygon 80, located east of I-35: this is the most disturbed of the four box elder stands; most difficult access; least used by the public. Access may be blocked by flooded channels in the spring; plant tree seedlings in late June after floodwaters have abated.

Timing	Activity	
Year 1 winter	Locate and mark areas for box elder clearing. These should be places that	
	lack trees or seedlings of desirable species (particularly silver maple, green	
	ash, basswood).	
Year 1 winter,	In marked areas, cut and stump-treat box elders to open up large gaps in the	
early spring	disturbed woods. Box elder cover should be reduced to narrow zones	
	between large opened spaces planted with trees.	
Year 1 June	Collect silver maple seeds as they mature and drop from trees in the park.	
	Put large tarps on the ground to catch the seeds. Collect seeds from the	
	tarps and store them in a refrigerator in burlap or other breathable bags.	
	Plant seeds soon after collecting.	
Year 1 June	2 weeks before planting, spray out herbaceous vegetation with Roundup in	
	the cleared areas where you will be planting seedlings and seeds.	
Year 1 Late June	Plant trees into the cleared areas. Silver maple seeds can be broadcast and	
	then raked into the ground surface. To supplement silver maple seeds, plant	
	tree seedlings of other tree species into the cleared areas. Spread these	
	seedlings out among the areas in which seeds have been planted. DNR	
	foresters recommend 6 x 10 foot spacing (700seedlings/acre) of tree	
	seedlings. Water them well. To suppress competing weeds, install fabric	
	tree mats around the bases of the trees and stake into the ground (purchase	
	material as a roll and cut into 1 sq meter size pieces).	
Year 1, 2-3 weeks	Re-water trees if necessary.	
after planting		
Year 1, rest of	Monitor planted trees and identify/ correct problems. Post signs to inform	
season	the public about the goal and significance of the project.	
approx 1 month	Spray planted areas with Roundup to set back herbaceous plants that	
after planting	compete for moisture with the tree seedlings. Avoid the planted trees.	
Year 2	Monitor the plantings and apply weed control measures to reduce	
	competition for moisture	
Year 3	Monitor the plantings and apply weed control measures to reduce	
	competition for moisture	

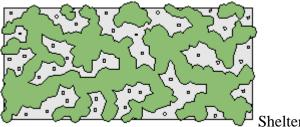
Recommended Procedure:

Comments:

Eventually the planted trees will create enough shade to shade out the light-dependent box elders. This approach of partially clearing a forest for planting is called a shelterwood pattern

(figure 14). The standing trees that are left will help to protect the newly planted tree seedlings. The purpose is to establish nodes of desirable tree species throughout the disturbed woods. These nodes will greatly increase the seed sources for desirable species and greatly accelerate the conversion of the woods into a native floodplain forest. Once the areas of planted trees are a few feet high, the process can be completed for the previously uncut belts of box elder trees – thus the process could be described as a two-stage shelterwood method. For a more complete discussion of the shelterwood method, see Baughman and Jacobs, 1992.

Figure 14: Shelterwood harvesting method of opening canopy for tree planting. Small squares represent stumps from tree clearing. (modified from Baughman & Jacobs, 1992).



Shelterwood

Apply Garlon3a or TordonRTU onto cut stumps after cutting, as box elder vigorously stump sprouts. Use a heavy, oil-based formulation (Garlon 4) when cutting and applying in the winter. Cut tree crowns so that pieces are in contact with the ground. Leave cut wood in place to decay - preferably as large pieces that will not lend themselves readily as firewood for men camping out in the woods. Box elder wood is generally undesirable as firewood and most firewood dealers will not accept it. Much of the slash can be piled up and burned.

Tree planting would be an excellent activity for a large group of volunteers. Large numbers of local people cherish Crosby Park and may volunteer for an event. Each volunteer can plant about 25-30 tree seedlings in a single 4 hour volunteer event. For each tree, volunteers will have to dig a small hole, plant tree, water tree, and add fabric to reduce weeds.

It is recommended that this project be done as a multi-year process in waves starting with the west end of the first priority area of polygon 82. Each successive area of planting would then add on to previously planted areas. Given that there are scattered keeper trees of silver maple and green ash present in the woods, and that the planting would be in a shelterwood pattern, then it would take approximately a 60 to 100 acre area of woods for 30 acres of planting space.

A challenge for planting in portions of the floodplain is flooded river channels in the spring. The channels can be quite deep and uncrossable. For areas blocked by flooded channels, plant on rises between channels in late spring or early summer when the flood waters have abated. Plant as soon as possible after the waters recede in order to maximize growing season time for the newly planted trees and to avoid working within a dense thicket of nettles. Planting at this time will require planting either tree seedlings or containerized/burlapped stock, as bare root stock requires early spring planting.

Avoid planting into deep drifts of river sand.

Tree options:

- Seeds see MNDNR brochure on direct seeding of native hardwoods (MNDNR 2003).
- Seedlings: much less expensive than containerized stock and you can purchase and plant many more trees. The problem is that you will have to return to the site to control weed competition. The best method is to cut 1 meter square swatches of tree mat fabric and stake these mats around each planted seedling. Tree seedlings may be obtained from the MN DNR nurseries.
- Another possible source of trees would be bare root stock: young trees removed from the ground at a nursery in early spring while they are still dormant. These must be planted in very early spring as soon as possible after the ground thaws. The taller trees have fewer problems with weed competition than seedlings. These trees are more expensive than seedlings and may not be practical for large areas. For a detailed, step by step outline of how to plant bare root stock, see the website for the National Arbor Day Foundation: http://www.arborday.org/trees/NineNum8.cfm.
- Containerized/burlapped stock (not recommended): much more expensive and you will not be able to plant enough to fill much space. The advantage of these is that they are tall enough so that overcrowding/shading by nettles will not be a problem.

Species to plant: Plant the following species in the approximate ratios:

Green ash: 25% Silver maple: 25% Hackberry: 10% Basswood: 20% Cottonwood: 10% Bur oak: 10%

Add bur oak to the list for higher, sandy areas of floodplain terrace such as in the vicinity of the pine and spruce plantations. It naturally occurs in some floodplains.

8. Forest Reconstruction on the Shepard Road Bluff Slope

Goal: Reconstruct native forest cover on the engineered slope along the northeast side of Crosby Lake (inventory polygon 92). This will eliminate large gaps that are prone to heavy buckthorn invasion and increase the amount of the park's cover of oaks, which are an important food source for many wildlife species. This would make an excellent event for volunteers.

Timing	Activity
Year 1	Create large, open gaps between strips of existing trees by removing invasive
summer, fall,	trees and brush: black locust, Siberian elm, box elder, staghorn sumac, black
winter	raspberries, and amur maple (see appendix C for control methods for these
	species). You may also have to remove an occasional cottonwood. Cut wood
	can be left on the ground to decay. Remove excess slash and pile for later
	burning.
2 weeks before	Spray out old field grasses with Roundup in open areas that are to be planted.
planting	
Year 2, May or	Plant oaks into large open gaps. Plant seed or seedling following process
June	outlined in project #6. Plant mostly bur oak near the top of the slope. At and
	below mid slope, plant bur oak, white oak, northern pin oak and red oak.
	These trees need full sunlight to grow. Water the trees well at planting time.
	Put tree mats around the bases of the tree seedlings to reduce competition.
Year 2, 2-3	Water well 2-3 weeks after planting
weeks later	
Fall year 1, and	If the terminal buds of the planted trees can be reached by deer, then put some
possibly fall	protection on the buds to protect them from winter browsing. Bud caps are
year 2	commercially available.

Comments:

Tree seeds and seedlings are most economical and best choices for local genetic ecotypes. Other options include planting bare root trees in early spring or containerized trees. See the discussion for floodplain forest restoration (project #7) for a discussion of these different options.

9. Parking Lot Prairie Management and Enhancement

Goal: Control and remove the exotic species that currently dominate the plantings. Add additional native prairie species to enhance the diversity and visual appeal of the planting.

Where: Polygons: 135 (1.7 acres) & 136 (2.9 acres)

Recommended Procedure:

Timing	Activity
Before mowing	Identify and mark with stakes small concentrations or "nodes" of planted
	species you wish to keep. Leave out areas of scattered plants within heavy
	exotic grass cover.
Late June	Cut reed canary grass plants with a brush saw fitted with a grass blade as the
	plants begin to form flowering stems
Year 1 August	Mow all of the area including the marked nodes, removing the clippings. You
	will have to remove and replace the stakes during the mowing
Year 1 Sept.	After 1 month, spray all the mowed areas outside nodes with Roundup. The
	intent is to kill regrowing exotics, particularly Canada thistle, quack grass and
	reed canary grass. Spot spray individual weeds like Canada thistle that are in
	the nodes.
Year 2 May	After spring green up by early season grasses: spray the whole area with
	Roundup.
Year 2 Sept.	Till all of the ground outside of the nodes on the level ground. On side slopes
	don't till in order to avoid erosion and soil washing off into the surrounding
	areas.
Year 2 Oct.	Prior to seeding the site, till the ground again on level ground.
Year 2 Oct.	Seed all of the tilled areas in mid to late October. We recommend drilling
	prairie grass on the level upland then following by broadcasting forb seed on
	the ground surface. Use a no-till drill to seed the slopes with prairie grasses.
Year 3, 4	Maintenance: monitor for weeds; mow above seedlings to set back weeds if
	necessary; spot spray if necessary for exotic grasses and Canada thistle
Year 5 May	Early spring controlled burn: time it to set back early season exotic grasses.

Comments:

A major problem for this project will be to remove the extensive cover of Kentucky bluegrass, quack grass, reed canary grass and Canada thistle in this site. Quack grass, Canada thistle and reed canary grass are particularly difficult to eliminate. For these reasons, we recommend a whole year of treatments to eliminate weeds in preparation for replanting.

Seeding Rates: Please seed at a high density of at least 60 seeds per square foot so as to minimize unoccupied space that can be colonized by weeds.

A traditional seeding would be a 50:50 ratio of grass to forb seeds. Recent studies of prairie restorations have found that this ratio results in over-dominance by grasses after a period of several years. Grasses are invigorated by controlled burning and easily crowd out many forbs.

Instead, consider a lower proportion of grass seed, such as a ratio of 25:75 grass to forb seeds (by number, not weight).

A list of recommended plant species to plant is given in the list for mesic prairie in Appendix B. This list identifies a subset of species that are appropriate for planting in the shallow, wet depressions within this site. We recommend planting a high diversity of prairie forb species.

10. Terrace Savanna Reconstruction

Goal: recreate native savanna in brome-dominated old field areas above the bluffs in order to enhance the aesthetic appeal of the park and buffer the bluff woods with native species.

Where: old fields:

- Polygon 147 (0.8 acres);
- Polygon 143 (0.2 acres);
- Polygon 146 (0.4 acres);
- Polygon 141 (0.2 acres);

Recommended Procedure for seeding:

Timing	Activity
Year 1, Late	Mow the site
Fall	
Year 2, Spring	Spray out the area with roundup [alternative: cover with heavy black plastic
when new	or mulch for an entire growing season – a problem with the method is
growth is 10-	stormwater runoff]
12" tall	
10 days later	Cultivate or rototill the site if possible.
2-3 weeks later	Monitor for regrowth. Spot spray re-growing plants when they reach 10-
	12"
1 week later	Seed with mesic prairie species – refer to list of recommended species and
	planting density below
first 3 years	Monitor for weed growth. Mow at height of approx 1 foot if weed growth
	exceeds Mow before invasive species and weeds are able to set seed
Spring 3 years	Controlled burn to set back early season exotic grasses and invigorate
after planting	planted species
at least 3 years	Plant bur oak trees – spaced at least 30-40 feet apart
later	
following years	Maintenance: controlled burn every 3-5 years. An alternative would be to
	mow the planting in late fall after seed has shattered (mid to late October)
	and remove the cuttings.

Timing	Activity
Year 1, Late	Mow the site
Fall	
Year 2, Spring when new growth is 10- 12" tall	Spray out the area with roundup [alternative: cover with heavy black plastic or mulch for an entire growing season]
Before planting	Cover the site with 2-4 inches of wood chip mulch
Year 2, June	Plant plugs of prairie plants. Plant at a high density so as to minimize space for weed invasion: 3 plants per square foot if possible. Water plants well
Year 2, 2-3 weeks later	Re-water plants
Year 2, rest of season	Monitor for weed invasion. Spot spray specific weeds if necessary.
at least 3 years later	Plant bur oak trees – spaced at least 30-40 feet apart
following years	Maintenance: controlled burn every 3-5 years. An alternative would be to mow the planting in late fall after seed has shattered (mid to late October) and remove the cuttings.

Recommended Procedure for planting plugs or containerized seedlings:

Comments:

Seed the area (or plant seedlings) with mesic prairie species. See the list for mesic prairie in Appendix B for species recommended for planting. Plant at a high density in order to minimize space for exotics to invade. Seedling density = 3 per square foot; seed density = at least 60 seeds per square foot.

Planting plugs or small pot seedlings would make an excellent volunteer event.

Maintenance: in seeded sites, monitor and control exotics by mowing with the mower set so that it is higher than the planted seedlings (generally 1 foot above the ground surface). Mow areas of thistles or other undesirable species 2-3 times per year for 3 years.

3 years later, burn the site in early spring. An early spring burn will set back exotic, cool season grasses that have persisted or reinvaded the site. It will also invigorate the native grasses. Any burn would have to be done with a strong wind out of the north to direct smoke away from Shepard Road.

Mowing is a viable alternative to burning but does not have the benefit of setting back early season grasses gained by early spring burning. Mowing should be done late in October and clippings should be removed.

Re-introduction of oaks: add scattered, widely spaced bur oaks several years later, as they will get in the way of mowing or burning in the early stages of the planting.

References

Baughman, M.J., R.D. Jacobs. 1992. A Woodland Owner's Guide to Oak Management. Department of Forest Resources, University of Minnesota. Available on-line at the U of M Extension website: <u>http://www.extension.umn.edu/distribution/naturalresources/DD5938.html</u>.

Blacklock, L. 1970. Hidden Falls – Crosby Lake, A Naturalist's Evaluation. Report to St. Paul Division of Parks and Recreation. A 40 page description and recommendations for protection of the area.

Cleveland, M. 2004. Mark is a Natural Resource Specialist for MNDNR Parks. E-mailed comments on garlic mustard control.

City of St. Paul. 1990. Crosby Farm Park Natural Resource Inventory. Division of Parks and Recreation.

Dunevitz, H., C. Lane. 2004. Species Lists for Terrestrial and Palustrine Native Plant Communities in East-Central Minnesota, A joint project of the Minnesota Department of Natural Resources, Ecological Strategies LLC, and Great River Greening. These lists, with accompanying text, are available under the heading "East-Central Minnesota Species Lists" from the website for Great River Greening: <u>www.greatrivergreening.org</u>.

Gaynor, V. 2004. Personal Communication. Ginny is the Open Space Naturalist for the City of Maplewood.

Gleason, H, Cronquist, A. 1992. Manual of Vascular Plants of Northeastern United States and Adjacent Canada, Second Edition. New York Botanical Garden, N.Y.

Kilde, R. 2000. Going Native: A Prairie Restoration Handbook for Minnesota Landowners. Minnesota Department of Natural Resources, Scientific and Natural Areas Program, St. Paul, MN.

Kindscher, K., Fraser, A. 2000. Planting forbs first provides greater species diversity in tallgrasss prairie restorations (Kansas) [abstract]. Ecological Restoration 18(20): 115.

Marschner, F.J. 1974. The original vegetation of Minnesota. Map compiled from U.S. General Land Office survey notes. U.S. Forest service, North Central Forest Experiment Station, St. Paul.

MCBS. 1994. Natural Communities and Rare Species of Anoka and Ramsey Counties, Minnesota [map]. Minnesota County Biological Survey Map Series No. 7, Minnesota Department of Natural Resources.

MNDNR. 2003. Direct Seeding of Native Hardwood Trees: An Innovative Approach to Hardwood Regeneration. A 4 page brochure from the MN Department of Natural Resources Division of Forestry.

Martin, J., C. Lorimer. 1996. How to Manage Red Pines. University of Wisconsin Department of forest Ecology and Management, UW Extension Forestry Notes Publication No. 82. Available on-line at the U of W Extension website: <u>http://forest.wisc.edu/extension/publications/82.pdf</u>.

Meyer, G.N., 1985, Quaternary Geologic Map of the Minneapolis – St. Paul Urban Area, Minnesota: Minnesota Geological Survey Miscellaneous Map Series, Map M-54, scale 1:48,000.

Meyer, G.N., and Swanson, L. (eds.), 1992, Geologic atlas of Ramsey County, Minnesota: Minnesota Geological Survey County Atlas Series, Atlas C-7, 7 plates, scale 1:48,000.

MNDNR. 2004. Minnesota Land Cover Classification System User Manual. Version 5.3. Minnesota Department of Natural Resources, Central Region.

Mossler, J.H., and Tipping, R.G., 2000, Bedrock geology and structure of the seven county Twin Cities Metropolitan Area, Minnesota: Minnesota Geological Survey Miscellaneous Map Series, Map M-104, as electronic data.

Noble, M.G. 1979. The origins of *Populus deltoides* and *Salix interior* zones on point bars along the Minnesota River. American Midland Naturalist 102 (1): 59-67.

Olson, A. Personal Communication, 2004. Al is the DNR Area Forester for much of the Twin Cities Metropolitan area and based in Eden Prairie. He may be reached at <u>alan.olson@dnr.state.mn.us</u>.

Ownbey, G., Morley, T. 1991. Vascular Plants of Minnesota: A Checklist and Atlas. University of Minnesota Press, Minneapolis.

Patterson, C.J. 1992. Surficial Geology of Ramsey County. Minnesota Geological Survey, County Atlas Series, Atlas C-7, Plate 3, University of Minnesota.

Peterson, R. 2004. Personal Communication. Dick is the Area Forester, based in Faribault, and also the Forest Legacy Program Coordinator. He can be reached at <u>richard.peterson@dnr.state.mn.us</u>.

Ryan, M. 1978. Crosby – Hidden Falls Regional Park Environmental Assessment. Ramsey County Parks and Open Space.

Sauer, LJ. 1998. The Once and Future Forest; a Guide to Forest Restoration Strategies. Island Press, Washington D.C., 381p.

Schottler, S. 2004. Personal communication. At the St. Croix Watershed Research Station, Shawn has been perfecting techniques for prairie plantings with high native species diversity that are closer to the native structure and function of native prairies than many traditional prairie "restorations".

Shaw, D., C. Fernandez, C. Shybak, R. Holdorf. 2004. Crosby Park Bluff Trail Project: Design Strategies for an Ecologically Sustainable Bluff Trail. Report by Great River Greening to the City of St. Paul.

Skinner, L. 2003. Personal Communication. Luke is coordinator of the exotic plant biological control program for the DNR. He may be contacted at <u>luke.skinner@dnr.state.mn.us</u>.

Smith, W. 2004. Personal Communication. Welby is the botanist for the Minnesota Natural Heritage Program (MNDNR) and has nearly completed a definitive book on the trees and shrubs of Minnesota. He may be contacted at <u>welby.smith@dnr.state.mn.us</u>.

MNRRA. 2004. Mississippi National River and Recreation Area: website description of Crosby Park: <u>http://www.nps.gov/miss/maps/model/crosby.html/</u>

Vinar, K.R. 1977. Soil Survey of Washington and Ramsey Counties, Minnesota. Published by the Soil Conservation Service, U.S. Department of Agriculture, in cooperation with the Minnesota Agricultural Experiment Station.

KEY:

Lifeform: c climber, f forb, g graminoid, s shrub, t tree

Exotic: Exotic Species (includes some invasive native spp. not native to Minnesota)

EM: Emergent Marshes and Wet Meadows

FF: Floodplain Forests (terraces and channels)

BA: Black Ash Seepage Swamps

MH: Mesic Oak and Lowland Hardwood Forests

BS: Dry-Mesic Oak Forest on Bluff Slopes

PR: Prairie Planting

OF: Old Fields and Disturbed Places (includes brome- dominated areas above limestone cliffs)

Common name	Scientific Name	Lifeform	Exotic	EM	FF	BA	MH	BS	PR	OF
amur maple	Acer ginnala	t	х							х
boxelder	Acer negundo	t			х	х	х	х		
red maple	Acer rubrum	t					х			х
silver maple	Acer saccharinum	t			х	х	х			
sugar maple	Acer saccharum	t					х			
yarrow	Achillea millefolium	f							Х	х
sweet flag	Acorus calamus	g		х						
red baneberry	Actaea rubra	f			х					
common agrimony	Agrimonia gryposepala	f			х		х	х		
quack grass	Agropyron repens	g	х		х				х	х
redtop	Agrostis stolonifera	g	х				х		х	х
water plantain	Alisma subcordatum	f		х						
garlic mustard	Alliara petiolata	f	х		х	х	х	х		
wild leek	Allium tricoccum	f					х			
common ragweed	Ambrosia artemesiifolia									
giant ragweed	Ambrosia trifida	f							х	х
false indigo	Amorpha fruticosa	S		х						
hog peanuts	Amphicarpea bracteata	f			х		х	х		
big bluestem	Andropogon gerardii	g							х	х
Canada anemone	Anemone canadensis	f		х	х					
hemp dogbane	Apocynum cannabinum	f						х		х
columbine	Aquilegia canadensis	f					Х	Х		
burdock	Arctium minus	f	х		Х	х	Х	Х	Х	х
jack in the pulpit	Arisaema triphyllum	f			Х		Х	Х		
absinthe wormwood	Artemisia absinthium	f	х							х
biennial wormwood	Artemisia biennis	f			Х			Х		
wild ginger	Asarum canadense	f					х			
marsh milkweed	Asclepias incarnata	f		х						
common milkweed	Asclepias syriaca	f			х				х	х
butterfly weed	Asclepias tuberosa	f								х
whorled milkweed	Asclepias verticillata	f								х
heart-leaved aster	Aster cordifolius	f						х		
heath aster	Aster ericoides	f								Х
smooth aster	Aster laevis	f						х		х
ontario aster	Aster ontarionis	f			х		х			
hoary alyssum	Berteroa incana	f	х		х					х
white birch	Betula papyrifera	t			х					
beggar ticks	Bidens	f			х					
false nettle	Boehmeria cylindrica	f			х					Γ
smooth brome	Bromus inermis	g	х			1		х	х	х
woodland brome	Bromus latiglumis	g						х		Ι

Appendix A:
Upland and Wetland Plant Species of Crosby Park
Great River Greening, 2004

Common name	Scientific Name	Lifeform	Exotic	EM	FF	BA	MH	BS	PR	OF
bluejoint	Calamagrostis canadensis	g		х						
marsh marigold	Caltha palustris	f				х				
american bell flower	Campanula americana	f			х		Х	Х		
harebell	Campanula rotundifolia	f						Х		
hemp	Cannabis sativa	f	х		х					
five parted toothwort	Cardamine concatenata	f					х	х		
pennsylvania bitter cress	Cardamine pensylvanica	f		х	х		х			
musk thistle	Carduus nutans	f	х		х					
ambiguous sedge	Carex amphibola	g			х					
water sedge	Carex aquatilis	g		х						
woodland sedge	Carex blanda	g			х		х	х		
	Carex brevior	g								х
	Carex comosa	g		х						
riverbank sedge	Carex emoryii	g		1	х		х			
,	Carex granularis	g		1			х			
bottlebrush sedge	Carex hystricina	g		1			х			
lake sedge	Carex lacustris	g		х						
pennsylvania sedge	Carex pensylvanica	g						х		
? Several	Carex cf. tenera	g		х						
sprengel's sedge	Carex sprengelii	g					х	х		
awl-fruited sedge	Carex stipata	g		х						
tussock sedge	Carex stricta	g		х						
beaked sedge	Carex utriculata	g		х						
catalpa	Catalpa speciosa	t	х		х					
blue cohosh	Caulophyllum thalictroides	f					х			
hackberry	Celtis occidentalis	t			х		х	х		
sand bur	Cenchrus longispinus	g			х					х
spotted knapweed	Centaurea maculosa	f	х							x
celandine	Chelidonium majus	f	x		х					
turtlehead	Chelone glabra	f		х						
lamb's quarters	Chenopodium album	f			х					
bulbose water hemlock	Cicuta bulbifera	f		х						
enchanter's nightshade	Circaea lutiana	f					х	х		
canada thistle	Cirsium arvense	f	х		х				х	х
thistle	Cirsium discolor	f	x		x					x
virgin's bower	Clematis virginica	с						х		
bindweed	Convolvulus arvensis	c					х			
horseweed	Conyza candensis	f	x		х					х
alternate-leaved dogwood	Cornus alternifolia	S					х			
gray dogwood	Cornus foemina	S						х		
red osier dogwood	Cornus sericea	s		х			х			
crown vetch	Coronilla varia	f	х							х
american hazelnut	Corylus americana	S						х		
honewort	Cryptotaenia canadensis	f			х		х			
dodder	Cuscuta spp	f			x					
nutsedge	Cyperus sp.	g								
orchard grass	Dactylus glomerata	g	х					х		х
dutchman's britches	Dicentra cucullaria	f				+	х	1		1
wild yam	Dioscorea villosa	c	1			1	x			
barnyard grass	Echinochloa muricata	g	1	х		+	ľ.	1		1
wild cucumber	Echinocystis lobata	c	1	x X		1	-	-		-
russian olive	Eleagnus angustifolia	t	х	^		1	-	-		х
needle-like spike-rush	Eleocharis acicularis	g	^	х		+				^
needie-like snike-rijsn										1

Common name	Scientific Name	Lifeform	Exotic	EM	FF	BA	MH	BS	PR	OF
canada wild rye	Elymus canadensis	g								х
minnesota wild rye	Elymus diversiglumis	g						Х		
streambank wild rye	Elymus riparius	g			х					
virginia wild rye	Elymus virginica	g			х			Х		
marsh horsetail	Equisetum fluviatile	f		х						
horsetail	Equisetum hyemale	f			х					
philadelphia fleabane	Erigeron philadelphicus	f			х				х	
daisy fleabane	Erigeron strigosus	f								Х
white trout lily	Erythronium album	f					Х	Х		
wahoo	Euonymus atropurpureus	S						Х		
spotted joe pye weed	Eupatorium maculatum	f		Х						
boneset	Eupatorium perfoliatum	f		х						
purple node joe pye weed	Eupatorium purpureum	f						х		
white snakeroot	Eupatorium rugosum	f			х		х	х		
leafy spurge	Euphorbia esula	f	х					х		х
nodding fescue	Festuca subverticillata	g						х		
black ash	Fraxinus nigra	t				х				
green ash	Fraxinus pennsylvanica	t			х	х	х	х		1
cleavers	Galium aparine	f			х		х			
sweet scented bedstraw	Galium triflorum	f					х	х		
wild geranium	Geranium maculatum	f					х			
white avens	Geum canadense	f			х		х			
creeping charlie	Glechoma hederacea	f	х		х		х	х		
giant manna grass	Glyceria grandis	g		х						
fowl manna grass	Glyceria striata	g				х				
kentucky coffee tree	Gymnocladus dioica	t					х			
common sneezeweed	Helenium autumnale	f		х						
woodland sunflower	Helianthus strumosus	f					х	х		
jerusalem artichoke	Helianthus tuberosus	f						х		х
ox-eye	Heliopsis helianthoides	f						х	х	1
day lily	Hemerocallis fulva	f	х					х	1	1
cow parsnip	Heracleum lanatum	f			х			1	1	1
dame's rocket	Hesperis matronalis	f	х					х	1	х
alum root	Heuchera richardsonii	f					х	х	1	1
virgina waterleaf	Hydrophyllum virginianum	f					x			<u> </u>
spotted touch-me-not	Impatiens capensis	f		х	х	х				<u> </u>
pale touch-me-not	Impatiens pallida	f			х		х	х	1	1
southern blue flag	Iris virginica	f		х				1	1	1
false meadow rue	Isopyrum biternatum	f					х	1	1	1
butternut	Juglans cinerea	t					x			<u> </u>
black walnut	Juglans nigra	t					х	1	1	1
?	Juncus spp	g		х				1	1	1
rush	Juncus tenuis	g		x						<u> </u>
eastern red cedar	Juniperus virginiana	t						х		х
false boneset	Kuhnia eupatorioides	f								x
wild lettuce	Lactuca spp	f			х			x	1	X
wood nettle	Laportea canadensis	f	<u> </u>		x	1	х	f	1	+
rice cut grass	Leersia oryzoides	g	<u> </u>	х	<u> </u>	1	ľ	1	1	1
white grass	Leersia virginica	g	<u> </u>	Â	х		х	1	-	+
motherwort	Leonurus cardiaca	f			^ X	+	x			+
butter and eggs	Linaria canadensis	f	х		^	-	Â			х
tatarian honeysuckle	Lonicera tartarica	S	^ X		х	-	х	х		Ê
		3			<u> </u>	-	<u>^</u>	^		x
bird's foot trefoil	Lotus corniculatus	t	х							X

Common name	Scientific Name	Lifeform	Exotic	EM	FF	BA	MH	BS	PR	OF
common water horehound	Lycopus asper	f		х	1	1		1		1
fringed loosestrife	Lysimachia ciliata	f				х				
tufted loosestrife	Lysimachia thyrsiflora	f		х						
purple loosestrife	Lythrum salicaria	f	х	х						
crabapple	Malus sp.	t	х		х					
chamomile	Matricaria spp.	f			х					х
black medic	Medicago lupulina	f	х							х
alfalfa	Medicago sativa	f	х					х	х	х
white sweet clover	Melilotus alba	f	х						х	х
moonseed	Menispermum canadense	С			х		х			
wild mint	Mentha arvensis	f			х					
monkey flower	Mimulus ringens	f			х					
bergamot	Monarda fistulosa	f						х	х	х
white mulberry	Morus alba	t	х		х					
swamp satin grass	Muhlenbergia frondosa	g		х						
marsh muhly grass	Muhlenbergia glomerata	g		х						
racemose muhly	Muhlenbergia racemosa	g						х		
?	Mustard (? fh 037)	f				х				
forget-me-not	Myosotis scorpioides	f	х		х	х	х			1
catnip	Nepeta cataria	f	х							х
common evening primrose	Oenothera biennis	f								х
sensitive fern	Onoclea sensibilis	f			х		х			
sweet cicely	Osmorhiza claytoniana	f					х	х		
long-styled sweet cicely	Osmorhiza longistylis	f					х			
ironwood	Ostrya virginiana	t					х	х		
wood sorrel	Oxalis spp	f			х			х		
scribner's panicum	Panicum oligosanthes	g								х
switchgrass	Panicum virgatum	g								х
virginia creeper	Parthenocissus inserta	c			х	х	х	х		
woodbine	Parthenocissus quinquifolius	с			х					
parsnip	Pastinaca sativa	f	х					х		х
reed canary grass	Phalaris arundinacea	g	х	х	х	х	х		х	
timothy	Phleum pratense	g	х						х	х
blue phlox	Phlox divaricata	f			1	1	х			1
reed grass	Phragmites australis	g		х	1	1				1
lopseed	Phryma leptostachya	f					х	х		
obedient plant	Physostegia virginiana	f			х					
white spruce	Picea alba	t			х	1				1
clearweed	Pilea spp	f			х					
red pine	Pinus resinosa	t			х	1				1
white pine	Pinus strobus	t			х	1				1
common plantain	Plantago major	f	х	х	х	1		х	х	х
canada bluegrass	Poa compressa	g			1	1		х		х
fowl meadow grass	Poa palustris	g		х						
kentucky bluegrass	Poa pratensis	g							х	х
solomon's seal	Polygonatum biflorum	f					х	х		
water smartweed	Polygonum amphibium	f	İ	х	İ –	t	1	t	1	†
black bindweed	Polygonum convulus	f	İ		х	t	1	t	1	†
dotted smartweed	Polygonum punctatum	f	İ	х	İ –	t	1	t	1	†
?	Polygonum spp	f		x		1	1	1	1	<u>† </u>
?	Polygonum spp (fh 038)	f		x		1	1	1	1	†
?	Polygonum spp (hr 666)	f		x		1	1	1	1	†
white poplar	Populus alba	t	x	<u> </u>	х	<u> </u>	1	x		†
cottonwood	Populus deltoides	t			x	+	х	x	1	+

Common name	Scientific Name	Lifeform	Exotic	EM	FF	BA	MH	BS	PR	OF
big tooth aspen	Populus grandidentata	t					х			
quaking aspen	Populus tremuloides	t						х		
black cherry	Prunus serotina	t						х		
chokecherry	Prunus virginiana	S			х		х	х		
white oak	Quercus alba	t						х		
northern pin oak	Quercus ellipsoidalis	t						х		
bur oak	Quercus macrocarpa	t						х		
red oak	Quercus rubra	t						х		
red - pin oak hybrid	Quercus rubra x ellipsoidalis	t						х		
small-flowered buttercup	Ranunculus arbortivus	f			х		х	х		
cursed crowfoot	Ranunculus sceleratus	f	х	х						
common buckthorn	Rhamnus cathartica	S	х		х	х	х	х		х
smooth sumac	Rhus glabra	S			1			х		х
staghorn sumac	Rhus typhina	S								х
wild black current	Ribes americana	S				х				
prickly gooseberry	Ribes cynosbati	S			х		х	х		
missouri gooseberry	Ribes missouriense	S			х		х	х		
black locust	Robinia pseudoacacia	t	х					х		х
water-cress	Rorrippa nasturtium-aquaticum	f	х	х						1
common yellow-cress	Rorrippa palustris	f		х						
prairie rose	Rosa arkansana	S								х
red raspberry	Rubus idaeus	S					х	х		
black raspberry	Rubus occidentalis	S						х		х
black eyed susan	Rudbeckia hirta	f								х
golden-glow	Rudbeckia laciniata	f			х		х			1
curly dock	Rumex crispus	f	х	х					х	
golden dock	Rumex maritimus	f	х	х						1
great water dock	Rumex orbiculatus	f		х						1
broad-leaved arrowhead	Sagittaria latifolia	f		х						1
sand bar willow	Salix exigua	s		х						1
slender willow	Salix gracilis	s		х						
hybrid black willow	Salix x rubra	t	х	х	х		х			
common elder	Sambucus canadensis	S			х	х	х			1
red-berried elder	Sambucus pubens	s					х	х		1
bloodroot	Sanguinaria canadensis	f					х	х		1
black snakeroot	Sanicula marilandica	f					х	х		1
little bluestem	Schizachyrium scoparium	a						х		х
black bulrush	Scirpus atrovirens	g		х					1	1
river bulrush	Scirpus fluviatile	g		x						
soft stem bulrush	Scirpus validus	g		x						
figwort	Scrophularia lanceolata	f			х				х	
mad dog skullcap	Scutellaria lateriflora	f			x					
ragwort	Senecio spp	f		х	~					
bur-cucumber	Sicyos angulatus	C			х					
bladder campion	Silene cserei	f	x		x					
white campion	Silene latifolia	f	x		~					x
cup plant	Silphium perfoliatum	f				1	х			ľ.
racemose false solomon's seal	Smilacina racemosa	f				1	x	х		1
stellate false solomon's seal	Smilacina stellata	f		х	х	1		x		1
carrionflower	Smilax herbacea	f		<u> </u>		1	х	<u> </u>		1
bristly greenbriar	Smilax hispida	f			х	+	Â			1
bittersweet	Solanum dulcamara	f	х	х	x	+	х			1
canada goldenrod	Solidago canadensis	f	^	^	^	+	^	х		х
		11						· ^	1	1^

Common name	Scientific Name	Lifeform	Exotic	EM	FF	BA	MH	BS	PR	OF
giant goldenrod	Solidago gigantea	f			х				Х	
stiff goldenrod	Solidago rigida	f								х
elm-leaved goldenrod	Solidago ulmifolia	f			х		х	Х		
sow thistle	Sonchus uliginosus	f	х	Х						
indian grass	Sorghastrum nutans	g							Х	
giant bur-reed	Sparganium eurycarpum	g		Х						
bladdernut	Staphylea trifolia	S					х			
giant chickweed	Stellaria aquatica	f	х	х						
snowberry	Symphoricarpos albus	S						х		х
skunk cabbage	Symplocarpus foetidus	f				х				
lilac	Syringia sp.	t	х					Х		
dandilion	Taraxacum officinale	f	х		х					
germander	Teucrium canadense	f			х					
tall meadow rue	Thalictrum dasycarpum	f						Х	Х	
meadow rue	Thalictrum dioicum	f			х		х			
marsh fern	Thelypteris palustris	f		Х						
basswood	Tilia americana	t		х			х	х		
poison ivy	Toxicodendron radicans	S			х			Х		
spiderwort	Tradescantia spp	f							Х	
red clover	Trifolium repens	f	х						Х	
narrow leaf cattail	Typha angustifolia	g	х	Х						
broad-leaved cattail	Typha latifolia	g		х						
american elm	Ulmus americana	t			Х		Х			
siberian elm	Ulmus pumila	t	х	Х				Х		х
slippery elm	Ulmus rubra	t					Х			
common nettle	Urtica dioica	f		Х	Х					
large flowered bellwort	Uvularia grandiflora	f					х			
mullein	Verbascum thapsus	f	х							х
vervain	Verbena hastata	f								х
ironweed	Vernonia faciculata	f								х
water speedwell	Veronica anagallis-aquatica	f	х	х						
culver's root	Veronicastrum virginicum	f						Х		
canada violet	Viola canadensis	f			х		х			
tall yellow violet	Viola pubescens	f					х			
common blue violet	Viola sororia	f					х			
river grape	Vitis riparia	С			х		х	х		х
cocklebur	Xanthium strumarium	f			х					х
prickly ash	Zanthoxylum americanum	S				1		х		х
wild rice	Zizania palustris	g		х						
golden alexanders	Zizia aurea	f		1					х	T

Appendix B: Species Lists for Restoration of Native Plant Communities at Crosby Park

The descriptions and lists given here are from Dunevitz and Lane (2004) and were edited by the author of this report to more specifically fit the geographic location and conditions at Crosby Farm Park. The original lists and accompanying text may be viewed in the Great River Greening website (www.greatrivergreening.org) under the heading "East-Central Minnesota Species Lists."

For the purpose of analysis, species too taxonomically similar to confidently separate were lumped into species complexes which are abbreviated according the following table (from Dunevitz and Lane 2004):

Complex name	Species included in complex
Agrimonia cmx	A. gryposepala, striata
Amelanchier cmx	Species with shrub forms: A. laevis, interior, humilis, arborea
Crataegus cmx	C. punctata, macracantha, succulenta, calpodendron
<i>Epilobium</i> cm1	E. coloratum, glandulosa
<i>Epilobium</i> cm2	E. leptophyllum, palustre, strictum
<i>Hackelia</i> cmx	<u>H. deflexa, virginiana</u>
Impatiens cmx	I. capensis, pallida
<i>Nymphaea</i> cmx	N. odorata and tuberosa
Oxalis cmx	O. acetosella, stricta, dillenii
Parthenocissus cmx	P. quinquefolia, vitacea
Pilea cmx	<u>P. fontana, pumila</u>
Rosa cmx	R. acicularis, blanda
Rubus cm1	Tall blackberries: <i>R. allegheniensis</i> and similar species
Rubus cm2	Trailing blackberries: <i>R. flagellaris</i> and similar species
<i>Senecio</i> cmx	S. aureus, pseudaureus
Symphoricarpos cmx	S. albus, occidentalis
Smilax cmx	
Viola cm1	Herbaceous species: S. ecirrata, herbacea, illinoensis
	Stemless blue violets: V. cucullata, missouriensis, nephrophylla,
Viola cm2	nova-angliae, pratincola, sororia
Viola cm3	Small white violets: V. incognita, macloskeyi
Viola cm4	Small blue violets with cauline leaves: V. adunca, conspersa,
Zigadenus cmx	labradorica
	Large violets with cauline leaves: V. canadensis, pubescens
	Z. elegans, glaucus

Species Lists for Restoration SOUTHERN MESIC PRAIRIE									
(modified from Dunevitz and Lane 2004)									
Conus	Species	Common Name	* = spp recommended for	* - ann reasonra de l					
Genus	planting in parking lot prairie; w= plant only in wet spots; dnp = do not plant		* = spp recommended for planting in terrace oak savanna reconstruction; dnp = do not plant						
Understory Trees									
Acer	negundo	Box elder	dnp	dnp					
Juniperus	virginiana	Red cedar	dnp	dnp					
Populus	tremuloides	Quaking aspen	dnp	dnp					
Quercus	macrocarpa	Bur oak		*					
Quercus	ellipsoidalis	Northern pin oak							
Tilia	americana	Basswood	dnp	dnp					
Ulmus	rubra	Slippery elm	dnp	dnp					
Shrubs									
Cornus	racemosa	Gray dogwood							
Cornus	sericea	Red-osier dogwood							
Corylus	americana	American hazelnut		*					
Prunus	americana	Wild plum							
Prunus	virginiana	Chokecherry							
Prunus	pumila	Sand cherry							
Rhus	glabra	Smooth sumac	dnp	dnp					
Rhus	typhina	Staghorn sumac	dnp	dnp					
Rosa	arkansana	Prairie rose		*					
Rosa	cmx.	Smooth wild rose							
Salix	humilis	Prairie willow							
Spiraea	alba	Meadowsweet	*w						
Symphoricarpos	cmx.	Snowberry							
Low Shrubs		Showeny							
Amorpha	canescens	Lead-plant	*	*					
Amorpha	nana	Fragrant false indigo	*						
Artemisia	frigida	Prairie sagewort							
Rubus	occidentalis	Black raspberry	dnp	dnp					
Rubus	idaeus	Red raspberry	dnp	dnp					
Toxicodendron	rydbergii	Poison ivy	dnp	dnp					
	Tyubergu	i oison ivy	unp	anp					
Vines		V ⁷ ::-:-	daa	daa					
Parthenocissus	cmx.	Virginia creeper	dnp	dnp					
Clematis Vicio	virginiana	Virgin's bower	dnp	dnp					
Vitis	riparia	Wild grape	dnp	dnp					
Forbs	:11 - C - 1:	Nama and							
Achillea	millefolium	Yarrow		*					
Allium	stellatum	Prairie wild onion							
Allium	canadense	Wild garlic	daa	dan					
Ambrosia	artemisiifolia	Common ragweed	dnp	dnp					
Ambrosia	psilostachya	Western ragweed	dnp	dnp *					
Anemone	cylindrica	Long-headed thimbleweed							
Anemone	virginiana	Virginia thimbleweed							
Anemone	canadensis	Canada anemone	*w						
	spp.	Pussytoes							
Antennaria				*					
Antennaria Apocynum	androsaemifolium	Spreading dogbane							
Antennaria Apocynum Apocynum	androsaemifolium sibiricum	Clasping dogbane							
Antennaria Apocynum Apocynum Artemisia	androsaemifolium sibiricum ludoviciana	Clasping dogbane Western mugwort							
Antennaria Apocynum Apocynum Artemisia Artemisia	androsaemifolium sibiricum ludoviciana dracunculus	Clasping dogbane Western mugwort Estragon	dnp	dnp					
Antennaria Apocynum Apocynum Artemisia Artemisia Artemisia	androsaemifolium sibiricum ludoviciana dracunculus campestris	Clasping dogbane Western mugwort Estragon Tall wormwood	dnp dnp	dnp					
Antennaria Apocynum Apocynum Artemisia Artemisia Artemisia Asclepias	androsaemifolium sibiricum ludoviciana dracunculus campestris tuberosa	Clasping dogbane Western mugwort Estragon Tall wormwood Butterfly-weed							
Antennaria Apocynum Apocynum Artemisia Artemisia Artemisia	androsaemifolium sibiricum ludoviciana dracunculus campestris	Clasping dogbane Western mugwort Estragon Tall wormwood		dnp					

Species Lists for Restoration SOUTHERN MESIC PRAIRIE									
(modified from Dunevitz and Lane 2004)									
Genus	Species	Common Name	* = spp recommended for planting in parking lot prairie; w= plant only in wet spots; dnp = do not plant	* = spp recommended for planting in terrace oak savanna reconstruction; dnp = do not plant					
Aster	oolentangiensis	Sky-blue aster	*	*					
Aster	ericoides	Heath aster	*	*					
Aster	lanceolatus	Panicled aster	*w						
Aster	novae-angliae	New England aster	*w						
Aster	laevis	Smooth aster	*	*					
Astragalus	agrestis	Field milk-vetch							
Astragalus	canadensis	Canada milk-vetch	*						
Campanula	rotundifolia	Harebell							
Chrysopsis	villosa	Prairie golden aster							
Cirsium	muticum	Swamp thistle							
Cirsium	flodmani	Prairie thistle							
Comandra	umbellata	Bastard toad-flax							
Conyza	canadensis	Horseweed	dnp	dnp					
Coreopsis	palmata	Stiff tickseed							
Cuscuta	spp.	Dodder							
Dalea	purpurea	Purple prairie-clover	*	*					
Dalea	candida	White prairie-clover		*					
Desmodium	canadense	Canadian tick-trefoil	*	*					
Erigeron	strigosus	Daisy fleabane		*					
Euphorbia	corollata	Flowering spurge							
Euthamia	graminifolia	Grass-leaved goldenrod							
Fragaria	virginiana	Common strawberry	*	*					
Galium	boreale	Northern bedstraw		*					
Galium	triflorum	Three-flowered bedstraw							
Gentiana	billingtonii	Closed gentian							
Geum	triflorum	Prairie smoke		*					
Glycyrrhiza	lepidota	Wild licorice	*						
Hedeoma	hispida	Mock pennyroyal							
Helenium	autumnale	Autumn sneezeweed	*w						
Helianthus	maximiliani	Maximilian's sunflower	*	*					
Helianthus	giganteus	Giant sunflower	*w						
Helianthus	pauciflorus	Stiff sunflower		*					
Heliopsis	helianthoides	Ox-eye	*	*					
Heuchera	richardsonii	Alum-root		*					
Hypoxis	hirsuta	Yellow star-grass							
Krigia	biflora	Two-flowered Cynthia							
Kuhnia	eupatorioides	False boneset		*					
Lactuca	spp.	Wild lettuce							
Lathyrus	palustris	Marsh vetchling							
Lathyrus Lathyrus	venosus	Veiny pea							
Lainyrus Lespedeza	capitata	Round-headed bush-clover	*	*					
Lespeaeza Liatris	aspera	Rough blazing star		*					
Liatris	ligulistylis	Northern plains blazing star	*						
Liatris	pycnostachya	Gayfeather	*w						
Lilium	philadelphicum	Wood lily	V						
Littum Lithospermum	canescens	Hoary puccoon		*					
Lithospermum Lithospermum	caroliniense	Hairy puccoon							
Litnospermum Lobelia		Rough-spiked Lobelia	*						
Lobella Mirabilis	spicata hirsuta	Hairy four-o'clock							
Mirabilis Monarda		Wild bergamot	*	*					
Monaraa Oenothera	fistulosa		*	*					
Genoinera	biennis	Common evening-primrose							

Species Lists for Restoration SOUTHERN MESIC PRAIRIE									
		(modified from Dunevitz and La	· · · · · · · · · · · · · · · · · · ·						
Genus	Species	Common Name	* = spp recommended for planting in parking lot prairie; w= plant only in wet spots; dnp = do not plant	* = spp recommended for planting in terrace oak savanna reconstruction; dnp = do not plant					
Oxalis	cmx.	Wood-sorrel							
Pedicularis	canadensis	Wood-betony							
Pediomelum	argophyllum	Silvery scurf-pea	*						
Phlox	pilosa	Prairie phlox	*						
Physalis	heterophylla	Clammy ground-cherry							
Physalis	virginiana	Ground-cherry							
Polygala	sanguinea	Purple milkwort							
Polygonatum	biflorum	Giant Solomon's-seal							
Potentilla	simplex	Old-field cinquefoil							
Potentilla	arguta	Tall cinquefoil	*	*					
Prenanthes	racemosa	Smooth rattlesnake-root	*	*					
Pycnanthemum	virginianum	Virginia mountain-mint	*W						
Ratibida	pinnata	Gray-headed coneflower	*	*					
Rudbeckia	hirta	Black-eyed Susan	*	*					
Scutellaria	leonardi	Leonard's skullcap							
Silphium	perfoliatum	Cup-plant	*w						
Sisyrinchium	campestre	Field blue-eyed grass							
Smilacina	stellata	Starry false Solomon's-seal		*					
Smilacina	racemosa	Racemose false Solomon's-seal							
Solidago	rigida	Stiff goldenrod	*	*					
Solidago	canadensis	Canada goldenrod	dnp	dnp					
Solidago	gigantea	Giant goldenrod	*W						
Solidago	nemoralis	Gray goldenrod		*					
Solidago	missouriensis	Missouri goldenrod							
Solidago	ptarmicoides	Upland white aster	*	*					
Solidago	speciosa	Showy goldenrod		*					
Stachys	palustris	Woundwort	*w						
Thalictrum	dasycarpum	Tall meadow-rue							
Tradescantia	bracteata	Bracted spiderwort		*					
Vernonia	fasciculata	Bunched ironweed	*W						
Veronicastrum	virginicum	Culver's root	*	*					
Vicia	americana	American vetch							
Viola	pedatifida	Prairie bird-foot violet							
Viola	pedata	Bird-foot violet							
Viola	cm4	Violet							
Viola	cm1	Violet		<u> </u>					
Zizia	aptera	Heart-leaved alexanders	*	*					
Zizia	aurea	Golden alexanders	*	*					
Grasses, Rushes									
Andropogon	gerardii	Big bluestem	*	*					
Bromus	kalmii	Kalm's brome		<u> </u>					
Carex	bicknellii	Bicknell's sedge							
Carex	muhlenbergii	Muhlenberg's sedge							
Carex	meadii	Mead's sedge							
Carex	tenera	Marsh-straw sedge	4						
Carex	scoparia	Pointed-broom sedge	*W						
Carex	siccata	Hay sedge							
Elymus	wiegandii	Canada wild rye		*					
Elymus	trachycaulus	Slender wheatgrass							

		Species Lists for Restoration SOUTHERN MESIC PR		
		(modified from Dunevitz and	Lane 2004)	
Genus	Species	Common Name	* = spp recommended for planting in parking lot prairie; w= plant only in wet spots; dnp = do not plant	* = spp recommended for planting in terrace oak savanna reconstruction; dnp = do not plant
Eragrostis	spectabilis	Purple lovegrass		
Juncus	greenei	Greene's rush		
Koeleria	pyramidata	June-grass		*
Muhlenbergia	mexicana	Mexican satin-grass		
Muhlenbergia	glomerata	Clustered muhly grass		
Muhlenbergia	frondosa	Swamp satin-grass		
Muhlenbergia	racemosa	Marsh muhly grass		
Panicum	oligosanthes	Few-flowered panic grass		
Panicum	leibergii	Leiberg's panic grass	*	*
Panicum	virgatum	Switchgrass	*w (not cultivar)	
Panicum	perlongum	Long-leaved panic grass	dnp	dnp
Panicum	commonsianum	White-haired panic grass	dnp	dnp
Panicum	capillare	Witch grass	dnp	dnp
Schizachyrium	scoparium	Little bluestem		*
Sorghastrum	nutans	Indian grass	*	*
Spartina	pectinata	Prairie cord-grass	*w	
Sporobolus	heterolepis	Prairie dropseed	*	*
Stipa	spartea	Porcupine-grass		*
Ferns and Fern	Allies			
Equisetum	laevigatum	Smooth scouring-rush		
Equisetum	hyemale	Tall scouring-rush	dnp	dnp
Equisetum	arvense	Field horsetail	dnp	dnp
Exotic Invasive S	Species - Do Not Plant			
Asparagus	officinalis	Asparagus	dnp	dnp
Bromus	inermis	Smooth brome	dnp	dnp
Cirsium	arvense	Canada thistle	dnp	dnp
Elytrigia	repens	Quack grass	dnp	dnp
Hieracium	kalmii	Hawkweed	dnp	dnp
Lonicera	tatarica	Tartarian Honeysuckle	dnp	dnp
Melilotus	spp.	Sweet clover	dnp	dnp
Phalaris	arundinacea	Reed canary-grass	dnp	dnp
Phleum	pratense	Cultivated timothy	dnp	dnp
Poa	pratensis	Kentucky bluegrass	dnp	dnp
Poa	compressa	Canada bluegrass	dnp	dnp
Polygonum	convolvulus	Black bindweed	dnp	dnp
Prunella	vulgaris	Heal-all	dnp	dnp
Rhamnus	cathartica	Common buckthorn	dnp	dnp
Setaria	glauca	Yellow foxtail	dnp	dnp
Taraxacum	spp.	Common dandelion	dnp	dnp
Tragopogon	dubius	Yellow goat's-beard	dnp	dnp
Trifolium	pratense	Red clover	dnp	dnp
Vicia	angustifolia	Narrow-leaved vetch	dnp	dnp
State Listed Rar	e Species - Do Not Plant	Without a Permit		
Eryngium	yuccifolium	Rattlesnake-master	dnp	dnp

91

SOUTHERN DRY-MESIC OAK FOREST (modified from Dunevitz and Lane 2004)					
Genus	Species	Common Name	* = recommended for planting and slope stabilization; dnp = do not plant		
Canopy Trees (>10m)					
Quercus	rubra	Northern red oak			
Quercus	alba	White oak			
Ulmus	americana	American elm			
Tilia	americana	Basswood			
Carya	cordiformis	Bitternut hickory			
Acer	negundo	Box elder	dnp		
Celtis	occidentalis	Hackberry			
Betula	papyrifera	Paper-birch			
Fraxinus	pennsylvanica	Green ash			
Prunus	serotina	Black cherry			
Quercus	ellipsoidalis	Northern pin oak			
Quercus	macrocarpa	Bur oak			
Understory Trees					
Carya	cordiformis	Bitternut hickory	*		
Tilia	americana	Basswood	*		
Prunus	serotina	Black cherry			
Ostrya	virginiana	Ironwood			
Ulmus	rubra	Slippery elm			
Ulmus	americana	American elm			
Acer	negundo	Box elder	dnp		
Acer	saccharum	Sugar maple	dnp		
Quercus	rubra	Northern red oak	*		
Celtis	occidentalis	Hackberry			
Fraxinus	pennsylvanica	Green ash	*		
Quercus	alba	White oak	*		
Betula Carpinus	papyrifera caroliniana	Paper-birch Blue beech			
	caroliniana	Blue beech			
Shrubs					
Cornus	racemosa	Gray dogwood	*		
Corylus	americana	American hazelnut	*		
Prunus	virginiana	Chokecherry	*		
Ribes	cynosbati	Prickly gooseberry			
Symphoricarpos	cmx	Snowberry	*		
Viburnum Viburnum	rafinesquianum lentago	Downy arrow-wood Nannyberry	*		
Forbs	ieniugo	Ivanityberry			
		Ded han also mus	*		
Actaea	rubra	Red baneberry	*		
Amphicarpaea Anemone	bracteata auinquefolia	Hog-peanut Wood anemone	*		
Anemone Anemonella	quinquefolia thalictroides	Rue-anemone	*		
Апетопена Аросупит	androsaemifolium	Spreading dogbane	*		
Apocynum Aquilegia	canadensis	Columbine	*		
Aquilegia Aralia	nudicaulis	Wild sarsaparilla	*		
Aralia	racemosa	American spikenard			
Arisaema	triphyllum	Jack-in-the-pulpit	*		
Arisaema Asclepias	exaltata	Poke milkweed	*		
Aster	cordifolius	Heart-leaved aster	*		
Campanula	rotundifolia	Harebell	*		
Caulophyllum	thalictroides	Blue cohosh			
Circaea	lutetiana	Canada enchanter's nightshade	*		
Cryptotaenia	canadensis	Honewort			
Desmodium	glutinosum	Pointed-leaved tick-trefoil	*		
Eupatorium	rugosum	Common snakeroot	*		
	0		1		

SOUTHERN DRY-MESIC OAK FOREST (modified from Dunevitz and Lane 2004)				
Genus	Species	Common Name	* = recommended for planting and slope stabilization; dnp = do not plant	
Fragaria	vesca	Wood strawberry	*	
Fragaria	virginiana	Common strawberry	*	
Galium	triflorum	Three-flowered bedstraw		
Galium	concinnum	Elegant bedstraw		
Galium	boreale	Northern bedstraw	*	
Geranium	maculatum	Wild geranium	*	
Geum	canadense	White avens		
Helianthus	strumosus	Woodland sunflower	*	
Hydrophyllum	virginianum	Virginia waterleaf	*	
Lathyrus	ochroleucus	Pale vetchling	*	
Maianthemum	canadense	Canada mayflower	*	
Mitella	diphylla	Two-leaved miterwort		
Osmorhiza	claytonii	Clayton's sweet cicely	*	
Phryma	leptostachya	Lopseed	*	
Polygonatum	biflorum	Giant Solomon's-seal	*	
Prenanthes	alba	White wild lettuce	*	
Ranunculus	abortivus	Kidney-leaf buttercup		
Sanguinaria	canadensis	Bloodroot	*	
Sanicula	marilandica	Maryland black snakeroot	*	
Sanicula	gregaria	Gregarious black snakeroot	*	
Smilacina	racemosa	Racemose false Solomon's-seal	*	
Solidago	flexicaulis	Zig-zag goldenrod	*	
Solidago	ulmifolia	Elm-leaved goldenrod	*	
Smilax	herbacea	Carrion-flower	*	
Thalictrum	dioicum	Early meadow-rue	*	
Uvularia	grandiflora	Yellow bellwort	*	
Veronicastrum	virginicum	Culver's root	*	
Viola	cm4	Violet		
Zizia	aurea	Golden alexanders	*	
Grasses, Rushes and	l Sedges			
Carex	pensylvanica	Pennsylvania sedge	*	
Carex	blanda	Woodland sedge	*	
Carex	gracillima	Graceful sedge		
Carex	sprengelii	Sprengel's sedge	*	
Carex	peckii	Peck's sedge	*	
Carex	deweyana	Dewey's sedge	*	
Carex	radiata	Stellate sedge	*	
Elymus	hystrix	Bottlebrush grass	*	
Festuca	subverticillata	Nodding fescue	*	
Oryzopsis	asperifolia	Mountain rice grass	*	
Ferns and Fern Alli				
Athyrium	filix-femina	Lady-fern	*	
Botrychium	virginianum	Rattlesnakefern		
Osmunda	claytoniana	Interrupted fern	*	
Climbers				
Parthenocissus	inserta	Virginia creeper	*	
Exotic Invasive Spe	ries - Do Not Plant			
Arctium	minus	Common burdock	daa	
Arctium Lonicera	tatarica	Tartarian Honeysuckle	dnp	
Lonicera Prunella	vulgaris	Heal-all	dnp	
	cathartica	Common buckthorn	dnp dnp	
Phammus				
Rhamnus Taraxacum	spp.	Common dandelion	dnp	

93

Species Lists for Restoration								
	SOUTHERN DRY-MESIC OAK FOREST							
	(modified	from Dunevitz and Lane 2004)						
			* = recommended for					
	planting and slope							
			stabilization; dnp = do not					
Genus	Species	Common Name	plant					
State Listed Rare Species - Do Not Plant Without a Permit								
Juglans	cinerea	Butternut	dnp					

	SOUTHERN MESIC OAK - BASSWOOD FOREST					
	(modified from Dunevitz and Lane 2004)					
Genus	Species	Common Name	* = recommended for planting and slope stabilization; dnp = do not plant			
Canopy Trees (>10 m						
Acer	saccharum	Sugar maple	dnp			
Betula	papyrifera	Paper-birch				
Carya	cordiformis	Bitternut hickory				
Fraxinus	pennsylvanica	Green ash				
Fraxinus	nigra	Black ash				
Populus	tremuloides	Quaking aspen	dnp			
Prunus	serotina	Black cherry				
Quercus	rubra	Northern red oak				
Quercus	alba	White oak				
Quercus	macrocarpa	Bur oak				
Tilia	americana	Basswood				
Ulmus	americana	American elm				
Ulmus	rubra	Slippery elm				
Understory Trees						
Acer	saccharum	Sugar maple	dnp			
Acer	negundo	Box elder	dnp			
Betula	papyrifera	Paper-birch				
Carpinus	caroliniana	Blue beech				
Carya	cordiformis	Bitternut hickory	*			
Celtis	occidentalis	Hackberry				
Fraxinus	pennsylvanica	Green ash	*			
Fraxinus	nigra	Black ash				
Ostrya	virginiana	Ironwood				
Populus	grandidentata	Big-toothed aspen	dnp			
Populus	tremuloides	Quaking aspen	dnp			
Prunus	serotina	Black cherry				
Quercus	rubra	Northern red oak	*			
Quercus	macrocarpa	Bur oak	*			
Quercus	alba	White oak	*			
Tilia	americana	Basswood	*			
Ulmus	rubra	Slippery elm	*			
Ulmus	americana	American elm				
Shrubs						
Amelanchier	cmx.	Juneberry	*			
Cornus	alternifolia	Pagoda dogwood	*			
Cornus	racemosa	Gray dogwood	*			
Corylus	americana	American hazelnut	*			
Dirca	palustris	Leatherwood				
Lonicera	prolifera	Grape honeysuckle				
Prunus	virginiana	Chokecherry				
Ribes	cynosbati	Prickly gooseberry				
Ribes	missouriense	Missouri gooseberry				
Sambucus	racemosa	Red-berried elder				
Symphoricarpos	cmx	Snowberry				
Viburnum	rafinesquianum	Downy arrow-wood	*			
Viburnum	lentago	Nannyberry	*			
Viburnum Zauth amhum	opulus	High-bush cranberry	1			
Zanthoxylum	americanum	Prickly ash	dnp			
Low Shrubs						
Rubus	cm1	Blackberry	dnp			
Rubus	idaeus	Red raspberry	dnp			

	SOUTHERN	MESIC OAK - BASSWOOD FORES	ST
		ied from Dunevitz and Lane 2004)	
Genus	Species	Common Name	* = recommended for planting and slope stabilization; dnp = do not plant
Toxicodendron	rydbergii	Poison ivy	dnp
Vines			
Celastrus	scandens	Climbing bittersweet	
Clematis	virginiana	Virgin's bower	*
Menispermum	canadense	Canada moonseed	*
Parthenocissus	inserta	Virginia creeper	*
Smilax Vitis	hispida riparia	Green-briar Wild grape	
Forbs	riparia	while grape	dnp
Actaea	rubra	Red baneberry	*
Allium	tricoccum	Wild leek	· ·
Amphicarpaea	bracteata	Hog-peanut	*
Anemone	quinquefolia	Wood-anemone	*
Anemone	acutiloba	Sharp-lobed hepatica	*
Anemonella	thalictroides	Rue-anemone	
Aplectrum	hyemale	Putty-root	
Apocynum	androsaemifolium	Spreading dogbane	
Aquilegia	canadensis	Columbine	*
Aralia	nudicaulis	Wild sarsaparilla	*
Aralia	racemosa	American spikenard	*
Arisaema	triphyllum	Jack-in-the-pulpit	*
Asarum	canadense	Wild ginger	*
Asclepias	exaltata	Poke milkweed	
Aster	cordifolius	Heart-leaved aster	*
Aster	lateriflorus	Side-flowering aster	*
Campanula Cambanina	americana	Tall bellflower Cut-leaved toothwort	*
Cardamine Caulophyllum	concatenata thalictroides	Blue cohosh	*
Caulophyllum Circaea	lutetiana	Canada enchanter's nightshade	*
Corallorhiza	spp	Coral-root	
Cryptotaenia	canadensis	Honewort	*
Desmodium	glutinosum	Pointed-leaved tick-trefoil	*
Dicentra	cucullaria	Dutchman's-breeches	
Dioscorea	villosa	Wild yam	
Erythronium	album	White trout lily	*
Eupatorium	rugosum	Common snakeroot	*
Fragaria	virginiana	Common strawberry	*
Galium	triflorum	Three-flowered bedstraw	*
Galium	aparine	Cleavers	*
Galium	concinnum	Elegant bedstraw	*
Geranium	maculatum	Wild geranium	*
Geum	canadense	White avens	
Hackelia	cmx.	Stickseed	
Hydrophyllum	virginianum	Virginia waterleaf	*
Impatiens Lactuca	cmx.	Spotted touch-me-not Wild lettuce	
Lactuca Laportea	spp. canadensis	Wood-nettle	dan
Laportea Lilium	michiganense	Michigan lily	dnp
Lutum Maianthemum	canadense	Canada mayflower	
Mitella	diphylla	Two-leaved miterwort	
Monotropa	uniflora	Indian pipe	

SOUTHERN MESIC OAK - BASSWOOD FOREST					
	(mod	ified from Dunevitz and Lane 2004)			
Genus	Species	Common Name	* = recommended for planting and slope stabilization; dnp = do not plant		
Orchis	spectabilis	Showy orchis			
Osmorhiza	claytonii	Clayton's sweet cicely	*		
Phlox	divaricata	Blue phlox	*		
Phryma	leptostachya	Lopseed	*		
Polygonatum	pubescens	Hairy Solomon's-seal	*		
Polygonatum	biflorum	Giant Solomon's-seal	*		
Prenanthes	alba	White rattlesnake-root	*		
Pyrola	elliptica	Common pyrola			
Ranunculus	abortivus	Kidney-leaf buttercup			
Ranunculus	recurvatus	Hooked crowfoot			
Rudbeckia	laciniata	Goldenglow			
Sanguinaria	canadensis	Bloodroot	*		
Sanicula	marilandica	Mariland black snakeroot	*		
Sanicula	gregaria	Gregarious black snakeroot	*		
Smilacina	racemosa	Racemose false Solomon's-seal	*		
Smilax	herbacea	Carrion-flower			
Solidago	flexicaulis	Zig-zag goldenrod	*		
Thalictrum	dioicum	Early meadow-rue	*		
Trillium	cernuum	Nodding trillium			
Trillium	grandiflorum	Large-flowered trillium			
Triosteum	perfoliatum	Horse-gentian			
Uvularia	grandiflora	Yellow bellwort	*		
Veronicastrum	virginicum	Culver's root			
Viola	candensis	Canada violet			
Viola	pubescens	Downy yellow violet			
Viola	sororia	Common blue violet			
Zizia	aurea	Golden alexanders	*		
Grasses, Rushes and	Sedges				
Brachyelytrum	erectum	Bearded shorthusk	*		
Bromus	altissimus	Broad-glumed brome			
Carex	pedunculata	Long-stalked sedge	*		
Carex	pensylvanica	Pennsylvania sedge	*		
Carex	blanda	Woodland sedge	*		
Carex	gracillima	Graceful sedge	*		
Carex	deweyana	Dewey's sedge			
Carex	sprengelii	Sprengel's sedge	*		
Carex	leptonervia	Fine-nerved sedge	*		
Carex	hirtifolia	Hairy-leaved sedge	*		
Carex	radiata	Stellate sedge	*		
Carex	rosea	Rolled-up sedge	*		
Elymus	hystrix	Bottlebrush grass	*		
Festuca	subverticillata	Nodding fescue	*		
Milium	effusum	Woodland millet grass	*		
Oryzopsis	racemosa	Black-fruited rice-grass	*		
Oryzopsis	asperifolia	Moutain rice-grass	*		
Schizachne	purpurascens	False melic grass	*		
Ferns and Fern Allie	es				
Adiantum	pedatum	Maidenhair fern	*		
Athyrium	filix-femina	Lady-fern	*		
Botrychium	virginianum	Rattlesnakefern			
Cystopteris	fragilis	Fragile bladder-fern	*		
Dryopteris	carthusiana	Wood fern	*		

97

SOUTHERN MESIC OAK - BASSWOOD FOREST					
	(modified	d from Dunevitz and Lane 2004)			
Genus Species Common Name * = recommender planting and sl					
Osmunda	claytoniana	Interrupted fern	*		
Exotic Invasive Specie					
Alliaria	petiolata	Garlic-mustard	dnp		
Phalaris	arundinacea	Reed canary-grass	dnp		
Polygonum	convolvulus	Black bindweed	dnp		
Rhamnus	cathartica	Common buckthorn	dnp		
Solanum	dulcamara	Bittersweet nightshade	dnp		
Taraxacum	spp.	Common dandelion	dnp		
Verbascum	thapsus	Common mullein	dnp		
			-		
State Listed Rare Species - Do Not Plant Without a Permit					
Carex	laxiculmis	Loose-culmed sedge			
Juglans	cinerea	Butternut			
Panax	quinquefolium	American ginseng			

SOUTHERN WET ASH SWAMP						
(modified from Dunevitz and Lane 2004)						
Genus	Species	Common Name	* = invasive	⁵ Index		
Canopy Trees (>10	m)					
Fraxinus	nigra	Black ash		3400		
Ulmus	americana	American elm		480		
Tilia	americana	Basswood		360		
Acer	saccharum	Sugar maple		300		
Fraxinus	pennsylvanica	Green ash		80		
Ulmus	rubra	Slippery elm		60		
Salix	nigra	Black willow		20		
Betula	papyrifera	Paper-birch		20		
Understory Trees						
Fraxinus	nigra	Black ash		1400		
Ulmus	americana	American elm		660		
Tilia	americana	Basswood		400		
Fraxinus	pennsylvanica	Green ash		320		
Ostrya	virginiana	Ironwood		320		
Acer	negundo	Box elder	*	300		
Acer	saccharum	Sugar maple		300		
Ulmus	rubra	Slippery elm		300		
Betula	papyrifera	Paper-birch		100		
Celtis	occidentalis	Hackberry		60		
Populus	tremuloides	Quaking aspen		20		
Shrubs						
Cornus	sericea	Red-osier dogwood		1040		
Viburnum	lentago	Nannyberry		720		
Ribes	americanum	Wild black currant		360		
Cornus	rugosa	Round-leaved dogwood		300		
Ribes	missouriense	Missouri gooseberry		120		
Viburnum	opulus	High-bush cranberry		100		
Prunus	virginiana	Chokecherry		60		
Cornus	alternifolia	Pagoda dogwood		60		
Cornus	racemosa	Gray dogwood		60		
Zanthoxylum	americanum	Prickly ash		60		
Sambucus	racemosa	Red-berried Elder		20		
Low Shrubs						
Toxicodendron	rydbergii	Poison ivy	*	60		
Vitis	riparia	Wild grape		80		
Menispermum	canadense	Canada moonseed		60		
Rubus	idaeus	Red raspberry	*	20		
Vines						
Parthenocissus	cmx.	Virginia creeper		300		
Forbs		ereeper	-	200		
Symplocarpus	foetidus	Skunk-cabbage		4320		
Impatiens	cmx.	Touch-me-not		2000		
Caltha	palustris	Swamp marsh-marigold		960		
Laportea	canadensis	Wood-nettle		560		
Rudbeckia	laciniata	Goldenglow		400		
Pilea	cmx.	Clearweed		360		
Asarum	canadense	Wild ginger		360		
Asurum Smilacina	stellata	Starry false Solomon's-seal		320		
Cryptotaenia	canadensis	Honewort		320		
Lemna	spp.	Lesser duckweed		300		
Stachys	hispida	Smooth hedge-nettle		300		
Boehmeria	cylindrica	False nettle		300		
Arisaema	triphyllum	Jack-in-the-pulpit		300		
Geranium	maculatum	Wild geranium		240		
Gerunium	тасшант	wild gerallium		240		

SOUTHERN WET ASH SWAMP						
	(modified from Dunevitz and Lane 2004)					
Genus	Species	Common Name	* = invasive	⁵ Index		
Osmorhiza	claytonii	Clayton's sweet cicely		240		
Galium	aparine	Cleavers		240		
Ranunculus	recurvatus	Hooked crowfoot		180		
Maianthemum	canadense	Canada mayflower		180		
Iris	versicolor	Northern blue Flag		160		
Galium	triflorum	Three-flowered bedstraw		120		
Solidago	flexicaulis	Zig-zag goldenrod		120		
Cardamine	rhomboidea	Spring cress		120		
Eupatorium	rugosum	Common snakeroot		120		
Sanicula	gregaria	Gregarious black snakeroot		120		
Lilium	michiganense	Michigan lily		120		
Sanguinaria	canadensis	Bloodroot		120		
Circaea	lutetiana	Canada enchanter's nightshade		120		
Thalictrum	dasycarpum	Tall meadow-rue		120		
Hydrophyllum	virginianum	Virginia waterleaf		120		
Geum	canadense	White avens		100		
Ranunculus	hispidus	Hispid buttercup		100		
Galium	obtusum	Obtuse bedstraw		100		
Rubus	pubescens	Dwarf raspberry		80		
Scutellaria	lateriflora	Mad-dog skullcap		80		
Typha	spp.	Cattail	*	60		
Aralia	nudicaulis	Wild sarsaparilla		60		
Angelica	atropurpurea	Angelica		60		
Rumex	orbiculatus	Great water dock		60		
Anemone	quinquefolia	Wood-anemone		60		
Ranunculus	abortivus	Kidney-leaf buttercup		60		
Polygonum	virginianum	Virginia knotweed		60		
Polygonatum	pubescens	Hairy Solomon's-seal		60		
Aster	ontarionis	Ontario aster		60		
Anemone	acutiloba	Sharp-lobed hepatica		60		
Cicuta	bulbifera	Bulb-bearing water-hemlock		60		
Desmodium	glutinosum	Pointed-leaved tick-trefoil		60		
Sagittaria	latifolia	Broad-leaved arrowhead		60		
Aster	firmus	Red-stemmed aster		60		
Galium	asprellum	Rough bedstraw		60		
Galium	concinnum	Elegant bedstraw		60		
Cardamine	pensylvanica	Pensylvania bitter cress		60		
Campanula	aparinoides	Marsh bellflower		60		
Boltonia	asteroides	Boltonia	1	60		
Lycopus	uniflorus	Northern bugleweed	1	60		
Lysimachia	ciliata	Fringed loosestrife	1	60		
Mitella	nuda	Naked miterwort	1	60		
Eupatorium	purpureum	Sweet Joe-pye weed	1	60		
Sparganium	eurycarpum	Giant bur-reed	1	60		
Urtica	dioica	Stinging nettle	1	60		
Uvularia	grandiflora	Yellow bellwort	1	60		
Solidago	gigantea	Giant goldenrod	1	60		
Uvularia	sessilifolia	Pale bellwort	1	60		
Cuscuta	spp.	Dodder	1	20		
Oxalis	cmx.	Wood-sorrel		20		
Ranunculus	sceleratus	Cursed crowfoot		20		
l						
Cirsium	muticum	Swamp thistle		20		

SOUTHERN WET ASH SWAMP						
(modified from Dunevitz and Lane 2004)						
Genus	Species	Common Name	* = invasive	⁵ Index		
Sanicula	marilandica	Mariland black snakeroot		20		
Saxifraga	pensylvanica	Swamp saxifrage		20		
Erigeron	philadelphicus	Philadelphia fleabane		20		
Grasses, Rushes and	Sedges					
Carex	lacustris	Lake-sedge		420		
Carex	stricta	Tusssock-sedge		360		
Scirpus	microcarpus	Small-fruited bulrush		300		
Carex	stipata	Awl-fruited sedge		240		
Glyceria	striata	Fowl manna-grass		240		
Carex	hystericina	Porcupine sedge		160		
Elymus	virginicus	Virginia wild rye		120		
Carex	blanda	Charming sedge		120		
Carex	lupulina	Hop-sedge		100		
Poa	sylvestris	Woodland bluegrass		60		
Leersia	virginica	White grass		60		
Festuca	subverticillata	Nodding fescue		60		
Leersia	oryzoides	Rice cut grass		60		
Carex	pedunculata	Long-stalked sedge		60		
Carex	rosea	Rolled-up sedge		60		
Carex	tenera	Marsh-straw sedge		60		
Carex	disperma	Soft-leaved sedge		60		
Carex	bromoides	Brome-like sedge		20		
Ferns and Fern Allie	es					
Matteuccia	struthiopteris	Ostrich-fern		1140		
Onoclea	sensibilis	Sensitive fern		480		
Equisetum	hyemale	Tall scouring-rush		400		
Equisetum	arvense	Field horsetail		240		
Athyrium	filix-femina	Lady-fern		120		
Equisetum	pratense	Meadow horsetail		100		
Adiantum	pedatum	Maidenhair fern		60		
Osmunda	claytoniana	Interrupted fern		60		
Cystopteris	bulbifera	Bulblet bladder-fern		60		
Cystopteris	protrusa	Protruding fragile fern		60		
Thelypteris	palustris	Northern marsh-fern		60		
Exotic Invasive Spec	cies - Do Not Plant					
Phalaris	arundinacea	Reed canary-grass	*	560		
Rhamnus	cathartica	Common buckthorn	*	400		
Lysimachia	nummularia	Moneywort	*	300		
Myosotis	scorpioides	True forget-me-not	*	240		
Poa	pratensis	Kentucky bluegrass	*	60		
Acer	ginnala	Amur maple		20		
State Listed Rare Sp	oecies - Do Not Plan	t Without a Permit				
Hydrocotyle	americana	American water pennywort		100		
Poa	paludigena	Bog bluegrass		60		
Juglans	cinerea	Butternut		20		

SOUTHERN FLOODPLAIN FOREST (modified from Dunevitz and Lane 2004)					
Genus	Species	Common Name	dnp = do not plant		
Canopy Trees (>10 m)			plant		
		011 1			
Acer	saccharinum	Silver maple			
Acer	negundo	Box elder	dnp		
Celtis	occidentalis	Hackberry			
Fraxinus	pennsylvanica	Green ash			
Populus	deltoides	Cottonwood			
Salix	nigra	Black willow			
Ulmus	americana	American elm			
Understory Trees					
Acer	saccharinum	Silver maple			
Acer	negundo	Box elder	dnp		
Carya	cordiformis	Bitternut hickory			
Celtis	occidentalis	Hackberry			
Fraxinus	pennsylvanica	Green ash			
Tilia	americana	Basswood			
Ulmus	americana	American elm			
Shrubs					
Salix	exigua	Sandbar willow			
Zanthoxylum	americanum	Prickly ash	dnp		
Vines					
Menispermum	canadense	Canada moonseed			
Parthenocissus	sp.	Virginia creeper			
Polygonum	scandens	False buckwheat			
Smilax	hispida	Green-briar	dnp		
Vitis	riparia	Wild grape	dnp		
Forbs	1		I I		
Acalypha	rhomboidea	Three-seeded mercury			
Asarum	canadense	Wild ginger			
Aster	ontarionis	Ontario aster			
Bidens	spp.	Beggar-ticks			
Boehmeria	cylindrica	False nettle			
Campanula	americana	Tall bellflower			
Cryptotaenia	canadensis	Honewort			
Cuscuta		Dodder			
Eupatorium	spp. rugosum	Common snakeroot			
Lupatorium Hackelia		Stickseed			
Hackella Helenium	cmx.				
	autumnale	Autumn sneezeweed Touch-me-not			
Impatiens Lanortoa	cmx.		dan		
Laportea	canadensis	Wood-nettle	dnp		
Lycopus Minutus	uniflorus	Northern bugleweed			
Mimulus	ringens	Purple monkey-flower			
Physalis	virginiana	Ground-cherry			
Physostegia	virginiana	Obedient plant			
Pilea	cmx.	Clearweed			
Polygonum	punctatum	Dotted smartweed			
Polygonum	virginianum	Virginia knotweed			
Ranunculus	abortivus	Kidney-leaf buttercup			

SOUTHERN FLOODPLAIN FOREST			
(modified from Dunevitz and Lane 2004)			
Genus	Species	Common Name	dnp = do not plant
Ranunculus	hispidus	Hispid buttercup	
Rudbeckia	laciniata	Goldenglow	
Scutellaria	lateriflora	Mad-dog skullcap	
Sicyos	angulatus	Bur-cucumber	
Solanum	nigrum	Black nightshade	dnp
Stachys	hispida	Smooth hedge-nettle	
Urtica	dioica	Stinging nettle	dnp
Viola	cm1	Violet	
Grasses, Rushes and			
Sedges Leersia	virginica	White grass	
Elymus	virginicus	Virginia wild rye	
Erymus Carex	lupulina	Hop-sedge	
Leersia	oryzoides	Rice cut grass	
Carex	intumescens	Bladder sedge	
Carex	crawfordii	Crawford's sedge	
Carex	tribuloides	Blunt-broom sedge	
Carex	blanda	Charming sedge	
Ferns and Fern Allies	bianaa	Charming sedge	
Onoclea	sensibilis	Sensitive fern	
Onocieu	sensibilis	Sensitive term	
Exotic Invasive Species - Do Not Plant			
Glechoma	hederacea	Creeping Charlie	
Phalaris	arundinacea	Reed canary-grass	
Arctium	minus	Common burdock	
Leonurus	cardiaca	Lion's ear	
Stellaria	aquatica	Giant chickweed	
Rhamnus	cathartica	Common buckthorn	
Melilotus	spp.	Sweet clover	
Oxalis	cmx.	Wood-sorrel	
Taraxacum	spp.	Common dandelion	
Lysimachia	nummularia	Moneywort	
Abutilon	theophrasti	Velvet-leaf	
Potentilla	norvegica	Rough cinquefoil	
Verbascum	thapsus	Common mullein	
State Listed Rare Species - Do Not Plant Without a Permit			
Carex	typhina	Cattail-sedge	

GenusSpeciesCommon Name* = invasive specieUnderstory Trees AcernegundoBox elder*AcernegundoBox elder*ShrubsAmorphafruticosaFalse indigoBetulapumilaBog-birchCornussericeaRed-osier dogwoodSalixpetiolarisSlender willowSpiraeatomentosaSteeple-bushForbsAcoruscalamusSweet flagAcoruscalamusSweet flagAsterborealisBog asterAsterpubentiorFlat-topped asterBidensspp.Beggar-ticksBoehmeriacylindricaFalse nettleCalthapalustrisSwamp marsh-marigoldCatutaaparinoidesMarsh bellflowerCicutabulbiferaBulb-bearing water-hemlockCicutaspp.DodderEpilobiumcm1Willow-herbEpilobiumcm1Willow-herbEupatoriumperfoliatumCommon bonesetGaliumtirifumThree-cleft bedstrawGaliumtirictoriumSmall bedstrawHelianthusgrosseserratusSawtooth sunflower	SOUTHERN MIXED CATTAIL MARSH (modified from Dunevitz and Lane 2004)			
Understory TreesBox elderAcernegundoBox elderAmorphafruticosaFalse indigoBetulapumilaBog-birchCornussericeaRed-osier dogwoodSalixpetiolarisSlender willowSpiraeatomentosaSteeple-bushForbsAccruscalamusSweet flagAsclepiasincarnataSwamp milkweedAsterborealisBog asterAsterfirmusRed-stemmed asterBidensspp.Beggar-ticksBoehmeriacylindricaFalse nettleCalthapatrinoidesMarsh bellflowerCicutabulbiferaBulb-bearing water-hemlockCicutaspp.DodderEpilobiumcm2Willow-herbEpilobiumcm2Willow-herbEpilobiumcm1Willow-herbEpilobiumcm1Willow-herbEupatoriumperfoliatumCommon bonesetGaliumtrifidumThree-cleft bedstrawGaliumtrifidumSmall bedstraw				
AcernegundoBox elder*ShrubsFalse indigoAmorphafruticosaFalse indigoBetulapumilaBog-birchCornussericeaRed-osier dogwoodSalixpetiolarisSlender willowSpiraeatomentosaSteeple-bushForbsAccoruscalamusSweet flagAsclepiasincarnataSwamp milkweedAsterborealisBog asterAsterfirmusRed-stemmed asterAstergubentiorFlat-topped asterBidensspp.Beggar-ticksBoehmeriacylindricaFalse nettleCalthapalustrisSwamp marsh-marigoldCalstegiasepiumHedge bindweedCampanulaaparinoidesMarsh bellflowerCicutabulbiferaBulb-bearing water-hemlockCicutaspp.DodderEpilobiumcm1Willow-herbEpilobiumcm1Willow-herbEupatoriumperfoliatumCommon bonesetGaliumtrifidumThree-cleft bedstrawGaliumtinctoriumSmall bedstraw	cies			
ShrubsImage: space spac				
AmorphafruticosaFalse indigoBetulapumilaBog-birchCornussericeaRed-osier dogwoodSalixpetiolarisSlender willowSpiraeatomentosaSteeple-bushForbsAcoruscalamusSweet flagAsclepiasincarnataSwamp milkweedAsterborealisBog asterAsterfirmusRed-stemmed asterAstergubbritorFlat-topped asterBidensspp.Beggar-ticksBoehmeriacylindricaFalse nettleCalmaulaaparinoidesMarsh bellflowerCicutabulbiferaBulb-bearing water-hemlockCicutaspp.DodderEpilobiumcm1Willow-herbEpilobiumcm2Willow-herbEupatoriummaculatumSpotted Joe-pye weedEupatoriumperfoliatumCommon bonesetGaliumtrifidumThree-cleft bedstrawGaliumtinctoriumSmall bedstraw				
BetulapumilaBog-birchCornussericeaRed-osier dogwoodSalixpetiolarisSlender willowSpiraeatomentosaSteeple-bushForbsAcoruscalamusSweet flagAsclepiasincarnataSwamp milkweedAsterborealisBog asterAsterfirmusRed-stemmed asterAsterpubentiorFlat-topped asterBidensspp.Beggar-ticksBoehmeriacylindricaFalse nettleCalthapalustrisSwamp marsh-marigoldCalutabubliferaBulb-bearing water-hemlockCicutabubliferaBulb-bearing water-hemlockCicutaspp.DodderEpilobiumcm1Willow-herbEpilobiumcm1Willow-herbEupatoriumperfoliatumCommon bonesetGaliumtrrifidumThree-cleft bedstrawGaliumtinctoriumSmall bedstraw				
CornussericeaRed-osier dogwoodSalixpetiolarisSlender willowSpiraeatomentosaSteeple-bushForbsAcoruscalamusSweet flagAsclepiasincarnataSwamp milkweedAsterborealisBog asterAsterfirmusRed-stemmed asterAsterpubentiorFlat-topped asterBidensspp.Beggar-ticksBoehmeriacylindricaFalse nettleCalystegiasepiumHedge bindweedCicutabubbiferaBubb-bearing water-hemlockCicutaspp.DodderEpilobiumcm1Willow-herbEpilobiumcm1Willow-herbEupatoriummaculatumSpotted Joe-pye weedEupatoriumperfoliatumCommon bonesetGaliumtrifidumThree-cleft bedstrawGaliumtinctoriumSmall bedstraw				
SalixpetiolarisSlender willowSpiraeatomentosaSteeple-bushForbsAcoruscalamusSweet flagAsclepiasincarnataSwamp milkweedAsterborealisBog asterAsterfirmusRed-stemmed asterAsterpubentiorFlat-topped asterBidensspp.Beggar-ticksBoehmeriacylindricaFalse nettleCalthapalustrisSwamp marsh-marigoldCalystegiasepiumHedge bindweedCicutabulbiferaBulb-bearing water-hemlockCicutaspp.DodderEpilobiumcm2Willow-herbEpilobiumcm1Willow-herbEupatoriumpaculatumSpotted Joe-pye weedEupatoriumperfoliatumCommon bonesetGaliumtrifidumThree-cleft bedstrawGaliumtinctoriumSmall bedstraw				
SpiraeatomentosaSteeple-bushForbsImage: calamusSweet flagAcoruscalamusSweet flagAsclepiasincarnataSwamp milkweedAsterborealisBog asterAsterfirmusRed-stemmed asterAsterpubentiorFlat-topped asterBidensspp.Beggar-ticksBoehmeriacylindricaFalse nettleCalthapalustrisSwamp marsh-marigoldCalthapalustrisSwamp marsh-marigoldCicutabubiferaBulb-bearing water-hemlockCicutamaculataSpotted water-hemlockCiscutaspp.DodderEpilobiumcm2Willow-herbEupatoriummaculatumSpotted Joe-pye weedEupatoriumperfoliatumCommon bonesetGaliumtrifidumThree-cleft bedstrawGaliumtinctoriumSmall bedstraw				
ForbsImage: Second				
AcoruscalamusSweet flagAsclepiasincarnataSwamp milkweedAsterborealisBog asterAsterfirmusRed-stemmed asterAsterpubentiorFlat-topped asterBidensspp.Beggar-ticksBoehmeriacylindricaFalse nettleCalthapalustrisSwamp marsh-marigoldCalystegiasepiumHedge bindweedCicutabulbiferaBulb-bearing water-hemlockCicutaspp.DodderEpilobiumcm2Willow-herbEpilobiumcm1Willow-herbEupatoriumpaculatumSpotted Joe-pye weedEupatoriumperfoliatumCommon bonesetGaliumtrifidumThree-cleft bedstrawGaliumtinctoriumSmall bedstraw				
AsclepiasincarnataSwamp milkweedAsterborealisBog asterAsterfirmusRed-stemmed asterAsterpubentiorFlat-topped asterBidensspp.Beggar-ticksBoehmeriacylindricaFalse nettleCalthapalustrisSwamp marsh-marigoldCalystegiasepiumHedge bindweedCicutabulbiferaBulb-bearing water-hemlockCicutaspp.DodderEpilobiumcm2Willow-herbEpilobiumcm1Willow-herbEupatoriumpaculatumSpotted Joe-pye weedEupatoriumperfoliatumCommon bonesetGaliumtrifidumThree-cleft bedstrawGaliumtinctoriumSmall bedstraw				
AsclepiasincarnataSwamp milkweedAsterborealisBog asterAsterfirmusRed-stemmed asterAsterpubentiorFlat-topped asterBidensspp.Beggar-ticksBoehmeriacylindricaFalse nettleCalthapalustrisSwamp marsh-marigoldCalystegiasepiumHedge bindweedCicutabulbiferaBulb-bearing water-hemlockCicutaspp.DodderEpilobiumcm2Willow-herbEpilobiumcm1Willow-herbEupatoriumpaculatumSpotted Joe-pye weedEupatoriumperfoliatumCommon bonesetGaliumtrifidumThree-cleft bedstrawGaliumtinctoriumSmall bedstraw				
AsterborealisBog asterAsterfirmusRed-stemmed asterAsterpubentiorFlat-topped asterBidensspp.Beggar-ticksBoehmeriacylindricaFalse nettleCalthapalustrisSwamp marsh-marigoldCalystegiasepiumHedge bindweedCampanulaaparinoidesMarsh bellflowerCicutabulbiferaBulb-bearing water-hemlockCicutamaculataSpotted water-hemlockCuscutaspp.DodderEpilobiumcm1Willow-herbEupatoriummaculatumSpotted Joe-pye weedEupatoriumperfoliatumCommon bonesetGaliumtriffdumThree-cleft bedstrawGaliumtinctoriumSmall bedstraw				
AsterfirmusRed-stemmed asterAsterpubentiorFlat-topped asterBidensspp.Beggar-ticksBoehmeriacylindricaFalse nettleCalthapalustrisSwamp marsh-marigoldCalystegiasepiumHedge bindweedCampanulaaparinoidesMarsh bellflowerCicutabulbiferaBulb-bearing water-hemlockCicutamaculataSpotted water-hemlockCiscutaspp.DodderEpilobiumcm2Willow-herbEupatoriummaculatumSpotted Joe-pye weedEupatoriumperfoliatumCommon bonesetGaliumtrifidumThree-cleft bedstrawGaliumtinctoriumSmall bedstraw				
Bidensspp.Beggar-ticksBoehmeriacylindricaFalse nettleCalthapalustrisSwamp marsh-marigoldCalystegiasepiumHedge bindweedCampanulaaparinoidesMarsh bellflowerCicutabulbiferaBulb-bearing water-hemlockCicutamaculataSpotted water-hemlockCiscutaspp.DodderEpilobiumcm2Willow-herbEpilobiumcm1Willow-herbEupatoriumperfoliatumCommon bonesetGaliumtrifidumThree-cleft bedstrawGaliumtinctoriumSmall bedstraw				
Bidensspp.Beggar-ticksBoehmeriacylindricaFalse nettleCalthapalustrisSwamp marsh-marigoldCalystegiasepiumHedge bindweedCampanulaaparinoidesMarsh bellflowerCicutabulbiferaBulb-bearing water-hemlockCicutamaculataSpotted water-hemlockCuscutaspp.DodderEpilobiumcm2Willow-herbEupatoriummaculatumSpotted Joe-pye weedEupatoriumperfoliatumCommon bonesetGaliumtrifidumThree-cleft bedstrawGaliumtinctoriumSmall bedstraw				
BoehmeriacylindricaFalse nettleCalthapalustrisSwamp marsh-marigoldCalystegiasepiumHedge bindweedCampanulaaparinoidesMarsh bellflowerCicutabulbiferaBulb-bearing water-hemlockCicutamaculataSpotted water-hemlockCiscutaspp.DodderEpilobiumcm2Willow-herbEpilobiumcm1Willow-herbEupatoriummaculatumSpotted Joe-pye weedEupatoriumperfoliatumCommon bonesetGaliumtrifidumThree-cleft bedstrawGaliumtinctoriumSmall bedstraw				
CalthapalustrisSwamp marsh-marigoldCalystegiasepiumHedge bindweedCampanulaaparinoidesMarsh bellflowerCicutabulbiferaBulb-bearing water-hemlockCicutamaculataSpotted water-hemlockCiscutaspp.DodderEpilobiumcm2Willow-herbEupatoriummaculatumSpotted Joe-pye weedEupatoriumperfoliatumCommon bonesetGaliumtrifidumThree-cleft bedstrawGaliumtinctoriumSmall bedstraw				
CalystegiasepiumHedge bindweedCampanulaaparinoidesMarsh bellflowerCicutabulbiferaBulb-bearing water-hemlockCicutamaculataSpotted water-hemlockCuscutaspp.DodderEpilobiumcm2Willow-herbEupatoriummaculatumSpotted Joe-pye weedEupatoriumperfoliatumCommon bonesetGaliumtrifidumThree-cleft bedstrawGaliumtinctoriumSmall bedstraw				
CampanulaaparinoidesMarsh bellflowerCicutabulbiferaBulb-bearing water-hemlockCicutamaculataSpotted water-hemlockCuscutaspp.DodderEpilobiumcm2Willow-herbEpilobiumcm1Willow-herbEupatoriummaculatumSpotted Joe-pye weedEupatoriumperfoliatumCommon bonesetGaliumtrifidumThree-cleft bedstrawGaliumtinctoriumSmall bedstraw				
CicutabulbiferaBulb-bearing water-hemlockCicutamaculataSpotted water-hemlockCuscutaspp.DodderEpilobiumcm2Willow-herbEpilobiumcm1Willow-herbEupatoriummaculatumSpotted Joe-pye weedEupatoriumperfoliatumCommon bonesetGaliumtrifidumThree-cleft bedstrawGaliumtinctoriumSmall bedstraw				
CicutamaculataSpotted water-hemlockCuscutaspp.DodderEpilobiumcm2Willow-herbEpilobiumcm1Willow-herbEupatoriummaculatumSpotted Joe-pye weedEupatoriumperfoliatumCommon bonesetGaliumtrifidumThree-cleft bedstrawGaliumtinctoriumSmall bedstraw				
Cuscutaspp.DodderEpilobiumcm2Willow-herbEpilobiumcm1Willow-herbEupatoriummaculatumSpotted Joe-pye weedEupatoriumperfoliatumCommon bonesetGaliumtrifidumThree-cleft bedstrawGaliumtinctoriumSmall bedstraw				
Epilobiumcm2Willow-herbEpilobiumcm1Willow-herbEupatoriummaculatumSpotted Joe-pye weedEupatoriumperfoliatumCommon bonesetGaliumtrifidumThree-cleft bedstrawGaliumtinctoriumSmall bedstraw				
Epilobiumcm1Willow-herbEupatoriummaculatumSpotted Joe-pye weedEupatoriumperfoliatumCommon bonesetGaliumtrifidumThree-cleft bedstrawGaliumtinctoriumSmall bedstraw				
EupatoriummaculatumSpotted Joe-pye weedEupatoriumperfoliatumCommon bonesetGaliumtrifidumThree-cleft bedstrawGaliumtinctoriumSmall bedstraw				
EupatoriumperfoliatumCommon bonesetGaliumtrifidumThree-cleft bedstrawGaliumtinctoriumSmall bedstraw				
GaliumtrifidumThree-cleft bedstrawGaliumtinctoriumSmall bedstraw				
Galium tinctorium Small bedstraw				
Helianthus grosseserratus Sawtooth sunflower				
Impatiens cmx. Touch-me-not				
Lathyrus palustris Marsh vetchling				
Lemna spp. Lesser duckweed				
Liatris ligulistylis Northern plains blazing star				
Lobelia siphilitica Great lobelia				
Lycopus americanus Cut-leaved bugleweed				
Lycopus uniflorus Northern bugleweed				
Lysimachia thyrsiflora Tufted loosestrife				
Lysimachia ciliata Fringed loosestrife				
Lysimachia quadriflora Prairie loosestrife				
Lythrum alatum Wing-angled loosestrife				
Mentha arvensis Common mint				
Nymphaea cmx. Waterlily				
Pedicularis lanceolata Swamp lousewort				
Pilea cmx. Clearweed				
Polygonum sagittatum Arrow-leaved tearthumb				
Polygonum amphibium Water smartweed				
Polygonum punctatum Dotted smartweed				
Polygonum pensylvanicum Pennsylvania smartweed				
Polygonum lapathifolium Nodding smartweed				
Polygonum amphibium Swamp smartweed				

TeucriumcanadenseGermanderTeucriumdasycarpumTall meadow-rueTyphaangustifoliaNarrow leaf cattail*TyphalatifoliaBroad leaf cattail*TyphalatifoliaBroad leaf cattail*ViolacmlVioletGrasses, Rushes >> SedgesCalamagrostiscanadensisBluejointCarexlacustrisLake-sedgeCarexcomosaBristly sedgeCarexstrictaTusssock-sedgeCarexhystericinaPorcupine sedgeCarexinteriorInland sedgeCarexstipataAwl-fruited sedgeCarexpellitaWoolly sedgeCarexpellitaBrook nut sedgeCarexpellitaBrook nut sedgeCurespellitaBrook nut sedgeCarexpellitaBrook nut sedgeCurespaustrisBrook nut sedgeCurespaustrisMarsh spikerush	SOUTHERN MIXED CATTAIL MARSH			
Rrippa palustris Icelandic yellow cress Rumex orbicultatus Great water dock Rumex maritimus Golden dock Sagittaria latifolia Broad-leaved arrowhead Sagittaria latifolia Broad-leaved arrowhead Sagittaria latifolia Marsh skullcap Silm surve Water-parsipp Solidago gigantea Giant blar-recd Sachys palustris Woundwort Stellaria longifolia Long-leaved chickweed Teucrium canadense Germander Thalictrum dangustifolia Narrow leaf cattail Typha angustifolia Broad leaf cattail Viola cm1 Violet Grasses, Rushes and Sedges Carex candensis Carex lacustris Lake-sedge Carex Carex canosa Bristly sedge Carex Carex hystericina Porcupine sedge Carex Carex hystericina Porcupine sedge Carex Carex hystericina Porcupine sedge<	(modified from Dunevitz and Lane 2004)			
Rrippa palustris Icelandic yellow cress Rumex orbicultatus Great water dock Rumex maritimus Golden dock Sagittaria latifolia Broad-leaved arrowhead Sagittaria latifolia Broad-leaved arrowhead Sagittaria latifolia Marsh skullcap Silm surve Water-parsipp Solidago gigantea Giant blar-recd Sachys palustris Woundwort Stellaria longifolia Long-leaved chickweed Teucrium canadense Germander Thalictrum dangustifolia Narrow leaf cattail Typha angustifolia Broad leaf cattail Viola cm1 Violet Grasses, Rushes and Sedges Carex candensis Carex lacustris Lake-sedge Carex Carex canosa Bristly sedge Carex Carex hystericina Porcupine sedge Carex Carex hystericina Porcupine sedge Carex Carex hystericina Porcupine sedge<				
Rumex orbiculatus Great water dock Rumex maritimus Golden dock Rumex maritimus Golden dock Seutellaria galericulata Marsh skullcap Scutellaria galericulata Marsh skullcap Stum suave Water-parsnip Stachys palustris Wondwort Stachys palustris Wondwort Stachys palustris Wondwort Stachys palustris Wondwort Stachys angustifolia Long-leaved chickweed Teucrium canadense Germander Thalictrum dasycarpum Tall meadow-rue Typha angustifolia Broad lear cattail Typha angustifolia Narrow leaf cattail Viola cm1 Violet Carex laustris Lake-sedge Carex laustris Lake-sedge Carex stricta Tussock-sedge Carex hystericina Porcupine sedge Carex hystericina Porcupine sedge Carex hystericina Porcupine sedge Carex hystericina Noolly sedge Carex sitpata Awi-fruited sedge <	Genus	Species		* = invasive species
Rumex maritimus Golden dock Sagittaria latifolia Broad-leaved arrowhead Sagittaria galericulata Marsh skulkap Stum suave Water-parsnip Solidago gigantea Giant goldenrod Sparganium eurycarpum Giant bur-reed Stachys palustris Woundwort Stellaria longifolia Long-leaved chickweed Tuacirium canaclense Germander Thalictrum dasycarpum Tall meadow-rue Typha angustifolia Narow leaf cattail Yioha emul strificia Broad leaf cattail Yioha emul strificia Broad leaf cattail Viola em1 Violet Galamagrostis caneadensis Bluejoint Carex lacustris Lake-sedge Carex comosa Bristly sedge Carex hystericina Porcupine sedge Carex hystericina Porcupine sedge Carex hystericina Porcupine sedge Carex hystericina Moolly sedge Carex hystericina Tuassock-sedge Carex hystericina Tuassock-sedge Carex <t< td=""><td></td><td>1</td><td></td><td></td></t<>		1		
Sogittaria latifolia Broad-leaved arrowhead Scutellaria galericulata Marsh skullcap Solidago gigantea Giant goldenod Solidago gigantea Giant goldenod Solidago gigantea Giant bur-reed Solidago gigantea Giant bur-reed Stellaria longifolia Long-leaved chickweed Teucrium canadense Germander Thalictrum danycarpum Tall meadow-rue Typha angustifolia Broad leaf cattail Viola cm1 Violet Grasses, Rushes angustifolia Broad leaf cattail Viola cm1 Violet Graxe lacustris Lake-sedge Carex lacustris Lake-sedge Carex krystericina Porcupine sedge Carex hystericina Porcupine sedge Carex sipartia Awl-fruited sedge Carex sipartia Awl-fruited sedge Carex sipartias Brook nut sedge Carex palustris Marsh sipkerush	Rumex		oreat water doen	
Scittellaria galericulata Marsh skullcap Sium suave Water-parsnip Sium suave Water-parsnip Solidago gigantea Giant polenrod Sparganium eurycarpum Giant bur-reed Stachys palustris Woundwort Stellaria longifolia Long-leaved chickweed Traucrium canadense Germander Thalictrum dasycarpum Tall meadow-rue Typha angustifolia Broad leaf cattail Yioha cmigolia Narrow leaf cattail Yioha cmigolia Lang-sedge Calamagrostis canadensis Bluejoint Calamagrostis canadensis Bluejoint Carex lacustris Lake-sedge Carex comosa Bristly sedge Carex hystericina Porcupine sedge Carex hystericina Porcupine sedge Carex hystericina Porcupine sedge Carex hystericia Tussook-sedge Carex spellita Woolly sedge <t< td=""><td></td><td></td><td></td><td></td></t<>				
Sium suave Water-parsnip Solidago gigentea Giant goldenrod Solidago gigentea Giant bur-reed Stachys palustris Woundwort Stellaria longifolia Long-leaved chickweed Teucrium canadense Germander Thalictrum dasycarpum Tall meadow-rue Image: Stock and	-		1	
Solidago gigantea Giant goldenrod Sparganium eurycarpum Giant goldenrod Stachys palustris Woundwort Stellaria longifolia Long-leaved chickweed Teucrium canadense Germander Tradictrum dasycarpum Tall meadow-rue Typha angustifolia Broad leaf cattail Typha latifolia Broad leaf cattail Typha cmifolia Broad leaf cattail Calamagrostis canadensis Bluejoint Carex lacustris Lake-sedge Carex comosa Bristly sedge Carex comosa Bristly sedge Carex hystericina Porcupine sedge Carex hystericina Porcupine sedge Carex hystericina Awl-fruited sedge Carex hightrin Hayden's sedge Carex pellita Woolly sedge Carex pellita Woolly sedge Cyperus bipartitus Brook nut sedge Dalichium arundinaceum Three-way sedge <		galericulata	-	
Sparganium eurycarpum Giant bur-reed Stachys palustris Woundwort Stellaria longifolia Long-leaved chickweed Feuerium canadense Germander Thalictrum dasycarpum Tall meadow-rue Image the statule Typha angustifolia Narrow leaf cattail * Typha angustifolia Narrow leaf cattail * Typha cmage statule Image statule Image statule Viola cm1 Violet Image statule Grasses, Rushes and Sedges Image statule Image statule Image statule Carex lacustris Lake-sedge Image statule Image statule Carex lacustris Lake-sedge Image statule Image statule Image statule Carex stricta Tussock-sedge Image statule Image statule Image statule Image statule Image statule Image statule Image statule Image statule Image statule Image statule Image statule Image statule Image statule Image statule Image statule Image statule <t< td=""><td></td><td></td><td></td><td></td></t<>				
Stachys palustris Woundwort Stellaria longifolia Long-leaved chickweed Teucrium canadense Germander Teucrium dasycarpum Tall meadow-rue Typha angustifolia Narrow leaf cattail * Typha latifolia Broad leaf cattail * Viola cm1 Violet	-	gigantea		
Stellaria longifolia Long-leaved chickweed Teucrium canadense Germander Thalictrum dasycarpum Tall meadow-rue Typha angustifolia Narrow leaf cattail * Typha latifolia Broad leaf cattail * Typha latifolia Broad leaf cattail * Grasses, Rushes and Sedges				
Teucrium canadense Germander Thalictrum dasycarpum Tall meadow-rue Typha angustifolia Narrow leaf cattail Yiola cm1 Violet Grasses, Rushes and Sedges		•		
Tall meadow-rue Image: Stripping anguistifolia Narrow leaf cattail * Typha latifolia Broad leaf cattail * Viola cm1 Violet Image: Stripping anguistifolia * Grasses, Rushes Image: Stripping anguistifolia Broad leaf cattail * Grasses, Rushes Image: Stripping anguistifolia Broad leaf cattail * Grasses, Rushes Image: Stripping anguistifolia Broad leaf cattail * Carex lacustris Lake-sedge Image: Stripping anguistifolia Stripping anguistifolia Carex comosa Bristly sedge Image: Stripping anguistifolia Stripping anguistifolia Carex hystericina Porcupine sedge Image: Stripping anguistifolia Stripping anguistifolia Stripping anguistifolia Stripping anguistifolia Stripping anguistifolia Stripping anguistifolia Stripping anguistifolia Stripping anguistifolia Stripping anguistifolia Stripping anguistifolia Stripping anguistifolia Stripping anguistifolia Stripping anguistifolia Stripping anguistifolia Stripping anguistifolia Stripping anguistifolia Stripping anguistifolia Strippinge: Stripping anguistifolia Stripping angu	Stellaria	longifolia	Long-leaved chickweed	
Typha argustifolia Narrow leaf cattail * Typha latifolia Broad leaf cattail * Viola cml Violet * Grasses, Rushes and Sedges Calamagrostis canadensis Bluejoint * Calamagrostis canadensis Bluejoint * * Carex comosa Bristly sedge * * Carex comosa Bristly sedge * * Carex comosa Bristly sedge * * Carex hystericina Porcupine sedge * * Carex hystericina Porcupine sedge * * Carex interior Inland sedge * * Carex pellita Woolly sedge * * Cyperus odoratus Fragrant cyperus * * Dulichium arundinaceum Three-way sedge * * Eleocharis palustris Marks pikerush * * Leersia oryzoides Rice cut grass * *<	Teucrium	canadense		
Typha latifolia Broad leaf cattail Viola cm1 Violet Grasses, Rushes and Sedges Identify and the sedge Identify and the sedge Calamagrostis canadensis Bluejoint Identify and the sedge Carex lacustris Lake-sedge Identify and the sedge Carex stricta Tusssock-sedge Identify and the sedge Carex hystericina Porcupine sedge Identify and the sedge Carex hystericina Awl-fruited sedge Identify and the sedge Carex pellitia Woolly sedge Identify and the sedge Cyperus odoratus Fragrant cyperus Identify and the sedge Cyperus bipartitus Brook nut sedge Identify and the sedge Dulichium arundinaceum Three-way sedge Identify and the sedge Muhlenbergia glomerata Clustered muhly grass<	Thalictrum	dasycarpum	Tall meadow-rue	
Viola cml Violet Grasses, Rushes and Sedges Image: Sedges Image: Sedges Image: Sedges Calamagrostis candensis Bluejoint Image: Sedge Image: Sedge Carex lacustris Lake-sedge Image: Sedge <	Typha	angustifolia	Narrow leaf cattail	*
Grasses, Rushes and Sedges Image: Second		latifolia		
CalamagrostiscanadensisBluejointCarexlacustrisLake-sedgeCarexcomosaBristly sedgeCarexstrictaTusssock-sedgeCarexhystericinaPorcupine sedgeCarexhystericinaPorcupine sedgeCarexhystericinaPorcupine sedgeCarexinteriorInland sedgeCarexstipataAwl-fruited sedgeCarexstipataWoolly sedgeCarexpelliaWoolly sedgeCyperusodoratusFragrant cyperusCyperusbipartitusBrook nut sedgeDulichiumarundinaceumThree-way sedgeEleocharispalustrisMarsh spikerushLeersiaoryzoidesRicc cut grassMuhlenbergiaglomerataClustered muhly grassScirpusacutusHard-stemmed bulrushScirpusyalidusSoftstem bulrushZizaniapalustrisWild riceFerns and Fern AlliesEquipativeEquipativeyalustrisNorthern marsh-fernPhagrostisSiganteaRedtopRedtoplareaCockspur barnyard grassPhalarisarundinaceaRedtoplareaScirpusfluviatileWater horsetailPolygonumconvolvulusBlack bindweed*PolygonumconvolvulusBlack bindweed*RumexcrispusCorkspur barnyard grass*	Viola	cm1	Violet	
CarexlacustrisLake-sedgeCarexcomosaBristly sedgeCarexstrictaTusssock-sedgeCarexhystericinaPorcupine sedgeCarexhystericinaHayden's sedgeCarexhydeniiHayden's sedgeCarexinteriorInland sedgeCarexsipataAwl-fruited sedgeCarexpellitaWoolly sedgeCarexpellitaWoolly sedgeCyperusodoratusFragrant cyperusCyperusbiparitiusBrook nut sedgeDulichiumarundinaceumThree-way sedgeEleocharispalustrisMarsh spikerushLeersiaoryzoidesRice cut grassMuhlenbergiaglomerataClustered muhly grassPhragmitesacutusHard-stemmed bulrushScirpusacutusBiver bulrushScirpusyalidusSoftstem bulrushScirpuspalustrisWild riceFerns and Fern AlliesImage and arundinaceumThelypterispalustrisNorthern marsh-fernExotic Invasive Species - Do Not PlantAgrostisgiganteaRedtopRed canary-grass*PolygonumconvolvulusBlack bindweedPolygonumconvolvulusBlack bindweed*arundinaceaReed canary-grass*state Listed Rare Species - Do Not Plant Without a Permit	Grasses, Rushes	and Sedges		
CarexcomosaBristly sedgeCarexstrictaTusssock-sedgeCarexhystericinaPorcupine sedgeCarexhaydeniiHayden's sedgeCarexinteriorInland sedgeCarexstipataAwl-fruited sedgeCarexpellitaWoolly sedgeCarexpellitaWoolly sedgeCarexpellitaWoolly sedgeCarexpellitaWoolly sedgeCarexpellitaWoolly sedgeCyperusodoratusFragrant cyperusCyperusodoratusFragrant cyperusCyperuspalustrisBrook nut sedgeDulichiumarundinaceumThree-way sedgeEleocharispalustrisMarsh spikerushLeersiaoryzoidesRice cut grassMuhlenbergiaglomerataClustered muhly grassScirpusacutusHard-stemmed bulrushScirpusyalidusSoftstem bulrushScirpusyalidusSoftstem bulrushZizaniapalustrisWild riceFerns and Fern $IIIes$ EquisetumfluviatileWater horsetailThelypterispalustrisNorthern marsh-fernPhalarisgiganteaRedtop*PhalarisarundinaceaRedtop*PhalarisarundiaceaRedtop*PhalarisarundiaceaRedtop*PolygonumconvolvulusBlack bindweed*PolygonumconvolvulusBlack bin	Calamagrostis	canadensis	Bluejoint	
CarexstrictaTusssock-sedgeCarexhystericinaPorcupine sedgeCarexhaydeniiHayden's sedgeCarexinteriorInland sedgeCarexstipataAwl-fruited sedgeCarexpellitaWoolly sedgeCyperusodoratusFragrant cyperusCyperusodoratusFragrant cyperusCyperusbipartitusBrook nut sedgeDulichiumarundinaceumThree-way sedgeEleocharispalustrisMarsh spikerushLeersiaoryzoidesRice cut grassMuhlenbergiaglomerataClustered muhly grassScirpusacutusHard-stemmed bulrushScirpusvalidusSoftstem bulrushScirpuspalustrisWild riceFerns and Fern AlliesPalustrisEquisetumfluviatileWater horsetailPalustrisThelypterispalustrisNorthern marsh-fernPalustrisStiganaReedtopRedtop*PhalarisarundinaceaReed canary-grass*PolygonumconvolvulusBlack bindweed*RumexcrusguliCockspur baryease*State Listed Rare Species - Do Not Flant Without a Permit	Carex	lacustris	Lake-sedge	
CarexhystericinaPorcupine sedgeCarexhaydeniiHayden's sedgeCarexinteriorInland sedgeCarexstipataAwl-fruited sedgeCarexpellitaWoolly sedgeCarexpellitaWoolly sedgeCarexpellitaBrook nut sedgeCyperusodoratusFragrant cyperusCyperusbipartitusBrook nut sedgeDulichiumarundinaceumThree-way sedgeEleocharispalustrisMarsh spikerushLeersiaoryzoidesRice cut grassMuhlenbergiaglomerataClustered muhly grassScirpusacutusHard-stemmed bulrushScirpusyalidusSoftstem bulrushScirpuspalustrisWild riceFerns and Fern AlliesImage: second	Carex	comosa	Bristly sedge	
CarexhaydeniiHayden's sedgeCarexinteriorInland sedgeCarexsipataAwl-fruited sedgeCarexpellitaWoolly sedgeCarexpellitaWoolly sedgeCyperusodoratusFragrant cyperusCyperusbipartitusBrook nut sedgeDulichiumarundinaceumThree-way sedgeEleocharispalustrisMarsh spikerushLeersiaoryzoidesRice cut grassMuhlenbergiaglomerataClustered muhly grassPhragmitesaustralisCommon reedScirpusvalidusSoftstem bulrushScirpusyalidusSoftstem bulrushScirpusfluviatilisRiver bulrushZizaniapalustrisWild riceFerns and Fern AlliesImage: sedem se	Carex	stricta	Tusssock-sedge	
CarexinteriorInland sedgeCarexstipataAwl-fruited sedgeCarexpellitaWoolly sedgeCarexpellitaWoolly sedgeCyperusodoratusFragrant cyperusDulichiumarundinaceumThree-way sedgeEleocharispalustrisMarsh spikerushLeersiaoryzoidesRice cut grassMuhlenbergiaglomerataClustered muhly grassPhragmitesaustralisCommon reedScirpusacutusHard-stemmed bulrushScirpusfluviatilisRiver bulrushScirpuspalustrisWild riceFerns and Fern AllesEquisetumfluviatileWater horsetailThelypterisgianteaRedtopAgrostisgiaganteaRedtopAgrostisgiaganteaRedtopPhalarisarundinaceaPolygonumconvolvulusBlack bindweedRumexcrispuscurly dockState Listed Rare Species - Do Not Plant Without a Permit	Carex	hystericina	Porcupine sedge	
CarexstipataAwl-fruited sedgeCarexpellitaWoolly sedgeCyperusodoratusFragrant cyperusCyperusbipartitusBrook nut sedgeDulichiumarundinaceumThree-way sedgeEleocharispalustrisMarsh spikerushLeersiaoryzoidesRice cut grassMuhlenbergiaglomerataClustered muhly grassPhragmitesaustralisCommon reedscirpusacutusHard-stemmed bulrushScirpusyalidusSoftstem bulrushScirpusfluviatilisRiver bulrushZizaniapalustrisWild riceFerns and Fern AlliesNorthern marsh-fernEquisetumfluviatileWater horsetailThelypterisglaganteaRedtopAgrostisgiganteaRedtopPhalarisarundinaceaRed canary-grassPhalarisarundinaceaRed canary-grassPolygonumconvolvulusBlack bindweedRumexcrispuscurly dockState Listed Rare Species - Do Not Plant Without a Permit	Carex	haydenii	Hayden's sedge	
CarexstipataAwl-fruited sedgeCarexpellitaWoolly sedgeCyperusodoratusFragrant cyperusCyperusbipartitusBrook nut sedgeDulichiumarundinaceumThree-way sedgeEleocharispalustrisMarsh spikerushLeersiaoryzoidesRice cut grassMuhlenbergiaglomerataClustered muhly grassPhragmitesaustralisCommon reedscirpusacutusHard-stemmed bulrushScirpusyalidusSoftstem bulrushScirpusfluviatilisRiver bulrushZizaniapalustrisWild riceFerns and Fern AlliesNorthern marsh-fernEquisetumfluviatileWater horsetailThelypterisglaganteaRedtopAgrostisgiganteaRedtopPhalarisarundinaceaRed canary-grassPhalarisarundinaceaRed canary-grassPolygonumconvolvulusBlack bindweedRumexcrispuscurly dockState Listed Rare Species - Do Not Plant Without a Permit	Carex	interior	· · · ·	
CarexpellitaWoolly sedgeCyperusodoratusFragrant cyperusCyperusbipartitusBrook nut sedgeDulichiumarundinaceumThree-way sedgeEleocharispalustrisMarsh spikerushLeersiaoryzoidesRice cut grassMuhenbergiaglomerataClustered muhly grassPhragmitesaustralisCommon reedScirpusacutusHard-stemmed bulrushScirpusvalidusSoftstem bulrushScirpusplustrisWild riceFerns and Fern AlliesImage: Second	Carex	stipata		
CyperusodoratusFragrant cyperusCyperusbipartitusBrook nut sedgeDulichiumarundinaceumThree-way sedgeEleocharispalustrisMarsh spikerushLeersiaoryzoidesRice cut grassMuhlenbergiaglomerataClustered muhly grassPhragmitesaustralisCommon reedScirpusacutusHard-stemmed bulrushScirpusvalidusSoftstem bulrushScirpusfluviatilisRiver bulrushZizaniapalustrisWild riceFerns and Fern AlliesEquisetumfluviatileWater horsetailThelypterispalustrisNorthern marsh-fernExotic Invasive Species - Do Not PlantKernsarundinaceaRedtopPhalarisarundinaceaRed canary-grassPolygonumconvolvulusBlack bindweedRumexcrispuscurly dock*state Listed Rare Species - Do Not Plant Without a Permit	Carex			
CyperusbipartitusBrook nut sedgeDulichiumarundinaceumThree-way sedgeEleocharispalustrisMarsh spikerushLeersiaoryzoidesRice cut grassMuhlenbergiaglomerataClustered muhly grassPhragmitesaustralisCommon reedScirpusacutusHard-stemmed bulrushScirpusvalidusSoftstem bulrushScirpusfluviatilisRiver bulrushZizaniapalustrisWild riceFerns and Fern AlliesEquisetumfluviatileWater horsetailThelypterispalustrisNorthern marsh-fernExotic Invasive Species - Do Not PlantAgrostisgiganteaRedtopPhalarisarundinaceaReed canary-grass*PolygonumconvolvulusBlack bindweed*Rumexcrispuscurly dock*	Cyperus	odoratus	Fragrant cyperus	
DulichiumarundinaceumThree-way sedgeEleocharispalustrisMarsh spikerushLeersiaoryzoidesRice cut grassMuhlenbergiaglomerataClustered muhly grassPhragmitesaustralisCommon reedScirpusacutusHard-stemmed bulrushScirpusvalidusSoftstem bulrushScirpusfluviatilisRiver bulrushScirpusfluviatilisNiterePerns and Fern AlliesEquisetumfluviatileWater horsetailThelypterispalustrisStripsgiganteaRedtopAgrostisgiganteaRedtopPhalarisarundinaceaReed canary-grassPolygonumconvolvulusBlack bindweedRumexcrispuscurly dockState Listed Rare Species - Do Not Plant Without a Permit	Cyperus	bipartitus		
LeersiaoryzoidesRice cut grassMuhlenbergiaglomerataClustered muhly grassPhragmitesaustralisCommon reedScirpusacutusHard-stemmed bulrushScirpusvalidusSoftstem bulrushScirpusfluviatilisRiver bulrushScirpuspalustrisWild riceFerns and Fern AlliesEquisetumfluviatileWater horsetailThelypterispalustrisNorthern marsh-fernExotic Invasive Species - Do Not PlantAgrostisgiganteaReed canary-grassPhalarisarundinaceaReed canary-grassPolygonumconvolvulusBlack bindweedRumexcrispuscurly dockState Listed Rare Species - Do Not Plant Without a Permit	Dulichium	arundinaceum	Three-way sedge	
MuhlenbergiaglomerataClustered muhly grassPhragmitesaustralisCommon reed*ScirpusacutusHard-stemmed bulrush*ScirpusvalidusSoftstem bulrush*ScirpusfluviatilisRiver bulrush*ZizaniapalustrisWild rice*Ferns and Fern Allies**EquisetumfluviatileWater horsetail*ThelypterispalustrisNorthern marsh-fern*Exotic Invasive Species - Do Not Plant**AgrostisgiganteaRedtop*PhalarisarundinaceaReed canary-grass*PolygonumconvolvulusBlack bindweed*Rumexcrispuscurly dock*State Listed Rare Species - Do Not Plant Without a Permit*	Eleocharis	palustris	Marsh spikerush	
MuhlenbergiaglomerataClustered muhly grassPhragmitesaustralisCommon reed*ScirpusacutusHard-stemmed bulrush*ScirpusvalidusSoftstem bulrush*ScirpusfluviatilisRiver bulrush*ZizaniapalustrisWild rice*Ferns and Fern Allies**EquisetumfluviatileWater horsetail*ThelypterispalustrisNorthern marsh-fern*Exotic Invasive Species - Do Not Plant**AgrostisgiganteaRedtop*PhalarisarundinaceaReed canary-grass*PolygonumconvolvulusBlack bindweed*Rumexcrispuscurly dock*State Listed Rare Species - Do Not Plant Without a Permit*	Leersia	oryzoides	Rice cut grass	
PhragmitesaustralisCommon reed*ScirpusacutusHard-stemmed bulrushScirpusvalidusSoftstem bulrushScirpusfluviatilisRiver bulrushZizaniapalustrisWild riceFerns and Fern HilesgalustrisNorthern marsh-fernThelypterispalustrisNorthern marsh-fernAgrostisgiganteaRedtop*EchinochloacrusgalliCockspur barnyard grass*PolygonumconvolvulusBlack bindweed*Rumexcrispuscurly dock*State Listed Rare Species - Do Not Funt Without a Permit	Muhlenbergia			
ScirpusvalidusSoftstem bulrushImage: Softstem bulrushScirpusfluviatilisRiver bulrushImage: Softstem bulrushZizaniapalustrisWild riceImage: Softstem bulrushFerns and Fern Image: Softstem bulrushfluviatileWild riceEquisetumfluviatileWater horsetailImage: Softstem bulrushThelypterispalustrisNorthern marsh-fernImage: Softstem bulrushExotic Invasive Species - Do Not PlantExotic Invasive Species - Do Not Plant Without a PermitSoftstem burrushImage: Softstem burrushSoftstem > <td>australis</td> <td></td> <td>*</td>		australis		*
ScirpusvalidusSoftstem bulrushImage: Constraint of the state of th		acutus	Hard-stemmed bulrush	
ScirpusfluviatilisRiver bulrushImage: Constraint of the state of t		validus	Softstem bulrush	
ZizaniapalustrisWild riceFerns and Fern IIIesImage: Constraint of the section of		fluviatilis	River bulrush	
EquisetumfluviatileWater horsetailImage: Constant of the sector of the	Zizania	0	Wild rice	
EquisetumfluviatileWater horsetailImage: Constant of the sector of the	Ferns and Fern A	Allies		
ThelypterispalustrisNorthern marsh-fernFactor Invasive Species - Do Not PlantExotic Invasive Species - Do Not Plant Without a PermitAgrostisgiganteaRedtop*AgrostisgiganteaRedtop*EchinochloacrusgalliCockspur barnyard grass*PhalarisarundinaceaReed canary-grass*PolygonumconvolvulusBlack bindweed*Rumexcrispuscurly dock*State Listed Rare Species - Do Not Plant Without a Permit		1	Water horsetail	
Exotic Invasive Species - Do Not PlantAgrostisgiganteaRedtop*AgrostisgiganteaCockspur barnyard grass*EchinochloacrusgalliCockspur barnyard grass*PhalarisarundinaceaReed canary-grass*PolygonumconvolvulusBlack bindweed*Rumexcrispuscurly dock*State Listed Rare Species - Do Not Plant Without a Permit	1	2		
AgrostisgiganteaRedtop*AgrostisgiganteaRedtop*EchinochloacrusgalliCockspur barnyard grass*PhalarisarundinaceaReed canary-grass*PolygonumconvolvulusBlack bindweed*Rumexcrispuscurly dock*State Listed Rare Species - Do Not Plant Without a Permit		1	1	
AgrostisgiganteaRedtop*AgrostisgiganteaRedtop*EchinochloacrusgalliCockspur barnyard grass*PhalarisarundinaceaReed canary-grass*PolygonumconvolvulusBlack bindweed*Rumexcrispuscurly dock*State Listed Rare Species - Do Not Plant Without a Permit	Exotic Invasive Species - Do Not Plant			
EchinochloacrusgalliCockspur barnyard grass*PhalarisarundinaceaReed canary-grass*PolygonumconvolvulusBlack bindweed*Rumexcrispuscurly dock*State Listed Rare Species - Do Not Plant Without a Permit		-		*
Phalaris arundinacea Reed canary-grass * Polygonum convolvulus Black bindweed * Rumex crispus curly dock *		00	-	
Polygonum convolvulus Black bindweed * Rumex crispus curly dock * State Listed Rare Species - Do Not Plant Without a Permit		-	· · · ·	
Rumex crispus curly dock State Listed Rare Species - Do Not Plant Without a Permit				
State Listed Rare Species - Do Not Plant Without a Permit				
	Кител	crispus		
Decodon verticillatus waterwillow		-		
	Decodon	verticillatus	waterwillow	

105

Species Lists for Restoration			
NORTHERN WET MEADOW/CARR - SEDGE MEADOW TYPE			
G		from Dunevitz and Lane 2004)	
Genus	Species	Common Name	* = invasive species
Understory Trees	7		*
Acer Betula	negundo	Box elder	Ť
Bernita	papyrifera	Paper-birch	
Fraxinus	pennsylvanica	Green ash	
Larix	laricina	Tamarack	*
Populus	tremuloides americana	Quaking aspen	*
Ulmus		American elm	
Ulmus Sharaha	rubra	Slippery elm	
Shrubs	•	0 11 1 11	
Alnus	incana	Speckled alder	
Betula	pumila	Bog-birch	
Cornus	amomum	Silky dogwood	
Cornus	sericea verticillata	Red-osier dogwood	
Ilex Solice		Winterberry	
Salix Salix	bebbiana candida	Bebb's willow	
Salix Salix	discolor	Sage-leaved willow	
~		Pussy willow Heart-leaved willow	
Salix Salix	eriocephala exigua	Sandbar willow	
Salix	pedicellaris	Bog willow	
Salix	petiolaris	Slender willow	
Spiraea	alba	Meadowsweet	
Spiraea Spiraea	tomentosa	Steeple-bush	
Spiraea Forbs	iomeniosa	Steepie-busii	
	calamus	Course of file of	
Acorus Alisma	triviale	Sweet flag Ordinary water-plantain	
Alisma Anemone	canadensis	Canada anemone	
	americana	Groundnut	
Apios	sibiricum		
Apocynum	incarnata	Clasping dogbane Swamp milkweed	
Asclepias Aster	lanceolatus	Panicled aster	
Aster	borealis	Bog aster	
Aster	firmus	Red-stemmed aster	
Aster	umbellatus		
Bidens		Flat-topped aster	
Biaens Boehmeria	spp. cylindrica	Beggar-ticks False nettle	
Calla	palustris	Wild calla	
Caltha	palustris	Swamp marsh-marigold	
Campanula	aparinoides	Marsh bellflower	
Campanula Chelone	glabra	White turtlehead	
Cicuta	bulbifera	Bulb-bearing water-hemlock	
Cicuta	maculata		
Cirsium	muticum	Spotted water-hemlock Swamp thistle	
	canadensis	Horseweed	*
Conyza Echinocystis	lobata	Wild cucumber	
Epilobium	cm2	Willow-herb	
Epilobium Epilobium	cm1	Willow-herb	
Erechtites	hieracifolia	Pilewort	
Erigeron	philadelphicus	Philadelphia fleabane	
Eriocaulon	aquaticum	Pipewort	
Eriocaulon Eupatorium	maculatum	Spotted Joe-pye weed	
Eupatorium Eupatorium	perfoliatum	Common boneset	
Eupaiorium Fragaria	virginiana	Common strawberry	
Galium	trifidum	Three-cleft bedstraw	
Galium Galium	tinctorium	Small bedstraw	
Galium Galium	labradoricum	Marsh bedstraw	
Guillan	uoruuoricum	maish boushaw	

Genus Species Common Name * = invasive species Gentiana billingtonii Closed gentian	NORTHERN WET MEADOW/CARR - SEDGE MEADOW TYPE (modified from Dunevitz and Lane 2004)			
Geum aleppicum Yellow avens Idobraria psycodes Small purple fringed-orchid Helenium autummale Autums necexweed Helionthus giganteus Giant sunflower Hypericum majus Large St. John's-wort Impatiens spp. Touch-me-not Iris versicolor Northern blue Flag Lathyrus palaetris Marsh vetchling Lemna spp. Lesset duckweed Lycopus ampficans Cut-leaved bugleweed Lycopus apper Rough bugle-weed Lycopus apper Rough bugle-weed Lysimachia thyrsifora Tufied loosestrife Lysimachia terrestris Yellow loosestrife Lysimachia terrestris Common mini Menha arvensis Common mini Polygonum aggitatam Arcow-leaved tearthumb Polygonum sagitatam Arcow-leaved tearthumb Polygonum lanceolata Swamp lousewort Polygonum lancetaris Marsh cinquefoil Polygonum langethifolium Nodding smartweed Polygonum lapaetris Marsh cinquefoil Polygonum pensylonicus	Genus		· · · · · · · · · · · · · · · · · · ·	* = invasive species
Habenaria psycodes Small purple fringed-orchid Helenium autumnale Autums neezeweed Helenium gitan sunflower Impairens Hypericum majus Large St. John s-wort Impairens spp. Touch-me-not Iris versicolor Northern bule Flag Lathyrus palustris Marsh vecked Lycopus americanus Cut-leaved bugleweed Lycopus americanus Cut-leaved bugleweed Lycopus americanus Cut-leaved bugleweed Lysimachia thyrsiflora Tufted loosestrife Lysimachia therrestris Yellow loosestrife Lysimachia tarceolata Swamp lousewort Pila aproplat Sump lousewort Polygonum anglitatam Arrow-leaved tearthumb Polygonum padustris Marsh cinquefoil Polygonum padustris Marsh cinquefoil Polygonum padustris Marsh cinquefoil Polygonum padustris Marsh cinquefoil	Gentiana	billingtonii	Closed gentian	
HeleniumautumnaleAutumn sneczeweedHelianthusgiganteusGiant sunflowerHopatiensgiganteusGiant sunflowerInpatiensspp.Touch-me-notIrisversicolorNorthern blue FlagLathyruspalastrisMarsh vetchlingLemnaspp.Lesset duckweedLycopusamericanusCut-leaved bugleweedLycopusamericanusCut-leaved bugleweedLycopusasperRough bugle-weedLysimachiaterrestrisYellow loosestrifeLysimachiaterrestrisYellow pootsetifeMenthaarvensisCommon mintMapharInteumYellow poot-lilyPolygonumaggittatumArrow-leaved tearthumbPolygonumsagittatumArrow-leaved tearthumbPolygonumpunctatamDoted smartweedPolygonumlpalastrisMarsh cinquefoilPolygonumhydropiperoidesMild water-pepperPotentillanorvegicaRough cinquefoilPotentillanorvegicaRough cinquefoilPotentillanorvegicaRough cinquefoilRumexorbiculatusGreat water dockSagittarialatifoliaBroad-leaved arrowheadSagittarialatifoliaBroad-leaved arrowheadSagittariagalariculatusGreat water dockSagittariagalariculatusGreat water dockSagittariagalariculatusGreat water dockSagittariagalariculatusStarry fal	Geum	aleppicum	Yellow avens	
Helianthus giganteus Giant sunflower Hypericum majus Large St. John's-wort Impatiens spp. Touch-me-not Iris versicolor Northern blue Flag Lathyrus palustris Marsh vetchling Lathyrus palustris Marsh vetchling Largens americanus Cut-leaved bugleweed Lycopus americanus Cut-leaved bugleweed Lycopus americanus Cut-leaved bugleweed Lysimachia tryversits Yellow loosestrife Jysimachia terrestris Yellow pond-iliy Pedicularis lanceolata Swamp lousewort Pilea spp. Clearweed Polygonum amphibium Water smartweed Polygonum punctatum Dotted smartweed Polygonum punctatum Nodding smartweed Polygonum punctatus Rough cinquefoil Polygonum punctatus Bristly buttercup Runex orbiculatus Great water dock Sagitaria Luipolia Broad-leaved arowhead Sayif	Habenaria	psycodes	Small purple fringed-orchid	
Hypericum majus Large St. John's-wort Impatiens spp. Touch-me-not Iris versicolor Northem blue Flag Lathyrus palustris Marsh vetchling Lenma spp. Lesser duckweed Lycopus americanus Cut-leaved bugleweed Lycopus asper Rough bugle-weed Lycopus asper Rough bugle-weed Lycopus asper Yellow loosestrife Lysimachia terrestris Yellow pond-lily Pedicularis lanceolata Swamp lousewort Pilea spp. Clearweed Polygonum angihibiam Water smartweed Polygonum sagitatum Arow-leaved tearthumb Polygonum hydropiperoides Mild water-pepper Polygonum hydropiperoides Mild water-pepper Poleantilla norvegica Rough cinquefoil Promathemum virginianum Virginia mountain-mint Runnculus pensylvanicus Broad-leaved arowhead <t< td=""><td>Helenium</td><td>autumnale</td><td>Autumn sneezeweed</td><td></td></t<>	Helenium	autumnale	Autumn sneezeweed	
Impatiens spp. Touch-me-not Iris versicolor Northern blue Flag Lathyrus palastris Marsh vetchling Lathyrus palastris Marsh vetchling Lemna spp. Lesser duckweed Lycopus amflorus Northern bugleweed Lycopus asper Rough bugle-weed Lysimachia thyrsiflora Tufted loosestrife Lysimachia thyrsiflora Tufted loosestrife Mentha arvensis Common mint Nuphar Inteum Yellow loosestrife Pedicularis kanceolata Swamp lousewort Pilea spp. Clearweed Polygonum anglitatum Arrow-leave dearthumb Polygonum gattatum Arrow-leave dearthumb Polygonum lapathifolium Nodding smartweed Polygonum lapathifolium Noding smartweed Polygonum palastris Marsh cinquefoil Potentilla palastris Marsh cinquefoil Potentilla palastris Bristly buttercup Rubus p	Helianthus	giganteus	Giant sunflower	
Impatiensspp.Touch-me-notIrisversicolorNorthern blue FlagLathyruspalustrisMarsh vetchlingLemnaspp.Lesser duckweedLycopusampiroranusCut-leaved bugleweedLycopusampericanusCut-leaved bugleweedLysimachiathyrsifloraTufted loosestrifeLysimachiathyrsifloraTufted loosestrifeLysimachiaterrestrisYellow loosestrifeMenthaarvensisCommon mintNupharlateumYellow loosestrifePedicularislanceolataSwamp lousewortPileaspp.ClearweedPolygonumamphibiamWater smartweedPolygonumpantatumDotted smartweedPolygonumpalustrisMarsh cinquefoilPolygonumlapathifoliamNodding smartweedPolygonumlapatrisMarsh cinquefoilPorenntillapalustrisMarsh cinquefoilPorenntillapalustrisBristly buttercupRubuspubescensDwarf raspberryRubuspubescensDwarf raspberrySatifragapensylvanicusBristly buttercupStatifragagensylvanicusStarty fass Solomon's-sealSolidagocanadensisCanada goldenrodSolidagogigenteaGiant bur-reedSolidagogigenteaGiant bur-reedSolidagogigenteaGiant bur-reedSolidagogigenteaGiant bur-reedSolidagogigentea </td <td>Hypericum</td> <td>majus</td> <td>Large St. John's-wort</td> <td></td>	Hypericum	majus	Large St. John's-wort	
IrisversicolorNorthern blue FlagLathyruspalustrisMarsh vetchlingLannaspp,Lesser duckweedLycopusuniflorusNorthern bugleweedLycopusamericanusCut-leaved bugleweedLycopusamericanusCut-leaved bugleweedLycopusasperRough bugle-weedLysimachiathyrsifloraTufted loosestrifeLysimachiaterrestrisYellow loosestrifeMenhaarvensisCommon mintNapharluteumYellow pond-iliyPedicularislanceolataSwamp lousewortPileaspp,ClearveedPolygonumangthibiumWater smartweedPolygonumpuberksrisMarsh cinquefoilPolygonumlupathifoliumNodding smartweedPolygonumlupathifoliumNodding smartweedPolygonumlupathifoliumNodding smartweedPolygonumlupathifoliumNoding smartweedPolygonumvirginianuumVirginia mountain-mintRonnuculuspensylvanicusBristly buttercupRunneculuspensylvanicusGreat water dockSagittarialatifofiaBroad-leaved arowheadSagittarialatifofiaBroad-leaved arowheadSauliforastarty false Solomon's-sealSolidagogigaericulataMarsh skullcapSiliacinastellataStarty false Solomon's-sealSolidagogigaenteaGiant bur-reedSolidagogigaenteaGiant bur-reed <td>Impatiens</td> <td>spp.</td> <td></td> <td></td>	Impatiens	spp.		
Lemma spp. Lesser duckweed Lycopus unifforus Northern bugleweed Lycopus americanus Cut-leaved bugleweed Lysimachia thyrsiffora Tufted loosestrife Lysimachia thyrsiffora Tufted loosestrife Mentha arvensis Common mint Nuphar luteum Yellow pond-lily Pedicularis lanceolata Swamp lousewort Pilea spp. Clearweed Polygonum amphibium Water smartweed Polygonum publicatum Arrow-leaved tearthumb Polygonum publicaturis Marsh cinquefoil Polygonum hydropiperoides Mild water-pepper Polostilla norvegica Rough cinquefoil Potentilla norvegica Rough cinquefoil Pycnanthemum virginianum Virginia mountain-mint Ratus publicaturis Great water dock Sagittaria latifolia Broad-leaved arrowhead Saxifraga pensylvanicus Swamp saxifrage Scutellaria galericulata Marh skullcap	-		Northern blue Flag	
Lemna spp. Lesser duckweed Lycopus unijforus Northern bugleweed Lycopus asper Rough bugle-weed Lysimachia thyrsiffora Tufted loosestrife Lysimachia thyrsiffora Tufted loosestrife Menha arvensis Common mint Nuphar luteum Yellow pond-lily Pedicularis lanceolata Swamp lousewort Pilea spp. Clearweed Polygonum anghibium Water smartweed Polygonum pudstris Mark veed Polygonum pudstris Mark veed Polygonum hydropiperoides Mild water-pepper Potentilla norvegica Rough cinquefoil * Pycnanthemum virginianum Virginia mountain-mint Ramuculus Ramuculus Ratus pubscens Dwarf raspberry Ratus Ratus Sagittaria latifolia Broad-leaved arrowhead Saxifraga pensylvanicus Satxifraga pensylvanicus Swamp saxifrage Scutellaria Sadielenrod Scutaitai Sat	Lathyrus	palustris	Marsh vetchling	
LycopusuniflorusNorthern bugleweedLycopusamericanusCut-leaved bugleweedLycopusamericanusCut-leaved bugleweedLysimachiathyrsifloraTufted loosestrifeLysimachiaterrestrisYellow loosestrifeMenhaarvensisCommon mintNupharluteumYellow pond-lilyPedicularislanceolataSwamp lousewortPileaspp.ClearweedPolygonumamphibiumWater smartweedPolygonumanghibiumArrow-leaved tearthumbPolygonumlapahifoliumNodding smartweedPolygonumlapahifoliumNodding smartweedPolygonumlapahifoliumNodding smartweedPolygonumlapahifoliumVirginia mountain-mintPotentillanorvegicaRough cinquefoilPotentillanorvegicaRough cinquefoilPycnanthemumvirginianumVirginia mountain-mintRamexorbiculatusGreat water dockSagitarialatifoliaBroad-leaved arrowheadSagitarialatifoliaBroad-leaved arrowheadScutellariagalericulataMarsh skullcapStudlagocanadensisCanada goldenrodSolidagocanadensisCanada goldenrodSolidagocanadensisCanada goldenrodSolidagocanadenseGermanderThaicriandaycarpumTall meadow-rueTradenumfraseriMarsh St. Jon's-wortTyphalatifoliaBroad lea	Lemna	spp.	-	
LycopusamericanusCut-leaved bugleweedLycopusasperRough bugle-weedLysinachiathyrsifloraTufted loosestrifeLysinachiaterrestrisYellow loosestrifeMenthaarvensisCommon mintNupharlateumYellow pond-lilyPedicularislanccolataSwamp lousewortPileaspp.ClearweedPolygonumamphibiumWater smartweedPolygonumpunctatumDotted smartweedPolygonumpunctatumDotted smartweedPolygonumpunctatumWild water-pepperPolygonumlapathifoliumNdding smartweedPolygonumkarsinaumVirginia mountain-mintRaunuculuspensylvanicusBristly buttercupRunuculuspensylvanicusGreat water dockSagittarialapitifoliaBroad-leaved arrowheadSayifragapensylvanicaSwamp saxifrageScutellariagalericulataMarsh skullcapSautarialaterifloraMad-dog skullcapStaldagocanadensisCanada goldenrodSolidagogianteaGiant goldenrodStaltrialaterifloraMarsh skullcapStellarialaterifloraMarsh skullcapStellariastellatiaStarry false Solomon's-sealStaldagocanadensisCanada goldenrodStaldagogianteaGiant goldenrodStellarialaterifloraMarsh SolucePhyhalatejoliaBroaverue <td< td=""><td>Lycopus</td><td></td><td>Northern bugleweed</td><td></td></td<>	Lycopus		Northern bugleweed	
LycingusasperRough bugle-weedLysinachiathyrsifloraTufted loosestrifeLysinachiaterrestrisYellow loosestrifeMenhaarvensisCommon mintNupharluteumYellow pond-lilyPedicularislanceolataSwamp lousewortPileaspp.ClearweedPolygonumamphibiumWater smartweedPolygonumsagittatumArrow-leaved tearthumbPolygonumpatahtifoliumNotding smartweedPolygonumlapathifoliumNotding smartweedPolygonumlapathifoliumNotding smartweedPolygonumlapathifoliumNotding smartweedPolygonumlapathifoliumNotding smartweedPolygonumlapathifoliumNotding smartweedPolygonumlapathifoliumNotding smartweedPolygonumpatstrisMarsh cinquefoil*respiceRough cinquefoil*secresDwarf raspberryRumexorbiculatusGreat water dockSagittarialatifoliaBroad-leaved arrowheadSavifragapensylvanicaSwamp saxifrageScutellarialaterifloraMad-dog skullcapSiladoocanadensisCanada goldenrodSolidagogiganteaGiant goldenrodSolidagogiganteaGiant goldenrodSolidagogiganteaGiant goldenrodStellarialongifoiaLong-leaved chickweedThalictrumcanadenseGermanderThalictr	Lycopus		Cut-leaved bugleweed	
LysimachiathyrsifloraTuffed loosestrifeLysimachiaterrestrisYellow loosestrifeMenthaarvensisCommon mintMupharInteumYellow pond-lilyPedicularislanceolataSwamp lousewortPileaspp.ClearweedPolygonumamphibiumWater smartweedPolygonumgatitatumArrow-leaved tearthumbPolygonumpunctatumDotted smartweedPolygonumhydropiperoidesMild water-pepperPolygonumhydropiperoidesMild water-pepperPotentillapalustrisMarsh cinquefoil***PycnanthemumvirginianumVirginia mountain-mintRaunculuspensylvanicusBristly buttercupRubuspubescensDwarf raspberryRubuspubescensDwarf sayberryScutellarialatifoliaBroad-leaved arrowheadSazifragapensylvanicaSwamp saxifrageScutellariastellataStary false Solomon's-sealSolidagogiganteaGiant bur-reedSolidagogiganteaGiant bur-reedStachrogpalustrisWoundwortStellarialatifoliaBroad-leaved chickweedTraidenumfraseriMad-dog skullcapSurilacinastellataStary false Solomon's-sealSolidagogiganteaGiant bur-reedStarbyspalustrisWoundwortStellarialongifoliaNarrow leaf cattail*Triade	· ·	asper		
Lysimachia terrestris Yellow loosestrife Mentha arvensis Common mint Nuphar Inteum Yellow ponl-lily Pedicularis Ianceolata Swamp lousewort Pilea spp. Clearweed Polygonum amphibium Water smartweed Polygonum punctatum Dotted smartweed Polygonum lapathifolium Nodding smartweed Polygonum lapathifolium Nodding smartweed Polygonum hydropiperoides Mill water-pepper Potentilla norvegica Rough cinquefoil * Potentilla norvegica Rough cinquefoil * Runnculus pensylvanicus Bristly buttercup Ruhus Rubescens Dwarf raspberry Rumex orbiculatus Great water dock Sagitriga Iatifolia Broad-leaved arrowhead Scutellaria galericulata Marsh skullcap Scutellaria Iateriflora Mad-dog skullcap Silan suave Water-parsnip Silan Solidago <td>Lysimachia</td> <td>*</td> <td></td> <td></td>	Lysimachia	*		
NupharInterimYellow pond-lilyPedicularislanceolataSwamp lousewortPileaspp.ClearweedPolygonumargittatumArrow-leaved tearthumbPolygonumsagittatumArrow-leaved tearthumbPolygonumpunctatumDotted smartweedPolygonumlapathifoliumNodding smartweedPolygonumlapathifoliumNodding smartweedPolygonumlapathifoliumNodding smartweedPotentillapalustrisMarsh cinquefoilPotentillanorvegicaRough cinquefoilPotentillanorvegicaRough cinquefoilRanunculuspensylvanicusBristly buttercupRunuculuspensylvanicusBristly buttercupRunuculuspensylvanicaSwamp saxifrageSagittarialatifoliaBroad-leaved arrowheadSaxifrogapensylvanicaSwamp saxifrageScutellariagalericulataMarsh skullcapStullariatalerifloraMad-dog skullcapSiluastellataStarry false Solomon's-sealSolidagocanadensisCanada goldenrodSolidagogiganteaGiant goldenrodStellrialongifoliaLong-leaved chickweedTriadenumfraseriMarsh St. John's-wortTriadenumfraseriMarsh St. John's-wortTyphaangstifoliaNarrow leaf cattailYoyhalatifoliaBroad-leaved leaf cattailYoyhalatifoliaBroad-leaf voletYohaa	Lysimachia		Yellow loosestrife	
NupharInterimYellow pond-lilyPedicularislanceolataSwamp lousewortPileaspp.ClearweedPolygonumargittatumArrow-leaved tearthumbPolygonumsagittatumArrow-leaved tearthumbPolygonumpunctatumDotted smartweedPolygonumlapathifoliumNodding smartweedPolygonumlapathifoliumNodding smartweedPolygonumlapathifoliumNodding smartweedPotentillapalustrisMarsh cinquefoilPotentillanorvegicaRough cinquefoilPotentillanorvegicaRough cinquefoilRanunculuspensylvanicusBristly buttercupRunuculuspensylvanicusBristly buttercupRunuculuspensylvanicaSwamp saxifrageSagittarialatifoliaBroad-leaved arrowheadSaxifrogapensylvanicaSwamp saxifrageScutellariagalericulataMarsh skullcapStullariatalerifloraMad-dog skullcapSiluastellataStarry false Solomon's-sealSolidagocanadensisCanada goldenrodSolidagogiganteaGiant goldenrodStellrialongifoliaLong-leaved chickweedTriadenumfraseriMarsh St. John's-wortTriadenumfraseriMarsh St. John's-wortTyphaangstifoliaNarrow leaf cattailYoyhalatifoliaBroad-leaved leaf cattailYoyhalatifoliaBroad-leaf voletYohaa				
PedicularislanceolataSwamp lousewortPileaspp.ClearweedPolygonumamphibiumWater smartweedPolygonumpunctatumDotted smartweedPolygonumpunctatumDotted smartweedPolygonumlapathifoliumNodding smartweedPolygonumlapathifoliumNodding smartweedPolygonumlapathifoliumNodding smartweedPolygonumlapathifoliumNodding smartweedPotentillapalustrisMarsh cinquefoilPotentillanorvegicaRough cinquefoilPotentillanorvegicaRough cinquefoilPycnanthemumvirginianumVirginia mountain-mintRumuculuspensylvanicusBristly buttercupRumexorbiculatusGreat water dockSagittarialatifoliaBroad-leaved arrowheadSaxifragapensylvanicaSwamp saxifrageScutellariagalericulataMarsh skulcapStunsuaveWater-parsnipSilunsuaveWater-parsnipSolidagocanadensisCanada goldenrodSolidagogiganteaGiant goldenrodSolidagogiganteaGiant poldenrodStellarialongifoliaLong-leaved chickweedTeucriumcanadenseGermanderThalictrumdasycarpumTall meadow-rueTriadenumfraseriMarsh St. John's-wortTriadenumfraseriMarsh St. John's-wortTridecumcanadaStinging nettle				
Pileaspp.ClearweedPolygonumamphibiumWater smartweedPolygonumsagittatumArrow-leaved tearthumbPolygonumpunctatumDotted smartweedPolygonumlapathifoliumNodding smartweedPolygonumlapathifoliumNodding smartweedPolygonumlapathifoliumNodding smartweedPolygonumhapathifoliumNodding smartweedPotentillapalustrisMarsh cinquefoilPotentillaporvegicaRough cinquefoilPotentillaporvegicaRough cinquefoilRunuculuspensylvanicusBristly buttercupRunuculuspensylvanicusBristly buttercupRunueorbiculatusGreat water dockSagittarialatifoliaBroad-leaved arrowheadSaxifragapensylvanicaSwamp saxifrageScutellariagalericulataMark-dog skullcapStutterinagalericulataStarry false Solomon's-sealSolidagocianadensisCanada goldenrodSolidagogiganteaGiant poldenrodSparganiumeurycarpumGiant bur-reedStachyspalustrisWoundwortTriadenumfraseriMarks St. John's-wortTriadenumfraseriMarks St. John's-wortTridachumforaseriMarks St. John's-wortTridachumforaseriMarks St. John's-wortTridachumforaseriMarks St. John's-wortTyphaangstifoliaBlue vervainVeronicas	-			
PolygonumamphibiumWater smartweedPolygonumsagittatumArrow-leaved tearthumbPolygonumpunctatumDotted smartweedPolygonumlapathifoliumNodding smartweedPolygonumhydropiperoidesMild water-pepperPotentillapalustrisMarsh cinquefoilPotentillanorvegicaRough cinquefoilPotentillanorvegicaRough cinquefoilPycnanthemumvirginianumVirginia mountain-mintRanunculuspensylvanicusBristly buttercupRumexorbiculatusGreat water dockSagittarialatifoliaBroad-leaved arrowheadSavifragapensylvanicaSwamp saxifrageScutellariagalericulataMarsh skullcapScutellarialaterifloraMad-dog skullcapSilansuaveWater-parsnipSmilacinastellataStarry false Solomon's-sealSolidagogiganteaGiant goldenrodSolidagogiganteaGiant goldenrodStachyspalustrisWoudwortStellarialongifoliaLong-leaved chickweedTriadenumfraseriMarsh St. John's-wortTriadenumfraseriMarsh St. John's-wortTriadenumfraseriMarsh St. John's-wortTriadenumfraseriMarsh St. John's-wortTriadenumfraseriMarsh St. John's-wortTriadenumfraseriMarsh St. John's-wortTyphaangstifoliaNarrow leaf cattailVerbena <td></td> <td></td> <td>*</td> <td></td>			*	
PolygonumsagittatumArrow-leaved tearthumbPolygonumpunctatumDotted smartweedPolygonumlapathifoliumNodding smartweedPolygonumhydropiperoidesMild water-pepperPotentillapalustrisMarsh cinquefoilPotentillanorvegicaRough cinquefoilPotentillanorvegicaRough cinquefoilPotentillanorvegicaRough cinquefoilRanuculuspensylvanicusBristly buttercupRumexorbiculatusGreat water dockSagittarialatifoliaBroad-leaved arrowheadSagittarialatifoliaBroad-leaved arrowheadScutellariagalericulataMarsh skullcapScutellariagalericulataMarsh skullcapSiumsuaveWater-parsnipSimacinastellataStarry false Solomon's-sealSolidagocanadensisCanada goldenrodSparganiumeurycarpumGiant bur-reedStellarialongifoliaLong-leaved chickweedStellarialongifoliaLong-leaved chickweedThalictrumdasycarpumTall meadow-rueTriadenumfraseriMarsh St. John's-wortTriadenumfraseriMarsh speedwellVirlacm2VioletViolarenifoliaBlue vervainGrantoStarty false SupportStartyStartingGiant bur-reedStartyStartingGiant bur-reedStartyStellarialongifoliaNarrow leaf cattail				
DolygonumpunctatumDotted smartweedPolygonumlapathifoliumNodding smartweedPolygonumhydropiperoidesMild water-pepperPotentillapalustrisMarsh cinquefoilPotentillanorvegicaRough cinquefoilPyrnanthemumvirginianumVirginia mountain-mintRanunculuspensylvanicusBristly buttercupRubuspubescensDwarf raspberryRumexorbiculatusGreat water dockSagittarialatifoliaBroad-leaved arrowheadSaxifragapensylvanicaSwamp saxifrageScutellariagalericulataMash skullcapSilumsuaveWater-parsnipSiluacinastellataStarry false Solomon's-sealSolidagocanadensisCanada goldenrodSparganiumeurycarpumGiant goldenrodStachyspalustrisWoundwortStaltrialongifoliaLong-leaved chickweedTriadenumfraseriMarsh St. John's-wortTriadenumfraseriMarsh St. John's-wortTriadenumfraseriMarsh St. John's-wortTriadenumfraseriMarsh St. John's-wortTriadenumfraseriMarsh speedwellVerbenahastataBlue vervainViolacm2VioletViolarenifoliaKidney-leaf violetViolarenifoliaKidney-leaf violetCalamagrostiscanadensisElupinCalamagrostiskidney-leaf violetStalts <td></td> <td></td> <td></td> <td></td>				
PolygonumlapathifoliumNodding smartweedPolygonumhydropiperoidesMild water-pepperPotentillapalustrisMarsh cinquefoilPotentillanorvegicaRough cinquefoilPycnanthemumvirginiamumVirginia mountain-mintRanunculuspensylvanicusBristly buttercupRubuspubescensDwarf raspberryRumexorbiculatusGreat water dockSagittarialatifoliaBroad-leaved arrowheadSaxifragapensylvanicaSwamp saxifrageScutellariagalericulataMarsh skullcapScutellariagalericulataMath og skullcapSiumsuaveWater-parsnipSmilacinastellataStarry false Solomon's-sealSolidagocanadensisCanada goldenrodSparganiumeurycarpumGiant bur-reedStellarialongifoliaLong-leaved chickweedTeucriumcanadenseGermanderThalictrumdasycarpumTall meadow-rueTriadenumfraseriMarsh St. John's-wortTyphalatifoliaBroad leaf cattailVerbenahastataBlue vervainViolacm2VioletViolarenifoliaKidney-leaf voiletViolarenifoliaKidney-leaf voiletMarsh shortStellataSterry falseSolidagoscutterinGiant bur-reedStellarialongifoliaLong-leaved chickweedFriadenumfraseriMarsh St. John's-wort <td></td> <td></td> <td></td> <td></td>				
PolygonumhydropiperoidesMild water-pepperPotentillapalustrisMarsh cinquefoilPotentillanorvegicaRough cinquefoilPotentillanorvegicaRough cinquefoilPotentillanorvegicaRough cinquefoilRanunculuspensylvanicusBristly buttercupRanunculuspensylvanicusBristly buttercupRumexorbiculatusGreat water dockSagittarialatifoliaBroad-leaved arrowheadSaxifragapensylvanicaSwamp saxifrageScutellariagalericulataMarsh skullcapScutellarialaterifloraMad-dog skullcapSilumsuaveWater-parsnipSmilacinastellataStarry false Solomon's-sealSolidagocanadensisCanada goldenrodSpaganiumeurycarpumGiant bur-reedStellarialongifoliaLong-leaved chickweedTeucriumcanadenseGermanderThalictrumdasycarpumTall meadow-rueTriadenumfraseriMarsh St. John's-wortTyphalatifoliaBroad leaf cattailYophalatifoliaBiue vervainVerbenahastataBlue vervainVeronicascutellataMarsh speedwellViolacm2VioletViolarenifoliaKidney-leaf violetKachysscutellataBlue vervainTalidenumfraseriMarsh speedwellViolacm2VioletViolacm2Violet<		1		
PotentillapalustrisMarsh cinquefoilPotentillanorvegicaRough cinquefoil*PycnanthemumvirginianumVirginia mountain-mintRanunculuspensylvanicusBristly buttercupRubuspubescensDwarf raspberryRumexorbiculatusGreat water dockSagittarialatifoliaBroad-leaved arrowheadSaxifragapensylvanicaSwamp saxifrageScutellariagalericulataMarsh skullcapScutellarialaterifloraMad-dog skullcapSiumsuaveWater-parsnipSolidagocanadensisCanada goldenrodSolidagogiganteaGiant goldenrodSolidagogiganteaGiant goldenrodStellarialongifoliaLong-leaved chickweedTeueriumcanadenseGermanderThalictrumdasycarpumTall meadow-rueTriadenumfraseriMarsh St. John's-wortTyphaangstifoliaNarrow leaf cattail*VerbenahastataBlue vervainViolacm2VioletViolarenifoliaKidney-leaf violetViolacm1Kidney-leaf violetRough cingu cingu cingu cingusfingu cingu cingusRough cingu		1 5	e e	
PotentillanorvegicaRough cinquefoil*PycnanthemumvirginianumVirginia mountain-mintRanunculuspensylvanicusBristly buttercupRubuspubescensDwarf raspberryRumexorbiculatusGreat water dockSagittarialatifoliaBroad-leaved arrowheadSagittarialatifoliaBroad-leaved arrowheadSagittariagalericulataMarsh skullcapScutellariagalericulataMarsh skullcapScutellarialaterifloraMad-dog skullcapSiumsuaveWater-parsnipSmilacinastellataStarry false Solomon's-sealSolidagocanadensisCanada goldenrodSparganiumeurycarpumGiant bur-reedStellarialongifoliaLong-leaved chickweedTraidenumfraseriMarsh St. John's-wortTriadenumfraseriMarsh St. John's-wortTyphalatifoliaBroad lea cattailVerbenahastataBlue vervainVerbenahastataBlue vervainViolacm2VioletViolacm2VioletViolacm2VioletStilawscutellataRough bent-grassBreonusciliatusFringed bromeCanaagorstiscanadensisBluejoint				
PycnanthemumvirginianumVirginia mountain-mintRanunculuspensylvanicusBristly buttercupRuhuspubescensDwarf raspberryRumexorbiculatusGreat water dockSagittarialatifoliaBroad-leaved arrowheadSaxifragapensylvanicaSwamp saxifrageScutellariagalericulataMarsh skullcapScutellarialaterifloraMad-dog skullcapStumsuaveWater-parsnipSmilacinastellataStarry false Solomon's-sealSolidagocanadensisCanada goldenrodSparganiumeurycarpumGiant bur-reedStachyspalustrisWoundwortStellarialongifoliaLong-leaved chickweedTriadenumfraseriMarsh St. John's-wortTriadenumfraseriMarsh St. John's-wortTyphalatifoliaBroad leaf cattailVerbenahastataBlue vervainViolacm2VioletViolarenifoliaKidney-leaf violetViolarenifoliaKidney-leaf violetAgrostishyemalisRough bent-grassBromusciliatusFringed bromeCanaagrostisStarging mettleFaranceFringed bromeCalamagrostiscanadensisBueyointFringed brome		×		*
RanunculuspensylvanicusBristly buttercupRubuspubescensDwarf raspberryRumexorbiculatusGreat water dockSagittarialatifoliaBroad-leaved arrowheadSagittarialatifoliaBroad-leaved arrowheadSaxifragapensylvanicaSwamp saxifrageScutellariagalericulataMarsh skullcapScutellarialaterifloraMad-dog skullcapScutellarialaterifloraMad-dog skullcapSilumsuaveWater-parsnipSmilacinastellataStarry false Solomon's-sealSolidagogiganteaGiant goldenrodSolidagogiganteaGiant goldenrodStellarialongifoliaLong-leaved chickweedStellarialongifoliaLong-leaved chickweedTeucriumcanadenseGermanderThalictrumdasycarpumTall meadow-rueTriadenumfraseriMarsh St. John's-wortTyphalatifoliaBroad leaf cattailVerbenahastataBlue vervainVerbenahastataBlue vervainViolacm2VioletViolarenifoliaKidney-leaf violetGrasses, Rushes and SedgesAgrostisBromusciliatusFringed bromeCalamagrostiscanadensisBluejoint		0		
RubuspubescensDwarf raspberryRumexorbiculatusGreat water dockSagittarialatifoliaBroad-leaved arrowheadSagittarialatifoliaBroad-leaved arrowheadSaxifragapensylvanicaSwamp saxifrageScutellariagalericulataMarsh skullcapScutellarialaterifloraMad-dog skullcapScutellarialaterifloraMad-dog skullcapSiumsuaveWater-parsnipSmilacinastellataStarry false Solomon's-sealSolidagocanadensisCanada goldenrodSolidagogiganteaGiant goldenrodSolidagogiganteaGiant bur-reedShery falsepalustrisWoundwortStellarialongifoliaLong-leaved chickweedTeucriumcanadenseGermanderThalictrumdasycarpumTall meadow-rueTriadenumfraseriMarsh St. John's-wortTyphalatifoliaBroad leaf cattailVerbenahastataBlue vervainVerbenakastataBlue vervainViolacm2VioletViolarenifoliaKidney-leaf violetGrasses, Rushes and SecgesAgrostisBromusciliatusFringed bromeCalamagrostiscanadensisBluejoint	-	0		
RumexorbiculatusGreat water dockSagittarialatifoliaBroad-leaved arrowheadSaxifragapensylvanicaSwamp saxifrageScutellariagalericulataMarsh skullcapScutellarialaterifloraMad-dog skullcapSumsuaveWater-parsnipSmilacinastellataStarry false Solomon's-sealSolidagocanadensisCanada goldenrodSolidagogiganteaGiant goldenrodSparganiumeurycarpumGiant bur-reedStellarialongifoliaLong-leaved chickweedTeucriumcanadenseGermanderThalictrumdasycarpumTall meadow-rueTriadenumfraseriMarsh St. John's-wortTyphalatifoliaBroad leaf cattailVerbenahastataBlue vervainVeronicascullataMarsh speedwellViolacm2VioletViolarenifoliaKidney-leaf violetViolacm2Sitnigin nettleRaysosishyemalisRough bent-grassBromusciliatusFringed bromeCalamagrostiscanadenseErumeStellariahyemalisBue vervainStellariahyemalisBue vervainStellariahastataBlue vervainStellatStinging nettle*StellatStinging nettle*StellatScuellataMarsh speedwellStolaccm2VioletStolacfringel bromeErume </td <td></td> <td>· ·</td> <td></td> <td></td>		· ·		
SagittariaIctifiliaBroad-leaved arrowheadSagittariaIctifiliaBroad-leaved arrowheadSazifragapensylvanicaSwamp saxifrageScutellariagalericulataMarsh skullcapScutellarialaterifloraMad-dog skullcapSiumsuaveWater-parsnipSmilacinastellataStarry false Solomon's-sealSolidagocanadensisCanada goldenrodSolidagogiganteaGiant goldenrodSharganiumeurycarpumGiant bur-reedStellarialongifoliaLong-leaved chickweedStellarialongifoliaLong-leaved chickweedTeucriumcanadenseGermanderThalictrumdasycarpumTall meadow-rueTriadenumfraseriMarsh St. John's-wortTyphaangstifoliaNarrow leaf cattailYaphabioicaStinging nettleVerbenahastataBlue vervainVeronicascutellataMarsh speedwellViolacm2VioletViolarenifoliaKidney-leaf violetMarsh St. SonspansesMarsh speedwellStolagescutellataMarsh speedwellStolagescutellataStinging nettleKidney-leaf violetscutellataMarsh speedwellStolagescutellataStinger violetStolagescutellataStinger violetStolagescutellataStinger violetStolagescutellataStinger violetStolagesc			-	
SaxifragapensylvanicaSwamp saxifrageScutellariagalericulataMarsh skullcapScutellarialaterifloraMad-dog skullcapSiumsuaveWater-parsnipSmilacinastellataStarry false Solomon's-sealSolidagocanadensisCanada goldenrodSolidagogiganteaGiant goldenrodShary ganiumeurycarpumGiant bur-reedStachyspalustrisWoundwortStellarialongifoliaLong-leaved chickweedTeucriumcanadenseGermanderThalictrumdasycarpumTall meadow-rueTriadenumfraseriMarsh St. John's-wortTyphaangstifoliaBroal leaf cattailVerbenahastataBlue vervainVerbenakastataBue vervainViolacm2VioletViolarenifoliaKidney-leaf violetViolacm2Stign pentleStary softisRough bent-grassBromusciliatusFringed bromeCalamagrostiscanadensisBuejointStellata				
ScutellariagalericulataMarsh skullcapScutellarialaterifloraMad-dog skullcapSiumsuaveWater-parsnipSmilacinastellataStarry false Solomon's-sealSolidagocanadensisCanada goldenrodSolidagogiganteaGiant goldenrodSparganiumeurycarpumGiant bur-reedStachyspalustrisWoundwortStellarialongifoliaLong-leaved chickweedTeucriumcanadenseGermanderThalictrumdasycarpumTall meadow-rueTriadenumfraseriMarsh St. John's-wortTyphaangstifoliaBroad leaf cattailVerbenahastataBlue vervainVerbenahastataBlue vervainViolacm2VioletViolarenifoliaKidney-leaf violetGrasses, Rushes and SedgesRough bent-grassAgrostishyemalisRough bent-grassBromusciliatusFringed bromeCalamagrostiscanadensisBluejointLuipoint				
ScutellariaIaterifloraMad-dog skullcapSiumsuaveWater-parsnipSmilacinastellataStarry false Solomon's-sealSolidagocanadensisCanada goldenrodSolidagogiganteaGiant goldenrodSolidagogiganteaGiant goldenrodStarry false Solomon's-sealSolidagogiganteaGiant goldenrodStachyspalustrisWoundwortStellarialongifoliaLong-leaved chickweedTeucriumcanadenseGermanderThalictrumdasycarpumTall meadow-rueTriadenumfraseriMarsh St. John's-wortTyphaangstifoliaNarrow leaf cattail*VerbenahastataBlue vervainVeronicascutellataViolacm2ViolarenifoliaKidney-leaf violetViolacm12ViolarenifoliaBromusciliatusFringed bromeCalamagrostiscanadensisBluejoint				
SiumsuaveWater-parsnipSmilacinastellataStarry false Solomon's-sealSolidagocanadensisCanada goldenrodSolidagogiganteaGiant goldenrodSparganiumeurycarpumGiant bur-reedStachyspalustrisWoundwortStellarialongifoliaLong-leaved chickweedTeucriumcanadenseGermanderThalictrumdasycarpumTall meadow-rueTriadenumfraseriMarsh St. John's-wortTyphaangstifoliaBroad leaf cattailVerbenahastataBlue vervainVeronicascutellataMarsh speedwellViolacm2VioletViolarenifoliaKidney-leaf violetGrasses, Rushes and SedgesRough bent-grassBromusciliatusFringed bromeCalamagrostiscanadensisBluejoint				
SmilacinastellataStarry false Solomon's-sealSolidagocanadensisCanada goldenrodSolidagogiganteaGiant goldenrodSparganiumeurycarpumGiant bur-reedStachyspalustrisWoundwortStellarialongifoliaLong-leaved chickweedTeucriumcanadenseGermanderThalictrumdasycarpumTall meadow-rueTriadenumfraseriMarsh St. John's-wortTyphaangstifoliaBroad leaf cattailVerbenahastataBlue vervainVeronicascutellataMarsh speedwellViolacm2VioletViolarenifoliaKidney-leaf violetGrasses, Rushes and SegesRough bent-grassAgrostishyemalisRough bent-grassBromusciliatusFringed bromeCalamagrostiscanadensisBluejoint	Sium	5	v i	
SolidagocanadensisCanada goldenrodSolidagogiganteaGiant goldenrodSparganiumeurycarpumGiant bur-reedStachyspalustrisWoundwortStellarialongifoliaLong-leaved chickweedTeucriumcanadenseGermanderThalictrumdasycarpumTall meadow-rueTriadenumfraseriMarsh St. John's-wortTyphaangstifoliaBroad leaf cattailVerbenadaicaStinging nettleVerbenahastataBlue vervainViolacm2VioletViolarenifoliaKidney-leaf violetGrasses, Rushes and SegsRough bent-grassBromusciliatusFringed bromeCalamagrostiscanadensisBluejoint	Smilacina	stellata		
SolidagogiganteaGiant goldenrodSparganiumeurycarpumGiant bur-reedStachyspalustrisWoundwortStellarialongifoliaLong-leaved chickweedTeucriumcanadenseGermanderThalictrumdasycarpumTall meadow-rueTriadenumfraseriMarsh St. John's-wortTyphaangstifoliaBroad leaf cattailYphalatifoliaBroad leaf cattailUrticadioicaStinging nettleVerbenahastataBlue vervainViolacm2VioletViolarenifoliaKidney-leaf violetGrasses, Rushes and SegesRough bent-grassBromusciliatusFringed bromeCalamagrostiscanadensisBluejoint	Solidago	canadensis		
SparganiumeurycarpumGiant bur-reedStachyspalustrisWoundwortStellarialongifoliaLong-leaved chickweedTeucriumcanadenseGermanderThalictrumdasycarpumTall meadow-rueTriadenumfraseriMarsh St. John's-wortTyphaangstifoliaNarrow leaf cattailTyphalatifoliaBroad leaf cattailUrticadioicaStinging nettleVerbenahastataBlue vervainViolacm2VioletViolarenifoliaKidney-leaf violetGrasses, Rushes and SegesRough bent-grassBromusciliatusFringed bromeCalamagrostiscanadensisBluejoint		gigantea		
StachyspalustrisWoundwortStachyspalustrisWoundwortStellarialongifoliaLong-leaved chickweedTeucriumcanadenseGermanderThalictrumdasycarpumTall meadow-rueTriadenumfraseriMarsh St. John's-wortTyphaangstifoliaNarrow leaf cattailYphalatifoliaBroad leaf cattailUrticadioicaStinging nettleVerbenahastataBlue vervainVeronicascutellataMarsh speedwellViolacm2VioletViolarenifoliaRough bent-grassBromusciliatusFringed bromeCalamagrostiscanadensisBluejoint		eurycarpum		
TeucriumcanadenseGermanderThalictrumdasycarpumTall meadow-rueTriadenumfraseriMarsh St. John's-wortTyphaangstifoliaNarrow leaf cattailTyphalatifoliaBroad leaf cattailUrticadioicaStinging nettlekerbenahastataBlue vervainVeronicascutellataMarsh speedwellViolacm2VioletGrasses, Rushes and SedgesAgrostishyemalisRough bent-grassBromusciliatusFringed bromeCalamagrostiscanadensisBluejoint			Woundwort	
TeucriumcanadenseGermanderThalictrumdasycarpumTall meadow-rueTriadenumfraseriMarsh St. John's-wortTyphaangstifoliaNarrow leaf cattailTyphalatifoliaBroad leaf cattailUrticadioicaStinging nettlekerbenahastataBlue vervainVeronicascutellataMarsh speedwellViolacm2VioletGrasses, Rushes and SedgesAgrostishyemalisRough bent-grassBromusciliatusFringed bromeCalamagrostiscanadensisBluejoint	Stellaria	longifolia	Long-leaved chickweed	
TriadenumfraseriMarsh St. John's-wortTyphaangstifoliaNarrow leaf cattail*TyphalatifoliaBroad leaf cattail*UrticadioicaStinging nettle*VerbenahastataBlue vervain*VeronicascutellataMarsh speedwell*Violacm2Violet*Grasses, Rushes and SetgesImage: Set Set Set Set Set Set Set Set Set Set	Teucrium	canadense	-	
TyphaangstifoliaNarrow leaf cattail*TyphalatifoliaBroad leaf cattailUrticadioicaStinging nettle*VerbenahastataBlue vervainVeronicascutellataMarsh speedwellViolacm2VioletVolarenifoliaKidney-leaf violetGrasses, Rushes and SedgesAgrostishyemalisRough bent-grassBromusciliatusFringed bromeCalamagrostiscanadensisBluejoint	Thalictrum	dasycarpum	Tall meadow-rue	
TyphaInformationNarrow ical cartainTyphaIatifoliaBroad leaf cartainUrticadioicaStinging nettlekastataBlue vervainVeronicascutellataMarsh speedwellViolacm2VioletGrasses, Rushes and SegesAgrostishyemalisRough bent-grassBromusciliatusCalamagrostiscanadensisBluejoint	Triadenum	fraseri	Marsh St. John's-wort	
TyphalatifoliaBroad leaf cattailUrticadioicaStinging nettle*VerbenahastataBlue vervain*VeronicascutellataMarsh speedwellViolacm2VioletViolarenifoliaKidney-leaf violetGrasses, Rushes and SegsRough bent-grassBromusciliatusFringed bromeCalamagrostiscanadensisBluejoint	Typha	angstifolia	Narrow leaf cattail	*
UrticadioicaStinging nettle*VerbenahastataBlue vervainVeronicascutellataMarsh speedwellViolacm2VioletViolarenifoliaKidney-leaf violetGrasses, Rushes and SegesAgrostishyemalisRough bent-grassBromusciliatusFringed bromeCalamagrostiscanadensisBluejoint		0 0		
VeronicascutellataMarsh speedwellViolacm2VioletViolarenifoliaKidney-leaf violetGrasses, Rushes and SedgesAgrostishyemalisRough bent-grassBromusciliatusFringed bromeCalamagrostiscanadensisBluejoint			Stinging nettle	*
Violacm2VioletViolarenifoliaKidney-leaf violetGrasses, Rushes and SedgesAgrostishyemalisRough bent-grassBromusciliatusFringed bromeCalamagrostiscanadensisBluejoint	Verbena	hastata	Blue vervain	
ViolarenifoliaKidney-leaf violetGrasses, Rushes and SegesRough bent-grassAgrostishyemalisRough bent-grassBromusciliatusFringed bromeCalamagrostiscanadensisBluejoint	Veronica	scutellata	Marsh speedwell	
Grasses, Rushes and Sedges Rough bent-grass Agrostis hyemalis Rough bent-grass Bromus ciliatus Fringed brome Calamagrostis canadensis Bluejoint	Viola	cm2	Violet	
AgrostishyemalisRough bent-grassBromusciliatusFringed bromeCalamagrostiscanadensisBluejoint	Viola	renifolia	Kidney-leaf violet	
Bromus ciliatus Fringed brome Calamagrostis canadensis Bluejoint	Grasses, Rushes and	d Sedges		
Calamagrostis canadensis Bluejoint	Agrostis	hyemalis	Rough bent-grass	
	Bromus	ciliatus	Fringed brome	
Carex aquatilis Water sedge	Calamagrostis	canadensis	Bluejoint	
	Carex	aquatilis	Water sedge	

NORTHERN WET MEADOW/CARR - SEDGE MEADOW TYPE (modified from Dunevitz and Lane 2004)			
Genus	Species	Common Name	* = invasive species
Carex	bebbii	Bebb's sedge	• • • • • • • • • • • • • • • • • • •
Carex	buxbaumii	Buxbaum's sedge	
Carex	cephalantha	Bunched sedge	
Carex	diandra	Lesser-panicled sedge	
Carex	haydenii	Hayden's sedge	
Carex	interior	Inland sedge	
Carex	lacustris	Lake-sedge	
Carex	lasiocarpa	Wire-sedge	
Carex	prairea	Prairie sedge	
Carex	sartwellii	Sartwell's sedge	
Carex	scoparia	Pointed-broom sedge	
Carex	stipata	Awl-fruited sedge	
Carex	stricta	Tusssock-sedge	
Carex	tribuloides	Blunt-broom sedge	
Carex	vesicaria	Inflated sedge	
Carex	pellita	Woolly sedge	
Carex	utriculata	Beaked sedge	
Dulichium	arundinaceum	Three-way sedge	
Eleocharis	compressa	Flattened spike-rush	
Eleocharis	palustris	Marsh spike rush	
Eriophorum	angustifolium	Narrow-leaved cotton-grass	
Glyceria	canadensis	Rattlesnake grass	
Glyceria	grandis	Tall manna-grass	
Glyceria	striata	Fowl manna-grass	
Juncus	canadensis	Canada rush	
Leersia	oryzoides	Rice cut grass	
Leersia	virginica	White grass	
Muhlenbergia	racemosa	Marsh muhly grass	
Phragmites	australis	Common reed	*
Poa	palustris	Fowl meadow-grass	
Scirpus	acutus	Hard-stemmed bulrush	
Scirpus	atrovirens	Dark green bulrush	
Scirpus	cyperinus	Wool-grass	
Scirpus	pungens	Three-square	
Scirpus	validus	Softstem bulsush	
Spartina	pectinata	Prairie cord-grass	
Ferns and Fern Allies	peetintana		
Equisetum	fluviatile	Water horsetail	
Equisetum	arvense	Field horsetail	*
Onoclea	sensibilis	Sensitive fern	
Thelypteris	palustris	Northern marsh-fern	
Exotic Invasive Species	*		
Cirsium	arvense	Canada thistle	*
Cirsium	vulgare	Bull thistle	*
Crepis	tectorum	Yellow hawk's-beard	*
Leonurus	cardiaca	Lion's ear	*
Lythrum	salicaria	Purple loosestrife	*
Phalaris	arundinacea	Reed canary-grass	*
Poa	pratensis	Kentucky bluegrass	*
Polygonum	convolvulus	Black bindweed	*
Rumex	crispus	Curly dock	*
Ulmus	pumila	Siberian elm	*
State Listed Rare Spec	-		
	ACO - DO INUL FIAIIL V		
(none)			

Appendix C: Fact Sheets for Selected Exotic and Invasive Species

The following pages contain information on the habitat, phenology and niche of exotic and invasive plants found in Crosby Farm Park. These species are troublesome plants, both native and exotic, which compete with the native plants typical of undisturbed native communities. They threaten the integrity, structure and function of those communities. Active management to control invasive plant species is essential to restoring the health of plant communities and the habitats they provide for a diverse group of native animals.

Invasive trees and shrubs:		
Black locust	Robinia pseudoacacia	
Box elder	Acer negundo	
Common buckthorn *	Rhamnus cathartica	
Tartarian Honeysuckle*	Lonicera tartarica	
Siberian elm*	Ulmus pumila	
Smooth sumac	Rhus glabra	
Invasive Forbs:		
Canada thistle*	Cirsium arvense	
Garlic mustard *	Alliaria petiolata	

Canada thistie* Garlic mustard * Leafy spurge* Purple loosestrife* Spotted knapweed*

Invasive Grasses: Bluegrass * Reed canary grass * Smooth brome grass* Alliaria petiolata Euphorbia esula Lythrum salicaria Centaurea bieberstonii

Poa pratensis, P. compressa Phalaris arundinacea Bromus inermis

* exotic species

Black Locust (*Robinia pseudoacacia*)

DESCRIPTION: Black locust is a leguminous deciduous tree that grows from 30 to 80 feet tall. It is often attacked by stem borers and other insects, causing deformed growth and dieback. It has a shallow, fibrous root system and spreads by underground rhizomes. Young saplings have smooth, green bark; older trees have deep, furrowed, shaggy, dark bark with flat-topped ridges. Leaves are alternate and pinnately compound with 7 to 21 leaflets. Leaflets are thin, elliptical, dark green above, and pale beneath. Smaller branches are armed with heavy, paired thorns. Flowers are pea-like, fragrant, white and yellow, and born in large drooping racemes. Seed pods are shiny, smooth, narrow, flat, 2 to 4 inches long, and contain 4 to 8 seeds. Black locust stands are easy to identify in spring because they typically form multiple-stemmed clones and are slow to leaf out. They produce showy flower clusters in May or June.

DISTRIBUTION AND HABITAT: Black locust is a translocated deciduous tree that is frequently found in upland prairies, savannas, roadsides, old fields, and woodlots. Black locust prefers humid climates with sandy, loamy, well-drained soils in open, sunny locations.

The tree is native to the slopes and forest margins of Southern Appalachia and the Ozarks. It was introduced throughout Wisconsin in the early 1900's because its aggressive growth pattern and extensive root system discourage soil erosion. Black locust wood is also valued for its durability and high fuel value, and provides good forage for bees.

LIFE HISTORY AND EFFECTS OF INVASION: Black locust produces abundant seeds, but a thick seed coat hinders consistently successful seed germination. The plant typically reproduces vegetatively by root suckering and stump sprouting. Root suckers arise spontaneously from established root systems, sprouting new shoots and interconnecting fibrous roots to form extensive, dense groves of clones. Damage to roots or stems (e.g. from fire, wind, cutting, disease, etc.) stimulates vigorous sprouting, root suckering, and lateral spread. Black locust is susceptible to severe insect damage from locust borers, locust leaf miners, and locust twig borers.

Black locust commonly occurs in disturbed habitats like pastures, degraded woods, thickets, old fields, and roadsides. Successful reproduction via vegetative runners has contributed to the naturalization of black locust in upland forests, prairies, and savannas. Because dense clonal stands shade out most understory vegetation, such tree groves can be detrimental to native vegetation.

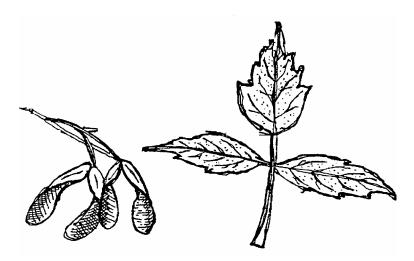
CONTROLLING BLACK LOCUST

Mechanical Control: Cutting black locust stimulates sprouting and clonal spread. For this reason, some suggest to avoid simply cutting the stems. Mowing and burning temporarily control spreading, but mowing seems to promote seed germination, and burning stimulates sprouting. Girdling is ineffective because it kills the stem but does not prevent sucker formation. Annual haying may be adequate to control first year seedlings and prevent spreading in prairie communities. Bulldozing may be an option on disturbed lands.

Chemical Control: Treat cut stumps of black locust with Transline (clopyralid) herbicide.

Source: modified from the Wisconsin Department of Natural Resources, 1997,

Box elder (Acer negundo)



Effects of Invasion

Box elder is an opportunistic species native to the United States. Extremely prolific, it will inhabit many environments disturbed by humans. Box elders produce seeds during summer and fall and the wind disperses the fruits to suitable habitats for germination. Reproduction can also take place through suckers, sprouts, and root shoots. Box elders are aggressively opportunistic and tend to shade out smaller, herbaceous flora.

Size: 30–50 feet in height, can reach 70 feet with spread equal to or greater than the height. **Habit:** Usually rounded to broad-rounded in outline, branches develop irregularly to support the uneven crown.

Leaves: Pinnately compound with 3–5 leaflets arranged oppositely on the stem. Leaflets can be lanceolate to oblong, with margins that may be separated into several shallow lobes.

Stem: Green to reddish brown, often covered with a waxy whitish bloom that can be rubbed off. **Bark:** Gray-brown, slightly ridged, and furrowed.

Fruit: Double-winged produced by females.

Flower: Male plants bear stamens in umbel-like arrangements, while the female plants produce apetalous racemes.

Origin: United States and southern Canada.

Mechanical Control

• Large-diameter trees can be cut with a chainsaw. Re-sprouts must be recut or herbicides may be applied to the cut stump.

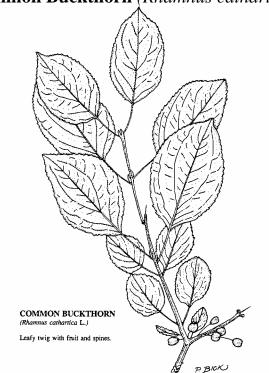
Chemical Control

Cut and spray

• May to October (between first budding in May, through summer, to hard freeze in fall): Spray 25% glyphosate solution on cut stumps. Herbicide should be sprayed immediately after cutting. Chemical treatment is generally less effective during the growing season and may have to be repeated on re-sprouts.

- Winter (from first hard freeze to first budding in May): Spray 25% Triclopyr (formulated for oil dilution) diluted in diesel fuel or dilutent oil on cut stumps. Herbicide should be sprayed immediately after cutting. Chemical treatment is most efffective at this time of year.
- May to October (between first budding in May, through summer, to hard freeze in fall): In high-quality natural areas and in aquatic environments where surface water is present, apply 25% glyphosate solution formulated for use over water.

Source: Wisconsin Department of Natural Resources, 1997.



Common Buckthorn (Rhamnus cathartica)

Effects of Invasion

Common buckthorn is a problem species in the understory of maple-basswood and oak woodlands, oak savannas, and prairies. It is characterized by long-distance dispersal, prolific reproduction by seed, and wide habitat tolerance. The fruit has a severe laxative effect; birds readily distribute its seeds after eating the fruit. Once established, common buckthorn has the potential to spread very aggressively in large numbers because it thrives in habitats ranging from full sun to shaded understory. Common buckthorn leafs out very early and retains its leaves late in the growing season, thereby shading out herbaceous and low-shrub communities and preventing the establishment of tree seedlings.

Size: 18–25 feet in height with a comparable spread.

Habit: Large shrub or low-branched tree with a rounded, bushy crown of crooked, stoutish stems.

Leaves: Dull green, ovate-elliptic-shaped, and smooth on both surfaces with minute teeth on the margins, and pointed tips.

Stem: Slender, somewhat grayish, often having thorn-like spurs.

Bark: Generally gray to brown with prominent, often elongate, light-colored or silvery lenticels. **Fruit:** Female plants have ¹/₄-inch-diameter clusters of black, rounded fruit.

Origin: Europe and Asia.

Range: Nova Scotia to Saskatchewan, south to Missouri and east to New England.

Mechanical Control

• Prescribed burns in early spring and fall may kill seedlings, larger stems, and top-killed mature buckthorns. Burning is preferable for fire-adapted communities but should not be used if it adversely affects the community. Burning annually or biannually to control

buckthorn may need to be continued for several years depending on the extent of establishment and the seed bank, which generally lasts 3–5 years. It is usually difficult to burn in dense buckthorn stands because the understory is typically well shaded, allowing little fuel build-up.

- Hand pull or weed-wrench seedlings.
- Weed wrench saplings up to 1 inch in diameter at breast height.
- Trees of 1–3 inches in diameter at breast height may be weed wrenched if they are growing in sandy soils; otherwise, cut and apply herbicide to the stump.

Chemical Control

- Cut and apply herbicide to tree stumps greater than 3 inches in diameter at breast height.
- Basal bark treatment may be used on trees located near power lines, in difficult terrain, or in areas where it is not important to create openings in the woodland floor for reintroduction of native species.
- In high-quality natural areas and aquatic environments where surface water is present, apply an herbicide formulated for use over water.
- Repeat both mechanical and chemical control methods for at least 3–5 years to stop new plants emerging from the seed bank as well as the continual spread of seed from bird droppings. Underplanting disturbed areas with tolerant native species may hinder reinvasion by common buckthorn.

Cut and spray

- May to October (between first budding in May, through summer, to hard freeze in fall): Spray 25% Triclopyr diluted in water on cut stumps during the growing season. Herbicide should be sprayed immediately after cutting. Avoid spring sap flow. Chemical treatment is generally less effective during the growing season, and there is more risk of affecting nontarget plants.
- Winter (from first hard freeze to first budding in May): Spray 25% Triclopyr (formulated for oil dilution) diluted in diesel fuel or dilutent oil on cut stumps. Herbicide should be sprayed immediately after cutting. Chemical treatment is most effective at this time of year.
- May to October (between first budding in May, through summer, to hard freeze in fall): Apply 25% glyphosate solution formulated for use over water in high-quality natural areas and in aquatic environments where surface water is present. Herbicide should be sprayed immediately after cutting.

Basal bark treatment

• Apply a band of 6% Triclopyr with oil in diesel fuel or dilutent oil on the lower 10 inches of bark, including the root collar.

Controlled burning

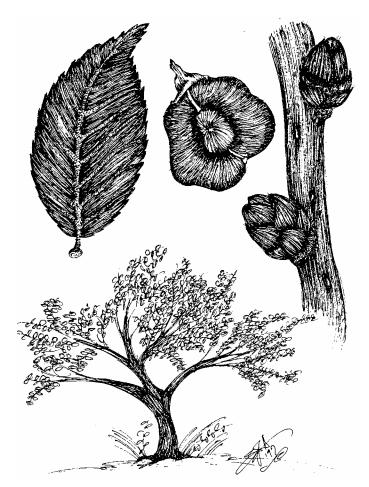
In oak woods with accumulations of oak leaf litter, controlled burning carried by oak leaves can be a successful strategy for controlling small buckthorn plants of an inch or less in diameter that remain after removal of larger buckthorn plants. In stands dominated by red oak and northern pin oak, fire to control small buckthorn works best in the spring when the trees drop their leaves. In stands dominated by white oak and bur oak, late fall after leaves drop is a better time to burn. Once buckthorn has been set back in this way after a couple of years, oak seedlings can be encouraged to grow. If desirable seedlings already exist in an area to be burned for buckthorn control, leaves can be raked or blown away from the seedling to prevent it from burning. Such seedlings can also be wet down prior to the burn. In areas that cannot be burned, buckthorn control may be accomplished by applying Krenite as a bud inhibitor or Garlon 3a as a foliar application. This can be sprayed on seedlings after an explosion of germinating seeds in a recently cleared area.

Long term considerations

Buckthorn is a plant that prefers wooded areas with thin canopies and a moderately high amount of light penetration, such as under the thin canopy of open grown oaks. Areas that are restored to forest structure with heavier tree canopies should have less buckthorn invasion due under the heavier shade. Once removed, buckthorn can be replaced with native shrubs and understory trees, though this may inhibit recruitment of desirable tree seedlings into the canopy. If there is enough light present, a good strategy would be to replace buckthorn thickets with trees such as oaks that need the light to reach the canopy.

Source: Wisconsin Department of Natural Resources, 1997, with additions by the author.

Siberian Elm (Ulmus pumila)



Effects of Invasion

Siberian elm flowers in spring before leaves begin to unfold. The fruits develop quickly and are disseminated by wind, allowing the species to form thickets of hundreds of seedlings in bare ground. Seeds germinate readily and seedlings grow rapidly.

Size: 50–70 feet in height with a 40–50-foot spread.

Habit: Open, round crown of slender, spreading branches.

Leaves: Small, elliptical, smooth singly toothed leaves that reach lengths of approximately 0.8–2.6 inches, tapering or rounded at their asymmetrical base.

Stem: Slender, brittle, very light gray or gray-green, usually smooth, can be slightly hairy, roughened by lenticellar projections.

Bark: Gray or brown, with shallow furrows at maturity.

Fruit: Single-winged circular or ovate in shape with smooth surface.

Flower: Greenish, lacks petals and occurs in small drooping clusters of 2–5 blossoms.

Origin: Eastern Siberia, northern China, Manchuria, and Korea.

Range: Minnesota south to Arkansas and west to Utah.

- Girdle in late spring to mid-summer by removing a band of bark around the tree trunk, just within the bark layer (cambium). Girdling too deeply may lead to re-sprouting. Girdled trees die slowly over 1–2 years.
- Hand pull or weed-wrench seedlings.
- Conduct regular prescribed burns in fire-adapted communities. Saplings older than a few years may not be killed by fire and instead will require another control method.

Chemical Control

Cut and spray

- May to October (between first budding in May, through summer, to hard freeze in fall): Spray 25% glyphosate solution on cut stumps. Herbicide should be sprayed immediately after cutting. Chemical treatment is generally less effective during the growing season and may have to be repeated on re-sprouts.
- Winter (from first hard freeze to first budding in May): Spray 25% Triclopyr (formulated for oil dilution) diluted in diesel fuel or dilutent oil on cut stumps. Herbicide should be sprayed immediately after cutting. Chemical treatment is most effective at this time of year.
- May to October (between first budding in May, through summer, to hard freeze in fall): In high-quality natural areas and in aquatic environments where surface water is present, apply 25% glyphosate solution formulated for use over water.

Source: Wisconsin Department of Natural Resources, 1997.

Tartarian Honeysuckle (Lonicera tartarica)



Effects of Invasion

Tartarian honeysuckle can live in a broad range of plant communities with varying moisture and shade levels. Woodlands are most affected and are particularly vulnerable if the habitat is already disturbed. The vigorous growth of Tartarian honeysuckle inhibits development of native shrub and ground-layer species; eventually, they may entirely replace native species by shading and depleting soil moisture and nutrients. The early leafing of this species is particularly injurious to spring ephemerals, which have evolved to bloom before trees and shrubs have leafed out.

Size: 3–10 feet in height with a 10-foot spread.

Habit: Upright, strongly multi-stemmed. Upper branches are arched, with the overall effect of a dense, twiggy mass.

Leaves: Smooth, hairless, opposite, simple, smooth beneath, ovate, bluish-green leaves. Leaf development begins early in the spring, before native species.

Stem: Green at first, finally brownish.

Bark: Older stems are shaggy.

Fruit: Red, ¹/₄-inch-diameter berry that colors in late June into July and August.

Flower: Fragrant, tubular pink-to-crimson flowers arranged in pairs.

Origin: Central Asia to southern Russia.

Range: New England south to North Carolina and west to Iowa.

• Small to medium-sized plants can often be dug, pulled, or weed-wrenched, especially in spring, when the soil is moist. Mechanical removal can result in profuse re-sprouting of the plant if a portion of the root breaks off and remains in the soil.

Chemical Control

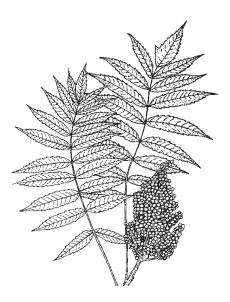
- Cut and apply herbicide to any honeysuckle regardless of size if soil conditions are not appropriate for mechanical control.
- In high-quality natural areas and in aquatic environments where surface water is present, apply an herbicide formulated for use over water.
- Repeat control methods for at least 3–5 years to stop new plants emerging from the seed bank. Underplanting disturbed areas with tolerant native species may hinder reinvasion of Tartarian honeysuckle.

Cut and spray

- May to October (between first budding in May, through summer, to hard freeze in fall): Spray 25% glyphosate solution on cut stumps. Herbicide should be sprayed immediately after cutting. Chemical treatment is generally less effective during the growing season and may have to be repeated on re-sprouts.
- Winter (from first hard freeze to first budding in May): Spray 25% Triclopyr (formulated for oil dilution) diluted in diesel fuel or dilutent oil on cut stumps. Herbicide should be sprayed immediately after cutting. Chemical treatment is most effective at this time of year.
- May to October (between first budding in May, through summer, to hard freeze in fall): In high-quality natural areas and in aquatic environments where surface water is present, apply 25% glyphosate solution formulated for use over water.
- This is a particularly tough shrub to control. Thorough application of at least 25% Triclopyr (Garlon) is recommended to cut stumps. Applications should not be done in the spring. Crossbow is a new herbicide with potential for foliar application on resprouts.

Source: Wisconsin Department of Natural Resources, 1997, with additions from the author.

Staghorn Sumac (Rhus typhina) Smooth Sumac (Rhus glabra)



Effects of Invasion

Both smooth sumac and staghorn sumac are opportunistic, native prairie shrubs. These aggressive shrubs occur in clones that spread outward by rootstocks or seeds. Sumac sprouts easily and grows rapidly but requires direct sunlight to persist. Re-sprouts grow rapidly and can reach 3 feet in 1 year. Sumac can eliminate or reduce the abundance of many other species that cannot persist in the shade sumac creates. Sumac grows in a variety of habitats, including disturbed sites, such as abandoned fields, roadsides, and fence rows. Sumac also grows in native communities, such as upland prairies, oak savanna, and oak woodlands and forests. Because sumac is a native species, the management objective is usually to keep sumac under control, not to eliminate it.

Size: 10 feet in height with a spreading crown of dense, multi-stemmed clones.

Habit: A large, loose, open, spreading shrub with a flattish crown.

Leaves: Pinnately compound with 7–31 leaflets that are green on the upper surface and nearly white on the lower surface. Leaves turn brilliantly red in fall.

Stem: Twigs are smooth, stout, angular, and hairless on smooth sumac and highly pubescent on the staghorn sumac.

Bark: Light brown and smooth on young plants. Pubescent on older stems of staghorn sumac. Smooth sumac has smooth bark on both young and old stems.

Fruit: Red drupes develop at the end of the stems in late summer and persist into winter. Each drupe is round, has short hairs, and contains a single seed.

Flower: Dioecious, greenish yellow, June to early July. Female borne in dense hairy panicles, 4–8" long; male in a bigger, looser, wider panicle.

Origin: Quebec to Ontario, south to Georgia, Indiana, and Iowa.

- Double-cut (once in July and once in August). Cutting may need to repeat for several consecutive years to effectively control in dense populations.
- Mow with a sickle-bar every year in mid to late July.
- Conduct prescribed burns for prairies in spring, then hand cut stems at ground level in July and August. Sumac will re-sprout after each cutting, but dense vegetation may prevent sumac from receiving enough sunlight, causing leaves to turn yellow and eventually die.
- Mow in mid-summer and conduct spring burns to stimulate herbaceous vegetation.
- Keep small populations under control by conducting prescribed burns every 3–4 years.

Chemical Control

- During July and August apply a 20% concentration of glyphosate to freshly cut stumps.
- Apply oil-based Triclopyr as directed on label to the entire circumference of each stem of the clone; no cutting is done.
- Foliar application of water-based Triclopyr as directed on label or 1%–2% solution of glyphosate in areas with little to no native vegetation.

Caution: The sap of sumac species may cause dermatitis in some people.

Source: Wisconsin Department of Natural Resources, 1997

Canada Thistle (Cirsium arvense)



Photo by Merel R. Black

Effects of Invasion:

Canada thistle is an alien species capable of crowding out and replacing native grasses and forbs. It is detrimental to natural areas where it occurs, particularly non-forested communities, and it can change the natural structure and species composition where it becomes well established. Prairies, barrens, savannas, and glades are susceptible, particularly those sites that have been disturbed as well as those undergoing manipulative restoration management. It is important to control this species prior to restoration work.

The plant grows in clonal patches of all female or male plants. As a result, some patches produce seeds and others do not. Seeds mature quickly and are capable of germinating within 8 to 10 days after the flowers open, even if the plants are cut when flowering. Most seeds germinate within one year, but may remain viable in the soil for up to 20 years. Seeds are mostly dispersed by wind and sometimes by water runoff. Small sections of broken roots are capable of producing new plants.

Canada thistle is considered a noxious weed under Minnesota law and should not be allowed to go to seed.

Size: Canada thistle is a 2 to 5 foot (0.6 to 1.5 meters) tall herbaceous plant with deep, wide spreading, horizontal roots. The root system is usually within a foot of the surface, but may extend 6 feet deep or more in loose soil. The horizontal roots stemming from the fibrous taproot

of a single plant can spread 10 to 12 feet in one season, resulting in a circular infestation 20 feet across. Aerial shoots are sent up in 2 to 6 inch intervals, and generally produce basal leaves the first year and flowering stems the next year.

Habit: Canada thistle is a clone-forming perennial. The grooved, slender stems branch only at the top and are slightly hairy when young; becoming covered with hair as the plant grows. **Leaves:** The oblong, tapering, sessile leaves are deeply divided, with prickly margins. Leaves are green on both sides with a smooth or slightly downy lower surface.

Fruit: Seeds are small (3/16 inch or 0.5 cm long), light brown, smooth and slightly tapered, with a tuft of tan hair loosely attached to the tip.

Flowers: Numerous small, compact (3/4 inch or 1.9 cm. diameter), rose-purple or white flowers appear on upper stems from June to September.

Origin: Canada thistle is native to Europe, not Canada, as its name suggests. Its current range encompasses the northern portion of the United States east of the Rocky Mountains.

Mechanical Control:

Repeated pulling, routine mowing or selective cutting will eventually starve underground stems and effectively reduce an infestation within 3 or 4 years. The ideal time to cut is in the very early bud stage when food reserves are at their lowest point. Plants cut 8 days or more after flowers have opened should be removed from the site because seeds mature quickly. Cutting should be completed prior to flowering and seed set. If seeds are ripe, cut flower heads must be removed from the site immediately to avoid further seed dispersal. Plants should be pulled or cut at least three times during the growing season -- for example, in June, August, and September. Some persons have had success killing individual plants by cutting the top and putting table salt down the hollow stem.

Prescribed fire can be effective in controlling this species and is a preferred treatment. Late spring burns between May and June, effectively discourage this species, whereas early spring burns can increase sprouting and reproduction. During the first 3 years of control efforts, burns should be conducted annually. Healthy, dense prairie vegetation can produce enough competition to reduce the abundance of Canada thistle.

On severely disturbed sites with heavy infestations, such as cropland or abandoned cropland, the site could be plowed and sowed to a cover crop (wheat, alfalfa, and rye), if practical and desirable. The following May, the cover crop should be plowed under and desired native species should be seeded. Tillage disturbance of soil may provide ideal conditions for reinvasion and for introduction of other exotics.

Grazing is not an effective control measure as the prickles prevent livestock from grazing near Canada thistle.

Chemical Control:

Control of this species with herbicides in natural areas is not recommended, as the herbicide can damage native vegetation more than the damage caused by the thistle. However, spot application of the amine formulation of 2,4-D using a wick applicator or hand sprayer can control individual stems if necessary.

Infested lands that are not considered high quality natural areas may be controlled using a foliar application of a 1-2% active ingredient solution of glyphosate in spring when plants are 6-10 inches tall.

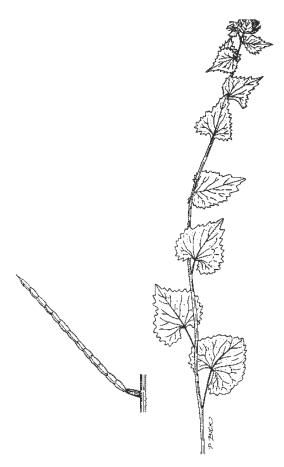
Spot application of Transline (a formulation of clopyralid), according to label instructions can control this plant. Individual plants of Canada thistle should be treated with a wick applicator or hand sprayer. The herbicide Transline is selective for broadleaf plants. To reduce vapor drift and improve plant up-take of the chemical, a surfactant may be added to the spray solution. Precautions should be taken to avoid contacting nontarget plants with the solution.

A foliar application of a 1-2% solution of Roundup (a formulation of glyphosate) applied in spring when plants are 6-10 inches (15.2 -25.4 cm) tall is an effective herbicide treatment. Individual plants should be spot-treated with a wick applicator. Roundup normally kills the entire plant, including the roots, when applied in this manner. Roundup is a nonselective herbicide and precautions should be taken to avoid contacting nontarget plants with the solution.

Sources:

Wisconsin Department of Natural Resources, 2002 <u>Vegetation Management Manual</u>, Vol. 1, No. 2. Illinois Nature Preserves Commission, approved 02/06/90

Garlic Mustard (Alliaria petiolata)



Effects of Invasion

Garlic mustard is a rapidly spreading woodland weed that displaces native woodland wildflowers. It dominates the forest floor and can displace most native herbaceous species within 10 years. Garlic mustard is a biennial that produces hundreds of seeds per plant. Seeds are dispersed on the fur of mammals, by water, and by humans. The seeds can remain viable for 5 years.

Size: 12–48 inches in height as an adult flowering plant.

Leaves: First-year plants consist of a cluster of 3 or 4 round, scallop-edged, dark-green leaves rising 2–4 inches in a rosette. Second-year plants have alternate, round, scallop-edged, dark-green leaves progressing up the 1 or 2 stems.

Stem: Second-year plants generally produce 1 or 2 flowering stems.

Fruit: Slender capsules 1–2.5 inches long that produce a single row of oblong black seeds with ridged seed coats.

Flower: Second-year plants have numerous small white flowers that have 4 separate petals. Root: Slender, white taproot with an S-shaped top.

Origin: Europe.

- Hand pull at or before the onset of flowering, making sure to remove at least the upper half of the root to eliminate budding at the root crown. This is not recommended for slopes, as it promotes erosion.
- Cut the flower stalk with a weed whip as close to the soil surface as possible just as flowering begins. Cutting before the plant flowers may promote re-sprouting.
- Burn in fall or early spring (before wild flower growth). Burn annually for 3–5 years until depletion of the seed bank.

Chemical Control

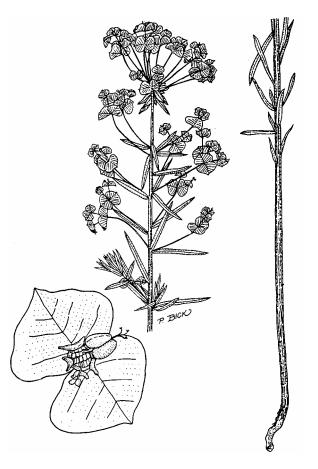
- Apply a 1%–2% glyphosate solution to the foliage during the late fall or early spring before wild flower growth.
- Apply a 1% Tryclopyr solution to the rosettes in early spring before wild flower growth.

Source: Wisconsin Department of Natural Resources, 1997, with additions from the author.

Additional Comments:

Biological Control

There are efforts underway in the Minnesota DNR to identify insects for biological control of this exotic plant. It will take several years to test potential control species before they will be released, if they find a good control agent. As with purple loosestrife, biological controls will not eradicate this plant but hopefully will keep the population down enough to allow the establishment of a continuous and diverse herbaceous plant community.



Leafy Spurge (Euphorbia esula)

Effects of Invasion

Leafy spurge is alleleopathic and spreads rapidly, crowding out desirable species. A number of spurges hybridize with leafy spurge; they are all referred to as leafy spurge. The plant can reach densities of up to 1,800 stems per square yard. The plant's deep root system makes eradication difficult. The plant can expel its seed up to 15 feet by explosive ejection from the seed capsule. The seed of leafy spurge has a high germination rate, and the established plant spreads rapidly through vegetative reproduction. Leafy spurge can be catastrophic to grasslands for both economic and ecological reasons. In only a few years spurge can displace native grasses and forbs by shading them out and dominating available moisture and nutrients.

Habit: An erect, deep-rooted Eurasian perennial.
Size: 6–36 inches in height.
Leaves: Linear, alternate and apetiolate, bluish-green in color.
Stem: Erect and hairless
Fruit: Ovoid, minute mottled-brown seeds contained within a capsule.
Flower: A loose umbel consisting of 2 kidney-shaped flower leaves on a short stem that are topped by 2 yellow-green petal like bracts around tiny flowers.
Origin: Europe and Asia.

• No mechanical control methods have been found to be effective.

Biological Control

- Pasturing goats in areas infested with leafy spurge.
- Experimental insect control with beetles and a midge species is reducing populations.
- The allelopathic effects of black walnut inhibit plant growth.

Chemical Control

- Scattered patches can be treated at an application rate of 2 lbs./acre of picloram in the late spring and early fall. Do not use in high-quality natural areas that lie within 30 feet of area.
- A 70% reduction of large infestations can be achieved with an annual application of .5lbs./acre of picloram in the late spring.
- An application rate of 5.7 lbs./acre of quinclorac plus a 2.8 lbs./acre picloram will provide 85% control of leafy spurge after 9 months.
- An application rate of .12lbs/acre of quinclorac applied immediately after cutting the shoot tops.
- A 90% reduction within 1 year was achieved with a 3% solution of fosamine applied to blooming plants in June and July. Follow-up application annually for 3–4 years is required.
- Repeated application of glyphosate may be used to treat small patches.

Source: Wisconsin Department of Natural Resources, 1997.



Purple Loosestrife (Lythrum salicaria)

Effects of Invasion

Purple loosestrife spreads mainly by seed, but it can also spread from roots or stems. A single stalk can produce 100,000–300,000 seeds per year. Sunny and partly shaded wetland is susceptible to invasion. Purple loosestrife generally builds up a large seed bank in the soil for several years before becoming dominant. After disturbance, loosestrife can spread rapidly, eventually taking over entire wetlands. Purple loosestrife degrades wetlands by displacing native wetland vegetation and decreasing habitat for wildlife species.

Habit: Purple loosestrife is a perennial herb 3–7 feet tall with a dense bushy growth of 1–50 stems.

Size: 3–7 feet tall.

Leaves: Leaves are opposite, nearly linear, and attached to 4-sided stems without stalks. **Stem:** Stems range from green to purple.

Flower: Flowers vary from purple to magenta, have 5–6 petals and are aggregated into numerous long spikes. Flowering occurs from July to September. **Origin:** Europe.

Mechanical Control

Small young plants can be hand pulled while older plants can be removed with a shovel. If possible, entire root systems should be removed to prevent re-sprouting. Soil disturbance should be minimized to prevent seedling establishment. Plants should be controlled before the onset of

seeds around the first week of August or seeds should be cut and bagged. Plant parts should be dried and disposed of accordingly. Follow-up treatments are recommended for at least 3 years after removal. Mowing and burning have not been effective with purple loosestrife. However, water-level manipulation has been successful. Water levels are reduced until loosestrife has sprouted, then levels are increased until stems are drowned.

Biological Control

Biocontrol is currently considered the most viable option for purple loosestrife control. Several natural insect enemies of purple loosestrife from Europe have been introduced. A species of <u>weevil</u> (*Hylobius transversovittatus*) lays eggs in the stem and upper root system of the plant and its larvae eat root tissue. In addition, two species of <u>leaf-eating beetles</u> (*Galerucella calmariensis* and *G. pusilla*) and a weevil that feeds on flowers (*Nanophyes marmoratus*) are being used. These insects almost exclusively feed on *Lythrum salicaria* and not native plants. The insects generally do not eradicate loosestrife but reduce the population to a state where it does not dominate native habitats.

Recent data show that we will never eradicate purple loosestrife from the area by using biocontrol agents alone (Skinner, pers. comm.). Once well established, the insects will have a cyclical, boom and crash population following expansion and contraction of the loosestrife population. Once the insects have eaten down existing loosestrife, the insect population will crash. Purple loosestrife, a prolific seed producer, will eventually recover from the seed bank. After a short lag, the biocontrol insect population will also recover and then knock back the purple loosestrife population again. The insects move around and once established within the nature center, they should also eventually find other purple loosestrife stands. Their dispersal could be aided by collecting and moving insects. In spite of the boom and bust cycle of purple loosestrife under biological control, native wetland plants cover has increased greatly in experimental trials. Hand pulling of purple loosestrife while it is in flower is effective in conjunction with biological control.

Chemical Control

Glyphosate is the most common chemical used for killing purple loosestrife. The formula designed for use on wet or standing water sites should be applied in late July or August. A 1% active ingredient (a.i.) solution should be used, and only 25% of the foliage of each plant needs to be covered. Glyphosate mixed to 3%–10% solution can also be used on freshly cut stems (this is effective on larger plants in areas of low loosestrife densities). Cut stems should be removed from the site and disposed of appropriately. Triclopyr formulated for water dilution is an effective herbicide for loosestrife. This broadleaf herbicide does not harm sedges or monocots. Foliar application should cover nearly all of the foliage.

Source: Wisconsin Department of Natural Resources, 1997, with additions from the author.



Spotted Knapweed (Centaurea maculosa)

Effects of Invasion

Spotted knapweed attains high densities on sunny sites, reducing the frequency of native species. Infestation can also contribute to poor water quality and erosion by increasing run-off and sedimentation. Plants average 1,000 seeds per plant. Seeds are viable for 7 years and germinate throughout the growing season.

Habit: Biennial or short-lived upright perennial forb.

Size: 3–4 feet in height.

Leaves: Alternate, pale, rough 1–3 inches in length. Leaf margins on lower leaves are divided about halfway to the midrib. Upper leaves are more linear in shape.

Stem: Slender, hairy, erect, growing in a branched pattern, 2 feet in height on drier sites and up to 4 feet in height on moister sites.

Seeds: ¹/₄ inch and brownish. Notched on one side of the base with a short tuft of bristles at the tip.

Flower: Lavender flower head has stiff bracts marked with fine, vertical streaks and tipped in with dark, comb-like fringes.

Root: Stout, elongated root.

Origin: Eurasia.

- Dig or pull the entire root. Repeating this several years in a row is effective. Do a major pulling in June. Check and pull plants 4 to 6 times during the rest of the growing season, as knapweed blooms throughout the year.
- Conduct prescribed burn followed by selective pulling or digging.
- Black plastic put over dense infestations is effective as an alternative to chemical control.

Chemical Control:

- Use foliar application of a 3% water-soluble solution of Triclopyr with dye. To protect native fauna, avoid getting herbicide on the flowers.
- Apply .2–.5 lbs./acre of Piclorum for 2–3 years in the fall when the plant is in the rosette growth stage or in spring during the bud-to-bloom stage. Do not use Piclorum near water or on sandy soils with ground water 10 feet or less below the surface.
- Apply 1–2 lbs/acre of Dicamba for at least 2 years.
- Apply .25 lbs./acre of Clopyralid or a mixture of .19 lbs./acre of Clopyralid and 1 lb./acre of 2,4-D.
- During the rosette stage, spray a 2,4-D low-volatile ester, oil-soluble amine, or water-soluble amine formulation at 2 lbs./acre.

Biological Control:

• Biological controls include two seed-head attacking flies and root-boring insect species. Consult the Minnesota Department of Agriculture for more information about biological controls and their availability.

Source: Wisconsin Department of Natural Resources, 1997. Minnesota Department of Natural Resources, 1995. United States Department of Agriculture, 1971.

Kentucky Bluegrass (*Poa pratensis*) Canada Bluegrass (*Poa compressa*)



(c) John M. Randall/The Nature Conservancy

Effects of invasion: Because bluegrass grows early in the season (when most other species are still dormant), it can spread very quickly. However, its shallow root system makes it susceptible to high soil temperatures and low soil moisture. Bluegrass has successfully invaded both remnant and restored prairies, savannas, and barrens. Establishment can be attributed to intentional introduction, past mowing, grazing, or cessation of fire. If left unattended, bluegrass can out-compete native prairie grasses and forbs, and will dominate shaded areas resulting from woody species invasions.

Description: Most of the cool season grasses that begin growing early are not native to Wisconsin prairies. Bluegrass can be distinguished vegetatively from other early grasses by its narrow blade, which is V-shaped in cross section, and by the leaf tip, which is shaped like the bow of a boat. Kentucky bluegrass is distinguished from Canada bluegrass by the shape of the stem. In Kentucky bluegrass the stem is round; Canada bluegrass has a flat stem. Their effects on the natural systems are equivalent and therefore should be treated as one problem. Many of the other cool-season European grasses (brome, timothy, orchard grass, quack grass, etc.) have similar growth habits and can be controlled using the techniques discussed below.

Distribution and habitat: Kentucky bluegrass was introduced as a cultivar from Europe, and has been bred into multiple cultivars since its introduction. Because of its extensive use for lawns and in pastures, it is common in most grasslands, even those managed for native species. Canada bluegrass is also naturalized from Europe. Kentucky bluegrass is a common lawn and pasture grass. Canada bluegrass is often mistaken for Kentucky bluegrass, but is distinguished by forming extensive sods in dry, sterile soils (especially acidic soils) that cannot sustain the more common Kentucky bluegrass. Kentucky bluegrass is usually found on more mesic and fertile soils, although it will grow on dry neutral or alkaline soils.

A controlled fire can dramatically reduce bluegrass in a native or planted prairie, savanna, or barrens. Fire will also set back the woody species whose shade encourages the proliferation of cool-season grasses. In southern Wisconsin, a late April or early May burn will destroy three to eight inches of new growth. Timing of burns may change on a year-to-year basis depending on weather conditions. Observing bluegrass growth is essential for effective control by burning. Fire is most effective when bluegrass is three to eight inches high. Burning at this time kills new growth and removes accumulated leaf litter. Burning off the moisture-retaining blanket of leaf litter increases stress on the shallow-rooted bluegrass by exposing the darkened surface to the sun. This helps reduce the competitive ability of bluegrass by encouraging summer dormancy and decreasing the chance of flowering and seed production. The effect is most pronounced on dry prairies and barrens. Burning can reduce bluegrass by more than 90%, but it is rarely 100% effective. Burning at the right time also improves the competitive advantage of native, warmseason grasses and forbs. Native species emerge later and benefit from the elimination of duff and a darkened soil surface.

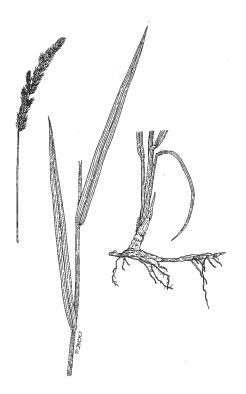
When converting areas dominated by cool-season grasses into prairie, it is helpful to reduce the grass cover and seed bank before planting native seeds. This can be accomplished by any combination of tilling, smothering the grass, or applying herbicide. Till several times a year for at least one season to expose the seed bank and prevent further growth of the grass sod. Herbicide use followed by a season of tilling is also effective. On small sites, grasses can be killed by covering with black plastic or layers of newspapers during the growing season.

Chemical Control

Herbicide use is not recommended to control bluegrass on grasslands or savannas where there are native prairie plants. However, herbicide may be required on severely degraded areas or where prairie restoration is beginning. In such cases, the herbicide glyphosate has proven effective when used according to label applications.

Source: Wisconsin Department of Natural Resources, 2002

Reed Canary Grass (Phalaris arundinacea)



Effects of Invasion

Reed canary grass reproduces by seed or creeping rhizomes and spreads aggressively. It prefers disturbed areas but can easily move into native wetlands. In less than 12 years, reed canary grass can form large, monotypic stands that harbor few other plant species and therefore are of little use to wildlife. Reed canary grass dominates an area by building up a tremendous seed bank that can eventually erupt, germinate, and recolonize treated areas. Reed canary grass is difficult to eradicate; no single control method is universally applicable.

Size: 2–9 feet in height.

Habit: A large, coarse, cool-season, sod-forming, perennial wetland grass. Sprouts early in spring, forming a thick rhizome system that dominates the subsurface soil.

Blades: Erect, hairless stem with gradually tapering leaf blades 3.5–10 inches long and .25–.75 inches wide. The ligule is highly transparent.

Panicles: Compact, erect or slightly spreading (depending on the plant's reproductive stage), ranging from 3–16 inches long with branches .5–1.5 inches long.

Flowers: Single flowers occur in dense clusters in May to mid-June. They are green to purple, changing to beige over time.

Seeds: Shiny brown.

Origin: Eurasia and North America.

- Small, discrete patches may be covered by black plastic for at least one growing season then seeded with native species. This method is not always effective and must be monitored because rhizomes can spread beyond the edge of the plastic.
- Prescribed burns in late spring or late fall may help reduce the population if repeated annually for 5–6 years. The application of 1.5% glyphosate solution will "brown off" reed canary grass enough to conduct burns. A late spring burn followed by mowing or wick application of glyphosate to the emerging flowering shoots will eliminate seed production for that year. Burning is ineffective in eliminating dense stands of reed canary grass that lack competition from native, fire-adapted sepias in the seed bank.
- Mowing twice yearly (early to mid-June and early October) may help control reed canary grass by removing seed heads before the seed matures and by exposing the ground to light, which promotes the growth of native wetland species. Discing the soil in combination with a mowing or burning regimen may help by opening the soil to other species.
- Hand-pulling or digging may work on small stands in the early stages of invasion.
- A bulldozer can be used to remove reed canary grass and rhizomes (12–18 inches deep), after which native species should be seeded. Discing or plowing can also be used in this way.
- Repeated cultivation for one full growing season followed by dormant seeding near the firstfrost date. Combine with spot herbicide application in sections too wet for early or late cultivation.

Chemical Control

- Perform foliar application of a 5% glyphosate solution designed for use in wetlands in early spring when most native species are dormant. Remove the dead leaves from the previous year before applying herbicide. Two herbicidal applications may be necessary to ensure complete coverage. Mow in mid-September then apply herbicide in October (after big bluestem is dormant).
- Perform wick application of a 5% glyphosate solution designed for use in wetlands in the first to third weeks of June, followed by a late June to mid-July burn. This technique reduces reed canary grass cover, depletes the seed bank, and stimulates native seed banks.
- In non-aquatic environments, apply Dalpon and trichloracetic in late fall or early winter at a rate of 20lbs.–40 lbs./acre on dried foliage.

Source: Wisconsin Department of Natural Resources, 1997. Minnesota Department of Natural Resources, 1995.

Smooth (Awnless) Brome (Bromus inermis)





Seed head Photos: Minnesota DNR-Angela Anderson

Field of brome

Effects of Invasion: Smooth brome is a cool season exotic that is especially troublesome in disturbed portions of native plant communities and restorations in the tallgrass and mixed prairie regions. Although less invasive than Kentucky bluegrass, with which it often occurs and is managed, it is also less responsive to management. Smooth brome has been widely planted as a forage and cover crop. Although perhaps not as invasive as *Poa pratensis*, with which it often grows, it is highly persistent. It forms a dense sod that often appears to exclude other species, thus contributing to the reduction of species diversity in natural areas.

Size: *Bromus inermis* is a perennial cool season grass that grows 2 - 3' high with a hairless erect stem. Brome roots have been known to reach a depth of 4.7 feet.

Habit: *Bromus inermis* is a deeply rooting, rhizomatous, sod-forming perennial grass. The drought resistance of smooth brome is probably accounted for in part by its deeply penetrating root system. The heavy concentration of total root mass near the surface is the result of smooth brome's creeping rhizomatous habit. Old brome fields develop a "sod bound" condition in which shoot density is reduced and symptoms of nitrogen deficiency are exhibited. Because of its fairly distinctive foliage and habit of growing in solid patches *Bromus inermis* is easily recognized at all seasons. Its early green-up makes it especially easy to detect during the spring months.

Leaves: The leaf blades are smooth, flat, 4-5 inches long and 1/4-3/8 inches wide with a conspicuous "M"- or "W"-shaped constriction in the middle.

Fruit: Lemmas are all unawned or with very short awn.

Flowers: The inflorescence is an erect, open panicle with ascending branches that are sometimes reflexed, blooming May – July.

Origin: *Bromus inermis* is a Eurasian species ranging from France to Siberia, apparently introduced in the United States by the California Experiment Station in 1884. Within the United States smooth brome has been introduced in the northeastern and northern Great Plains states as far south as Tennessee, New Mexico and California. It has become naturalized from the maritime provinces to the Pacific coast north to Alaska to California and through the plains states. Within the United States, "northern" and "southern" agricultural strains have been developed. The southern strain is more tolerant of drought and heat than the northern strain.

Both experimental studies and management experience indicate that burning or cutting smooth brome in the boot stage is perhaps the most effective means of control. Smooth brome is in boot stage between mid-April and late May when the plant has reached a height of 18 to 24 inches and the flowering head is still enclosed within the sheath. This is somewhat later than would be recommended for other management purposes such as control of Kentucky bluegrass. Research indicates that a well-timed burn that treats *Bromus inermis* in boot or early flower may be more effective than mowing at the same susceptible period. It appears that late May burns would be optimal in the northern plains for reduction of smooth brome. One close mowing when the plants are 18-24 inches tall (followed ideally by 3 repetitions), may improve chances of selectively controlling this species. The best conditions for damage are hot, moist weather at the time of cutting, followed by a dry period.

Chemical Control

Its habit of occurring frequently in nearly pure swards renders *Bromus inermis* a good target for selective control by timed, close mowing or use of herbicides. An early study of brome control found Tordon (picloram) most effective at rates of 1.1 to 2.2 kg/ha, or treatment with Roundup (glyphosate) at 0.5 to 1.1 kg/ha before flowering. It appears that April or May applications of glyphosate at 2 kg/ha may be an effective management technique for controlling smooth brome in pure patches.

Sources:

NatureServe. 2003. NatureServe Explorer: An online encyclopedia of life [web application]. Version 1.8.

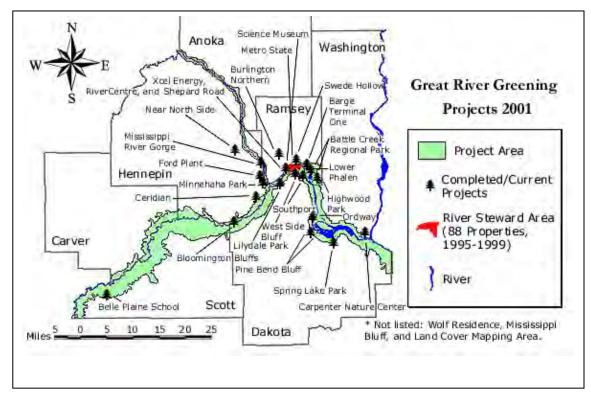
NatureServe, Arlington, VA. Available http://www.natureserve.org/explorer. (Accessed: July 14, 2003).

Element Stewardship Abstract for *Bromus inermis*, The Nature Conservancy, 1987 (updated May 2000)

Minnesota invasive non-native terrestrial plants, an identification guide for resource managers, MN DNR, 2003

Appendix D: Great River Greening

Helping communities restore, manage and learn about their natural environment through volunteer involvement.



The Challenge

Erosion, trash, and the invasion of exotic and invasive plant species are degrading our urban river valleys, reducing ecological diversity destroying wildlife habitat. Many public and private organizations are working to protect the river valleys, but these programs often lack long-term community involvement and stewardship.

These problems are especially pressing in the Twin Cities metropolitan region, home to more than 2 million people. The river valleys in this area:

Hold some of the region's last intact native landscapes

Serve as vital wildlife corridors for hundreds of migratory bird species

Provide a water source for millions of the region's residents

Contain some of the region's most scenic sites and vistas

Great River Greening's response

Great River Greening, a nonprofit organization, helps coordinate a cost-effective and sustained effort to manage ecosystems of the three great river valleys of the metropolitan area: the Mississippi, Minnesota and St. Croix. We are primarily an implementing organization, providing on-the-ground ecological restoration and management of both public and private land. We

engage thousands of volunteers in the planting of native vegetation, removal of exotic and invasive weeds, native-seed collection, and stewardship—work that cultivates an informed and involved citizenry. We also act as a catalyst, creating effective partnerships among agencies, municipalities, and private landowners responsible for managing river valleys and their natural resources. Restoration ecologists and other scientists provide technical expertise.

Key values

Great River Greening bases its work on these values:

1. Native trees and other vegetation have ecological and sociological value: They contribute to the health and biodiversity of ecosystems; they beautify surroundings; and they enhance a community's natural heritage and sense of place.

 People want opportunities for direct involvement in natural resource protection and management, which help them feel connected and committed to their local natural areas.
 Volunteer involvement in restoration and planning is one of the most effective methods of environmental education. When people work side by side to improve their environment, their communities become stronger and more vital.

4. Environmental restoration and stewardship require collaboration and inclusiveness.

We are committed to:

Citizen-based restoration, stewardship and education

Ecologically sound implementation and evaluation

Collaboration to help advance ecosystem-based management

Long-term stewardship.

Accomplishments-highlights

Since 1995, Great River Greening has involved more than 10,700 volunteers in the planting of 35,000 trees and shrubs and 16,000 wildflowers and grasses, as well as exotic-species removal, prairie-seed collection and broadcasting, plant inventories, training programs, and ongoing stewardship. In 2000 alone, we organized 30 events attended by nearly 1,500 volunteers!

We've also provided design and ecological consulting for numerous groups, including the city of Saint Paul Parks and Recreation Division, the Saint Paul Port Authority, the Science Museum of Minnesota, River Center, and the Greater Minnesota Housing Fund.

Great River Greening's major partners

City of Saint Paul • Friends of the Minnesota Valley • Friends of the Mississippi River • Metropolitan Council • Minneapolis Park and Recreation Board • Minnesota Department of Natural Resources • National Park Service • Ramsey County Parks and Recreation • Saint Paul Audubon Society • Trust for Public Land • U.S. Fish and Wildlife Service • Private landowners

To Contact Us Great River Greening, 35 West Water Street, Suite 201, Saint Paul, MN 55107 651-665-9500 <u>http://www.greatrivergreening.org</u>

Summaries of work done on Hidden Falls & Crosby CPL grants in 2017/2018

Below is our seasonal technician (Brett's) write up of all activities at Hidden Falls for 2017. I've included a brief description of 2018 work at Hidden Falls, and work done at Crosby below that. In 2016 at Hidden Falls, most of the work was canopy surveying and invasive species removal.

> 2017 Hidden Falls Restoration and Maintenance Activities

- A modest amount of tree removal was done on the north side of the park in early spring to prepare the site for planting. Brush was added to burn piles on the north edge of the park (a map of the burn pile locations can be found on google drive "my maps"). Stumps were hauled off site but there are still quite a few on the north end.
- Greater celandine (Chelidonium majus) and narrow-leaf bittercress (Cardamine impatiens) were widespread throughout North Gate. The Conservation Corps (CCM) spent approximately 300 hours controlling both species using a combination of brush cutting and flame weeding. Both methods proved to be inadequate. Best practices are hand-pulling, which takes much more time and people. Further management efforts will continue to be explored in years to come.
- In May, 70 volunteers from North Lakes Academy planted over 250 trees and shrubs in a shelterwood section just north of the furthest South Gate parking lot. Species included swamp white oak (Quercus bicolor), elderberry (Sambucus canadensis), dogwood (Cornus sericea), serviceberry (Amelanchier spp.), American plum (Prunus Americana) and chokecherry (Prunus virginiana). Conservation Corps installed tree tubes and weed mats for the majority of tree and shrubs planted.
- Little maintenance was done the following months. In September, CCM crews weed-whipped the North Gate shelterwood pockets to prepare for a National Public Lands planting on September 30. The Saint Paul Audubon Society partnered with us to provide a birding opportunity to volunteers following the tree planting event. They also provided food and coffee. Volunteers successfully planted roughly 100 cottonwoods and 100 silver maple in the Shelterwood pocket nearest to the picnic shelter. Mary Hammes with Mississippi Park Connection led a group of 6 volunteers to plant another 200 or so in the northern shelterwood pockets. The Conservation Corps planted the rest, bringing the number of tree planted at North Gate to a total of 800.
- \$1,234.00 (200 tubes) was spent on Plantra tree tubes for both the North Gate and South Gate plantings. \$1,094.12 was spent on nursery stock. Schumacher's nursery supplied the cottonwood whips, swamp white oak, and elderberry. The MN DN supplied the silver maple (we had originally ordered the cottonwood through the DNR, but the cottonwood in their nursery died while in storage). 3' X 3' weed mats were cut from rolls of nonwoven geotextile fabric purchased from Brock White Construction Materials. One 3' X 540' roll geotextile came to \$140.98 and yielded 180 weed mats.

> 2018 Hidden Falls Restoration/Maintenance Activities

 SPPR Natural Resources Technicians (NRT) and CCM workers were able to burn all 5 burn piles located throughout North Gate due to the late spring snowfall. These burn piles were comprised of cut brush from invasive woody species in areas that were too far to haul cut material to be picked up by a Parks & Rec clam truck. Tree Trust was hired to remove 40 large ash trees in winter of 2018, and also hired to replace those with 100 shrubs and trees (11 total species) in June of 2018 at a large volunteer event (70 total people planted, mulched, and watered those trees in roughly an hour of time!). 100 cottonwood trees were planted throughout the 59 acre grant area. General maintenance was performed in each of the shelterwood pockets to ensure success of plantings – mainly cutting back nettle from shading out newly planted trees, as well as burdock and thistle removal. A final woody invasive species removal "sweep" was conducted throughout the project site by our CCM crew. CCM youth crews planted herbaceous native species (several designated as pollinator-friendly!) amongst the shrubs planted by Tree Trust. Volunteer groups spent 241.5 hours from January 2018-June 2018 helping to haul brush, remove herbaceous invasive plants, and plant trees.

> 2017 Crosby Restoration/Maintenance Activities

 Goats grazed a total of 6 acres. NRT staff observed goats grazing on narrow-leaf bittercress, an especially pervasive invasive species in the floodplain forests.

> 2018 Crosby Restoration Maintenance Activities

- CCM crews have so far removed invasive woody species in 2018 from approx..
 15 acres, and planted 700 trees, and of course the goats have worked on about 6 acres. CCM crews, St Paul staff, and volunteers have worked to remove invasive herbaceous species such as garlic mustard, narrow leaf bittercress and wild parsnip (not done with volunteer groups [©]).
- CCM youth crews are installing geotextile weed mats around all 700 trees to ensure sapling survival, in coordination with Mississippi Park Connection.
- CCM Crews and staff will continue to sweep the entire 210-acre grant area for woody invasive species (most prevalent are mulberry and buckthorn) and will spend maintenance hours on the planting area. More selective removals will occur to create shelterwood pocket openings, which will be replanted with a variety of native tree species in spring 2019.
- Goats will return to graze on the same 6 acres. Crews will go in beforehand to cut any buckthorn re-sprouts to further affect their regrowth patterns.